AGENDA PLANNING AND ZONING COMMISSION PUBLIC HEARING City Hall, 385 South Goliad, Rockwall, Texas Council Chambers January 14, 2020 6:00 P.M.

CALL TO ORDER

OPEN FORUM

APPOINTMENTS

1. Appointment with Architectural Review Board representative to receive the Board's recommendations and comments for items on the agenda requiring architectural review.

CONSENT AGENDA

- 2. Approval of Minutes for the *December 30, 2019* Planning and Zoning Commission meeting.
- 3. P2020-001 (David)

Consider a request by Adam Buczek of Windsor Homes Cumberland, LLC for the approval of a replat for Lot 12, Block C, Ridgecrest Addition, being a 0.503-acre parcel of land identified as Lot 1, Block C, Ridgecrest Addition, City of Rockwall, Rockwall County, Texas, zoned Planned Development District 81 (PD-81) for Single-Family 10 (SF-10) District land uses, addressed as 405 Fox Hollow Drive, and take any action necessary.

PUBLIC HEARING ITEMS

4. Z2019-026 (David)

Hold a public hearing to discuss and consider a request by Timothy Bates of Plano Marine on behalf of Jason Breland of Suntex Marina Investors, LLC for the approval of a Specific Use Permit (SUP) for an existing marina with boat sales, storage and repair on a 6.282-acre tract of land identified as Tracts 134, 134-14 & 134-15 of the E. Teal Survey, Abstract No. 207, City of Rockwall, Rockwall County, Texas, zoned Agricultural (AG) District, situated within the Lake Ray Hubbard Takeline Overlay (TL OV) District, located at the western terminus of Henry M. Chandlers Drive, and take any action necessary.

5. Z2019-027 (Korey)

Hold a public hearing to discuss and consider a request by Raymond Jowers of Jowers, Inc. for the approval of an extension of *Ordinance No. 08-38* (*SUP No. S-056*) granting a Specific Use Permit (SUP) allowing outside storage adjacent to IH-30 on a 4.4317-acre tract of land identified as Tract 22-01 of the R. Irvine Survey, Abstract No. 120, City of Rockwall, Rockwall County, Texas, zoned Light Industrial (LI) District, situated within the IH-30 Overlay (IH-30 OV) District, addressed as 2260 E. IH-30, and take any action necessary.

6. Z2019-028 (Ryan)

Hold a public hearing to discuss and consider a request amending the Unified Development Code (UDC), and take any action necessary.

ACTION ITEMS

7. SP2019-043 (Korey)

Discuss and consider a request by Clay Cristy of ClayMoore Engineering, Inc. on behalf of Brian Berry of Milestone Electric, Inc. for the approval of an amended site plan for a multi-tenant office complex on a 9.52-acre tract of land identified as Lot 18 and the south portion of Lot 19, Rainbow Acres Addition, City of Rockwall, Rockwall County, Texas, zoned Commercial (C) District, addressed as 407 Ranch Trail, and take any action necessary.

8. SP2019-044 (Korey)

Discuss and consider a request by Steven Reyes of Ramsay & Reyes, LLC on behalf of Jimmy McClintock of LMGC, LLC for the approval of a site plan for an office building on a 0.739-acre tract of land identified as a portion of Lot 14 of the Lowe & Allen Addition [0.4590-acres] and Lot 2-R, Block A, Washington Place

Addition [*0.28-acres*], City of Rockwall, Rockwall County, Texas, zoned Downtown (DT) District, situated within the SH-66 Overlay (SH-66 OV) District, addressed as 409 W. Washington Street, and take any action necessary.

9. SP2019-046 (Korey)

Discuss and consider a request by Jeff Carroll of Carroll Architects, Inc. on behalf of the owner Frank Fite, II for the approval of a site plan for an office building on a 0.4590-acre parcel of land identified as Lot A, Block 124, B. F. Boydston Addition, City of Rockwall, Rockwall, Texas, zoned Planned Development District 50 (PD-50) for Residential-Office (RO) District land uses, situated within the North Goliad Corridor Overlay (NGC OV) District, addressed as 810 N. Goliad Street, and take any action necessary.

10. SP2019-047 (David)

Discuss and consider a request by Jeff Carroll of Caroll Architects, Inc. on behalf of the owner Brad Bacon of Bacon Property, LLC for the approval of a site plan for an office/warehouse building on a 3.57-acre parcel of land identified as Lot 1-M of the Bodin Industrial Tract, City of Rockwall, Rockwall County, Texas, zoned Light Industrial (LI) District, situated within the IH-30 Overlay (IH-30 OV) District, addressed as 2055 Kristy Lane, and take any action necessary.

11. SP2019-050 (David)

Discuss and consider a request by Ross Ramsay of Ramsay & Reyes, LLC on behalf of John McKinney of Epic Rockwall Ventures for the approval of a site plan for an industrial building in an existing multi-tenant industrial park on a 9.52-acre tract of land identified as Lots 17 & 17-1, Rainbow Acres Addition, City of Rockwall, Rockwall County, Texas, zoned Commercial (C) District, addressed as 295, 315, 339, 327 & 331 Ranch Trail, and take any action necessary.

12. SP2019-051 (David)

Discuss and consider a request by Rachel Gruber of Perkins and Will on behalf of Jason Linscott of Texas Health Hospital Rockwall for the approval of an amended site plan for a hospital (*Presbyterian Hospital*) on a 18.871-acre parcel of land identified as Lot 23, Block A, Presbyterian Hospital of Rockwall Addition, City of Rockwall, Rockwall County, Texas, zoned Planned Development District 9 (PD-9) for General Retail (GR) District land uses, addressed as 3150 Horizon Road, and take any action necessary.

13. SP2019-052 (David)

Discuss and consider a request by David Hughes of Integrity Group, LLC on behalf of John Delin of RW Ladera, LLC for the approval of a site plan for an amenities center for the Ladera of Rockwall Subdivision being a 37.80-acre parcel of land identified as Lot 1, Block A, Ladera Rockwall Addition, City of Rockwall, Rockwall County, Texas, zoned Planned Development District 85 (PD-85) for Single-Family 7 (SF-7) District land uses, situated within the SH-205 By-Pass Overlay (SH-205 BY-OV) District, generally located at the northeast corner of the intersection of SH-66 and John King Boulevard, and take any action necessary.

DISCUSSION ITEMS

- 14. Director's Report of post Council meeting outcomes of Planning & Zoning cases (Ryan).
 - ✓ P2019-048: Final Plat for Lot 1, Block A; Lot 1, Block B; Lot 1, Block C; and Lot 1, Block D, Rockwall Commercial Addition [*Approved*]
 - ✓ P2019-049: Conveyance Plat for Lot 1, Block A, TAC Addition [Postponed]
 - ✓ P2019-050: Replat for Lots 24 & 25, Rainbo Acres Addition [Postponed]

ADJOURNMENT

The City of Rockwall Planning and Zoning Commission reserves the right to adjourn into executive session at any time to discuss any matters listed on the agenda above, as authorized by Texas Local Government Code §55.071 (*Consultation with City Attorney*) or any other exception allowed under Chapter 551 of the Texas Local Government Code.

This facility is wheelchair accessible and accessible parking spaces are available. Request for accommodations or interpretive services must be made 48 hours prior to this meeting. Please contact the City Secretary's Office at (972) 772-6406 for further information.

I, Angelica Gamez, Planning and Zoning Coordinator for the City of Rockwall, Texas, do hereby certify that this Agenda was posted at City Hall, in a place readily accessible to the general public at all times, on the 10th day of January 2020 at 5:00 p.m., and remained so posted for at least 72 continuous hours preceding the scheduled time of said meeting.

AGENDA ARCHITECTURAL REVIEW BOARD MEETING City Hall, 385 South Goliad, Rockwall, Texas Council Chambers Conference Room January 14, 2020 4:00 PM

CALL TO ORDER

OPEN FORUM

ACTION ITEMS

1. SP2019-043 (Korey)

Discuss and consider a request by Clay Cristy of ClayMoore Engineering, Inc. on behalf of Brian Berry of Milestone Electric, Inc. for the approval of an amended site plan for a multi-tenant office complex on a 9.52-acre tract of land identified as Lot 18 and the south portion of Lot 19, Rainbow Acres Addition, City of Rockwall, Rockwall County, Texas, zoned Commercial (C) District, addressed as 407 Ranch Trail, and take any action necessary.

2. SP2019-044 (Korey)

Discuss and consider a request by Steven Reyes of Ramsay & Reyes, LLC on behalf of Jimmy McClintock of LMGC, LLC for the approval of a site plan for an office building on a 0.739-acre tract of land identified as a portion of Lot 14 of the Lowe & Allen Addition [0.4590-acres] and Lot 2-R, Block A, Washington Place Addition [0.28-acres], City of Rockwall, Rockwall County, Texas, zoned Downtown (DT) District, situated within the SH-66 Overlay (SH-66 OV) District, addressed as 409 W. Washington Street, and take any action necessary.

3. SP2019-046 (Korey)

Discuss and consider a request by Jeff Carroll of Carroll Architects, Inc. on behalf of the owner Frank Fite, II for the approval of a site plan for an office building on a 0.4590-acre parcel of land identified as Lot A, Block 124, B. F. Boydston Addition, City of Rockwall, Rockwall, Texas, zoned Planned Development District 50 (PD-50) for Residential-Office (RO) District land uses, situated within the North Goliad Corridor Overlay (NGC OV) District, addressed as 810 N. Goliad Street, and take any action necessary.

4. SP2019-047 (David)

Discuss and consider a request by Jeff Carroll of Caroll Architects, Inc. on behalf of the owner Brad Bacon of Bacon Property, LLC for the approval of a site plan for an office/warehouse building on a 3.57-acre parcel of land identified as Lot 1-M of the Bodin Industrial Tract, City of Rockwall, Rockwall County, Texas, zoned Light Industrial (LI) District, situated within the IH-30 Overlay (IH-30 OV) District, addressed as 2055 Kristy Lane, and take any action necessary.

5. SP2019-050 (David)

Discuss and consider a request by Ross Ramsay of Ramsay & Reyes, LLC on behalf of John McKinney of Epic Rockwall Ventures for the approval of a site plan for an industrial building in an existing multi-tenant industrial park on a 9.52-acre tract of land identified as Lots 17 & 17-1, Rainbow Acres Addition, City of Rockwall, Rockwall County, Texas, zoned Commercial (C) District, addressed as 295, 315, 339, 327 & 331 Ranch Trail, and take any action necessary.

6. SP2019-051 (David)

Discuss and consider a request by Rachel Gruber of Perkins and Will on behalf of Jason Linscott of Texas Health Hospital Rockwall for the approval of an amended site plan for a hospital (*Presbyterian Hospital*) on a 18.871-acre parcel of land identified as Lot 23, Block A, Presbyterian Hospital of Rockwall Addition, City of Rockwall, Rockwall County, Texas, zoned Planned Development District 9 (PD-9) for General Retail (GR) District land uses, addressed as 3150 Horizon Road, and take any action necessary.

7. SP2019-052 (David)

Discuss and consider a request by David Hughes of Integrity Group, LLC on behalf of John Delin of RW Ladera, LLC for the approval of a site plan for an amenities center for the Ladera of Rockwall Subdivision being a 37.80-acre parcel of land identified as Lot 1, Block A, Ladera Rockwall Addition, City of Rockwall, Rockwall County, Texas, zoned Planned Development District 85 (PD-85) for Single-Family 7 (SF-7) District

land uses, situated within the SH-205 By-Pass Overlay (SH-205 BY-OV) District, generally located at the northeast corner of the intersection of SH-66 and John King Boulevard, and take any action necessary.

ADJOURNMENT

The City of Rockwall Architecture Review Board (ARB) reserves the right to adjourn into executive session at any time to discuss any matters listed on the agenda above, as authorized by Texas Local Government Code §55.071 (*Consultation with City Attorney*) or any other exception allowed under Chapter 551 of the Texas Local Government Code.

This facility is wheelchair accessible and accessible parking spaces are available. Request for accommodations or interpretive services must be made 48 hours prior to this meeting. Please contact the City Secretary's Office at (972) 772-6406 for further information.

I, Angelica Gamez, Planning & Zoning Coordinator of the City of Rockwall, Texas, do hereby certify that this Agenda was posted at City Hall, in a place readily accessible to the general public at all times, on the 10th day of January 2020, by 5:00 p.m., and remained so posted for at least 72 continuous hours preceding the scheduled time of said meeting.

2 3 4 5		MINUTES PLANNING AND ZONING COMMISSION WORK SESSION City Hall, 385 South Goliad, Rockwall, Texas Council Chambers
6 7 8 9		December 30, 2019 6:00 P.M.
9 10 11	I.	CALL TO ORDER
12 13 14 15 16 17		Chairman Eric Chodun called the meeting to order at 6:00 p.m. The Commissioners present at the meeting were Jerry Welch, Tracey Logan, and Sedric Thomas. Absent from the meeting were Commissioners John Womble, Annie Fishman, and Mark Moeller. Staff members present were Planning Director, Ryan Miller, Planning Manager, David Gonzales, Senior Planner, Korey Brooks, Planning Coordinator, Angelica Gamez, and Civil Engineer, Jeremy White.
18 19	II.	OPEN FORUM
20 21 22 23		Chairman Chodun explained how Open Forum is conducted and asked if anyone wished to speak to come forward at this time. There being no one coming forward to speak Chairman Chodun closed the open forum.
24 25	III.	APPOINTMENTS
26 27 28 29		1. Appointment with Architectural Review Board representative to receive the Board's recommendations and comments for items on the agenda requiring architectural review.
30 31 32		Chairman Chodun indicated no cases were reviewed by the Architectural Review Board due to the quorum not being met. The cases will be reviewed at the next meeting on January 14, 2020.
33 34 35	IV.	CONSENT AGENDA
35 36 37		2. Approval of Minutes for the December 10, 2019 Planning and Zoning Commission meeting.
38		3. P2019-048
39 40 41 42 43 44 45 46 47		Consider a request by Anthony Loeffel of Kimley-Horn on behalf of Randy McCuiston of Rockwall 549/I- 30 Partners, LP for the approval of a final plat of Lot 1, Block A; Lot 1, Block B; Lot 1, Block C; and Lot 1, Block D, Rockwall Commercial Addition being a 106.215-acre tract of land identified as a portion of Lot 1, Block C and Lot 1, Block D, Rockwall Commercial Park Addition; Tracts 5 & 6 of the A. J. Lockhart Survey, Abstract No. 134; and Tract 5 of the E. M. Elliott Survey, Abstract No. 77, City of Rockwall, Rockwall County, Texas, zoned Agricultural (AG) District and Light Industrial (LI) District, situated within the IH-30 Overlay (IH-30 OV) District and the FM549 Overlay (FM-549 OV) District, situated at the northwest corner of the IH-30 Frontage Road and N. FM-3549 [<i>Stodghill Road</i>], and take any action necessary.
48		4. P2019-049
49 50 51 52 53 54 55 56 57		Consider a request by Tony Austin of Rockwall Downtown Lofts, LTD on behalf of Doug Kaufmann of Myreli, LLC, Linda Peoples Morris of the Billy Peoples Estate, and the City of Rockwall for the approval of a conveyance plat for Lot 1, Block A, TAC Rockwall Addition being a 3.338-acre tract of land identified as existing City right-of-way for West Street & Houston Street; Lots 1-8, Block P & Lots 1 & 2, Block AB, Rockwall OT Addition; and Lots 4-5, Block A, Lowe & Allen Addition, City of Rockwall, Rockwall County, Texas, zoned Downtown (DT) District, situated within the SH-66 Overlay (SH-66 OV) District, generally located at the southwest corner of the intersection of S. Alamo Road (<i>i.e. SH-205</i>) and W. Washington Street (<i>i.e. SH-66</i>), and take any action necessary.
58 59 60 61 62 63		5. P2019-050 Consider a request by Bill Thomas of Engineering Concepts & Design, LP on behalf of Justin Webb of Horizon Road Self-Storage, LLC Sandra McMullen for the approval of a replat for Lots 24 & 25, Rainbo Acres Addition being an 8.733-acre tract of land identified as a portion of Lots 22 & 23, Rainbow Acres Addition, City of Rockwall, Rockwall County, Texas, zoned Commercial (C) District, addressed as 259 Ranch Road, and take any action necessary.

64
65 Commissioner Thomas made a motion to approve the consent agenda. Commissioner Welch
66 seconded the motion which passed by a vote of 4-0 with Commissioners John Womble, Annie
67 Fishman, and Mark Moeller absent.

69 V. ACTION ITEMS

68

70 71

77

91

92

93 94

95 96

97

98

99 100

101

102 103

104

105 106

107

108

109 110

116

6. MIS2019-016

Discuss and consider a request by Scott Lewis of RRDC, LTD for the approval of a treescape plan for a 0.6303-acre tract of land identified as Lots 6 & 33, Block A, Whisper Rock Addition, City of Rockwall, Rockwall County, Texas, zoned Planned Development District 47 (PD-47) for Single-Family 10 (SF-10)
 District land uses, situated within the Scenic Overlay (SOV) District, addressed as 1202 & 1206 Whisper
 Rock Drive, and take any action necessary.

78 Planning Manager David Gonzales provided a brief explanation and background pertaining to the 79 request. The applicant is requesting approval of an amended treescape plan for the Whisper Rock 80 Addition. In December 2018, the Planning and Zoning Commission approved a treescape plan 81 with the final plat for the Whisper Rock Subdivision where they had mitigated for everything on 82 site. However, they are now requesting additional mitigation to develop the lots due to initial 83 misunderstanding on the mitigation of the trees. The applicant is requesting to remove a total of 84 274-caliper inches from both lots. In this case, the applicant will start mitigating onsite for those 85 trees that they are taking out. The total number of trees would go from four 4- inch caliper trees 86 to six 4-inch trees on each residential lot and a total of twenty one trees in the common areas. 87 According to the Unified Development Code, the Planning and Zoning Commission is responsible 88 for reviewing and approving or disapproving Treescape Plans. The decision of the Planning and 89 Zoning Commission may be appealed to the City Council. 90

Mr. Gonzales advised the Commission that the applicant was present and available for questions as well as staff.

Chairman Chodun requested the applicant come forward to answer any questions.

Todd (Engineer) 201 Windhill Circle Wylie, TX 75098

Todd, the engineer on the project, came forward and provided additional information pertaining to the request.

Chairman Chodun, asked for questions from the Commission and brought the item back to the Commission for questions or action.

Vice-Chairman Welch made a motion to approve item MIS2019-016 with staff recommendations with Commissioner Thomas seconding the motion which passed by a vote of 4-0, with Commissioners Moeller, Fishman, and Womble absent.

7. MIS2019-017

111Discuss and consider a request by Adam Buczek of Windsor Homes Cumberland, LLC for the approval112of a variance request to the fence standards contained within Ordinance No. 16-42 for a 0.4617-acre113parcel of land identified as Lot 1, Block C, Ridgecrest Addition, City of Rockwall, Rockwall County, Texas,114zoned Planned Development District 81 (PD-81) for Single-Family 10 (SF-10) District land uses,115addressed as 405 Fox Hollow Drive, and take any action necessary.

117 Planning manager David Gonzales provided a brief explanation and background of the request. 118 The applicant, Adam Buczek, is requesting approval of a variance to the fencing standards stipulated by Planned Development District 81. In this case, the applicant has indicated to staff 119 120 that the property adjacent to it has an existing accessory structure and fence that encroaches 121 approximately five feet into the subject property, 405 Fox Hollow Drive, which is a property that is 122 under contract to develop. Mr. Buczek is requesting a variance to allow a wood fence to be 123 constructed along the backside of the property. However, due to the encroachment, it's creating 124 a cloud on the title. The applicant is then requesting to replat the property, which would then cause 125 a portion of the property to become an open space. The ordinance reads that if there is an open

126 space then the property calls for a wrought iron fence or tubular steel fence. Due to this, the 127 applicant is proposing to dedicate that 5 foot portion in order to clear the title and be able to sell 128 the lot and develop it with him dedicating that to the HOA as open space. He is requesting to have 129 a minimum 6 foot wood fence which will match all the other fences going north of this location. 130 An issue is that part of the property to the East, which has the encroachment, is in probate causing 131 it to probably be tied up for a while. A solution to this issue would be to replat the property and to 132 allow for a wood fence that would shield any eye sore or visibility of that with the wood fence. 133 The PD-81 does allow for a variance as long as it meets the requirements of the Unified 134 Development Code. According to the Unified Development Code, unless otherwise specified by 135 the UDC, an applicant may request the Planning and Zoning Commission grant an exception to 136 the provisions contained in the Unified Development Code, where unique or extraordinary 137 conditions exist or where strict adherence to the technical requirements of the Unified 138 Development Code would create an undue hardship. Based on the information provided by the 139 applicant, the condition created by the encroachment could be considered an extraordinary 140 condition, would leave the property owner with an undesirable view. A wood fence would provide 141 screening of the encroachment. In this case a variance request may be warranted, however, this 142 request is a discretionary decision for the Planning and Zoning Commission. The applicant has 143 provided a letter of explanation, a survey, and photos of the adjacent property.

Mr. Gonzales advised to the Commission that the applicant was present and available for questions as well as staff.

Chairman Chodun called the applicant forward.

Adam Buczek Windsor Homes LLC. 8214 Westchester Drive, Suite 710 Dallas TX 75225

The applicant then came forward and provided further information in regards to the request.

After a brief discussion, Commissioner Thomas made a motion to approve the request on behalf of Windsor to replat, Commissioner Welch seconded the motion which passed by a vote of 4-0, with Commissioners Moeller, Fishman, and Womble absent.

8. MIS2019-018

144 145

146

147 148

149 150

151

152

153

154 155

156 157

158

159

160 161

162

163

164

165

166

Discuss and consider a request by Alice Stovall for the approval of a special exception to the fence standards for an existing single-family property being a 0.255-acre tract of land identified as Lot 3, Block D, Harlan Park, Phase 2 Addition, City of Rockwall, Rockwall County, Texas, zoned Single-Family 10 (SF-10) District, addressed as 7130 O'Connell Street, and take any action necessary.

167 Planning Director Ryan Miller provided a brief explanation and background of the request. In 2019, 168 the applicant applied of a building permit looking for a fence. There is an issue because the fence 169 is not in accordance with the planning and zoning guidelines. On October 16, 2019, the applicant 170 submitted a fence permit on behalf of the owners for the subject property at 7130 O'Connell Drive. 171 The Building Inspections Department issued the permit indicating that the framing and posts 172 needed to be on the private side on the fence, and the cedar pickets needed to be facing out toward 173 the public side to be in accordance with the new ordinance that passed in September. However, 174 the fencing contractor constructed the fence with the framing and posts on the public side of the 175 fence. According to the Unified Development Code, all cedar pickets shall be placed on the public 176 side and all posts and framing shall be placed on the private side. Basically, there is a relief 177 process where the UDC goes on to allow the Planning and Zoning Commission the ability to grant 178 exceptions and variances. In this case, this is an older area where other fences weren't built to a 179 similar standard. This fence is already constructed and would need to be removed from the 180 property in order to be rebuilt in conformance with the current ordinance. Mr. Miller explained that 181 many of the existing fences have framing and posts facing outward toward the public side, and 182 that the zoning code in place during this time period did not require pickets to be facing toward 183 the public side. Based on this assessment staff suggested to the property owners that a variance 184 request may be warranted pending a discretionary decision for the Planning and Zoning 185 Commission. 186

187 Mr. Miller then advised the Commission that the applicant was not present but that he was available for questions.

Vice-Chairman Welch made a motion to approve item MIS 2019-018 with staff recommendations with Commissioner Logan seconding the motion which passed by a vote of 4-0, with Commissioners Womble, Moeller, and Fishman absent.

195 VI. DISCUSSION ITEMS

189 190

191

192

193 194

196 197

198

199

200

201

202

203

204 205

206 207

208

209

210

231

232 233

234

235 236

9. **Z2019-026**

Hold a public hearing to discuss and consider a request by Timothy Batis of Plano Marine on behalf of Jason Breland of Suntex Marina Investors, LLC for the approval of a Specific Use Permit (SUP) for an existing marina with boat sales, storage and repair on a 6.282-acre tract of land identified as Tracts 134, 134-14 & 134-15 of the E. Teal Survey, Abstract No. 207, City of Rockwall, Rockwall County, Texas, zoned Agricultural (AG) District, situated within the Lake Ray Hubbard Takeline Overlay (TL OV) District, located at the western terminus of Henry M. Chandlers Drive, and take any action necessary.

- Chairman Chodun asked the applicant to come forward.
- Timothy Bates 1 Harborview Dr.
- Rockwall, TX 75032

The applicant came forward and provided a brief explanation about rezoning the area. They are building a service and repair facility that was existing on the property but their Specific Use Permit has expired or is out of date.

215 Planning Manager David Gonzales, provided further information in regards to the request. He 216 explained that they will be taking operational conditions from the current Conditional Use Permit 217 that were established back in 2002 and setting up some new areas, such as a prep area with limited 218 amount of prep. Also, their CUP allows for dry storage and boat sales, and limits these to the 219 paved area which defines the dry storage area, parking area, covered boat dock areas, and the 220 parking of boats waiting repair. The applicant explained they will also be establishing boat sales 221 in the area which would be a new part of the ordinance; however, the boat sales would not be in 222 an enclosed area. At the moment, the request is consistent with existing use but it takes away the 223 right to sell or store any RV's within the area. There had been talk with the applicant about having 224 a landscape screening along the back but representatives from the Chandlers Landing Community 225 informed staff that this was not a favorable solution. The representatives indicated that the 226 properties that share a common boundary with the marina preferred that landscape screening not 227 be provided. Although this request appears not to conform to the requirements of the Unified 228 Development Code the Specific Use Permit allows the City Council the discretion to approve this 229 condition, pending a recommendation from the Planning and Zoning Commission. 230

Chairman Chodun brought the item back to the Commission for questions and discussion.

There being no further questions Chairman Chodun indicated the case will return to the Commission for action at the next scheduled meeting.

10. **Z2019-027**

Hold a public hearing to discuss and consider a request by Raymond Jowers of Jowers, Inc. for the approval of an extension of *Ordinance No. 08-38* (*SUP No. S-056*) granting a Specific Use Permit (SUP) allowing outside storage adjacent to IH-30 on a 4.4317-acre tract of land identified as Tract 22-01 of the R. Irvine Survey, Abstract No. 120, City of Rockwall, Rockwall County, Texas, zoned Light Industrial (LI) District, situated within the IH-30 Overlay (IH-30 OV) District, addressed as 2260 E. IH-30, and take any action necessary.

244Senior planner Korey Brooks provided a brief explanation of the request. The applicant is245requesting an extension on their current SUP for Big Tex trailers, the current sup was issued out246in 2017 and it was set to expire every three years. In this case, there hasn't been any development247since the last extension which makes this the second request for an extension. The current

- operations have not changed but the UDC requires that be renewed before it expires in April. Mr.
 Brooks then advised the Commission that he was available for questions.
 - Chairman Chodun brought the item back to the Commission for questions or discussion.

There being no further questions Chairman Chodun indicated the case will return to the Commission for action at the next scheduled meeting.

11. **Z2019-028**

Hold a public hearing to discuss and consider a request amending the Unified Development Code (UDC), and take any action necessary.

Planning Director Ryan Miller provided a brief explanation about the request. He addressed the fact that the UDC had been adopted in 2004 and a number of amendments have been made since then. The language and the code have been standardized. We have recently adopted the Legislative update, which is almost 200 pages. The city uses Municode to host our Municipal Code of Ordinances and our Unified Development Code. What staff is proposing to do is to take UDC out of Municode and host that on our websites for reasons besides the obvious cost of savings. Another reason to propose this request is that we already go through codification process in house making this a duplication of work. Additionally, it takes several months for Municode to post changes and we would be able to update changes instantaneously to the city's website after the code amendment is adopted. A full detailed list with changes will be brought before the code once it's done. At the moment, the changes include standardizing the language, as well as replacing older drawings. Roman numerals have also been replaced within the text to avoid any confusion. The full version of the code will be made available to the Board next meeting on January 14, 2020. Mr. Miller then advised the Commission that he was available to answer any questions.

Chairman Chodun then brought the item back to the Commission for questions and discussion.

There being no further questions Chairman Chodun indicated the case will return to the Commission for action at the next scheduled meeting.

12. SP2019-043

Discuss and consider a request by Clay Cristy of ClayMoore Engineering, Inc. on behalf of Brian Berry of Milestone Electric, Inc. for the approval of an amended site plan for a multi-tenant office complex on a 9.52-acre tract of land identified as Lot 18 and the south portion of Lot 19, Rainbow Acres Addition, City of Rockwall, Rockwall County, Texas, zoned Commercial (C) District, addressed as 407 Ranch Trail, and take any action necessary.

Senior Planner Korey Brooks explained that the applicant was present but continued to provide a brief explanation in regards to the request. The applicant is requesting the approval of an amended site plan for a multi-tenant office complex on Ranch Trail. This item is listed as a Discussion item to allow the applicant to address the comments provided to him by the last Architectural Review Board meeting. Mr. Brooks confirmed that the Architectural Review Board had not seen the revisions as quorum was not met and a meeting was not held. The item is set to go back to the Board for review.

Mr. Brooks then advised the Commission that the applicant was present and available for questions as well as staff.

299Clay Cristy3001903 Central Drive301Bedford, TX 76021

303The applicant confirmed that this item was sent and voted on earlier in 2019 and there had been304revisions to site plan as it took a couple of weeks to renew. There had been issues with305Engineering in regards to a pond area on the property but it has since then has been clarified from306an Engineering stand point. The applicant is aware of some variances along with the property,307although some are the same as the original site plan. The applicant then advised Commission that308he was available to answer any questions.

Chairman Chodun then brought back the item to the Commission for discussion or review.

There being no further questions Chairman Chodun indicated the case will return to the Commission for action at the next scheduled meeting.

13. SP2019-044

 Discuss and consider a request by Steven Reyes of Ramsay & Reyes, LLC on behalf of Jimmy McClintock of LMGC, LLC for the approval of a site plan for an office building on a 0.739-acre tract of land identified as a portion of Lot 14 of the Lowe & Allen Addition [0.4590-acres] and Lot 2-R, Block A, Washington Place Addition [0.28-acres], City of Rockwall, Rockwall County, Texas, zoned Downtown (DT) District, situated within the SH-66 Overlay (SH-66 OV) District, addressed as 409 W. Washington Street, and take any action necessary.

Senior Planner Brooks provided a brief explanation of the request. He explained that this request came before the Board last month and the applicant made revisions as suggested last meeting. He stated that the elevations has been updated but have not been approved by ARB. Since ARB did not have a quorum then the meeting was not held. Most of the original comments were in regards to the door, windows, and the orientation to the front of the street by revising the entries to the building. There was also a previous recommendation from ARB in changing the color of the second building, which the applicant has agreed upon. Mr. Brooks then advised the Commission that the applicant was not here but he was available for questions.

Chairman Chodun then brought the item back to the Commission for discussion or review.

There being no further questions Chairman Chodun indicated the case will return to the Commission for action at the next scheduled meeting.

14. SP2019-046

Discuss and consider a request by Jeff Carroll of Carroll Architects, Inc. on behalf of the owner Frank Fite, II for the approval of a site plan for an office building on a 0.4590-acre parcel of land identified as Lot A, Block 124, B. F. Boydston Addition, City of Rockwall, Rockwall, Texas, zoned Planned Development District 50 (PD-50) for Residential-Office (RO) District land uses, situated within the North Goliad Corridor Overlay (NGC OV) District, addressed as 810 N. Goliad Street, and take any action necessary.

Senior Planner advised the Commission that the applicant was present and available for questions.

Chairman Chodun asked the applicant to come forward.

Jeff Carroll 750 E. I-30 Rockwall, TX 75087

Mr. Carroll explained that they are wanting to develop this property for an insurance office. He confirmed that they are trying to meet the requirements that need to be done as well as continued working with Staff. He addressed that they are working with owners at the moment to have the building face the street as well as making the windows more Craftsman style instead of having them more contemporary style. With those ideas, they will present a new elevation in the future. The applicant then advised the Commission that he was available to answer any questions.

360 Chairman Chodun then brought the item back to the Commission for discussion or review.

There being no further questions Chairman Chodun indicated the case will return to the Commission for action at the next scheduled meeting.

15. SP2019-047

Discuss and consider a request by Jeff Carroll of Carroll Architects, Inc. on behalf of the owner Brad
 Bacon of Bacon Property, LLC for the approval of a site plan for an office/warehouse building on a 3.57 acre parcel of land identified as Lot 1-M of the Bodin Industrial Tract, City of Rockwall, Rockwall County,
 Texas, zoned Light Industrial (LI) District, situated within the IH-30 Overlay (IH-30 OV) District, addressed
 as 2055 Kristy Lane, and take any action necessary.

 372
 Jeff Carroll

 373
 750 E. I-30

 374
 Rockwall, TX 75087

 375

377

396

397 398

399

400 401

402

403

404

405

406

407

408

414 415

416 417

418

419

376 Chairman Chodun asked the applicant to come forward.

378 Mr. Carroll came forward and provided a brief explanation of the request. The applicant shared 379 that this project will be worked on with Bacon Plumbing where he's going to this property from a 380 400 square foot building. The cul-de-sac where this is being proposed has both old and new metal 381 buildings in place. They are proposing the first building which is 20,000 square feet with a loop 382 fire line all the way around. The applicant explained that there is a proposed Phase 2 next to the 383 building. Mr. Carroll's argument is that he wants to spend money on the front side of the building 384 and not on the sides where they won't be visible. He shared that there is a building between him 385 and the I-30 overlay and therefore should be able to keep it as the engineered metal back of a 386 building. He addressed the list of the variances given to him and will be taking care of most of 387 those. They are asking to consider a revision on the placement of the dumpster. There would be 388 no outside storage of equipment just vehicles. Phase 2 of the project is mostly warehouse facility 389 ask that the Commission review his suggestions. There will also be a screening on the North side. 390 The applicant then advised the Commission that he was available for questions. 391

Planning Manager David Gonzales and Planning Director Ryan Miller gave further feedback in regards to the applicant's request and advised the Commission that they would be available to answer questions.
 395

Chairman Chodun then brought the item back to the Commission for discussion or review.

There being no further questions Chairman Chodun indicated the case will return to the Commission for action at the next scheduled meeting.

16. SP2019-049

Discuss and consider a request by Daniyal M. Awan of Plutus21 Development Fund 5, LLC on behalf of Water's Edge at Lake Ray Hubbard Condominiums Owner's Association, Inc. for the approval of a site plan for two (2) multi-family apartment buildings on a 6.5995-acre parcel of land identified as Lot 1, Block A, Villas De Portofino Addition, City of Rockwall, Rockwall County, Texas, zoned Planned Development District 22 (PD-22) for Marina, Retail, Office, and Apartment/Condominium land uses, addressed as 2000-2038 Portofino Circle, and take any action necessary.

409Senior Planner Korey Brooks provided a brief explanation of the request. He explained that the
applicant's request is to have a site plan and to add two condominiums that will match the existing
buildings in regards to materials and design. Mr. Brooks then added that there would be a total of
12 units with 6 units at each building. Mr. Brooks shared that the applicant was not present but he
was available to answer any questions.

Chairman Chodun then brought the item back to the Commission for discussion or review.

There being no further questions Chairman Chodun indicated the case will return to the Commission for action at the next scheduled meeting.

420 17. SP2019-050

421 Discuss and consider a request by Ross Ramsay of Ramsay & Reyes, LLC on behalf of John McKinney
422 of Epic Rockwall Ventures for the approval of a site plan for an industrial building in an existing multi423 tenant industrial park on a 9.52-acre tract of land identified as Lots 17 & 17-1, Rainbow Acres Addition,
424 City of Rockwall, Rockwall County, Texas, zoned Commercial (C) District, addressed as 295, 315, 339,
425 327 & 331 Ranch Trail, and take any action necessary.

Planning Manager David Gonzales provided a brief explanation of the request. The applicant is
wanting to add another building on the North-West corner which would be a metal office building.
There are five existing buildings already on this property. Since the location is not within any
overlay district, the only variance involved would be for the articulate standards. Mr. Gonzales
went on to say that wainscoting could be added to the sides of the building and added that this
building is consistent with the other buildings in the area. Mr. Gonzales then added that he was
available to answer any questions.

434 435 Chairman Chodun then brought the item back to the Commission for discussion or review.

There being no further questions Chairman Chodun indicated the case will return to the Commission for action at the next scheduled meeting.

18. SP2019-051

436

440

441

442

443

444 445

446

450

451 452

453

454

455

474 475

476

477

489

492

Discuss and consider a request by Rachel Gruber of Perkins and Will on behalf of Jason Linscott of Texas Health Hospital Rockwall for the approval of an amended site plan for a hospital (*Presbyterian Hospital*) on a 18.871-acre parcel of land identified as Lot 23, Block A, Presbyterian Hospital of Rockwall Addition, City of Rockwall, Rockwall County, Texas, zoned Planned Development District 9 (PD-9) for General Retail (GR) District land uses, addressed as 3150 Horizon Road, and take any action necessary.

Planning Manager David Gonzales advised the Commission that the applicant was present and available to answer any questions.

Chairman Chodun asked the applicant to come forward.

Rachel with Perkins & Will 3150 Horizon Rd. Rockwall, TX 75032

456 The applicant came forward and provided a brief explanation to the request. She explained that 457 this is a fairly large expansion for the hospital which included a remote central utility plant. After 458 reviewing the comments, she clarified the use of the loading dock and will be able to provide a 459 landscape screening to it. They will be requesting a variance for tree mitigation. They reran the 460 mitigation numbers and addressed trees that are in the front of the hospital that would still require 461 mitigation. At the moment, there are some bald cypress that were planted 15 feet on center with 462 the trees being too close together causing some maintenance issues. The variance they are 463 requesting is that they are currently mitigating the caliper inches of all of the trees except for those 464 bald cypress trees. She added that they would be removing 818 caliper inches and installing 460 465 and the bald cypress that they would be removing would be 426 inches. Essentially, if they do not 466 include the removal of the bald cypress then they would be 34 inches in excess. She went on to 467 add that after they completed the site plan process that they would submitting for a replat to have 468 one large hospital site as opposed to five different sites. The applicant then asked staff what 469 timeline they could be looking at since Architectural Review Board did not meet tonight. She then 470 advised the Commission that she was available to answer questions. 471

- 472 Planning Manager David Gonzales provided further comments to the applicant's request and was
 473 available to answer questions.
 - Commissioner Logan asked the applicant to consider Mr. Miller's input in regards to recommendations.
- 478 Chairman Chodun asked the other applicant to come forward.

479480Dwight Burns4811323 Navaho Trail

- 482 Richardson, TX 75080 483
- 484 Mr. Burns came forward and requested clarification in regards to the concerns over the east 485 elevation and re-orientation of the building. He explained that the design intent was to build up a 486 platform to set the building on. He added that there is a retaining wall wrapping around the building 487 with concrete steps. Additionally, he explained that he wanted more information in regards the 488 comment stating the back of the building look like a utility building facing a city roadway.
- 490 Planning Director Ryan Miller provided further input and comments in regards to the applicant's
 491 requests and concerns.
- 493 Chairman Chodun then brought the item back to the Commission for discussion or review. 494

495 496		There being no further questions Chairman Chodun indicated the case will return to the Commission for action at the next scheduled meeting.
497 498 500 501 502 503 504 505 506		19. SP2019-052 Discuss and consider a request by David Hughes of Integrity Group, LLC on behalf of John Delin of RW Ladera, LLC for the approval of a site plan for an amenities center for the Ladera of Rockwall Subdivision being a 37.80-acre parcel of land identified as Lot 1, Block A, Ladera Rockwall Addition, City of Rockwall, Rockwall County, Texas, zoned Planned Development District 85 (PD-85) for Single-Family 7 (SF-7) District land uses, situated within the SH-205 By-Pass Overlay (SH-205 BY-OV) District, generally located at the northeast corner of the intersection of SH-66 and John King Boulevard, and take any action necessary.
507		Chairman Chodun asked the applicants to come forward.
508 509 510 511 512 513		David Hughes/Brian Delaney Integrity Group 361 W. Byron Nelson Roanoke, TX 76262
513 514 515 516 517 518 519		The applicants came forward and provided a brief explanation to their request. They are requesting an approval for an amenity center located at 900 John King Blvd. This will be centerpiece as you drive into the active adult community which will have a pool, outdoor area, and other amenities. The applicants then advised the Commission that they were available to answer any questions.
520 521 522		Planning Manager David Gonzales provided a brief explanation to the request. He added that the property does not require any variances to the material requirements of the overlay district.
523 524		Chairman Chodun then brought the item back to the Commission for discussion or review.
525 526 527		There being no further questions Chairman Chodun indicated the case will return to the Commission for action at the next scheduled meeting.
527 528 529		20. Director's Report of post Council meeting outcomes of Planning & Zoning cases.
530 531 532 533		P2019-045: Final Plat for Stone Creek, Phase X Addition [<i>Approved</i>] P2019-045: Final Plat for Breezy Hill, Phase XI Addition [<i>Approved</i>] Z2019-025: Text Amendment to Article IV of the UDC (1 st Reading) [Approved]
534 535		Planning Director, Ryan Miller provided a brief update about the outcome of the above referenced case at the City Council meeting.
536 537	VII.	ADJOURNMENT
538 539 540 541		Chairman Chodun adjourned the meeting at 7:29 p.m.
542		PASSED AND APPROVED BY THE PLANNING & ZONING COMMISSION OF THE CITY OF
543		ROCKWALL, Texas, this day of, 2019.
544 545 546 547 548 549		Eric Chodun, Chairman
549 550 551		
552 553		Angelica Gamez, Planning Coordinator



CITY OF ROCKWALL

PLANNING AND ZONING COMMISSION CASE MEMO

PLANNING AND ZONING DEPARTMENT 385 S. GOLIAD STREET • ROCKWALL, TX 75087 PHONE: (972) 771-7745 • EMAIL: PLANNING@ROCKWALL.COM

TO:	Planning and Zoning Commission
DATE:	January 14, 2020
APPLICANT:	Adam Buczek; Windsor Homes Cumberland, LLC
CASE NUMBER:	P2020-001; Lot 12, Block C, Ridgecrest Addition

SUMMARY

Consider a request by Adam Buczek of Windsor Homes Cumberland, LLC for the approval of a replat for Lot 12, Block C, Ridgecrest Addition, being a 0.503-acre parcel of land identified as Lot 1, Block C, Ridgecrest Addition, City of Rockwall, Rockwall County, Texas, zoned Planned Development District 81 (PD-81) for Single-Family 10 (SF-10) District land uses, addressed as 405 Fox Hollow Drive, and take any action necessary.

PLAT INFORMATION

- ☑ The applicant is requesting the approval of a replat for a 0.503-acre parcel of land (*i.e. Lot 12, Block C, Ridgecrest Addition*) for purpose of incorporating a four (4) foot strip along the eastern property line of Lot 1, Block C into Lot X, Block C. Currently, a structure from the property directly east of the subject property (*i.e. Tract 17, of the E M Elliott Survey, Abstract No. 77*) encroaches into this four (4) strip, and replatting the property will facilitate the construction and sale of a single-family home on the subject property. The remaining four (4) foot strip -- *along with the remainder of Lot X, Block C --* will be dedicated as open space and will be maintained by the Homeowner's Association (HOA).
- On May 16, 2016, the City Council approved Planned Development District 81 (PD-81) [Ordinance No. 16-42] allowing Single-Family 10 (SF-10) District land uses on a 29.541-acre tract of land. Following zoning approval, the City Council approved a preliminary plat [Case No. P2016-029] for 45 single-family residential lots within Planned Development District 81 (PD-81) on June 20, 2016. On November 21, 2016, the City Council approved the final plat [Case No. P2016-045] for 45 single-family residential lots within Planned Development District 81 (PD-81), and which established the Ridgecrest Subdivision.
- ☑ On December 30, 2019, the Planning and Zoning Commission approved a variance request for the subject property (*i.e. 405 Fox Hollow Drive*) allowing a solid wood fence to be established adjacent to open space.
- ☑ The surveyor has completed the majority of the technical revisions requested by staff, and this plat conforming to the requirements for plats as stated in the Subdivision Ordinance in the Municipal Code of Ordinances -- is recommended for conditional approval pending the completion of final technical modifications and submittal requirements.
- ☑ Conditional approval of this plat by the City Council shall constitute approval subject to the conditions stipulated in the *Conditions of Approval* section below.
- ☑ With the exception of the items listed in the *Conditions of Approval* section of this case memo, this plat is in substantial compliance with the requirements of the *Subdivision Ordinance* in the *Municipal Code of Ordinances*.

CONDITIONS OF APPROVAL

If the Planning and Zoning Commission chooses to recommend approval of the replat for *Lot 12, Block C, Ridgecrest Addition,* staff would propose the following conditions of approval:

- (1) All technical comments from the Engineering, Planning and Fire Departments shall be addressed prior to the filing of this plat;
- (2) Any construction resulting from the approval of this plat shall conform to the requirements set forth by the Unified Development Code (UDC), the International Building Code (IBC), the Rockwall Municipal Code of Ordinances, city adopted engineering and fire codes and with all other applicable regulatory requirements administered and/or enforced by the state and federal government.





Planning & Zoning Department 385 S. Goliad Street Rockwall, Texas 75032 (P): (972) 771-7745 (W): www.rockwall.com The City of Rockwall GIS maps are continually under development and therefore subject to change without notice. While we endeavor to provide timely and accurate information, we make no guarantees. The City of Rockwall makes no warranty, express or implied, including warranties of merchantability and fitness for a particular purpose. Use of the information is the sole responsibility of the user.



Rease chark the s	DEVELOPMENT APPLICA City of Rockwall Planning and Zoning Departmen 385 S. Goliad Street Rockwall, Texas 75087	t	PLAN <u>NOTH</u> CITY SIGN DIRE CITY	AFF USE ONLY INNING & ZONING CASE NO. P2020 - 00/ TE: THE APPLICATION IS NOT CONSIDERED ACCEPTED BY THE Y UNTIL THE PLANNING DIRECTOR AND CITY ENGINEER HAVE NED BELOW. ECTOR OF PLANNING: Y ENGINEER:		
 Preliminary Pl Final Plat (\$30) Replat (\$300) Amending or Plat Reinstate Site Plan Applicat Site Plan (\$25) 	5100.00 + \$15.00 Acre) ¹ at (\$200.00 + \$15.00 Acre) ¹ 00.00 + \$20.00 Acre) ¹ 00 + \$20.00 Acre) ¹ Minor Plat (\$150.00) ment Request (\$100.00)	<pre>Zoning Application Fees: [] Zoning Change (\$200.00 + \$15.00 Acre) 1 [] Specific Use Permit (\$200.00 + \$15.00 Acre) 1 [] PD Development Plans (\$200.00 + \$15.00 Acre) 1 Other Application Fees: [] Tree Removal (\$75.00) [] Variance Request (\$100.00) Notes: 1: In determining the fee, please use the exact acreage when multiplying by the per acre amount. For requests on less than one acre, round up to one (1) acre.</pre>				
	DRMATION [PLEASE PRINT]					
Address	405 Fox HOLLOW DRIVE	5				
Subdivision	RIDGECREST			Lot 1 Block C		
General Location	NE CORNER OF Fox HOLL	ON DR	NE	& AIRPOTT ROAD		
	LAN AND PLATTING INFORMATION [PLEAS					
Current Zoning	ORDINANCE 14-42	Curren	t Use	sF		
Proposed Zoning	NO CHANGE - JUST REPLAT	Propose	d Use	NO CHANGE . JUST NEED TO EREASE ASTINUT HOA OPEN SPATE (4-2405)		
Acreage	+1-20,340 SF, or SA Lots [Current]	1	SF	Lots [Proposed] 1SF & 1 HOA		
SITE PLANS AND PLATS: By checking this box you acknowledge that due to the passage of <u>HB3167</u> the City no longer has flexibility with regard to its approval process, and failure to address any of staff's comments by the date provided on the Development Calendar will result in the denial of your case.						
OWNER/APPLICANT/AGENT INFORMATION [PLEASE PRINT/CHECK THE PRIMARY CONTACT/ORIGINAL SIGNATURES ARE REQUIRED]						
	WINDSOR HUMES CUMBERIANS LLC					
	ADAM BUCZEK	Contact Pe				
Address	8214 Westchest Dr., Ste 710	Add	dress			

City, State & Zip	DAILAS, TR 75225	City, State & Zip	
Phone	214-888-8843	Phone	
E-Mail	aburzek@skorhurgemanne com	E-Mail	

31

(dugo)

NOTARY VERIFICATION [REQUIRED]

Before me, the undersigned authority, on this day personally appeared ADAM J. BUCZEK [Owner] the undersigned, who stated the information on this application to be true and certified the following:

day of NECEMBER

Given under my hand and seal of office on this the

Owner's Signature

Notary Public in and for the State of Texas

DEVELOPMENT APPLICATION • CITY OF ROCKWALL • 385 SOUTH GOLIAD STREET • ROCKWALL, TX 75087 • [P] (972) 771-7745 • [F] (972) 771-7727

Shannon Allen My Commission Expires

ID No. 131840132

01/03/2023

My Commission Expires

OWNER'S CERTIFICATE

NOW, THEREFORE, KNOW ALL MEN BY THESE PRESENTS: STATE OF TEXAS COUNTY OF ROCKWALL

We the undersigned owners of the land shown on this plat, and designated herein as the LOT 1 BLOCK C out of RIDGECREST, subdivision to the City of Rockwall, Texas, and whose name is subscribed hereto, hereby dedicate to the use of the public forever all streets, alleys, parks, water courses, drains, easements and public places thereon shown on the purpose and consideration therein expressed. We further certify that all other parties who have a mortgage or lien interest in LOT 1 BLOCK C out of RIDGECREST, subdivision have been notified and signed this plat.

We understand and do hereby reserve the easement strips shown on this plat for the purposes stated and for the mutual use and accommodation of all utilities desiring to use or using same. We also understand the following;

1. No buildings shall be constructed or placed upon, over, or across the utility easements as described herein.

2. Any public utility shall have the right to remove and keep removed all or part of any buildings, fences, trees, shrubs, or other growths or improvements which in any way endanger or interfere with construction, maintenance or efficiency of their respective system on any of these easement strips; and any public utility shall at all times have the right of ingress or egress to, from and upon the said easement strips for purpose of construction, reconstruction, inspecting, patrolling, maintaining, and either adding to or removing all or part of their respective system without the necessity of, at any time, procuring the permission of anyone.

3. The City of Rockwall will not be responsible for any claims of any nature resulting from or occasioned by the establishment of grade of streets in the subdivision.

4. The developer and subdivision engineer shall bear total responsibility for storm drain improvements.

5. The developer shall be responsible for the necessary facilities to provide drainage patterns and drainage controls such that properties within the drainage area are not adversely affected by storm drainage from the development.

6. The detention drainage system is to be maintained, repaired and owned by the subdivision/HOA. The drainage easments shall be maintained, repaired, and replaced to approved plan conditions by the subdivision/HOA.

7. No house dwelling unit, or other structure shall be constructed on any lot in this addition by the owner or any other person until the developer and/or owner has complied with all requirements of the Subdivision Regulations of the City of Rockwall regarding improvements with respect to the entire block on the street or streets on which property abuts, including the actual installation of streets with the required base and paving, curb and gutter, water and sewer, drainage structures, storm structures, storm sewers, and alleys, all according to the specifications of the City of Rockwall; or

Until an escrow deposit, sufficient to pay for the cost of such improvements, as determined by the city's engineer and/or city administrator, computed on a private commercial rate basis, has been made with the city secretary, accompanied by an agreement signed by the developer and/or owner, authorizing the city to make such improvements at prevailing private commercial rates, or have the same made by a contractor and pay for the same out of the escrow deposit, should the developer and/or owner fail or refuse to install the required improvements within the time stated in such written agreement, but in no case shall the City be obligated to make such improvements itself. Such deposit may be used by the owner and/or developer as progress payments as the work progresses in making such improvements by making certified requisitions to the city secretary, supported by evidence of work done; or

Until the developer and/or owner files a corporate surety bond with the city secretary in a sum equal to the cost of such improvements for the designated area, guaranteeing the installation thereof within the time stated in the bond, which time shall be fixed by the city council of the City of Rockwall.

We further acknowledge that the dedications and/or exaction's made herein are proportional to the impact of the Subdivision upon the public services required in order that the development will comport with the present and future growth needs of the City; we, our successors and assigns hereby waive any claim, damage, or cause of action that we may have as a result of the dedication of exactions made herein.

WINDSOR HOMES CUMBERLAND, LLC. a Texas limited liability company

Adam	J.	B	ucz	ek
Author	ize	d	Sig	ner

STATE OF TEXAS COUNTY OF Before me, the undersigned authority, on this day personally appeared ADAM J. BUCZEK known to me to be the person whose name is subscribed to the foregoing instrument, and acknowledged to me that he executed the same for the purpose and consideration therein stated. Given upon my hand and seal of office this <u>d</u>ay of <u>,</u> 2020.

Notary Public in and for the State of Texas My Commission Expires:

NOTE: It shall be the policy of the City of Rockwall to withhold issuing building permits until all streets, water, sewer and storm drainage systems have been accepted by the City. The approval of a plat by the City does not constitute any representation, assurance or guarantee that any building within such plat shall be approved, authorized or permit therefore issued, nor shall such approval constitute any representation, assurance or guarantee by the City of the adequacy and availability for water for personal use and fire protection within such plat, as required under Ordinance 83-54.

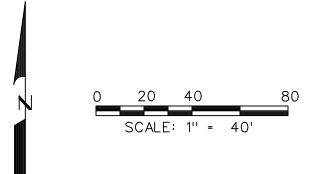
Planning & Zoning Commission

Date

APPROVED

NOTES

- 1. Bearing are referenced to Ridgecrest (Cab. J, Slide 63).
- 2. All lot lines are radial or perpendicular to the street unless otherwise noted by bearing.
- 3. 1/2" iron rods with "CORWIN ENGR. INC." caps set at all boundary corners, block corners, points of curvature, points of tangancy, and angle points in public right-of-way unless otherwise noted.
- 4. No fences or structures allowed in any Drainage Easements.
- 5. H.O.A. to maintain all Drainage Easements.



LEGAL DESCRIPTION

BEING, a tract of land situated in the E.M. Elliott Survey, Abstract No. 77 in Rockwall County, Texas, being all of Lot 1 Block C, out Ridgecrest, an addition to the City of Rockwall, as described in Cabinet J, Slide 63, in the Plat Records of Rockwall County, Texas, being more particularly described as follows:

BEGINNING, at a 1/2 inch iron rod found at the northwest corner of said Lot 1 being in the east line of Fox Hollow Drive (50' R.O.W.);

THENCE, South 88° 50'32" East, along the north line of said Lot 1, for a distance of 180.03 feet, to a 1/2 inch iron rod found at the northeast corner of said Lot 1;

THENCE, South 01° 09'28" West, along the east line of said Lot 1, for a distance of 123.37 feet, to a 1/2 inch iron rod found at the southeast corner of said Ridgecrest, being in the north line of Airport Road;

THENCE, North 87° 46'13" West, along the south line of said Ridgecrest and the north line of said Airport Road, for a distance of 180.06 feet, to a 1/2 inch iron rod found intersection of the east line of said Fox Hollow Drive and the north line of said Airport Road;

THENCE, North 01° 09'28" East, departing said north line and along the east line of said Fox Hollow Drive, for a distance of 120.00 feet, to the POINT OF BEGINNING and containing 0.503 acres of land.

SURVEYOR CERTIFICATE

I, WARREN L. CORWIN, do hereby certify that the plat shown hereon accurately represents the results of an on-the-ground survey made under my direction and supervision and all corners are as shown thereon and there are no encroachments, conflicts, protrusions or visible utilities on the ground except as shown and said plat has been prepared in accordance with the platting rules and regulations of the City Plan Commission of the City of Rockwall, Texas.

DATED the this _____day of _____, 2020.

WARREN L. CORWIN R.P.L.S. No. 4621

THE STATE OF TEXAS COUNTY OF COLLIN

I hereby certify that the above and foregoing plat of an addition to the City of Rockwall, Texas, was approved by the City Council of the City of Rockwall on the_____day of______, 2020.

This approval shall be invalid unless the approved plat for such addition is recorded in the office of the Counrt Clerk of Rockwall, County, Texas, within one hundred eighty (180) days from said date of final approval.

WITNESS OUR HANDS, this day of , 2020. and considerations therein expressed.

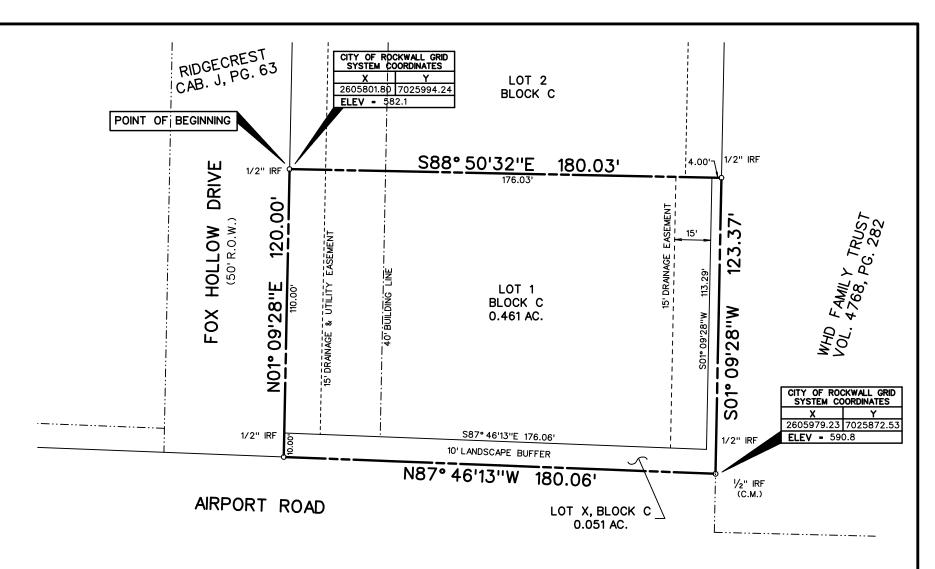
Expires January 27, 2020

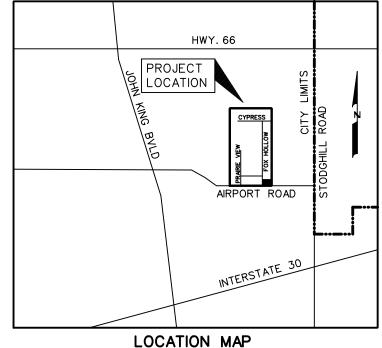
MARIA HALLFORD My Notary ID#126048221

Mayor, City of Rockwall

City Secretary

City Engineer





N.T.S.

THE PURPOSE OF THIS REPLAT IS TO CREATE LOT X, BLOCK C.



BEFORE ME, the undersigned, a Notary Public in and for the State of Texas, on this day personally appeared WARREN L. CORWIN, known to me to be the person whose name is subscribed to the foregoing instrument and acknowledged to me that he executed the same in the capacity therein stated and for the purposes

WITNESS MY HAND AND SEAL OF OFFICE, this the day of , 2020.

Notary Public in and for the State of Texas

FINAL PLAT OF

BLOCK LOT BEING 0.503 ACRES

> BEING A REPLAT LOT 1 BLOCK C

OF RIDGECREST SITUATED IN THE

E.M. ELLIOTT SURVEY, ABSTRACT NO. 77

- IN THE CITY OF ROCKWALL
- ROCKWALL COUNTY, TEXAS PREPARED BY

CORWIN ENGINEERING, INC. 200 W. BELMONT, SUITE E

ALLEN, TEXAS 75013 972-396-1200

OWNER

WINSOR HOMES CUMBERLAND, LLC. 8214 WESTCHESTER DRIVE, SUITE 710 DALLAS, TEXAS 75225

JANUARY 2020 SCALE 1" = 40'



CITY OF ROCKWALL

PLANNING AND ZONING COMMISSION CASE MEMO

PLANNING AND ZONING DEPARTMENT 385 S. GOLIAD STREET • ROCKWALL, TX 75087 PHONE: (972) 771-7745 • EMAIL: PLANNING@ROCKWALL.COM

TO:	Planning and Zoning Commission
DATE:	January 14, 2020
APPLICANT:	Timothy Bates; Plano Marine
CASE NUMBER:	Z2019-026; SUP for Freestanding Commercial Antenna

SUMMARY

Hold a public hearing to discuss and consider a request by Timothy Bates of Plano Marine on behalf of Jason Breland of Suntex Marina Investors, LLC for the approval of a Specific Use Permit (SUP) for an existing marina with boat sales, storage and repair on a 6.282-acre tract of land identified as Tracts 134, 134-14 & 134-15 of the E. Teal Survey, Abstract No. 207, City of Rockwall, Rockwall County, Texas, zoned Agricultural (AG) District, situated within the Lake Ray Hubbard Takeline Overlay (TL OV) District, located at the western terminus of Henry M. Chandlers Drive, and take any action necessary.

BACKGROUND

The subject property, known as Chandlers Landing Marina, is within the city limits of the City of Dallas, but -- per the interlocal agreement with the City of Dallas for regulation of the takeline -- the City of Rockwall is responsible for zoning and enforcement actions in this area. On October 29, 1973, the Chandlers Landing Subdivision was annexed into the City of Rockwall [Ordinance No. 73-43]. Additionally, on November 12, 1973, the City Council adopted an ordinance [i.e. Ordinance No. 73-48], which created Planned Development District 8 (PD-8) for a single-family, multi-family, and non-residential land uses for the Chandlers Landing Subdivision. The Chandlers Landing Marina was included in Planned Development District 8 (PD-8) at the time of adoption. The City's historic zoning map from 1983 indicates this; however, according to the historic zoning map from 1993, the zoning of the subject property was changed from Planned Development District 8 (PD-8) to Agricultural (AG) District. Staff has been unable to locate the ordinance making this change, but based on the City's current zoning map this designation has not changed. It should be noted that the Agricultural (AG) District is one of the most restrictive zoning districts with regard to development requirements, and is typically used as an interim designation for properties that are newly annexed into the City until they can be zoned to conform with the Future Land Use Map. In this case, since the subject property is located within the takeline there is no future land use designation other than Parks and Open Space for properties in the takeline.

On April 2, 1984, the City Council amended Ordinance No. 73-48 [i.e. Planned Development District No. 8 (PD-8)] and granted a Conditional Use Permit (CUP) [*i.e.* Ordinance No. 84-19] that would allow for a dry storage and parking areas for the marina. On December 21, 1998, the City Council approved a motion for the approval of an Interlocal Agreement with the City of Dallas for the Chandlers Landing Marina. This agreement was executed on January 22, 2001. The term of the agreement is for 40 years from the date of execution and is scheduled to expire on January 21, 2041 unless extended by both municipalities. On November 4, 2002, the City Council amended the Conditional Use Permit (CUP) [Ordinance No. 84-19] for the marina to limit the dry storage area, boat sales area, parking of boats awaiting repair, and for the parking of vehicles (RV's), and the storage of RV's within the dry storage area. In August of 2019, residents of the Chandlers Landing Subdivision reported to the Neighborhood Improvement Services (NIS) Department that the wood fence enclosing the outside storage area for boats awaiting repair had been removed from the property. This fence is required to be in place to screen the activities associated with the repair facility. Staff contacted the applicant to discuss the violation and

the remedies associated with the screening of the repair area. In response to this conversation, the applicant is proposing to supersede the Conditional Use Permit (CUP) and request a Specific Use Permit (SUP) to bring the proposed activities into compliance with the City's codes.

<u>PURPOSE</u>

The applicant is requesting approval of a Specific Use Permit (SUP) that would supersede the existing Conditional Use Permit [*i.e. Ordinance No. 02-50*], and would re-establish a screening fence for the repair facility as depicted on the concept plan in the attached the SUP draft ordinance under *Exhibit 'B'*. Additionally, the SUP is removing the provisions contained in the current CUP with regard to parking and/or storage of recreational vehicles (RV's) on the subject property, and establishing defined area's for boat sales and dry storage.

ADJACENT LAND USES AND ACCESS

The subject property is located within the city limits of the City of Dallas and is situated at the western terminus of Henry M. Chandlers Drive, adjacent the Chandlers Landing Subdivision. The land uses adjacent to the subject property are as follows:

- <u>North</u>: Directly north of the subject property is the Chandlers Landing Subdivision. The subdivision is primarily a multi-phase residential development containing single-family and multi-family land uses and zoned Planned Development 8 District (PD-8).
- <u>South</u>: Directly south of the subject property is the Chandlers Landing Subdivision, which is primarily a multi-phase residential development containing single-family and multi-family land uses. This area contains the bulk of the multi-family residential housing known as the Spyglass Hill Addition. Additionally, there are two (2) vacant tracts of land totaling 6.88-acres (*i.e. Lot 4, Block A, Spyglass Hill #4 Addition & Tract 134-12, of the E. Teal Survey, Abstract No. 207*)that are zoned Planned Development 8 District (PD-8) for single-family zero-lot-line land uses.
- *East.* Directly east of the subject property is the Chandlers Landing Subdivision. The subdivision is primarily a multi-phase residential development containing single-family and multi-family land uses and zoned Planned Development 8 District (PD-8).
- <u>*West*</u>: Directly west of the subject property is Lake Ray Hubbard, a recreational lake that is within the city limits of the City of Dallas.

CHARACTERISTICS OF THE REQUEST

The current Conditional Use Permit (CUP) allows for dry storage and boat sales, and limits these to the paved area as depicted in *Exhibit 'B'* of the CUP, which defines the dry storage area, parking area, covered boat dock areas, and the parking of boats waiting repair. The exhibit does not clearly define the area for boat sales, the parking of boats and vehicles awaiting repair, and the parking of Recreation Vehicles (RV's) within the marina; rather, these areas are limited to the paved areas defined in the exhibit. The proposed operational conditions of the draft SUP ordinance will define the areas for storage, vehicle repair, and boat sales. The draft SUP ordinance will also prohibit the working, repairing, or maintenance of boats and vehicles within the marina. Additionally, the draft SUP ordinance will prohibit the parking and/or storage of RV's on the subject property.

CONFORMANCE WITH THE CITY'S CODES

According to Subsection 5.01(B)(2), *Abutting Residential*, of Section 5, *Landscape Standards*, of Article VIII, *Landscape and Fence Standards*, of the Unified Development Code (UDC), "(a) minimum of a 20-foot wide landscape buffer shall be required along the entire length of any non-residential lot that abuts a residentially zoned or used property." This section goes on to say that "(a)ny non-residential parking

area that has a side or rear contiguous to any residentially zoned or used property shall be screened with a masonry fence a minimum of six (6) feet in height with canopy trees planted on 20-foot centers. As an alternative, the Planning and Zoning Commission may approve an alternative screening method that incorporates a wrought iron fence and three (3) tiered screening (i.e. [1] small to mid-sized shrubs, large shrubs or accent trees, and canopy trees or [2] evergreen trees and canopy trees) along the entire length of the adjacency." In this case, the applicant is proposing a six (6) foot masonry screening wall for the existing overnight storage area associated with the repair facility. This masonry screening wall is in replacement of the existing wood fence that was removed from the property by the applicant. It should be noted that a portion of the screening fence will be constructed of a decorative wrought iron fence with these areas being screened by the area dedicated for boat sales and display; however, the applicant has stated that the outside sale/display boats will be moved into the storage area at night. The applicant has indicated to staff that outside sales/display of boats is not currently being done on the property, but they would like the ability to do this in the future. Staff should also point out that landscaping is not proposed in conjunction with the proposed screening wall due to the existing concrete on the property. Originally, staff had suggested that landscape screening could be added along the eastern property boundary that abuts the residentially zoned properties, but representatives from the Chandlers Landing Community indicated to staff that this was not a favorable solution. The representatives indicated that the properties that share a common boundary with the marina preferred that landscape screening not be provided. Although this request appears not to conform to the requirements of the Unified Development Code (UDC), the Specific Use Permit allows the City Council the discretion to approve this condition, pending a recommendation from the Planning and Zoning Commission.

STAFF ANALYSIS

Staff should note that the applicant's request does not change the activities that are currently being preformed on the site; however, it does [1] remove the recreational vehicle parking from the permitted uses on the property, [2] allow for future boat sales/display, and [3] upgrade the screening of the boat storage area from a wood fence to a masonry fence. It should be noted that the applicant has stated to staff an intent to cover the boat storage area with a canopy and currently has a building permit submitted to do so, but that this would be permitted under the current set of requirements that regulate the property. In reviewing this request, the Planning and Zoning Commission and City Council retain discretion with regard to the proposed land uses, screening, and arrangement of land uses on the site; however, the approval (or denial of this ordinance) would only have a minimal impact of current activities due to the current Conditional Use Permit (CUP).

NOTIFICATIONS

On December 27, 2019, staff notified 173 property owners and occupants within 500-feet of the subject property. Staff also notified the Chandler's Landing, the Cabana's at Chandler's Landing, Match Point Townhomes, and the Spyglass Homeowners Association (HOA's), which are the only HOA/Neighborhood Associations within 1,500-feet of the subject property participating in the Neighborhood Notification Program. At the time this report was written, staff had received two (2) notices in opposition, one (1) email in opposition, and one (1) notice in favor of the applicant's request.

CONDITIONS OF APPROVAL

If the Planning and Zoning Commission chooses to recommend approval of the applicant's request, then staff would propose the following conditions of approval:

- (1) The applicant shall be responsible for maintaining compliance with the operational conditions contained in the SUP ordinance and which are detailed as follows:
 - (a) The subject property shall generally conform to the *Concept Plan* depicted in *Exhibit 'B'* of the draft ordinance; and,

- (b) The operation of boat sales and display shall be limited to the areas identified for boat sales as depicted on the *Concept Plan* in *Exhibit 'B'* of the draft ordinance; and,
- (c) Storage shall generally be limited to the areas depicted as *Overnight Storage* and *Overflow Overnight Storage* on the Concept Plan in *Exhibit 'B'* of the draft ordinance; and,
- (d) The Prep Area depicted in the Concept Plan depicted in Exhibit 'B' of this ordinance shall be limited to being used as a staging area for the repair or maintenance of boats, and storage in these areas shall be limited to a maximum of 72-hours. The working, repairing, or maintenance of any boat or vehicle shall be prohibited outside of this area; and,
- (e) The outside storage of equipment, parts and/or inventory is prohibited within the *subject property* unless specifically permitted in the above operational conditions; and,
- (f) The parking and/or storage of Recreational Vehicles (RV) within the *subject property* shall be prohibited.
- (2) Any construction resulting from the approval of this zoning change shall conform to the requirements set forth by the Unified Development Code (UDC), the International Building Code (IBC), the Rockwall Municipal Code of Ordinances, city adopted engineering and fire codes and with all other applicable regulatory requirements administered and/or enforced by the state and federal government.



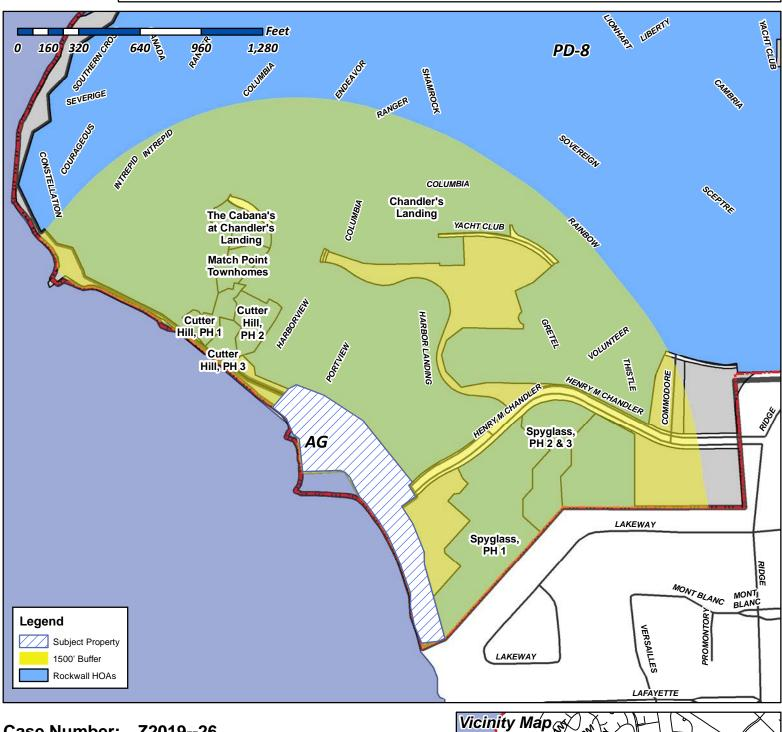


Planning & Zoning Department 385 S. Goliad Street Rockwall, Texas 75032 (P): (972) 771-7745 (W): www.rockwall.com The City of Rockwall GIS maps are continually under development and therefore subject to change without notice. While we endeavor to provide timely and accurate information, we make no guarantees. The City of Rockwall makes no warranty, express or implied, including warranties of merchantability and fitness for a particular purpose. Use of the information is the sole responsibility of the user.



Planning & Zoning Department 385 S. Goliad Street Rockwall, Texas 75087 (P): (972) 771-7745 (W): www.rockwall.com The City of Rockwall GIS maps are continually under development and therefore subject to change without notice. While we endeavor to provide timely and accurate information, we make no guarantees. The City of Rockwall makes no warranty, express or implied, including warranties of merchantability and fitness for a particular purpose. Use of the information is the sole responsibility of the user.





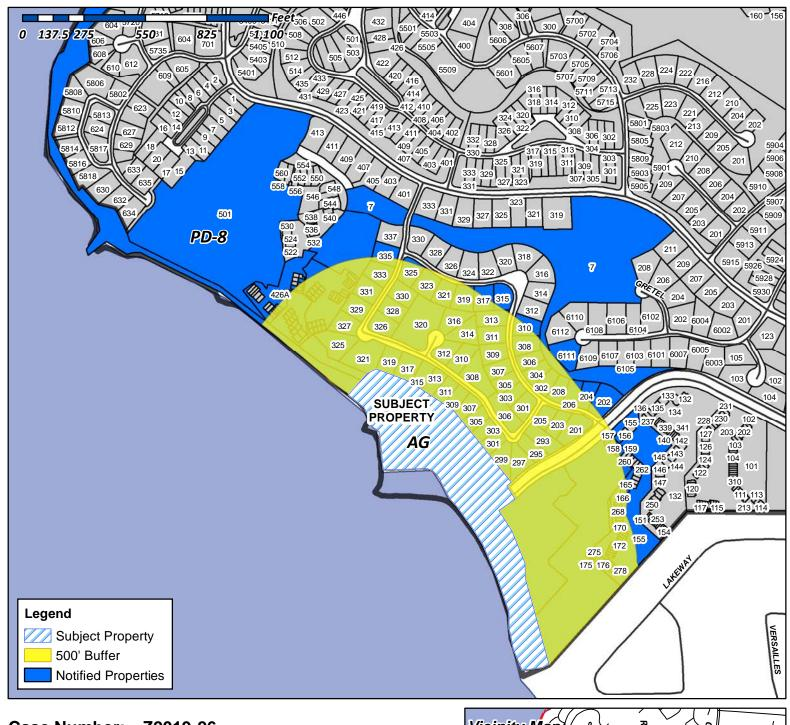
Case Number:Z2019--26Case Name:Chandler's Landing MarinaCase Type:ZoningZoning:Agricultural (AG) DistrictCase Address:Chandler's Landing Marina



Date Created: 12/17/2019 For Questions on this Case Call (972) 771-7745

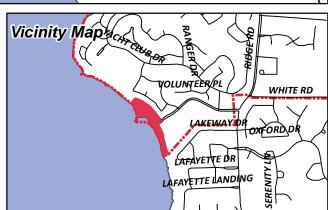
Planning & Zoning Department 385 S. Goliad Street Rockwall, Texas 75087 (P): (972) 771-7745 (W): www.rockwall.com The City of Rockwall GIS maps are continually under development and therefore subject to change without notice. While we endeavor to provide timely and accurate information, we make no guarantees. The City of Rockwall makes no warranty, express or implied, including warranties of merchantability and fitness for a particular purpose. Use of the information is the sole responsibility of the user.





Case Number:Z2019-26Case Name:Chandler's Landing MarinaCase Type:ZoningZoning:Agricultural (AG) DistrictCase Address:Chandler's Landing Marina

Date Created: 12/17/2019 For Questions on this Case Call (972) 771-7745



VOLKMAN DOLORES

10057 SURREY OAKS DR DALLAS, TX 75229

CROUCH FAMILY LIVING TRUST JERROLD F AND KATHLEEN A CROUCH TRUSTEES 134 HENRY M. CHANDLER DR. ROCKWALL, TX 75032

THE POTTS-REAGIN HOUSE LLC

1460 E MAIN ST BARTOW, FL 33830

CURRENT RESIDENT

157 HENRY M CHANDLER ROCKWALL, TX 75032

LASHLEE MARJORIE M

165 HENRY M CHANDLER DR ROCKWALL, TX 75032

CURRENT RESIDENT

168 HENRY M CHANDLER ROCKWALL, TX 75032

CURRENT RESIDENT

170 HENRY M CHANDLER ROCKWALL, TX 75032

CURRENT RESIDENT

172 HENRY M CHANDLER ROCKWALL, TX 75032

CURRENT RESIDENT

174 HENRY M CHANDLER ROCKWALL, TX 75032

CURRENT RESIDENT

177 HENRY M CHANDLER ROCKWALL, TX 75032

GARDNER DAVID L REV LIV TR

1105 51ST ST W BRADENTON, FL 34209

BOHORQUEZ DAVID

1397 GLENWICK DRIVE ROCKWALL, TX 75032

PARNES ALEXANDRA

15 KESTREL CT ROCKWALL, TX 75032

CURRENT RESIDENT

158 HENRY M CHANDLER ROCKWALL, TX 75032

CURRENT RESIDENT

166 HENRY M CHANDLER ROCKWALL, TX 75032

SKR INVESTMENTS

1682 CHOTEAU CIR GRAPEVINE, TX 76051

D'ALISO CHRISTOPHER J

1701 HICKORY CHASE CIR KELLER, TX 76248

CLARK JASON

173 HENRY M CHANDLER DRIVE ROCKWALL, TX 75032

CURRENT RESIDENT

175 HENRY M CHANDLER ROCKWALL, TX 75032

CURRENT RESIDENT

178 HENRY M CHANDLER ROCKWALL, TX 75032 WEBSTER PROPERTIES LTD

115 DEFENDER C ROCKWALL, TX 75032

SOON HERALD

14300 CERVANTES AVE GERMANTOWN, MD 20874

CURRENT RESIDENT

155 HENRY M CHANDLER DR ROCKWALL, TX 75032

RICKLEFS MARY E

159 HENRY M CHANDLER DR ROCKWALL, TX 75032

MCHALE JOHN D JR

167 HENRY M CHANDLER ROCKWALL, TX 75032

CURRENT RESIDENT

169 HENRY M CHANDLER ROCKWALL, TX 75032

CURRENT RESIDENT

171 HENRY M CHANDLER ROCKWALL, TX 75032

RAY HUBBARD SMI JV LLC

17330 PRESTON ROAD SUITE 220A DALLAS, TX 75252

CURRENT RESIDENT

176 HENRY M CHANDLER ROCKWALL, TX 75032

SLATE CRAIG M & TANYA

185 S AVENIDA DEL SEMBRADOR TUSCON, AZ 85745

SLATE CRAIG AND TANYA

185 S AVENIDA DEL SEMBRADOR TUSCAN, AZ 85745

DINKLANG ARTURO A

1923 NORTH FLOYD RD RICHARDSON, TX 75080

WILSON SEAN

202 HARBOR LANDING DR ROCKWALL, TX 75032

BERNAL LIBIA AMAYA AND CARLOS AUGUSTO MOSQUERA 204 HARBOR LANDING ROCKWALL, TX 75032

MORRISON CAMERON AND DANIELLE

208 HARBOR LANDING DRIVE ROCKWALL, TX 75032

CURRENT RESIDENT

259 HENRY M CHANDLER ROCKWALL, TX 75032

CURRENT RESIDENT

269 HENRY M CHANDLER ROCKWALL, TX 75032

CURRENT RESIDENT

272 HENRY M CHANDLER ROCKWALL, TX 75032

CURRENT RESIDENT

274 HENRY M CHANDLER ROCKWALL, TX 75032

CURRENT RESIDENT

277 HENRY M CHANDLER ROCKWALL, TX 75032

PONDER KENNETH & ELMA

1850 ASHBOURNE DR ROCKWALL, TX 75087

SIDDIQI NAVEED & TAMARA ABDUL WAHAB

194 BURNS ST FOREST HILLS, NY 11375

LAZYDALE PARTNERS LLP

202 N SAN JACINTO ROCKWALL, TX 75087

CURRENT RESIDENT

205 HARBOR LANDING ROCKWALL, TX 75032

SARA M FRANKEL TRUST SARA M FRANKEL - TRUSTEE 2366 FAYETTEVILLE AVE HENDERSON, NV 89052

CURRENT RESIDENT

267 HENRY M CHANDLER ROCKWALL, TX 75032

CURRENT RESIDENT

270 HENRY M CHANDLER ROCKWALL, TX 75032

CROMEENS SHAN

2720 EGANRIDGE LN ROCKWALL, TX 75087

MASON JANIS E

275 HENRY M CHANDLER DR UNIT 3 ROCKWALL, TX 75032

CURRENT RESIDENT

278 HENRY M CHANDLER ROCKWALL, TX 75032 BALLARD CARLEY E JR & CHLOE

1907 LAKEVIEW DR ROCKWALL, TX 75087

MCKNIGHT MARY D

201 HARBOR LANDING DR ROCKWALL, TX 75032

PETERSON LELAND D & JANET

203 HARBOR LANDING DR ROCKWALL, TX 75032

D'AMBROSIA DEAN AND MUSTAFA OMAR

206 HARBOR LANDING DR ROCKWALL, TX 75032

KIM SEOK H

2516 WOODHAVEN DR FLOWER MOUND, TX 75028

CURRENT RESIDENT

268 HENRY M CHANDLER ROCKWALL, TX 75032

CURRENT RESIDENT

271 HENRY M CHANDLER ROCKWALL, TX 75032

CURRENT RESIDENT

273 HENRY M CHANDLER ROCKWALL, TX 75032

CURRENT RESIDENT

276 HENRY M CHANDLER ROCKWALL, TX 75032

AMERICAN CONDO CORP OF HOUSTON

2807 EASTGROVE LN HOUSTON, TX 77027

BALLARD M WEST & AMANDA B

28106 WHISPERING MAPLE WAY SPRING, TX 77386

CURRENT RESIDENT

297 HABORVIEW ROCKWALL, TX 75032

CURRENT RESIDENT

301 HARBORVIEW ROCKWALL, TX 75032

MUSSER CRAIG AND SHEILA

303 HARBOR LANDING DR ROCKWALL, TX 75032

VINES KENT C AND LINA ZHU

305 HARBOR LANDING DR ROCKWALL, TX 75032

CURRENT RESIDENT

306 HARBORVIEW ROCKWALL, TX 75032

DE LA GARZA DOLLY ANNE

308 HARBOR LANDING DR ROCKWALL, TX 75032

RENTFROW CHRISTOPHER

309 HARBORVIEW DRIVE ROCKWALL, TX 75032

JONES SHERIDAN S

311 COLUMBIA DR ROCKWALL, TX 75032

BARHAM ARTHUR LLOYD JR AND ANITA L

312 PORTVIEW PL ROCKWALL, TX 75032 AMERSON GARY W AND DEBRA J

293 HARBORVIEW DR ROCKWALL, TX 75032

CURRENT RESIDENT

299 HARBORVIEW ROCKWALL, TX 75032

KEITH BENJAMIN AND SHERYL KEITH 3011 BAYSIDE ROCKWALL, TX 75087

CURRENT RESIDENT

303 HARBORVIEW ROCKWALL, TX 75032

CONFIDENTIAL

305 HARBORVIEW DR ROCKWALL, TX 75032

CARRINGTON BRADLEY T AND KARI

307 HARBOR LANDING DR ROCKWALL, TX 75032

CURRENT RESIDENT

308 HARBORVIEW ROCKWALL, TX 75032

LEWIS DENNIS & CLARISSA

310 HARBOR LANDING DR ROCKWALL, TX 75032

WIZMANN ERIC & DALE

311 HARBOR LANDING ROCKWALL, TX 75032

TCHAKAROV SVETLIN G AND ROSSITZA I POPOVA 313 HARBOR LANDING DRIVE ROCKWALL, TX 75032 CURRENT RESIDENT

295 HARBORVIEW ROCKWALL, TX 75032

YANES DAVID AND CHRISTIE MARIE SCRIBNER

301 HARBOR LANDING DR ROCKWALL, TX 75032

GENTLE BILL

302 HARBOR LANDING DR ROCKWALL, TX 75032

CRIDER MICHAEL & LINDA C

304 HARBOR LANDING DR ROCKWALL, TX 75032

CLEATON JERRY LEE

306 HARBOR LANDING DRIVE ROCKWALL, TX 75032

CURRENT RESIDENT

307 HARBORVIEW ROCKWALL, TX 75032

GRIFFIN DAVID L ET UX

309 HARBOR LANDING DR ROCKWALL, TX 75032

CURRENT RESIDENT

310 HARBORVIEW ROCKWALL, TX 75032

RECINOS ARNOLDO AND RUTH LIMA

311 HARBORVIEW DR ROCKWALL, TX 75032

MASSEY MICHAEL J AND CHERYL R

313 HARBORVIEW DR HEATH, TX 75032

PENCE DENNIS AND DIANNA

314 PORTVIEW PL ROCKWALL, TX 75032

COFFEY JAMES & DEBORAH

316 PORTVIEW PL ROCKWALL, TX 75032

CURRENT RESIDENT

317 HARBORVIEW ROCKWALL, TX 75032

POTTS JASON AND ANNA

320 PORTVIEW PLACE ROCKWALL, TX 75032

IMRIE DONALD M & CHERYL K

323 HARBOR LANDING DR ROCKWALL, TX 75032

SIVILS LINDA LUDDEN

325 YACHT CLUB DR ROCKWALL, TX 75032

CURRENT RESIDENT

328 HARBORVIEW ROCKWALL, TX 75032

MARTIN SERGIO ROBLEDO AND ANDRESSA HENDLER

> 330 HARBORVIEW DR ROCKWALL, TX 75032

MANASCO MARTIN E AND LISA M

335 HARBORVIEW DR ROCKWALL, TX 75032

KLINE LINDA ANN MULLANE

3543 VANCOUVER DRIVE DALLAS, TX 75229 THOMPSON JIM B AND LEIGH A

315 HARBOR LANDING DRIVE ROCKWALL, TX 75032

COFFEY JAMES & DEBORAH

316 PORTVIEW PL ROCKWALL, TX 75032

REYNOLDS MARVIN C JR & CLARE D

319 HARBOR LANDING DR ROCKWALL, TX 75032

LINNSTAEDTER RANDALL AND KIMBERLY

321 HARBOR LANDING DR ROCKWALL, TX 75032

GRAY RUSSELL LEE

325 HARBOR LANDING DR ROCKWALL, TX 75032

CURRENT RESIDENT

326 HARBORVIEW ROCKWALL, TX 75032

CURRENT RESIDENT

329 HARBORVIEW ROCKWALL, TX 75032

MERCKLING BRYAN S AND STACY D

331 HARBORVIEW DR ROCKWALL, TX 75032

CAMACHO MARC AND JARITA

3409 BERMUDA DR ROWLETT, TX 75088

CURRENT RESIDENT

371 HENRY M CHANDLER ROCKWALL, TX 75032 ROSS THOMAS AND VICKIE

315 HARBORVIEW DR ROCKWALL, TX 75032

HENDRICKSON PATSY A

317 HARBOR LANDING DR ROCKWALL, TX 75032

SELF SCOTT & JANET

319 HARBORVIEW DR ROCKWALL, TX 75032

CURRENT RESIDENT

321 HARBORVIEW ROCKWALL, TX 75032

CULLEN GREGORY L & JEAN C

325 HARBORVIEW DR ROCKWALL, TX 75032

WAGONER SHANNON AND JAMES

327 HARBORVIEW DR ROCKWALL, TX 75032

BOOKHOUT KATHRYN COURTS

329 YACHT CLUB DR ROCKWALL, TX 75032

VOSPER ALAN AND SHIRLEY

333 HARBORVIEW ROCKWALL, TX 75032

MOHAN KENNETH

3415 WATERVIEW TRL ROCKWALL, TX 75087

CURRENT RESIDENT

372 HENRY M CHANDLER ROCKWALL, TX 75032

CURRENT RESIDENT

373 HENRY M CHANDLER ROCKWALL, TX 75032

MALLARD DAVID S & SHERRY A

407 COLUMBIA DR ROCKWALL, TX 75032

CONINE CHRISTOPHER T

426 YACHT CLUB DR UNIT B ROCKWALL, TX 75032

WRIGHT RHONDA

428C YACHT CLUB DR ROCKWALL, TX 75032

HALL DEREK

436C YACHT CLUB DRIVE ROCKWALL, TX 75032

BRUNS BEVERLY LYNN

440B YACHT CLUB DR ROCKWALL, TX 75032

RUNYON FLOYD D AND DANA

450 YACHT CLUB DRIVE UNIT # A ROCKWALL, TX 75032

POWELL COQUEACE

454 S YACHT CLUB DRIVE A ROCKWALL, TX 75032

GREEN JOHN W JR

458 YACHT CLUB DR APT A ROCKWALL, TX 75032

CURRENT RESIDENT

501 YACHT CLUB ROCKWALL, TX 75032 CURRENT RESIDENT

374 HENRY M CHANDLER ROCKWALL, TX 75032

MCKAY WILLIAM R & LINDA S

4109 DESERT GARDEN DR PLANO, TX 75093

FORSYTHE LESLEY K AND PETER J HOLLY 426 YACHT CLUB DRIVE #H ROCKWALL, TX 75032

BECK JOAN K

436 YACHT CLUB DR APT A ROCKWALL, TX 75032

JOHNSTON CAROL RUTH

438 YACHT CLUB #E ROCKWALL, TX 75032

VREELAND DENISE AND DAN CALNON 442 YACHT CLUB DRIVE #B ROCKWALL, TX 75032

HARRIS CHAD M

452 YACHT CLUB DRIVE A ROCKWALL, TX 75032

MCCALISTER SHAWN D & RUSS W WILLIAMSON & ELIZABETH R WILLIAMSON 456A YACHT CLUB DR ROCKWALL, TX 75032

ROCKWALL MARINA DEVELOPMENT LLC

4701 COPPER MOUNTAIN LANE RICHARDSON, TX 75082

BARBEE NATHAN DAVID

517 SKELTON ST ROYSE CITY, TX 75189 CENSULLO TERESA ANN

405 COLUMBIA DR ROCKWALL, TX 75032

STENBERG BARBARA JANE

426 YACHT CLUB DR APT C ROCKWALL, TX 75032

CURRENT RESIDENT

426A YACHT CLUB DR ROCKWALL, TX 75032

DAVIS KERRI

436 YACHT CLUB DR #G ROCKWALL, TX 75032

PATRICK ASHLEY NICOLE

438 YACHT CLUB DR #G ROCKWALL, TX 75032

CARRIGAN DOROTHY

450 YACHT CLUB DR APT B ROCKWALL, TX 75032

POWELL COQUEACE

454 S YACHT CLUB DRIVE A ROCKWALL, TX 75032

KNEEDLER BRADLEY HARRISON

456C YACHT CLUB DRIVE UNIT 302 ROCKWALL, TX 75032

TUCKER JOHN

4748 SECRET CV ROCKWALL, TX 75032

HAMMOND HUDDLE LIVING TRUST EUGENE WESLEY HUDDLE AND JANE HAMMOND TRUSTEES 519 E I-30 #704 ROCKWALL, TX 75087

HAMMOND JANE AND EUGENE WESLEY HUDDLE 519 E INTERSTATE 30 #704 ROCKWALL, TX 75087

DONNELLY PAUL F AND KRISTIN KOPPS

54 SHADY DALE LANE ROCKWALL, TX 75032

MARTIN LAKESHORE PROPERTIES LLC

5601 RANGER DR ROCKWALL, TX 75032

MEYERS GARY J

617 DOVE HILL CIRCLE HEATH, TX 75032

VELASCO ALEJANDRO PORTOCARRERO AND STEPHANIE G ARAMAYO 7205 STONE MEADOW CIR ROWLETT, TX 75088

ARMSTRONG JOHN D

804 EAGLE PASS HEATH, TX 75032

ROCKWALL HOMES LLC C/O SAUNDRA HOLLAND 909 CULLINS RD ROCKWALL, TX 75032

LUCIA LODEMA S TRUSTEE LUCIA REVOCABLE INTER-VIVOS TRUST PO BOX 1600 ROCKWALL, TX 75087

HARMON H VICTOR ETUX

519 E INTERSTATE 30 PMB 212 ROCKWALL, TX 75087

GILL ATLANTA PROPERTIES LLC

545 KIRNWOOD DRIVE DALLAS, TX 75232

MOVE IN & ON LLC

609 BELHAVEN DR ALLEN, TX 75013

CONSOLIDATED SYSTEMS INC

6220 GASTON AVE STE 700 DALLAS, TX 75214

783 17TH AVE SAN FRANCISCO, CA 94121

SRP SUB LLC

8665 EAST HARTFORD DRIVE SUITE 200 SCOTTSDALE, AZ 85255

SELF BILLY & KATIE

C/O PRO SOAP 1830 E I30 ROCKWALL, TX 75087

CHANDLERS LANDING COMMUNITY ASSOC

PO BOX 638 ROCKWALL, TX 75087

COWAN AMY DAVID SPOENEMAN 5203 SCARBOROUGH LN DALLAS, TX 75287

MCCLOY STEPHANIE JOAN

5575 CANADA CT ROCKWALL, TX 75032

BROWN BRYAN K

6111 VOLUNTEER PL ROCKWALL, TX 75032

CURRENT RESIDENT

7 GREENBELT ROCKWALL, TX 75032

PROSEK SHERI

803 VILLAGE GREEN DR ROCKWALL, TX 75087

KAPRANTZAS ENTERPRISES LLC

904 E DAVIS ST. 400 MESQUITE, TX 75149

VIERLING DENNIS A & LISA F

PO BOX 1506 ROCKWALL, TX 75087

OYHARCABAL HENRY A

Gonzales, David

From: Sent: To: Subject: Mike Owens Wednesday, January 8, 2020 8:06 PM Gonzales, David Zoning change

I am strongly opposed to the zoning change at Chandler's Marina. I believe it would an increase in traffic and obscure the view of the lake. Please do not go through with this change.

Thank You Michael Owens 323 Valiant Dr. Chandler's Landing 214-649-8743

Sent from my iPhone

CAUTION: This email originated from outside of the organization. Do not click links or open attachments unless you recognize the sender and know the content is safe.



To Whom It May Concern:

You are hereby notified that the City of Rockwall Planning and Zoning Commission and City Council will consider the following application:

Case No. Z2019-026: Chandler's Landing Marina

Hold a public hearing to discuss and consider a request by Timothy Batis of Plano Marine on behalf of Jason Breland of Suntex Marina Investors, LLC for the approval of a Specific Use Permit (SUP) for an existing marina with boat sales, storage and repair on a 6.282-acre tract of land identified as Tracts 134, 134-14 & 134-15 of the E. Teal Survey, Abstract No. 207, City of Rockwall, Rockwall County, Texas, zoned Agricultural (AG) District, situated within the Lake Ray Hubbard Takeline Overlay (TL OV) District, located at the western terminus of Henry M. Chandlers Drive, and take any action necessary.

For the purpose of considering the effects of such a request, the Planning and Zoning Commission will hold a public hearing on **Tuesday**, **1/14/2020** at **6:00 p.m.**, and the City Council will hold a public hearing on **Tuesday**, **1/21/2020** at **6:00 p.m.** These hearings will be held in the City Council Chambers at City Hall, 385 S. Goliad Street.

As an interested property owner, you are invited to attend these meetings. If you prefer to express your thoughts in writing please return the form to:

David Gonzales Rockwall Planning and Zoning Dept. 385 S. Goliad Street Rockwall, TX 75087

You may also email your comments to the Planning Department at planning@rockwall.com. If you choose to email the Planning Department please include your name and address for identification purposes.

Your comments must be received by 1/21/2020 to ensure they are included in the information provided to the City Council.

Sincerely,

Ryan Miller, AICP Director of Planning & Zoning



MORE INFORMATION ON THIS CASE CAN BE FOUND ON THE CITY'S WEBSITE: HTTPS://SITES.GOOGLE.COM/SITE/ROCKWALLPLANNING/DEVELOPMENT/DEVELOPMENT-CASES

PLEASE RETURN THE BELOW FORM

Case No. Z2019-026: Chandler's Landing Marina

Please place a check mark on the appropriate line below:

I am in favor of the request for the reasons listed below.

VI am opposed to the request for the reasons listed below.

AS We sit here now, the MANY HUGE Boats that PLANO MARINE has parked in the lot have blacked our lake views we All paid a premium for lots to have a lake view, not to look at a boat sales yarp. Plus, increased traffic, lights in the parking lot, # Name: GARY & DEBRA AMERSON all that comes with Address: 293 HARBORVIEW DR. ROCKWARE vetuil Plense Lotz

Tex. Loc. Gov. Code, Sec. 211.006 (d) If a proposed change to a regulation or boundary is protested in accordance with this subsection, the proposed change must receive, in order to take effect, the affirmative vote of at least three-fourths of all members of the governing body. The protest must be written and signed by the owners of at least 20 percent of either: (1) the area of the lots or land covered by the proposed change; or (2) the area of the lots or land immediately adjoining the area covered by the proposed change and extending 200 feet from that area.

PLEASE RETURN THE BELOW FORM

Case No. Z2019-026: Chandler's Landing Marina
Please place a check mark on the appropriate line below:
I am in favor of the request for the reasons listed below.
I am opposed to the request for the reasons listed below.



VER / USA

We bought our homes for the view. The marine repair shop has notatived City entinance since they have been openating. Please enterce the codes and protection build the face and potall board & equipment behird themeters Name: Trey & Jane Chaney Address: 305 Harborview Drive Doctored TO 75037

Tex. Loc. Gov. Code, Sec. 211.006 (d) If a proposed change to a regulation or boundary is protested in accordance with this subsection, the proposed change must receive, in order to take effect, the affirmative vote of at least three-fourths of all members of the governing body. The protest must be written and signed by the owners of at least 20 percent of either: (1) the area of the lots or land covered by the proposed change; or (2) the area of the lots or land immediately adjoining the area covered by the proposed change and extending 200 feet from that area.

Notice of Public Hearing • City of Rockwall • 385 South Goliad Street • Rockwall, TX 75087 • [P] (972) 771-7745 • [F] (972) 771-7748

Case No. Z2019-026: Chandler's Landing Marina Please place a check mark on the appropriate line below: I am in favor of the request for the reasons listed below. I am opposed to the request for the reasons listed below.

NO LANDSCAPING NO STORAGE STRUCTURES



Billy Self 3211 HARBORVIEN DR.

Tex. Loc. Gov. Code, Sec. 211.006 (d) If a proposed change to a regulation or boundary is protested in accordance with this subsection, the proposed change must receive, in order to take effect, the affirmative vote of at least three-fourths of all members of the governing body. The protest must be written and signed by the owners of at least 20 percent of either: (1) the area of the lots or land covered by the proposed change; or (2) the area of the lots or land immediately adjoining the area covered by the proposed change and extending 200 feet from that area.

Notice of Public Hearing • City of Rockwall • 385 South Goliad Street • Rockwall, TX 75087 • [P] (972) 771-7745 • [F] (972) 771-7745





	DEVELOPMENT APPLICA City of Rockwall Planning and Zoning Departmen 385 S. Goliad Street Rockwall, Texas 75087		STAFF USE ONI PLANNING & ZOI G CASE NO. ZZOIG- 02:0, <u>NOTE:</u> THE APPLICATION IS NOT CONSIDERED ACCEPTED BY THE CITY UNTIL THE PLANNING DIRECTOR AND CITY ENGINEER HAVE SIGNED BELOW. DIRECTOR OF PLANNING: CITY ENGINEER:
Platting Application [] Master Plat (\$1 [] Preliminary Plat [] Final Plat (\$300.00 [] Replat (\$300.00 [] Amending or M [] Plat Reinstaten Site Plan Application [] Site Plan (\$250	100.00 + \$15.00 Acre) ¹ at (\$200.00 + \$15.00 Acre) ¹ 0.00 + \$20.00 Acre) ¹ 0 + \$20.00 Acre) ¹ 0 inor Plat (\$150.00) nent Request (\$100.00) on Fees: .00 + \$20.00 Acre) ¹	Zoning Z [] Zoni [X] Spec [] PD D Other A [] Tree [] Varia Notes:	quest [SELECT ONLY ONE BOX]: g Application Fees: ning Change (\$200.00 + \$15.00 Acre) ¹ ecific Use Permit (\$200.00 + \$15.00 Acre) ¹ Development Plans (\$200.00 + \$15.00 Acre) ¹ Application Fees: ee Removal (\$75.00) riance Request (\$100.00) termining the fee, please use the exact acreage when multiplying by the
[] Amended Site I	Plan/Elevations/Landscaping Plan (\$100.00)	per acre a	e amount. For requests on less than one acre, round up to one (1) acre.
PROPERTY INFO Address Subdivision General Location	RMATION [PLEASE PRINT] I Harbor View Dr Chandlers landing		Lot Block
ZONING, SITE PL	AN AND PLATTING INFORMATION [PLEAS	E PRINT]	
Current Zoning		Current	nt Use
Proposed Zoning		Proposed	ed Use
Acreage	Lots [Current]		Lots [Proposed]
[] <u>SITE PLANS AND</u>	PLATS: By checking this box you acknowledge that due to	the passage of	of <u>HB3167</u> the City no longer has flexibility with regard to its approved
	re to address any of staff's comments by the date provided or ANT/AGENT INFORMATION [PLEASE PRINT/CI		
[] Owner	Jason Bratand Suntax Marine		2
Contact Person	Jasen Breland Javesta	Contact Per	erson Timothy Bates
Address	1 Horberview Dr	Add	ddress 1105 Ave K
			Plano Tx 75074
City, State & Zip	Rockmenll, Tx 75032	City, State &	the second se
Phone	872.771.8868	Ph	Phone 972-423 3134
E-Mail	jbrehand @ sunter.com	E-I	-Mail Tim Bates @ plano marine.com
this application to be true	e and certified the following.	S. Bre	eland[Owner] the undersigned, who stated the information of
that the City of Rockwall	(i.e. "City") is authorized and permitted to provide informa	tion contained	perein is true and correct; and the application fee of $5 - 29 - 30$, to $10 - 20 - 10 - 10$. By signing this application, I agree it within this application to the public. The City is also authorized and it is such reproduction is associated or in response to a request for public.
• • • • • • • • • • • • • • • • • • •	d seal of office on this the 13th day of Decem	ber, 20 19	
Notary Public in a	Owner's Signature	1	TANYA BUEHLER Notary Public, State of Texas Comm, Expires 02-02-2021
	Sauge Ster		

DEVELOPMENT APPLICATION • CITY OF ROCKWALL • 385 SOUTH GOLIAD STREET • ROCKWALL, TX 75087 • [P] (972) 771-7745 • [F] (972) 771-7727

CITY OF ROCKWALL

ORDINANCE NO. 02-50

AN ORDINANCE OF THE CITY OF ROCKWALL, TEXAS, AMENDING THE COMPREHENSIVE ZONING ORDINANCE OF THE CITY OF ROCKWALL AND AMENDING ORDINANCE NO. 84-19, AS PREVIOULSY AMENDED, AS IT RELATES TO PLANNED DEVELOPMENT DISTRICT NO. 8, SO AS TO GRANT A CONDITIONAL USE PERMIT FOR A MARINA DRY STORAGE AND PARKING AREA IN PLANNED DEVELOPMENT DISTRICT NO. 8 AND IN AN "A", AGRICULTURAL ZONED DISTRICT ON THE PROPERTY BEING MORE FULLY DESCRIBED IN EXHIBIT "A"; PROVIDING FOR SPECIAL CONDITIONS; PROVIDING FOR A PENALTY OF FINE NOT TO EXCEED THE SUM OF TWO THOUSAND DOLLARS (\$2,000.00) FOR EACH OFFENSE; PROVIDING FOR A SEVERABILITY CLAUSE; PROVIDING FOR A REPEALER CLAUSE; PROVIDING FOR AN EFFECTIVE DATE.

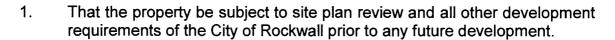
WHEREAS, the Planning and Zoning Commission of the City of Rockwall and the governing body of the City of Rockwall, in compliance with the laws of the State of Texas and the ordinances of the City of Rockwall, have given the requisite notices by publication and otherwise, and have held public hearings and afforded a full and fair hearing to all property owners, generally, and to all persons interested in and situated in the affected area and in the vicinity thereof, the governing body in the exercise of its legislative discretion has concluded that Ordinance No. 84-19 and the Comprehensive Zoning Ordinance of the City of Rockwall should be amended as follows:

NOW, THEREFORE, BE IT ORDAINED BY THE CITY COUNCIL OF THE CITY OF ROCKWALL, TEXAS:

Section 1. That Ordinance No. 84-19 of the City of Rockwall is hereby amended to allow the use of marina dry storage and parking lot as shown on Exhibit "B" attached hereto and made a part thereof.

Section 2. That the tract of land described as Exhibit "A" shall be used only in the manner and for the purposes provided for in the Comprehensive Zoning Ordinance of the City of Rockwall as heretofore amended, as amended herein by granting of this approval shall affect only the property described in the attached Exhibit "A" and said property shall be limited to the uses, density, area, setback and other requirements set forth herein.

Section 3. That development in the area within Exhibit "A" shall be limited to uses and requirements listed in Ordinance No. 73-48 and Ordinance 84-19 and the Conditional Use Permit shall be subject to the following additional conditions:



- 2. That marina dry storage and boat sales shall be limited to the paved area south of Henry M. Chandler Drive as indicated on Exhibit "B".
- 3. That parking of vehicles and parking of boats awaiting repair shall be limited to the paved area north of Henry M. Chandler Drive in the locations specified on Exhibit "B".
- 4. The storage of "RV", Recreational Vehicles, shall be limited to the marina dry storage area as indicated on Exhibit "B".
- 5. Parking of "RV", Recreational Vehicles, shall be limited to a maximum of seventy two (72) hours per vehicle for any period of time extending more than one day (24 hours) and shall be limited to the paved parking area north of Henry M. Chandler Drive as indicated on Exhibit "B".

Section 4. Any person, firm, or corporation violating any of the provisions of this ordinance shall be deemed guilty of a misdemeanor and upon conviction shall be punished by a penalty of fine not to exceed the sum of TWO THOUSAND DOLLARS (\$2,000.00) for each offence and each and every day such offense shall continue shall be deemed to constitute a separate offense.

Section 5. If any section paragraph, or provision of this ordinance or the application of that section, paragraph, or provision to any person, firm, corporation or situation is for any reason judged invalid, the adjudication shall not affect any other section, paragraph, or provision of this ordinance or the application of any other section, paragraph or provision to any other person, firm, corporation or situation, nor shall adjudication affect any other section, paragraph, or provision of the Comprehensive Zoning Ordinance No. 83-23 of the City of Rockwall, Texas, and the City Council declares that it would have adopted the valid portions and applications of the ordinance without the invalid parts and to this end the provisions for this ordinance are declared to be severable.

Section 6. That all ordinances of the City of Rockwall in conflict with the provisions of this ordinance be, and the same are hereby repealed to the extent of that conflict.

Section 7. That this ordinance shall take effect immediately from and after its passage and the publication of the caption of said ordinance as the law in such cases provides.

PASSED AND APPROVED BY THE CITY COUNCIL OF THE CITY OF ROCKWALL, TEXAS, this 4th day of November, 2002.

Ken Jones Mayo manning 50 SELL

ATREST:

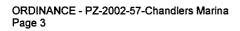
Dorothy Brooks, City Secretary

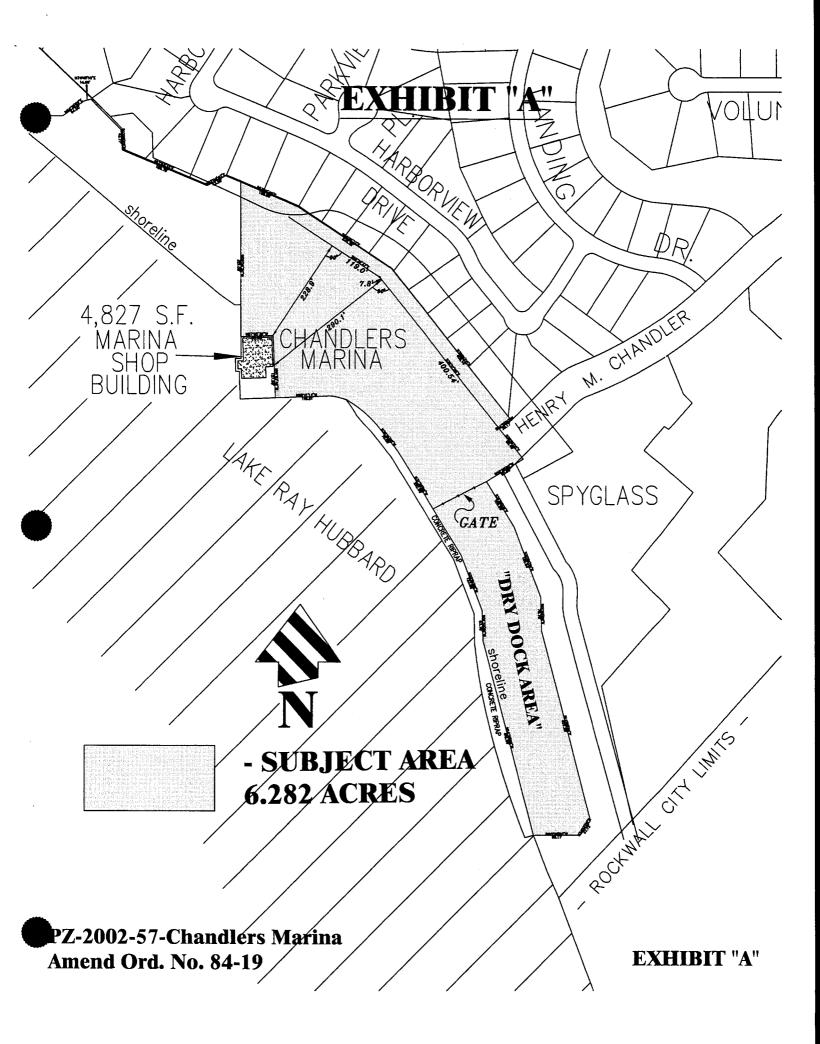
APPROVED AS TO FORM:

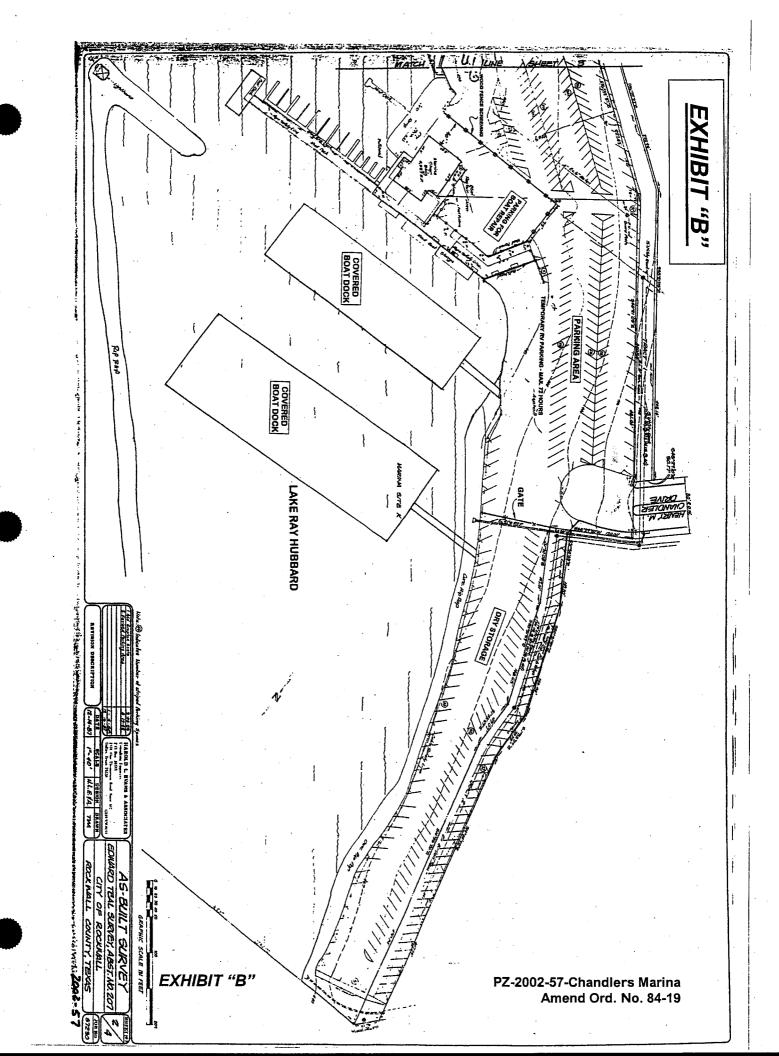
Pete Eckert, City Attorney

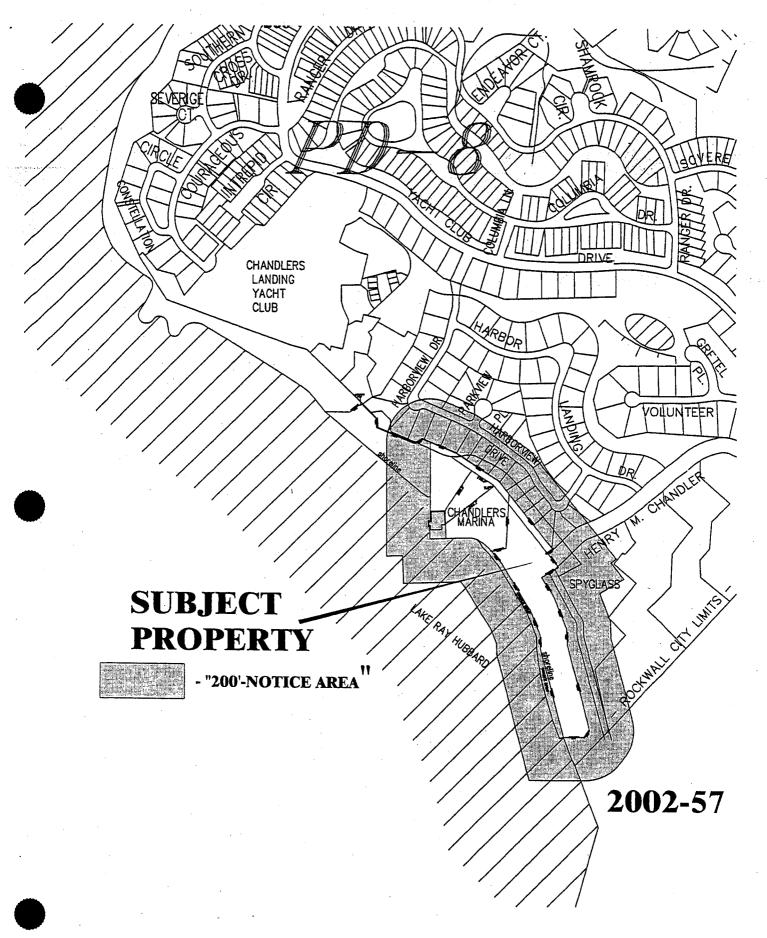
1st Reading: October 21, 2002

2nd Reading: November 4, 2002









.

To whom it may concern,

We are proposing to extend storage from exhibit B in the original document to the entire parking lot area. Storage of RV's will be removed and no longer allowed. Storage outside of the fenced area will be for a maximum of 72hrs. We would like to add the ability to have boat sales onsite. There will be boats displayed outside the fence for sales during normal business hours only.

The fenced area will be a combination of masonry and wrought iron, please see drawings to understand proposed masonry and wrought iron locations. We would like to extend the fence 10' to the north, from the original fence line. Much of the fence will be masonry, we would like an approximate 100' corner to be wrought iron fencing, on the north east corner, 50' on both sides of the corner. The wrought iron corner is to allow better visibility for boaters leaving the ramp area to see any possible on coming traffic.

We would also like an exemption from using trees and shrubs as further screening around the fencing. This fencing is in the middle of a parking lot and planting trees and shrubs will degrade the stability of the paved parking area. Plantings will also negate the safety factor we are trying to achieve by opening the corners' visibility in the above requested wrought iron fence.

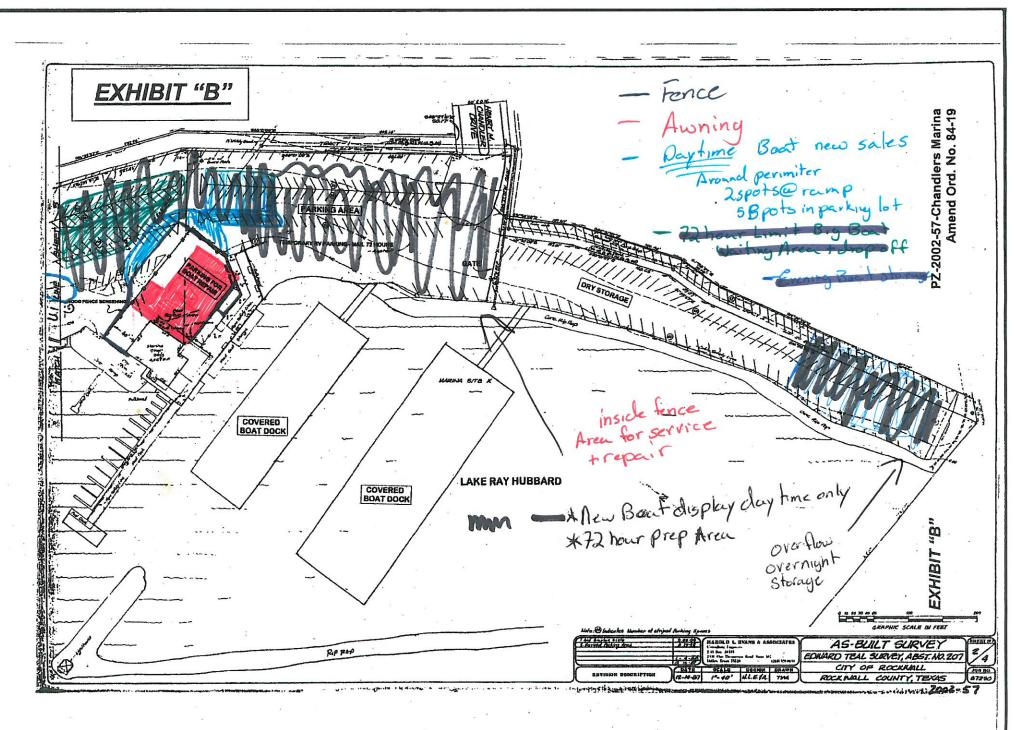
We would like to have a permanent covered area. The covered area will be approximately 125' by 90'. The proposed structure will fit within the fenced area, have a minimum of 20' roof clearance and not obstruct any public utilities. The permanent structure will have all required safety measures. Please see drawings to further understand location of the proposed covered area.

I hope this letter helps to explain what we like to do to improve the appearance, customer serviceability and the overall functions of our marina in conjunction with Plano Marine in the premier city of Rockwall.

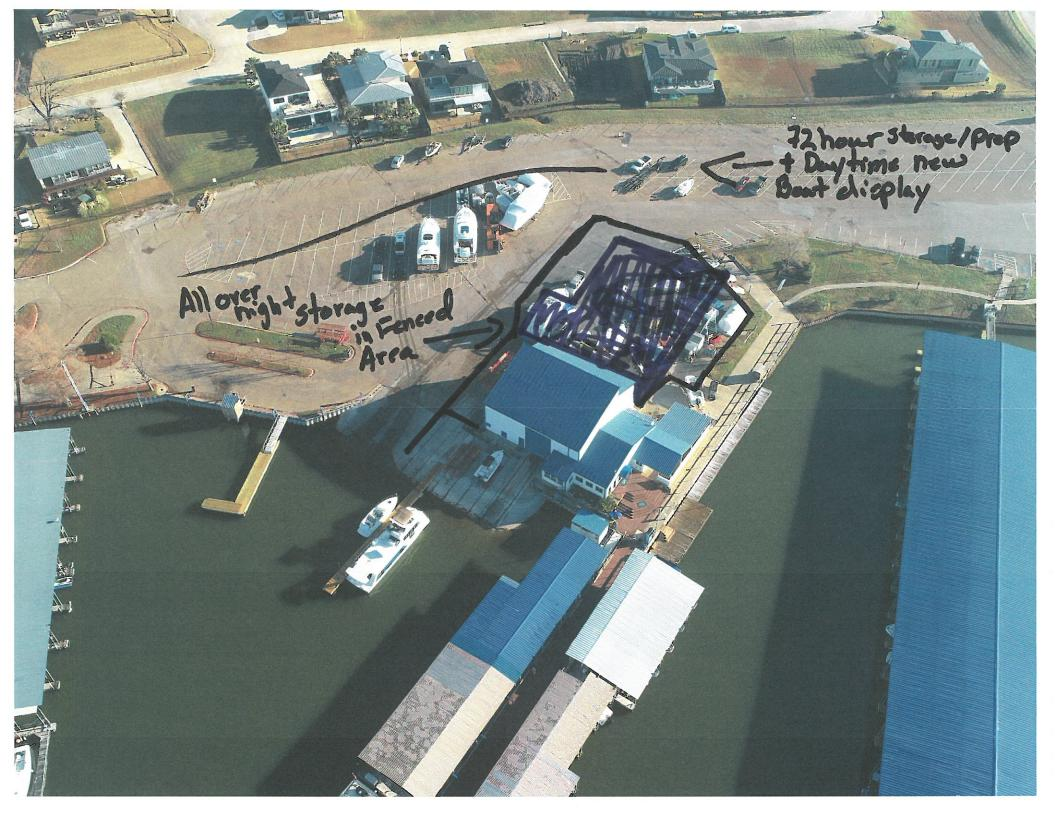
Sincerely,

Jason S. Breland General Manager Chandler's Landing Marina

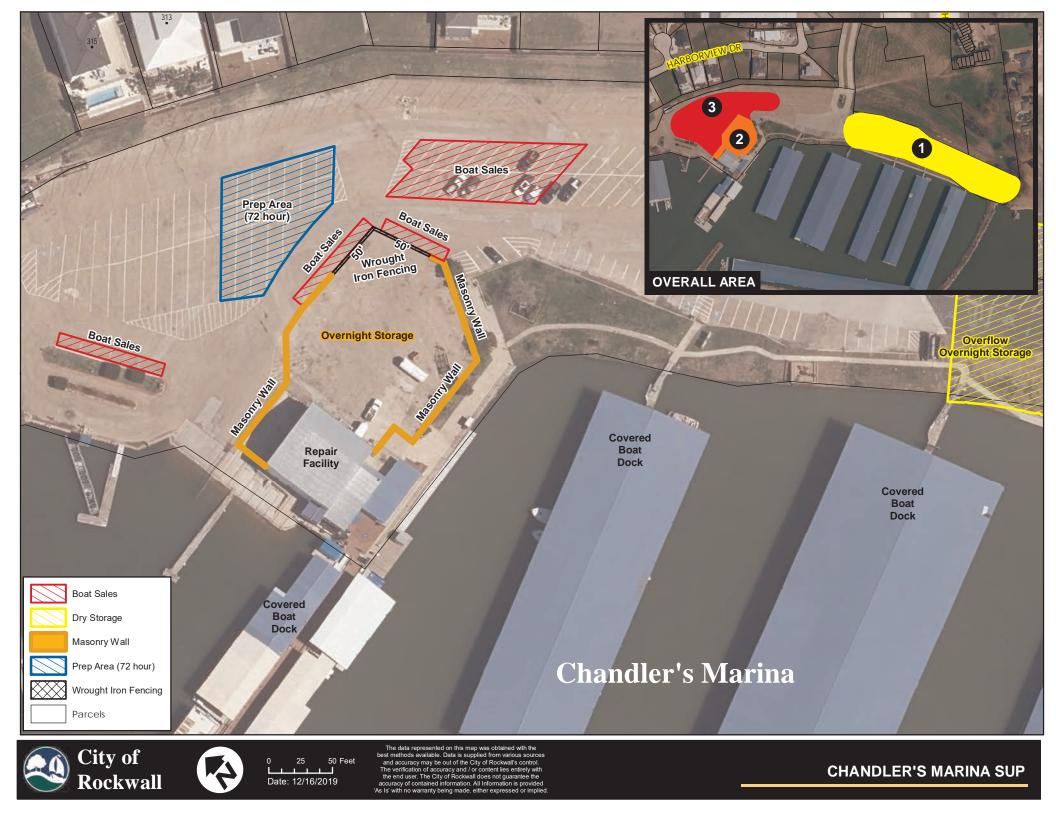












CITY OF ROCKWALL

ORDINANCE NO. 20-XX

SPECIFIC USE PERMIT NO. S-1XX

AN ORDINANCE OF THE CITY COUNCIL OF THE CITY OF ROCKWALL, TEXAS, AMENDING THE UNIFIED DEVELOPMENT CODE [ORDINANCE NO. 04-38] OF THE CITY OF ROCKWALL, AS HERETOFORE AMENDED, SO AS TO FURTHER AMEND THE ZONING MAP TO ADOPT A SPECIFIC USE PERMIT (SUP) ALLOWING FOR BOAT SALES AND DISPLAY. STORAGE. AND **REPAIR FOR AN EXISTING MARINA ZONED AGRICULUTRAL (AG) DISTRICT, ON A 6.282-ACRE TRACT OF LAND BEING IDENTIFIED** AS TRACTS 134, 134-14 & 134-15 OF THE E. TEAL SURVEY, ABSTRACT NO. 207, CITY OF ROCKWALL, ROCKWALL COUNTY, TEXAS AND MORE FULLY DEPICTED IN EXHIBIT 'A' OF THIS **ORDINANCE: PROVIDING FOR SPECIAL CONDITIONS: PROVIDING** FOR A PENALTY OF FINE NOT TO EXCEED THE SUM OF TWO THOUSAND DOLLARS (\$2,000.00) FOR EACH OFFENSE; PROVIDING FOR A SEVERABILITY CLAUSE; PROVIDING FOR A **REPEALER CLAUSE; PROVIDING FOR AN EFFECTIVE DATE.**

WHEREAS, the City has received a request from Timothy Bates of Plano Marine on behalf of Jason Breland of Suntex Marina Investors, LLC for the approval of a Specific Use Permit (SUP) to allow for boat sales and display, storage, and repair for an existing marina (*aka Chandlers Landing Marina*) on a 6.282-acre tract of land, identified as Tracts 134, 134-14 & 134-15 of the E. Teal Survey, Abstract No. 207, City of Rockwall, Rockwall County, Texas, zoned Agricultural (AG) District, generally situated within the Lake Ray Hubbard Takeline Overlay (TL OV) District, located at the western terminus of Henry M. Chandler Drive, and more specifically depicted in *Exhibit 'A'* of this ordinance, which herein after shall be referred to as the *Subject Property* and incorporated by reference herein; and

WHEREAS, the Planning and Zoning Commission of the City of Rockwall and the governing body of the City of Rockwall, in compliance with the laws of the State of Texas and the ordinances of the City of Rockwall, have given the requisite notices by publication and otherwise, and have held public hearings and afforded a full and fair hearing to all property owners generally, and to all persons interested in and situated in the affected area and in the vicinity thereof, the governing body in the exercise of its legislative discretion has concluded that the Unified Development Code [*Ordinance No. 04-38*] of the City of Rockwall should be amended as follows:

NOW, THEREFORE, BE IT ORDAINED by the City Council of the City of Rockwall, Texas;

SECTION 1. That the enactment of this Specific Use Permit (SUP) ordinance shall supersede all requirements stipulated in *Ordinance No. 02-50*;

SECTION 2. That the Unified Development Code [*Ordinance No. 04-38*] of the City of Rockwall, as heretofore amended, be and the same is hereby amended so as to grant a Specific Use Permit (SUP) allowing boat sales and display, storage, and repair on an existing marina in accordance with the requirements of the Unified Development Code [*Ordinance No. 04-38*] and Ordinance No. 02-50; and

SECTION 3. That the Specific Use Permit (SUP) shall be subject to the conditions set forth in

Section 4.01, *General Commercial District Standards*, of Article V, *District Development Standards*, of the Unified Development Code [*Ordinance No. 04-38*] as heretofore amended and as may be amended in the future, and shall be subject to the additional following conditions:

3.1 OPERATIONAL CONDITIONS

The following conditions pertain to the operation of a boat sales and display, storage, and repair facility on the *Subject Property*, and conformance to these operational conditions is required for continued operations:

- 1) The subject property shall generally conform to the *Concept Plan* depicted in *Exhibit 'B'* of this ordinance; and,
- 2) The operation of boat sales and display shall be limited to the areas identified for boat sales as depicted on the *Concept Plan* in *Exhibit 'B'* of this ordinance; and,
- 3) Storage shall generally be limited to the areas depicted as *Overnight Storage* and *Overflow Overnight Storage* on the *Concept Plan* in *Exhibit 'B'* of this ordinance; and,
- 4) The Prep Area depicted in the Concept Plan depicted in Exhibit 'B' of this ordinance shall be limited to being used as a staging area for the repair or maintenance of boats, and storage in these areas shall be limited to a maximum of 72-hours. The working, repairing, or maintenance of any boat or vehicle shall be prohibited outside of this area; and,
- 5) The outside storage of equipment, parts and/or inventory is prohibited within the *subject property* unless specifically permitted in the above operational conditions; and,
- 6) The parking and/or storage of Recreational Vehicles (RV) within the *subject property* shall be prohibited.

3.2 COMPLIANCE

Approval of this ordinance in accordance with Section 8.3, *Council Approval or Denial*, of Article II, *Authority and Administrative Procedures*, of the Unified Development Code (UDC) will require compliance to the following:

 Upon obtaining or maintaining a Certificate of Occupancy (CO), should any business or establishment operating under the guidelines of this ordinance fail to meet the minimum operational requirements set forth herein and outlined in the Unified Development Code (UDC), the City Council may (*after proper notice*) initiate proceedings to revoke the Specific Use Permit (SUP) in accordance with Subsection 02.02(D)(3) of Article XI, *Development Applications and Review Procedures*, of the Unified Development Code (UDC).

SECTION 4. That the official zoning map of the City be corrected to reflect the changes in zoning described herein.

SECTION 5. That all ordinances of the City of Rockwall in conflict with the provisions of this ordinance be, and the same are hereby repealed to the extent of that conflict.

SECTION 6. Any person, firm, or corporation violating any of the provisions of this ordinance shall be deemed guilty of a misdemeanor and upon conviction shall be punished by a penalty of fine not to exceed the sum of *TWO THOUSAND DOLLARS (\$2,000.00)* for each offence and each and

every day such offense shall continue shall be deemed to constitute a separate offense.

SECTION 7. If any section or provision of this ordinance or the application of that section or provision to any person, firm, corporation, situation or circumstance is for any reason judged invalid, the adjudication shall not affect any other section or provision of this ordinance or the application of any other section or provision to any other person, firm, corporation, situation or circumstance, and the City Council declares that it would have adopted the valid portions and applications of the ordinance without the invalid parts and to this end the provisions of this ordinance shall remain in full force and effect.

SECTION 8. That this ordinance shall take effect immediately from and after its passage;

PASSED AND APPROVED BY THE CITY COUNCIL OF THE CITY OF ROCKWALL, TEXAS, THIS THE 3RD DAY OF FEBRUARY, 2020.

	Jim Prui	itt, Mayor
ATTEST:		
Kristy Cole, City Secretary		
APPROVED AS TO FORM:		
Frank J. Garza, City Attorney		
1 st Reading: <u>January 21, 2020</u>		
2 nd Reading: <u>February 3, 2020</u>		
Z2019-026: SUP for Chandlers Marina Ordinance No. 20- <mark>XX</mark> ; SUP # S- <mark>XXX</mark>	Page 3	City of Rockwall, Texas

Exhibit 'A':

Zoning Exhibit

<u>Location:</u> Terminus of Henry M. Chandler Drive <u>Legal Description:</u> Tracts 134, 134-14 & 134-15 of the E. Teal Survey, Abstract No. 207

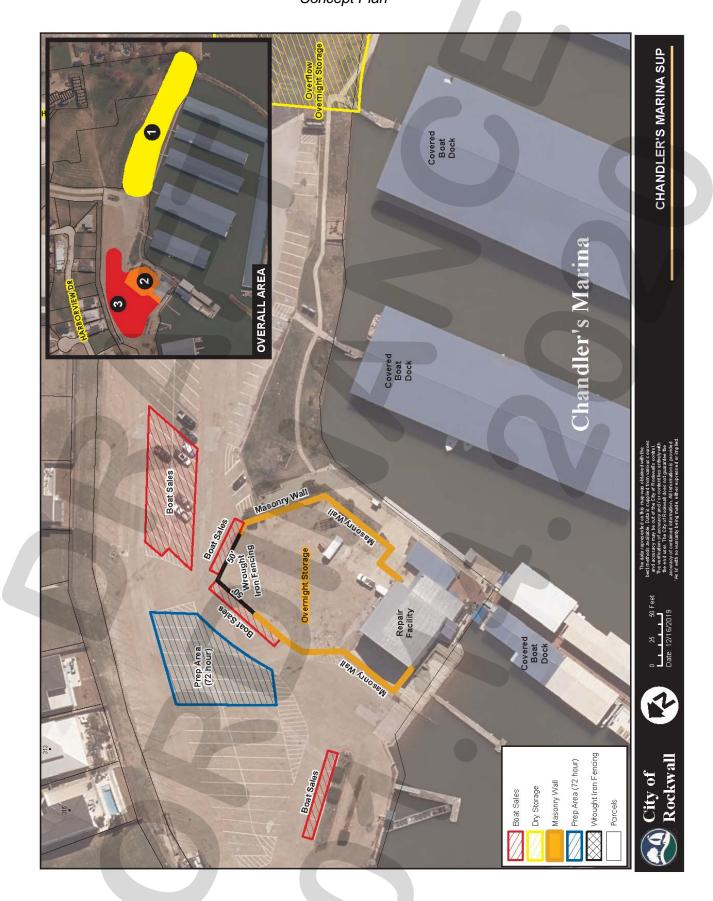


Z2019-026: SUP for Chandlers Marina Ordinance No. 20-XX; SUP # S-XXX

Page 4

City of Rockwall, Texas

Exhibit 'B': Concept Plan



Page 5

Z2019-026: SUP for Chandlers Marina Ordinance No. 20-XX; SUP # S-XXX

City of Rockwall, Texas



CITY OF ROCKWALL

PLANNING AND ZONING COMMISSION CASE MEMO

PLANNING AND ZONING DEPARTMENT 385 S. GOLIAD STREET • ROCKWALL, TX 75087 PHONE: (972) 771-7745 • EMAIL: PLANNING@ROCKWALL.COM

TO:	Planning and Zoning Commission
DATE:	January 14, 2020
APPLICANT:	Raymond Jowers; Jowers, Inc.
CASE NUMBER:	Z2019-027; SUP for Big Tex Trailers

SUMMARY

Hold a public hearing to discuss and consider a request by Raymond Jowers of Jowers, Inc. for the approval of an extension of Ordinance No. 17-20 (SUP No. S-164) granting a Specific Use Permit (SUP) allowing outside storage adjacent to IH-30 on a 4.4317-acre tract of land identified as Tract 22-01 of the R. Irvine Survey, Abstract No. 120, City of Rockwall, Rockwall County, Texas, zoned Light Industrial (LI) District, situated within the IH-30 Overlay (IH-30 OV) District, addressed as 2260 E. IH-30, and take any action necessary.

BACKGROUND

The western portion of the subject property was annexed in 1985 [Ordinance No. 85-69]. Subsequently, the eastern portion of the subject property was annexed in 1997 [Ordinance No. 97-14]. On July 6, 1998, the City Council approved a request [Case No. PZ1998-019; Ordinance No. 98-23] for a change in zoning from an Agricultural (AG) District to a Highway Commercial (HWY-C) District on the subject property. On February 1, 1999, a Certificate of Occupancy (CO) was issued [CO-1131] to McGuire & Associates, Inc. for a truck driving school on the property. On February 22, 2001, the applicant submitted a request [Case No. PZ2001-028] on behalf of Mike Fredricks of Pleasant Homes for approval of a Conditional Use Permit (CUP) to allow a manufactured home retail sales center in a Highway Commercial (HWY-C) District; however, the request was withdrawn by the applicant on March 12, 2001. On August 6, 2001, the City Council approved a request [Case No. PZ2001-04; Ordinance No 01-35; CUP No. 195] for a Conditional Use Permit (CUP) to allow a minor automotive repair facility (i.e. Heintschel Truck Tire Center) in a Highway Commercial (HWY-C) District. On February 28, 2002 a Certificate of Occupancy (CO) was issued [CO-1797] to Heinschel Tire & Service. On June 7, 2004, the City Council approved a Cityinitiated request [Case No. Z2004-006; Ordinance No. 04-38], establishing the Unified Development Code (UDC), which replaced the Comprehensive Zoning Ordinance [Ordinance No. 83-23]. Specifically, the Unified Development Code (UDC) [Ordinance No. 04-38] removed the Highway Commercial (HWY-C) District from the City's zoning districts re-classified the zoning of the subject property to Light Industrial (LI) District. This ordinance also replaced Conditional Use Permits (CUP's) with Specific Use Permits (SUP's) and established the development standards for certain overlay districts (i.e. the IH-30 Overlay [IH-30 OV] District) within the City.

On August 4, 2008, the City Council approved a request [*Case No. Z2008-014*] for approval of a Specific Use Permit (SUP) [*Ordinance No. 08-38; SUP No. S-056*] to allow a *recreational vehicle "RV" sales and service facility* in a Light Industrial (LI) District. At that time, a condition of approval stated that the Specific Use Permit (SUP) would be valid for a period of three (3) years, commencing on the date a Certificate of Occupancy (CO) was issued for the use; however, the SUP ordinance permitted the owner to petition the City Council for an extension of the Specific Use Permit (SUP) for 90-days prior to the date of expiration. The intent was to allow the City Council to examine the status of the FM-549 overpass construction and/or development activity in the area to determine if an extension to the Specific Use Permit (SUP) is warranted.

On September 16, 2008, a Certificate of Occupancy (CO) [CO2008-0217] was issued to Walkabout RV, LLC and when the business owner changed, a new Certificate of Occupancy (CO) [CO2009-0100] was issued to Big-Tex Trailers (*i.e. the current occupant*). On April 1, 2011, the applicant submitted a request for an extension to the Specific Use Permit (SUP), which was granted by the City Council [Ordinance No. 08-38; SUP No. S-056] on April 18, 2011. Subsequently, the City Council approved the second extension of the Specific Use Permit (SUP) [Ordinance No. 08-38; SUP No. S-056] on April 18, 2011. Subsequently, the City Council approved the second extension of the Specific Use Permit (SUP) [Ordinance No. 08-38; SUP No. S-056] on April 7, 2014. On February 14, 2017, the applicant submitted a third request [Case No. Z2017-008] for extension of the Specific Use Permit (SUP). In response to this, the City Council requested that the applicant amend the Specific Use Permit (SUP) from recreational vehicle (RV) sales and service facility to outside storage to reflect the changes in use of the property. Subsequently, on April 17, 2017 the City Council rescinded Ordinance No. 08-38; SUP No. S-056 and approved Ordinance No. 17-20; SUP No. S-164, allowing outside storage in a Light Industrial (LI) District. A condition of approval stated that the SUP ordinance would expire three (3) years from date of approval (*i.e. April 17, 2020*) and permitted the applicant to request an extension to the Specific Use Permit (SUP) no less than 90-days prior to the date of expiration.

PURPOSE

The applicant has submitted a request for an extension to the Specific Use Permit (SUP) in accordance with *Ordinance No. 17-20; SUP No. S-164*. The applicant has stated that the purpose of this request is to permit the continued operation of the existing *recreational vehicle (RV) sales and service facility (i.e. Big-Tex Trailers)* on the subject property.

ADJACENT LAND USES AND ACCESS

The subject property is located 2260 E. IH-30. The land uses adjacent to the subject property are as follows:

- <u>North</u>: Directly north of the subject property is IH-30, which is identified by a *TxDOT6D* (*Texas Department of Transportation, principle arterial, six [6]-lane, divided roadway*) on the City's Master Thoroughfare Plan. Beyond this, there is a large vacant tract of land that is zoned Commercial (C) District and a recreational vehicle (RV) dealership (*i.e. Happy Trails, USA RV Supercenter*) that is not located within the city limits of Rockwall.
- <u>South</u>: Directly south of the subject property, there is a large vacant tract of land followed by a lightindustrial facility (*i.e. Pratt Industries*). Adjacent to Pratt Industries, there is a light industrial facility (*i.e. Lollicup, USA*) that is currently under construction. Following this is Discovery Boulevard, which is identified as a *M4U* (*major collector, four [4]-lane, undivided roadway*) on the City's Master Thoroughfare Plan. Beyond this, there is a light-industrial facility (*i.e. Bimbo Bakery*). These areas are zoned Commercial and Light Industrial (LI) District.
- *East*: Directly east of the subject property, there is a vacant tract of land and a minor automotive repair garage in conjunction with a truck rental facility (*i.e. GearHeads Hot Rod Garage/U-Haul*) that are zoned Light-Industrial (LI) District. Following this there is a single-family residential subdivision that is not located within the city limits of Rockwall.
- <u>West</u>: Directly west of the subject property, there area several large vacant tracts of land followed by Corporate Crossing, which is identified as a *TxDOT4D* (*Texas Department of Transportation, principle arterial, four [4]-lane, divided roadway*) on the City's Master Thoroughfare Plan. Following this, there is a *truck stop with gasoline sales and accessory services* (*i.e. Love's Country Stores*). These areas are zoned Commercial (C) and Light Industrial (LI) District.

CHARACTERISTICS OF THE REQUEST

The applicant is requesting approval of an extension to a Specific Use Permit (SUP) [Ordinance No. 17-20; SUP No. S-164] to allow outside storage on a property adjacent to IH-30 and zoned Light Industrial

(LI) District. Currently, the subject property is occupied with an existing *recreational vehicle (RV) sales* and service facility (i.e. Big Tex Trailers), which has been in operation at this location since 2009 [CO2009-0100]. The main structure is approximately 8,080 SF, is constructed of a combination of metal and stone, and -- according to the Rockwall County Appraisal District (RCA) -- was constructed in 1985. The existing trailers are stored outdoors and are partially screened with a combination of a chain-link fence and shrubs. According to the applicant, there have been no operational changes since the approval of Ordinance No. 17-20; SUP No. S-156 and the intent is for the facility to continue to operate in the same manner.

INFRASTRUCTURE

In accordance to the existing Specific Use Permit (SUP) [Ordinance No. 07-20; SUP No. S-164], the City Council approval of the Specific Use Permit (SUP) includes a temporary waiver to certain engineering and fire department standards, including but not limited to, concrete paving requirements and the extension of a 12-inch water line from FM-549. Future development of the property shall be subject to the engineering and fire department standards in effect at the time of development. In this case, the applicant is proposing to continue the existing land use on the property and has not indicated any imminent development of the subject property. As a result, the existing temporary waiver to certain engineering and fire department standards has been included as a condition of approval in this case memo and the attached draft ordinance. Staff should note, approval of this condition is a discretionary decision for the City Council, pending a recommendation from the Planning and Zoning Commission.

CONFORMANCE WITH THE CITY'S CODES

According to Subsection 2, *Outside Storage and/or Outside Display*, of Subsection J, *Wholesale*, *Distribution, and Storage Land Uses*, of Subsection 2.03, *Conditional Land Use Standards*, of Section 2, *Conditional Land Use Standards and Definitions*, of Article IV, *Permissible Uses*, of the Unified Development Code (UDC), no outside storage is allowing in any zoning district adjacent to IH-30 with the exception of properties that are zoned Light Industrial (LI) District. The Unified Development Code (UDC) gives the City Council the ability to consider a Specific Use Permit (SUP) on a case-by-case basis to allow outside storage and/or display as an accessory use for properties located adjacent to IH-30 and zoned Light-Industrial (LI) District. In this case, since no changes are being proposed, the existing recreational vehicle (RV) sales and service facility (i.e. Big Tex Trailers) appears to be in conformance with conditional land use standards as stipulated in the Unified Development Code (UDC) [*Ordinance No. 04-38*].

STAFF ANALYSIS

When examining the applicant's request, staff should point out that the current facility has been in operation since 2009 (i.e. approximately 11 years). At the time Ordinance No. 08-38; SUP No. S-156 was approved, it appears that a majority of the surrounding properties were either undeveloped or not within the city limits of Rockwall. The construction of the FM-549 overpass was anticipated to begin between February and July of 2010 (i.e. within two [2] years of approval of the SUP) and would take approximately 18-24 months to complete. At that time, the City Council expressed an interest for the applicant to limit the leasing of the property to Big-Tex Trailers for a period of less than three (3) years. This appears to correspond to the anticipated completion date of the proposed overpass construction and the City Council's expectation that the area would re-develop at that time. With no additional development taking place during that time, it seems that subsequent extensions of the Specific Use Permit (SUP) were granted by the City Council. The construction of the FM-549 overpass was delayed and did not start until 2017 (i.e. approximately seven [7] years after the anticipated start date) and was completed in 2019. Other development since the previous extension of the Specific Use Permit (SUP) includes the construction of Pratt Industries, Lollicup USA, and other properties within the Rockwall Technology Park. Staff should point out that the screening standards that were in effect at the time that Ordinance No.'s 08-38 and 17-20 were approved have been amended. Should this request be approved, staff has recommended to the applicant that the current screening requirements (i.e. a landscape buffer

consisting of a berm and a combination of a wrought-iron fence, canopy trees, accent trees, and shrubs) be met adjacent to IH-30. This will bring the property further into conformance with the landscape standards in the Unified Development Code (UDC) and has been made a condition of approval in the draft ordinance. Staff should note, although approval of this request does not appear to negatively impact the subject property or the adjacent properties, this is a discretionary decision for the City Council pending a recommendation from the Planning and Zoning Commission

NOTIFICATIONS

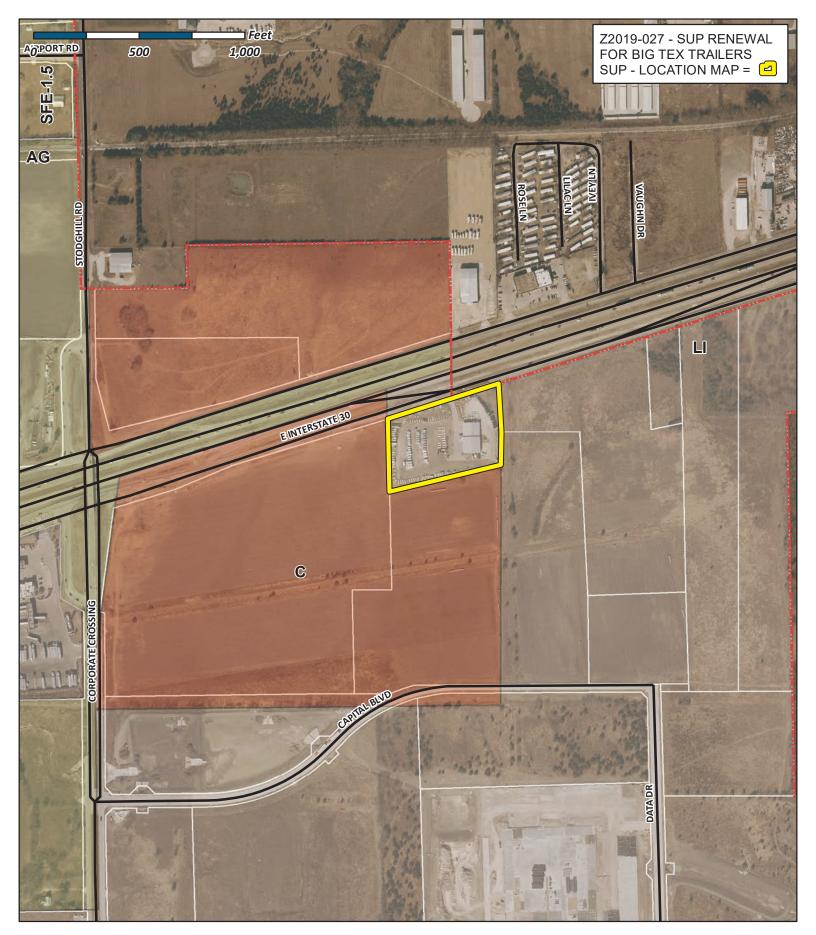
On December 18, 2019, staff notified four (4) property owners and occupants within 500-feet of the subject property. There are no Homeowner's Associations (HOA's)/Neighborhood Associations within 1,500-feet of the subject property and are participating in the Neighborhood Notification Program. At the time this report was written, staff had not received any notices concerning this request.

CONDITIONS OF APPROVAL

If the Planning and Zoning Commission chooses to recommend approval of the applicant's request, then staff would propose the following conditions of approval:

- (1) The Specific Use Permit (SUP) shall be valid for a period of three (3) years from the date of the approval of this ordinance. If an extension of the SUP is necessary, the owner shall submit a request in writing to staff no less than 90 days prior to the expiration of the SUP. Upon receipt of the request, the City Council shall review the SUP and determine if an extension of the SUP is permitted based on the development of FM-549 and the IH-30 overpass construction and/or other development activity in the area.
- (2) All outside display and outside storage of trailers shall generally conform to the concept plan depicted in Exhibit 'B' of the attached ordinance, which shall be incorporated herein by reference.
- (3) The outside display and outside storage of semi-trailers and tractor-trailers shall be prohibited.
- (4) That the subject property shall be brought into conformance to the screening requirements stipulated in the Unified Development Code (UDC) prior to subsequent extension requests for the SUP.
- (5) City Council approval of the SUP includes a temporary waiver to certain engineering and fire department standards, including but not limited to, concrete paving requirements and the extension of a 12-inch water line from FM-549. Future development of the subject property will be subject to the Engineering and Fire Department standards in effect at the time of development.
- (6) In the event that the development expands the existing structure or adds additional buildings, the development will be subject to meet the requirements for fire protection.
- (7) Any construction resulting from the approval of this zoning change shall conform to the requirements set forth by the Unified Development Code (UDC), the International Building Code (IBC), the Rockwall Municipal Code of Ordinances, city adopted engineering and fire codes and with all other applicable regulatory requirements administered and/or enforced by the state and federal government.

	DEVELOPME City of Rockwall Planning and Zor 385 S. Goliad Street Rockwall, Texas 750	ning Department 987	ppment reque	PLANNIN NOTE: TH CITY UNT SIGNED E DIRECTO CITY ENG CITY ENG EST [SEL	TIL THE PLANNIN BELOW. R OF PLANNING SINEER: CCT ONLY OI	I IS NOT CONSID NG DIRECTOR AN G:	ERED ACCEPTED BY THE ID CITY ENGINEER HAVE	
Platting Application Fees: [] Master Plat (\$100.00 + \$15.00 Acre) 1 [] Preliminary Plat (\$200.00 + \$15.00 Acre) 1 [] Final Plat (\$300.00 + \$20.00 Acre) 1 [] Replat (\$300.00 + \$20.00 Acre) 1 [] Amending or Minor Plat (\$150.00) [] Plat Reinstatement Request (\$100.00) Site Plan Application Fees: [] Site Plan (\$250.00 + \$20.00 Acre) 1 [] Amended Site Plan/Elevations/Landscaping Plan (\$100.00)		<pre>Zoning Application Fees: [] Zoning Change (\$200.00 + \$15.00 Acre) ¹ [√] Specific Use Permit (\$200.00 + \$15.00 Acre) ¹ [] PD Development Plans (\$200.00 + \$15.00 Acre) ¹ Other Application Fees: [] Tree Removal (\$75.00) [] Variance Request (\$100.00) Notes: ¹: In determining the fee, please use the exact acreage when multiplying by the per acre amount. For requests on less than one acre, round up to one (1) acre.</pre>						
	RMATION [PLEASE PRINT]			and the second		na ing sevel and a	a name in the second state of the	
Address Subdivision	2260 E I-30				Lot		Block	
General Location					LUI		DIOCK	
Current Zoning	AN AND PLATTING IN	and the second	Current		TRAVIS	SAISE	& SERVIC-U	
Proposed Zoning	Awy commence SUP	AC	Proposed	22	Trancor	3700	d Jarvic-	
Acreage	30F 4.45	Lots [Current]	rioposed	USE	Lots	[Proposed]		
	PLATS: By checking this box you		the passage of L	JD2167 +			with regard to its approval	
	e to address any of staff's comm							
	ANT/AGENT INFORM	ATION [PLEASE PRINT/CH	HECK THE PRIM	ARY CON	TACT/ORIGINA	L SIGNATURES A	ARE REQUIRED]	
100	Jowers Inc		[] Applica	-	Sig Tex	TRAiler	World	
2	Raymond Jowers		Contact Pers	ALC: N	1 110 100111			
Address	PO Box 1870		Addr	ess	2260	EASTI	-30	
	0	MELCE IS DA		ad a set condition		1.		
	ROCKWALL, TX	1	City, State &	Sector in	ROCKU	ste Ty	0 75087	
	972-171-1522	and the second se				A. (-)	102-1 1 1	
	raymond @jow	ersinc, com	E-N	/ail 🛛 🕅	ichited.	Hudilet	Digtortagila	
	CATION [REQUIRED] ned authority, on this day person e and certified the following:	ally appeared Alvin	Ewend	<u> </u>	<i>Owner</i>] the ur	dersigned, who	stated the information on	
cover the cost of this app that the City of Rockwal permitted to reproduce a information."	n the owner for the purpose of the dication, has been paid to the City (i.e. "City") is authorized and po any copyrighted information subm d seal of office on this the Owner's Signature	v of Rockwall on this the ermitted to provide informa	day of <u>Da</u> ition contained v is application, if	CCC within th such rep	is application to	20 <u>19</u> . By sig to the public. Th sociated or in res SYD Nota My C	ning this application, I agree e City is also authorized and	
Notary Public in and for the State of Texas								
DEVELOPMENT APPLICATION • CITY OF ROCKWALL • 385 SOUTH GOLIAD STREET • ROCKWALL, TX 75087 • [P] (972) 771-7745 • [F] (972) 771-7727								





City of Rockwall Planning & Zoning Department

Planning & Zoning Department 385 S. Goliad Street Rockwall, Texas 75032 (P): (972) 771-7745 (W): www.rockwall.com The City of Rockwall GIS maps are continually under development and therefore subject to change without notice. While we endeavor to provide timely and accurate information, we make no guarantees. The City of Rockwall makes no warranty, express or implied, including warranties of merchantability and fitness for a particular purpose. Use of the information is the sole responsibility of the user.





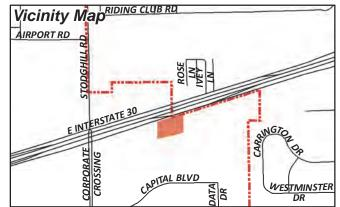
City of Rockwall

Planning & Zoning Department 385 S. Goliad Street Rockwall, Texas 75087 (P): (972) 771-7745 (W): www.rockwall.com The City of Rockwall GIS maps are continually under development and therefore subject to change without notice. While we endeavor to provide timely and accurate information, we make no guarantees. The City of Rockwall makes no warranty, express or implied, including warranties of merchantability and fitness for a particular purpose. Use of the information is the sole responsibility of the user.





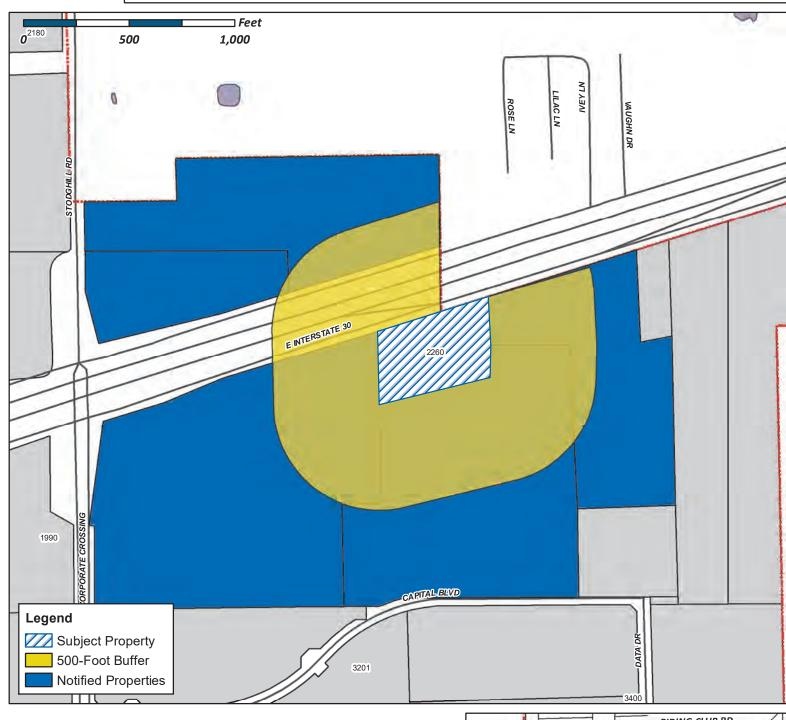
Case Number:Z2019-027Case Name:SUP RENEWAL FOR BIG TEX TRAILERSCase Type:ZoningZoning:SUPCase Address:2260 E. IH-30



Date Created: 12/17/2019 For Questions on this Case Call (972) 771-7745 City of Rockwall

Planning & Zoning Department 385 S. Goliad Street Rockwall, Texas 75087 (P): (972) 771-7745 (W): www.rockwall.com The City of Rockwall GIS maps are continually under development and therefore subject to change without notice. While we endeavor to provide timely and accurate information, we make no guarantees. The City of Rockwall makes no warranty, express or implied, including warranties of merchantability and fitness for a particular purpose. Use of the information is the sole responsibility of the user.





Case Number:Z2019-027Case Name:SUP RENEWAL FOR BIG TEX TRAILERSCase Type:ZoningZoning:SUPCase Address:2260 E. IH-30



Date Created: 12/17/2019 For Questions on this Case Call (972) 771-7745 WALLIS RUSTY FAMILY LTD PARTNERSHIP #2 12277 SHILOH RD DALLAS, TX 75228 CAPSTAR HOLDINGS CORPORATION C/O CSW INDUSTRIALS 5420 LYNDON B JOHNSON FREEWAY SUITE 500 DALLAS, TX 75240

MIRANDA VINOD 9105 BRIARCREST DR ROWLETT, TX 75088

JOWERS INC PO BOX 1870 ROCKWALL, TX 75087



P.O. Box 1870 Rockwall, Texas 75087-1870 972-771-1522

December 3, 2019

Rockwall City Council Planning and Zoning Department City of Rockwall 385 South Goliad Street Rockwall, TX 75087-3737

RE: Request for 3-Year Extension to Existing Occupancy Permit Z2008-014, RV Dealership Extension (Big Tex Trailers) Project Type: ZONING (SUP)

To City Council:

Please be advised that the above referenced Specific Use Permit (SUP) extension for the existing Occupancy Permit located at 2260 E. I-30, Rockwall, Texas (Z2008-014) is set to expire on September 27, 2020. As the owner of the property, I am requesting an extension of the SUP and seeking an appointment with the City Council for Big Tex Trailers. I am requesting that an acknowledgment of the scheduled appointment be sent to Big Tex Trailers and a copy be sent to me.

The following are the representatives for Big Tex Trailers and they may be reached as indicated:

Richard Audilet: 972-222-0358

Adrian Gonzalez: 512-373-6911

Respectfully,

Raymond Jowers Jowers, Inc. P. O. Box 1870 Rockwall, Texas 75087-1870 Mobile: 972-679-9300 Office: 972-771-1522 Fax: 972-722-2009 Email: raymond@jowersinc.com

c: Big Tex Trailers - Corporate Office Attn: Legal Administrative Dept.
950 I-30 East Mt. Pleasant, TX 75455-7711.

CITY OF ROCKWALL

ORDINANCE NO. 17-20

SPECIFIC USE PERMIT NO. S-164

AN ORDINANCE OF THE CITY COUNCIL OF THE CITY OF ROCKWALL, TEXAS, AMENDING THE UNIFIED DEVELOPMENT CODE OF THE CITY OF ROCKWALL, TEXAS, AS PREVIOUSLY AMENDED, SO AS TO GRANT A SPECIFIC USE PERMIT (SUP) RESCINDING ORDINANCE NO. 08-38 (SUP NO. S-056) AND ALLOWING OUTSIDE STORAGE IN A LIGHT INDUSTRIAL (LI) DISTRICT WITHIN THE IH-30 OVERLAY (IH-30 OV) DISTRICT ON A 4.4317-ACRE TRACT OF LAND BEING IDENTIFIED AS TRACT 22-01 OF THE R. IRVINE SURVEY, ABSTRACT NO. 120, CITY OF ROCKWALL, ROCKWALL COUNTY, TEXAS; PROVIDING FOR SPECIAL CONDITIONS; PROVIDING FOR A PENALTY OF FINE NOT TO EXCEED THE SUM OF TWO THOUSAND DOLLARS (\$2,000.00) FOR EACH OFFENSE; PROVIDING FOR A SEVERABILITY CLAUSE; PROVIDING FOR A REPEALER CLAUSE; PROVIDING FOR AN EFFECTIVE DATE

WHEREAS, the City has initiated a request on behalf of Raymond Jowers of Jowers Inc. for the approval of a Specific Use Permit (SUP) rescinding *Ordinance No. 08-38 (SUP No. S-056)* and allowing outside storage in a Light (LI) District within the IH-30 Overlay (IH-30 OV) District on a 4.4317-acre tract of land being described as Tract 22-01 of the R. Irvine Survey, Abstract No. 120, City of Rockwall, Rockwall County, Texas, zoned Light Industrial (LI) District, situated within the IH-30 Overlay (IH-30 OV) District and addressed as 2260 E. IH-30, which herein after shall be referred to as the *Subject Property* and incorporated by reference herein; and

WHEREAS, the Planning and Zoning Commission of the City of Rockwall and the governing body of the City of Rockwall, in compliance with the laws of the State of Texas and the ordinances of the City of Rockwall, have given the requisite notices by publication and otherwise, and have held public hearings and afforded a full and fair hearing to all property owners generally, and to all persons interested in and situated in the affected area and in the vicinity thereof, the governing body in the exercise of its legislative discretion has concluded that the Unified Development Code [Ordinance No. 04-38] of the City of Rockwall and Ordinance No. 08-38 should be amended as follows:

NOW, THEREFORE, LET IT BE ORDAINED BY THE CITY COUNCIL OF THE CITY OF ROCKWALL, TEXAS:

Section 1. That the approval of this ordinance shall superseded all requirements stipulated in *Ordinance No. 08-38*;

<u>Section 2.</u> That the Unified Development Code [Ordinance No. 04-38] of the City of Rockwall, as heretofore amended, be and the same is hereby amended so as to grant a Specific Use Permit (SUP) allowing outside storage within a Light Industrial (LI) District as stipulated by Article IV, *Permissible Uses*, of the Unified Development Code [Ordinance No. 04-38] on the Subject Property; and

<u>Section 3.</u> That the Specific Use Permit (SUP) shall be subject to the conditions set forth in Section 5.3, Light Industrial (LI) District; and Section 6.6, IH-30 Overlay (IH-30 OV) District of Article V, District Development Standards, Unified Development Code [Ordinance No. 04-38] as heretofore amended and as may be amended in the future, and shall be subject to the additional following conditions:

- 1) The Specific Use Permit (SUP) shall be valid for a period of three (3) years from the date of the approval of this ordinance. If an extension of the SUP is necessary, the owner shall submit a request in writing to staff no less than 90 days prior to the expiration of the SUP. Upon receipt of the request the City Council shall review the SUP and determine if an extension of the SUP is permitted based on the development of FM-549 and the IH-30 overpass construction and/or other development activity in the area.
- 2) All outside display and outside storage of trailers shall generally conform to the concept plan depicted in Exhibit 'A' of this ordinance, which shall be incorporated herein by reference.
- 3) The outside display and outside storage of semi-trailers and tractor-trailers shall be prohibited.
- 4) City Council approval of the SUP includes the temporary waiver to certain engineering and fire department standards, including but not limited to, concrete paving requirements and the extension of a 12-inch water line from FM-549. Future development of the subject property will be subject to the engineering and fire department standards in effect at the time of development.
- 5) In the event that the development expands the existing structure or adds additional buildings, the development will be subject to meet the requirements for fire protection.

Section 4. That the official zoning map of the City be corrected to reflect the changes in zoning described herein.

<u>Section 5</u>. That all ordinances of the City of Rockwall in conflict with the provisions of this ordinance be, and the same are hereby repealed to the extent of that conflict.

<u>Section 6</u>. Any person, firm, or corporation violating any of the provisions of this ordinance shall be deemed guilty of a misdemeanor and upon conviction shall be punished by a penalty of fine not to exceed the sum of TWO THOUSAND DOLLARS (\$2,000.00) for each offense and each and every day such offense shall continue shall be deemed to constitute a separate offense.

<u>Section 7</u>. If any section or provision of this ordinance or the application of that section or provision to any person, firm, corporation, situation or circumstance is for any reason judged invalid, the adjudication shall not affect any other section or provision of this ordinance or the application of any other section or provision to any other person, firm, corporation, situation or circumstance, and the City Council declares that it would have adopted the valid portions and applications of the ordinance without the invalid parts and to this end the provisions of this ordinance shall remain in full force and effect.

Section 8. That this ordinance shall take effect immediately from and after its passage and the publication of the caption of said ordinance as the law in such cases provides;

PASSED AND APPROVED BY THE CITY COUNCIL OF THE CITY OF ROCKWALL, TEXAS, THIS THE <u>17th</u> DAY OF APRIL, 2017.

Jim Pruit, Mayor

ATTEST:

Kristy Cole, City Secretary

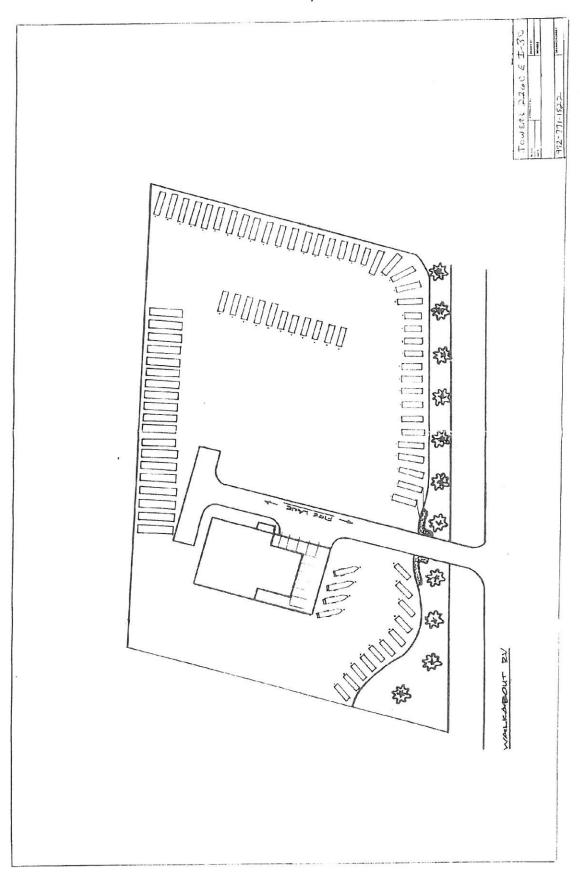
APPROVED AS TO FORM:

Frank J Garza, City Attorney

1st Reading: April 3, 2017

2nd Reading: April 17, 2017

Exhibit 'A': Concept Plan



CITY OF ROCKWALL

ORDINANCE NO. 20-XX

SPECIFIC USE PERMIT NO. S-XXX

AN ORDINANCE OF THE CITY COUNCIL OF THE CITY OF AMENDING ROCKWALL, TEXAS, THE UNIFIED DEVELOPMENT CODE (UDC) [ORDINANCE NO. 04-38] OF THE CITY OF ROCKWALL, ROCKWALL COUNTY TEXAS, AS PREVIOUSLY AMENDED, SO AS TO GRANT A SPECIFIC USE PERMIT (SUP) TO ALLOW OUTSIDE STORAGE IN A LIGHT INDUSTRIAL (LI) DISTRICT WITHIN THE IH-30 OVERLAY (IH-30 OV) DISTRICT ON A 4.4317-ACRE PARCEL OF LAND, IDENTIFIED AS TRACT 22-01 OF THE R. IRVINE SURVEY, ABSTRACT NO. 120, CITY OF ROCKWALL, ROCKWALL COUNTY, TEXAS; AND MORE SPECIFICALLY DEPICTED IN EXHIBIT 'A' OF THIS ORDINANCE: PROVIDING FOR SPECIAL CONDITIONS; PROVIDING FOR A PENALTY OF FINE NOT TO EXCEED THE SUM OF TWO THOUSAND DOLLARS (\$2,000.00) FOR EACH OFFENSE; PROVIDING FOR A SEVERABILITY CLAUSE: PROVIDING FOR A REPEALER CLAUSE: PROVIDING FOR AN EFFECTIVE DATE.

WHEREAS, the City has received a request from Raymond Jowers for the approval of a Specific Use Permit (SUP) to allow outside storage on a 4.4317-acre parcel of land being described as Tract 22-01, Abstract No. 120, City of Rockwall, Rockwall County, Texas, zoned Light Industrial (LI) District, addressed as 2260 E. IH-30 and being more specifically depicted in *Exhibit 'A'* of this ordinance, which herein after shall be referred to as the *Subject Property* and incorporated by reference herein; and

WHEREAS, the Planning and Zoning Commission of the City of Rockwall and the governing body of the City of Rockwall, in compliance with the laws of the State of Texas and the ordinances of the City of Rockwall, have given the requisite notices by publication and otherwise, and have held public hearings and afforded a full and fair hearing to all property owners generally, and to all persons interested in and situated in the affected area and in the vicinity thereof, the governing body in the exercise of its legislative discretion has concluded that the Unified Development Code (UDC) [Ordinance No. 04-38] of the City of Rockwall should be amended as follows:

NOW, THEREFORE, BE IT ORDAINED by the City Council of the City of Rockwall, Texas;

SECTION 1. That the approval of this ordinance shall supersede all requirements stipulated in *Ordinance No's. 08-38* and *17-20*;

SECTION 2. That the Unified Development Code (UDC) [*Ordinance No. 04-38*] of the City of Rockwall, as heretofore amended, be and the same is hereby amended so as to grant a Specific Use Permit (SUP) allowing *outside storage* as stipulated by Section 1, *Land Use Schedule,* of Article IV, *Permissible Uses,* the Unified Development Code (UDC) [*Ordinance No. 04-38*] on the *Subject Property;* and,

SECTION 3. That the Specific Use Permit (SUP) shall be subject to the requirements set forth in Section 5, *Industrial Districts*, and Subsection 6.06, *IH-30 Overlay (IH-30 OV) District*, of Section

6, Overlay Districts, of Article V, District Development Standards, of the Unified Development Code (UDC) [Ordinance No. 04-38] as heretofore amended and as may be amended in the future, and shall be subject to the following:

3.1 OPERATIONAL CONDITIONS

The following conditions pertain to the operation of outside storage on the *Subject Property* and conformance to these conditions are required for continued operations:

- 1) The Specific Use Permit (SUP) shall be valid for a period of three (3) years from the date of the approval of this ordinance. If an extension of the SUP is necessary, the owner shall submit a request in writing to staff no less than 90 days prior to the expiration of the SUP. Upon receipt of the request, the City Council shall review the SUP and determine if an extension of the SUP is permitted based on the development of FM-549 and the IH-30 overpass construction and/or other development activity in the area.
- 2) All outside display and outside storage of trailers shall generally conform to the concept plan depicted in Exhibit 'B' of this ordinance, which shall be incorporated herein by reference.
- 3) The outside display and outside storage of semi-trailers and tractor-trailers shall be prohibited.
- 4) City Council approval of the SUP includes a temporary waiver to certain engineering and fire department standards, including but not limited to, concrete paving requirements and the extension of a 12-inch water line from FM-549. Future development of the subject property will be subject to the Engineering and Fire Department standards in effect at the time of development.
- 5) In the event that the development expands the existing structure or adds additional buildings, the development will be subject to meet the requirements for fire protection.

3.2 COMPLIANCE

Approval of this ordinance in accordance with Subsection 2.05, City *Council Action*, of Article XI, *Zoning Related Applications*, of the Unified Development Code (UDC) will require compliance to the following:

1) Upon obtaining a building permit, should the homeowner fail to meet the minimum operational requirements set forth herein and outline in the Unified Development Code (UDC), the City Council may (*after proper notice*) initiate proceedings to revoke the Specific Use Permit (SUP) in accordance with Section 2.02.D(3) of Article XI, *Zoning Related Applications*, of the Unified Development Code (UDC).

SECTION 4. That the official zoning map of the City be corrected to reflect the changes in zoning described herein.

SECTION 5. That all ordinances of the City of Rockwall in conflict with the provisions of this ordinance be, and the same are hereby repealed to the extent of that conflict.

SECTION 6. Any person, firm, or corporation violating any of the provisions of this ordinance shall be deemed guilty of a misdemeanor and upon conviction shall be punished by a penalty of fine not to exceed the sum of *TWO THOUSAND DOLLARS (\$2,000.00)* for each offence and each and

every day such offense shall continue shall be deemed to constitute a separate offense.

SECTION 7. If any section or provision of this ordinance or the application of that section or provision to any person, firm, corporation, situation or circumstance is for any reason judged invalid, the adjudication shall not affect any other section or provision of this ordinance or the application of any other section or provision to any other person, firm, corporation, situation or circumstance, and the City Council declares that it would have adopted the valid portions and applications of the ordinance without the invalid parts and to this end the provisions of this ordinance shall remain in full force and effect.

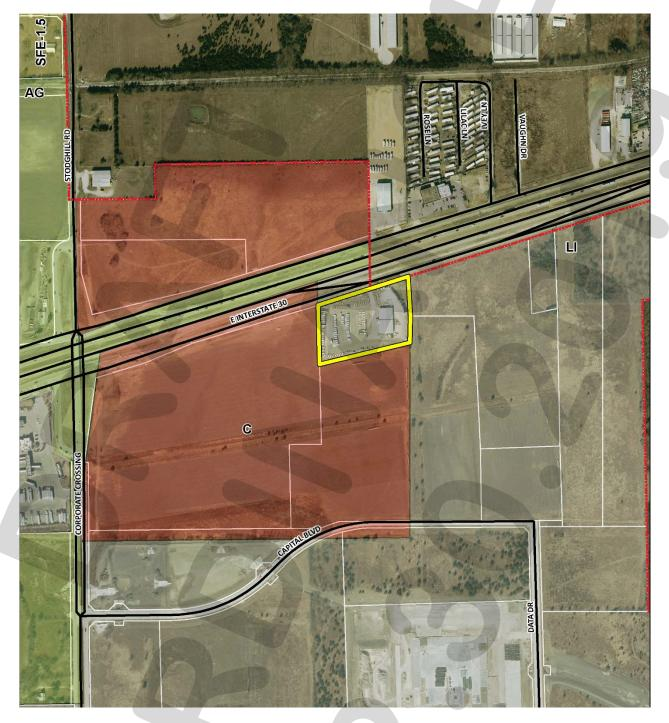
SECTION 8. That this ordinance shall take effect immediately from and after its passage.

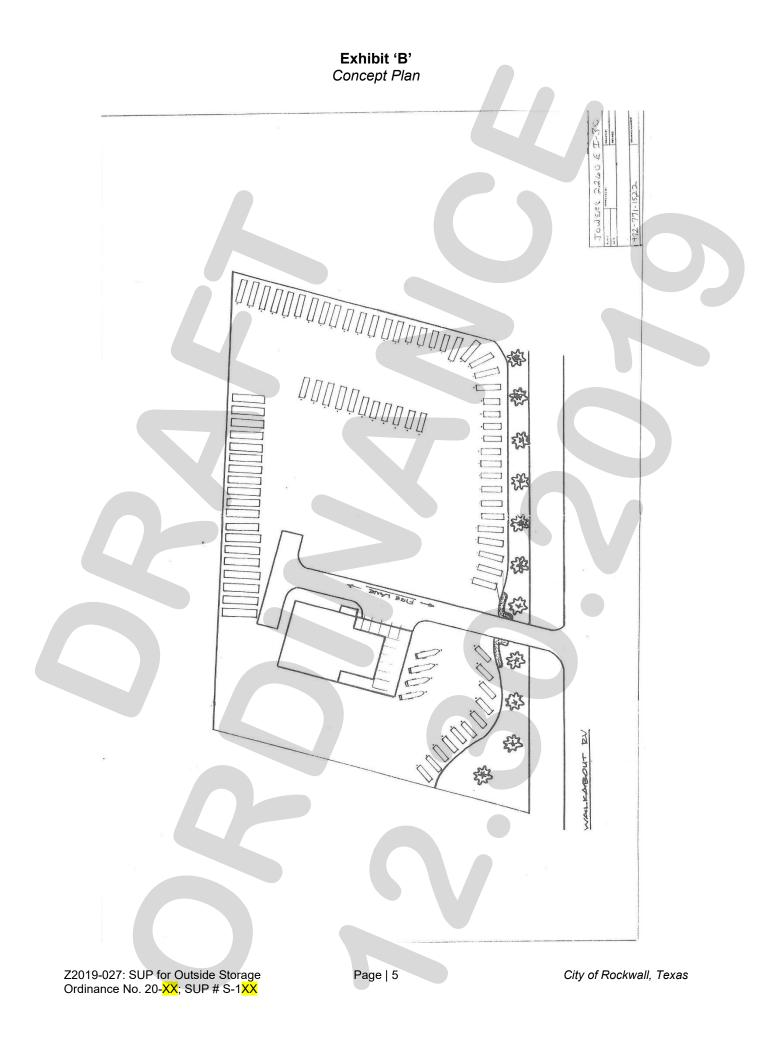
PASSED AND APPROVED BY THE CITY COUNCIL OF THE CITY OF ROCKWALL, TEXAS, THIS THE 3RD DAY OF FEBRUARY, 2020.

ATTEST:	Jim Pruitt, <i>Mayor</i>
Kristy Cole, <i>City Secretary</i>	
APPROVED AS TO FORM:	
Frank J. Garza, <i>City Attorney</i>	
1 st Reading: <u>January 20, 2020</u>	
2 nd Reading: <u>February 3, 2020</u>	

Exhibit 'A' Zoning Exhibit

<u>Address:</u> 2260 E. IH 30 <u>Legal Description:</u> Tract 22-01 of the R. Irvine Survey, Abstract No. 120





CITY OF ROCKWALL

PLANNING AND ZONING COMMISSION MEMORANDUM

PLANNING AND ZONING DEPARTMENT 385 S. GOLIAD STREET • ROCKWALL, TX 75087 PHONE: (972) 771-7745 • EMAIL: PLANNING@ROCKWALL.COM

TO:	Planning and Zoning Commission
FROM:	Ryan Miller, Director of Planning and Zoning
DATE:	January 14, 2020
SUBJECT:	Unified Development Code (UDC)

The current Unified Development Code (UDC) was adopted on June 7, 2004 by Ordinance No. 04-38. This document was originally assembled from the previous 1997 Comprehensive Zoning Ordinance. Since its adoption there have been a number of amendments to the UDC, with the most recent largescale amendment being adopted to address the legislative changes that came out of the 86th Legislative Session. This amendment was approved by the City Council on September 3, 2019 by Ordinance No. 19-32. Currently, the City uses MuniCode to codify all code amendments for the UDC and the Municipal Code of Ordinances. Upon the adoption of Ordinance No. 19-32, MuniCode sent a quote indicating that the codification of this ordinance into the UDC would cost ~\$7,826.00. After consideration of this cost, staff directed MuniCode not to codify the ordinance into the UDC and began working on an in-house version of the UDC that could be provided via the City's website at no additional cost to the City (*i.e. no* additional cost in the future to codify ordinances). Beyond being a minor cost savings, changing to an in-house process will allow code amendments to be published to the City's website in a timelier fashion than amendments are currently being published. Under the current process MuniCode codifies amendments once a quarter. This means an amendment passed right after codification may not be published for up to three (3) months. Since staff is already essentially codifying the code amendments when they prepare the ordinance, staff would be able to have the amendment published in the UDC by the next business day after adoption.

Under the proposed new version of the UDC, the UDC would be maintained through a PDF version via the City's website. It would retain all the same links and linking capabilities currently provided by MuniCode. The Municipal Code of Ordinances would remain in MuniCode (*this code is not amended as often as the UDC*) and a link to the new UDC would replace the current UDC link in MuniCode. Staff should note that this is similar to the way in which several other City's currently maintain their zoning ordinances (*e.g. South Lake, High Land Park, Frisco, etc.*), and to how the City of Rockwall maintains the *Engineering Standards of Design and Construction Manual*.

Through the adaption of the UDC from Municode, staff noticed several minor issues that were addressed in the new UDC. These issues and corrections are as follows:

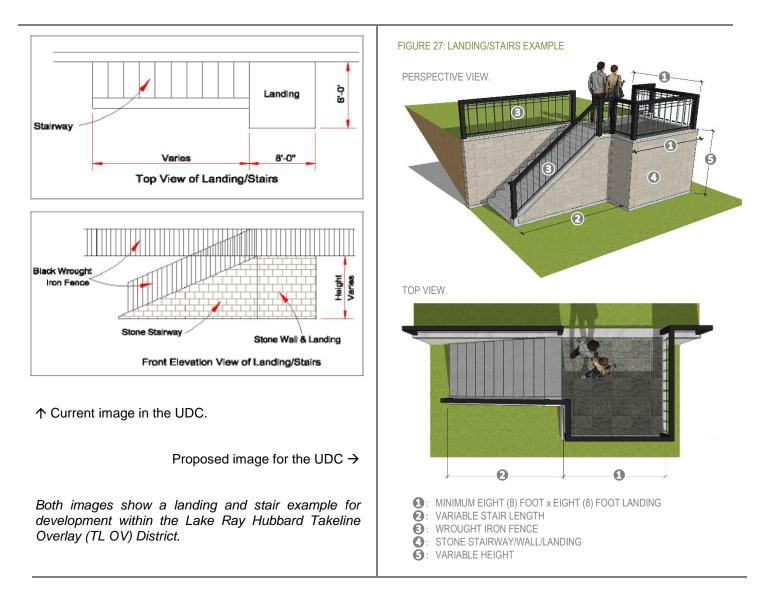
(1) <u>References</u>. The roman numerals used for the articles have led to confusion when staff has relayed information to the development community and the general public over the phone. This has been addressed by changing the roman numerals to a traditional numeric reference. Staff has also created a consistent reference system (*i.e. alpha numeric*) for all sections of the code. Previously numbers and letters were used interchangeably in various positions throughout the code. An example of the reference system used is as follows:

Article 01 | Title Section 01 | Title Subsection 01.01: Title (A) Section (1) Section (a) Section (1) Section (1) Section (2) <u>Language</u>. The terminology in the UDC was inconsistent throughout the various articles. For example, in certain sections the City Engineer is referred to as the City's Traffic Engineer, the City's Transportation Engineer, the city engineer, the City engineer, the City's Engineer. These terms were used interchangeably throughout the document. Staff has found that this can cause confusion for developers and citizens when reading and interpreting the code. Additional examples of terminology that staff standardized with this amendment is as follows:

Standardized Terminology	Current Terminologies
Director of Planning and Zoning	 Director of Planning and Zoning Director of Planning director of planning Director of Development Services Zoning Administrator Traffic Planner
The Unified Development Code (UDC)	 (1) this [Unified Development Code] (2) this UDC (3) the Zoning Code (4) this zoning code (5) the unified development code (6) the Unified Development Code
Chief Building Official	 (1) Building official (2) Building Official (3) building official (4) Chief Building Official
Feet	 (1) -feet (2) ft. (3) FT. (4) Feet (5) feet
City Council	 (6) Council (7) council (8) City Council (9) city council
Planning and Zoning Commission	 Planning and Zoning Commission Planning Commission planning commission planning and zoning commission

Other examples include various terminologies for the Architectural Review Board (ARB), Historic Preservation Officer (HPO), Board of Adjustments (BOA), and etc.

- (3) <u>Appendices</u>. Appendix C, Sign Ordinance, of the UDC currently only has reference to Chapter 32, Signs, of the Municipal Code of Ordinances, and contains no content. This appendix was removed from the UDC. In addition, Appendix E, Scenic Overlay (FM-740) Design Guidelines, of the UDC has largely been supplanted by the recent General Overlay District Standards, which were adopted as part of Ordinance No. 18-47. As a result, this appendix was removed from the UDC. Staff has provided a summary of the removed content for the City Council's review and consideration.
- (4) <u>Illustrations</u>. Some of the technical images contained in the UDC are dated and do not clearly convey the City's standards. Staff has already started to address this issue with recent text amendments; however, there are still a large number of illustrations that have not been updated. With the proposed UDC staff has replaced all of the outdated images. These images <u>do not</u> change the requirements and are only intended to provide a clear vision of what the City is trying to achieve through the codes text. An example of the older technical drawings in comparison to the proposed technical drawings is as follows:



In addition to the proposed minor changes, staff did identify some clarifications/changes of recently adopted ordinances that could represent substantial changes; however, staff believes that when the previous ordinances were adopted this was the intent of the proposed ordinances. These changes are as follows:

(1) Accessory Structures. Changes to the accessory structure standards were adopted with Ordinance No. 18-47. The intent of this ordinance was to off-set the number of accessory structures that the City Council was seeing through the Specific Use Permit (SUP) process and to update the accessory building standards. As part of this amendment a chart was created to better convey the accessory structure standards and to consolidate the standards into to one section of the code for easier reference (prior to this ordinance the accessory structure standards were in several various sections of the code). With the passage of HB2439, the City Council adopted Ordinance No. 19-32, which reverted the accessory building standards back to requiring a Specific Use Permit (SUP) when a structure did not meet the minimum standards. The current standards allow a minimum accessory structure of 144 SF in the majority of the City's single-family districts by-right with the ability to request larger sizes through a SUP; however, carports were granted the ability to be up to 500 SF. Unintentionally, pergolas and covered porches were omitted from the ordinance, and were intended to be treated the same as carports. Staff is proposing changes to fix this issue and has included a markup to show the City Council what would be changing in the attached packet. Staff should point out that this change would reduce the number of Specific Use Permits (SUPs) the City Council sees concerning accessory structures.

(2) <u>Residential Fences</u>. Recently, the City Council adopted changes to the fence standards as part of Ordinance No. 19-32. Contained in this ordinance were changes to the residential fence standards outlining the orientation and materials permitted for new and replacement residential fences. Also included in this section was a clause that allowed residence not meeting the material and orientation standards the ability to request a special exception to the standards from the Planning and Zoning Commission; however, included in this section was a statement stating that these special exceptions would be subject to the exception requirements contained in Article 11, Development Applications and Review Procedures, of the UDC. Staff had intended to include the word <u>not</u> in this section because the exception standards contained in the referenced section were intended to regulate commercial developments. Staff is proposing changes to fix this issue and has included a markup to show the City Council what would be changed in the attached packet.

While none of these issues -- with the exception of the cost for codification and potentially the changes to the adopted ordinances -- are major issues, staff was inclined to address these problems once it was decided that the Unified Development Code (UDC) could effectively be removed from MuniCode and maintained *in-house*. Staff should note that while these changes are being proposed the adoption of this proposal remains a discretionary decision for the Planning and Zoning Commission and City Council. Should the request be denied, staff will contact MuniCode and have *Ordinance No. 19-32* codified at the price provided.

In response to this proposal, staff has provided the Planning and Zoning Commission with a separate link to the updated UDC. In addition, a paper copy of the UDC will be provided at the meeting. Staff has also published a notice of public hearing in the Rockwall Herald Banner in accordance with all applicable state laws and Subsection 2.03(A)(3) of Article XI, *Development Applications and Review Procedures*, of the UDC. Should the Planning and Zoning Commission have any questions, staff will be available at the meeting on <u>January 14, 2020</u>.

SUBSECTION 7.04: ACCESSORY STRUCTURE DEVELOPMENT STANDARDS

		ACCESSC	RY STRUCTU	JRES & ACCE	SSORY BUILD	DINGS ^{1 & 3}			AS,
	NING DISTRICTS OR ACCESSORY STRUCTURE TYPE → NT STANDARDS ↓	SINGLE FAMILY ESTATE 1.5 (SFE-1.5) DISTRICT	SINGLE FAMILY ESTATE 2.0 (SFE-2.0) DISTRICT	SINGLE FAMILY ESTATE 4.0 (SFE-4.0) DISTRICT	ALL OTHER SINGLE-FAMILY ZONING DISTRICTS (I.E. SF-7, SF-8.4, SF-10, SF-16 & SF-1)	TWO FAMILY (2F) DISTRICT	PORTABLE ACCESSORY BUILDING 0 SF – 120 SF ⁸	DETACHED GARAGE 889	COVERED PORCHES, PERGOLAS, AND CARPORTS 788
NUMBER OF ACCESSORY STRUCTURES OR NUMBER OF SPECIFIC ACCESSORY STRUCTURE		2 2	2 2	2 2	2	1	1	1	1 <mark>12</mark>
MAXIMUM SF OF ACCESSORY STRUCTURE 5		1,000 <mark>2</mark>	1,000 <mark>2</mark>	1,250 <mark>2</mark>	144 6	100	120	625	500 <mark>11</mark>
	REAR (FEET)	10	10	10	3	3	3	10	10 <mark>10 & 11</mark>
MINIMUM SETBACKS	REAR W/ ALLEYWAY (FEET)	20 <mark>4</mark>	20 <mark>4</mark>	20 <mark>4</mark>	3	3	3	20 4	20 <mark>10 & 11</mark>
S B	SIDE (FEET)	SEE ZONING DISTRICT	SEE ZONING DISTRICT	SEE ZONING DISTRICT	SEE ZONING DISTRICT	3	3	SEE ZONING DISTRICT	SEE ZONING DISTRICT 10 & 11
BETWEEN BUILDINGS (FEET)		10	10	10	6	3	3	10	10
BUILDING HEIGHT (FEET) ⁸		15	15	15	15	10	10	15	15

ADDITIONAL REQUIREMENTS:

- 1: ACCESSORY BUILDINGS AND ACCESSORY STRUCTURES SHALL BE ACCESSORY TO A RESIDENTIAL USE AND LOCATED ON THE SAME LOT. UNLESS STIPULATED ABOVE, ONLY TWO (2) ACCESSORY STRUCTURES ARE PERMITTED PER SINGLE-FAMILY LOT; EXCLUDING CARPORTS THAT ARE INTEGRATED INTO THE MAIN ACCESSORY STRUCTURE.
- 2: IF MORE THAN ONE (1) ACCESSORY BUILDING IS PROPOSED OR IF AN ACCESSORY BUILDING, 625 SF OR LESS, IS EXISTING THEN THE MAXIMUM ACCESSORY BUILDING THAT CAN BE CONSTRUCTED IS 400 SF. IF THERE IS AN EXISTING ACCESSORY BUILDING GREATER THAN 625 SF NO ADDITIONAL ACCESSORY BUILDINGS OR STRUCTURES ARE PERMITTED.
- 3: ACCESSORY BUILDINGS AND STRUCTURES SHALL BE ARCHITECTURALLY COMPATIBLE WITH THE PRIMARY STRUCTURE, AND BE SITUATED BEHIND THE FRONT FAÇADE OF THE PRIMARY STRUCTURE.
- 4: IF THE ACCESSORY BUILDING DOES NOT HAVE GARAGE DOORS FACING THE ALLEYWAY THE SETBACK IS THE SAME AS THE BASE ZONING DISTRICT.
- 5: ACCESSORY BUILDINGS AND STRUCTURES NOT MEETING THE SIZE REQUIREMENTS STIPULATED BY THIS SECTION SHALL REQUIRE A SPECIFIC USE PERMIT (SUP).
- 6: EACH PROPERTY SHALL BE PERMITTED ONE (1) DETACHED GARAGE UP TO 625 SF AND ONE (1) ACCESSORY BUILDING UP TO 144 SF.
- 7: IN RESIDENTIAL DISTRICTS, CARPORTS MUST BE OPEN ON AT LEAST TWO (2) SIDES, ARCHITECTURALLY INTEGRATED INTO THE PRIMARY STRUCTURE, AND BE LOCATED 20-FEET BEHIND THE CORNER OF THE FRONT FAÇADE AND MEET THE GARAGE SETBACK ADJACENT TO AN ALLEY. PORTE-COCHERES ARE NOT CONSIDERED CARPORTS, AND ARE ALLOWED, IF THEY ARE ATTACHED AND INTEGRAL WITH THE DESIGN OF THE HOUSE.
- 8: TWO (2) STORY ACCESSORY BUILDINGS OR STRUCTURES SHALL BE PROHIBITED.
- 9. SHALL INCLUDE A MINIMUM OF ONE (1) GARAGE BAY DOOR LARGE ENOUGH TO PULL A STANDARD SIZE MOTOR VEHICLE THROUGH.
- 10: COVERED PORCHES AND PERGOLAS THAT ARE DETACHED OR NOT CONTIGOUS WITH THE PRIMARY STRUCTURE SHALL BE PERMITTED TO BE LOCATED WITHIN THREE (3) FEET OF THE REAR (OR REAR WITH ALLEYWAY) AND SIDE YARD PROPERTY LINE.
- 11: COVERED PORCHES AND PERGOLAS THAT ARE ATTACHED OR CONTIGOUS WITH THE PRIMARY STRUCTURE SHALL BE EXEMPTED FROM THE SIZE RESTRICTIONS BUT SHALL BE REQUIRED TO MEET THE SAME SETBACKS AS THE PRIMARY STRUCTURE.
- 12: PERGOLAS ARE NOT SUBJECT TO THE NUMBER OF ACCESSORY STRUCTURE REQUIREMENTS, BUT DO COUNT AGAINST THE RESIDENTIAL LOT COVERAGE REQUIREMENTS FOR THE ZONING DISTRICT.

incorporate a decorative top rail and/or cap detailing the design of the fence.

- (2) <u>Transparent Fencing</u>. All transparent fencing shall be wrought iron that is a minimum of four (4) feet in height and a maximum of eight (8) feet in height. Transparent fencing is required adjacent to all perimeter roadways (*i.e. along the perimeter of the subdivision*), abutting open spaces, greenbelts and parks.
- (3) <u>Corner Lots</u>. Corner lot fences (*i.e. adjacent to a street, open space, or parks*) shall provide masonry columns at 45-feet off center spacing that begins at the rear of the property line. A solid cedar *board-on-board* panel fence that is a minimum of six (6) feet in height and a maximum of eight (8) feet in height shall be allowed between the masonry columns along the side and/or rear lot adjacent to an interior street. The fence shall be setback from the side property line adjacent to a street a minimum of five (5) feet. The property owner shall be required to maintain both sides of the fence.
- (4) <u>Perimeter Subdivision Fencing</u>. Perimeter subdivision fencing shall be constructed of six (6) foot tall tubular steel or wroughtiron type fencing with masonry columns, landscaping, and entry features. All common areas and perimeter subdivision fencing shall be maintained by a Homeowner's Association (HOA) as specified in the City's subdivision regulations.
- (5) <u>Exceptions</u>. The Planning and Zoning Commission may consider alternative materials that are permitted by <u>Subsection 08.02(B)</u> (e.g. vinyl or split rail fencing) or alternative screening for perimeter fencing (e.g. earthen berms with landscaping) on a case-by-case basis at the time of preliminary plat and/or site plan for all new residential subdivisions. These exceptions will not be subject to the approval criteria and voting requirements stipulated by <u>Section 09.01</u>, <u>Exceptions to the General Standards</u>, of Article 11, <u>Development Applications and Review Procedures</u>.
- (B) <u>Fence Standards for Existing and Infill Single-Family and Duplex</u> <u>Properties</u>. All fences being proposed in established residential areas (*i.e.* established single-family or duplex subdivision or areas) -- that are not regulated by a Planned Development District ordinance -- shall be architecturally compatible with the design, materials, and colors of the existing fences in the area; however, the following minimum standards shall apply to all fences requiring a fence permit in these areas:
 - (1) <u>Solid Fencing</u>. All solid fencing shall be constructed utilizing standard cedar fencing materials (spruce fencing is prohibited) that are a minimum of ½-inch or greater in thickness. Fences shall be constructed a minimum of six (6) feet in height and a maximum of eight (8) feet in height. Posts, fasteners, and bolts shall be formed from hot dipped galvanized or stainless steel. All cedar pickets shall be placed on the public side (i.e. facing streets, alleys, open space, parks, and/or neighboring properties). All posts and/or framing shall be placed on the private side (i.e. facing towards the home) of the fence. All wood fences shall be smooth-finished, free of burs and splinters, and be stained and sealed on both sides of the fence. Painting a fence with oil or latex based paint shall be prohibited. All solid fences shall incorporate a decorative top rail and/or cap detailing the design of the fence.

FIGURE 18: THROUGH LOTS

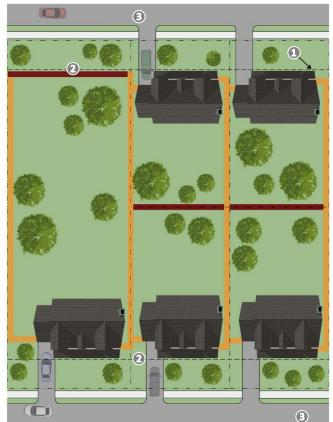
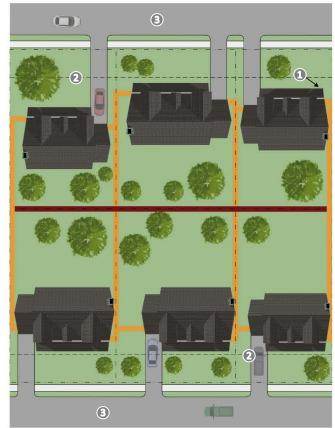


FIGURE 19: FENCES WITH COMMON REAR YARDS



(1): PORCH; (2): 20-FOOT BUILD LINE; (5): STREET; REAR YARD FENCE; SIDE YARD FENCE

(2) <u>Transparent Fencing</u>.

- (a) <u>Wrought Iron Fences</u>. All new transparent fencing shall be wrought iron that is a minimum of four (4) feet in height and a maximum of eight (8) feet in height.
- (b) Chain-Link Fences.
 - New Chain-Link Fences. New chain-link fences shall be prohibited.
 - (II) <u>Replacement of an Existing Chain-Link Fence</u>. Existing chain-link fences maybe replaced with a new vinyl coated, chain-link fence that is a minimum of four (4) feet in height and a maximum of six (6) feet in height. Replacement chain-link fences may only be placed in the location of the existing chainlink fence.
 - (III) <u>Chain-Link Fences in Conjunction with an Accessory</u> <u>Use</u>. Chain-link fences that are integral to the design of an accessory use (e.g. dog run, batting cage, etcetera) maybe be permitted; however, the fence shall be placed a minimum of ten (10) feet from the property lines unless completely screened from adjacent properties, open spaces, right-of-way, and parkland by a structure, fence or solid landscape screen.
- (3) <u>Special Exceptions</u>. The Planning and Zoning Commission may consider alternative materials that are permitted by <u>Subsection 8.02(B)</u> (e.g. vinyl or split rail fencing) and/or alternative fence standards on a case-by-case basis. These exceptions will <u>not</u> be subject to the approval criteria and voting requirements stipulated by <u>Section 09.01</u>, <u>Exceptions to the</u> <u>General Standards</u>, of Article 11, <u>Development Applications</u> and <u>Review Procedures</u>.
- (C) <u>Fence Standards for Agricultural and Single-Family Estate</u> <u>Properties</u>. Fences in the Agricultural (AG), Single-Family Estate 1.5 (SFE-1.5), Single-Family Estate 2.0 (SFE-2.0), and Single-Family Estate 4.0 (SFE-4.0) Districts shall meet all the requirements stipulated for <u>Subsections 08.03(A)</u> & <u>08.03(B)</u>; however, a metal split-rail or pipe fencing shall be permitted in these districts. Metal split-rail or pipe fencing shall be a minimum of four (4) feet and a maximum of eight (8) feet in height.

FIGURE 14: EXAMPLES OF SPLIT-RAIL AND/OR PIPE FENCING



- (D) Fence Placement.
 - <u>Fences in the Rear and Side Yard</u>. Fences may be placed in the rear and side yards; however, the following conditions shall apply:



- (a) <u>Side Yard Fences</u>. Side yard fences shall not extend beyond the front façade of a single-family structure. In cases where a structure has a front porch or other encroachment, the fence shall not extend beyond where the front porch or encroachment meets the front façade of the single-family structure (as depicted in Figure 18).
- (b) <u>Abutting an Alleyway</u>. Fences abutting an alleyway are permitted to be constructed on the side or rear property lines (as depicted in Figure 14).
- (c) <u>Through Lots</u>. Fences proposed for Through Lots (i.e. lots that have street frontage adjacent to the front and rear yard property lines) may construct a fence on the rear yard property line if all lots within the block have the same lot configuration (i.e. if all lots are Through Lots fronting in the same direction) (as depicted in Figure 15). If a Through Lots' rear property line is adjacent to a house, the rear yard fence for the Through Lot shall not extend past the front yard building line (as depicted in Figure 17).
- (d) <u>Corner Lots</u>. Corner lots shall be permitted to construct a fence along the side yard property line adjacent to a street (as depicted in Figure 14); however, in cases where a house is facing in the same direction as the side yard of a corner lot, the side yard fence adjacent to the street shall not extend beyond the front yard building setback (as depicted in Figure 16).
- (2) <u>Fences in the Front Yard</u>. No fence shall be constructed in the front yard of a residential property without being granted an exception from the Planning and Zoning Commission unless specifically permitted by Subsection 08.03(D)(3). For the purposes of this provision the front yard is defined as the area between the front façade of the primary structure and the front property line (as depicted in Figure 14). The Planning and Zoning Commission may authorize the issuance of an exception for the construction of a front yard fence subject to the following provisions:
 - (a) <u>Wood Fences</u>. Wood fences that are 50% transparent (e.g. as depicted in Figure 14) shall not exceed 42-inches in height.
 - (b) <u>Wrought Iron or Decorative Metal Fences</u>. Wrought iron or decorative metal fences that are 50% transparent (*e.g. as depicted in Figure 14*) shall not exceed 48-inches in height.
 - (c) <u>Opaque Fences</u>. Opaque fences are prohibited in the front yard of residential properties.

In considering a front yard fence, the Planning and Zoning Commission may require applicants to provide additional information, plans, drawings, and/or other information concerning the proposed front yard fence. In addition, the Planning and Zoning Commission may establish additional conditions of construction for any fence.

(3) <u>Exemptions to the Front Yard Fence Requirements</u>. The following front yard fences are exempted from the exception process for front yard fences:

REMOVED WITH THIS AMENDMENT

Appendix E - SCENIC OVERLAY (FM 740) DESIGN GUIDELINES

The following guidelines have been developed by the architectural board of review and approved by the Rockwall city council on August 7, 1989, for the use by developers and builders for development within the Scenic Overlay District. These guidelines are based on the provisions of the Scenic Overlay District zoning classification within the [Unified Development Code] and are designed to provide builders and developers within the district with an outline of the goals and objectives of the city in regard to development within the district.

USE APPROPRIATENESS

The board may offer review and comment on the appropriateness of a proposed development only when formal approval of the use by the planning and zoning commission and council is part of the request as submitted. If use is a consideration in the review process the following guidelines will be used by the board in formulating its recommendation:

- a. Is the use indicated in the master land use plan?
- b. Is the existing road system adequate to handle the proposed development?
- c. Is the use compatible with surrounding uses?
- d. Is there adequate buffering between the proposed site and the adjacent uses?
- e. Can existing utilities handle the proposed development?

Regardless of whether the board determines to offer a recommendation on the proposed land use or what that recommendation is, the board will develop recommendations on the proposed development in accordance with the following guidelines.

SITE PLAN

Submission. The following items shall be submitted for all development applications located in the Overlay District. Additional information may be required during the review of the plan:

- 1. A complete site plan and application with all required information shall be submitted in the form and number required.
- 2. Landscape plans meeting the requirements of the city's current landscape ordinance shall accompany or be included on any site plan submissions.
- 3. Building elevations showing all sides of any proposed structure shall accompany all site plan submissions within the district in accordance with the guidelines.

Guidelines. The following guidelines shall be followed in the development of all site plans within the Overlay District:

- 1. Proposed development within the district should utilize the existing topography to the extent reasonable.
- 2. All driveways should be kept to a minimum width and shared access should be utilized to the extent reasonable.
- 3. All exterior lighting and signage materials shall blend with the main structure in color and design. All lighting shall be designed so that the light does not glare into any adjacent street or across adjacent property lines. All pole mounted lights should be constructed of metal and should generally not exceed a height of 20 feet.

Evaluation. Evaluation of development plans within the district shall include the following factors:

- 1. Compliance with the city's current zoning, subdivision, and landscape requirements.
- 2. Adequate circulation both within the site and between adjacent sites if applicable.
- 3. Adequate access into and out of the proposed site.
- 4. Impact of the proposed development on existing views from the site or from adjacent sites.
- 5. How well the proposed development utilizes the existing topography.
- 6. How well existing trees on the site are preserved.

- 7. Compatibility of the proposed exterior lighting with the proposed development and with surrounding development.
- 8. Adequacy of drainage both from and through the site.

BUILDING PLAN/ELEVATIONS

Submission. Building plans and elevations drawings shall include the following:

- 1. All information required on the site plan application for submittal to the city.
- 2. The elevations shall be drawn to scale and shall include the following minimum information:
 - a. Proposed exterior wall materials and colors.
 - b. Design of proposed fascia treatment including materials and color, if applicable.
 - c. Design of proposed window and door openings.
 - d. Design of proposed wall signage, if applicable.
 - e. Design of any proposed unique architectural features.
 - f. Proposed roof design and proposed roof materials.
 - g. Typical front wall cross section.

Guidelines.

Exterior building materials. The following materials are recognized by the city council and the architectural board of review as meeting the standards of the masonry requirement of the district:

- 1. Brick (excluding concrete block brick).
- 2. Stone, granite, marble, and other built up panels of these materials.
- 3. Glass in conjunction with the above materials.

Tilt or poured in place concrete walls, or stucco or any other similar synthetic plaster such as Synergy or Drivet, or 100 percent glass materials are generally discouraged for use within the district.

Roof design. The following roof designs are recognized by the city council and the architectural board of review as meeting the standards of the Overlay District:

- 1. Hip roof.
- 2. Gable roof.
- 3. Mansard roof.

Visible flat roof designs are generally discouraged within the Overlay District; however, screening elements on all sides would be considered.

Generally, typical residential roofing materials such as wood shingles and composition shingles are discouraged from within the district for nonresidential uses.

Evaluation. Evaluation of the proposed building plans and elevations shall include the following factors:

1. Does the proposed building comply with the city's existing ordinances?

How well does the proposed building blend with the existing development architecturally?
 SIGNAGE

Signs located in the Overlay District shall comply with the provisions of the city's sign ordinance. Generally, freestanding permanent signs are required to be constructed as monument signs not exceeding five feet in height.

Submission. The following items regarding proposed signage shall be included on the site plan:

- 1. Typical design of all freestanding and wall signs including dimensions, materials, colors and type of lighting.
- 2. Proposed location of all freestanding signs.

Guidelines. Signage within the Overlay District shall meet the following guidelines:

- 1. Signage should blend with the main structures in color, design and size.
- 2. Lighting of signage should generally be accomplished by back lighting or with accent lighting only.

Evaluation. Evaluation of signage shall include the following factors:

- 1. Compliance with the current sign ordinance of the city.
- 2. Acceptable blending of the proposed signage with the main structures and the overall development. LANDSCAPING

Submission. The following items regarding landscaping shall be included with the site plan:

1. Landscape plan meeting the requirements of the current landscaping ordinance and [Unified Development Code].

Guidelines. Adequate landscaping will enhance the view as seen by vehicular traffic within the Overlay District, as well as contribute to the aesthetics and development quality of individual tracts within the district and is therefore strongly encouraged. Large trees equal to one for every 30 feet of frontage on all roadways designated as collectors or arterials shall be provided.

Evaluation.

- 1. Compliance with the current landscaping regulations of the city.
- 2. Optimum use of existing landscaping and protection of existing trees.
- 3. Enhancement of the overall development and blend with existing surrounding landscaping.

DEVELOPMENT STANDARDS

Development proposed within the district shall comply with all development standards of the City of Rockwall, including the subdivision standards of design and the standards found in the [Unified Development Code].

Guidelines. The following items shall be considered in site plan design within the Overlay District:

1. Future median breaks will be generally located as shown on the approved median design. Development of driveway locations and shared access should conform to the approved design.

CITY OF ROCKWALL

ORDINANCE NO. <u>20-XX</u>

AN ORDINANCE OF THE CITY COUNCIL OF THE CITY OF ROCKWALL, TEXAS, AMENDING THE UNIFIED DEVELOPMENT CODE (UDC) OF THE CITY OF ROCKWALL, AS HERETOFORE AMENDED, BY SUPERSEDING *ORDINANCE NO. 04-38* AND ALL SUBSEQUENT AMENDMENTS AND ADOPTING THE REVISED UNIFIED DEVELOPMENT CODE (UDC) DEPICTED IN *EXHIBIT 'A'* OF THIS ORDINANCE; PROVIDING FOR A PENALTY OF FINE NOT TO EXCEED THE SUM OF TWO THOUSAND DOLLARS (\$2,000.00) FOR EACH OFFENSE; PROVIDING FOR A SEVERABILITY CLAUSE; PROVIDING FOR A REPEALER CLAUSE; PROVIDING FOR AN EFFECTIVE DATE.

WHEREAS, the City has initiated a comprehensive amendment of the City of Rockwall's Unified Development Code [*Ordinance No. 04-38*]; and,

WHEREAS, the Planning and Zoning Commission of the City of Rockwall and the governing body of the City of Rockwall in compliance with the laws of the State of Texas and the ordinances of the City of Rockwall have given the requisite notices by publication and otherwise, and have held public hearings and afforded a full and fair hearing to all property owners generally and to all persons interested in and situated in the city's corporate boundaries, and the governing body in the exercise of its legislative discretion, has concluded that the Unified Development Code [*Ordinance No. 04-38*] should be amended as follows:

NOW, THEREFORE, BE IT ORDAINED BY THE CITY COUNCIL OF THE CITY OF ROCKWALL, TEXAS:

SECTION 1. That the approval of this ordinance shall supersede all requirements stipulated in *Ordinance No. 04-38* and all of its subsequent amendments;

SECTION 2. That the Unified Development Code (UDC) has been established to ensure that development in the City of Rockwall be held to the minimum requirements contained within the document to ensure promotion of the public's health, safety, morals, and general welfare. The Unified Development Code (UDC) is not intended by this ordinance to interfere with or abrogate or annul any easements, covenants or any other agreements between parties, or any other statute, local ordinance or regulations, except that if the is ordinance imposes the most restrictive requirement or a higher standard in which case this ordinance will be the controlling ordinance.

SECTION 3. That all rights or remedies of the City are expressly saved as to any and all violations of previous zoning regulations or amendments thereto, of said City that have accrued at the time of the effective date of this ordinance; and to such accrued violations, the City and the courts shall have all the powers that existed prior to the effective date of this ordinance; and that all existing violations of previous zoning regulations which would otherwise become non-conforming uses under this ordinance, but shall be violations of this ordinance in the same manner that they were violations of prior zoning regulations.

SECTION 4. That if any section, paragraph, or provision of this ordinance or the application of that section, paragraph, or provision to any person, firm, corporation or situation is for any reason judged invalid, the adjudication shall not affect any other section, paragraph, or provision of this ordinance or the application of any other section, paragraph or provision to any other person, firm, corporation or situation, nor shall adjudication affect any other section, paragraph, or provision of the Unified Development Code [*Ordinance No. 04-38*], and the City Council declares that it would have adopted the valid portions and applications of the ordinance without the invalid parts and to this end the provisions for this ordinance are declared to be severable;

SECTION 5. That this ordinance shall take effect immediately from and after its passage and the publication of the caption of said ordinance as the law in such cases provides;

PASSED AND APPROVED BY THE CITY COUNCIL OF THE CITY OF ROCKWALL, TEXAS, THIS THE 3RD DAY OF FEBRUARY, 2020.

	Jim Pruitt, <i>Mayor</i>
ATTEST:	
Kristy Cole, City Secretary	
APPROVED AS TO FORM:	
Frank J. Garza, City Attorney	
1st Deadings January 21, 2020	
1 st Reading: <u>January 21, 2020</u>	
2 nd Reading: <u>February 3, 2020</u>	

EXHIBIT 'A': UNIFIED DEVELOPMENT CODE (UDC)



CITY OF ROCKWALL | UNIFIED DEVELOPMENT CODE

UNIFIED DEVELOPMENT CODE | ADOPTION AND SUMMARY OF AMENDMENTS

This table provides a summary of all ordinances that were adopted by the City Council amending the Unified Development Code (UDC). Ordinances adopted and not listed below have been omitted as repealed, superseded or not of a general and permanent nature.

ORD. NO.	DATE OF ADOPTION	CASE NUMBER	SUMMARY
		Z2019-028	Adoption of the new Unified Development Code (UDC); amending the previous Unified Development Code (UDC) in its entirety.

UNIFIED DEVELOPMENT CODE | TABLE OF CONTENTS

ARTICLE 01 | GENERAL PROVISIONS

SECTION 01 SHORT TITLE	1-2
SECTION 02 AUTHORITY	
SECTION 03 JURISDICITION	1-2
SECTION 04 PURPOSE	1-2
SECTION 05 EFFECTIVE DATE AND APPLICABILITY	
SECTION 06 APPLICABILITY OF EXISTING REGULATIONS	1-2
SECTION 07 RELATIONSHIP TO COMPREHENSIVE PLAN, THOROUGHFARE PLAN AND OPEN SPACE PLAN	
SECTION 08 COMPLIANCE WITH CODE REQUIRED	
SECTION 09 DIAGRAMS AND DRAWINGS	1-3
SECTION 10 SEVERABILITY	1-3

ARTICLE 02 | DEVELOPMENT REVIEW AUTHORITY

SECTION 01 BOARDS, COMMISSIONS, AND ADMINISTRATIVE STAFF	2-2
SECTION 02 CITY COUNCIL	
SUBSECTION 02.01: AUTHORITY	
SECTION 03 PLANNING AND ZONING COMMISSION	
SUBSECTION 03.01: CREATION AND MEMBERSHIP	
SUBSECTION 03.02: POWERS AND DUTIES	
SUBSECTION 03.03: PROCEDURES	
SUBSECTION 03.04: APPROVAL AUTHORITY	
SECTION 04 BOARD OF ADJUSTMENTS	2-3
SUBSECTION 04.01: ORGANIZATION	
SUBSECTION 04.02: PROCEDURES	
SUBSECTION 04.03: JURISDICITION	2-4
SUBSECTION 04.04: CRITERIA FOR GRANTING VARIANCES	2-5
SUBSECTION 04.05: ACTIONS OF THE BOARD	2-5
SUBSECTION 04.06: APPEALS ON THE SAME MATTER	2-5
SUBSECTION 04.07: EFFECTIVE DATE	2-5
SUBSECTION 04.08: APPEAL FROM BOARD	
SECTION 05 HISTORIC PRESERVATION ADVISORY BOARD	2-6
SUBSECTION 05.01: ORGANIZATION	2-6
SUBSECTION 05.02: DESIGNATION OF LANDMARKS IN THE CITY	
SUBSECTION 05.03: CERTIFICATES OF APPROPRIATENESS (COA)	2-7
SECTION 06 ARCHITECTURAL REVIEW BOARD	2-7
SUBSECTION 06.01: CREATED	
SUBSECTION 06.02: TERMS OF OFFICE; QUALIFICATIONS	2-7
SUBSECTION 06.03: DUTIES	
SUBSECTION 06.04: OFFICERS	
SUBSECTION 06.05: VOTING	
SECTION 07 DIRECTOR OF PLANNING AND ZONING	
SUBSECTION 07.01: QUALIFICATIONS	
SUBSECTION 07.02: POWERS AND DUTIES	
SECTION 08 HISTORIC PRESERVATION OFFICER	
SUBSECTION 08.01: APPOINTMENT	
SUBSECTION 08.02: POWER AND DUTIES	
SECTION 09 CHIEF BUILDING OFFICIAL	
SUBSECTION 09.01: QUALIFICATIONS	
SUBSECTION 09.02: POWERS AND DUTIES	2-9

ARTICLE 03 | ZONING DISTRICTS AND MAPS

SECTION 01 ZONING MAP	.3-2
SECTION 02 RULES FOR INTERPRETATION OF DISTRICT BOUNDARIES	
SUBSECTION 02.01: BOUNDARIES	.3-2
SECTION 03 REGULATIONS APPLICABLE TO ALL DISTRICTS	.3-3
SUBSECTION 03.01: GENERAL REGULATIONS	.3-3

SECTION 04 LISTING OF APPROVED PLANNED DEVELOPMENT (PD) DISTRICTS	
SECTION 05 LISTING OF APPROVED SPECIFIC USE PERMITS (SUP)	3-3
SECTION 06 ZONING UPON ANNEXATION	

ARTICLE 04 | PERMISSIBLE USES

SECTION 01 LAND USE SCHEDULE	
SUBSECTION 01.01: USE OF LAND AND BUILDINGS	4-2
SUBSECTION 01.02: LAND USE SCHEDULE	
SECTION 02 CONDITIONAL LAND USE STANDARDS AND DEFINITIONS	
SUBSECTION 02.01: DETERMINATION OF LAND USES	
SUBSECTION 02.02: LAND USE DEFINITIONS	
SUBSECTION 02.03: CONDITIONAL LAND USE STANDARDS	
SECTION 03 OTHER SPECIAL USE STANDARDS	
SUBSECTION 03.01: FARM ANIMALS AND HORSES	
SUBSECTION 03.02: TEMPORARY ACCOMODATION FOR EMPLOYEES, CUSTORMERS AND VISITORS	
SUBSECTION 03.03: UTILITY DISTRIBUTION LINES	
SUBSECTION 03.04: UTILITY DISTRIBUTION LINES	
SUBSECTION 03.05: ALCOHOLIC BEVERAGE SALES	
SUBSECTION 03.06: ANTENNAS	
SECTION 04 FLOODPLAIN AREAS	
SUBSECTION 04.01: PERMITTED USES	
SUBSECTION 04.02: DUMPING, EXCAVATING OR FILLING FLOODPLAIN	
SUBSECTION 04.03: LOCAL FLOODING MAY OCCUR IN OTHER AREAS	
SECTION 05 TEMPORARY USES AND STRUCTURES	
SUBSECTION 05.01: TEMPORARY USES	
SUBSECTION 05.02: TEMPORARY USES	
SECTION 06 NONCONFORMING USES, STRUCTURES, AND SITES	
SUBSECTION 06.01: INTENT	
SUBSECTION 06.02: APPLICABILITY	
SUBSECTION 06.03: NONCONFORMING USES	
SUBSECTION 06.04: NONCONFORMING BUILDING OR SITES	4-18

ARTICLE 05 | DISTRICT DEVELOPMENT STANDARDS

SECTION 01 GENERAL STANDARDS	5-2
SUBSECTION 01.01: OPEN SPACE	5-2
SUBSECTION 01.02: SITE PLANS	
SUBSECTION 01.03: LOT CONFIGURATIONS	5-2
SUBSECTION 01.04: CALCULATION OF DENSITY	5-3
SUBSECTION 01.05: SCREENING STANDARDS	5-3
SUBSECTION 01.06: RESIDENTIAL ADJACENCY STANDARDS	5-4
SUBSECTION 01.07: PROJECTIONS INTO REQUIRED YARD OR COURT	
SUBSECTION 01.08: PUBLIC RIGHT-OF-WAY VISIBILITY	5-6
SECTION 02 AGRICULTURAL DISTRICTS	
SUBSECTION 02.01: AGRICULTURAL (AG) DISTRICT	5-6
SECTION 03 RESIDENTIAL DISTRICTS	
SUBSECTION 03.01: GENERAL RESIDENTIAL DISTRICT STANDARDS	
SUBSECTION 03.02: SINGLE-FAMILY ESTATE 1.5 (SFE-1.5) DISTRICT	5-8
SUBSECTION 03.03: SINGLE FAMILY ESTATE 2.0 (SFE-2.0) DISTRICT	5-8
SUBSECTION 03.04: SINGLE FAMILY ESTATE 4.0 (SFE-4.0) DISTRICT	5-8
SUBSECTION 03.05: SINGLE-FAMILY 1 (SF-1) DISTRICT	5-8
SUBSECTION 03.06: SINGLE-FAMILY 16 (SF-16) DISTRICT	
SUBSECTION 03.07: SINGLE-FAMILY 10 (SF-10) DISTRICT	
SUBSECTION 03.08: SINGLE-FAMILY 8.4 (SF-8.4) DISTRICT	
SUBSECTION 03.09: SINGLE-FAMILY 7 (SF-7) DISTRICT	
SUBSECTION 03.10: ZERO LOT LINE (ZL-5) DISTRICT	
SUBSECTION 03.11: TWO-FAMILY (2F) DISTRICT	
SUBSECTION 03.12: MULTI-FAMILY 14 (MF-14) DISTRICT	5-9

CITY OF ROCKWALL | UNIFIED DEVELOPMENT CODE

SECTION 04 COMMERCIAL DISTRICTS	5-10
SUBSECTION 04.01: GENERAL COMMERCIAL DISTRICT STANDARDS	
SUBSECTION 04.02: RESIDENTIAL-OFFICE (RO) DISTRICT	5-12
SUBSECTION 04.03: NEIGHBORHOOD SERVICES (NS) DISTRICT	5-12
SUBSECTION 04.04: GENERAL RETAIL (GR) DISTRICT	5-12
SUBSECTION 04.05: COMMERCIAL (C) DISTRICT	5-12
SUBSECTION 04.06: HEAVY COMMERCIAL (HC) DISTRICT	5-13
SUBSECTION 04.07: DOWNTOWN (DT) DISTRICT	5-13
SECTION 05 INDUSTRIAL DISTRICTS	5-24
SUBSECTION 05.01: GENERAL INDUSTRIAL DISTRICT STANDARDS	
SUBSECTION 5.02: LIGHT INDUSTRIAL (LI) DISTRICT	5-26
SUBSECTION 5.03: HEAVY INDUSTRIAL (HI) DISTRICT	5-26
SECTION 06 OVERLAY DISTRICTS	
SUBSECTION 6.01: OVERLAY DISTRICTS	
SUBSECTION 6.02: GENERAL OVERLAY DISTRICT STANDARDS	
SUBSECTION 6.03: HISTORIC OVERLAY (HO) DISTRICT	5-30
SUBSECTION 6.04: - NORTH GOLIAD CORRIDOR OVERLAY (NGC OV) DISTRICT	
SUBSECTION 6.05: - SOUTHSIDE RESIDENTIAL NEIGHBORHOOD OVERLAY (SRO) DISTRICT	
SUBSECTION 6.06: IH-30 OVERLAY (IH-30 OV) DISTRICT	
SUBSECTION 6.07: SH-205 OVERLAY (SH-205 OV) DISTRICT	
SUBSECTION 6.08: SCENIC OVERLAY (SRO) DISTRICT	
SUBSECTION 6.09: SH-66 OVERLAY (SH-66 OV) DISTRICT	
SUBSECTION 6.10: SH-205 BY-PASS OVERLAY (SH-205 BY OV) DISTRICT	
SUBSECTION 6.11: NORTH SH-205 OVERLAY (N. SH-205 OV) DISTRICT	5-46
SUBSECTION 6.12: EAST SH-66 OVERLAY (E. SH-66 OV) DISTRICT	5-46
SUBSECTION 6.13: FM-549 OVERLAY (FM-549 OV) DISTRICT	
SUBSECTION 6.14: SH-276 OVERLAY (SH-276 OV) DISTRICT	
SUBSECTION 6.15. LAKE RAY HUBBARD TAKELINE OVERLAY (TL OV) DISTRICT	
SUBSECTION 6.16: VARIANCES TO THE GENERAL OVERLAY DISTRICT STANDARDS	
SECTION 07 DISTRICT DEVELOPMENT STANDARDS	5-59
SUBSECTION 7.01: RESIDENTIAL DISTRICT DEVELOPMENT STANDARDS	
SUBSECTION 7.02: MULTI-FAMILY DISTRICT DEVELOPMENT STANDARDS	
SUBSECTION 7.03: NON-RESIDENTIAL DISTRICT DEVELOPMENT STANDARDS	
SUBSECTION 7.04: ACCESSORY STRUCTURE DEVELOPMENT STANDARDS	5-63

ARTICLE 06 | PARKING AND LOADING

SECTION 01 PURPOSE	6-2
SUBSECTION 01.01: PARKING	6-2
SUBSECTION 01.02: LOADING	6-2
SECTION 02 APPLICABILITY	6-2
SUBSECTION 02.01: CONSTRUCTION OR CREATION OF USE	6-2
SUBSECTION 02.02: CHANGE OF USE	6-2
SUBSECTION 02.03: EXPANSION OF AN EXISTING USE	6-2
SUBSECTION 02.04: RENOVATION OR REDEVELOPMENT	6-2
SECTION 03 GENERAL PROVISIONS	6-2
SUBSECTION 03.01: CALCULATION OF SPACES	6-2
SUBSECTION 03.02: PAVING MATERIALS	6-2
SUBSECTION 03.03: LOCATION OF COMMERCIAL PARKING AND LOADING SPACES	
SUBSECTION 03.04: LIGHTING OF PARKING AND LOADING AREAS	6-3
SUBSECTION 03.05: PAY PARKING LOTS	6-3
SUBSECTION 03.06: SHARED PARKING/CROSS ACCESS	6-3
SECTION 04 RESIDENTIAL PARKING	6-3
SUBSECTION 04.01: LOTS LESS THAN FIVE (5) ACRES	6-3
SECTION 05 OFF-STREET PARKING REQUIREMENTS	6-3
SUBSECTION 05.01: OFF-STREET PARKING REQUIREMENTS	6-3
SUBSECTION 05.02: CONVENTIONS USED IN PARKING REQUIREMENT SCHEDULE	
SUBSECTION 05.03: OFF-STREET PARKING STANDARDS	6-4
SUBSECTION 05.04: HANDICAPPED PARKING	6-4

SECTION 06 OFF-STREET LOADING REQUIREMENTS	6-4
SUBSECTION 06.01: APPLICABILITY	6-4
SUBSECTION 06.02: LIGTING OF LOADING AREAS	6-5
SUBSECTION 06.03: DUMPSTER TRASH RECEPTACLES	
SUBSECTION 06.04: SIZE	6-5
SUBSECTION 06.05: OFF-STREET LOADING REQUIREMENTS	

ARTICLE 07 | ENVIRONMENTAL PERFORMANCE

SECTION 01 PURPOSE	7-2
SECTION 02 APPLICABILITY	7-2
SECTION 03 OUTDOOR LIGHTING FOR NON-RESIDENTIAL PROPERTIES	7-2
SUBSECTION 03.01: DEFINITIONS	7-2
SUBSECTION 03.02: PROHIBITED LIGHTING	7-2
SUBSECTION 03.03: MINIMUM REQUIREMENTS	7-2
SUBSECTION 03.04: PLAN REQUIRED	7-3
SUBSECTION 03.05: NON-CONFORMING LIGHTING	7-3
SUBSECTION 03.06: EXEMPTIONS	7-3
SECTION 04 NOISE	7-3
SUBSECTION 04.01: IN GENERAL	7-3
SECTION 05 SMOKE AND PARTICULATE MATTER	
SUBSECTION 05.01: STANDARDS	
SUBSECTION 05.02: COMBINED STANDARDS	
SUBSECTION 05.03: STANDARDS MEASURED AT THE PROPERTY LINE	
SECTION 06 ODOROUSE MATTER	
SUBSECTION 06.01: APPLICABILITY	
SUBSECTION 06.02: DETERMINATION	
SECTION 07 TOXIC AND NOXIOUS MATTER	
SECTION 08 VIBRATION	
SECTION 09 FIRE OR EXPLOSIVE HAZARD MATERIAL	
SUBSECTION 09.01: EXPLOSIVE AND/OR FLAMMABLE MATERIAL	
SECTION 10 WATER AND WASTE POLLUTION	
SUBSECTION 10.01: WATER POLLUTION	
SUBSECTION 10.02: LIQUID OR SOLID WASTE	7-4

ARTICLE 08 | LANDSCAPE AND FENCE STANDARDS

SECTION 01 PURPOSE SECTION 02 APPLICATION OF ARTICLE	.8-2
SECTION 02 APPLICATION OF ARTICLE	.8-2
SUBSECTION 02.01: APPLICABILITY	.8-2
SUBSECTION 02.02: EXCEPTIONS TO THE LANDSCAPING STANDARDS	
SUBSECTION 02.03: EXCEPTIONS TO THE FENCE STANDARDS	
SECTION 03 LANDSCAPE PLAN	
SUBSECTION 03.01: LANDSCAPE PLAN SUBMITTAL	
SUBSECTION 03.02: APPROVAL OF A LANDSCAPE PLAN	.8-3
SECTION 04 APPROVED LANDSCAPE MATERIALS	.8-3
SECTION 05 LANDSCAPE STANDARDS	.8-3
SUBSECTION 05.01: LANDSCAPE BUFFERS	.8-3
SUBSECTION 05.02: LANDSCAPE SCREENING	.8-4
SUBSECTION 05.03: LANDSCAPE REQUIREMENTS	.8-6
SUBSECTION 05.04: IRRIGATION REQUIREMENTS	.8-7
SUBSECTION 05.05: XERISCAPING/SMARTSCAPING STANDARDS	.8-8
SECTION 06 LANDSCAPE CREDITS	.8-9
SUBSECTION 06.01: CREDIT FOR REQUIRED LANDSCAPE BUFFERS BETWEEN NON-RESIDENTIAL AND RESIDENTIAL USED	OR
ZONED LAND	.8-9
SUBSECTION 06.02: CREDIT FOR REQUIRED LANDSCAPE BUFFER ADJACENT TO A PUBLIC STREET	.8-9
SUBSECTION 06.03: CREDIT FOR XERISCAPING/SMARTSCAPING	.8-9
SECTION 07 COMPLETION OF LANDSCAPING	.8-9
SUBSECTION 07.01: IN ACCORDANCE WITH APPROVED PLANS	.8-9
SUBSECTION 07.02: ESCROW AND ASSURANCE	.8-9



SUBSECTION 07.03: FORFEITURE OF ESCROW	
SECTION 08 FENCE STANDARDS	
SUBSECTION 08.01: FENCE PERMIT	8-9
SUBSECTION 08.02: GENERAL FENCE STANDARDS	
SUBSECTION 08.03: RESIDENTIAL FENCES	
SUBSECTION 08.04: NON-RESIDENTIAL FENCES	
SECTION 09 GENERAL MAINTENANCE	
SUBSECTION 09.01: MAINTENANCE REQUIREMENTS FOR LANDSCAPING	
SUBSECTION 09.02: MAINTENANCE AND INSPECTION REQUIREMENTS FOR FENCES	
SUBSECTION 09.03: UTILITY LINES AND RIGHT-OF-WAY	8-15
ARTICLE 09 TREE PRESERVATION	
SECTION 01 PURPOSE, APPLICABILITY, AND EXEMPTIONS	9-2
SUBSECTION 01.01: PURPOSE	
SUBSECTION 01.02: APPLICABILITY	9-2
SUBSECTION 01.03: EXEMPTIONS	
SECTION 02 DEFINITIONS	
SECTION 03 TREESCAPE PLAN	
SUBSECTION 03.01: TREESCAPE	
SUBSECTION 03.02: TREESCAPE PLAN REQUIRED	9-3
SUBSECTION 03.03: TREESCAPE APPLICATION	9-3
SUBSECTION 03.04: TREESCAPE PLAN REVIEW PROCESS	
SUBSECTION 03.05: TREESCAPE PLAN EXPIRATION.	
SUBSECTION 03.06: BUILDER/CONTRACTOR RESPONSIBILITY	
SECTION 04 TREE REMOVAL PERMIT	
SECTION 05 TREE MITIGATION REQUIREMENTS	
SECTION 06 TREE PLANTING AND TRANSPLANTING REQUIREMENTS	
SUBSECTION 06.01: REPLACEMENT TREES	9-4
SUBSECTION 06.02: TRANSPLANTING TREES	9-4
SECTION 07 TREE PROTECTION DURING CONSTRUCTION.	
SUBSECTION 07.01: TREE PROTECTION	
SUBSECTION 07.02: MATERIAL AND EQUIPMENT STORAGE	
SUBSECTION 07.03: SIGNS	
SUBSECTION 07.04: TRAFFIC	
SUBSECTION 07.05: GRADE	9-5
SUBSECTION 07.06: TREE FLAGGING	9-5
SUBSECTION 07.07: BORING	
SUBSECTION 07.08: DAMAGE	
SECTION 08 TREE PRUNING.	
SUBSECTION 08.01: GENERAL	
SUBSECTION 08.02: PRUNING BY UTILITY COMPANIES	
SUBSECTION 08.03: ALLOWED PRUINING	
SECTION 09 TREE FUND	9-5
SUBSECTION 09.01: ADMINISTRATION OF THE TREE FUND	9-5
SUBSECTION 09.02: COLLECTION OF MONEY FOR THE TREE FUND	
SECTION 10 VIOLATIONS	
ARTICLE 10 PLANNED DEVELOPMENT REGULATIONS	
SECTION 01 GENERAL	
SUBSECTION 01.01: PURPOSE	10_2
SUBSECTION 01.02: NATURE OF PD DISTRICTS	10-2
SUBSECTION 01.03: PD PLANS REQUIRED	
SUBSECTION 01.04: PD COMPLIANCE WITH APPROVED PLANS	
SECTION 02 PLANNED DEVELOPMENT DISTRICT STANDARDS	
SUBSECTION 02.01: GENERAL STANDARDS FOR PLANNED DEVELOPMENT DISTRICTS	
CURRENTION 02.00. MINIMUM CTANDARDO FOR RECIPENTIAL DI ANNER REVELORMENT DIOTRICTO	40.0

DE	L.1)	

SECTION 03 PLANNED DEVELOPMENT PROCEDURES	10-4
SUBSECTION 03.01: ESTABLISHMENT OF A PD DISTRICT	
SUBSECTION 03.02: PD DEVELOPMENT PLANS	
SUBSECTION 03.03: PD SITE PLANS	
SUBSECTION 03.04: AMENDMENT OF PD PLANS	
SUBSECTION 03.05: PERIODIC REVIEW	
SECTION 04 EFFECT ON EXISTING PD'S	
SUBSECTION 04.01: DISTRICT AMENDMENTS	
SUBSECTION 04.02: SITE PLANS	
SECTION 05 AMENDMENTS TO APPROVED PD APPLICATIONS	
SUBSECTION 05.01: PROCESSING AMENDMENTS	10-10
ARTICLE 11 DEVELOPMENT APPLICATIONS AND REVIEW PROCEDURES	
SECTION 01 GENERAL	11_2
SUBSECTION 01.01: PRE-APPLICATION MEETING	11-2
SUBSECTION 01.02: SUBMISSION OF AN APPLICATION	
SUBSECTION 01.03: APPLICATION WITHDRAWAL	
SUBSECTION 01.04: DENIAL OF AN APPLICATION	
SUBSECTION 01.05: REAPPLICATION	
SECTION 02 ZONING	
SUBSECTION 02.01: AUTHORITY	
SUBSECTION 02.02: SPECIFIC USE PERMITS (SUP)	
SUBSECTION 02.03: PROCEDURES FOR ZONING APPLICATIONS	11-4
SUBSECTION 02.04: PLANNING AND ZONING COMMISSION RECOMMENDATION	
SUBSECTION 02.05: CITY COUNCIL ACTION	
SECTION 03 SITE PLANS	
SUBSECTION 03.01: PURPOSE	
SUBSECTION 03.02: APPLICABILITY	
SUBSECTION 03.03: GENERAL	
SUBSECTION 03.04: SITE PLAN SUBMITTAL REQUIREMENTS	
SUBSECTION 03.04: SITE PLAN REVIEW	
SUBSECTION 03.05: EFFECT OF SITE PLAN APPROVAL	
SUBSECTION 03.06: AMENDED SITE PLAN	
SECTION 04 PLATS	
SECTION 05 MISCELLANEOUS CASES	
SUBSECTION 06.01: GENERAL	
SUBSECTION 06.02: SUBMITTAL REQUIREMENTS	
SUBSECTION 00.02. SUBMITTAL REQUIREMENTS	
SUBSECTION 07.01: PURPOSE	
SUBSECTION 07.02: ELEGIBILITY	
SUBSECTION 07.02: ELECIDETT	
SECTION 08 SMALL MATCHING GRANTS.	
SUBSECTION 08.01: PURPOSE	
SUBSECTION 08.02: ELIGIBILITY	
SUBSECTION 08.03: APPLICATION	
SUBSECTION 08.04: CERTIFICATION AND VERIFICATION PROCESS	
SECTION 09 EXCEPTIONS AND VARIANCES	
SUBSECTION 09.01: EXCEPTIONS TO THE GENERAL STANDARDS	
SUBSECTION 09.02: VARIANCES TO THE GENERAL OVERLAY DISTRICT STANDARDS	
SUBSECTION 09.03: CRITERIA FOR GRANTING A VARIANCE OR EXCEPTION	
SECTION 10 FEE SCHEDULE	
ARTICLE 12 ENFORCEMENT	

SECTION 01 PENALTIES	
SUBSECTION 01.01: COMPLIANCE AND FINES	
SUBSECTION 01.02: OTHER ACTIONS	

CITY OF ROCKWALL | UNIFIED DEVELOPMENT CODE

SECTION 02 STOP WORK ORDER SUBSECTION 02.01: STOP WORK ORDER	12-2
SUBSECTION 02.02: APPEAL PROCESS	
SECTION 03 OCCUPANCY, BUILDING, AND USE PERMITS	12-2
SUBSECTION 03.01: BUILDING PERMITS REQUIRED	
SUBSECTION 03.02: CERTIFICATES OF OCCUPANCY FOR NEW, ALTERED, OR NON-CONFORMING USES	
SUBSECTION 03.03: CONSTRUCTION AND USE TO BE AS PROVIDED IN APPLICATIONS, PLANS, AND PERMITS	12-2
SECTION 04 EFFECT ON EXISTING PERMITS, AGREEMENTS, RIGHTS, ETC.	
SECTION 05 PRESERVING RIGHTS IN PENDING LITIGATION AND VIOLATIONS UNDER EXISTING ORDINANCES	
ARTICLE 13 DEFINITIONS	
SECTION 01 GENERAL	13.0
SUBSECTION 01.01: USAGE	12.2
SECTION 02 WORDS, TERMS, AND LAND USES DEFINED.	
SUBSECTION 02.01: GENERAL DEFINITIONS	
SUBSECTION 02.02: LAND USE DEFINITIONS	13-7
APPENDIX A PLANNED DEVELOPMENT DISTRICTS	
SECTION 01 LIST OF APPROVED PLANNED DEVELOPMENT (PD) DISTRICTS	A-2
APPENDIX B SPECIFIC USE PERMITS	
SECTION 01 LIST OF APPROVED SPECIFIC USE PERMITS (SUP'S)	B-2
APPENDIX C LANDSCAPING GUIDELINES AND REQUIREMENTS	
	0.0
SECTION 01 INTRODUCTION	
SECTION 03 TREE PLANTING GUIDELINES AND REQUIREMENTS	
SECTION 04 RECOMMENDED TREE VARIETIES (CANOPY AND ACCENT TREES)	C-3
SECTION 05 RECOMMENDED SHRUB VARIETIES	
SECTION 06 RECOMMENDED GRASSES	
SECTION 07 ALTERNATIVE PLANTING LIST	C-13
APPENDIX D HISTORIC PRESERVATION GUIDELINES	
SECTION 01 INTRODUCTION	
SECTION 02 HISTORIC PRESERVATION ADVISORY BOARD	
SECTION 03 PURPOSE	
SECTION 04 DEFINITIONS SPECIFIC TO HISTORIC PRESERVATION	D-2
SECTION 05 IMPLEMENTATION	
SECTION 06 DEVELOPMENT STANDARDS	
SECTION 07 BUILDING STANDARDS	
SECTION 07 BOILDING STANDARDS	
SECTION 06 MAINTENANCE AND REPAIRS	
SECTION 10 DEMOLITION CRITERIA	
SECTION 11 DEMOLITION BY NEGLECT	D-1

ARTICLE 01 | GENERAL PROVISIONS

SECTION 01 | BOARDS, COMMISSIONS, AND ADMINISTRATIVE STAFF SECTION 02 | CITY COUNCIL SECTION 03 | PLANNING AND ZONING COMMISSION SECTION 04 | BOARD OF ADJUSTMENTS SECTION 05 | HISTORIC PRESERVATION ADVISORY BOARD SECTION 06 | ARCHITECTURAL REVIEW BOARD SECTION 07 | DIRECTOR OF PLANNING AND ZONING SECTION 08 | HISTORIC PRESERVATION OFFICER

SECTION 09 | CHIEF BUILDING OFFICIAL



SECTION 01 | SHORT TITLE

This ordinance shall be known and may be cited as the Unified Development Code (UDC) of the City of Rockwall, or simply as the Unified Development Code or UDC.

SECTION 02 | AUTHORITY

The Unified Development Code (UDC) is adopted pursuant to the powers granted to the city and subject to any limitations imposed by the Constitution and laws of the State of Texas.

SECTION 03 | JURISDICITION

The provisions of this Unified Development Code (UDC) apply generally to all property within the corporate limits of the City of Rockwall and to the lands subject to its zoning jurisdiction as conferred by state law. Those provisions pertaining to the subdivision of land, and those regulations adopted for the primary purpose of protecting water quality or to afford flood protection, apply to all property within the City's corporate boundaries and to all property within its Extraterritorial Jurisdiction (ETJ), as established by <u>Chapter 42</u> & <u>Chapter 212</u> of the Texas Local Government Code (TLGC). References to jurisdictions or the applicability of specific development regulations appearing elsewhere in this Unified Development Code (UDC) take precedence over this jurisdictional statement in the event of a conflicting interpretation.

SECTION 04 | PURPOSE

The Unified Development Code (UDC) is adopted for the following purposes:

- To protect, promote, improve and provide for the public health, safety, and general welfare of the citizens of the City of Rockwall;
- To ensure the safe, orderly and efficient development and expansion of the City of Rockwall in accordance with and pursuant to its Comprehensive Plan, Master Thoroughfare Plan, and Master Trail Plan;
- To conserve, develop, protect and utilize natural resources, including, but not limited to, topography, vegetation, flood plain and other resources, in keeping with the public interest;
- To prevent the overcrowding of land and avoid undue concentration or diffusion of population or land uses;
- To protect and preserve places and areas of historical, cultural or architectural importance and significance to the community;
- To protect and conserve the value of land throughout the City and the value of buildings and improvements upon the land, and to minimize the conflicts among the uses of land and buildings;
- To provide for open spaces through the most efficient design and layout of the land;
- To prevent the pollution of air and water, to ensure the adequacy of drainage facilities, to safeguard water resources and to preserve the integrity and aesthetic quality of the community;
- To lessen congestion in the streets and provide convenient, safe and efficient circulation for vehicular and pedestrian traffic;

- To facilitate the adequate and efficient provision of transportation, water, wastewater, schools, parks, public safety and recreational facilities, and other public facilities and services; and
- To treat in one unified text those areas of regulation more typically dealt with in separate ordinances such as, but not exclusively, the zoning ordinance(s), the subdivision rules and regulations.

SECTION 05 | EFFECTIVE DATE AND APPLICABILITY

The Unified Development Code (UDC) takes effect upon adoption of the ordinance from which this Unified Development Code (UDC) is derived by the City Council. The provisions of the Unified Development Code (UDC) supersede all other development regulations governing the development of land within the City. All development applications and proposals filed on or after the effective date of the ordinance from which this Unified Development Code (UDC) is derived, whether for new developments or for add-ons or expansions of existing developments, shall be processed in accordance with the standards and requirements and pursuant to the procedures herein established.

SECTION 06 | APPLICABILITY OF EXISTING REGULATIONS

All existing unexpired, valid building permits which are complete and duly filed prior to enactment of the Unified Development Code (UDC) in accordance with development regulations in effect prior to adoption of these regulations, shall be processed under procedures therein established, and shall be evaluated and approved or disapproved under the standards and requirements contained in such regulations, notwithstanding the adoption of the Unified Development Code (UDC). Those site plans which were technically reviewed and approved by the City Council prior to the adoption of the Unified Development Code (UDC) shall be exempt from meeting any new requirements after the adoption of the Unified Development Code (UDC).

SECTION 07 | RELATIONSHIP TO COMPREHENSIVE PLAN, THOROUGHFARE PLAN AND OPEN SPACE PLAN

The Unified Development Code (UDC) is intended to implement the policies and objectives contained in the Comprehensive Plan, Master Thoroughfare Plan, and Master Trail Plan for the City and to affect the City's plan for provision of public facilities and services within the City's corporate limits and within the City's Extraterritorial Jurisdiction (ETJ). If a zoning or rezoning request differs from what the Comprehensive Plan, Master Thoroughfare Plan, or Master Trail Plan recommends for that area, the Director of Planning and Zoning will advise applicant of this and will request the applicant to submit a written letter. This letter will request the Director of Planning and Zoning or his/her designee to prepare and process the necessary exception or amendment to the plan. The City will process this request concurrently with the (re)zoning case at no additional cost to the applicant.

SECTION 08 | COMPLIANCE WITH CODE REQUIRED

All development of land within the incorporated boundaries of the City of Rockwall or its Extraterritorial Jurisdiction (ETJ) as applicable, shall conform to the requirements of the Unified Development Code (UDC), and no person may use, occupy, sell or develop land, buildings or other structures, or authorize or permit the use, occupancy, sale or development of land, buildings or other structures under his control, except in accordance with all applicable provisions of this Unified



Development Code (UDC). Within the City of Rockwall's Extraterritorial Jurisdiction (ETJ), no person may sell or develop land, or authorize or permit the sale or development of land, except in accordance with all applicable provisions of this Unified Development Code (UDC).

SECTION 09 | DIAGRAMS AND DRAWINGS

This Unified Development Code (UDC) contains diagrams and drawings. When diagrams and drawings appear in this Unified Development Code (UDC), they are presented for explanation purposes only unless specifically referred to in the text of this Unified Development Code (UDC). The text governs over any diagram or drawing when any discrepancy exists. The provisions of this section do not extend to concept plans or site plans which are required and approved under this Unified Development Code (UDC).

SECTION 10 | SEVERABILITY

All sections, paragraphs, sentences, clauses, and phrases of this Unified Development Code (UDC) are severable, and if any such section, paragraph, sentence, clause or phrase is declared unconstitutional or otherwise invalid in any court of competent jurisdiction in a valid judgment or decree, such unconstitutionality or invalidity shall not cause any remaining section, paragraph, sentence, clause, or phrase of this Unified Development Code (UDC) to fail or become inoperative.

ARTICLE 02 | DEVELOPMENT REVIEW AUTHORITY

SECTION 01 | BOARDS, COMMISSIONS, AND ADMINISTRATIVE STAFF

SECTION 02 | CITY COUNCIL

SECTION 03 PLANNING AND ZONING COMMISSION

SECTION 04 | BOARD OF ADJUSTMENTS

SECTION 05 | HISTORIC PRESERVATION ADVISORY BOARD

SECTION 06 | ARCHITECTURAL REVIEW BOARD

SECTION 07 | DIRECTOR OF PLANNING AND ZONING

SECTION 08 | HISTORIC PRESERVATION OFFICER

SECTION 09 CHIEF BUILDING OFFICIAL



SECTION 01 | BOARDS, COMMISSIONS, AND ADMINISTRATIVE STAFF

All meetings of any Board or Commission shall be open to the public. Each Board or Commission shall keep accurate minutes of each meeting, which shall be forwarded to the City Secretary within ten (10) days following each meeting. Such Board or Commission shall keep an accurate record of the names of the members who are present and absent from their meetings. When public hearings are necessary or required, notice of the public hearings and the conduct of the public hearing will be in compliance with the requirements of all federal, state and local laws.

Each Board or Commission may establish its own attendance rules, regulations, and method of enforcement unless in conflict with state law, or this Article. Each member of a Board or Commission shall be at least 18 years of age.

SECTION 02 | CITY COUNCIL

SUBSECTION 02.01: AUTHORITY

The City Council shall hold a meeting, conduct a public hearing -- *if* required by this Unified Development Code (UDC) -- and make determinations on the following matters:

- (A) Text amendments to this Unified Development Code (UDC).
- (B) Zoning changes and map amendments including the reclassification of zoning designations on land, Specific Use Permits (SUP), and Planned Development (PD) Districts.
- (C) Appeals related to the Planning and Zoning Commission's decision on special exceptions, variances, or waivers related to site plans for development.
- (D) Amendments to the Comprehensive Plan.
- (E) Amendments to the Master Thoroughfare Plan.
- (F) Amendments to the Master Trail Plan or other Master Plans.

SECTION 03 | PLANNING AND ZONING COMMISSION

SUBSECTION 03.01: CREATION AND MEMBERSHIP

- (A) <u>Membership.</u> The members of the Planning and Zoning Commission shall be appointed for a term of three (3) years on a rotating basis and removable for cause by the City Council. The terms of office shall expire on the last day of July or until their successor has been appointed. Any member of the Planning and Zoning Commission may be reappointed by the City Council upon completion of a full term.
- (B) <u>Residency.</u> Each member of the Planning and Zoning Commission shall be a resident of the City of Rockwall at the time of his/her appointment. A member of the Planning and Zoning Commission ceasing to reside in the City during his term of office shall immediately forfeit the office.
- (C) <u>Removal.</u> Any member of the Planning and Zoning Commission may be removed from office for any cause deemed by the City Council to be sufficient for removal of the member. If a vacancy should exist in the Planning and Zoning Commission membership due to removal from office, resignation, death, refusal or inability to

serve, the City Council shall appoint a new member to fill the vacancy for the unexpired term.

SUBSECTION 03.02: POWERS AND DUTIES

The Planning and Zoning Commission shall have the following powers and duties:

- (A) To advise the City Council and make recommendations concerning adoption of, or amendments to, zoning regulations and the zoning map;
- (B) To advise the City Council and make recommendations concerning adoption of, or amendments to the City's Comprehensive Plan, Master Thoroughfare Plan, and Parks and Recreation Master Plan and implementation thereof;
- (C) To oversee the City's regulations governing the platting and recording of subdivisions, including matters pertaining to the dedication of public facilities, and to advise the City Council on matters pertaining to public improvements, traffic, utility extensions and the provision of public facilities and services, in order to implement the City's Comprehensive Plan;
- (D) To undertake such actions as are necessary to exercise its delegated powers, as indicated by adopted ordinance;
- (E) To approve certain matters relating to platting and recording of subdivisions as dictated by the City's ordinances and the Unified Development Code (UDC);
- (F) To select a Planning and Zoning Commission Chairman and Vice-Chairman;
- (G) To call public hearings to initiate zoning changes; and
- (H) Other duties as may be prescribed by ordinance or state law.

SUBSECTION 03.03: PROCEDURES

- (A) <u>Attendance.</u> If a Planning and Zoning Commissioner has three (3) consecutive absences that are not excused by the Planning and Zoning Commission, or is absent from more than 25% of the meetings, he or she may be removed from the Planning and Zoning Commission; however, if absent from 50% of the meetings in any calendar year, the member will automatically be removed from the Planning and Zoning Commission.
- (B) <u>Officers.</u> Pursuant to the <u>Charter §9.01</u>, the Planning and Zoning Commission shall elect a chairman and vice-chairman at the first meeting in August for a term of one (1) year. The vice-chairman is to preside in the absence of the chairman. Both the chairman and the vice-chairman shall vote on every item unless prohibited by law. The Director of Planning and Zoning shall be secretary of the Planning and Zoning Commission.
- (C) Meetings.
 - (1) <u>Open to the Public.</u> All meetings of the Planning and Zoning Commission shall be open to the public. The Planning and Zoning Commission shall keep minutes of its proceedings showing the vote of each member upon each question, or if absent or failing to vote, indicating such fact, and shall keep record of its examinations and other official actions, all of which shall be filed in the office of the Planning and Zoning Department and shall be a public record. The Director of

Planning and Zoning of the City of Rockwall shall be the custodian and possessor of the records and minutes of the Planning and Zoning Commission.

- (2) <u>Calling of Meetings.</u> Meetings of the Planning and Zoning Commission may be held as often as necessary to conduct the business coming before the Planning and Zoning Commission at the call of the chairman and at such other times as the commission may determine.
- (3) <u>Quorum.</u> Any four (4) members shall constitute a quorum for the transaction of the business. The affirmative vote of a majority of those attending any meeting at which there is a quorum present shall be necessary to pass any motion, recommendation or resolution of the Planning and Zoning Commission.

SUBSECTION 03.04: APPROVAL AUTHORITY

The Planning and Zoning Commission shall make decisions, or make recommendations to the City Council, on the following matters:

- (A) Decisions on Site Plans, Building Elevations, Photometric Plans, Landscape Plans, Tree Preservation Plans (*i.e. Tree Mitigation Plans and Tree Removal Plans*), and Open Space Master Plans as may be required.
- (B) Recommendations to City Council on all plats (*e.g. master plats, preliminary plats, replats, finals plats, etc.*) as required by <u>Chapter</u> <u>38</u>, <u>Subdivisions</u>, of the Municipal Code of Ordinances.
- (C) Recommendations to City Council regarding text amendments to the Unified Development Code (UDC).
- (D) Recommendations to City Council regarding zoning changes and map amendments, including reclassification of the zoning designations on land, Specific Use Permits (SUP), and Planned Development (PD) Districts.
- (E) Decisions regarding variances and special exceptions to this Unified Development Code (UDC).
- (F) Recommendations to City Council regarding amendments to the Comprehensive Plan.
- (G) Recommendations to City Council regarding amendments to the Master Thoroughfare Plan.
- (H) Recommendations to City Council regarding amendments to the Parks and Recreation Master Plan.

SECTION 04 | BOARD OF ADJUSTMENTS

SUBSECTION 04.01: ORGANIZATION

(A) <u>Membership.</u> The Board of Adjustments (BOA) is created in accordance with the provisions of <u>V.T.C.A., Local Government</u> <u>Code § 211.008</u>. The Board of Adjustments (BOA) shall consist of five (5) members who are residents and taxpayers of the City, each to be appointed by the City Council for two (2) years and removable for cause by the appointing authority upon written charges and after public hearing. Vacancies shall be filled for the unexpired term of any member whose place becomes vacant for any cause, in the same manner as the original appointment was made.



- (B) <u>Alternate Members.</u> The City Council shall provide for the appointment of four (4) alternate members of the Board of Adjustments (BOA) who shall serve in the absence of one (1) or more of the regular members. Alternate members, when appointed, shall serve for the same period as the regular members, which is for a term of two (2) years, and any vacancy shall be filled in the same manner and they shall be subject to removal the same as the regular members.
- (C) <u>Chief Building Official.</u> The Chief Building Official, or his authorized representative, shall be an ex-officio member of the Board of Adjustments (BOA) without power to vote and as an ex-officio member of such board shall act as secretary of the Board of Adjustments (BOA) and shall set up and maintain a separate file for each application for appeal, special exception and variance received and shall record therein the names and addresses of all persons, firms and corporations to whom notices are mailed, including the date of mailing and further keep a record of all notices published as required herein. All records and files herein provided for shall be permanent and official files and records of the City.

CHARTER REFERENCE— BOARD OF ADJUSTMENTS (BOA), § 9.06.

SUBSECTION 04.02: PROCEDURES

- (A) <u>Adopting Procedural Rules.</u> The Board of Adjustments (BOA), by majority vote, shall adopt such procedural rules as are necessary to execute its duties.
- (B) <u>Election of Officers.</u> The Board of Adjustments (BOA) shall annually select one (1) of its members to be the chairman, and the vicechairman to act in the absence of the chair.
- (C) <u>Quorum.</u> All cases before the Board of Adjustments (BOA) must be heard by at least four (4) members.
- (D) <u>Calling Meetings.</u> Meetings of the Board of Adjustments (BOA) shall be held at the call of the chairman, and at such other times as the Board of Adjustments (BOA) may determine. Such chairman, or in his absence the acting chairman, shall administer oaths and compel attendance of witnesses.
- (E) <u>Meetings Open to the Public.</u> All meetings of the Board of Adjustments (BOA) shall be open to the public.
- (F) <u>Keeping of Minutes.</u> The Board of Adjustments (BOA) shall keep minutes of its proceedings showing the vote of each member upon each question, or if absent or failing to vote, indicating such fact, and shall keep records of its other official actions, all of which shall be filed in the office of the Board of Adjustments (BOA) and shall be a public record.

The secretary of the Board of Adjustments (BOA) shall forthwith notify in writing the City Council, the Planning and Zoning Commission and the City's Chief Building Official of each decision, interpretation, special exception and variance granted under the provisions of the Unified Development Code.

(G) <u>Attendance.</u> If a member has three (3) consecutive absences that are not excused by the Board of Adjustments (BOA), or is absent from more than 25% of the meetings, he may be removed from the Board of Adjustments (BOA); however, if absent from 50% of the meetings in any calendar year, the member will automatically be removed from the Board of Adjustments (BOA).

SUBSECTION 04.03: JURISDICITION

- (A) When in its judgment, the public convenience and welfare will be substantially served and the appropriate use of the neighboring property will not be substantially or permanently injured, the Board of Adjustments (BOA) may, in specific cases, after public notice and public hearing, and subject to appropriate conditions and safeguards, authorize the following special exceptions to the regulations herein established:
 - (1) <u>Appeal of an Administrative Decision.</u> Consider an appeal from any person aggrieved by a decision of any administrative officer with authority over any matter regulated by the Unified Development Code (UDC) or by any officer, department, board or division of the City affected by any decision of the administrative officer. Such appeal shall be received within 15calendar days after the decision has been rendered by the administrative officer, by filing with the officer whose decision is being appealed and with the Board of Adjustments (BOA), a notice of appeal specifying the grounds of the appeal and the City's required fee.
 - (2) <u>Appeal of a Code Decision.</u> Consider an appeal from any person aggrieved by orders, decisions or determinations made by the Chief Building Official, fire official or City Engineer relative to the application and interpretation of the International Residential Code (IRC), International Building Code (IBC), International Plumbing Code (IPC), International Mechanical Code, International Energy Conservation Code, International Fuel Gas Code, International Fire Code (IFC), International Existing Building Code, and National Electrical Code (NEC).

The officer from whom the appeal is taken shall forthwith transmit to the Board of Adjustments (BOA), all papers constituting the record from which the action appeal was taken. An appeal shall stay all proceedings of the action which has been appealed, unless the officer from whom the appeal is taken, certifies to the Board of Adjustments (BOA) that a stay would, in the officer's opinion, cause imminent peril to life or property. In such case, proceedings shall not be stayed unless there is a restraining order granted by the Board of Adjustments (BOA) or by a court of competent jurisdiction on application, and notice is given to the officer whose decision is the subject of appeal.

- (B) <u>Odd Shaped Parcels.</u> Permit such modifications of the height, yard, area, coverage and parking regulations as may be necessary to secure appropriate development of a parcel of land which differs from other parcels in the district by being of such restricted area, shape, or slope that it cannot be appropriately developed without such modification.
- (C) <u>Non-Conforming Use.</u> Permit the expansion or enlargement of a building occupied by a non-conforming use on the lot or tract occupied by such building, provided such reconstruction does not prevent the return of such property to a conforming use. Upon review of the facts, the Board of Adjustments (BOA) may establish a specific period of time for the occupancy to revert to a conforming use.
- (D) <u>Change of Non-Conforming Use</u>. To authorize a change of use from one non-conforming use to another non-conforming use, provided that such change is to a use of the same or more restricted

classification. In the event that a non-conforming use is changed to a non-conforming use of a higher or more restrictive classification, the building or structure containing such non-conforming use shall not later be reverted to the former lower or less restricted classification. The Board of Adjustments (BOA) may establish a specific period of time for the conversion of the occupancy to a conforming use.

- (E) <u>Discontinuance of a Non-Conforming Use.</u> Require the discontinuance of non-conforming areas of land or structures under any plan whereby the full value of the structure and facilities can be amortized within a definite period of time, taking into consideration the general character of the neighborhood and the necessity for all property to conform to the regulations of the Unified Development Code (UDC).
 - (1) All actions to discontinue a non-conforming use of land or structure shall be taken with due regard for the property rights of the persons affected when considered in the light of the public welfare and the character of the area surrounding the designated non-conforming use and the conservation and preservation of property.
 - (2) The Board of Adjustments (BOA) shall from time to time on its own motion or upon cause presented by interested property owners inquire into the existence, continuance or maintenance of any non-conforming use within the City.
- (F) <u>Structure for a Legal Non-Conforming Use.</u> Permit the construction, reconstruction, enlargement or addition of a structure occupied by or for a use, normally ancillary to a single-family residential use, when such single-family residential use or structure, is legally nonconforming; provided, however, such construction, reconstruction, enlargement or addition does not prevent the return of such property to a conforming use.
- (G) <u>Non-Conforming Structure</u>. To authorize the reconstruction and occupancy of a non-conforming structure, or a structure containing a non-conforming use, where such structure has been damaged by fire or other causes to the extent of more than 50%, but less than the total, of the replacement cost of the structure on the date of the damage. Such action by the Board of Adjustments (BOA) shall have due regard for the property rights of the person or persons affected, and shall be considered in regard to the public welfare, character of the area surrounding such structure, and the conservation, preservation and protection of property.
- (H) <u>Expansion of a Non-Conforming Structure</u>. To authorize the enlargement, expansion or repair of a non-conforming structure in excess of 50% of its current value. In such instance, the current value shall be established at the time of application for a hearing before the Board of Adjustments (BOA). If such expansion or enlargement is approved by the Board of Adjustments (BOA), all provisions of the district in which such structure is located shall apply to the new construction on the lot or parcel.
- (I) <u>Occupation of an Abandoned Non-Conforming Structure.</u> To authorize the occupancy of an abandoned non-conforming structure. Such action by the Board of Adjustments (BOA) shall have due regard for the property rights of the person or persons affected, and shall be considered in regard to the public welfare and safety, character or the area surrounding such structure, and the conservation, preservation and protection of property.

(J) <u>Violation of Other Ordinances.</u> The Board of Adjustments (BOA) is not authorized to permit or approve any request that would be in violation of any other ordinances or city regulations that would prohibit such improvement or construction to be made.

SUBSECTION 04.04: CRITERIA FOR GRANTING VARIANCES

The City's Board of Adjustments (BOA), pursuant to the powers conferred upon it by state law, the ordinances of the City, and this Article may grant variances to the provisions of the Unified Development Code (UDC) upon finding that:

- (A) Such variance will not substantially or permanently injure the appropriate use of adjacent property in the same district;
- (B) Such variance will not adversely affect the health, safety or general welfare of the public;
- (C) Such variance will not be contrary to the public interest;
- (D) Such variance will not authorize the operation of a use other than those uses specifically authorized for the district in which the property for which the variance is sought is located;
- (E) Such variance will be in harmony with the spirit and purpose of the Unified Development Code (UDC);
- (F) Such variance will not alter the essential character of the district in which the property is located and for which the variance is sought;
- (G) Such variance will not substantially weaken the general purposes of the zoning regulations established for the district in which the property is located;
- (K) Due to special conditions, a literal enforcement of the Unified Development Code (UDC) would result in unnecessary hardship;
- (H) The plight of the owner of the property for which the variance or exception is sought is due to unique circumstances existing on the property, including, but not limited to, the area, shape or slope, and the unique circumstances were not created by the owner of the property and are not merely financial, and are not due to or the result of general conditions in the district in which the property is located;
- (I) The variance or exception is not a self-created hardship; and
- (J) The variance is clearly identified as a variance to the City's standards on the concept plan, site plan or text of the Unified Development Code (UDC).

SUBSECTION 04.05: ACTIONS OF THE BOARD

- (A) In exercising its powers, the Board of Adjustments (BOA), may, in conformity with the provisions of the Texas Local Government Code, revise or reform, wholly or partly, or may modify the order, requirement, decisions, or determination appealed from, and shall have all the powers of the officer from whom the appeal is taken including the power to impose reasonable conditions to be complied with by the applicant.
- (B) The concurring vote of four (4) members of the Board of Adjustments (BOA) shall be necessary to revise any order, requirements, decision or determination of any such administrative official, or to decide in favor of the applicant on any matter upon which it is required to pass under the Unified Development Code

(UDC) or to affect any variance in the Unified Development Code (UDC).

- (C) Any special exceptions authorized by the Board of Adjustments (BOA), either under the provisions of the Unified Development Code (UDC) or under the authority granted to the Board of Adjustments (BOA) under the statutes of the state, shall authorize the issuance of a building permit or a Certificate of Occupancy (CO) or other relief as the case may be for a period of 90-days from the date of the favorable action on the part of the Board of Adjustments (BOA), unless the Board of Adjustments (BOA) in its minutes shall, at the same time, grant a longer period.
- (D) If a building permit or Certificate of Occupancy (CO) has not been applied for or issued within a 90-day period or as the Board of Adjustments (BOA) may specifically grant, the special exceptions shall be deemed waived; and all rights hereunder terminated. The Board of Adjustments (BOA) may grant one (1) or more extensions to this time period upon the applicant's request and if due cause is shown.
- (E) Such termination and waiver shall be without prejudice to a subsequent appeal to the Board of Adjustments (BOA) in accordance with the rules, and regulations regarding appeals.

SUBSECTION 04.06: APPEALS ON THE SAME MATTER

No appeal to the Board of Adjustments (BOA) shall be allowed concerning the same matter prior to the expiration of six (6) months from a ruling of the Board of Adjustments (BOA) on any appeal to such body unless other rulings on the same or similar subject matter have, within such six (6) month period, been altered or changed by ruling of the Board of Adjustments (BOA), in which case such change of circumstances shall permit the allowance of an appeal, but shall in no way have force in law to compel the Board of Adjustments (BOA), after a hearing, to grant such subsequent appeal, but such appeal shall be considered on its merits as in all other cases.

SUBSECTION 04.07: EFFECTIVE DATE

A decision on a variance shall be effective upon approval by the Board of Adjustments (BOA).

SUBSECTION 04.08: APPEAL FROM BOARD

Any person aggrieved by any decision of the Board of Adjustments (BOA) or any officer, department, or board of the municipality pursuant to this section, may present to a court of competent jurisdiction, a petition, duly verified, setting forth that such decision is illegal, in whole or in part, and specifying the grounds of such illegality.

Such petition shall be presented to the court within ten (10) days after the filing of the decision complained of in the office of the City secretary and not thereafter.

No appeal from a Board of Adjustments (BOA) decision under its jurisdiction, as set out in the Unified Development Code (UDC), shall be heard by the City Council.

SECTION 05 | HISTORIC PRESERVATION ADVISORY BOARD

SUBSECTION 05.01: ORGANIZATION

- (A) <u>Membership.</u> There is hereby created a Historic Preservation Advisory Board (HPAB) which shall serve as an advisory body to the City Council. Such board shall consist of seven (7) members to be appointed by the City Council.
- (B) <u>Term of Office; Qualifications.</u> The members shall be appointed for a term of two (2) years with staggered terms and shall be removable by the City Council. Their terms of office shall expire on the last day of July or when their successor has been appointed. In the event that a vacancy occurs prior to the expiration of a full term, the City Council shall appoint a new member to complete the unexpired term. Any member may be reappointed by the City Council upon completion of a term to which he has been appointed. The membership shall include:
 - (1) An architect, planner or representative of a design profession;
 - (2) A member of the Rockwall County Historical Foundation;
 - (3) A general contractor;
 - (4) An owner of property within a historic district;
 - (5) Three (3) citizens of Rockwall interested in historic preservation.
- (C) All board members, regardless of background, shall have a known and demonstrated interest, competence of knowledge of historic preservation within the City. All members must be residents of Rockwall County.
- (D) <u>Duties.</u> The duties of the Historic Preservation Advisory Board (HPAB) are as follows:
 - (1) Provide professional recommendations to the City Council and Planning and Zoning Commission as required, regarding site plans, building alternatives, and building plans proposed within the City Historic Overlay (HOV) District. The Historic Preservation Advisory Board (HPAB) shall review site plans and building elevations placed before them within the time frame allowed for processing applications prior to submission to the Planning and Zoning Commission or City Council. The Historic Preservation Advisory Board (HPAB) shall prepare a written assessment of the proposed project regarding compliance with approved guidelines for development within the district, and its applicability in preserving and enhancing the history and culture of the district.
 - (2) Research, document and maintain in the official files of the City detailed information regarding the original construction and architecture of the district.
 - (3) Develop and maintain guidelines regarding development and redevelopment within the district including architectural design, materials selections, building styles and other pertinent design considerations. The proposed guidelines shall be submitted to the Planning and Zoning Commission and City Council for approval.
 - (4) Adopt rules and procedures as necessary to provide for the orderly conduct of board meetings.
 - (5) Recommend the boundaries of historic districts.

- (6) Increase public awareness of the value of historic, cultural, and architectural preservation by encouraging and participating in public education programs developed by the historic preservation office.
- (7) Provide recommendations to the Planning and Zoning Commission and City Council concerning the historic preservation impact of proposed, announced or commenced actions by federal, state or local authorities that affect streets, alleys, publicly-maintained utilities and any other public spaces, areas, improvements, other features or zoning within, around or through any district.
- (8) Make recommendations to the City for the employment of staff and professional consultants as necessary to carry out the duties of the HPAB.
- (9) Review and act on the designation of landmarks and the delineation of districts, which shall be ratified by the City Council.
- (10) Recommend and confer recognition upon the owners of landmarks or properties within districts by means of certificates, plaques, or markers.
- (11) Review and recommend to City Council and other applicable City Boards and Commissions all proposed changes to the Unified Development Code (UDC), building code, general plan or other adopted policies of the City that may affect the purpose of the Article.
- (12) Conduct public hearings and provide comment on buildings, objects, sites, structures, and districts for nomination to the National Register of Historic Places to the Texas Historic Commission. Such recommendations shall be guided by the criteria established in the National Historic Preservation Act of 1966, as amended.
- (13) Implement and maintain a system of survey or inventory of significant historic, architectural, and cultural landmarks and all properties located within designated districts located in the City. Such information shall be maintained securely, made accessible to the public and should be updated at least every ten (10) years.
- (14) Monitor and report to the Texas Historical Commission all actions affecting any recorded Texas historic landmark, state archaeological landmark, national register property and any locally designated landmark, as deemed necessary.
- (15) Create sub-committees from among its membership and delegate to these committees' responsibilities to carry out the purposes of this Article.
- (16) Maintain written meeting minutes which are recorded by staff and demonstrate all actions taken by the HPAB and the reasons for taking such actions.
- (17) Increase public awareness of the value of historic, cultural, and architectural preservation by developing and participating in public education programs.
- (18) Review and act on all Certificates of Appropriateness (COA) applications for compliance with adopted design guidelines pursuant to this Article.

- (19) Review and act on all appeals on action taken by the Historic Preservation Officer (HPO) regarding the administrative review of Certificates of Appropriateness (COA) applications for compliance with adopted design guidelines pursuant to this Article.
- (20) Develop, prepare and adopt specific design guidelines which shall be ratified by the City Council, for use in the review of all Certificates of Appropriateness (COA) applications.
- (21) Prepare and submit annually to the City Council a report summarizing budget costs, goals and objectives and work completed during the previous year, as well as anticipated budgetary requests.
- (22) Provide recommendations to the City concerning the utilization of state, federal, or private funds to promote the preservation of landmarks and districts within the City.
- (23) Recommend to City Council the acquisition of endangered landmarks by demolition where its preservation is essential to the purpose of this Article and where private preservation is not feasible.
- (24) Propose incentive program(s) to City Council for local property owners of historic landmarks or within local districts.
- (25) Review and act on all city preservation-related incentive program applications involving work on landmarks and districts for compliance with adopted design guidelines pursuant to this Article.
- (26) Accept on behalf of the City government donations of preservation easements and development rights as well as any other gift of value for the purpose of historic preservation, subject to the approval of City Council.
- (E) <u>Officers.</u> The Historic Preservation Advisory Board (HPAB) shall elect a chairman and vice-chairman at the first meeting in August or at the first meeting thereafter for a term of one (1) year. The Historic Preservation Officer (HPO) shall be secretary of the Historic Preservation Advisory Board (HPAB) and an ex-officio member.
- (F) <u>Voting; Meetings.</u> Each member in attendance shall have a vote on plans submitted to the Historic Preservation Advisory Board (HPAB) with that vote reported to the Planning and Zoning Commission. Any member professionally or financially involved in matters pending before the Historic Preservation Advisory Board (HPAB) shall abstain from any discussion, consideration or vote on that item and shall leave the room during such discussion and consideration. Meetings of the Historic Preservation Advisory Board (HPAB) shall be called as needed by the Historic Preservation Officer.
- (G) <u>Attendance.</u> If a member has three (3) consecutive absences that are not excused by the Historic Preservation Advisory Board (HPAB), or is absent from more than 25% of the meetings, he or she may be removed from the Historic Preservation Advisory Board (HPAB); however, if absent from 50% of the meetings in any calendar year, the member will automatically be removed from the Historic Preservation Advisory Board (HPAB).

SUBSECTION 05.02: DESIGNATION OF LANDMARKS IN THE CITY

(A) The Historic Preservation Advisory Board (HPAB) may recommend to the Planning and Zoning Commission and the City Council that certain properties be *landmark districts* and that specific areas be designated as *historic districts* as provided for in <u>Subsection 06.03</u>, <u>Historic Overlay (HO) District</u>, of Article 05, <u>District Development</u> <u>Standards</u>.

SUBSECTION 05.03: CERTIFICATES OF APPROPRIATENESS (COA)

For requirements concerning Certificates of Appropriateness (COA) see <u>Section 06</u>, <u>Certificates of Appropriateness (COA)</u>, of <u>Article 11</u>, <u>Development Applications and Review Procedures</u>.

SECTION 06 | ARCHITECTURAL REVIEW BOARD

SUBSECTION 06.01: CREATED

There is hereby created an Architectural Review Board (ARB) which shall serve as an advisory body to the Planning and Zoning Commission. Such board shall consist of seven (7) members to be appointed by the City Council after recommendation of the Planning and Zoning Commission.

SUBSECTION 06.02: TERMS OF OFFICE; QUALIFICATIONS

- (A) <u>Term.</u> The members shall be appointed for a term of two (2) years with staggered terms and shall be removable for cause by the City Council. Their terms of office shall expire on the last day of July or when their successor has been appointed. In the event that a vacancy occurs prior to the expiration of a full term the City Council shall appoint a new member to complete the unexpired term. Any member may be reappointed by the City Council upon completion of a term to which he has been appointed.
- (B) <u>Qualifications.</u> At least one (1) member shall be a registered architect in the State of Texas. Other members are chosen for qualifications and training in related fields such as landscape architecture, interior or exterior design, municipal planning, municipal government and other professions with related disciplines or civic interest.
- (C) <u>Attendance.</u> If a member has three (3) consecutive absences that are not excused by the Architectural Review Board (ARB), or is absent from more than 25% of the meetings, he may be removed from the Architectural Review Board (ARB); however, if absent from 50% of the meetings in any calendar year, the member will automatically be removed from the Architectural Review Board (ARB).

SUBSECTION 06.03: DUTIES

The purpose of the Architectural Review Board (ARB) is to provide professional recommendations to the Planning and Zoning Commission and the Director of Planning and Zoning regarding site plans and building elevations submitted within any zoning district as may be required. Meetings of the Architectural Review Board (ARB) shall be called as needed. The Architectural Review Board (ARB) shall review site plans and building elevations placed before them within the time frame allowed for processing applications prior to submission to the Planning and Zoning Commission. The review shall evaluate compatibility with existing topography, scenic corridors and landscaping, and with the goals and

CITY OF ROCKWALL | UNIFIED DEVELOPMENT CODE

objectives established in the applicable Overlay District and/or Planned Development (PD) District, the Comprehensive Plan and applicable provisions of the urban design guidelines. The Architectural Review Board (ARB) shall make recommendations on design changes based on its professional experience and knowledge. The Planning and Zoning Commission shall consider the Architectural Review Board's (ARB's) recommendations in its deliberation of the proposed development. The Planning and Zoning Commission may include recommended changes in the proposed building elevations and site plan based upon the recommendations of the Architectural Review Board (ARB) in its recommendation to the City Council, if applicable.

SUBSECTION 06.04: OFFICERS

The Architectural Review Board (ARB) shall elect a chairman and vicechairman at the first meeting in August or at the first meeting thereafter for a term of one (1) year. The Director of Planning and Zoning shall be secretary of the Architectural Review Board (ARB) and an ex-officio member.

SUBSECTION 06.05: VOTING

Each member in attendance shall have a vote on plans submitted to the Architectural Review Board (ARB) with that vote being reported to the Planning and Zoning Commission. Any member professionally or financially involved in matters pending before the Architectural Review Board (ARB) shall abstain from any discussion, consideration or vote on that item and shall leave the room during such discussion and consideration.

SECTION 07 | DIRECTOR OF PLANNING AND ZONING

SUBSECTION 07.01: QUALIFICATIONS

- (A) The Director of Planning and Zoning must be a member in good standing of AICP, AIA or PE.
- (B) The Director of Planning and Zoning or his/her designee shall serve as the Zoning Administrator.

SUBSECTION 07.02: POWERS AND DUTIES

- (A) The Director of Planning and Zoning shall have the following powers and duties:
 - To make recommendations and provide assistance to the City Council and Planning and Zoning Commission concerning exercise of their responsibilities under the Unified Development Code (UDC);
 - (2) To develop and recommend to the Planning and Zoning Commission, and the City Council, a Comprehensive Plan for the City or any amendments to the plan and to propose actions to implement the plan;
 - (3) To coordinate all planning relating to the City's Comprehensive Plan;
 - (4) To submit recommendations to the Planning and Zoning Commission and City Council on request for zoning changes, variances and exceptions;

- (5) To render such administrative decisions as are required of the Director of Planning and Zoning by the Unified Development Code (UDC);
- (6) To perform such other duties as may be prescribed by ordinance or directed by the City Council or Planning and Zoning Commission.

SECTION 08 | HISTORIC PRESERVATION OFFICER

SUBSECTION 08.01: APPOINTMENT

The City Manager shall appoint a qualified staff person, to serve as Historic Preservation Officer (HPO). This officer shall administer the historic preservation provisions of the Unified Development Code (UDC) and advise the Historic Preservation Advisory Board (HPAB) on matters submitted to it.

SUBSECTION 08.02: POWER AND DUTIES

In addition to serving as a representative to the Historic Preservation Advisory Board (HPAB), the Historic Preservation Officer (HPO) shall:

- (A) Coordinate the City's preservation activities with those of state and federal agencies and with local, state, and national non-profit preservation organizations.
- (B) Administer the Unified Development Code (UDC) and advise the HPAB on matters submitted to it.
- (C) To maintain and hold open for public inspection all documents and records pertaining to the provisions of this Article.
- (D) Receive and review all applications pursuant to this Article to ensure their completeness.
- (E) Review and act on all Certificates of Appropriateness (COA) applications subject to administrative review pursuant to this Article.
- (F) Review and forward with any recommendations for all applications for a Certificate of Appropriateness (COA) subject to review by the Historic Preservation Advisory Board (HPAB) pursuant to this Article.
- (G) Ensure proper posting and noticing of all Historic Preservation Advisory Board (HPAB) meetings, schedule applications for Historic Preservation Advisory Board (HPAB) review, provide packets to its members prior to the meetings, record meeting minutes and facilitate all Historic Preservation Advisory Board (HPAB) meetings.
- (H) Review and help coordinate the City's preservation and urban design activities with those of local, state and federal agencies and with local, state, and national preservation organizations in the private sector.

SECTION 09 | CHIEF BUILDING OFFICIAL

SUBSECTION 09.01: QUALIFICATIONS

The Chief Building Official must:

- (A) Be a licensed architect or engineer in good standing; or
- (B) Have a bachelor's degree in urban planning, or related field; supplemented by a minimum six (6) years in a supervisory/management capacity in the field with a municipal or other governmental organization, to include development and



implementation of budgetary functions; or an equivalent combination of education, training, and experience which includes the following knowledge, skills, and abilities:

- (1) Comprehensive knowledge of modern principles and practices of community development administration.
- (2) Thorough knowledge of the federal, state, and local ordinances, laws and regulations relating to departmental activities.
- (3) Thorough knowledge of principles of effective administration, to include planning, directing, evaluating, and coordinating.

SUBSECTION 09.02: POWERS AND DUTIES

The Chief Building Official shall have the following powers and duties:

- To issue permits in accordance with the Unified Development Code (UDC);
- (2) To issue Certificates of Occupancy (CO) in accordance with the Unified Development Code;
- (3) To enforce the provisions of the Unified Development Code (UDC);
- (4) Such other powers and duties as may be lawfully delegated.

The City Council may designate the City Engineer or Director of Planning and Zoning to perform the duties of the Chief Building Official.

ARTICLE 03 | ZONING DISTRICTS AND MAPS

SECTION 01 | ZONING MAP SECTION 02 | RULES FOR INTERPRETATION OF DISTRICT BOUNDARIES SECTION 03 | REGULATIONS APPLICABLE TO ALL DISTRICTS SECTION 04 | LISTING OF APPROVED PLANNED DEVELOPMENT (PD) DISTRICTS SECTION 05 | LISTING OF APPROVED SPECIFIC USE PERMITS (SUP)

SECTION 06 | ZONING UPON ANNEXATION



SECTION 01 | ZONING MAP

(A) The City of Rockwall is hereby divided into zones, or districts, as shown on the Office Zoning Map which, together with all explanatory matter thereon, is hereby adopted by reference and declared a part of this Unified Development Code (UDC). The zones, or districts, hereby established are and shall be known and cited as:

RESIDENTIAL ZONING DISTRICTS

SECTION	DISTRICT REFERENCE	ABB.
		= = .
<u>05.02.01</u>	Agricultural (AG) District	AG
05.03.02	Single Family Estate 1.5 (SFE-1.5) District	SFE-1.5
<u>05.03.03</u>	Single Family Estate 2.0 (SFE-2.0) District	SFE-2.0
05.03.04	Single Family Estate 4.0 (SFE-4.0) District	SFE-4.0
<u>05.03.05</u>	Singe Family 1 (SF-1) District	SF-1
05.03.06	Single Family 16 (SF-16) District	SF-16
05.03.07	Single Family 10 (SF-10) District	SF-10
05.03.08	Single Family 8.4 (SF-8.4) District	SF-8.4
05.03.09	Single Family 7 (SF-7) District	SF-7
05.03.10	Zero Lot Line (ZL-5) District	ZL-5
<u>05.03.11</u>	Two-Family (2F) District	2F
05.03.12	Multi-Family 14 (MF-14) District	MF-14

COMMERCIAL ZONING DISTRICTS

SECTION	DISTRICT REFERENCE	ABB.
05.04.02	Residential-Office (RO) District	RO
05.04.03	Neighborhood Services (NS) District	NS
05.04.04	General Retail (GR) District	GR
05.04.05	Commercial (C) District	С
05.04.06	Heavy Commercial (HC) District	HC
05.04.07	Downtown (DT) District	DT

INDUSTRIAL ZONING DISTRICTS

SECTION	DISTRICT REFERENCE	ABB.
05.05.02	Light Industrial (LI) District	LI
05.05.03	Heavy Industrial (HI) District	HI

OVERLAY & SPECIAL ZONING DISTRICTS

SECTION	DISTRICT REFERENCE	ABB.
	Planned Development (PD) District	PD
	Historic Overlay (HOV) District	HOV
	North Goliad Street Overlay (NG OV) District	NG OV
	Southside Residential Overlay (SRO) District	SRO
	IH-30 Overlay (IH OV) District	IH-30 OV
	SH-205 Overlay (SH-205 OV) District	SH-205 OV
	Scenic Overlay (SV) District	SOV
	SH-66 Overlay (SH-66 OV) District	SH-66 OV
	SH-205 By-Pass Overlay (SH-205 BY-OV) District	SH-205 BY-OV
	North SH-205 Overlay (N. SH-205 OV) District	N. SH-205 OV
	East SH-66 Overlay (E. SH-66 OV) District	SH-66 OV
05.06.13 05.06.14	FM-549 Overlay (FM-549 OV) District SH-276 Overlay (SH-276 OV) District Lake Ray Hubbard Takeline Overlay (TL OV) District	FM-549 OV SH-276 OV

(B) The Office Zoning Map shall be identified by the signature of the Mayor attested by the City Secretary, under the following words:

This is to certify that this is the Office Zoning Map referred to in Article 03 of the Unified Development Code (UDC) of the City of Rockwall, Texas.

(C) When changes are made in district boundaries or other matter portrayed on the Office Zoning Map, such changes shall be entered on the Office Zoning Map by the City Secretary promptly after the amendment has been approved by City Council, and the change shall note the ordinance number and date that the change was approved.

- (D) No changes of any nature shall be made in the Office Zoning Map or matter shown thereon except in conformity with the procedures set forth in this Unified Development Code (UDC). Any unauthorized change of whatever kind by any person shall be considered a violation of this Unified Development Code (UDC).
- (E) The original reproducible tracing of the Office Zoning Map shall be located in the office of the Director of Planning and Zoning in city hall and shall be the final authority as to the current zoning status of land and water areas, building and other structures in the City of Rockwall.
- (F) City Council may, by resolution, adopt a new Office Zoning Map should the original reproducible tracing of the Office Zoning Map be damaged, destroyed, lost or become ambiguous because of the nature or number of changes and additions. The new Office Zoning Map may correct drafting or other errors or omissions in the prior Office Zoning Map, but no other correction shall have the effect of amending the original Office Zoning Map or any subsequent amendment thereof. The new Office Zoning Map shall be identified by the signature of the mayor attested by the city secretary, under the following words:

This is to certify that this Office Zoning Map supersedes and replaces the Office Zoning Map adopted (date of adoption of Map being replaced) as a part of the Unified Development Code (UDC) of the City of Rockwall, Texas.

(G) Unless the prior Office Zoning Map has been lost, or has been totally destroyed, the prior map or any significant parts thereof remaining, shall be preserved, together with all available records pertaining to its adoption or amendment.

SECTION 02 | RULES FOR INTERPRETATION OF DISTRICT BOUNDARIES

SUBSECTION 02.01: BOUNDARIES

Where uncertainty exists as to the boundaries of zoning districts as shown on the Office Zoning Map, the following rules shall apply:

- (A) Boundaries indicated as approximately following the centerlines of streets, highways, or alleys shall be construed to follow center lines;
- (B) Boundaries indicated as approximately following platted lot lines shall be construed as following lot lines;
- (C) Boundaries indicated as following City Limit lines shall be construed as following such City Limits;
- (D) Boundaries indicated as parallel to or extensions of features indicated in *Subsections A, B, & C* above shall be so construed. Distances not specifically indicated on the Office Zoning Map shall be determined by the scale of the map;
- (E) Where physical or cultural features existing on the ground are at variance with those shown on the Office Zoning Map, or in other circumstances not covered by *Subsections A & B* above, the City Council shall interpret the district boundaries.

SECTION 03 | REGULATIONS APPLICABLE TO ALL DISTRICTS

SUBSECTION 03.01: GENERAL REGULATIONS

The following regulations shall apply to all zoning districts listed in this Article and further defined in <u>Article 04</u>, <u>Permissible Uses</u>, and <u>Article 05</u>, <u>District Development Standards</u>, of the Unified Development Code (UDC).

- (A) No land or building shall be used or intended for any use other than those permitted in the district wherein such land or building is located.
- (B) No building shall be erected, reconstructed, enlarged, structurally altered, or moved in such manner as to evade conformity with height, bulk, yard, lot area, use, and other regulations for the district wherein such building is located.
- (C) No yard provided adjacent to a building for the purpose of complying with provisions of this Unified Development Code (UDC) shall be considered as providing any part of a yard for another building on the same lot or on an adjacent lot.
- (D) No street or walkway shall serve as any part of a required yard or minimum lot area although street rights of way and open space may be used in determining allowable units per acre in residential subdivisions.
- (E) Every building hereafter erected or altered shall be located on a lot as defined in <u>Article 13</u>, <u>Definitions</u>, <u>of the Unified Development</u> <u>Code (UDC)</u>.

SECTION 04 | LISTING OF APPROVED PLANNED DEVELOPMENT (PD) DISTRICTS

Planned Development (PD) Districts that have been approved and appear on the zoning maps are referenced by a Planned Development (PD) number (PD-#) and the zoning district classification and/or uses authorized by the particular zoning case. The listing of approved Planned Development (PD) Districts will be documented in <u>Appendix A, Planned</u> <u>Development (PD) Districts</u>, of the Unified Development Code (UDC).

SECTION 05 | LISTING OF APPROVED SPECIFIC USE PERMITS (SUP)

Specific Use Permits (SUPs) that have been approved shall be referenced by a Specific Use Permit number (S-#) and the type of use authorized by those permits. The listing of approved Specific Use Permits (SUPs) will be documented in <u>Appendix B, Specific Use Permits (SUPs)</u>, of the Unified Development Code (UDC).

SECTION 06 | ZONING UPON ANNEXATION

All territory hereinafter annexed to the City of Rockwall shall assume an interim classification of Agricultural (AG) District, pending determination of the property's initial permanent zoning in accordance with the provisions of state law and this chapter unless application for permanent zoning is submitted by the property owner at the time of annexation. The Planning and Zoning Commission shall, as soon as practical after annexation of any territory to the City, institute proceedings on its own motion, to give the newly annexed territory a permanent zoning, following the same procedure as is provided by law for the adoption of original

zoning procedures. The interim zoning prior to the permanent zoning shall not be considered a rezoning for legal purposes. The procedure for establishing initial zoning other than Agricultural (AG) District on annexed territory shall conform to the procedure established by law for the adoption of normal zoning classifications and regulations.

In an area classified Agricultural (AG) District, no person shall erect, excavate, construct, or proceed or continue with the erection or construction of any building or structure or add to, enlarge, move, improve, alter, repair, convert, or extend or demolish any building or structure or cause the same to be done in any newly annexed territory to the City without first applying for and obtaining a building permit therefore from the Chief Building Official as may be required in applicable City ordinances.

ARTICLE 04 | PERMISSIBLE USES

SECTION 01 | LAND USE SCHEDULE SECTION 02 | CONDITIONAL LAND USE STANDARDS AND DEFINITIONS SECTION 03 | OTHER SPECIAL USE STANDARDS SECTION 04 | FLOODPLAIN AREAS SECTION 05 | TEMPORARY USES AND STRUCTURES SECTION 06 | NONCONFORMING USES, STRUCTURES, AND SITES



SECTION 01 | LAND USE SCHEDULE

SUBSECTION 01.01: USE OF LAND AND BUILDINGS

Buildings, structures, and land uses shall be in conformance with the permitted uses depicted in Land Use Schedule and in compliance with Subsection 02.03, Conditional Land Use Standards. The following is the legend for the Land Use Schedule:

Land Use NOT Permitted Ρ

- Land Use Permitted By-Right Ρ
 - Land Use Permitted with Conditions
- S Land Use Permitted Specific Use Permit (SUP)
 - Land Use Prohibited by Overlay District
- А Land Use Permitted as an Accessory Use

SUBSECTION 01.02: LAND USE SCHEDULE

See the Land Use Schedule at the end of this Article.

SECTION 02 | CONDITIONAL LAND USE STANDARDS AND DEFINITIONS

SUBSECTION 02.01: DETERMINATION OF LAND USES

Land uses shall be permitted in a zoning district as indicated in Land Use Schedule provided the land use meets the below conditional land use standards and the land use definitions established for such use. Should a new land use -- not listed in Land Use Schedule -- request to be established in the City, the Director of Planning and Zoning or his/her designee shall determine the closest or most appropriate land use based on the following land use definitions and conditional land use standards. If the Director of Planning and Zoning is unable to classify a land use based on the land uses listed in Land Use Schedule then the Director of Planning and Zoning shall defer the decision to the City Council to either [1] direct staff to amend the code to incorporate the new land use, or [2] deny the request to establish the unlisted land use.

SUBSECTION 02.02: LAND USE DEFINITIONS

For land use definitions see Section 02.02, Land Use Definitions, of Article 13, Definitions.

SUBSECTION 02.03: CONDITIONAL LAND USE STANDARDS

- (A) Agricultural and Animal Related Land Uses
 - (1) Animal Boarding/Kennel with Outside Pens.
 - (a) Animals shall be permitted to be in outside pens or kennels.
 - (b) The outside pens or kennels shall be behind the primary structure and shall be screened from view of adjacent properties, public right-of-way, and parks and open space.
 - (2) Animal Boarding/Kennel without Outside Pens.
 - Animals shall not be permitted to be in outside pens (a) or kennels.
 - (3) Animal Clinic for Small Animals without Outdoor Pens.

- (a) All Animal Clinics for Small Animals that incorporate a kennel shall be limited to short-term boarding.
- (b) Boarding/kennel land uses should be accessory or incidental to the primary land uses (i.e. animal clinic).
- (4) Barn or Agricultural Accessory Building.
 - (a) The property shall be a minimum of ten (10) acres of more in size.
 - (b) A Barn or Agricultural Accessory Building shall be a minimum of 2.000 SF and a maximum of 4.999 SF in total size (i.e. under roof).
 - (c) The Barn or Agricultural Accessory Building shall be located behind the front facade of the primary structure, and be subject to the same building setbacks as the primary structure.
- (5) Commercial Horse Corral or Stable.
 - (a) This use requires a minimum of ten (10) acres to be established.
 - (b) The ground accumulation of manure shall be collected and properly disposed of so as not to create offensive odors, fly breeding, or in any way pose a health hazard or nuisance to humans and animals.
 - (c) Fences or pens, corrals or similar enclosures shall be of sufficient height and strength to properly retain the animal.
- (6) Private Horse Corral or Stable.
 - (a) All Private Horse Corrals or Stables shall comply with the standards specified in Subsection 03.01, Farm Animals and Horses.
- (7) Community Garden.
 - (a) Community Gardens are permitted in the Agricultural (AG) District by-right; however, a Specific Use Permit (SUP) shall be required for any on-site retail sales.
 - (b) Community Gardens are permitted in all other zoning districts by Specific Use Permit (SUP) only, and are subject to the additional following conditions:
 - (1) The Community Garden must comply with the lot and building standards for the zoning district in which the subject property is located.
 - (2) Any structure(s) for a Community Garden shall be reviewed as part of the Specific Use Permit (SUP), including the size and intended use.
 - (3) All chemicals and fuels shall be stored in an enclosed, locked structure when the site is unattended.
 - (4) Sales and donation of only whole, uncut, fresh food and/or horticultural products grown in the Community Garden may occur on-site, but may not occur on residentially zoned or used property.

- (3) Any structure(s) for a Community Garden shall be reviewed as part of the Specific Use Permit (SUP), including the size and intended use.
 - (4) The applicant shall provide an Urban Farm Management Plan that addresses any probable impacts to the subject property or surrounding properties and which includes any proposed mitigation measures. The plan shall include: [1] a site plan, [2] a description of the type of equipment necessary for all operations of the Community Garden, [3] the anticipated frequency and duration of use of any equipment used on-site, [4] a disclosure statement of any intent to spray or otherwise apply chemicals or pesticides, [5] the anticipated frequency and duration of the application of chemicals or pesticides, and [6] a disclosure statement of any land-disturbing activity that could otherwise require drainage improvements per the Engineering Standards of Design and Construction manual.
 - (B) <u>Residential and Lodging Land Uses</u>
 - (1) Residential Accessory Building or Structure.
 - (a) See <u>Subsection 07.04</u>, <u>Accessory Structure Development</u> <u>Standards</u>, of Article 05, <u>District Development Standards</u>.
 - (2) Bed and Breakfast.
 - (a) The Bed and Breakfast land use is permitted in the Old Town Rockwall (OTR) Historic District by-right.
 - (b) A Bed and Breakfast may only be established on an owner-occupied, single-family lot.
 - (c) In addition to the single-family parking requirements, one
 (1) parking space per bedroom shall be provided.
 - (d) No signage and/or outside advertising shall be permitted for a Bed and Breakfast unless located in a nonresidential zoning district or as permitted by a Specific Use Permit (SUP).

- (5) Retail sales and all other public use of the Community Garden shall begin no earlier than 7:00 AM and must end by 7:00 PM every day of the week.
- (6) One temporary sign advertising only food or horticultural products grown on-site may be displayed during sales hours. The sign must be onsite, non-illuminated, and must not exceed six (6) square feet in area or three (3) feet in height.
- (7) The applicant shall provide a Community Garden Management Plan that addresses any probable impacts to the subject property or surrounding properties and which includes any proposed mitigation measures. The plan shall include: [1] a site plan, [2] a description of the type of equipment necessary for all operations of the Community Garden, [3] the anticipated frequency and duration of use of any equipment used on-site, [4] a disclosure statement of any intent to spray or otherwise apply chemicals or pesticides, [5] the anticipated frequency and duration of the application of chemicals or pesticides, and [6] a disclosure statement of any land-disturbing activity that could otherwise require drainage improvements per the Engineering Standards of Design and Construction manual.
- (8) Urban Farm.
 - (a) Urban Farms are permitted in the Agricultural (AG) District by-right; however, a Specific Use Permit (SUP) shall be required for any on-site retail sales.
 - (b) Urban Farms are permitted in all other zoning districts by Specific Use Permit (SUP) only, and are subject to the additional following conditions:
 - A site area of not less than one (1) acre and not more than five (5) acres is required, unless otherwise approved by City Council.
 - (2) Only mechanical equipment designed for residential use may be used.
 - (3) Retail sales and all other public use of the Urban Farm shall begin no earlier than 7:00 AM and must end by 7:00 PM every day of the week.
 - (4) Commercial deliveries and pickups are limited to one
 (1) per day. On-site sales are not considered commercial pickups.
 - (5) One identification sign not exceeding 144 square inches in area is permitted.
 - (6) Any structure(s) for urban farms in residential districts shall be reviewed as part of the SUP, including size, building materials and intended use.
 - (7) The applicant shall provide an Urban Farm Management Plan that addresses any probable impacts to the subject property or surrounding properties and which includes any proposed mitigation measures. The plan shall include: [1] a site

plan, [2] a description of the type of equipment necessary for all operations of the Community Garden, [3] the anticipated frequency and duration of use of any equipment used on-site, [4] a disclosure statement of any intent to spray or otherwise apply chemicals or pesticides, [5] the anticipated frequency and duration of the application of chemicals or pesticides, and [6] a disclosure statement of any land-disturbing activity that could otherwise require drainage improvements per the Engineering Standards of Design and Construction manual.

- (c) Urban Farms are permitted in non-residential zoning districts by Specific Use Permit (SUP) only and are subject to the additional following conditions:
 - (1) A minimum site area of one (1) acre is required.
 - (2) Retail sales and all other public use of the Urban Farm shall begin no earlier than 7:00 AM and must end by 7:00 PM every day of the week.

CITY OF ROCKWALL | UNIFIED DEVELOPMENT CODE

- (e) Bed and Breakfast shall be required to meet all applicable City Fire Codes, including providing a smoke alarm system.
- (f) A Bed and Breakfast shall be subject to an annual inspection by the Fire Department.
- (g) All applicable hotel/motel taxes shall be paid.
- (h) The maximum length of a guests stay is shall be limited to 14 consecutive days in any 30-day period.
- A Specific Use Permit (SUP) for a Bed and Breakfast shall be reviewed six (6) months after the adoption of the Specific Use Permit (SUP) and annually thereafter unless otherwise stipulated by the Specific Use Permit (SUP) ordinance.
- (3) Duplex.
 - (a) Duplexes shall be limited to two (2) dwelling units (i.e. two[2] families) per lot or parcel of land.
 - (b) See the standards for the Two-Family (2F) District <u>Subsection 07.01</u>, <u>Residential District Development</u> <u>Standards</u>, of Article 05, <u>District Development Standards</u>.
- (4) Attached Garage.
 - (a) See <u>Subsection 07.04</u>, <u>Accessory Structure Development</u> <u>Standards</u>, of Article 05, <u>District Development Standards</u>.
- (5) Detached Garage.
 - (a) See <u>Subsection 07.04</u>, <u>Accessory Structure Development</u> <u>Standards</u>, of Article 05, <u>District Development Standards</u>.
- (6) Guest Quarters/Secondary Living Unit.
 - (a) Guest Quarters or Secondary Living Units may be allowed on a property in a residential zoning district provided that it is ancillary to a single-family home.
 - (b) The area of such quarters shall not exceed 30% of the area of the main structure.
 - (c) No such use may be sold or conveyed separately without meeting the requirements of the zoning district and the subdivision ordinance.
 - (d) Guest Quarters or Secondary Living Units not meeting the requirements stated above shall require a Specific Use Permit (SUP).
- (7) <u>Home Occupation.</u>
 - (a) The Home Occupation use must clearly be incidental and secondary to the primary use of the property as a residence.
 - (b) No person outside the family may be employed in the Home Occupation use.
 - (c) There shall be no exterior display, signage, exterior storage of materials, and/or other exterior indication of the Home Occupation use or variation from the residential character of the principal building.

- (d) No traffic shall be generated by such Home Occupation than would normally be expected in the neighborhood.
- (e) No nuisance, offensive noise, vibration, smoke, dust, odors, heat, glare, or electrical disturbance shall be generated.
- (f) A Home Occupation may not be interpreted to include facilities for the repair of motor vehicles, repair of small motors, or a daycare center.
- (8) Full-Service Hotel.
 - (a) The minimum room count for a Full-Service Hotel shall be 250-rooms.
 - (b) Each guestroom shall have a minimum square footage of 380 SF.
 - (c) A Full-Service Hotel shall have a full-service restaurant and kitchen that provides service to the general public.
 - (d) A Full-Service Hotel shall have staff that is present 24hours a day, seven (7) days a week.
 - (e) A Full-Service Hotel shall have the following minimum amenities: [1] a minimum 10,000 SF meeting or conference room, and [2] a swimming pool with a minimum area of 1,000 SF.
- (9) Multi-Family Structure or Development.
 - (a) See <u>Subsection 07.02</u>, <u>Multi-Family District Development</u> <u>Standards</u>, of Article 05, <u>District Development Standards</u>.
- (10) Portable Building.
 - (a) See <u>Subsection 07.04</u>, <u>Accessory Structure Development</u> <u>Standards</u>, of Article 05, <u>District Development Standards</u>.
- (11) Residential Infill in or Adjacent to an Established Subdivision.
 - (a) For the purposes of this Article, an Established Subdivision shall be defined as a subdivision that consists of five (5) or more lots, that is 90% or more developed, and that has been in existence for more than ten (10) years.
 - (b) All proposed residential infill housing that is located within an Established Subdivision or a lot or tract of land that is located with 500-feet of an Established Subdivision shall be required to apply for a Specific Use Permit (SUP).
 - (c) As part of the Specific Use Permit (SUP) request the applicant shall be required to submit a residential plot plan or site plan, landscape plans, and building elevations of the proposed home.
 - (d) In reviewing the proposed Specific Use Permit (SUP), the Planning and Zoning Commission and City Council shall consider the proposed size, location, and architecture of the home compared to the existing housing in the Established Subdivision.
 - (e) All housing proposed under this section shall be constructed to be architecturally and visually similar or complimentary to the existing housing in the Established Subdivision.

- (12) Single-Family Attached Structure.
 - (a) See <u>Section 03</u>, <u>Residential Districts</u>, of Article 05, <u>District</u> <u>Development Standards</u>.
 - (b) See <u>Subsection 07.01</u>, <u>Residential District Development</u> Standards, of Article 05, <u>District Development Standards</u>.
- (13) Single-Family Detached Structure.
 - (a) See <u>Section 03</u>, <u>Residential Districts</u>, of <u>Article 05</u>, <u>District</u> <u>Development Standards</u>.
 - (b) See <u>Subsection 07.01</u>, <u>Residential District Development</u> <u>Standards</u>, of Article 05, <u>District Development Standards</u>.
- (14) Single-Family Zero Lot Line Structure.
 - (a) A five (5) foot maintenance easement is required on the non-zero-lot-line side of the structure.
 - (b) See <u>Section 03</u>, <u>Residential Districts</u>, of Article 05, <u>District</u> <u>Development Standards</u>.
 - (c) See <u>Subsection 07.01</u>, <u>Residential District Development</u> <u>Standards</u>, of Article 05, <u>District Development Standards</u>.
- (15) Townhouse.
 - (a) See <u>Section 03</u>, <u>Residential Districts</u>, of Article 05, <u>District</u> <u>Development Standards</u>.
 - (b) See the standards for the Two-Family (2F) District <u>Subsection 07.01</u>, <u>Residential District Development</u> <u>Standards</u>, of Article 05, <u>District Development Standards</u>.
- (16) Urban Residential.
 - (a) Urban Residential includes residential development that at least partly face streets, public sidewalks, or common open space, and/or which are located above retail, office or service uses.
 - (b) Ground floor urban residential should have direct access to a sidewalk via a stoop or landing, and a majority of parking should be located in a structure.
- (C) Institutional and Community Service Land Uses
 - (1) Assisted Living Facility.
 - (a) These facilities shall include establishments that accommodate seven (7) or more residents. For facilities with six (6) or fewer residents see Group or Community Home in Subsection 02.03(C)(5).
 - (2) Church/House of Worship.
 - (a) Significant accessory uses such as schools, coffee houses, daycare centers, bingo parlors and halls may only be allowed in a zoning district that allows such uses.
 - (3) <u>Congregate Care Facility/Elderly Housing.</u>
 - (a) A Congregate Care Facility/Elderly Housing facility may have up to two (2) units for on-site managers, which contain full kitchen facilities.
 - (b) Full-time medical or nursing care shall not be provided by the facility; however, medical and nursing care may be

privately arranged for individual residents on a part-time or temporary basis (e.g. visiting nurse or home health care).

- (c) These facilities shall incorporate special safety, accessibility and convenience features that may include but are not limited to emergency call systems, grab bars and handrails, and/or special door hardware, cabinets, appliances, passageways and doorways designed to accommodate wheelchairs.
- (4) Daycare with Seven (7) or More Children.
 - (a) An adequate pickup and drop-off area providing a minimum cuing space for four (4) standard sized vehicles shall be provided.
- (5) Group or Community Home.
 - (a) The facility must be an operated by:
 - (1) The Texas Department of Mental Health and Metal Retardation (MHMR);
 - (2) A Community Center organized under Subchapter A, Community Centers, of Chapter 534, Community Services, of the Health and Safety Code, that provides services to persons with disabilities;
 - (3) An entity subject to the Texas Non-Profit Corporation Act; or
 - (4) An entity certified by the Texas Department of Human Services as a provider under the medical assistance program service persons in intermediate care facilities for persons with mental retardation; or
 - (5) An entity operating an Assisted Living Facility licensed under Chapter 247, Assisted Living Facilities, of the Texas Health and Safety Code, and with six (6) or fewer residents. For an assisted living facility with more than six (6) residents see Assisted Living Facility in Subsection 02.03(C)(1).
 - (b) When the facility is located within a residential zoning district:
 - (1) The exterior structure must retain compatibility with the surrounding residential dwellings, and
 - (2) Not more than six (6) persons with disabilities and two supervisors may reside in the facility at the same time. The limitation on the number of persons with disabilities applies regardless of the legal relationship of those persons to one another.
 - (c) A Group or Community Home may not be established within one-half (1/2) mile of an existing Group or Community Home unless a Specific Use Permit (SUP) is approved by the City Council.
 - (d) The residents of a Group or Community Home may not keep for the use of the residents of the home, either on the premises or on a public right-of-way adjacent to the home, motor vehicles in numbers that exceed the number of bedrooms in the home.

(6) <u>Halfway House.</u>

- (a) These facilities shall not be located within a 1,000foot radius of another Halfway House (as measured from parcel to parcel). A Specific Use Permit (SUP) shall be required for any facility located closer than 1,000-feet.
- (b) Such facilities shall be licensed as a Community Residential Facility under Chapter 508, Parole and Mandatory Supervision, of the Texas Health and Safety Code.
- (7) Public or Private Primary School.
 - (a) Adequate pick-up and drop-off areas shall be provided to ensure that street traffic/neighborhood traffic is not impeded. This shall be determined by the Director of Planning and Zoning or his/her designee at the time of site plan.
- (8) Public or Private Secondary School.
 - (a) The school shall be located on a Minor Collector or larger roadway.
 - (b) Adequate pick-up and drop-off areas shall be provided to ensure that street traffic/neighborhood traffic is not impeded. This shall be determined by the Director of Planning and Zoning or his/her designee at the time of site plan.
- (9) <u>Temporary Education Buildings for a Public or Private School.</u>
 - (a) The City Manager or his/her designee may approve temporary educational buildings for a public school pending the submission of a letter from the independent school district indicating the duration the buildings will remain on-site. The City Manager or his/her designee may also require the temporary buildings to adhere to the procedures and requirements of Subsection 02.03(C)(9)(b) below.
 - (b) All other applications of temporary educational buildings will require a Specific Use Permit (SUP) that shall be approved by the Planning and Zoning Commission and City Council, and that shall include the following operational conditions:
 - (1) The buildings shall be screened from the view of adjacent properties, public right-of-way, and parks and open space by the primary structure or landscape screening that incorporates three (3) tiered screening (i.e. small to mid-sized shrubs, large shrubs or accent trees, and canopy trees).
 - (2) The applicant shall provide a plan indicating the expected phasing-out of all temporary structures.
 - (3) The Specific Use Permit (SUP) shall be valid for a period not to exceed five (5) years.
- (D) Office and Professional Land Uses.
 - (1) Financial Institution with Drive-Through.

- (a) Drive-throughs shall not be located on a property adjacent to a residentially zoned or used property. Drive-throughs shall be separated from residentially zoned or used properties by an intervening building or parcel of land.
- (b) Drive-throughs shall not have access to local residential streets.
- (c) Stacking lanes for drive-through service windows shall accommodate at least six (6) standard sized motor vehicles per lane, unless specifically approved by the Planning and Zoning Commission.
- (E) <u>Recreation, Entertainment and Amusement Land Uses.</u>
 - (1) <u>Temporary Carnival, Circus, or Amusement Ride.</u>
 - (a) The duration of these temporary uses shall not exceed 14days.
 - (b) Carnival, circus and amusement ride uses shall be no closer than 300-feet to a residentially zoned or used property unless otherwise approved by the Planning and Zoning Commission and City Council.
 - (c) Such events must obtain a permit from the City of Rockwall.
 - (2) Indoor Commercial Amusement/Recreation.
 - (a) Exemptions to this use include:
 - (1) Skill or coin-operated machines kept in private residences or apartments and used without charge by members of the family or bona fide guests.
 - (2) Skill or coin-operated machines on the premises of religious, charitable, educational or fraternal organizations for the use of members or their guests, and not for private profit, although a charge is made for playing.
 - (3) Billiard or pool tables on the premises of publicly owned facilities.
 - (3) Outdoor Commercial Amusement/Recreation.
 - (a) Outdoor Commercial Amusement/Recreation includes uses that provide outdoor entertainment (e.g. amusement parks, golf courses, outdoor music venues, batting cages, miniature golf etc.), but excludes drive-in movie theaters.
 - (b) Outdoor Commercial Amusement/Recreation includes temporary structures (e.g. tents, canopies, etc.) for events; however, temporary in this case does not include structures intended to serve uses for longer than 14-days.
 - (c) Outdoor Commercial Amusement/Recreation shall be a minimum of 300-feet from all residentially zoned or used property unless otherwise approved by the Planning and Zoning Commission and City Council.
 - (4) <u>Temporary Fundraising Events by Non-profit.</u>
 - (a) Such events must obtain a Special Event Permit from the City of Rockwall.
 - (5) Indoor Gun Club with Skeet or Target Range.



- (a) All activities shall be done inside an enclosed building.
- (6) Private Club, Lodge or Fraternal Organization.
 - (a) Private Club.
 - (1) <u>Setbacks from Other Uses.</u> The club must be located not less than 300-feet from a church, public school, or public hospital. For a church or public hospital, the 300-feet shall be measured along the property lines of the street fronts and from front door to front door, and in a direct line across intersections. For public schools, the measurement of distance shall be in direct line from the property line of the public school to the property line of the private club and in a direct line across intersections.
 - (2) <u>Exterior Signs.</u> There shall be no exterior signs advertising the sale of alcoholic beverages, provided this does not prohibit using established trademark names (e.g. Steak and Ale).
 - (3) <u>Alcoholic Sales Revenue.</u> Revenues from the sale of alcoholic beverages shall not exceed 40% of the gross revenues derived from the sale of food and beverages. In the hotels and motels, the gross receipts shall include all restaurants and club operations in the facility as well as room rental charges. The City shall be provided with copies of the reports submitted by the establishment to the Texas Comptroller of Public Accounts and the Texas Alcoholic Beverage Commission within 30-days of the end of each quarter. Combined sales as reflected on the reports for the last two (2) reported quarters shall be used to determine if the sales of alcohol exceed the maximum allowed percentage.
 - (4) <u>Club Boundaries.</u> The boundaries of a private club are hereby defined to be the building in which the private club is located, or in the case of a multi-tenant building such as a shopping center, only that portion of the building in which the private club is located which is separately leased or owned, or with contiguous internal access should such floor area be leased to more than one (1) party.
 - (5) <u>Certificate of Occupancy.</u> A copy of the permit approved by the state shall be submitted to the city prior to issuance of a Certificate of Occupancy (CO) to ensure that the permit complies with the provisions of the zoning.
 - (6) <u>Allowed uses.</u> No uses meeting the terms and definitions of Sexually Oriented Business as defined in <u>Article XI, Sexually Oriented Businesses, of Chapter 12, Businesses and Sales, of the Municipal Code of Ordinances</u>, as it is currently adopted or as it may hereafter be amended, shall be located in a private club unless such uses are approved as a part of the Specific Use Permit (SUP) authorizing the Private Club. Any such approved use shall be in compliance with all requirements of this permit, all

applicable requirements of the Unified Development Code (UDC), and any other applicable ordinances.

- (7) <u>Sexually Oriented Businesses.</u>
 - (a) Sexually Oriented Businesses shall not be permitted within any Overlay District in the City of Rockwall.
- (F) <u>Retail and Personal Service Land Uses Conditions.</u>
 - (1) <u>Portable Beverage Service Facility.</u>
 - (a) The service shall be limited to snow cone stands, beverage stands serving non-alcoholic beverages such as coffee, juices or sodas.
 - (b) The maximum time limit of such temporary use shall not exceed 150-days annually or a time limit otherwise approved by the City Council. At the end of the time period, the structure shall be removed from the property.
 - (c) Any temporary power poles will be removed on the date of or immediately following the termination date of the permit.
 - (d) No additional freestanding signage shall be permitted.
 - (e) The temporary portable structure or trailer shall meet all health and electrical codes off the City.
 - (f) Any such temporary facility shall not reduce the number of required parking spaces of any nearby building or use.
 - (g) Any such temporary facility shall have permanent restrooms for employees available within 300-feet of the door of the portable beverage facility. Written permission from the permanent building owner for restroom use must be submitted to the building official; no portable restroom facility is allowed.
 - (h) Any such temporary facility shall be located on an allweather (i.e. asphalt or concrete) parking surface with adequate space for parking and circulation, unless alternatively approved by the City Council.
 - (2) <u>Temporary Christmas Tree Sales Lot and Similar Uses.</u>
 - (a) Any such temporary facility of lot shall be limited to the seasonal sales of Christmas trees.
 - (b) The maximum time limit of such use shall not exceed 45days annually. At the end of the 45-day period, the structure and other facilities related to the use shall be removed from the property.
 - (c) Any temporary power poles will be removed on the date of or immediately following the termination date of the permit.
 - (d) No additional freestanding signage shall be permitted.
 - (e) Any such temporary facility shall not reduce the number of required parking spaces of any nearby building or use.
 - (f) Any such temporary facility shall have permanent restrooms for employees available within 300-feet for which written permission from the permanent building

owner for restroom use must be submitted to the Chief Building Official; no portable restroom facility is allowed.

- (3) <u>Craft/Micro Brewery, Distillery and/or Winery.</u>
 - (a) A Craft/Micro Brewery area shall be less than 12,000 SF in total building area.
 - (b) A maximum of 40% of the total floor areas can be dedicated to the direct sale of on-site manufactured product.
 - (c) A craft or micro-brewery, distillery and/or winery may include the following accessory uses (*in accordance with any applicable land use standards and requirements*): [1] a tasting room to dispense beer, wine, and/or spirits for on premise consumption, [2] meeting/banquet facilities, [3] restaurants, and/or [4] retail package sales of on-site manufactured product for off-premise consumption shall be allowed as permitted by the Texas Alcohol Beverage Commission's (TABC) Alcoholic Beverage Code.
 - (d) A facility that does not have a manufacturing component (i.e. only provides tasting or retail sales of alcoholic beverages) shall not be considered a craft or microbrewery, distillery and/or winery and shall be prohibited.
- (4) Incidental Display.
 - (a) Outdoor sales and displays are permitted only in areas designated on the Site Plan filed with the City.
 - (b) Outdoor sales and display may not exceed five (5) percent of the adjacent building floor area (building area is defined as the entirely enclosed portion of the primary building).
 - (c) Outdoor sales and display may occupy up to 30% of a covered sidewalk that is located within 20-feet of the building. Such display shall not impede pedestrian use of the sidewalk and at least a five (5) foot passable distance shall be maintained.
 - (d) Any outside sales and display not located on a covered sidewalk must be screened from view of adjacent roadways, public areas and adjacent properties. Such screening must:
 - (1) Be a minimum of eight feet high or one (1) foot taller than the materials being displayed, whichever is greater.
 - (2) Include a minimum of 20% solid screening matching the material of the primary building. The remainder may be solid evergreen planting, or wrought iron or decorative metal fence.
 - (e) Any outside sales and display not located on a covered sidewalk must be located immediately adjacent to or connected to the primary structure.
 - (f) No outdoor sales and display may be located in any portion of a parking lot.
 - (g) Christmas tree sales are exempted from these standards, and such trees may be stored outdoors for sale beginning one (1) week before Thanksgiving and ending December

31st (see Temporary Christmas Tree Sales and Similar Uses).

- (h) The accessory seasonal display of plants and related landscape materials such as fertilizer, peat moss, and ornamental landscape items by a permitted retail use may be displayed upon approval by the building inspector only under the following conditions:
 - (1) The plants and related materials shall be located on an all-weather surface.
 - (2) All of the plants and related materials shall be located behind the building line.
 - (3) The storage area for display of plants and related materials shall not occupy any required parking spaces. Excess, parking spaces may be used if all other requirements are met.
 - (4) The storage area for display of plants shall not occupy more than five (1) percent of the total lot area.
- The restrictions above shall be construed to prohibit the storage and display of rental trailers and trucks except in districts where such uses are indicated as permitted uses.
- (5) Food Truck/Trailer.
 - (a) The Food Truck/Trailer shall be located on an improved surface (*i.e. concrete or asphalt*) on private property where an existing business is currently operating with a valid Certificate of Occupancy (CO). Operation within the public right-of-way is prohibited.
 - (b) Food Trucks/Trailers shall only operate between the hours of 7:00 AM and 10:00 PM, and the Food Truck/Trailer shall be required to be removed from the property during non-operation hours (i.e. overnight storage on the site is prohibited).
 - (c) The Food Truck/Trailer shall be equipped with trash receptacles approved by the city health inspector and that comply with all other applicable city codes. The outside storage of trash shall be prohibited.
 - (d) The Food Truck/Trailer shall have permanent restrooms (i.e. public or private) for employees available within 300feet of the facility. Portable restrooms facilities are not permitted to meet this requirement.
 - (e) The Food Truck/Trailer shall have access to a minimum of two (2) dedicated parking spaces and shall not reduce the required parking for the existing building/land use.
 - (f) All noise and lighting shall be subject to the requirements of the Municipal Code of Ordinances and the Unified Development Code. In addition, no lights associated with the operation of a Food Truck/Trailer may be directed towards an adjacent property or onto a public right-of-way.
 - (g) All signage must be attached to the Food Truck/Trailer with the exception of one freestanding menu board no greater than eight (8) square feet placed adjacent to the Food Truck/Trailer.

- (h) Food Truck/Trailer shall be prohibited from locating within the Downtown Square (i.e. the properties bounded by N. Alamo Street, E. Interurban Street, S. Fannin Street, and E. Washington Street); however, the City Council may consider allowing a food truck/trailer to locate within the Downtown Square on a case-by-case basis through the approval of a Specific Use Permit (SUP).
- (6) General Personal Service.
 - (a) Outside storage shall be prohibited with this land use.
- (7) Permanent Cosmetics.
 - (a) It includes electrolysis, but does not include ornamental tattoos.
- (8) <u>Rental Store without Outside Storage and/or Display.</u>
 - (a) Outside storage and/or display is prohibited for this land use.
- (9) <u>Restaurant with Less Than 2,000 SF with Drive-Through or</u> <u>Drive-In.</u>
 - (a) Drive-through lanes shall not have access to a local residential street.
 - (b) Additional landscape screening shall be installed adjacent to drive-through lanes to impair the visibility and impact of head-lights from motor vehicles in the drive-through lane on adjacent properties, rights-of-way, parks and open space.
 - (c) Unless otherwise approved by the Planning and Zoning Commission, stacking lanes for a drive-through service window shall accommodate a minimum of six (6) standard sized motor vehicles per lane.
- (10) <u>Restaurant with 2,000 SF or More with Drive-Through or Drive-</u> In.
 - (a) Drive-through lanes shall not have access to a local residential street.
 - (b) Additional landscape screening shall be installed adjacent to drive-through lanes to impair the visibility and impact of head-lights from motor vehicles in the drive-through lane on adjacent properties, rights-of-way, parks and open space.
 - (c) Unless otherwise approved by the Planning and Zoning Commission, stacking lanes for a drive-through service window shall accommodate a minimum of six (6) standard sized motor vehicles per lane.
- (G) <u>Commercial and Business Services Land Uses.</u>
 - (1) Building and Landscape Material with Outside Storage.
 - (a) Outside storage shall be permitted in accordance with the requirements for outside storage contained in Article 04, *Permissible Uses*, and <u>Article 08, Landscape and Fence</u> <u>Standards</u>.



- (b) All outside storage must be screened from adjacent properties, public right-of-way, and parks and open space.
- (2) Building and Landscape Material with Limited Outside Storage.
 - (a) Outdoor sales and displays are permitted only in areas designated on the site plan filed with the City.
 - (b) Outdoor sales and display may not exceed five (5) percent of the adjacent building floor area (Building area is defined as the entirely enclosed air-conditioned portion of the primary building).
 - (c) Outdoor sales and display may occupy up to 30% of a covered sidewalk that is located within 20-feet of the building. Such display shall not impede pedestrian use of the sidewalk and at least a six (6) foot passable distance shall be maintained.
 - (d) Any outside sales and display not located on a covered sidewalk must be screened from view of adjacent roadways, public areas and adjacent properties. Such screening must:
 - Be a minimum of eight (8) feet high or one (1) foot taller than the materials being displayed, whichever is greater.
 - (2) Include minimum of 20% solid screening matching the material of the primary building. The remainder may be solid evergreen planting, or wrought iron or decorative metal fence.
 - (e) Any outside sales and display not located on a covered sidewalk must be located immediately adjacent to or connected to the primary structure.
 - (f) No outdoor sales and display may be located in any portion of a parking lot.
- (3) <u>Building Maintenance, Service, and Sales with Outside</u> <u>Storage.</u>
 - (a) Outside storage shall be permitted in accordance with the requirements for outside storage contained in Article 04, *Permissible Uses*, and <u>Article 08, Landscape and Fence</u> <u>Standards</u>.
 - (b) All outside storage must be screened from adjacent properties, public right-of-way, and parks and open space.
- (4) *Furniture Upholstery/Refinishing and Resale.*
 - (a) In the Commercial (C) District, the furniture upholstery refinishing or resale land use is only permitted as an ancillary use to a general retail store (i.e. a business whose primary purpose is to sell finished goods) by Specific Use Permit (SUP).
- (5) <u>Rental, Sales, and Service of Heavy Machinery.</u>
 - (a) In the Commercial (C) District, the Rental, Sales, and Service of Heavy Machinery land use is only permitted as an ancillary use to a General Retail Store (*i.e. a business*)

whose primary purpose is to sell finished goods) by Specific Use Permit (SUP).

- (b) All outside storage of equipment and machinery shall be visibly screened from all adjacent properties utilizing one of the screening alternatives outlined in <u>Subsection</u> 05.02(A), Loading Docks and Outside Storage Areas, of <u>Article 08, Landscape and Fence Standards</u>, of the Unified Development Code (UDC).
- (c) The storage area for equipment and machinery shall not occupy any required parking spaces. Excess parking spaces may be used if all other requirements are met.
- (d) The storage and/or display of equipment and machinery shall be in a stowed position so as to not extend any part of the equipment or machinery in an upward or outward manner.
- (e) The conditions above shall not be construed to permit the outside storage of equipment and machinery for outside display, and does not permit additional outside storage of other materials that are not associated with the Rental, Sales, and Service of Heavy Machinery land use.
- (f) Maintenance or service of any equipment and machinery shall not be performed on-site.
- (6) <u>Temporary On-site Construction Office.</u>
 - (a) Only one (1) construction or field office shall be allowed per construction site, unless specifically approved by the Chief Building Official.
 - (b) Temporary construction offices shall be limited to the period of construction with a two (2) year initial period and one (1) year extensions being authorized by the Chief Building Official.
- (H) Auto and Marine-Related Land Uses.
 - (1) Major Auto Repair Garage.
 - (a) Garage doors shall not face a public right-of-way, park or open space, or residentially zoned or used property.
 - (b) Vehicles, equipment, parts or inventory shall not be stored outside overnight unless granted by the Planning and Zoning Commission and City Council through a Specific Use Permit (SUP). If permitted all stored items shall be screened from public right-of-way, sidewalks and open space, and any residentially zoned or used property in accordance with the requirements of Article 04, *Permissible Uses*, and <u>Article 08, Landscape and Fence Standards</u>.
 - (2) Minor Auto Repair Garage.
 - (a) The replacement of any part or repair of any part that does not require removal of the engine head or pan, engine transmission or differential; incidental body and fender work, minor painting and upholstering service. It also includes quick lube type businesses. This applies to only to passenger automobiles and trucks not in excess of 7,000 pounds gross weight.

- (b) In a General Retail (GR) District, a Minor Auto Repair Garage is permitted as an accessory to a retail use, when the gross floor area of the auto repair and related storage does not exceed 30% of the retail sales floor area. If it is a stand-alone use, it shall require a Specific Use Permit (SUP).
- (c) In a Commercial (C) District, a Minor Auto Repair Garage is permitted as an accessory to a retail use, provided all work is conducted wholly within a completely enclosed building. If it is a stand-alone use, it shall require a Specific Use Permit (SUP).
- (d) Garage doors or bays shall not face the street or a residential lot.
- (e) Vehicles, equipment, parts or inventory shall not be stored outside overnight unless granted by the Planning and Zoning Commission and City Council through a Specific Use Permit (SUP). If permitted all stored items shall be screened from public right-of-way, sidewalks and open space, and any residentially zoned or used property in accordance with the requirements of Article 04, *Permissible Uses*, and <u>Article 08, Landscape and Fence</u> <u>Standards</u>.
- (f) A site plan must be approved prior to issuance of any building permit.
- (g) In the Downtown (DT) District a Minor Auto Repair Garage shall not be located within 500-feet of the Historic Courthouse property.
- (3) Boat and Trailer Dealerships (New and Used).
 - (a) The area to be used for outside storage and display shall not exceed 50% of the total lot area within 100-feet of any adjacent street.
 - (b) All such outside storage and display areas must be permanently paved to City standards.
 - (c) All such outside storage and display areas must be screened along all road frontages with a solid evergreen landscape screen a minimum of three (3) feet in height.
 - (d) All such outside storage and display areas may be lighted with directed exterior lighting that does not glare onto any adjacent roadways.
 - (e) A site plan and landscape plan shall be approved prior to issuance of any building permit.
 - (f) Such uses shall only be permitted along IH-30 and other arterials, as identified on the City's Master Thoroughfare Plan, but shall be excluded within the Scenic Overlay (SOV) District and along FM-740 and SH-66.
- (4) Car Wash (Full-Service or Self-Service).
 - (a) Entrances and exits to the car wash shall not directly face any public right-of-way. On corner sites, car wash entrances or exits shall not open toward the street with the highest traffic volume, or as determined by the Director of Planning and Zoning.

- (b) The carwash shall be set back a minimum of 50-feet from any street frontage.
- (5) New and/or Used Indoor Motor Vehicle Dealership/Showroom.
 - (a) The sales/storage facility must be a completely enclosed building.
 - (b) Outside display or storage of vehicles shall be prohibited. This includes storing vehicles under canopies/awnings or similar covered structures.
 - (c) All activities shall remain inside the building (i.e. no detailing, sales activities, et cetera shall be performed outside the building).
 - (d) Accessory uses may be allowed in compliance with <u>Land</u> <u>Use Schedule</u>.
- (6) <u>New Motor Vehicle Dealership for Cars and Light Trucks.</u>
 - (a) All outside display of vehicles must be on an approved concrete, or enhanced concrete surface.
 - (b) All vehicle display areas must meet the landscape standards for parking areas.
- (7) <u>Used Motor Vehicle Dealership for Cars and Light Trucks.</u>
 - (a) Used vehicles may only be sold as an ancillary use to new vehicle sales.
- (8) Service Station.
 - (a) Service station does not include any premises where retail sales space exceeds 25% of the total building area or 500 SF of gross floor area, whichever is less.
- (9) Towing and Impound Yard.
 - (a) A towing and impound yard must comply with all requirements, including definitions and permitting procedures for wrecking and towing services, that are specified in <u>Article VI</u>, <u>Wrecker and Towing Services</u>, of <u>Chapter 12</u>, <u>Businesses and Sales</u>, of the <u>Municipal Code</u> of <u>Ordinances</u>, unless otherwise approved by the Planning and Zoning Commission and City Council as part of the Specific Use Permit (SUP) approved for the use.
- (10) Towing Service without, Storage.
 - (a) A towing storage with no outside storage must comply with all requirements, including definitions and permitting procedures for wrecking and towing services, that are specified in <u>Article VI</u>, <u>Wrecker and Towing Services</u>, of <u>Chapter 12</u>, <u>Businesses and Sales</u>, of the <u>Municipal Code</u> of <u>Ordinances</u>.
- (11) Truck Stop with Gasoline Sales and Accessory Services.
 - (a) Entrances and exits to the service bays shall not directly face any public street. On corner sites, service bay entrances or exits shall not open toward the street with the highest traffic volume, or as determined by the Director of Planning and Zoning.

- (b) The location of access drives from adjacent streets shall be determined by the Director of Planning and Zoning.
- (I) Industrial and Manufacturing Land Uses.
 - (1) Asphalt or Concrete Batch Plant.
 - (a) Any Asphalt or Concrete Batch Plant shall meet environmental standards established by Unified Development Code (UDC) and state and federal agencies.
 - (2) <u>Temporary Asphalt or Concrete Batch Plant.</u>
 - (a) A permit from the Chief Building Official stating any special conditions relating to its siting and reduction of potential impacts on adjacent uses, shall be required for this use.
 - (b) Temporary Asphalt or Concrete Batch Plants are limited to the period of construction if was constructed to serve.
 - (c) Any Asphalt or Concrete Batch Plant shall meet environmental standards established by Unified Development Code (UDC) and state and federal agencies.
 - (3) Brewery or Distillery.
 - (a) A brewery or distillery may include a tasting room to dispense beer for on premise consumption as an accessory use (in accordance with any applicable land use standards and requirements).
 - (4) <u>Environmentally Hazardous Materials.</u>
 - (a) Any land use which involves environmentally hazardous materials shall meet environmental standards established by Unified Development Code (UDC) and state and federal agencies.
 - (b) A permit from the Chief Building Official stating any special conditions relating to its siting and reduction of potential impacts on adjacent uses, shall be required for this use.
 - (5) Mining and Extraction (Sand, Gravel, Oil and Other).
 - (a) Any mining and extraction activity shall meet environmental standards established by Unified Development Code (UDC) and state and federal agencies.
 - (b) A permit from the Chief Building Official stating any special conditions relating to its siting and reduction of potential impacts on adjacent uses, shall be required for this use.
 - (6) Winery.
 - (a) A winery may include the following accessory uses (*in accordance with any applicable land use standards and requirements*): [1] a tasting room to dispense wine for on premise consumption, [2] meeting/banquet facilities, [3] restaurants, and/or [4] retail sales of wine for off-premise consumption.
- (J) Wholesale, Distribution and Storage Land Uses.

(1) Mini-Warehouse.

- (a) The number of storage units per acre shall not exceed 125, the minimum number of storage units shall be ten (10), and the maximum site area shall be five (5) acres.
- (b) Only single-story units are allowed; however, no multistory buildings will be permitted unless an exception is approved by the Planning and Zoning Commission and City Council. If necessary, the office/caretaker residenceunit may exceed one (1) story, but shall not be greater than 36-feet in height.
- (c) A minimum of two (2) parking spaces shall be required for the on-site manager (*i.e. caretaker, resident or* otherwise).
- (d) No direct access from FM-740, SH-205, SH-66, SH-276, FM-3097, FM-552, FM-549 and John King Boulevard. The City Council may consider granting direct access from the above-mentioned roadways after review and determination of the availability of access to the specific property.
- (e) Perimeter walls shall be provided which face the front, rear and side property lines. Overhead doors shall not face adjacent streets. Perimeter walls facing the front yard shall incorporate architectural features to break up the long repetitive nature of self-storage buildings (e.g. offsets in buildings, variation of materials, and/or variation of heights, etc.). No gutters and downspouts shall be incorporated in the perimeter walls facing the front property line.
- (f) The front, side and rear building set back areas shall be landscaped. Landscaping should be clustered, creating interesting relief from the long repetitive nature of selfstorage buildings.
- (g) The facilities shall incorporate the use of perimeter gates that limit access to the storage areas to customers only. Special access for fire and police personnel shall be provided as required.
- (h) All screening fences shall be wrought iron with landscaping/living screen or masonry walls in accordance with the screening requirements contained in <u>Subsection</u> 05.02, <u>Landscape Screening</u>, of <u>Article 08</u>, <u>Landscape</u> <u>and Fence Standards</u>. See-through fencing should be wrought iron, or similar. Chain-link fencing of any kind shall be prohibited.
- Buildings and see-through fencing should be oriented in a manner to restrict the visibility of interior overhead doors and drives from public right-of-way. The color(s) of the garage doors, as well as other doors within the facility, shall compliment the exterior colors of the main building(s).
- (j) The commercial operation of rental trucks and trailers shall be prohibited.
- (k) Businesses shall not be allowed to operate in the individual storage units.

- No outside storage of any kind shall be allowed (including the outside storage of boats, recreational vehicles, and motor or self-propelled vehicles).
- (m) Concrete shall be used for all paving.
- (n) Roofs shall have a minimum pitch of 1:3 and be constructed with a metal standing seam. Mechanical equipment shall be screened with the roof structure or parapet walls.
- (o) Lighting standards shall be limited to a maximum of 20feet in height.
- (p) The residential unit as an accessory to the permitted use shall not exceed 1,600 SF.
- (2) Outside Storage and/or Outside Display.
 - (a) Outside Storage and/or Outside Display shall adhere to the requirements of <u>Subsection 01.05</u>, <u>Screening</u> <u>Standards</u>, of Article 05, <u>District Development Standards</u>.
 - (b) No outside storage shall be allowed in any zoning district adjacent to IH-30. However, on property that is zoned Light Industrial (LI) District and adjacent to IH-30, a Specific Use Permit (SUP) may be considered on a caseby-case basis to allow for Outside Storage and/or Outside Display in conjunction with a use that is permitted under <u>Land Use Schedule</u>. A Specific Use Permit (SUP) approved for this use may be subject to time limitations, site/landscaping or building enhancements, or other restrictions deemed appropriate by the Planning and Zoning Commission and City Council.
 - (c) Incidental Display, as defined in <u>Subsection 02.02(F)(4)</u>, shall not be considered Outside Storage and/or Outside Display, and shall be subject to the requirements of <u>Subsection 02.02(F)(4)</u>.
- (K) <u>Utilities, Communications and Transportation Land Uses</u>
 - (1) Antenna as an Accessory.
 - (a) The antenna installation shall comply with the height and area regulations of the applicable zoning district.
 - (b) Administrative approval of the antenna installation shall be required.
 - (c) The antenna will meet all applicable requirements of <u>Subsection 03.06, Antennas</u>.
 - (2) Commercial Antenna.
 - (a) Located entirely within a non-residential structure as allowed under the applicable zoning district regulations:
 - (1) Any necessary equipment building shall be of a material allowed by the applicable zoning district, similar in color and character to the principal building on the site; or the necessary equipment shall be contained entirely within the principal building on the property or in an underground vault.
 - (2) Any necessary equipment building shall be enclosed by a decorative iron fence surrounded by a screening hedge which will achieve a height of at least six (6)

feet at maturity or a masonry screening wall at least eight (8) feet in height, compatible in color with the principal building and the equipment building.

- (3) At least one (1) paved parking space with paved access thereto shall be provided at the antenna location; said parking space need not be reserved exclusively for use in conjunction with the antenna installation and may be one (1) of the spaces provided for the principal use on the property.
- (4) Administrative approval of the antenna installation shall be required prior to the issuance of any permits for construction.
- (5) No more than three (3) separate equipment buildings shall be located on a single lot.
- (6) The antenna will meet all applicable requirements of Subsection 03.06, *Antennas*.
- (3) Antenna for an Amateur Radio.
 - (a) Amateur antenna support structures, antenna, or support wires must be located behind the front facade of the main building, and no amateur antenna support structure, antenna, or support wires may be located in the required rear or side yard setback.
 - (b) No amateur antenna support structure or antenna may be greater than the maximum height of the underlying zoning district. However, the height of such antenna support structure or antenna may be increased up to 70-feet provided the setback from side and rear setback lines is increased by one (1) foot for every foot the height exceeds the limit specified in the underlying zoning district. In addition, the City Council may consider approval of a Specific Use Permit (SUP) for any amateur antenna support structure or antenna that is proposed to exceed these height limits.
 - (c) Only one (1) amateur radio support structure may be erected on a residential lot. Additional antenna support structures may be allowed with the approval of a Specific Use Permit (SUP).
 - (d) The antenna will meet all applicable requirements of <u>Subsection 03.06</u>, *Antennas*.
- (4) Antenna Dish.
 - (a) Dish antennas shall not be located within front or side yards, and shall be fully screened from view from streets and public or common open areas. In all cases, they must be screened to minimize the visual impact from adjacent properties.
 - (b) In residential districts, they shall be located only in rear yards. However, dish antennas 20-inches or smaller may be roof mounted provided that they are located behind a transverse roof ridge line and screened from adjacent properties.
 - (c) In commercial districts, if located on ground level, dish antennas shall be screened to the full height of the

structure with landscaping. They may also be allowed on roof tops provided that they are located and screened so as to minimize visual impact from other properties in the area.

- (d) In industrial districts, dish antennas may be ground or roof mounted but must be screened to minimize the visual impact from adjacent properties.
- (e) If the standards above are not reasonably achievable, a Specific Use Permit (SUP) shall be obtained prior to installation of a dish antenna.
- (f) The antenna will meet all applicable requirements of <u>Subsection 03.06</u>, <u>Antennas</u>.
- (5) <u>Commercial Freestanding Antenna.</u>
 - (a) Commercial Freestanding Antenna attached to a utility installation or a light pole in a public park or on public school property:
 - The height of the utility installation or light pole upon which the antenna is attached shall be greater than 75-feet but no more than 150-feet.
 - (2) The antenna shall extend no more than ten feet above the maximum height of the utility structure.
 - (3) A minimum clearance of 15-feet shall be maintained from the ground to the lowest element of the antenna.
 - (4) A minimum setback of 20-feet shall be maintained from the utility installation, light pole or any equipment building to the lot line of the nearest property developed for residential occupancy.
 - (5) Any necessary equipment building may be constructed of metal with a baked-on or pre-painted surface and shall not exceed seven feet in height and 75 SF in area. The exterior surfaces shall be covered in paint or a similar coating; or the building may be built of a material allowed by the applicable zoning district for the principal building; or the necessary equipment may be contained entirely within a principal building on the property or in an underground vault. All equipment buildings shall be maintained free from graffiti.
 - (6) At least one (1) paved parking space with paved access may be required at the antenna location; this parking space need not be reserved exclusively for use in conjunction with the antenna installation and may be one (1) of the spaces provided for the principal use on the property, if any.
 - (7) Administrative approval of the antenna installation shall be required prior to the issuance of any permits for construction.
 - (8) No more than three separate antennas and three (3) equipment buildings shall be located on a single lot or structure.

- (9) The antenna will meet all applicable requirements of <u>Subsection 03.06</u>, *Antennas*.
- (b) Commercial Freestanding Antenna that is not attached to a utility installation or a light pole in a public park or on public school property:
 - (1) The antenna installation shall comply with the height and area regulations of the applicable zoning district and the support structure shall not exceed 125-feet in height.
 - (2) The antenna shall not extend more than ten (10) feet above the maximum height of the support structure.
 - (3) Any necessary equipment building shall be of a material allowed by the applicable zoning district, similar in color and character to the principal building on the site; or the necessary equipment shall be contained entirely within a principal building on the property or in an underground vault.
 - (4) The antenna and any equipment buildings shall be enclosed by a decorative iron fence surrounded by a screening hedge which will achieve a height of at least six feet at maturity or by a masonry screening wall at least eight (8) feet in height, compatible in color and character with the principal building and the equipment building.
 - (5) At least one (1) paved parking space with paved access may be required at the antenna location; this space need not be reserved exclusively for use in conjunction with the antenna facility and may be one (1) of the spaces required for the principal use on the property.
 - (6) Administrative approval of the antenna installation shall be required prior to the issuance of any permits for construction.
 - (7) No more than three (3) separate antennas and three equipment buildings shall be located on a single lot or structure.
 - (8) The antenna will meet all applicable requirements of <u>Subsection 03.06, Antennas</u>.
- (c) Replacement of an Existing Freestanding Antenna that has not been permitted this Article -- but that is considered to be a legally recognized, non-conforming structure or facility --, the replacement of the antenna installation may be approved by the City Council on a case-by-case basis through a Specific Use Permit (SUP) pending the request conforms to the following criteria:
 - The replacement of any legally recognized, nonconforming antenna installation shall only be permitted within the Heavy Commercial (HC) District, Light Industrial (LI) District, and Heavy Industrial (HI) District.
 - (2) The replacement antenna installation shall be set back a minimum distance equal to the height of the

proposed structure from any residential property or residentially zoned property.

- (3) The existing antenna installation shall be removed from the property within 14-days of the completion of the proposed replacement antenna installation.
- (4) The height of the replacement installation shall be equal to or less than the existing antenna installation, and any additional antennas added to the structure shall not exceed the height of the replacement installation.
- (5) Any necessary equipment buildings associated with the replacement installation shall be of a material allowed by the applicable zoning district and be similar in color and character to the principal building on the site. As an alternative, the necessary equipment can be contained entirely within the principal building on the property or in an underground vault.
- (6) The antenna and any equipment buildings shall be enclosed by a decorative iron fence surrounded by a landscape screening that will achieve a height of at least six (6) feet at maturity. As an alternative a masonry screening wall at least eight (8) feet in height, compatible in color and character with the principal building may be used.
- (7) At least one (1) paved parking space with paved access may be required at the antenna location. This parking space does not need to be reserved exclusively for the replacement tower use and may be one (1) of the spaces required for the principal use on the property.
- (8) The antenna will meet all applicable requirements of <u>Subsection 03.06</u>, *Antennas*.
- (6) Mounted Commercial Antenna.
 - (a) Mounted Commercial Antenna that 12-feet or less in height, on non-residential structures allowed under the applicable zoning district regulations:
 - (1) The total height of the structure, including the antenna, shall not exceed the maximum height of the zoning district by more than 12-feet.
 - (2) A minimum clearance of 15-feet shall be maintained from the ground to the lowest element of the antenna.
 - (3) Any necessary equipment building shall be of a material allowed by the applicable zoning district, similar in color and character to the principal building; or the necessary equipment shall be contained entirely within a principal building on the property or in an underground vault.
 - (4) The antenna and any necessary equipment building shall be enclosed by a decorative iron fence surrounded by a screening hedge, which will achieve a height of at least six (6) feet at maturity or a

masonry screening wall at least eight (8) feet in height, compatible in color and character with the principal building and the equipment building.

- (5) At least one (1) paved parking space with paved access thereto shall be provided at the antenna location; said space need not be reserved exclusively for use in conjunction with the antenna facility and may be one (1) of the spaces required for the principal use on the property.
- (6) Administrative approval of the antenna installation shall be required prior to the issuance of any permits for construction.
- (7) The antenna will meet all applicable requirements of <u>Subsection 03.06</u>, *Antennas*.
- (7) Solar Energy Collector Panels and System.
 - (a) Solar energy collector panels installed on a pitched roof shall be of a flat configuration and shall be subject to the following requirements:
 - Configuration of pitched roof solar energy collector panels shall be a regular quadrangular shape, flat to the roof or integrated with the roof, and aligned with the natural roof edges.
 - (2) The surface of the solar energy collector panel shall not be more than six inches above the surface of the pitched roof.
 - (b) Solar energy collector panels installed on a flat roof, whether rack-mounted or flat-mounted, shall be screened from public view.
 - (1) The height of such screening, at the minimum, shall be the height of the solar energy collector panel.
 - (2) The screening may be by a parapet or screening wall replicating the materials of the building.
 - (a) Reflective flare of solar energy collector panels shall be minimized by the positioning of the solar collector panels or by the use of nonglare glazing.
 - (b) Piping, wiring and other mechanical accessories shall be concealed within a roof mounted solar energy collector panel. If some portion of the piping, wiring or other mechanical accessories cannot be practically concealed then those portions shall be painted so as to blend with the roofing material.
 - (c) Ground mounted or pole mounted solar energy collector panels shall be located behind the primary building, and shall be fully screened from public view by a solid screening fence or wall that meets all code requirements of the city.
 - (d) The maximum overall height of ground mounted or pole mounted solar energy collector panels shall not exceed 12-feet.



- (e) In residential zoning districts, the total coverage area of solar energy collector panels shall not exceed 1,000 SF on a single lot.
- (f) Any solar energy collector panels or systems not meeting these requirements, or any installation of solar energy systems as the principal use on any property, shall require approval of a Specific Use Permit (SUP).

SECTION 03 | OTHER SPECIAL USE STANDARDS

SUBSECTION 03.01: FARM ANIMALS AND HORSES

- (A) <u>Grazing Animals.</u> In the SF-E and SF-1 Districts, grazing animals 500 pounds or greater, including horses and cattle must have a minimum fenced or enclosed area of 40,000 square feet per animal. Grazing animals of less than 500 pounds, including sheep and goats, must have a minimum fenced or enclosed area of 15,000 square feet per animal.
- (B) <u>Other Animals.</u> An SUP is required for other farm animals, including chickens and swine (except for "potbellied pigs" as defined in <u>Section 6-1</u>, <u>Definitions</u>, of Chapter 6, <u>Animals</u>, of the <u>Municipal</u> <u>Code of Ordinances</u>), and for a reduction in the land area required for grazing farm animals. The city shall not grant a SUP for any farm animal unless it is convinced that the presence of such animals will not injure the use and enjoyment of neighboring properties, including the impact of dust, flies and odor.
- (C) <u>General Conditions.</u> Notwithstanding the conditions above,
 - Ground accumulations of manure shall be collected and properly disposed of so as not to create offensive odors, fly breeding, or in any way pose a health hazard or nuisance to humans and animals;
 - (2) Fences or pens, corrals or similar enclosures shall be of sufficient height and strength to properly retain the animal; and
 - (3) In SF-E and SF-1 Districts, no swine or fowl are permitted, except for *potbellied pigs* as defined in <u>Section 6-1</u>, *Definitions*, of Chapter 6, *Animals*, of the Municipal Code of Ordinances.
 - (4) In the Agricultural District or on unplatted tracts of land of five acres or more, standards for animals are found in <u>Section 6-1</u>, <u>Definitions</u>, of <u>Chapter 6</u>, <u>Animals</u>, of the <u>Municipal Code of</u> <u>Ordinances</u>.

SUBSECTION 03.02: TEMPORARY ACCOMODATION FOR EMPLOYEES, CUSTORMERS AND VISITORS

- (A) Temporary accommodations. Temporary accommodation for employees, customers and visitors may be provided as an ancillary use in commercial zoning districts provided that:
 - (1) Such accommodation is clearly in support of the business operation;
 - (2) No rental of such facilities to the general transient public occurs;
 - (3) Accommodation is for temporary stays, not to exceed 30 days; and

(4) No more than five (5) percent of the building area is utilized for this ancillary use.

SUBSECTION 03.03: UTILITY DISTRIBUTION LINES

All utility distribution lines shall be placed underground. Utility distribution lines placed above-ground shall require special approval of the City Council based upon a recommendation of the Planning and Zoning Commission.

SUBSECTION 03.04: UTILITY DISTRIBUTION LINES

Flag poles are permitted in all districts, but must meet the building height and setback requirements for each district. (See <u>Article 05</u>, <u>District</u> <u>Development Standards</u>, of the Unified Development Code).

SUBSECTION 03.05: ALCOHOLIC BEVERAGE SALES

- (A) <u>Restaurants with Alcoholic Beverage Sales.</u>
 - (1) Restaurants may serve alcoholic beverages for on-premises consumption by right if they are located on property that was within the city limits as of November 14, 2007, and are located in a zoning district allowing such use. For restaurants located on property that was annexed after November 14, 2007, a private club permit must be obtained for the ability to serve alcohol and must be located in an appropriate zoning district that allows such use.
 - (2) Restaurants that sell alcoholic beverages for on-premises consumption shall be subject to compliance with the Texas Alcoholic Beverage Code, as it exists or may be amended and must be located not less than 300 feet from a church, public school, private school (as defined by the Texas Alcoholic Beverage Code) or public hospital. For a church or public hospital, the 300 feet shall be measured along the property lines of the street fronts and from front door to front door, and in a direct line across intersections. For public schools or private schools, the measurement of distance shall be in direct line from the property line of the public school or private school to the property line of the restaurant and in a direct line across intersections. If the permit or license holder is located on or above the fifth story of a multistory building, in a direct line from the property line of the public or private school to the property line of the place of business, in a direct line across intersections, and vertically up the building at the property line to the base of the floor on which the permit or license holder is located.

The City Council may grant a variance to the distance regulations if the City Council determines that enforcement of those regulations in a particular instance is not in the best interest of the public, constitutes waste of inefficient use of land or other resources, creates an undue hardship on an applicant for a license or permit, does not serve its intended purpose, is not effective or necessary, or for any other reason the City Council, after consideration of the health, safety, and welfare of the public and the equities of the situation, determines is in the best interest of the community.

(3) Restaurants that sell alcoholic beverages for on-premises consumption shall be subject to compliance with the Texas Alcoholic Beverage Code, as it exists or may be amended and shall not be permitted to have exterior signs advertising the sale of alcoholic beverages other than those authorized under the Texas Alcoholic Beverage Code and chapter 32 of the Code of Ordinances, pertaining to signs.

- (B) <u>Retail Establishments with Alcoholic Beverage Sales.</u>
 - (1) Retail establishments may sell beer and wine for off-premises consumption by right if they are located on property that was within the city limits as of November 14, 2007, and are located in a zoning district allowing such use. Retail establishments located on property that was annexed after November 14, 2007, may not engage in the selling of beer and wine for offpremises consumption.
 - (2) Retail establishments engaged in the selling of beer and wine to the general public for off-premises consumption shall be subject to compliance with the Texas Alcoholic Beverage Code, as it exists or may be amended and must be located not less than 300 feet from a church, public school, private school (as defined by the Texas Alcoholic Beverage Code) or public hospital. For a church or public hospital, the 300 feet shall be measured along the property lines of the street fronts and from front door to front door, and in a direct line across intersections. For public schools or private schools, the measurement of distance shall be in direct line from the property line of the public school to the property line of the retail establishment and in a direct line across intersections. If the permit or license holder is located on or above the fifth story of a multistory building, the measurement shall be in a direct line from the property line of the public or private school to the property line of the place of business, in a direct line across intersections, and vertically up the building at the property line to the base of the floor on which the permit or license holder is located.

The City Council may grant a variance to the distance regulations if the City Council determines that enforcement of those regulations in a particular instance is not in the best interest of the public, constitutes waste of inefficient use of land or other resources, creates an undue hardship on an applicant for a license or permit, does not serve its intended purpose, is not effective or necessary, or for any other reason the City Council, after consideration of the health, safety, and welfare of the public and the equities of the situation, determines is in the best interest of the community.

- (3) Retail establishments engaged in the selling of beer and wine for off-premise consumption shall be subject to compliance with the Texas Alcoholic Beverage Code, as it exists or may be amended and shall not be permitted to have exterior signs advertising the sale of alcoholic beverages other than those authorized under the Texas Alcoholic Beverage Code and chapter 32 of the Code of Ordinances, pertaining to signs.
- (C) <u>Drive-Through Sales of Pre-Packaged Beverages, Convenience</u> <u>Stores, Retail Sales with Gasoline.</u>
 - (1) An establishment may not offer drive-in, drive-up, drive through, or walk-up sales or service of pre-packaged, sealed, unopened beverages.
 - (2) A convenience store may not contain less than 1,000 square feet of retail space.



- (3) For purposes of this section, the terms "drive-in," "drive-up," "drive-through," and "walk-up" do not prohibit the service of food or beverages to customers:
 - (a) Who must physically leave their vehicles and enter a building in order to make a purchase; or
 - (b) As part of a drive-through restaurant in connection with the sale or service of food to the customer.

SUBSECTION 03.06: ANTENNAS

- (A) <u>Construction and Maintenance Requirements.</u> All antenna masts, towers and antenna supports used for television and radio reception or transmission shall be constructed and maintained in accordance with the current National Electrical Code and the Building Code of the City.
- (B) <u>Permit Required.</u> Any person desiring to erect or have erected an antenna more than 25-feet in height above ground level, or an antenna mast 25-feet or less in height but not erected as required by this section, shall make written application to the building inspection department for a permit to erect same. Sufficient plans and specifications, as determined by the Chief Building Official, must accompany each application. It shall be unlawful and a violation of this division to erect, or cause to be erected, or to maintain, or cause to maintain, such antenna mast without first having obtained a permit. It shall be the duty of the permittee to request a final inspection upon completion of the antenna system. Domestic TV antennas are exempt from this section.
- (C) <u>Restrictions and Limitations</u>. All antenna systems constructed and maintained under the provisions of this section shall be subject to the following restrictions and limitations:
 - (1) No such antenna system shall be more than 99-feet in height.
 - (2) The location on the lot of such antenna system shall comply with the requirements of this Unified Development Code insofar as the front building line and side yard building line and requirements are concerned. No portion of an antenna system shall extend beyond the front building line on any lot, and on corner lots the side yard setback requirements shall be adhered to on the side adjacent to a public street, and where the front and side yard requirements are applicable, all portions of such structures shall be within the limits fixed by such requirements.
 - (3) All antenna systems constructed under the provisions of this section shall be maintained so as to at all times comply with the requirements of this section.
 - (4) The regulations contained herein shall not apply to the extent that they have been preempted by specific regulations of the FCC to the contrary.
- (D) <u>Roof-Mounted Equipment.</u> All roof-mounted equipment, including fans, vents, air conditioning units and cooling towers, should be screened to eliminate the view from the ground level of adjacent properties. The screen shall be constructed of materials approved by the Director of Planning and Zoning. Roof-mounted equipment should be placed and finished in a manner which minimizes its

visibility from overhead views from nearby buildings and elevated thoroughfare sections.

- (1) The overall screening height will be the height of the tallest element of roof-mounted equipment.
- (2) The outside of the screening device should be painted or finished in a similar color to the building facade, trim or roof surface to minimize the visibility of the equipment and screen the view from ground level.
- (3) Roof-mounted equipment and the inside of the screening device should be painted similar to the color of the roof surface in order to minimize the visibility of the equipment and screening device from overhead views.

SECTION 04 | FLOODPLAIN AREAS

SUBSECTION 04.01: PERMITTED USES

The following uses shall be permitted within that portion of a district which is designated as being within a floodplain by the City Engineer, provided they are allowed in the underlying zoning, and that they meet any additional requirements established in the city's floodplain regulations in Chapter 20, *Floods*, of the Municipal Code of Ordinances:

- (A) <u>Agriculture.</u> Agricultural activities including the ordinary cultivation of land or legal forms of animal husbandry.
- (B) Utilities. Local utilities.
- (C) <u>Parks and Recreation.</u> Public or private parks, community centers, playgrounds, public golf courses.
- (D) <u>Private Recreation.</u> Private commercial open area amusements such as golf courses, driving ranges, archery courses and similar uses when approved by a specific use permit.
- (E) <u>Private Open Space.</u> Private open spaces as part of a Planned Development (PD) District, provided such use does not interfere with the continuity of the city's open space system.

SUBSECTION 04.02: DUMPING, EXCAVATING OR FILLING FLOODPLAIN

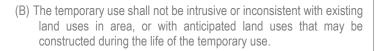
Any dump, excavation, storage or filling operation within that portion of a district having a floodplain designation shall require a permit, which must be approved by the City Council, before such operation is begun. However, if those operations in the floodplain were specifically approved as part of a site plan approval by the City Council, then a permit may be issued by the City Engineer.

SUBSECTION 04.03: LOCAL FLOODING MAY OCCUR IN OTHER AREAS

The fact that land or property is or is not within a district having a floodplain designation shall not constitute assurance that such land or property is not subject to local flooding and the designation of floodplain in this Unified Development Code (UDC) shall not be so interpreted.

SECTION 05 | TEMPORARY USES AND STRUCTURES SUBSECTION 05.01: TEMPORARY USES

(A) This subsection includes by reference all temporary uses listed in the land use chart.



SUBSECTION 05.02: TEMPORARY USES

All buildings or other structures which are erected or located on the property in connection with the temporary use shall be removed not later than ten days after the expiration of the time period for which the use was approved or as set forth in the conditions of approval.

SECTION 06 | NONCONFORMING USES, STRUCTURES, AND SITES

SUBSECTION 06.01: INTENT

Within the zoning districts established by this Unified Development Code (UDC), there may exist lots, structures and uses of land which were lawful before the effective date of the ordinance from which this Unified Development Code is derived, or amendment thereto, and which would be prohibited, regulated, or restricted under this Unified Development Code (UDC). It is generally the intent to permit these nonconformities to continue until they are removed or abandoned, or until such earlier time as they are ordered to be removed, but not to encourage their survival. It is further the intent that such nonconforming lots, buildings, or uses shall not be enlarged upon, expanded or extended, except as otherwise specifically provided, and that such nonconforming lots, buildings or uses may not be used as justification for adding other lots, buildings or uses prohibited elsewhere in the same zoning district. Except as otherwise provided, nonconforming uses are declared to be incompatible with permitted uses in the same zoning districts.

SUBSECTION 06.02: APPLICABILITY

The provisions of this section shall apply to lots, uses and buildings which become nonconforming by reason of the adoption of, or an amendment to, the ordinance from which this Unified Development Code (UDC) is derived, as of the effective date of such amendment.

SUBSECTION 06.03: NONCONFORMING USES

- (A) Exceptions.
 - (1) Except as specified below, any use, building, or structure lawfully existing at the time of the enactment of this Unified Development Code (UDC) or at the time of annexation into the city may be continued, even though the use, building or structure may not conform to the provisions of this Unified Development Code (UDC) for the district in which it is located.
 - (2) The right to continue nonconforming uses shall be subject to regulations prohibiting the creation of a nuisance and regulations reasonably protecting adjacent property.
- (B) <u>Cessation of Nonconforming Use</u>. For the purposes of this subsection, a use shall be deemed to have ceased or been abandoned when it has been discontinued for 180 days during any three-year period whether with the intent to abandon the use or not.
- (C) <u>Expansion of Nonconforming Use</u>. No existing building or premises devoted to a use that is not permitted by this Unified Development

Code (UDC) in the district in which such building or premises is located shall be enlarged or altered in a way which increases its nonconformity, except when required to do so by law or order, unless the use is changed to a use that is permitted in the district in which the building or premises is located, and except as follows:

- If no structural alterations are made, a nonconforming use of a building may be changed to another nonconforming use of a more restrictive classification when authorized by the board of adjustment; or it may be changed to a conforming use.
- (2) Whenever a nonconforming use has been changed to a conforming use, the use shall not thereafter be changed to a nonconforming use.
- (3) When authorized by the board of adjustment, enlargement or completion of a building devoted to a nonconforming use may be made upon the lot occupied by the building, where the extension is necessary and incidental to the existing use of the building and does not exceed 25% of its original area of nonconformity.
- (4) When authorized by the board of adjustment, a nonconforming use may be extended throughout those parts of a building which were manifestly designed or arranged for such use prior to the date on which the use of the building became nonconforming, if no structural alterations except those required by law, are made.

SUBSECTION 06.04: NONCONFORMING BUILDING OR SITES

- (A) City-created nonconformity of structures. In the event that the city takes an act or action which transforms a previously conforming structure for purposes of front, side and rear yard setback requirements into a nonconforming structure for the purposes of front, side and rear yard setbacks, then such structure shall be deemed to be in conformance with the required setback prescribed in this Unified Development Code (UDC). (For land use nonconformity, see <u>Subsection 06.03</u>, *Non-Conforming Uses*, of Article 04, *Permissible Uses*).
- (B) <u>Use of Nonconforming Buildings, Structures or Land</u>.
 - (1) No building or structure which was originally designed for or used as a nonconforming use shall again be put to a nonconforming use, where such use has ceased for 180-days or more during any three (3) year period.
 - (2) The use of land, structures, and/or buildings involving individual structures with a replacement cost of \$1,000.00 or less, which does not conform to the provisions of this Unified Development Code (UDC) shall be discontinued within six months from the enactment of this Unified Development Code (UDC). The nonconforming use of land and/or buildings involving individual structures with a replacement cost of \$1,000.00 or less, which becomes nonconforming by reason of subsequent amendments to this Unified Development Code (UDC) shall be discontinued within six months from the date of such amendment.
- (C) <u>Construction Approved prior to Unified Development Code (UDC)</u>. Nothing in this Unified Development Code (UDC) shall be construed

to require any change in the overall plans, construction, or designated use of any development, structure, or part thereof, where official approval and the required building permits were granted before the enactment of this Unified Development Code (UDC), or any amendment thereto, where construction, conforming with the plans, shall have been started prior to the effective date of the ordinance from which this Unified Development Code is derived or such amendment, and where such construction shall have been completed in a normal manner within the subsequent 12-month period, with no interruption, except for reasons beyond the builder's control.

- (D) <u>Damage Due to Acts of God</u>. Any nonconforming structure which is damaged more than 75% of its then appraised tax value above the foundation, by fire, flood, explosion, wind, earthquake, war, riot or other calamity or act of God, shall not be restored or reconstructed and used as it was before the damaging event. If such structure is damaged less than 75% of its then appraised tax value above the foundation, it may be restored, reconstructed, or used as before, provided that the restoration or reconstruction is completed within 12 months of the damaging event. The 12-month period does not include any necessary litigation.
- (E) <u>Repair of Unsafe Buildings, Structures and Sites</u>. Nothing in this Unified Development Code (UDC) shall be construed to prohibit the strengthening or repair of any part of any building or structure declared unsafe by proper authority, unless such repairs exceed 50% of the replacement cost of the building. If the repairs exceed 50%, the building shall be brought into conformity with all requirements of the zoning district in which it is located.
- (F) General Repairs and Maintenance.
 - (1) On any nonconforming structure or portion of a structure containing a nonconforming use, no work may be done in any period of 12 consecutive months on ordinary repairs, or on repair or replacement of non-load-bearing walls, fixture, wiring, or plumbing to an extent exceeding ten (10) percent of the current replacement cost of the nonconforming structure or nonconforming portion of the structure as the case may be.
 - (2) If 50% or more of a nonconforming structure containing a nonconforming use becomes physically unsafe or unlawful due to lack of repairs or maintenance, and is declared by a duly authorized official to be unsafe or unlawful by reason of physical condition, it shall not thereafter be restored, repaired or rebuilt except in conformity with the regulations of the district in which it is located.
- (G) <u>Moving of a Nonconforming Building or Structure</u>. No nonconforming building or structure shall be moved in whole or in part to any other location on the lot, or on any other lot, unless every portion of the building or structure is made to conform to all the regulations of the district.
- (H) <u>Nonconforming Lot Sizes</u>. All lots used for storage that do not require a building and the use of such lot is made nonconforming by this Unified Development Code (UDC) or amendments thereto shall

cease to be used for such storage within six months of the date of adoption of the ordinance from which this Unified Development Code (UDC) is derived, or amendments [thereto].

LAND USE SCHEDULE							RESID	ENTIA	L DIST	RICTS	6				MIXEI		NO	N-RES	SIDENT	fial di	STRIC	TS		VERLA' STRICT	
				, t	,t	, T																			
LEGEND: Land Use NOT Permitted P Land Use Permitted By-Right P Land Use Permitted with Conditions S Land Use Permitted Specific Use Permit (SUP) X Land Use Prohibited by Overlay District A Land Use Permitted as an Accessory Use	LAND USE DEFINITION REFERENCE [Reference <u>Article 13, Definitions]</u>	CONDITIONAL USE REFERENCE Reference [Article 04, Permissible Uses]	Agricultural (AG) District	Single Family Estate 1.5 (SFE-1.5) District	Single Family Estate 2.0 (SFE-2.0) District	Single Family Estate 4.0 (SFE-4.0) District	Single Family 1 (SF-1) District	Single Family 16 (SF-16) District	Single Family 10 (SF-10) District	Single Family 8.4 (SF-8.4) District	Single Family 7 (SF-7) District	Zero Lot-Line (ZL-5) District	Two-Family (2F) District	Multi-Family 14 (MF-14) District	Downtown (DT) District	Residential Office (RO) District	Neighborhood Services (NS) District	General Retail (GR) District	Commercial (C) District	Heavy Commercial (HC) District	Light Industrial (LI) District	Heavy Industrial (HI) District	Scenic Overlay (SOV) District	SH-66 Overlay (SH-66) District	IH-30 Overlay (IH-30 OV) District
AGRICULTURAL AND ANIMAL RELATED LAND USES	2.02(A)	2.03(A)																							
Agricultural Uses on Unplatted Land	(1)		Ρ	Р	Р	Р	Р	Р	Р	Р	Р	Ρ	Р	Р		Р	Р	Р	Р	Р	Р	Ρ			
Animal Boarding/Kennel with Outside Pens	<u>(2)</u>	<u>(1)</u>	S	S	S	S																			
Animal Boarding/Kennel without Outside Pens	<u>(2)</u>	<u>(2)</u>	Р	S	S	S											S	S	Р	Ρ	Р	Ρ			
Animal Clinic for Small Animals without Outdoor Pens	<u>(3)</u>	<u>(3)</u>	S														S	Р	Р	Р	Р	S			
Animal Hospital or Clinic	<u>(4)</u>		S															S	S	Ρ	Ρ	Ρ			
Animal Production or Husbandry	<u>(5)</u>		S																						
Animal Shelter or Loafing Shed	<u>(6)</u>		S																		Ρ	Ρ			
Barn or Agricultural Accessory Building	<u>(7)</u>	<u>(4)</u>	S																						
Crop Production	<u>(8)</u>		Ρ																						
Commercial Horse Corral or Stable	<u>(9)</u>	<u>(5)</u>	Р	S	S	S																			
Private Horse Corral or Stable	<u>(10)</u>	<u>(6)</u>	Р	Р	Р	Р	S																		
Community Garden	<u>(11)</u>	<u>(7)</u>	Р	S	S	S	S	S	S	S	S	S	S	S	S	S	S	S	S	S	S	S			
Urban Farm	<u>(12)</u>	<u>(8)</u>	Р	S	S	S	S	S	S	S	S	S	S	S	S	S	S	S	S	S	S	S			
Wholesale Nursery (i.e. without Retail Sale On-Site)	<u>(13)</u>		S	S	S	S																			
RESIDENTIAL AND LODGING LAND USES	2.02(B)	2.03(B)																							
Residential Accessory Building or Structure	<u>(1)</u>	<u>(1)</u>		Р	Р	Р	Р	Р	Р	Р	Р	Р	Р	Р	Р	Р									
Bed and Breakfast	<u>(2)</u>	<u>(2)</u>	S	S	S	S					S				S	Р	S								
Caretakers Quarters/Domestic or Security Unit	<u>(3)</u>														Р			Р	Р	Ρ	Ρ	Ρ			
Convent, Monastery, or Temple	<u>(4)</u>		Ρ											Ρ		Р		Р	Р						
Duplex	<u>(5)</u>	<u>(3)</u>											Р	Р											
Commercial Parking Garage	<u>(6)</u>														А		А	А	А	А	А	А			
Residential Garage	<u>(7)</u>	<u>(4)</u> & <u>(5)</u>	А	А	A	A	A	А	А	А	А	А	А	А	A	А									
Guest Quarters/Secondary Living Unit/Accessory Dwelling Unit	<u>(8)</u>	<u>(6)</u>	А	А	A	A	A	А	А	S	S	S	S	Р											
Home Occupation	<u>(9)</u>	<u>(7)</u>	Р	Р	Р	Р	Р	Р	Р	Р	Р	Р	Р	Р	Р	Р									

LAND USE SCHEDULE							RESID	ENTIA	L DIST	RICTS					MIXEI DISTF	D USE RICTS	NC	N-RES	SIDENT	FIAL DI	STRIC	TS		VERLA' STRICT	
LEGEND: Land Use NOT Permitted P Land Use Permitted By-Right P Land Use Permitted with Conditions S Land Use Permitted Specific Use Permit (SUP) X Land Use Prohibited by Overlay District A Land Use Permitted as an Accessory Use	LAND USE DEFINITION REFERENCE [Reference <u>Article 13, <i>Definitions</i>]</u>	CONDITIONAL USE REFERENCE Reference [Article 04, Permissible Uses]	Agricultural (AG) District	Single Family Estate 1.5 (SFE-1.5) District	Single Family Estate 2.0 (SFE-2.0) District	Single Family Estate 4.0 (SFE-4.0) District	Single Family 1 (SF-1) District	Single Family 16 (SF-16) District	Single Family 10 (SF-10) District	Single Family 8.4 (SF-8.4) District	Single Family 7 (SF-7) District	Zero Lot-Line (ZL-5) District	Two-Family (2F) District	Multi-Family 14 (MF-14) District	Downtown (DT) District	Residential Office (RO) District	Neighborhood Services (NS) District	General Retail (GR) District	Commercial (C) District	Heavy Commercial (HC) District	Light Industrial (LI) District	Heavy Industrial (HI) District	Scenic Overlay (SOV) District	SH-66 Overlay (SH-66) District	IH-30 Overlay (IH-30 OV) District
Limited-Service Hotel	<u>(10)</u>														S			S	S		S				
Full-Service Hotel	<u>(11)</u>	<u>(8)</u>													S			S	S		S				
Residence Hotel	<u>(12)</u>														S			S	S		S				
Motel	<u>(13)</u>														S			S	S		S				
Multi-Family Development or Structure	<u>(14)</u>	<u>(9)</u>												Р											
Portable Building	<u>(15)</u>	<u>(10)</u>		Р	Р	Р	Р		Р	Р	Ρ	Р	Р												
Residential Infill in an Established Subdivision	<u>(16)</u>	<u>(11)</u>	S	S	S	S	S	S	S	S	S	S	S	S	S	S									
Single-Family Attached Structure	<u>(17)</u>	<u>(12)</u>										Р	Р	Р											
Single-Family Detached Structure	<u>(18)</u>	<u>(13)</u>	Р	Р	Р	Р	Р	Р	Ρ	Р	Ρ	Р	Р	Р		Р									
Single-Family Zero Lot Line Structure	<u>(19)</u>	<u>(14)</u>										Р	Р	Р		Р									
Private Swimming Pool	<u>(20)</u>		A	А	Α	A	A	А	А	А	А	А	А	A	A	A									
Private Tennis Court	<u>(21)</u>		А	S	S	S	S	S	S	S	S	S	S	S		S									
Townhouse	<u>(22)</u>	<u>(15)</u>												Ρ	Р	Р									
Urban Residential	<u>(23)</u>	<u>(16)</u>												S	Р										
INSTITUTIONAL AND COMMUNITY SERVICE LAND USES	2.02(C)	2.03(C)																							
Assisted Living Facility	<u>(1)</u>	<u>(1)</u>												Ρ	S	S	S	S	S		S				
Blood Plasma Donor Center	<u>(2)</u>																	Р	Ρ	Ρ	Ρ	Ρ			
Cemetery/Mausoleum	<u>(3)</u>		S														Ρ	Р	Ρ	Ρ	Р	Ρ			
Church/House of Worship	<u>(4)</u>	<u>(2)</u>	S	S	S	S	S	S	S	S	S	S	S	Р	S		Р	S	S	Р	S	Р			
College, University, or Seminary	<u>(5)</u>														Р				S	Ρ	Р	Ρ			
Convalescent Care Facility/Nursing Home	<u>(6)</u>													S	S	Р	Ρ	Р	Ρ	Ρ	S				
Congregate Care Facility/Elderly Housing	(7)	<u>(3)</u>												Ρ	S	S	S	S	S		S				
Crematorium	<u>(8)</u>																				S	Ρ			
Daycare with Seven (7) or More Children	<u>(9)</u>	<u>(4)</u>	S	S	S	S	S	S	S	S	S	S	S	S	S	S	Р	Р	Р	Р	S	S			
Emergency Ground Ambulance Services	<u>(10)</u>																	Ρ	Ρ	Ρ	Р	Ρ			

LAND USE SCHEDULE				I	I		RESID	ENTIA	L DIST	RICTS	6	I		1	MIXED		NO	N-RES	SIDENT	FIAL DI	STRIC	TS		/ERLA` STRICT	
LAND USE SCHEDULE LEGEND: Land Use NOT Permitted P Land Use Permitted By-Right P Land Use Permitted with Conditions S Land Use Permitted Specific Use Permit (SUP) X Land Use Prohibited by Overlay District A Land Use Permitted as an Accessory Use	LAND USE DEFINITION REFERENCE [Reference Article 13, <i>Definitions</i>]	CONDITIONAL USE REFERENCE Reference (Article 04, Permissible Uses)	Agricultural (AG) District	Single Family Estate 1.5 (SFE-1.5) District	Single Family Estate 2.0 (SFE-2.0) District	Single Family Estate 4.0 (SFE-4.0) District	Single Family 1 (SF-1) District	Single Family 16 (SF-16) District	Single Family 10 (SF-10) District	Single Family 8.4 (SF-8.4) District	Single Family 7 (SF-7) District	Zero Lot-Line (ZL-5) District	Two-Family (2F) District	Multi-Family 14 (MF-14) District	Downtown (DT) District	Residential Office (RO) District	Neighborhood Services (NS) District	General Retail (GR) District	Commercial (C) District	Heavy Commercial (HC) District	Light Industrial (LI) District	Heavy Industrial (HI) District	Scenic Overlay (SOV) District	SH-66 Overlay (SH-66) District	IH-30 Overlay (IH-30 OV) District
LAND USES	LAN [Ref	CON Refe	Agric	Sing	Sing	Sing	Sing	Sing	Sing	Sing	Sing	Zerc	Two	Mult	Dow	Resi	Neig	Gen	Corr	Hear	Ligh	Hea	Scel	SH-(IH-3
Group or Community Home	<u>(11)</u>	<u>(5)</u>	Р	Р	Р	Р	Р	Р	Р	Р	Р	Р	Р	Р		Р	Р	Р							
Government Facility	<u>(12)</u>														S			Р	Ρ	Р	Р	Ρ			
Halfway House	<u>(13)</u>	<u>(6)</u>														S									
Hospice	<u>(14)</u>													S			Р	Р	Ρ	Р	S	S			
Hospital	<u>(15)</u>																	Р	Р	Р	Р	S			
Public Library, Art Gallery or Museum	<u>(16)</u>														Р	Р	Р	Р	Р	Р	Р	Р			
Mortuary or Funeral Chapel	<u>(17)</u>																	Р	Ρ	Р	Р				
Local Post Office	<u>(18)</u>														Р		Р	Р	Ρ	Р	Р	Р			
Regional Post Office	<u>(19)</u>																			Р	Р	Р			
Prison/Custodial Institution	<u>(20)</u>																			Ρ	Ρ	Ρ			
Public or Private Primary School	<u>(21)</u>	<u>(7)</u>	S	S	S	S	S	S	S	S	S	S	S	S	S		Р	Р	Ρ	Р	Р				
Public or Private Secondary School	<u>(22)</u>	<u>(8)</u>	S	S	S	S	S	S	S	S	S	S	S	S	S		Р	Р	Ρ	Р	Р				
Temporary Education Building for a Public or Private School	<u>(23)</u>	<u>(9)</u>	S	S	S	S	S	S	S	S	S	S	S	S			S	S	S	S					
Rescue Mission or Shelter for the Homeless	<u>(24)</u>																			S	Ρ	Ρ			
Social Service Provider (Except Rescue Mission or Homeless Shelter)	<u>(25)</u>																	S		Ρ	Ρ	Ρ			
OFFICE AND PROFESSIONAL LAND USES	2.02(D)	2.03(D)																							
Financial Institution with Drive-Through	<u>(1)</u>	<u>(1)</u>															S	Р	Р	Р	Р	Р			
Financial Institution without Drive-Through	<u>(1)</u>														Р		Р	Р	Р	Р	Р	Р			
Office Building less than 5,000 SF	(2)														Р	Р	Р	Р	Ρ	Р	Р	Ρ			
Office Building 5,000 SF or Greater	(2)														Р	S	S	Р	Ρ	Р	Р	Ρ			
RECREATION, ENTERTAINMENT AND AMUSEMENT LAND USES	2.02(E)	2.03(E)																							
Temporary Carnival, Circus, or Amusement Ride	<u>(1)</u>	<u>(1)</u>													S		S	Р	Р	Р	Р	Р			
Indoor Commercial Amusement/Recreation	<u>(2)</u>	<u>(2)</u>													S			S	Р	Р	Р	Р			
Outdoor Commercial Amusement/Recreation	<u>(3)</u>	<u>(3)</u>																S	S	Р	S	Р			
Public or Private Community or Recreation Club as an Accessory Use	<u>(4)</u>		S	S	S	S	S	S	S	S	S	S	S	S	S		S	Ρ	Ρ	Р	Ρ	Ρ			

LAND USE SCHEDULE							RESID)ENTIA	L DIST	RICTS	3					D USE RICTS	NC	N-RES	SIDEN ⁻	TIAL D	ISTRIC	CTS		VERLA STRICI	
LEGEND:		ଞ		istrict	istrict	District																			
Land Use Permitted P Land Use Permitted By-Right P Land Use Permitted with Conditions	LAND USE DEFINITION REFERENCE (Reference Article 13, Definitions)	NAL USE REFERENCE [Article 04, Permissible Uses]	trict	Single Family Estate 1.5 (SFE-1.5) District	Single Family Estate 2.0 (SFE-2.0) District	4.0 (SFE-4.0) D	1) District	:-16) District	:-10) District	F-8.4) District	7) District	District	trict	14) District	rict	(O) District	Neighborhood Services (NS) District	District	rict	HC) District	listrict	District	/) District	36) District	OV) District
S Land Use Permitted Specific Use Permit (SUP) X Land Use Prohibited by Overlay District A Land Use Permitted as an Accessory Use) USE DEFINIT rence <u>Article 1</u>	CONDITIONAL USE Reference (Article 0	Agricultural (AG) District	e Family Estate	e Family Estate	Single Family Estate 4.0 (SFE-4.0)	Single Family 1 (SF-1) District	Single Family 16 (SF-16) District	Single Family 10 (SF-10) District	Single Family 8.4 (SF-8.4) District	Single Family 7 (SF-7) District	Zero Lot-Line (ZL-5) District	Two-Family (2F) District	Multi-Family 14 (MF-14) District	Downtown (DT) District	Residential Office (RO) District	Iborhood Servi	General Retail (GR) District	Commercial (C) District	Heavy Commercial (HC) District	Light Industrial (LI) District	Heavy Industrial (HI) District	Scenic Overlay (SOV)	SH-66 Overlay (SH-66) District	IH-30 Overlay (IH-30 OV) District
LAND USES	LANC [Refe	CON Refe	Agric	Singl	Singl	Singl	Singl	Singl	Singl	Singl	Singl	Zero	Two-	Multi-	Dowr	Resid	Neigh	Gene	Com	Heav	Light	Heav	Scen	SH-6	IH-30
Private Country Club	(5)		S	S	S	S	S	S	S	S	S	S	S	S			S	S	S	Р	Р	Р		\vdash	
Golf Driving Range	<u>(6)</u>																S	S	S	Р	Р	Р			
Temporary Fundraising Events by Non-Profit	<u>(7)</u>	<u>(4)</u>	Р	Р	Р	Р	Р	Р	Р	Р	Р	Р	Р	Р	Р	Р	Р	Р	Р	Р	Р	Р			
Indoor Gun Club with Skeet or Target Range	<u>(8)</u>	(5)																S	Р	Р	Р	Р			
Outdoor Gun Club with Skeet or Target Range	(8)		S																			S			
Health Club or Gym	<u>(9)</u>													A	Р		S	Р	Р	Р	Р	Р			
Private Club, Lodge or Fratemal Organization	<u>(10)</u>	<u>(6)</u>													S		S	S	Р	Р	Р	S			
Private Sports Arena, Stadium, and/or Track	(11)																		S	Р	Р	Р			
Public Park or Playground	<u>(12)</u>		Р	Р	Р	Р	Р	Р	Р	Р	Р	Р	Р	Р	Р		Р	Р	Р	Р	Р	Р			
Sexually Oriented Businesses [Art. XI; CH. 12; Municipal Code]	<u>(13)</u>	<u>(7)</u>																			S	S			
Tennis Courts (i.e. Not Accessory to a Public or Private Country Club)	<u>(14)</u>		S	S	S	S	S	S	S	S	S	S	S	S			S	S	S	Р	Р	Р			
Theater	<u>(15)</u>														Р			S	Р	Р	Р	Р			
RETAIL AND PERSONAL SERVICES LAND USES	2.02(F)	2.03(F)																							
Antique/Collectible Store	<u>(1)</u>														S		S	Р	Р	Р					
Astrologer, Hypnotist, or Psychic	(2)														S	Р	Р	Ρ	Р	Р					
Banquet Facility/Event Hall	<u>(3)</u>														S			Р	Р	Р					
Portable Beverage Service Facility	<u>(4)</u>	<u>(1)</u>													S	S		S	S	S	S	Р			
Brew Pub	(5)														Р		Р	Р	Р	Р	Р	Р			
Business School	<u>(6)</u>														Р			Р	Р	Р	Р				
Catering Service	(7)														А		S	Ρ	Р	Р	Р				
Temporary Christmas Tree Sales Lot and/or Similar Uses	(8)	(2)													S		S	Р	Р	Р	Р	Р			
Copy Center	<u>(9)</u>														Р		Р	Р	Р	Р	Р	Р			
Craft/Micro Brewery, Distillery and/or Winery	<u>(10)</u>	<u>(3)</u>													S			S	S		Р	Р			
Incidental Display	<u>(11)</u>	(4)													Р		Р	Р	Р	Р	Р				

LAND USE SCHEDULE							RESID	ENTIAI	L DIST	RICTS	5				MIXEI DISTF	D USE RICTS	NO	N-RES	BIDENT	fial di	ISTRIC	TS		VERLA' STRICT	
LEGEND: Land Use NOT Permitted P Land Use Permitted By-Right P Land Use Permitted with Conditions S Land Use Permitted Specific Use Permit (SUP) X Land Use Prohibited by Overlay District A Land Use Permitted as an Accessory Use	LAND USE DEFINITION REFERENCE [Reference <u>Article 13, <i>Definitions</i>]</u>	CONDITIONAL USE REFERENCE Reference [Article 04, Permissible Uses]	Agricultural (AG) District	Single Family Estate 1.5 (SFE-1.5) District	Single Family Estate 2.0 (SFE-2.0) District	Single Family Estate 4.0 (SFE-4.0) District	Single Family 1 (SF-1) District	Single Family 16 (SF-16) District	Single Family 10 (SF-10) District	Single Family 8.4 (SF-8.4) District	Single Family 7 (SF-7) District	Zero Lot-Line (ZL-5) District	Two-Family (2F) District	Multi-Family 14 (MF-14) District	Downtown (DT) District	Residential Office (RO) District	Neighborhood Services (NS) District	General Retail (GR) District	Commercial (C) District	Heavy Commercial (HC) District	Light Industrial (LI) District	Heavy Industrial (HI) District	Scenic Overlay (SOV) District	SH-66 Overlay (SH-66) District	IH-30 Overlay (IH-30 OV) District
Food Trucks/Trailers	<u>(12)</u>	<u>(5)</u>													Р	S	S	Р	Р	Р	Р	Р			
Garden Supply/Plant Nursery	<u>(13)</u>																S	Ρ	Ρ	Ρ	Р				
General Personal Service	<u>(14)</u>	<u>(6)</u>													Р		Р	Р	Р	Р	S				
General Retail Store	<u>(15)</u>														Р	S	Ρ	Ρ	Ρ	Ρ	S	S			
Hair Salon and/or Manicurist	<u>(16)</u>														Р	S	Ρ	Р	Р	Ρ	S				
Laundromat with Dropoff/Pickup Services	<u>(17)</u>														Ρ		Ρ	Ρ	Ρ	Ρ	Ρ	Р			
Self Service Laundromat	<u>(18)</u>														Р		Ρ	Ρ	Р	Р	Ρ	Ρ			
Massage Therapist	<u>(19)</u>														Р	Р	Ρ	Р	Ρ	Ρ					
Private Museum or Art Gallery	<u>(20)</u>														Р	Р	S	Ρ	Ρ		Ρ				
Night Club, Discotheque, or Dance Hall	<u>(21)</u>														S			S	Р	Ρ	S	S			
Pawn Shop	<u>(22)</u>																		S	S	Ρ	Ρ			
Permanent Cosmetics	<u>(23)</u>	<u>(7)</u>													А	А	А	А	А	A	A				
Pet Shop	<u>(24)</u>																Ρ	Р	Р	Р					
Temporary Real Estate Sales Office	<u>(25)</u>		Ρ	Р	Р	Ρ	Р	Р	Ρ	Р	Р	Ρ	Р	Ρ	Р		Ρ	Р	Р	Р	Р	Р			
Rental Store without Outside Storage and/or Display	<u>(26)</u>	<u>(8)</u>																S	Р	Р	Р	Р			
Restaurant with less than 2,000 SF with Drive-Through or Drive-In	<u>(27)</u>	<u>(9)</u>															S	S	S	S	S	S			
Restaurant with less than 2,000 SF without Drive-Through or Drive-In	<u>(28)</u>														Р	S	Ρ	Р	Ρ	Ρ	Ρ	Р			
Restaurant with 2,000 SF or more with Drive-Through or Drive-In	<u>(27)</u>	<u>(10)</u>															S	S	Р	Р	Р	Р			
Restaurant with 2,000 SF or more without Drive-Through or Drive-In	<u>(28)</u>														Р		S	Р	Р	Ρ	Р	Р			
Retail Store with Gasoline Sales that has Two (2) or less Dispensers (<i>i.e. a Maximum of Four</i> [4] Vehicles)	<u>(29)</u>																S	Р	Р	Р	Р	Р	S	S	
Retail Store with Gasoline Sales that has more than Two (2) Dispensers	<u>(29)</u>																	S	Р	Ρ	Ρ	Ρ	S	S	
Secondhand Dealer	<u>(30)</u>														S			Р	Р	Р	Р	Р			
Art, Photography, or Music Studio	<u>(31)</u>														Р	Р	Ρ	Р	Р	Р	Р				
Tailor, Clothing, and/or Apparel Shop	<u>(32)</u>														Р		Ρ	Ρ	Ρ	Ρ					

LAND USE SCHEDULE							RESID	ENTIA	L DIST	RICTS	5				MIXEI DISTF		NO	N-RES	BIDENT	fial di	STRIC	TS		VERLA' STRICT	
LEGEND: Land Use NOT Permitted P Land Use Permitted By-Right P Land Use Permitted with Conditions S Land Use Permitted Specific Use Permit (SUP) X Land Use Prohibited by Overlay District A Land Use Permitted as an Accessory Use	LAND USE DEFINITION REFERENCE [Reference <u>Article 13, Definitions]</u>	CONDITIONAL USE REFERENCE Reference [Article 04, Permissible Uses]	Agricultural (AG) District	Single Family Estate 1.5 (SFE-1.5) District	Single Family Estate 2.0 (SFE-2.0) District	Single Family Estate 4.0 (SFE-4.0) District	Single Family 1 (SF-1) District	Single Family 16 (SF-16) District	Single Family 10 (SF-10) District	Single Family 8.4 (SF-8.4) District	Single Family 7 (SF-7) District	Zero Lot-Line (ZL-5) District	Two-Family (2F) District	Multi-Family 14 (MF-14) District	Downtown (DT) District	Residential Office (RO) District	Neighborhood Services (NS) District	General Retail (GR) District	Commercial (C) District	Heavy Commercial (HC) District	Light Industrial (LI) District	Heavy Industrial (HI) District	Scenic Overlay (SOV) District	SH-66 Overlay (SH-66) District	IH-30 Overlay (IH-30 OV) District
Tattoo and/or Body Piercing	<u>(33)</u>																			Р					
Taxidermist Shop	<u>(34)</u>																			Р	Р				
COMMERCIAL AND BUSINESS SERVICES LAND USES	2.02(G)	2.03(G)																							
Bail Bond Service	<u>(1)</u>																		S	Р	Р	Ρ			
Building and Landscape Material with Outside Storage	<u>(2)</u>	<u>(1)</u>																			Р	Р			
Building and Landscape Material with Limited Outside Storage	<u>(2)</u>	<u>(2)</u>																	Р	Р	Р	Р			
Building Maintenance, Service, and Sales with Outside Storage	<u>(3)</u>	<u>(3)</u>																			Р	Р			
Building Maintenance, Service, and Sales without Outside Storage	<u>(3)</u>																		Ρ	Ρ	Ρ	Ρ			
Commercial Cleaners	<u>(4)</u>																			S	Р	Р			
Custom and Craft Work	<u>(5)</u>																			Р	Р	Р			
Electrical, Watch, Clock, Jewelry and/or Similar Repair	<u>(6)</u>														Р		S	Р	Р	Р	Р	Р			
Feed Store or Ranch Supply	(7)																			Р	S	Р			
Furniture Upholstery/Refinishing and Resale	<u>(8)</u>	<u>(4)</u>																	S	Ρ	Р				
Gunsmith Repair and Sales	<u>(9)</u>																			Ρ	Р				
Rental, Sales and Service of Heavy Machinery and Equipment	<u>(10)</u>	<u>(5)</u>																	S	Ρ	S	Ρ			
Locksmith	<u>(11)</u>														Ρ			Ρ	Ρ	Ρ	Р	Ρ			
Machine Shop	<u>(12)</u>																			Ρ	Р	Ρ			
Medical or Scientific Research Lab	<u>(13)</u>																			Ρ	Р	Ρ			
Manufactured Home Sales	<u>(14)</u>																			S		Р			
Research and Technology or Light Assembly	<u>(15)</u>																		S	Ρ	Р	Ρ			
Shoe and Boot Repair and Sales	<u>(16)</u>														Р	S	Р	Р	Р	Р					
Trade School	<u>(17)</u>														S			S	Р	Р	Р	Р			
Temporary On-Site Construction Office	<u>(18)</u>	<u>(6)</u>	Р	Р	Р	Р	Р	Р	Р	Р	Р	Р	Р	Р	Р		Р	Р	Р	Р	Р	Р			
AUTO AND MARINE RELATED LAND USES	2.02(H)	2.03(H)																							
Major Auto Repair Garage	<u>(1)</u>	<u>(1)</u>																		Р	S	Р			

LAND USE SCHEDULE				1	I	1	RESID	ENTIA	L DIST	RICTS	5			1	MIXED		NO	N-RES	SIDENT	TIAL D	ISTRIC	TS		VERLA STRIC	
LEGEND: Land Use NOT Permitted P Land Use Permitted By-Right P Land Use Permitted with Conditions S Land Use Permitted Specific Use Permit (SUP) X Land Use Prohibited by Overlay District A Land Use Permitted as an Accessory Use	LAND USE DEFINITION REFERENCE [Reference <u>Article 13, Definitions]</u>	CONDITIONAL USE REFERENCE Reference [Article 04, Permissible Uses]	Agricultural (AG) District	Single Family Estate 1.5 (SFE-1.5) District	Single Family Estate 2.0 (SFE-2.0) District	Single Family Estate 4.0 (SFE-4.0) District	Single Family 1 (SF-1) District	Single Family 16 (SF-16) District	Single Family 10 (SF-10) District	Single Family 8.4 (SF-8.4) District	Single Family 7 (SF-7) District	Zero Lot-Line (ZL-5) District	Two-Family (2F) District	Multi-Family 14 (MF-14) District	Downtown (DT) District	Residential Office (RO) District	Neighborhood Services (NS) District	General Retail (GR) District	Commercial (C) District	Heavy Commercial (HC) District	Light Industrial (LI) District	Heavy Industrial (HI) District	Scenic Overlay (SOV) District	SH-66 Overlay (SH-66) District	IH-30 Overlay (IH-30 OV) District
Minor Auto repair garage	(2)	<u>(2)</u>													S			S	S	Р	S	Р			
Automobile Rental	<u>(3)</u>																		S	Р	S	Р			
New or Used Boat and Trailer Dealership	<u>(4)</u>	<u>(3)</u>																	S	Р	S	Р	Х	Х	
Full Service Car Wash and Auto Detail	<u>(5)</u>	<u>(4)</u>															S	S	Р	Р	Р	Р	S	S	
Self Service Car Wash	<u>(5)</u>	<u>(4)</u>																S	Р	Р	Р	Р	S	S	
New and/or Used Indoor Motor Vehicle Dealership/Showroom	<u>(6)</u>	<u>(5)</u>																	S	S	S	S			
New Motor Vehicle Dealership-for Cars and Light Trucks	<u>(7)</u>	<u>(6)</u>																	S	Р	S	Р			
Used Motor Vehicle Dealership for Cars and Light Trucks)	<u>(7)</u>	(7)																	A	А	A	А			
Commercial Parking	<u>(8)</u>														S				Р	Р	Р	Р			
Non-Commercial Parking Lot	<u>(9)</u>														A		S	Ρ	Р	Ρ	Ρ	Р			
Recreational Vehicle (RV) Sales and Service	<u>(10)</u>																		S	Ρ	S	Р			
Service Station	<u>(11)</u>	<u>(8)</u>															S	Р	Р	Р	Р	Р			
Towing and Impound Yard	<u>(12)</u>	<u>(9)</u>																		S	S	Р			
Towing Service without Storage	<u>(13)</u>	<u>(10)</u>																		Ρ	Р	Р			
Truck Rental	<u>(14)</u>																			Ρ	S	Р			
Truck Stop with Gasoline Sales and Accessory Services	<u>(15)</u>	<u>(11)</u>																		S	S	Ρ			
INDUSTRIAL AND MANUFACTURING LAND USES	2.02(I)	2.03(I)																							
Asphalt or Concrete Batch Plant	<u>(1)</u>	<u>(1)</u>	S																		S	S			
Temporary Asphalt or Concrete Batch Plant	<u>(2)</u>	<u>(2)</u>	Ρ	Р	Р	Р	Р	Р	Р	Р	Р	Р	Р	Р			Р	Р	Р	Р	Р	Р			
Bottle Works for Milk or Soft Drinks	<u>(3)</u>																				Ρ	Р			
Brewery or Distillery	<u>(4)</u>	<u>(3)</u>																			Р	Р			
Carpet and Rug Cleaning	<u>(5)</u>																			S	Ρ	Р			
Environmentally Hazardous Materials	<u>(6)</u>	<u>(4)</u>																		S	S	Р			
Food Processing with No Animal Slaughtering	<u>(7)</u>																			S	Ρ	Р			
Light Assembly and Fabrication	<u>(8)</u>																			Ρ	Р	Р			

LAND USE SCHEDULE						I	RESID	ENTIA	L DIST	RICTS	3					D USE RICTS	NC	N-RES	SIDEN ⁻	TIAL D	ISTRIC	TS		VERLA STRICI	
	-			ict	ict	ict																			
Land Use NOT Permitted P Land Use Permitted By-Right P Land Use Permitted with Conditions	LAND USE DEFINITION REFERENCE [Reference <u>Article 13, Definitions]</u>	NAL USE REFERENCE [Article 04, Permissible Uses]	trict	Single Family Estate 1.5 (SFE-1.5) District	Single Family Estate 2.0 (SFE-2.0) District	4.0 (SFE-4.0) District	1) District	:-16) District	:-10) District	F-8.4) District	7) District	District	trict	14) District	rict	O) District	ces (NS) District	District	rict	HC) District	listrict	District	/) District	36) District	OV) District
S Land Use Permitted Specific Use Permit (SUP) X Land Use Prohibited by Overlay District A Land Use Permitted as an Accessory Use	AND USE DEFINIT Reference <u>Article 1</u>	CONDITIONAL USE Reference [Article 0	Agricultural (AG) District	ingle Family Estate	ingle Family Estate	Single Family Estate 4.0 (SFE-4.0)	Single Family 1 (SF-1) District	Single Family 16 (SF-16) District	Single Family 10 (SF-10) District	Single Family 8.4 (SF-8.4) District	Single Family 7 (SF-7) District	Zero Lot-Line (ZL-5) District	Two-Family (2F) District	Multi-Family 14 (MF-14) District	Downtown (DT) District	Residential Office (RO) District	Neighborhood Services (NS) District	General Retail (GR) District	Commercial (C) District	Heavy Commercial (HC) District	Light Industrial (LI) District	Heavy Industrial (HI) District	Scenic Overlay (SOV) District	SH-66 Overlay (SH-66) District	IH-30 Overlay (IH-30 OV) District
LAND USES		OR	A	S	S	S	S	ပ	S	S	S	Ň	۲ ۲	Σ		~	z	Ċ	0				S.	S	±
Heavy Manufacturing	<u>(9)</u>																			S	S	Р			
Light Manufacturing	<u>(10)</u>																			Р	Р	Р			
Metal Plating or Electroplating	<u>(11)</u>																				S	Р			
Mining and Extraction of (Sand, Gravel, Oil and/or Other Materials)	<u>(12)</u>	<u>(5)</u>	S	S	S	S	S	S	S	S	S	S	S	S			S	S	S	S	S	S			
Printing and Publishing	<u>(13)</u>																			Р	Р	Р			
Salvage or Reclamation of Products Indoors	<u>(14)</u>																			S	Р	Р			
Salvage or Reclamation of Products Outdoors	<u>(15)</u>																				S	Р			
Sheet Metal Shop	<u>(16)</u>																			Р	Р	Р			
Tool, Dye, Gauge and/or Machine Shop	<u>(17)</u>																				Р				
Welding Repair	<u>(18)</u>																			Ρ	Р	Ρ			
Winery	<u>(19)</u>	<u>(6)</u>	S																		Р	Р			
WHOLESALE, DISTRIBUTION AND STORAGE LAND USES	2.02(J)	2.03(J)																							
Cold Storage Plant	<u>(1)</u>																			Р	Р	Ρ			
Heavy Construction/Trade Yard	<u>(2)</u>																			S	Р	Ρ			
Landfill	<u>(3)</u>		S																						
Mini-Warehouse	<u>(4)</u>	<u>(1)</u>																	S	Р	Р	Р			
Outside Storage and/or Outside Display	<u>(5)</u>	<u>(2)</u>																		Р	Р	Р			S
Recycling Collection Center	<u>(6)</u>																			S	Р	Р			
Warehouse/Distribution Center	<u>(7)</u>																			Р	Р	Р			
Wholesale Showroom Facility	<u>(8)</u>																		S	Р	Р	Р			
UTILITIES, COMMUNICATIONS AND TRANSPORTATION LAND USES	2.02(K)	2.03(K)																							
Airport, Heliport or Landing Field	<u>(1)</u>																			S	S	S			
Antenna, as an Accessory	<u>(2)</u>	<u>(1)</u>	Р	S	S	S	S	S	S	S	S	S	S	Р		Р	Р	Р	Р	Р	Р	Р			
Commercial Antenna	<u>(3)</u>	<u>(2)</u>													S	S		S	S	S	S	Р			
Antenna, for an Amateur Radio	<u>(4)</u>	<u>(3)</u>	А	А	А	А	A	А	А	А	А	А	Α	Α	A	A	А	A	A	A	A	A			

LAND USE SCHEDULE			RESIDENTIAL DISTRICTS									MIXED		NON-RESIDENTIAL DISTRICTS							OVERLAY DISTRICTS				
LEGEND: Land Use NOT Permitted P Land Use Permitted By-Right P Land Use Permitted with Conditions S Land Use Permitted Specific Use Permit (SUP) X Land Use Prohibited by Overlay District A Land Use Permitted as an Accessory Use	LAND USE DEFINITION REFERENCE [Reference <u>Article 13, <i>Definitions</i>]</u>	CONDITIONAL USE REFERENCE Reference [Article 04, Permissible Uses]	Agricultural (AG) District	Single Family Estate 1.5 (SFE-1.5) District	Single Family Estate 2.0 (SFE-2.0) District	Single Family Estate 4.0 (SFE-4.0) District	Single Family 1 (SF-1) District	Single Family 16 (SF-16) District	Single Family 10 (SF-10) District	Single Family 8.4 (SF-8.4) District	Single Family 7 (SF-7) District	Zero Lot-Line (ZL-5) District	Two-Family (2F) District	Multi-Family 14 (MF-14) District	Downtown (DT) District	Residential Office (RO) District	Neighborhood Services (NS) District	General Retail (GR) District	Commercial (C) District	Heavy Commercial (HC) District	Light Industrial (LI) District	Heavy Industrial (HI) District	Scenic Overlay (SOV) District	SH-66 Overlay (SH-66) District	IH-30 Overlay (IH-30 OV) District
Antenna Dish	<u>(5)</u>	<u>(4)</u>	A	А	A	A	А	A	А	А	А	А	A	A	A	А	A	А	А	А	А	А			
Commercial Freestanding Antenna	<u>(6)</u>	<u>(5)</u>	S															S	S	S	Р	Ρ			
Mounted Commercial Antenna	<u>(7)</u>	<u>(6)</u>													S			S	S	S	Р	Ρ			
Bus Charter Service and Service Facility	<u>(8)</u>																			Р	Р	Р			
Helipad	<u>(9)</u>																	S	S	S	S	S			
Utilities (Non-Municipally Owned or Controlled), Including Sanitary Landfill, Water Treatment and Supply, and Wastewater Treatment	<u>(10)</u>		S	S	S	S	S	S	S	S	S	S	S	S	S	S	S	S	S	S	S	S			
Municipally Owned or Controlled Facilities, Utilities and Uses	<u>(11)</u>		Р	Ρ	Ρ	Р	Р	Р	Р	Ρ	Ρ	Р	Р	Ρ	Р	Ρ	Р	Р	Ρ	Р	Ρ	Ρ			
Private Streets	<u>(12)</u>			S	S	S	S	S	S	S	S	S	S	S		S	S	S	S	S	S	S			
Radio Broadcasting	<u>(13)</u>														S			Р	Ρ	Р	Ρ	Ρ			
Railroad Yard or Shop	<u>(14)</u>		S	S	S	S	S	S	S	S	S	S	S	S		S	S	S	S	S	S	S			
Recording Studio	<u>(15)</u>														S			S	Ρ	Р	Ρ	Ρ			
Satellite Dish	<u>(16)</u>		А	А	А	А	А	А	А	А	А	А	А	A	A	А	A	A	А	А	А	А			
Solar Energy Collector Panels and Systems	<u>(17)</u>	<u>(7)</u>	А	А	А	А	А	А	А	А	А	А	A	A	A	А	A	A	А	А	А	А			
Transit Passenger Facility	<u>(18)</u>														S	S	S	S	S	S	S	S			
Trucking Company	<u>(19)</u>																			Р	Ρ	Ρ			
TV Broadcasting and Other Communication Service	<u>(20)</u>														S			S	S	Р	Ρ	Ρ			
Utilities Holding a Franchise from the City of Rockwall	<u>(21)</u>		S	S	S	S	S	S	S	S	S	S	S	S	S	S	S	S	S	Р	Ρ	Ρ			
Utility Installation Other than Listed	<u>(22)</u>		S	S	S	S	S	S	S	S	S	S	S	S	S	S	S	S	S	S	S	S			
Utility/Transmission Lines	<u>(23)</u>		S	S	S	S	S	S	S	S	S	S	S	S	S	S	S	S	S	S	S	S			
Wireless Communication Tower	<u>(24)</u>		S	S	S	S	S	S	S	S	S	S	S	S	S	S	S	S	S	S	S	S			

ARTICLE 05 | DISTRICT DEVELOPMENT STANDARDS

SECTION 01 | GENERAL STANDARDS SECTION 02 | AGRICULTURAL DISTRICTS SECTION 03 | RESIDENTIAL DISTRICTS SECTION 04 | COMMERCIAL DISTRICTS SECTION 05 | INDUSTRIAL DISTRICTS SECTION 06 | OVERLAY DISTRICTS SECTION 07 | DISTRICT DEVELOPMENT STANDARDS





SUBSECTION 01.01: OPEN SPACE

The purpose of this Article is to set forth regulations which protect the public from the potential negative effects of industrial and intense commercial development by regulating smoke and particulate matter, odorous matter, fire or explosive materials, toxic and noxious matter, vibration, open storage, glare and fuel supply in the vicinity of such sites.

- (A) <u>Purpose</u>. The City of Rockwall is a rural and recreation-oriented community with open space that ties into a regional framework of open space, trails, and corridors. Open space corridors link all major areas of the City using primarily floodplain and drainage areas. Since open space and recreational amenities are vital to the City's commercial and residential developments, all projects must provide open space in accordance with the City's Comprehensive Plan and the Parks, Recreation, and Open Space Master Plan.
- (B) <u>Requirements</u>. All projects in the City must reserve, dedicate and/or develop public and private open spaces consistent with the requirements of the following sections:
 - (a) <u>Residential.</u> <u>Subsection (C), Open Space, of Section 03.01,</u> <u>General Residential District Standards</u>
 - (b) <u>Commercial</u>. <u>Subsection (D)</u>, <u>Open Space Guidelines</u>, of <u>Section 04.01</u>, <u>General Commercial District Standards</u>
 - (c) <u>Industrial</u>. <u>Subsection (D)</u>, <u>Open Space Guidelines</u>, of Section 05.01, <u>General Industrial District Standards</u>

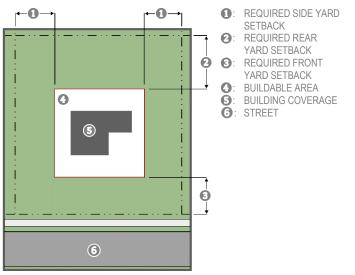
SUBSECTION 01.02: SITE PLANS

All development in the City of Rockwall -- with the exception of single lot single-family and duplex developments -- shall require the approval of a site plan in accordance with the requirements of <u>Article 11, Development</u> <u>Applications and Review Procedures</u>.

SUBSECTION 01.03: LOT CONFIGURATIONS

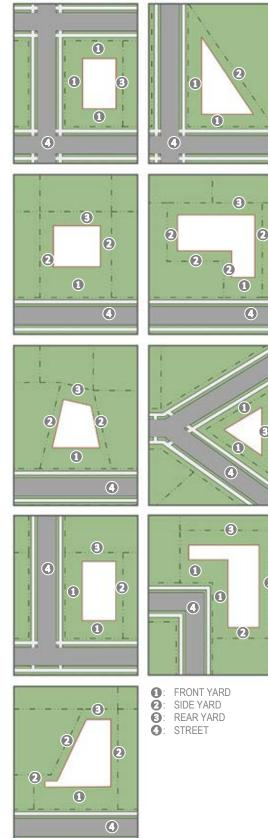
(A) <u>Lots with a Single Street Frontage</u>. Where lots have a single street frontage, the required setbacks should generally adhere to the following diagram:

FIGURE 1: LOT WITH A SINGLE STREET FRONTAGE



(B) <u>Lots with Multiple Street Frontages</u>. Where lots have multiple street frontages on one (1) or more streets, the required setbacks should generally adhere to the following diagram:

FIGURE 2: LOT WITH MULTIPLE STREET FRONTAGE



3

SUBSECTION 01.04: CALCULATION OF DENSITY

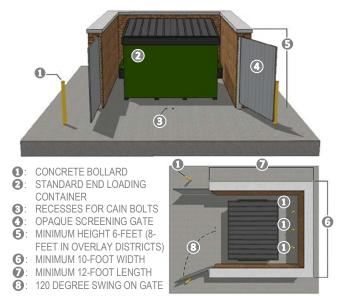
The calculation of the allowable density for residential developments shall be based on the gross site area including right-of-way, floodplain, open space and public/private parks that will be dedicated to the City or preserved and maintained by some other mechanism. Despite this calculation requirement, other provisions of this Unified Development Code may limit the actual density allowed on any given property.

SUBSECTION 01.05: SCREENING STANDARDS

All development shall adhere to the following screening standards:

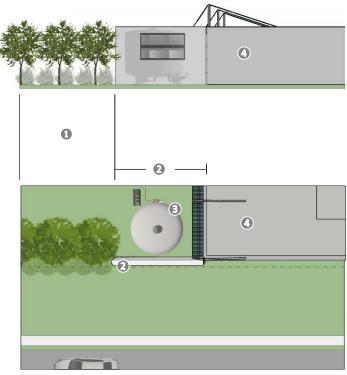
- (A) <u>Loading Docks</u>. Off-street loading docks must be screened from all public streets, any residential zoning district or residentially used property, and any parks and open space that abuts or is directly across a public street or alley from the subject property. The screening must be at least six (6) feet in height and shall be provided by using a masonry wall (*excluding tilt wall or concrete masonry units [CMU] unless integral to the buildings design and otherwise approved by the Planning and Zoning Commission*) and Canopy Trees on 20-foot centers. As an alternative, the Planning and Zoning Commission may approve a screening method in accordance with <u>Subsection 05.02</u>, <u>Landscape Screening Standards</u>, of Article 08, <u>Landscape Standards</u>.
- (B) <u>Trash/Recycling Enclosures</u>. Trash/Recycling enclosures shall be four (4) sided. These receptacles shall be screened by a minimum six (6) foot, solid masonry dumpster enclosure that utilizes the same masonry materials as the primary building and incorporates an opaque, self-latching gate. The opaque, self-latching gate shall not be constructed utilizing wood fencing materials. If the primary building does not use masonry materials, a masonry material that is complimentary in color and scale shall be utilized. These enclosures shall be located to the side or rear of the primary building, and shall not front on to a public right-of-way. Every effort shall be made to reduce the visibility of these structures utilizing landscaping and/or the building. All trash/recycling enclosures shall be constructed in conformance to the diagram below, unless otherwise approved/required by the City and/or its contractor for trash services.

FIGURE 3: STANDARD DUMPSTER ENCLOSURE



- (C) <u>Utility Equipment and Air Condition Units</u>. Pad or roof mounted utility equipment and air conditioning units shall be screened from the view from of any adjacent public streets or properties. Roof mounted utility equipment and air conditioning units shall be screened using a parapet wall that completely impairs the visibility of the equipment, and is constructed on all sides of the building. Ground mounted equipment and air conditioning units shall be screened utilizing plantings, berms, walls matching the main structure, or an architectural feature that is integral to the building's design.
- (D) <u>Aboveground Storage Tanks</u>. Aboveground storage tanks shall be screened utilizing walls matching the main structure. Screening plans for above ground storage tanks shall generally conform to the diagram below (*i.e. incorporate primary screening -- screening wall* -- and secondary screening) and be approved by the Planning and Zoning Commission in conjunction with a site plan.

FIGURE 4: ABOVE GROUND STORAGE TANKS



- SECONDARY SCREENING CANOPY TREES (SPACED 20-FOOT ON CENTER) AND SHRUBS
- 2: SCREENING WALL
- ABOVE GROUND STORAGE TANK
- S: INDUSTRIAL BUILDING
- (E) <u>Outside Storage</u>. Outside storage of materials or vehicles shall be screened from all public streets, any residential zoning district or residentially used property, and parks and open space that abuts or is directly across a public street or alley from the subject property. The screening must be at least one (1) foot taller than the material or vehicles being stored and shall be achieved using a masonry wall (excluding tilt wall or concrete masonry units [CMU] unless otherwise approved by the Planning and Zoning Commission) and Canopy Trees on 20-foot centers. As an alternative, the Planning and Zoning Commission may approve a screening method in

CITY OF ROCKWALL | UNIFIED DEVELOPMENT CODE

accordance with <u>Subsection 05.02</u>, <u>Landscape Screening</u> <u>Standards</u>, of Article 08, <u>Landscape Standards</u>.

SUBSECTION 01.06: RESIDENTIAL ADJACENCY STANDARDS

- (A) Purpose. The general objectives of residential adjacency standards are to preserve and protect the integrity, enjoyment and property values of residential neighborhoods within the City of Rockwall, through the establishment of standards for certain nonresidential uses that may impact surrounding residential land uses. These standards are in addition to the development regulations applicable to the underlying zoning district. When any requirements in this section are in conflict with any other requirements for the underlying zoning district, the more restrictive requirements shall apply.
- (B) <u>Definitions</u>.

<u>Residential Adjacency</u>. Any nonresidential building, use, or associated activity that when located in proximity to a residential district may result in detrimental impact to a residential property. Residential adjacency shall include the lot on which the nonresidential building, use, or associated activity is located. In cases where multiple uses are contained on the same lot, residential adjacency shall apply to the area within that lot which encompasses the building, use, or associated activity and all accessory buildings, uses, or areas necessary to support them.

<u>Vehicular Service Bays</u>. Any partially or fully enclosed space used for "major" or "minor" automobile repair, or truck and bus repair, or similar activities.

<u>Individual Service Speakers</u>. Speakers used to conduct business with individual customers outdoors or in a partially enclosed structure, including, but not limited to:

- Drive-through payment windows;
- Drive-through restaurant ordering boards;
- Service station pump islands; and
- Car washes.

<u>Public Address/Paging Systems</u>. Loud speaker or amplified paging systems intended to contact or provide information to person(s) on the exterior of a building such as those commonly used by businesses with large outdoor facilities/operations, including, but not limited to:

- New and used car dealers;
- Building material sales;
- Garden centers; and
- Car washes.

<u>Small Engine Repair Shop</u>. Shop for repair of lawnmowers, chain saws, lawn equipment, and other machines with one-cylinder engines.

<u>Motorcycle</u>. A usually two (2) wheeled self-propelled vehicle having one (1) or two (2) saddles or seats, and which may have a sidecar attached. For purposes of the Unified Development Code (UDC), motorbikes, motor scooters, mopeds, and similar vehicles are classified as motorcycles.

<u>Motorcycle Sales and Service</u>. The display, sale and servicing, including repair work of motorcycles.

- (1) The residential adjacency standards shall apply when a use is proposed for a nonresidential building or site that is adjacent to a residential district, and both of the following conditions apply:
 - (a) An existing or proposed building, structure, or device on the lot is within 150 feet of a residential district boundary, except if the activity proposes the use of public address/paging systems, in which case 500 feet shall be the effective distance; and
 - (b) One or more of the following uses are proposed:
 - (1) Planned shopping centers and neighborhood convenience centers.
 - (2) Restaurants, including accessory outdoor seating, with drive-in or drive-through facilities.
 - (3) Retail outlets where gasoline products are sold as an accessory use.
 - (4) Automotive repair, as an accessory to a retail use, provided all work is conducted wholly within a completely enclosed building.
 - (5) Gasoline service stations.
 - (6) Car wash.
 - (7) Drive-in businesses.
 - (8) New car dealership.
 - (9) Nursery, greenhouse, or garden center.
 - (10) Minor automotive repair.
 - (11) New boat dealership.
 - (12) Automotive vehicle sales and service.
 - (13) Automotive repair and other repair services, excluding wrecking yards.
 - (14) Lumberyards or contractor yards, general warehousing and storage, farm equipment or other heavy equipment sales and service, farm products, warehousing and storage, including miniwarehouses for storage purposes only.
 - (15) Small engine repair service.
 - (16) Motorcycle sales and service.
- (2) Review of proposals for compliance with the residential adjacency standards will be carried out in conjunction with site plan review, depending on whether or not the actual use of the site is known.
- (D) <u>Standards</u>
 - (1) <u>Noise</u>.
 - (a) Any use containing individual service speakers shall not be permitted within 150 feet of any residential district unless the speaker is appropriately screened and shall meet the standards established in Article IV, Noise, of

CITY OF ROCKWALL | UNIFIED DEVELOPMENT CODE

Chapter 16, *Environment*, of the Municipal Code of Ordinances. The Planning and Zoning Commission may require wing walls, landscape screens, changes in building orientation, and/or other design elements to screen and minimize the impact of individual service speakers.

(b) Any use containing public address/paging systems shall not be permitted within 500 feet of any residential district unless separated by an MD4 or larger thoroughfare.

(2) Loading Spaces.

- (a) Where adjacent to residential districts, off-street loading areas shall be fully screened from view of the residential district.
- (b) The director may require wing walls, landscape screens, changes in building orientation, and/or other architectural elements to minimize the impact of uses containing loading docks within 150 feet of any residential district.
- (3) Vehicular Service Bays.
 - (a) All vehicular service bays within 150 feet of a residential district shall face away from adjacent residential districts unless separated by a building or permanent architectural feature of minimum height matching the height of the service bays.
 - (b) Walls separating service bays from a residential district shall be of masonry or reinforced concrete with no openings.
 - (c) The director may require wing walls, landscape screens, changes in building orientation, and/or other design elements to minimize the impact of service bays within 150 feet of a residential district.
 - (d) No use including outdoor vehicular repair, servicing or testing shall be permitted within 150 feet of a residential district.
- (4) <u>Small Engine Repair Shops</u>. Small engine repair shops shall not be permitted within 150 feet of a residential district unless all repair, service, and testing activities are done in a fully enclosed building.
- (5) <u>Motorcycle Sales/Service</u>. Motorcycle sales/service facilities shall not be permitted within 150 feet of a residential district unless all repair, service, and testing activities are done in a fully enclosed building.
- (6) Car Wash and Fuel Dispensing Facilities.
 - (a) Car wash and fuel dispensing facilities shall not be permitted within 150 feet of a residential district.
 - (b) Where car wash and fuel dispensing facilities are within 300 feet but greater than 150 feet of a residential district, the Planning and Zoning Commission may require wing walls, landscape screens, and/or other design elements to screen and minimize the impact of such facilities.

- (7) <u>Combination Gas Station, Fast Food Restaurant, and/or</u> <u>Convenience Store</u>.
 - (a) Combination gas station, fast food restaurant, convenience store shall not be permitted within 150 feet of a residential district.
 - (b) Where combination gas station, fast food restaurant, convenience stores are within 300 feet but greater than 150 feet of a residential district, the Planning and Zoning Commission may require wing walls, landscape screens, and/or other design elements to screen and minimize the impact of such facilities.
- (8) <u>Signs</u>.
 - (a) No more than one (1) monument sign per street frontage with a maximum height of five (5) feet and a maximum area of 60 square feet shall be allowed.
 - (b) A business shall be allowed any number of attached walls, projection or marquee signs so long as the total face area of the building or store front does not exceed ten (10) percent of the front face area of the building or store front as established in approved plans submitted to the City, or 60 square feet, whichever is greater, or exceed six feet in height as per the sign ordinance.
- (E) <u>*Review.*</u> The following information shall be submitted in order to facilitate the review:
 - (1) All information and procedures as required by site plan review in <u>Article 11</u>, <u>Development Applications and Review</u> <u>Procedures</u>, of the Unified Development Code (UDC).
 - (2) Location and description of existing and proposed exterior speaker systems to include information about the height, octave and decibel band ranges of each fixture.
 - (3) Information indicating the location and orientation of all offstreet loading spaces.
 - (4) Information indicating the location and orientation of all vehicular service bays.
 - (5) Information indicating the location and description of existing and proposed screening between the proposed nonresidential use and the residential district.

SUBSECTION 01.07: PROJECTIONS INTO REQUIRED YARD OR COURT

(A) Every part of a required yard within a building setback shall be unobstructed and open from its lowest point to the sky, except for the ordinary projections of sills, belt courses, cornices, chimneys, buttresses, ornamental features and eaves; provided, however, that none of the above projections shall extend into a court more than six (6) inches nor into a required yard by more than 30-inches; and provided existing open porches extending into the required yard shall not be enclosed.

An open fire escape may project into a required yard by not more than half the width of the setback, but not more than four (4) feet from the building. Fire escapes, solid floored balconies and enclosed outside stairways may project into a rear yard by a maximum of four (4) feet.

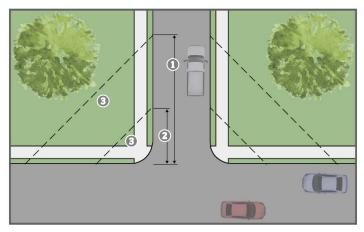
(B) Where a lot abuts a right-of-way line has been established for the future widening or opening of a street or highway, then the depth or width of a yard shall be measured from such right-of-way line to the required building setback.

SUBSECTION 01.08: PUBLIC RIGHT-OF-WAY VISIBILITY

- (A) <u>Street/Drive Intersection Visibility Obstruction Triangles</u>. A landscape plan showing the plan of the street on both sides of each proposed drive/street to the proposed development with the grades, curb elevations, proposed street/drive locations, and all items (both natural and manmade) within the visibility triangles as prescribed below shall be provided with all site plans, if they are not on engineering plans that are submitted at the same time. this plan shall show no horizontal or vertical restrictions (either existing or future) within the areas defined below.
- (B) <u>Obstruction/Interference Triangles Defined</u>. No fence, wall screen, billboard, sign face, tree or shrub foliage, berm, or any other item, either manmade or natural, shall be erected, planted, or maintained in such a position or place so as to obstruct or interfere within the following minimum standards; however, on non-residentially zoned lots, a single pole for mounting a sign may be placed within this area provided the pole does not exceed 12-inches in diameter, and provided every portion of the sign has a minimum height clearance of nine (9) feet:
 - (1) <u>Visibility Triangles</u>. Vision at all intersections which intersect at or near right angles shall be clear at elevations between 24-inches and nine (9) feet above the top of the curb elevation, within a triangular area formed by extending the two (2) curb lines from their point of intersection, for the following minimum distances for the applicable intersection, and connecting these points with an imaginary line, thereby making a triangle. If there are no curbs existing, the triangular area shall be formed by extending the property lines from their point of intersection for a distance as prescribed below, and connecting these points with an imaginary line, thereby making a triangle as shown below.
 - (2) <u>Intersection of Two (2) Public Streets</u>. The minimum required distance from the curb shall be 30-feet and the minimum distance from the property line on streets without a curb shall be 20-feet.
 - (3) <u>Intersection of a Public Street and an Alley</u>. The minimum required distance measured from the property line shall be 15feet, or 25-feet from street curb.
 - (4) <u>Intersection of Private Drive and Public Street</u>. The minimum required distance from the curb shall be 15-feet and the minimum distance from the property line on streets without a curb shall be ten (10) feet.
- (C) <u>Sight Distance Requirements</u>. The City hereby adopts the standards for both vertical and horizontal sight distance requirements set forth in the latest edition of AASHTO green book "a policy on geometric design of highways and streets" for the construction of both public street intersections and private drive intersections, unless otherwise approved by the City Engineer. If, in the opinion of the City Engineer,

a proposed street or drive intersection does not meet these standards, additional engineering information exhibiting how the standards have been addressed may be required for submission and approval by the City's Engineer.

FIGURE 5: SITE DISTANCE REQUIREMENTS



 30-FOOT FOR ARTERIALS AND COLLECTORS AND 20-FOOT FOR RESIDENTIAL DISTANCE FROM INTERSECTION FOR STREETS
 10-FOOT DISTANCE FROM INTERSECTION FOR ALLEYWAYS
 VISIBILITY TRIANGLES

NOTES:

- (1) THE TRIANGLE SHOULD BE MEASURED FROM THE EDGE OF THE STREET, AND PROJECTED AT A 45-DEGREE ANGLE TO THE ADJOINING STREET.
- (2) THE UNOBSTRUCTED VERTICAL FIELD OF VISION SHOULD BE BETWEEN TWO (2) FEET AND NINE (9) FEET IN HEIGHT.

SECTION 02 | AGRICULTURAL DISTRICTS

SUBSECTION 02.01: AGRICULTURAL (AG) DISTRICT

- (A) <u>Purpose</u>. The Agricultural (AG) District is a zoning designation used for land that is reserved for the anticipated future growth of the City. This district is intended to be used for raw land or land with agricultural land uses, and is intended to be held in these conditions as long as practical and reasonable to promote the orderly growth of the community. This zoning designation is suitable for areas where development is premature due to lack of utilities, capacity, or service. The Agricultural (AG) District is also used to protect areas that are unsuitable for development due to physical constraints or safety issues (e.g. topography, floodplain, ecologically sensitive areas, etc.), or to protect green belts, natural areas and/or open space that might otherwise be developed.
- (B) <u>Permitted Uses</u>. All land uses permitted within the Agricultural (AG) District are outlined in <u>Section 01.01</u>, <u>Land Use Schedule</u>, of <u>Article</u> <u>04</u>, <u>Permissible Uses</u>.
- (C) <u>Area Requirements</u>. All development within an Agricultural (AG) District shall conform to <u>Subsection 03.01</u>, <u>General Residential</u> <u>District Standards</u>, and the related standards listed within <u>Subsection 07.01</u>, <u>Residential District Development Standards</u>.

SECTION 03 | RESIDENTIAL DISTRICTS

SUBSECTION 03.01: GENERAL RESIDENTIAL DISTRICT STANDARDS

All residential development shall conform to the following standards:

- (A) Construction Standards.
 - (1) <u>Roof Pitch</u>. All residential structures shall be constructed with a minimum 3:12 roof pitch.
 - (2) <u>Concrete Foundation</u>. All residential structures shall be permanently attached to an engineered concrete foundation.
- (B) <u>Accessory Structures</u>.
 - <u>Accessory Structure Standards</u>. All accessory structures shall conform to the related standards listed within Subsection 7.04, Accessory Structure Development Standards.
- (C) <u>Open Space</u>. On all new subdivisions, ten (10) lots or greater, that are not infill projects (*i.e. projects going into an established area as* determined by the Director of Planning and Zoning or his/her designee) the following open space requirements shall be applied:
 - (1) Unless otherwise provided by this Unified Development Code, a minimum of 20% of the gross land area within a residential subdivision that is five (5) acres or greater shall be devoted to open space. Where floodplain exists in a proposed subdivision, the floodplain may be used to meet the 20% requirement at a rate of one-half (½) acre for every one (1) acre of floodplain dedicated to open space. Open space

requirements for subdivisions may be satisfied by public open space/parkland, or by a combination of public and private open space. Public open space/parkland shall be dedicated to the City, and shall be approved by the Parks and Recreation Board and the City Council during the platting process. Open space requirements specified in this subsection are in addition to requirements for site landscaping and buffering.

- (2) To encourage the provision of open space, the minimum lot sizes in a residential subdivision may be reduced by up to 20% in order to preserve additional public and/or private open space, provided that the lots being reduced face onto a single loaded street (i.e. a street with open space and/or a public park on one side of the street and lots on the other side of the street). This requirement shall be approved by the City Council at the time of preliminary plat, final plat, or site plan whichever comes first.
- (D) <u>Anti-Monotony</u>. The front building elevations of a home shall not repeat along any block face without at least five (5) intervening homes of differing appearance on the same side of the street and six (6) intervening homes of differing appearance on the opposite side of the street (see Figure 6 below). The rear elevation of homes backing to open spaces or thoroughfares shall not repeat without at least five (5) intervening homes of differing appearance. Identical building material blends and colors may not occur on adjacent (side-



by-side) properties. Homes are considered to differ in appearance if any three (3) elements are different:

- (a) The number of stories of the home.
- (b) The garage location/orientation on the home.
- (c) The roof type and layout of the home.
- (d) The articulation of the front façade of the home.
- (E) <u>Fencing</u>. All residential fencing shall be subject to the requirements stipulated by <u>Section 08</u>, <u>Fence Standards</u>, of <u>Article 08</u>, <u>Landscape</u> <u>and Fence Standards</u>.

SUBSECTION 03.02: SINGLE-FAMILY ESTATE 1.5 (SFE-1.5) DISTRICT

- (A) <u>Purpose</u>. The Single-Family Estate 1.5 (SFE-1.5) District is the proper zoning classification for rural, estate lots that are a minimum of 1½-acres in size. These lots are typically in areas that are located in the City's hinterland, away from higher density residential developments and non-residential development. While these properties are on the City's periphery, they should still be provided with access to public roadways, water, wastewater, and drainage.
- (B) <u>Permitted Uses</u>. All land uses permitted within the Single-Family Estate 1.5 (SFE-1.5) District are outlined in <u>Section 01, Land Use</u> <u>Schedule</u>, of Article 04, Permissible Uses.
- (C) <u>Area Requirements</u>. All development within a Single-Family Estate 1.5 (SFE-1.5) District shall conform to <u>Subsection 03.01</u>, <u>General</u> <u>Residential District Standards</u>, and the related standards listed within <u>Subsection 07.01</u>, <u>Residential District Development</u> <u>Standards</u>.

SUBSECTION 03.03: SINGLE FAMILY ESTATE 2.0 (SFE-2.0) DISTRICT

- (A) <u>Purpose</u>. The Single-Family Estate 2.0 (SFE-2.0) District is the proper zoning classification for rural, estate lots that are a minimum of two (2) acres in size. These lots are typically in areas that are located in the City's hinterland, away from higher density residential developments and non-residential development. While these properties are on the City's periphery, they should still be provided with access to public roadways, water, wastewater, and drainage.
- (B) <u>Permitted Uses</u>. All land uses permitted within the Single-Family Estate 2.0 (SFE-2.0) District are outlined in <u>Section 01, Land Use</u> <u>Schedule</u>, of Article 04, Permissible Uses.
- (C) <u>Area Requirements</u>. All development within a Single-Family Estate 2.0 (SFE-2.0) District shall conform to <u>Subsection 03.01</u>, <u>General</u> <u>Residential District Standards</u>, and the related standards listed within <u>Subsection 07.01</u>, <u>Residential District Development</u> <u>Standards</u>.

SUBSECTION 03.04: SINGLE FAMILY ESTATE 4.0 (SFE-4.0) DISTRICT

(A) <u>Purpose</u>. The Single-Family Estate 4.0 (SFE-4.0) District is the proper zoning classification for rural, estate lots that are a minimum of four (4) acres in size. These lots are typically in areas that are located in the City's hinterland, away from higher density residential developments and non-residential development. While these properties are on the City's periphery, they should still be provided with access to public roadways, water, wastewater, and drainage. Developers wishing to restrict their subdivision to a lot size greater than four (4) acres shall be required to use restrictive covenants.

- (B) <u>Permitted Uses</u>. All land uses permitted within the Single-Family Estate 4.0 (SFE-4.0) District are outlined in <u>Section 01, Land Use</u> <u>Schedule</u>, of Article 04, Permissible Uses.
- (C) <u>Area Requirements</u>. All development within a Single-Family Estate 4.0 (SFE-4.0) District shall conform to <u>Subsection 03.01</u>, <u>General</u> <u>Residential District Standards</u>, and the related standards listed within <u>Subsection 07.01</u>, <u>Residential District Development</u> <u>Standards</u>.

SUBSECTION 03.05: SINGLE-FAMILY 1 (SF-1) DISTRICT

- (A) Purpose. The Single-Family 1 (SF-1) District is the proper zoning classification for larger, single-family lots that are a minimum of one (1) acre in size or clustered developments that have a gross density of one (1) dwelling unit per acre. Cluster developments should conserve open space, floodplains, tree groupings, natural slopes and wildlife habitats to achieve the desired density. The Single-Family 1 (SF-1) District is also intended to be used for developments that incorporate public/private parks, denominational and private schools, and churches that are essential in creating the basic neighborhood unit. These developments are typically in the City's hinterland, away from higher density residential developments and non-residential developments; however, they may be used in areas closer to the periphery of the City's developed areas, where they will serve as a logical transition to an estate or rural area. These developments should provide access to public roadways, water, wastewater, and drainage.
- (B) <u>Permitted Uses</u>. All land uses permitted within the Single-Family 1 (SF-1) District are outlined in <u>Section 01, Land Use Schedule, of</u> <u>Article 04, Permissible Uses</u>.
- (C) <u>Area Requirements</u>. All development within a Single-Family 1 (SF-1) District shall conform to <u>Subsection 03.01</u>, <u>General Residential</u> <u>District Standards</u>, and the related standards listed within <u>Subsection 07.01</u>, <u>Residential District Development Standards</u>.

SUBSECTION 03.06: SINGLE-FAMILY 16 (SF-16) DISTRICT

- (A) <u>Purpose</u>. The Single-Family 16 (SF-16) District is the proper zoning classification for larger lot, single-family developments. This zoning district also accommodates public land uses, denominational and private schools, churches, and public/private parks essential to creating the basic neighborhood unit. These developments are typically in areas buffered from non-residential land uses, and where they will serve as a logical transition from higher to lower density residential zoning districts. These developments should provide access to public roadways, water, wastewater, and drainage.
- (B) <u>Permitted Uses</u>. All land uses permitted within the Single-Family 16 (SF-16) District are outlined in <u>Section 01, Land Use Schedule, of</u> <u>Article 04, Permissible Uses</u>.
- (C) <u>Area Requirements</u>. All development within a Single-Family 16 (SF-16) District shall conform to <u>Subsection 03.01</u>, <u>General Residential</u> <u>District Standards</u>, and the related standards listed within <u>Subsection 07.01</u>, <u>Residential District Development Standards</u>.

SUBSECTION 03.07: SINGLE-FAMILY 10 (SF-10) DISTRICT

- (A) <u>Purpose</u>. The Single-Family 10 (SF-10) District is the proper zoning classification for the majority of the City's existing single-family residential development, and is the appropriate zoning classification for single-family developments with medium sized lots. This zoning district also accommodates public land uses, denominational and private schools, churches, and public/private parks essential to creating the basic neighborhood unit. These developments are typically in areas buffered from non-residential land uses, and where they will serve as a logical transition from higher to lower density residential zoning districts. These developments should provide access to public roadways, water, wastewater, and drainage.
- (B) <u>Permitted Uses</u>. All land uses permitted within the Single-Family 10 (SF-10) District are outlined in <u>Section 01, Land Use Schedule, of</u> <u>Article 04, Permissible Uses</u>.
- (C) <u>Area Requirements</u>. All development within a Single-Family 10 (SF-10) District shall conform to <u>Subsection 03.01</u>, <u>General Residential</u> <u>District Standards</u>, and the related standards listed within <u>Subsection 07.01</u>, <u>Residential District Development Standards</u>.

SUBSECTION 03.08: SINGLE-FAMILY 8.4 (SF-8.4) DISTRICT

- (A) <u>Purpose</u>. The Single-Family 8.4 (SF-8.4) District is the proper zoning classification for areas of undeveloped land remaining in the City deemed appropriate for medium sized, single-family lots. This zoning district also accommodates public land uses, denominational and private schools, churches, and public/private parks essential to creating the basic neighborhood unit. These developments are typically in areas buffered from non-residential land uses, and where they will serve as a logical transition from higher to lower density residential zoning districts. These developments should provide access to public roadways, water, wastewater, and drainage.
- (B) <u>Permitted Uses</u>. All land uses permitted within the Single-Family 8.4 (SF-8.4) District are outlined in <u>Section 01, Land Use Schedule, of</u> <u>Article 04, Permissible Uses</u>.
- (C) <u>Area Requirements</u>. All development within a Single-Family 8.4 (SF-8.4) District shall conform to <u>Subsection 03.01</u>, <u>General Residential</u> <u>District Standards</u>, and the related standards listed within <u>Subsection 07.01</u>, <u>Residential District Development Standards</u>.

SUBSECTION 03.09: SINGLE-FAMILY 7 (SF-7) DISTRICT

(A) <u>Purpose</u>. The Single-Family 7 (SF-7) District is the proper zoning classification for single-family developments with smaller lots. This zoning district also accommodates public land uses, denominational and private schools, churches, and public/private parks essential to creating the basic neighborhood unit. These developments are typically in areas adjacent to low intensity non-residential land uses, in and around the Old Town Rockwall (OTR) Historic District, and/or where they will serve as a logical transition from higher to lower density residential zoning districts. These developments should provide access to public roadways, water, wastewater, and drainage.

- (B) <u>Permitted Uses</u>. All land uses permitted within the Single-Family 7 (SF-7) District are outlined in <u>Section 01, Land Use Schedule, of</u> Article 04, Permissible Uses.
- (C) <u>Area Requirements</u>. All development within a Single-Family 7 (SF-7) District shall conform to <u>Subsection 03.01</u>, <u>General Residential</u> <u>District Standards</u>, and the related standards listed within <u>Subsection 07.01</u>, <u>Residential District Development Standards</u>.

SUBSECTION 03.10: ZERO LOT LINE (ZL-5) DISTRICT

- (A) <u>Purpose</u>. The Zero Lot Line (ZL-5) District is the proper zoning classification for medium-density residential developments that are on separate lots (i.e. single-family), and are typically owner occupied. This zoning district also accommodates public land uses, denominational and private schools, churches, and public/private parks essential to creating the basic neighborhood unit. These developments are typically in areas buffered from non-residential land uses, adjacent to low intensity non-residential land uses, and/or where they will serve as a logical transition from higher to lower density residential zoning districts. These developments have increased requirements for public roadways, water, wastewater, and drainage due to their density.
- (B) <u>Permitted Uses</u>. All land uses permitted within the Zero Lot Line (ZL-5) District are outlined in <u>Section 01, Land Use Schedule</u>, of Article 04, <u>Permissible Uses</u>.
- (C) <u>Area Requirements</u>. All development within a Zero Lot Line (ZL-5) District shall conform to <u>Subsection 03.01</u>, <u>General Residential</u> <u>District Standards</u>, and the related standards listed within <u>Subsection 07.01</u>, <u>Residential District Development Standards</u>.

SUBSECTION 03.11: TWO-FAMILY (2F) DISTRICT

- (A) <u>Purpose</u>. The Two-Family (2F) District is the proper zoning classification for medium-density, duplex developments (i.e. two [2] dwelling units per lot). This zoning district accommodates low to medium-density developments and allows public land uses, denominational and private schools, churches, and public/private parks essential to creating the basic neighborhood unit. These developments are typically in areas buffered from non-residential land uses, but may be located directly adjacent to low intensity non-residential land uses. These areas are also located where they will serve as a logical transition from higher to lower density residential zoning districts. These developments have increased requirements for public roadways, water, wastewater, drainage, open space and fire protection due to their density.
- (B) <u>Permitted Uses</u>. All land uses permitted within the Two-Family (2F) District are outlined in <u>Section 01, Land Use Schedule</u>, of Article 04, <u>Permissible Uses</u>.
- (C) <u>Area Requirements</u>. All development within a Two-Family (2F) District shall conform to <u>Subsection 03.01</u>, <u>General Residential</u> <u>District Standards</u>, and the related standards listed within Subsection 07.01, <u>Residential District Development Standards</u>.

SUBSECTION 03.12: MULTI-FAMILY 14 (MF-14) DISTRICT

(A) <u>Purpose</u>. The Multi-Family 14 (MF-14) District is the proper zoning classification for higher density developments. This zoning district should be located within 1,200-feet of retail and other services, and should not contain more than 500-units within one (1) mile of another multi-family development. These standards are intended to create a strong market for multi-family units, and provide for the ongoing reinvestment in these types developments while helping to ensure that inappropriate concentrations of higher density residential developments are not created. The downtown area shall be exempted from the spacing requirements.

The Multi-Family 14 (MF-14) District allows high density developments that are extremely amenitized, and that necessitate additional requirements for public roadways, water, wastewater, drainage, open space and fire protection. These types of developments should not run traffic through single-family neighborhoods, and should be located close to an arterial or collector street that is capable of carrying the additional traffic.

(B) <u>Permitted Uses</u>. All land uses permitted within the Multi-Family 14 (MF-14) District are outlined in <u>Section 01, Land Use Schedule, of</u> <u>Article 04, Permissible Uses</u>.

(C) <u>Area Requirements</u>. All development within a Multi-Family 14 (MF-14) District shall conform to <u>Subsection 4.01</u>, <u>General Commercial</u> <u>District Standards</u>, and the related standards listed within <u>Subsection 7.02</u>, <u>Multi-Family District Development Standards</u>.

SECTION 04 | COMMERCIAL DISTRICTS

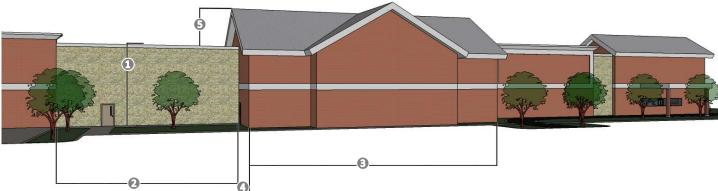
SUBSECTION 04.01: GENERAL COMMERCIAL DISTRICT STANDARDS

All commercial development shall conform to the following standards:

(A) <u>Construction Standards</u>.

FIGURE 7: COMMERCIAL BUILDING ARTICULATION STANDARDS

- (): WALL HEIGHT. THE WALL HEIGHT SHALL BE MEASURED FROM GRADE TO THE TOP OF THE WALL.
- ②: WALL LENGTH. THE MAXIMUM WALL LENGTH SHALL NOT EXCEED THREE (3) TIMES THE WALL HEIGHT (I.E. 3 x ①≥②).
- SECONDARY ENTRYWAY/ARCHITECTURAL ELEMENT LENGTH. THE MINIMUM LENGTH OF THE SECONDARY ENTRYWAY OR PROJECTTING ARCHITECTURAL ELEMENT SHALL BE 25% OF THE WALL LENGTH (I.E. 25% x 2≤3).
- (): <u>WALL PROJECTION</u>. THE MINIMUM WALL PROJECTION FOR A PRIMARY AND/OR SECONDARY ENTRYWAY/ARCHITECTURAL ELEMENT SHALL BE 25% OF THE WALL HEIGHT (I.E. 25% x ①≤④).
- (5): <u>PRIMARY AND/OR SECONDARY ENTRYWAY/ARCHITECTURAL ELEMENT WIDTH</u>. THE MINIMUM WALL WIDTH OF THE PRIMARY AND/OR SECONDARY ENTRYWAY/ARCHITECTURAL ELEMENT SHALL EXTEND TWICE THE REQUIRED WALL PROJECTION (I.E. 2 x (3≥5)).
- (): <u>PROJECTION HEIGHT</u>. THE PRIMARY AND SECONDARY ENTRYWAYS/ARCHITECTURAL ELEMENT SHALL EXTEND A MINIMUM OF 25% OF THE WALL HEIGHT ABOVE THE TOP OF THE WALL (I.E. 25% x ①≤⑥).
- ⑦: <u>PRIMARY ENTRYWAY/ARCHITECTURAL ELEMENT LENGTH</u>. THE PRIMARY ENTRYWAY/ARCHITECTURAL ELEMENT SHALL MEET ALL OF THE SAME PROJECTIONS AS THE SECONDARY ENTRYWAYS/ARCHITECTURAL ELEMENT, BUT SHALL EXTEND A MINIMUM OF TWICE THE LENGTH OF THE SECONDARY ELEMENT (I.E..2 x ③≥⑦).



- **Q**: <u>WALL HEIGHT</u>. THE WALL HEIGHT SHALL BE MEASURED FROM GRADE TO THE TOP OF THE WALL.
- ②: <u>WALL LENGTH</u>. THE MAXIMUM WALL LENGTH SHALL NOT EXCEED THREE (3) TIMES THE WALL HEIGHT (I.E. 3 x ①≥②).
- ③: <u>SECONDARY ENTRYWAY/ARCHITECTURAL ELEMENT LENGTH</u>. THE MINIMUM LENGTH OF THE SECONDARY ENTRYWAY OR PROJECTTING ARCHITECTURAL ELEMENT SHALL BE 15% OF THE WALL LENGTH (I.E. 15% x 2≤3).
- ③: <u>SECONDARY ENTRYWAY/ARCHITECTURAL ELEMENT WIDTH</u>. THE MINIMUM WALL PROJECTION FOR A SECONDARY ENTRYWAY/ARCHITECTURAL ELEMENT SHALL BE 15% OF THE WALL HIEHGT (I.E. 15% x ① ≤ ④).
- (5): PROJECTION HEIGHT. THE SECONDARY ENTRYWAY/ARCHITECTURAL ELEMENT SHALL EXTEND A MINIMUM OF 15% OF THE WALL HEIGHT ABOVE THE TOP OF THE WALL (I.E. 15% x ①≤⑤).

- CITY OF ROCKWALL | UNIFIED DEVELOPMENT CODE
- (1) <u>Roof Design Standards</u>. All structures shall have the option of being constructed with either a pitched (minimum of a 6:12 roof pitch), parapet, or mansard roof system as long as the roof system is enclosed on all sides. Metal roofs with lapped seam construction, bituminous built-up roofs, and/or flat membrane-type roofs that are visible from adjacent properties or public right-of-way shall be prohibited. Projecting elements and parapets that are visible from adjacent properties or public right-of-way shall be finished on the interior side using the same materials as the exterior facing wall.
- (B) Maximum Building Height.
 - (1) <u>Setback Exceptions for Building Height in Commercial Districts</u>. All structures shall conform to the height requirements specified for the zoning district of the subject property as stipulated by <u>Subsection 07.03</u>, <u>Non-Residential District Development Standards</u>; however, the following features may be constructed 12-feet higher than the maximum height requirement if they [1] are not more than 33% of the total roof area, and [2] are setback from the edge of the roof a minimum of two (2) feet for every one (1) foot that the feature extends above the surface of the roof:
 - (a) Chimneys, Church Spires, Elevator Shafts, and similar appendages not intended as places of occupancy and/or storage.
 - (b) Flag Poles.
 - (c) Solar Collectors and/or Similar Equipment, Fixtures, and Devices.
- (C) Building Articulation.
 - (1) <u>Primary Building Façades</u>. A primary building façade is any building façade that has a primary entryway for a business or that has an adjacency to a public right-of-way, open space/green space, public/private park, and/or a residential zoning district or residentially used property. All commercial buildings shall meet the standards for articulation on primary building façades as depicted in <u>Figure 7</u>.
 - (2) <u>Secondary Building Façade</u>. A secondary building façade is any building façade that does not have a primary entryway or an adjacency to a public right-of-way, open space/green space, public/private park, and/or a residential zoning district or residentially used property. All commercial buildings shall meet the standards for articulation on secondary building façades as depicted in <u>Figure 7</u>.
- (D) <u>Open Space Guidelines</u>. Commercial land uses should be designed to be integrated with adjacent land uses, as opposed to separating land uses using physical barriers or screening walls (unless necessary). This should be achieved by making commercial developments pedestrian-oriented and easily accessible to adjacent developments through the use of natural buffers, open space and trails. This involves creating trails that connect commercial and residential developments, using landscape buffers that incorporate berms and landscaping to separate residential and non-residential land uses, and utilizing building design to create compatibility with surrounding land uses.
- (E) Commercial Buildings 25,000 SF or Greater.

- (1) <u>Applicability</u>. These criteria shall apply to new retail/commercial building construction in all commercial zoning districts. This criterion shall not be applied to the use, re-use, modification or consolidation of existing retail and/or commercial space developed on or before April 2, 2001, or to the expansion of retail space in existence on or before April 2, 2001, that is being expanded by less than ten (10) percent of the existing floor area.
- (2) <u>Loading Docks</u>. Loading docks shall not be oriented towards a residential zoning district or residentially used property. Where loading areas are located parallel to a residential zoning district or residentially used property, they must be screened by an architecturally integrated masonry screening wall that is a minimum 14-foot in height and that runs the entire length of the loading space. As an alternative, the Planning and Zoning Commission may approve the use of a berm in conjunction with landscape screening, of Article 08, Landscape and Fence <u>Standards</u>, if it is determined that this screening method will [1] provide a suitable substitute to a masonry wall, and [2] if the screening method will completely screen the proposed loading docks.
- (3) <u>On-Site Circulation Guidelines</u>.
 - (a) On-site circulation standards should try to minimize the conflict between pedestrians and vehicles by placing driveways and service areas in locations that reduce the chance of interrupting on-site vehicle movement.
 - (b) Buildings should be placed in a manner that screens the drive-through lane and creates pedestrian pathways and spaces.
 - (c) In order to maintain on-site circulation, each drive-through lane is to be separate from pump islands and from routes necessary for entering and exiting the property.
- (4) <u>Residential Adjacency Standards</u>. Where the property immediately abuts a residential zoning district or residentially used property -- unless separated by an M4D (major collector, four [4] lane, divided roadway) or larger thoroughfare -- a minimum 25-foot wide landscaped buffer must be installed for buildings with a building footprint of 25,000 SF to 49,999 SF in area, a minimum of a 50-foot wide landscaped buffer for buildings with a building footprint of 50,000 SF or greater. This shall be in place of the buffer required by <u>Subsection 5.02</u>, <u>Landscape Screening</u>, of Article 08, <u>Landscape and Fence Standards</u>. The landscaped buffer must include a combination of berm and evergreen shrubs in addition to the requirements of <u>Subsection 5.02</u>, <u>Landscape Screening</u>, of Article 08, <u>Landscape and Fence Standards</u>. Planting may be grouped if approved by the Planning and Zoning Commission.
- (5) <u>Outside Storage</u>. Open storage areas shall be connected to the building and screened with a wall that is constructed of the same building materials as the remainder of the primary structure.
- (6) <u>Adaptive Reuse Standards</u>. For those buildings over 80,000 SF in area, the applicant must demonstrate that the building can be subdivided in a reasonable manner by submitting a plan

indicating potential entrances and exits and loading areas for multiple tenants. This plan will need to be submitted at the time of site plan.

(F) <u>Exceptions</u>. The Planning and Zoning Commission may consider exceptions to the General Commercial District Standards pending a recommendation from the Architectural Review Board (ARB), and in accordance with <u>Section 9.01</u>, <u>Exceptions to the General Standards</u>, of Article 11, <u>Development Applications and Review</u> <u>Procedures</u>.

SUBSECTION 04.02: RESIDENTIAL-OFFICE (RO) DISTRICT

- (A) <u>Purpose</u>. The Residential-Office (RO) District is a zoning district intended to recognize the existence of older residential areas of the City, where larger houses have been or can be converted from single-family and multi-family residences to low-intensity office uses in order to extend the economic life of these structures, and to allow the owners to justify the expenditures for repairs and modernization. The intent of this district is to allow for low intensity office services and limited retail businesses to residents in adjacent neighborhoods. The Residential-Office (RO) District shall have principle access to major or secondary thoroughfares, and may serve as an area of transition between residential and high-intensity, non-residential uses or busy arterial thoroughfares.
- (B) <u>Permitted Uses</u>. All land uses permitted within the Residential-Office (RO) District are outlined in <u>Section 01, Land Use Schedule, of</u> <u>Article 04, Permissible Uses</u>.
- (C) <u>Area Requirements</u>. All development within a Residential-Office (RO) District shall conform to <u>Subsection 04.01</u>, <u>General</u> <u>Commercial District Standards</u>, and the related standards listed within <u>Subsection 07.03</u>, <u>Non-Residential District Development</u> <u>Standards</u>.

SUBSECTION 04.03: NEIGHBORHOOD SERVICES (NS) DISTRICT

- (A) Purpose. The Neighborhood Services (NS) District is a zoning district intended to provide limited retail land uses near neighborhoods for the purpose of supplying the day-to-day retail and personal service needs of residents. The Neighborhood Services (NS) District is typically located at limited corner locations on arterials in existing developments, and is intended to serve small service areas. The average site is from one-half (1/2) acre to a maximum of two (2) acres. Since these sites are typically small and surrounded by residential development they can appear to be spot zones; however, the Comprehensive Plan acknowledges the need to create neighborhood units, which involve the need for limited retail and service uses in close proximity to neighborhoods. These convenience centers should be constructed to a residential scale, and be visually and dimensionally compatible to adjacent residential developments. The Neighborhood Services (NS) District should not contain uses that create excessive amounts of traffic, noise, litter or that would not be conducive to residential adjacency. Due to the residential adjacency of this zoning district, increased landscaping and buffering requirements are necessary.
- (B) <u>Permitted Uses</u>. All land uses permitted within the Neighborhood Services (NS) District are outlined in <u>Section 01, Land Use</u> <u>Schedule</u>, of Article 04, Permissible Uses.

(C) <u>Area Requirements</u>. All development within a Neighborhood Services (NS) District shall conform to <u>Subsection 04.01</u>, <u>General</u> <u>Commercial District Standards</u>, and the related standards listed within <u>Subsection 07.03</u>, <u>Non-Residential District Development</u> <u>Standards</u>.

SUBSECTION 04.04: GENERAL RETAIL (GR) DISTRICT

- (A) Purpose. The General Retail (GR) District is a zoning district intended to provide limited retail and service uses for one (1) or more neighborhoods. The land uses specified in this district include most types of retail and office activity, and are typically located on/at the intersections of major thoroughfares. This district does not include strip commercial/retail centers, large shopping centers, wholesaling operations, lumberyards, contractor yards, and/or warehouses with high volumes of commercial truck traffic. The General Retail (GR) District is not a major commercial/retail district, and should try to avoid intensive commercial land uses that carry large volumes of retail traffic. The noise, traffic, litter, late night hours, and other influences that could be harmful to residential areas require adequate buffering and screening from residential areas. Traffic from land uses in this district should not pass through residential areas, except on arterial or major collectors. There are restrictions on access to prevent traffic congestion or an adverse effect on major thoroughfares adjacent to residential areas. Areas should not be zoned General Retail (GR) District unless they are located on or close to an arterial or major collector that is capable of carrying increased traffic. Since the General Retail (GR) District will be located close to residential areas, the development standards are stringent and require high standards of development similar to the Residential-Office (RO) and Neighborhood Services (NS) Districts.
- (B) <u>Permitted Uses</u>. All land uses permitted within the General Retail (GR) District are outlined in <u>Section 01</u>, <u>Land Use Schedule</u>, of <u>Article 04</u>, <u>Permissible Uses</u>.
- (C) <u>Area Requirements</u>. All development within a General Retail (GR) District shall conform to <u>Subsection 04.01</u>, <u>General Commercial</u> <u>District Standards</u>, and the related standards listed within <u>Subsection 07.03</u>, <u>Non-Residential District Development</u> <u>Standards</u>.

SUBSECTION 04.05: COMMERCIAL (C) DISTRICT

(A) Purpose. The Commercial (C) District is the proper zoning classification for most types of commercial development (e.g. larger shopping centers at major intersections, commercial strips along arterial roadways, etc.). The land uses specified for the Commercial (C) District include most types of office and retail activity with some special provisions for wholesale land uses. This district mostly excludes land uses that are not compatible with retail shopping (e.g. lumberyards, contractor yards, warehousing, or other land uses with high volumes of truck traffic and low volumes of retail traffic). The noise, traffic, litter, late night hours, and other influences that could be harmful to neighborhoods require adequate buffering and mitigating factors when locating adjacent to residential areas. Areas should not be zoned to Commercial (C) District unless they are located on or close to an arterial or major collector that is capable of carrying the additional traffic generated by land uses in this district. In addition, these areas may require increased water,

CITY OF ROCKWALL | UNIFIED DEVELOPMENT CODE

- fire protection, wastewater and drainage capacity. The Commercial (C) District is a general business zone, and is intended to service most commercial land uses, with the exception of land uses that would fall into the Heavy Commercial (HC) District. Since the Commercial (C) District is general in nature, the development standards are less stringent and do not require as high of standards of development as the Residential-Office (RO), Neighborhood Services (NS) and General Retail (GR) Districts.
- (B) <u>Permitted Uses</u>. All land uses permitted within the Commercial (C) District are outlined in <u>Section 01, Land Use Schedule, of Article 04,</u> <u>Permissible Uses</u>.
- (C) <u>Area Requirements</u>. All development within a Commercial (C) District shall conform to <u>Subsection 04.01</u>, <u>General Commercial</u> <u>District Standards</u>, and the related standards listed within <u>Subsection 07.03</u>, <u>Non-Residential District Development</u> <u>Standards</u>.
- (D) Special District Requirements.
 - (1) <u>Business Operations and Storage</u>. All business operations including storage shall be conducted within a completely enclosed building unless specifically authorized for the use as stipulated in <u>Section 01, Land Use Schedule</u>, of Article 04, <u>Permissible Uses</u>. This excludes off-street parking and loading, incidental display of retail items for sale, retail outlets where gasoline products are sold and drive-in businesses.

SUBSECTION 04.06: HEAVY COMMERCIAL (HC) DISTRICT

- Purpose. The Heavy Commercial (HC) District is the proper zoning (A) classification for commercial establishments that may involve uses that would not be suitable in the other commercial zoning districts. Included in this district are commercial uses that involve large volumes of commercial truck traffic, outside operations, outside storage of materials and equipment, excessive noise from heavy service operations, and/or any other possibly adverse operations. The Heavy Commercial (HC) District is commercial in nature, but has some aspects that are similar to industrial land uses. The zoning district allows noise, traffic, litter, late night hours, outside storage of materials and equipment, and other influences that could be harmful if directly adjacent to residential areas, and will require adequate buffering and other mitigating factors if such an adjacency exists. Areas should not be zoned to Heavy Commercial (HC) District unless they are located on or close to an arterial that is capable of carrying large volumes of commercial truck traffic. Businesses locating in the Heavy Commercial (HC) District should work with the City to ensure that water, wastewater, and drainage capacity is adequate before locating on a particular property, and that streets in and adjacent to this district are of a size and strength to accommodate commercial truck traffic.
- (B) <u>Permitted Uses</u>. All land uses permitted within the Heavy Commercial (HC) District are outlined in <u>Section 01, Land Use</u> <u>Schedule</u>, of Article 04, Permissible Uses.
- (C) <u>Area Requirements</u>. All development within a Commercial (C) District shall conform to <u>Subsection 04.01</u>, <u>General Commercial</u> <u>District Standards</u>, and the related standards listed within <u>Subsection 07.03</u>, <u>Non-Residential District Development</u> <u>Standards</u>.

- (D) Special District Requirements.
 - (1) Outside Storage.
 - (a) All outside storage shall be placed behind the front facade of the main structure. This does not apply to uses that allow incidental display, in which case only the amount of goods necessary for display purposes shall be exempt from this requirement.
 - (b) All outside storage shall be screened from streets and public areas in accordance with the requirements of <u>Subsection 01.05</u>, <u>Screening Standards</u>.

SUBSECTION 04.07: DOWNTOWN (DT) DISTRICT

- (A) Purpose, Goals and Intent.
 - <u>Purpose</u>. The purpose of the Downtown District is to implement the adopted recommendations of the comprehensive plan and Downtown Plan by encouraging new development and redevelopment in the Downtown area.

The goals of this zoning district are:

- (a) To make the downtown area a sustainable "Great Place" within the region that will attract high quality investment and reinvestment over time.
- (b) To capitalize on the existing historic character of the downtown and provide Rockwall with a thriving downtown center.
- (c) To provide development and land use flexibility within the framework of a form-based development zoning district.
- (d) To provide a mix of residential, retail and office uses in a pedestrian-friendly environment.

The intent of this zoning district is:

- (a) To provide a comfortable and attractive environment for pedestrians which include such things as buildings framing public space, street trees, lighting and awnings that will attract pedestrians.
- (b) To construct continuous building frontage along block faces except where it is desirable to provide for pedestrian and auto pass-throughs to parking at mid-block.
- (c) To provide shared and consolidated parking both onstreet and in the center of blocks that will benefit the entire district.
- (d) To contribute to the definition and use of public sidewalks, parks and plazas.
- (e) To design and build an infrastructure of buildings to accommodate a range of uses over time without the need to destroy older buildings and rebuild them for each successive use.
- (f) To design streets and buildings which will contribute to creating a safe environment.
- (B) Definitions.

- (1) <u>*Purpose.*</u> For the purposes of this section, the following definitions shall apply.
 - (a) <u>Primary Building Facade</u>. Any facade that faces a public street or open space.
 - (b) <u>Downtown District Engineering and Landscape</u> <u>Standards</u>. Any approved city standards which govern such items as street, streetscape, drainage, signage and other public improvements in the Downtown (DT) District.
 - (c) <u>Primary Entry</u>. The main entry to a building on a block face. There must be at least one (1) main building entry for each ground floor use, tenant or lobby on each block face which contains the use or tenant. Any additional building entries may be considered a secondary entry.
 - (d) <u>Feature Buildings</u>. Buildings which are located on axis with a terminating street or open space, or at the intersection of streets. Such buildings shall incorporate architectural features which address height and articulation that emphasize the importance of such a location.
 - (e) <u>*Historic Core.*</u> See the regulating plan for historic core boundaries which is on file in the City secretary's office.
 - (f) <u>Long-Term Parking</u>. Customer or tenant parking which is intended for the primary use of vehicles parked for a duration of more than two hours and neither priced nor managed to encourage turnover.
 - (g) <u>Reserved Parking</u>. Parking which is assigned or reserved for tenants or visitors of a building or business.
 - (h) <u>Shared Parking</u>. Parking which is shared by tenants, visitors and the public. Hours of availability may be further defined in cooperation with the City.
 - (i) <u>Short-Term Parking</u>. Customer or tenant parking which is intended to serve commercial businesses or residential uses that has a regular turnover of two hours or less.
 - (j) <u>Regulating Plan</u>. The plan approved by the City which applies the Downtown District and which identifies certain subdistricts and the location of required retail at grade, among other items.
 - (k) <u>Stoop</u>. A structure that is located approximately at the level of the first floor of the structure and intended to provide access to a residential unit.
 - (I) <u>Story</u>. That portion of a building, other than a basement, included between the surface of any floor and the surface of the floor next above it, or if there is no floor above it, then the space between the floor and the ceiling above the floor of such story. This includes any mezzanine or loft which may comprise only a portion of a full floor plate.
 - (m) <u>Major Waiver to Design Standards</u>. A significant change to both the standards and intent of this zoning district, and involves Planning and Zoning Commission and City Council approval.

- (n) <u>Minor Waiver to Design Standards</u>. A minor change to the standards, but not the intent, of this zoning district and involves staff approval.
- (C) General District Standards.
 - (1) <u>Regulating Plan.</u>
 - (a) <u>Authority.</u> A regulating plan is the coding key for application of this district's provisions to properties, and shall be considered part of this zoning district. It may establish such things as:
 - (1) Major street types within the district;
 - (a) Sub-district areas;
 - (b) Required at-grade retail construction;
 - (c) Public open space and plazas; and
 - (d) Regional hike and bike corridors.
 - (b) Zoning of Property.
 - <u>Downtown Development Plan Required.</u> An approved downtown development plan which is consistent with this Unified Development Code (UDC) and the regulating plan shall be required prior to issuance of any building permit.
 - (2) <u>Nonconformity</u>. Uses which are legal and conforming at the time of rezoning to the Downtown District shall continue as legal conforming uses under their current standards until those uses are deemed abandoned. For example:
 - (a) They have been replaced with a conforming use;
 - (b) Such building or structure is or hereafter becomes vacant and remains unoccupied or out of use for a continuous period of six months, or the special equipment and furnishings peculiar to the nonconforming use have been removed from the premises and have not been replaced within such six-month period; or
 - (c) The intention of the owner to permanently discontinue the use is apparent.
 - (2) <u>Waivers of Design Standards.</u> In order to provide flexibility and create high quality projects, standards in the Downtown District may receive a waiver from City staff, the Planning and Zoning Commission, and/or the City Council. (See subsection VIII.B, Waivers, below, for applicability, processes and procedures.)
 - (a) Minor waivers are limited to the following:
 - (1) Depth or height of required retail space.
 - (2) Requirement to line a parking garage with buildings.
 - (3) Requirement for continuous building frontage.
 - (4) Establishment of build-to line.
 - (5) Encroachment into the build-to line.
 - (6) Residential landscape requirement.

ARTICLE 05 | DISTRICT DEVELOPMENT STANDARDS

- (7) Increased building height for "feature" buildings.
- (8) Design of buildings without tri-partite architecture.
- (9) Required frequency of building entries along a street edge.
- (10) Window detailing.
- (11) Exterior building materials.
- (12) Exterior building color.
- (13) Retail at grade design standards.
- (14) Balcony and patio railing.
- (15) Landscape standards.
- (16) Location of bicycle parking.
- (b) Major waivers may include, but are not limited to, the following:
 - (1) Required retail construction.
 - (2) Building height for non-feature buildings.
 - (3) Exceeding the maximum leasable retail area.
 - (4) Required setback of the fourth floor and above.
 - (5) Residential at grade design standards.
 - (6) Parking requirements.
 - (7) Parking garage design standards.
- (3) Function/Land Use.
 - (a) Land Use.
 - Retail, personal service, residential and office uses shall be allowed throughout the district. For a specific list of permitted uses, see <u>Article 04</u>, <u>Permissible</u> <u>Uses</u>, of the Unified Development Code (UDC).
 - (2) Where *Required Retail Construction* is designated on the regulating plan, the ground floor adjacent to the street shall be constructed to retail building standards for a depth of at least 50-feet, however, a smaller depth may be allowed if the retail is serving as a *liner* use which is masking a parking garage by minor waiver.
 - (3) All access drives shall require a minor waiver.
- (4) <u>Block Face.</u> It is intended that building walls should be continuous along block faces to create a strong edge to the street and contribute to creating an attractive and active pedestrian environment. Contributing to that goal, however, is to allow some limited variation and opportunities for outside dining, pocket parks and special building entry features.
 - (a) <u>Block Length</u>. The length of new blocks should not be less than 200-feet, nor more than 600-feet.
 - (b) <u>Block Faces</u>. Block faces shall contain continuous building frontage with the exception of a mid-block access to parking which is no greater than 34-feet in width and 16-feet in height.

Continuous Building Frontage will be considered to be met if the primary building facade is located within five feet of the build-to line requirement. However, administrative approval of a minor waiver will permit up to 15% of the building frontage to be up to 15 feet behind the build-to line provided that it results in an attractive outdoor dining area, building entry feature or other amenity which contributes to the streetscape. A greater increase shall require approval of a major waiver.

- (c) <u>Façades</u>. Façades shall generally be built parallel to the street frontage, except at street intersections, where a corner facade containing a primary building entrance may be curved or angled toward an intersection.
- (d) Build-To-Lines (i.e. Setbacks).
 - (1) Build-to lines shall be measured from the planned street back-of-curb, as established on the approved regulating plan for the district and the standards in the Unified Development Code (UDC) [see Table 1, 2 & 3 for Downtown District Standards below], or the City's approved Master Thoroughfare Plan. The entire area between the back-of-curb and the primary building facade shall be dedicated as public right-of-way or have a public easement placed upon it.
 - (2) Awnings may encroach above the public sidewalk without limit, provided they leave a minimum clearance of 7.5-feet above the sidewalk, and are set back a minimum of 18-inches from the back of curb and will not impede street tree growth.

FIGURE 8: EXAMPLE OF A BUILD-TO-LINE

- BACK OF CURB
- 2: PEDESTRIAN WAY/SIDEWALK
- S: BUILD-TO-LINE



CITY OF ROCKWALL | UNIFIED DEVELOPMENT CODE

- (a) Streetscape standards shall be established by the City for sidewalk paving, street trees, tree grates, lighting fixtures, trash receptacles and benches for both residential and nonresidential ground-level frontages.
- (b) Non-residential ground floor frontages shall not be required to provide additional landscaping beyond that required in the Downtown District engineering and landscape standards.
- (c) Residential ground floor frontages shall be required to landscape a minimum of five feet between the edge of sidewalk and the primary building facade, excluding access to sidewalks, stairs, stoops, porches and patios. This area may be landscaped with ground cover, low shrubs, ornamental trees and street trees. In addition, street tree wells may also be landscaped. Landscaping for tree wells is limited to ground cover and low shrubs.

TABLE 1: DOWNTOWN DISTRICT STANDARDS FOR BUILDING HEIGHT

	BLOCKS FACING			
	BLOCKS FACING	SINGLE-FAMILY	ALL OTHER	
BUILDING HEIGHT (1) & (3)	THE SQUARE	ZONING	BLOCKS	
MAXIMUM # OF STORIES	4	2 (1)	4	
MINIMUM # OF STORIES	2	2	2	

TABLE 2: DOWNTOWN DISTRICT STANDARDS FOR BUILD-TO-LINE

BUILD-TO LINE (2)	BLOCKS FACING THE SQUARE	BLOCKS FACING SINGLE-FAMILY ZONING	ALL OTHER BLOCKS
GOLIAD STREET AND ALAMO STREET ⁽⁴⁾	20-Feet	20-Feet	18-Feet
RUSK, WASHINGTON AND DENNISON ⁽⁵⁾	20-Feet	20-Feet	24-Feet
ALL OTHER ROADS	18-Feet	18-Feet	18-Feet

TABLE 3: DOWNTOWN DISTRICT STANDARDS FOR PEDESTRIAN ACCESS

		BLOCKS FACING	
PEDESTRIAN WALKWAY	BLOCKS FACING	SINGLE-FAMILY	ALL OTHER
WIDTH	THE SQUARE	ZONING	BLOCKS
NON-RESIDENTIAL	10-Feet	10-Feet	10-Feet (5)
RESIDENTIAL (6)	6-Feet	6-Feet	6-Feet

NOTES:

- (1): MAXIMUM OF TWO (2) STORIES WHEN THE BUILDING IS WITHIN 200-FEET OF SINGLE-FAMILY ZONED PROPERTY.
- (2): BUILD-TO-LINES ARE MEASURED FROM THE BACK OF CURB OF THE PLANNED STREET AS SET OUT IN THE APPROVED REGULATING PLAN FOR THE DISTRICT. THE SETBACK RANGE IS ESTABLISHED FOR THE BLOCK FACE. [SEE <u>SUBSECTION 04.07(C)(4)</u>, BLOCK FACE].
- (3): INCREASED HEIGHT FOR FEATURE BUILDINGS MAY BE APPROVED AS PART OF SITE PLAN APPROVAL BY MINOR WAIVER. ADDITIONAL HEIGHT FOR OTHER BUILDINGS SHALL BE CONSIDERED A MAJOR WAIVER.
- (4): EXCEPT ALONG GOLIAD STREET BETWEEN WASHINGTON STREET AND KAUFMAN STREET, WHERE EXISTING BUILDING LINES WILL BE ENFORCED.
 (5): SIDEWALK TABLES MAY BE ALLOWED BY THE CITY IN RETAIL AREAS.
- (6): EXCEPT RUSK STREET BETWEEN ST. AUGUSTINE STREET AND ALAMO STREET WHERE EXISTING HISTORIC BUILDING LINES WILL BE ENFORCED.

- (D) <u>Buildings.</u>
 - <u>Intent</u>. It is the intent of this zoning district to create an attractive and active village style district and the size, disposition, function, and design of buildings, play an important role in achieving that goal.
 - (a) Buildings should directly contribute to the attractiveness, safety and function of the street and other public areas.
 - (b) Buildings that accommodate retail at grade should feature the retail activity over the building's architecture.
 - (c) Buildings should be constructed in a manner, and with materials, that are highly durable and will continue to endure and be attractive over a long time, especially adjacent to public and pedestrian areas.
 - (d) It is intended by this zoning district to encourage a variety of building and design solutions in response to the standards and regulations outlined herein.

(2) Building Standards.

- (a) Building Form.
 - The maximum retail area allowed for a single user shall be 40,000 square feet. Any lease which exceeds this size shall require approval of a major waiver.
 - (2) All buildings shall be designed and constructed in tripartite architecture so that they have a distinct base, middle and top.

FIGURE 9: EXAMPLE OF TRI-PARTITE ARCHITECTURE



1: TOP; 2: MIDDLE; 3: BASE

(3) Buildings which are located on axis with a terminating street or at the intersection of streets shall be considered a feature building. Such buildings shall be designed with features which take advantage of that location, such as an accentuated entry and a unique building articulation which is offset from the front wall planes and goes above the main building eave or parapet line.

- (b) Architectural Features.
 - (1) Buildings which are greater than three (3) stories in height must be set back at the fourth floor at least eight feet behind the building face of the first three floors along street frontages. Any change to this standard shall be considered a major waiver.

FIGURE 10: 4TH FLOOR SETBACK REQUIREMENT



- (2) Windows shall have at least a four (4) inch reveal and except for retail at grade, shall be vertical in proportion.
- (3) No glass curtain wall shall be permitted except by approval of major waiver.
- (4) Each building and separate lease space at grade along the street edge shall have a functioning primary entry from the sidewalk. Such entries must be inset from the front building plane by at least five feet. Secondary entries may be set back as little as three feet. Functioning entries must be located no greater than 30-feet apart. Corner entries may count as a primary entry for both intersecting street frontages.
- (5) Architectural elements of the primary building facade may encroach beyond the build-to line by up to five feet provided that pedestrian flow will not be significantly impeded, with a minor waiver. These elements may include stoops, porches, bay windows, eaves, planters and light wells for a below grade floor. Balconies, canopies and awnings are not limited in their encroachment, provided that they do not substantially interfere with pedestrian movement and street tree growth. This does not apply to the historic core.
- (c) <u>External Facade Materials</u>. The following shall apply to all exterior walls of buildings and parking structures which

CITY OF ROCKWALL | UNIFIED DEVELOPMENT CODE

are clearly visible from a public street, walkway or open space:

- Ground floor exterior walls, excluding windows, doors, and other openings, shall be constructed of 100% brick, natural or cast stone on the exterior facade.
- (2) Overall, a minimum of 85% of exterior walls which face on a street right-of-way, plaza or open space, excluding windows, doors, and other openings, shall be constructed of brick, natural or cast stone. Where such a wall turns a corner, the surface materials shall continue around the corner a minimum of eight feet.
- (3) The remainder may be constructed of noncombustible materials including exterior stucco and class PB exterior insulating and finishing systems (EIFS). Stucco and EIFS shall be used only for walls, architectural features, and embellishments not subject to pedestrian contact. On wholly residential structures, cementitious fiberboard may be used for up to ten (10) percent of the facade provided it is above the ground floor.
- (4) Unpainted metal, or metal subject to ordinary rusting shall not be used as a building material. Factory finished metal elements as well as metals that develop an attractive oxidized finish, such as copper, galvanized metal, stainless steel or weathering steel, may be used as architectural accents by minor waiver approval.
- (5) Windows and glazing shall be a minimum of 30% up to a maximum of 70% of each building elevation. [See <u>Subsection (D)(2)(f), Non-Residential at Grade,</u> below for special requirements for retail at grade].
- (6) A variation of up to 15% of the standards above, and the material type may be approved by administrative approval of a minor waiver, provided that the change will result in an improved architectural design without degrading the quality of public areas or increasing the need for maintenance.
- (d) <u>Color.</u>
 - (1) The dominant color of all buildings (including above grade parking structures shall be muted shades of warm gray, red, green, beige and/or brown. Black, gold and stark white shall not be used except as an accent color. There are no restrictions on accent colors which comprise less than one (1) percent of the building face, except that florescent colors are prohibited.
 - (2) Roof colors shall be a shade of cool gray, warm gray, brown or red.
- (e) Residential at Grade.
 - All buildings which are constructed for residential units at grade shall include a primary front door entrance into the unit which may be accessed from

the sidewalk. Any change to this standard shall be considered a major waiver.

- (2) The entry shall be located a minimum of two (2) feet above the sidewalk elevation and include a minimum 24-square-foot stoop. Any change to this standard shall be considered a major waiver.
- (3) Units must also include windows which provide residents a view of the street and sidewalk area. Any change to this standard shall be considered a major waiver.
- (4) Lobbies to upper stories may be located at grade level.
- (5) Balcony and patio railings and fences shall be constructed of wrought iron or metal. Wood fences and railings and chain-link fencing are prohibited. Masonry columns may be used on patios provided that they are used as accents.

FIGURE 11: EXAMPLE OF RESIDENTIAL AT GRADE



- 1: RESIDENTIAL LANDSCAPE/PATIO SETBACK;
- 2: CLEAR SIDEWALK
- 3: TREE, LIGHTING AND BIKE RACK ZONE
- ONE (1) FOOT DISMOUNT STRIP
- **(5**: ELEVATED PRIVATE PATIO
 - (f) Non-Residential at Grade.
 - The ground floor entry must be located at the approximate elevation of the adjacent sidewalk.
 - (2) Retail uses adjacent to the sidewalk at grade shall:
 - (a) Be constructed to meet fire code separation from any other uses constructed above;
 - (b) Have a minimum clear height of 16-feet between finished floor and the bottom of the structure above. Mezzanines within the retail space shall be allowed per building code;
 - (c) Have a canopy which extends at least six feet over the sidewalk for at least 75% of the frontage on any portion of a building located on

the north, east or west side of a street and public sidewalk; and

- (d) Have clear glass windows for at least 60%, but no greater than 80%, of the ground floor facade.
- (e) No outdoor storage is permitted. Outdoor retail display or sales shall require a permit from the City.

FIGURE 12: EXAMPLE OF RESIDENTIAL AT GRADE



- (): SIDEWALK WITH POSSIBLE OUTDOOR SEATING AND DINING
- 2: TREE, LIGHTING AND BIKE RACK ZONE
- (1) FOOT DISMOUNT STRIP
- (D) Parking.
 - (1) Automobile Parking.
 - (a) <u>Intent</u>. The following is the intent of the City's parking policies and the Downtown Zoning District:
 - Support the creation of shared parking in order to enable visitors to park once at a convenient location and to access a variety of commercial enterprises in a pedestrian-friendly environment.
 - (2) Manage parking so that it is convenient and efficient, and supports an active and vibrant retail environment.
 - (3) Ensure visibility and ease of access to parking.
 - (4) Maximize on-street parking.
 - (5) Provide flexibility for changes in land uses which have different parking requirements within the district.
 - (6) Provide flexibility for the redevelopment of small sites.
 - (7) Design parking structures so that they do not dominate the public environment by lining the edge of structures with residential or commercial uses.
 - (8) Avoid diffused, inefficient single-purpose reserved parking.
 - (9) Avoid adverse parking impacts on residential neighborhoods.

ARTICLE 05 | DISTRICT DEVELOPMENT STANDARDS

- (b) <u>Parking Requirements</u>. Off-street and on-street facilities shall be provided as required in <u>Article 06</u>, <u>Parking and</u> <u>Loading</u>, of the Unified Development Code (UDC).
 - (1) Parking Reductions.
 - (a) Properties in the historic core shall receive a credit for the number of parking spaces which would normally be required for retail use on the ground floor of any existing or new structure. To achieve this credit, however, retail or restaurant use must be located on the ground floor.
 - (b) In the remainder of the district, on-street parking which is directly in front of the development site may be counted toward the parking requirement for the development.
 - (2) <u>Achieving Automobile Parking</u>.
 - (a) Parking requirements may be met on-site, curbside, by lease from the City or its designated authority or by payment of cash-in-lieu of parking to the City or its designated authority.
 - (b) Due to the limited land area within the historic core and the need to provide off-site parking, development shall be eligible to receive a reduction in the cost for the payment to the City for the required cash fee or the lease payments. The amount and the terms of the reduction shall be determined by the City manager or his designee by individual agreements.
 - (c) The City manager or designee shall annually establish the following:
 - The leasing rates for city-provided parking spaces as a result of the need to provide such spaces for new development; and
 - (2) The cost of construction of a parking space in a parking structure for the purposes of establishing cash-in-lieu payments.
 - (3) <u>Parking Location</u>. All off-street parking shall be located behind buildings which face on a street or public open space. Any change to this standard shall be considered a major waiver.
 - (4) <u>At-Grade Parking</u>. Any at-grade parking lots fronting roadways which may be approved shall be set back not less than ten feet from the right-of-way line of such roadways, and screened from view as outlined in <u>Subsection (F), Landscaping Requirements</u>.
 - (5) <u>Parking Garages</u>. Parking garages that have frontage on public streets shall comply with all setback and build-to standards as established in *Tables 1, 2 & 3, Downtown District Standards*, and <u>Subsection (D)(2)(c), External Facade Materials</u>. However:
 - (a) Parking garages which are adjacent to a street shall be set back a minimum of 50-feet and lined

with buildings containing any permitted use but parking.

- (b) All parking garages shall be constructed with flat parking decks for ease in re-use of all or portions of the structure when parking demand wanes, unless otherwise approved by major waiver.
- (c) Off-street below grade parking is permitted to the lot lines, but must be designed to allow for utilities and planting of landscape as defined in <u>Subsection (F), Landscaping Requirements.</u>
- (6) Shared Parking.
 - (a) Uses may join in establishing shared parking areas if it can be demonstrated that the parking for two (2) or more specific uses occurs at alternating time periods. Required parking shall be determined based on parking demand for the peak parking period, as determined by a parking analysis study approved by the Director of Planning and Zoning.
 - (b) Shared parking shall be clearly designated with signs and markings.
- (2) <u>Bicycle Parking</u>.
 - (a) <u>Goals</u>. Bicycle parking is required in order to encourage the use of bicycles by providing safe and convenient places to park bicycles.
 - (b) Required bicycle parking. Bicycle parking shall be provided based on at least one (1) space for each ten automobile parking spaces required as part of the base parking requirements above.
 - (c) Bicycle Parking Standards.
 - (1) Location.
 - (a) Required bicycle parking must be located within 50 feet of an entrance to the building. With approval of a minor waiver, bicycle parking may be located in the public right-of-way.
 - (b) Bicycle parking may be provided within a building, but the location must be easily accessible to bicycles.
 - (2) <u>Covered Spaces</u>. If covered spaces for motor vehicles are provided on-site, then 50% of the bicycle parking shall also be covered, unless otherwise approved by minor waiver.
 - (3) <u>Signs</u>. If the bicycle parking is not visible from the street, then a sign must be posted indicating the location of the bicycle parking facilities.
 - (4) <u>Rack Types and Required Areas</u>. Bicycle racks and the area required for parking and maneuvering must meet the Downtown District engineering and landscape standards or be approved by minor waiver

(see below). Bicycle lockers may also be allowed as part of meeting the bicycle parking requirement, but must be approved as to type and location.

- (d) Standards for Bicycle Rack Types and Dimensions.
 - (1) Rack Type.
 - (a) Bicycle rack types and standards shall be approved by the City.
 - (b) Parking Space Dimensions.
 - Bicycle parking spaces must be at least six feet long and two feet wide, and in covered situations, the overhead clearance must be at least seven feet.
 - (2) An aisle for bicycle maneuvering must be provided and maintained beside or between each row of bicycle parking. This aisle must be at least five feet wide.
 - (3) Each required bicycle parking space must be accessible without moving another bicycle.
 - (4) Areas set aside for bicycle parking must be clearly marked and reserved for bicycle parking only.
- (E) Streetscape, Lighting and Mechanical.
 - (1) Intent.
 - (a) It is the intent of this zoning district to provide a level and consistency of lighting that supports pedestrian activity and promotes safety.
 - (b) The entire district shall utilize the basic fixtures and furnishings in the public areas as may be approved by the City for this district.
 - (c) Mechanical equipment shall not be clearly visible from the street or other public area.
 - (2) <u>Standards</u>.
 - (a) For streetscape and lighting specifications, see the <u>Subsection (H)</u>, *Downtown District Engineering and Landscape Standards*.
 - (b) Lighting elements shall be incandescent, metal Halide, or halogen only. No HID or fluorescent lights (except fluorescent bulbs that screw into standard socket fixtures) may be used on the exterior of buildings.
 - (c) All lighting shall be focused downward or narrowly focused on its intended target such as signing, parking and pedestrian walkways. No lighting source from a commercial activity shall be visible by a residential unit.
 - (d) Mechanical and electrical equipment, transformers, meters, garbage containers and loading areas shall be located and screened so that they are not visible from the street or other public area.

- (1) Mechanical equipment shall be screened from view from all public roadways and located to minimize noise intrusion to adjacent properties. The required screening must be composed of the same exterior materials as the buildings on the lot, or through the use of masonry walls, ornamental fence (80% opaque), evergreen landscape material, or combination thereof.
- (2) All roof-mounted mechanical elements must be screened from view from the public right-of-way and neighboring properties. Screening must be architecturally compatible with the building design.
- (3) Loading, service and trash storage areas shall be screened from all public roadways. Refuse containers must be placed on a designed, reinforced concrete pad and approach. The required screening must be composed of the same exterior materials as the buildings on the lot, or through the use of masonry walls, ornamental fence (80% opaque), evergreen landscape material, or combination thereof.
- (e) Any bicycle parking in the public right-of-way shall be located within the band created by street trees and pedestrian street lights; however, it must be placed in a manner that avoids conflicts with pedestrian and vehicular paths.
- (F) <u>Landscape Requirements</u>. Landscaping within the Downtown District shall comply with the provisions in this subsection, the City's streetscape standards and the standards contained in <u>Article 08</u>, <u>Landscaping and Fence Standards</u>, of this Unified Development <u>Code (UDC)</u>. Where conflicts exist between this district and <u>Article 08</u>, <u>Landscaping and Fence Standards</u>, of this Unified Development <u>Code (UDC)</u>, the requirements in this district shall be applied.
 - <u>Street Trees</u>. Street trees shall be large shade tree species having a minimum caliper of four inches, selected in accordance with the City's landscape standards. Street trees shall be planted at least 20-feet on center.
 - (2) Plant Material. Front yards shall be landscaped adjacent to residential at grade per the diagram in <u>Subsection (D)(2)(e)</u>, <u>Residential at Grade</u>, above. Plant materials shall consist of shade trees, ornamental trees, shrubs, evergreen ground covers, vines, and seasonal color.
 - (3) Paving Material.
 - (a) Paving material shall be warm toned, natural materials such as brick, stone and concrete. Asphalt may be approved as part of a minor waiver.
 - (b) Gravel as a paving material is prohibited.
 - (4) Parking Lot Landscape.
 - (a) Landscaping of the internal surface parking area shall not be required unless it is planned to serve as long-term parking. In which case, such long-term surface parking areas shall meet the requirements of <u>Subsection (F)</u>. <u>Landscaping Requirements</u>. For the purpose of this subsection, long-term parking shall be determined by the

CITY OF ROCKWALL | UNIFIED DEVELOPMENT CODE

Director of Planning and Zoning, and may include parking which has a likelihood of being in place for a period of ten years or more.

- (b) Surface parking lots shall be screened from all adjacent public streets and neighboring sites. The screen must extend along all edges of the parking lot and must be three feet in height, 80% opaque, and may be accomplished through the use of masonry walls, ornamental metal, evergreen plant materials, or a combination thereof. Planting beds for screen planting shall be a minimum of three feet in width.
- (c) Interior parking lot landscape shall be consistent with <u>Article 08, Landscape Standards, of the Unified</u> <u>Development Code (UDC)</u>.
- (d) Parking spaces shall not exceed ten spaces in a row without being interrupted by a landscaped island (nine [9] foot minimum). Islands shall be planted with a minimum of one (1) shade tree for every ten (10) cars.
- (G) Administration.
 - (1) <u>Intent</u>. It is the intent that a developer or builder who wishes to develop under this zoning district will be processed in an expedited manner with administrative approvals, and may in fact qualify for incentives under other separate city programs. However, if there are substantial major waivers requested, additional approvals shall be required which may delay development progress.
 - (2) Waivers of Design Standards.
 - (a) For the purposes of this district, there shall be two types of waivers of design standards: minor and major. Requests for waivers shall not be subject to review or decision by the zoning board of adjustment. A waiver request may only be made in conjunction with an application for a downtown development plan.
 - (b) Minor waivers are those changes to design standards in the Downtown District identified in Subsection (C)(2), Waivers of Design Standards, may be approved administratively by the Director of Planning and Zoning or his designee in conjunction with a decision on an application for approval of a downtown development plan. All minor waivers must meet the full intent of this zoning district as stated in section I. Appeals to decisions concerning minor waivers may be made to the Planning and Zoning Commission.
 - (c) Major waivers are major changes to the design standards in the Downtown District. Major waivers may only be approved by the City Council, following a recommendation by the Planning and Zoning Commission, in conjunction with a decision on an application for approval of a downtown development plan. Examples of major waivers are listed in Subsection III.B above; however, the City Council reserves the right to grant a major waiver to any standard not specifically designated as a minor waiver contained in this Article pending the City Council finds that the waiver:

- (1) Meets the general intent of this district in which the property is located;
- (2) Will result in an improved project which will be an attractive contribution to the district; and
- (3) Will not prevent the realization of the intent of this district.
- (d) The City may impose conditions on granting any waiver to mitigate negative impacts neighboring properties or public streets or open space.
- (3) Downtown Development Plan Approval.
 - (a) Prior to obtaining a building permit, a downtown development plan must be approved by the Director of Planning and Zoning or his designee, to certify that it meets the purpose, intent and standards contained in this zoning district.
 - (b) Downtown development plans must include the following information:
 - Site Plan
 - Building Elevations and Sections
 - Building Function/Proposed Use
 - Parking Standards Being Met
 - Landscape Plan
 - Any Waivers being Requested
 - (c) Applications for downtown development plan approval shall be reviewed within 30-days of being formally accepted by the City. At such time, the approval, approval with conditions or denial shall be forwarded to the applicant. However, applications including a request for a major waiver shall be scheduled for Planning and Zoning Commission and City Council action.
 - (d) Denial of a downtown development plan may be appealed to the Planning and Zoning Commission and City Council within 30-days of notification of such denial
- (4) Lapse of Approval. If a building permit has not been obtained within two years following approval of the downtown development plan, such plan shall lapse unless the property owner requests an extension prior to the expiration of the twoyear period. The request for an extension shall be considered by the planning director, or he may at his discretion refer the decision to the Planning and Zoning Commission and City Council in the same manner as for approval of the downtown development plan. The Director of Planning and Zoning (or the City Council, upon recommendation by the commission) may grant an extension of the time for expiration of the downtown development plan for a period not to exceed one (1) year from the date of initial approval of the application. Every request for an extension shall include a statement of the reasons why the expiration date should be extended. The decision-maker may grant a request for extension upon demonstration that circumstances beyond the control of the applicant have resulted in the applicant's inability to perform the tasks necessary to prevent the downtown development plan from expiring before the lapse date. The commission or the City

CITY OF ROCKWALL | UNIFIED DEVELOPMENT CODE

Council also may terminate the downtown development plan or may attach additional conditions to the extension of the plan.

- (5) <u>Platting in the Downtown District</u>. Plats in the Downtown District shall ensure public access easements over sidewalk areas and shared drive access.
- (H) Downtown District Engineering and Landscape Standards.
 - <u>Downtown Plan</u>. The Downtown District Engineering and Landscape Standards shall be in accordance with the approved Rockwall Downtown Plan.
 - (2) Street Trees.
 - (a) Trees which may be planted adjacent to sidewalks, alleys and streets are limited to the trees depicted in the tables contained in <u>Appendix C, Landscaping Guidelines and</u> <u>Requirements</u>, of this Unified Development Code (UDC).
 - (b) Shade trees shall be used for all formal street tree planting unless prohibited by the Texas Department of Transportation, in which case smaller ornamental trees may be used.
 - (c) Each street shall be planted with a focus on one (1) species to reinforce street character

MAP 1: DOWNTOWN (DT) DISTRICT



<u>GREEN</u>: DOWNTOWN CORE; <u>GRAY</u>: PERIMETER ZONE; <u>RED</u>: DOWNTOWN SQUARE; <u>DARK GREY LINE</u>: MAJOR THOROUGHFARES.

- (3) <u>Street Furniture</u>.
 - (a) The Downtown District shall utilize the following *street furniture* in accordance with *Map 1: Downtown District*:
- (I) <u>Streetscape Elements</u>. All streetscape elements described here within, are not intended to be the final product specification. The electrical engineer, architect, landscape architect or other professional designer should verify the product color, material and style number, prior to placing the final streetscape element order with manufacturer and supplier. Lighting fixture and traffic signal electrical voltage supply, circuiting, photometrics and final fixture location needs to be specified by a registered electrical engineer, with all fixture footings checked by a registered structural engineer, prior to installation.
 - (1) Downtown Square and Downtown Core Streets.
 - (a) <u>Light Standard: A1</u>. All commercial streets in the Downtown Core.
 - <u>Catalog Number</u>. AAL/2-PRMN H3 or H5/150 to 175watt MH lamp (voltage)/2-TRA5U arms/DB6 base with 4" round 15' ht. pole/PN A50596-1
 - (2) <u>Description</u>. Architectural Area Lighting (AAL); Promenade Series, Fixture: 2-PRMS Double Pedestrian Light Standard with a H3 or H5 horizontal lamp reflector, 150-watt to 175-watt metal halide lamp, medium base socket for use with E17 lamps; (voltage); CHM glass chimney, with brass holder, and DBZ dark bronze color. Arm: # 2-TRA5U period arm, one-piece cast aluminum, and DBZ dark bronze color. Pole, base and pole cap: DB6 4R16-125, 4" OD round straight aluminum, 15' tall (special) with a DB6 base, 36" ht. × 15" base diameter; P/N A50596-1, Small cast final at pole top, DBZ dark bronze color.



- (b) <u>Light Standard: A2</u>. Limited to the Downtown Square and San Jacinto Street pedestrian ways.
 - (1) <u>Description</u>. Same as A1 above except with the optional BPS fixture struts are finished in a brass colored powder coating.
- (c) <u>*Traffic Signal: D1.*</u> All commercial streets of the *Downtown Core*, if needed.
 - <u>Description</u>. Valmont traffic structures. Pole/base/pole sphere final: Tapered, round standard galvanized steel pole, with an aluminum ball final on the pole top (Ball Top FCA-BL Series #

FCA/BL/A/ (Estimate a 10" diameter ball, verify final size with top diameter range at top of pole/DB, dark bronze); pole base has an ornamental cast nut cover, color of complete traffic structure is a galvanized + powder coated finish, color = dark bronze to match Historic District street sign blades. Arm: Tapered, round standard arm, with an aluminum ball final on the end of the arm (ball top FCA-BL Series # FCA/BL/A/(estimate a 5" diameter ball, verify final size with top diameter range at the end of the arm after arm length is specified)/DBZ, dark bronze color. Signals: TXDOT standard signal, black color with black silhouettes, mount tightly to signal arm with black connections, so as to eliminate any visible gaps between silhouette and arm. Street Sign: Sign blade to match Historic District colors, font and sign format.

- (d) <u>Traffic Signal with Light Standard: D2</u>. All commercial streets of the Downtown Core, if needed.
 - <u>Description</u>. Same as D1 traffic signal, except pole is typical "standard combination structure" with AAL (B2 type) light; arm is a (modified) WMA 12 "shepherd's crook" contemporary arm modified to accept the Valmont pole, DBZ, dark bronze color.
- (e) Light Standard Banner Brackets. At selected streets.
 - <u>Description</u>. Architectural area lighting (AAL). Breakaway banner arm 2-BBD4-18, clamps onto a 4" O.D. pole and adjustable to desired position. Banner size should not exceed five (5) SF maximum 70 mph wind. Verify banner bracket locations and mounting height; DBZ, dark bronze color, polyester powder finish.
- (f) <u>Benches</u>. All commercial streets in the Downtown Core.
 - (1) <u>Catalog Number</u>. Du Mor Bench # 140 60 and # 140-80
 - (2) <u>Description</u>. Du Mor Site Furnishings. Bench 140 in six (6) feet and eight (8) feet lengths, All welded seat assembly, Seating Surface: 1/4" × 1 1/2" HR steel bar 2-3/8" O.D. Sch 40 steel pipe, cast iron supports, bracing 1 1/16" O.D. steel pipe, stainless steel fasteners, dark bronze color polyester powder finish.
- (g) <u>Trash Receptacles</u>. All commercial streets in the Downtown Core.
 - (1) Catalog Number. Du Mor Receptacle 84-22DM
 - (2) <u>Description</u>. Du Mor Site Furnishings. Trash receptacle 84-22, 22-gallon all steel receptacle, 150 lbs., top edge: 5/8 " diameter steel bar; vertical straps: 1/4; " × 3" steel bar with a 22-gallon plastic liner, cover; spun 14-gauge steel with vinyl coated cable; and a dome top, dark bronze color in a polyester powder finish.



CITY OF ROCKWALL | UNIFIED DEVELOPMENT CODE

- (h) Street Sign Blades.
 - (1) <u>Description</u>. Match Historic District street sign blades (dark bronze color with white lettering).
- (i) <u>Street Sign Brackets</u>. At non-signalized intersections. Street signs can be mounted to light standard poles.
 - <u>Description</u>. Architectural area lighting (AAL). (Special) Each bracket is bolted to pole, dark bronze color to match fixture in polyester powder finish. (Verify bracket size with sign blade used as well as sign mounting height).
- (j) Street Regulatory Sign and Poles.
 - <u>Description</u>. Paint the backs of all sign blades and all poles, dark bronze color to match the Historic District street sign blades.
- (k) Bollards. Limited to the Downtown Square.
 - <u>Catalog Number</u>. Sternberg Vintage Lighting, ornamental bollard #4501
 - (2) <u>Description</u>. Sternberg Vintage Lighting. Ornamental steel bollard #4501, 5¼" diameter straight tubing (no fluting), 30" high, 8" dia. base, no internal light, DBZ, dark bronze color to match the Historic District street sign blades.



- (2) Downtown Perimeter Zone Streets.
 - (a) Light Standard: B1. All neighborhood residential streets.
 - (1) <u>Description</u>. Same as A1 above except as a single headed fixture.
 - (b) <u>Light Standard: B2</u>. Limited to north and south sections of Goliad Street inside the *Downtown Zone* and at the intersections of Clark Street, Washington Street and Denison Streets inside the *Downtown Zone*.
 - <u>Catalog Number</u>. AAL/PRM2 (H2, H3, H4, H5)/250 watt MH horizontal lamp (Voltage)/ARM: (modified)

SLA 4 arm to accept the 5" dia. post/tendon/5" O.D. smooth round aluminum pole/DB 10 base/P/N A50575 large cast finial.

- (2) <u>Description</u>. Architectural area lighting (AAL). Promenade Series, fixture: PRM2 (H2, H3, H4 and H5), 250-watt metal halide horizontal lamp, (voltage), DBZ dark bronze color, arm: (modified) SLA 4 arm (shepherd's crook) to accept the 5" dia. post/tendon, DBZ, dark bronze color, polyester power finish. Pole, base and pole cap: 5" O.D. diameter, smooth round aluminum pole, with a DB 10 ornamental base that is 48" high with an 18" base diameter, large cast finial #P/N A50575 20" high × 5½" O.D. that fits on top of pole, DBZ dark bronze color, polyester powder finish.
- (c) <u>Light Standard: C</u>. Current standards. All thoroughfares (*i.e.* SH-66, Goliad Street, Washington Street, and Denison Street) inside the Downtown Perimeter Zone (existing and new routed thoroughfares).
 - (1) <u>Description</u>. Existing Shoe Box style light standard.



- (d) Light Standard Banner Brackets. At selected streets.
 - (1) <u>Catalog Number</u>. AAL—Banner arm 2-BBD4-18
 - (2) <u>Description</u>. Architectural area lighting (AAL). Breakaway banner arm 2-BBD4-18, clamps onto a 4" O.D. pole and adjustable to desired position. Banner size should not exceed 5 SF - Maximum 70 mph wind. Verify banner bracket locations and mounting height. DBZ dark bronze color.
- (e) <u>Street Sign Blades</u>.
 - (1) <u>Description</u>. Match Historic District street sign blades (dark bronze color with white lettering).
- (f) <u>Street Sign Brackets</u>. At non-signalized intersections. Street signs can be mounted to light standard poles.
 - <u>Description</u>. Architectural area lighting (AAL). (Special) Each bracket is bolted to pole, dark bronze color to match fixture in polyester powder finish. Verify bracket size with sign blade used as well as sign mounting height.
- (g) <u>Street Regulatory Signs and Poles</u>.
 - <u>Description</u>. Paint the backs of all sign blades and all poles, dark bronze to match the Historic District street sign blades.

- (3) <u>Major Thoroughfares and Parkways.</u>
 - (a) Light Standard: C. Current standards.
 - (1) <u>Description</u>. Existing "shoe box" style light standard painted dark bronze.



- (b) <u>Street Signs</u>.
 - <u>Description</u>. Paint the backs of all sign blades and all poles, dark bronze to match the Historic District street sign blades.

SECTION 05 | INDUSTRIAL DISTRICTS

SUBSECTION 05.01: GENERAL INDUSTRIAL DISTRICT STANDARDS

All industrial development shall conform to the following standards:

- (A) <u>Construction Standards.</u>
 - <u>Materials and Masonry Composition</u>. Each exterior wall of a building's façade shall consist of a minimum of 90% Primary Materials and/or a maximum of 10% Secondary Materials -excluding doors and windows -- as defined below.
 - (a) <u>Primary Materials</u>. Primary Materials shall include stone, brick, glass curtain wall, glass block, tile, and custom Concrete Masonry Units (CMU) (*i.e. CMUs that have been sandblasted, burnished or that have a split face --light weight block or smooth faced CMU shall be prohibited*). Specific requirements for Primary Materials are as follows:
 - <u>Stone.</u> A minimum of 20% stone (i.e. natural or synthetic/cultured) is required on all building façades.
 - (2) <u>Cementitious Materials.</u> The use of cementitious materials (e.g. stucco, cementitious lap siding, or similar materials approved by the Director of Planning and Zoning or his/her designee) shall be limited to 50% of the building's exterior façade; however, stucco shall not be used within the first four (4) feet from grade on a building's façade. The use of concrete tilt-up walls may be permitted on a case-by-case basis in accordance with the exception requirements outlined below.
 - (b) <u>Accent Brick and Stone.</u> Each building shall incorporate accent brick or stone, or brick and stone patterns and materials that create contrast through color, shape, size,



and/or texture to the planes of the primary brick or stone materials used on each building elevation.

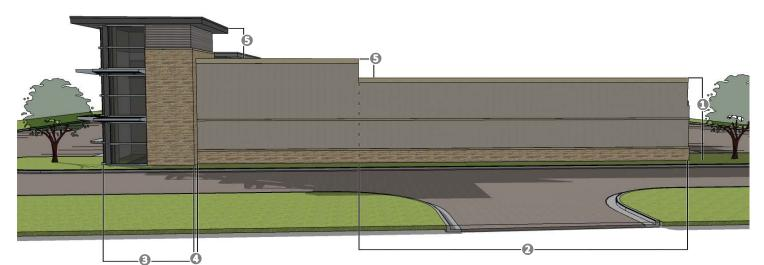
- (c) Secondary Materials. Secondary Materials are any material that is not deemed to be a Primary Material as defined above. This includes materials like aluminum composite materials, metal panels, acrylic products (i.e. EIFS products) cast stone, or other materials identified by the Director of Planning and Zoning or his/her designee.
- (2) Roof Design Standards. All structures shall have the option of being constructed with either a pitched (minimum of a 6:12 roof pitch), parapet, or mansard roof system as long as the roof system is enclosed on all sides. Metal roofs with lapped seam construction, bituminous built-up roofs, and/or flat membranetype roofs that are visible from adjacent properties or public right-of-way shall be prohibited. Projecting elements and

parapets that are visible from adjacent properties or public right-of-way shall be finished on the interior side using the same materials as the exterior facing wall.

- (B) Maximum Building Height.
 - (1) Setback Exceptions for Building Height in Industrial Districts. All structures shall conform to the height requirements specified for the zoning district of the subject property as stipulated by Section 7.03, Non-Residential District Development Standards; however, the following features may be constructed 12-feet higher than the maximum height requirement if they [1] are not more than 33% of the total roof area, and [2] are setback from the edge of the roof a minimum of two (2) feet for every one (1) foot that the feature extends above the surface of the roof:



- WALL HEIGHT. THE WALL HEIGHT SHALL BE MEASURED FROM GRADE TO THE TOP OF THE WALL. ค
- 2: WALL LENGTH. THE MAXIMUM WALL LENGTH SHALL NOT EXCEED FOUR (4) TIMES THE WALL HEIGHT (I.E. 4 x ①≥②).
- (9): WALL PROJECTION. THE MINIMUM WALL PROJECTION FOR AN ENTRYWAY/ARCHITECTURAL ELEMENT SHALL BE 25% OF THE WALL HEIGHT (I.E. 25% x 1) ≤ (9).
- 0 ENTRYWAY/ARCHITECTURAL ELEMENT LENGTH. THE MINIMUM LENGTH OF AN ENTRYWAY/ARCHITECTURAL ELEMENT SHALL BE 33% OF THE WALL HEIGHT (I.E. 33% x **2**≤**4**).
- : PROJECTION HEIGHT. THE ENTRYWAYS/ARCHITECTURAL ELEMENT SHALL EXTEND A MINIMUM OF 25% OF THE WALL HEIGHT ABOVE THE TOP OF THE WALL (I.E. 6 25% x **①**≤**⑤**).
- **G**: ENTRYWAY/ARCHITECTURAL ELEMENT WIDTH. THE MINIMUM WALL WIDTH OF THE ENTRYWAY/ARCHITECTURAL ELEMENT SHALL EXTEND TWICE THE REQUIRED WALL PROJECTION (I.E. $2 \times 4 \ge 5$).



- (1): WALL HEIGHT. THE WALL HEIGHT SHALL BE MEASURED FROM GRADE TO THE TOP OF THE WALL.
- (\mathbf{P}) : WALL LENGTH, THE MAXIMUM WALL LENGTH SHALL NOT EXCEED THREE (3) TIMES THE WALL HEIGHT (I.E. 3 x $(\mathbf{P} \ge \mathbf{Q})$).
- (E): SECONDARY ENTRYWAY/ARCHITECTURAL ELEMENT LENGTH. THE MINIMUM LENGTH OF THE SECONDARY ENTRYWAY OR PROJECTTING ARCHITECTURAL ELEMENT SHALL BE 15% OF THE WALL LENGTH (I.E. 15% x 2 < 3).
- (): SECONDARY ENTRYWAY/ARCHITECTURAL ELEMENT WIDTH. THE MINIMUM WALL PROJECTION FOR A SECONDARY ENTRYWAY/ARCHITECTURAL ELEMENT SHALL BE 15% OF THE WALL HIEHGT (I.E. 15% x ①≤④).
- S: PROJECTION HEIGHT. THE SECONDARY ENTRYWAY/ARCHITECTURAL ELEMENT SHALL EXTEND A MINIMUM OF 15% OF THE WALL HEIGHT ABOVE THE TOP OF THE WALL (I.E. 15% x ①≤⑤).

- (a) Chimneys, Church Spires, Elevator Shafts, and similar appendages not intended as places of occupancy and/or storage.
- (b) Flag Poles.
- (c) Solar Collectors and/or Similar Equipment, Fixtures, and Devices.
- (C) Building Articulation.
 - (1) <u>Primary Building Façades.</u> A primary building façade is any building façade that has a primary entryway for a business or that has an adjacency to a public right-of-way, open space/green space, public/private park, and/or a residential zoning district or residentially used property. All industrial buildings shall meet the standards for articulation on primary building façades as depicted in <u>Figure 8</u>.
 - (2) <u>Secondary Building Façade.</u> A secondary building façade is any building façade that does not have a primary entryway or an adjacency to a public right-of-way, open space/green space, public/private park, and/or a residentially zoned district or residentially used property. All industrial buildings shall meet the standards for articulation on secondary building façades as depicted in <u>Figure 8</u>.
- (D) <u>Open Space Guidelines</u>. Industrial land uses should be designed to be integrated with adjacent land uses, as opposed to separating land uses using physical barriers or screening walls (unless necessary). This should be achieved by making industrial developments pedestrian-oriented and easily accessible to adjacent developments through the use of natural buffers, open space and trails. This involves creating trails that connect commercial and residential developments, using landscape buffers that incorporate berms and landscaping to separate residential and non-residential land uses, and utilizing building design to create compatibility with surrounding land uses.
- (E) <u>Exceptions.</u> The Planning and Zoning Commission may consider exceptions to the General Industrial District Standards pending a recommendation from the Architectural Review Board (ARB), and in accordance with <u>Section 09.01</u>, <u>Exceptions to the General Standards</u>, <u>Article 11</u>, <u>Development Applications and Review</u> <u>Procedures</u>.

SUBSECTION 5.02: LIGHT INDUSTRIAL (LI) DISTRICT

(A) <u>Purpose.</u> The Light Industrial (LI) District is a zoning district intended to create a limited industrial zone that provides for modern types of industrial land uses. With the exception of hazardous materials/manufacturing, this zone allows the same uses as the Heavy Industrial (HI) District. Limitations have been placed on the uses in this district to significantly restrict outside activities and the storage of materials, noise, vibration, smoke, pollution, fire and explosive hazards, glare and any other potentially adverse externalities. The Light Industrial (LI) District is intended for industrial parks and larger, cleaner types of industries. The manufacturing uses should be conducted within a totally enclosed building, and any activities conducted outside should be screened and buffered to ensure no external effects (*e.g. excessive noise or odor*) extend beyond the property lines. The locations for these types of industrial land uses are typically a minimum of two (2) acres and average of five (5) to ten (10) acres. These types of development also incorporate open space and significant amounts of land dedicated to landscaping.

Since this zoning district accommodates limited industrial activities that require substantial screening and buffering requirements, the Light Industrial (LI) District is a suitable zoning designation for high visibility locations (e.g. IH-30 and SH-276) or within a reasonable distance of residential areas as long as they are separated by an appropriate amount of open space. Residential uses should be discouraged from locating directly adjacent to or near the Light Industrial (LI) District to protect these types of businesses from excessive complaints about performance standards. Areas should not be zoned to Light Industrial (LI) District unless they are located on or close to an arterial capable of carrying commercial truck traffic. In industrial parks, internal streets should be of a size and strength to accommodate commercial truck traffic. Businesses locating in the Light Industrial (LI) District should work with the City to ensure that water, wastewater, and drainage capacity is adequate before locating on a particular property.

- (B) <u>Permitted Uses.</u> All land uses permitted within the Light Industrial (LI) District are outlined in <u>Section 01, Land Use Schedule</u>, of Article 04, Permissible Uses.
- (C) <u>Area Requirements.</u> All development within a Light Industrial (LI) District shall conform to <u>Subsection 05.01, General Industrial District</u> <u>Standards</u>, and the related standards listed within <u>Subsection 7.03</u>, <u>Non-Residential District Development Standards</u>.
- (D) <u>Special District Requirements.</u>
 - <u>Manufacturing Operations and Storage.</u> All business and manufacturing operations including storage shall be conducted within a completely enclosed building unless specifically authorized for the use as listed in <u>Section 01, Land Use</u> <u>Schedule</u>, of Article 04, *Permissible Uses*.

SUBSECTION 5.03: HEAVY INDUSTRIAL (HI) DISTRICT

- (A) *Purpose*. The City of Rockwall recognizes that some industrial uses cannot be conducted within a totally enclosed building, are not visually attractive, may involve hazardous materials, and could have adverse impacts to adjacent land uses due to noise, odor, pollution, and truck traffic. The Heavy Industrial (HI) District is intended to provide adequate space and site diversification for these types of developments. The development standards in the Heavy Industrial (HI) District are minimal, and allow both large and small industrial uses either on separate small lots or as part of a larger industrial park. Some screening is required, but because of the potential for hazardous or possibly adverse uses, this district should not be located close to residential areas of any type. Areas should not be zoned Heavy Industrial (HI) District unless they are located on or close to an arterial roadway capable of carrying commercial truck traffic. Internal streets in the Heavy Industrial (HI) District should be of a size and strength to accommodate commercial truck traffic. Businesses locating in the Heavy Industrial (HI) District should work with the City to ensure that water, wastewater, and drainage capacity is adequate before locating on a particular property.
- (B) <u>Permitted Uses</u>. All land uses permitted within the Heavy Industrial (HI) District are outlined in <u>Section 01, Land Use Schedule</u>, of <u>Article</u> 04, <u>Permissible Uses</u>.

- CITY OF ROCKWALL | UNIFIED DEVELOPMENT CODE
- (C) <u>Area Requirements</u>. All development within a Heavy Industrial (HI) District shall conform to <u>Subsection 05.01</u>, <u>General Industrial District</u> <u>Standards</u>, and the related standards listed within <u>Subsection 7.03</u>, <u>Non-Residential District Development Standards</u>.

SECTION 06 | OVERLAY DISTRICTS

SUBSECTION 6.01: OVERLAY DISTRICTS

Overlay districts are applied to land that has a traditional zoning district designation already applied to it. It establishes additional uses and standards, which may be either more or less restrictive than the underlying zoning district. The overlay district governs in all cases where it sets out a particular use or standard that conflicts with other sections of this Unified Development Code (UDC). In cases where the overlay district does not specifically address a standard or requirement, the underlying zoning district will govern.

SUBSECTION 6.02: GENERAL OVERLAY DISTRICT STANDARDS

- (A) <u>Applicability</u>. The General Overlay District Standards shall be applied to the following overlay districts:
 - IH-30 Overlay (IH-30 OV) District
 - SH-205 Overlay (SH-205 OV) District
 - Scenic Overlay (SOV) District
 - SH-66 Overlay (SH-66 OV) District
 - SH-205 By-Pass Overlay (SH-205 BY OV) District
 - North SH-205 Overlay (N. SH-205 OV) District
 - East SH-66 Overlay (E. SH-66 OV) District
 - FM-549 Overlay (FM-549 OV) District
 - SH-276 Overlay (SH-276 OV) District

All other overlay district standards are detailed in Sections 6.03-6.15.

- (B) <u>Special Use Standards</u>. Development within the Scenic Overlay (SOV) District and the SH-66 Overlay (SH-66 OV) District shall comply with the <u>Land Use Schedule</u> contained in <u>Article 04</u>, <u>Permissible Uses</u>, of this Unified Development Code (UDC); however, the following land uses may be considered on a case-bycase basis through a Specific Use Permit:
 - (1) Retail Store with Gasoline Sales (Any Number of Dispensers or Vehicles)
 - (2) Car Wash (Any Type)
 - (3) Structures Over 36-Feet in Height
- (C) <u>Architectural Standards</u>.
 - <u>Materials and Masonry Composition</u>. Each exterior wall of a building's façade shall consist of a minimum of 90% Primary Materials and/or a maximum of 10% Secondary Materials -excluding doors and windows -- as defined below.
 - (a) <u>Primary Materials</u>. Primary Materials shall include stone, brick, glass curtain wall, glass block, tile, and custom Concrete Masonry Units (CMU) (i.e. CMUs that have been sandblasted, burnished or that have a split face -light weight block or smooth faced CMU shall be

prohibited). Specific requirements for Primary Materials are as follows:

- (1) <u>Stone</u>. A minimum of 20% natural or quarried stone is required on all building façades; however, the Planning and Zoning Commission, upon recommendation from the Architectural Review Board (ARB), may grant the use of a high quality manufactured or cultured stone in lieu of natural or quarried stone if it is determined that the application of the manufactured or cultured stone will be complimentary and integral to the design of the building. In making this determination, both the Architectural Review Board (ARB) and the Planning and Zoning Commission should consider the shape, texture, size, quality and warranty of the product being proposed.
- (2) <u>Cementitious Materials</u>. The use of cementitious materials (e.g. stucco, cementitious lap siding, or similar materials approved by the Director of Planning and Zoning or his/her designee) shall be limited to 50% of the building's exterior façade; however, stucco shall not be used within the first four (4) feet from grade on a building's façade.
- (3) <u>Accent Brick and Stone</u>. Each building shall incorporate accent brick or stone, or brick and stone patterns and materials that create contrast through color, shape, size, and/or texture to the planes of primary brick or stone materials in an elevation.
 - (a) <u>Secondary Materials</u>. Secondary Materials are any material that is not deemed to be a Primary Material as defined above. This includes materials like aluminum composite materials, metal panels, acrylic products (i.e. EIFS products) cast stone, cultured stone or other materials identified by the Director of Planning and Zoning or his/her designee.
- (2) <u>Roof Design Standards</u>. All structures that have a building footprint of less than 6,000 SF shall be constructed with a pitched roof. Those structures having a footprint 6,000 SF or greater shall have the option of being constructed with either a pitched, parapet, or mansard roof system as long as the roof system is enclosed on all sides. Standing seam metal roofs shall be constructed of a factory-treated, non-metallic, matte finish to avoid glare. Metal roofs with lapped seam construction, bituminous built-up roofs, and/or flat membrane-type roofs that are visible from adjacent public right-of-way shall be prohibited.
- (3) <u>Mechanical Equipment Screening</u>. All buildings shall be designed so that no HVAC, satellite dishes, appurtenances and/or any other mechanical equipment visible from any direction. This shall include equipment located on the roof, on the ground, or otherwise attached to the building or located on the site.
 - (a) Screening of rooftop mechanical equipment and/or other rooftop appurtenances shall be accomplished by either

the construction of [1] a roof system described in the Roof Design Standards above, or [2] an architectural feature that is integral to the building's design and ensures that such rooftop mechanical equipment is not visible from any direction. Fencing or the enclosing of individual mechanical units shall not be permitted.

- (b) All rooftop mechanical equipment or architectural features shall be shown on the required building elevations and submitted along with the site plan for review by City Staff, the Architectural Review Board (ARB), and the Planning and Zoning Commission.
- (4) <u>Required Architectural Elements</u>. All buildings that are less than 50,000 SF shall be designed to incorporate a minimum of four (4) architectural elements, buildings over 50,000 SF shall include a minimum of six (6) architectural elements, and buildings over 100,000 SF shall include a minimum of seven (7) architectural elements. The accepted architectural elements for all buildings are as follows:
 - Canopies, Awnings, or Porticos
 - Recesses/Projections
 - Arcades
 - Peaked Roof Forms
 - Arches
 - Outdoor Patios
 - Display Windows
 - Architectural Details (e.g. Tile Work and Moldings) Integrated into the Building's Facade
 - Articulated Ground Floor Levels or Bases
 - Articulated Cornice Line
 - Integrated Planters or Wing Walls that Incorporate Landscape and Sitting Areas
 - Offsets, Reveals or Projecting Rib Expressing
 Architectural or Structural Bays
 - Varied Roof Heights

<u>NOTE</u>: Other architectural features maybe approved by the Director of Planning and Zoning or his/her designee.

- (5) <u>Four (4) Sided Architecture</u>. All buildings shall be architecturally finished on all four (4) sides utilizing the same materials, detailing, articulation and features. In addition, a minimum of one (1) row of trees (*i.e. four [4] or more accent or canopy trees*) shall be planted along perimeter of the subject property to the rear of the building.
- (6) <u>Windows</u>. The color of all windows shall be reviewed by the Architectural Review Board (ARB), and shall have a maximum visible exterior reflectivity of 20%.
- (7) <u>Office Parks, Shopping Centers and Mixed-Use Centers</u>. All buildings within a common retail, commercial or office development shall incorporate complementary architectural styles, materials, and colors. Staff may require a conceptual façade plan and/or sample boards for these types of developments to ensure consistency and compatibility for all buildings within a proposed development. Conceptual façade plans will be used only to ensure compliance to the minimum standards.

- (8) <u>Corporate Identity</u>. A company's building corporate identity that conflicts with the General Overlay District Standards shall be reviewed case-by-case basis as a variance in accordance with the requirements of <u>Subsection 09.02</u>, <u>Variances to the</u> <u>General Overlay District Standards</u>, of Article 11, <u>Development</u> <u>Applications and Review Procedures</u>.
- (D) <u>Site Design Guidelines and Standards.</u>
 - <u>Building Setbacks</u>. The building setbacks adjacent to the Primary Roadway (i.e. IH-30, SH-205, FM-740, SH-66, FM-549, John King Boulevard and SH-276) shall be as follows:
 - (a) Scenic Overlay (SOV) District: 15-feet
 - (b) SH-66 Overlay (SH-66 OV) District: 15-feet
 - (c) IH-30 Overlay (IH-30 OV) District: 25-feet
 - (d) SH-205 Overlay (SH-205 OV) District: 25-feet
 - (e) North SH-205 Overlay (N. SH-205 OV) District: 25-feet
 - (f) SH-205 By-Pass Overlay (SH-205 BY OV) District:
 - Residential Land Uses: See <u>Section 06.10, SH-205</u> <u>By-Pass Overlay (SH-205 BY OV) District</u>
 - Retail/Commercial Land Uses: 15-feet
 - Industrial/Office/Technology Land Uses: 50-feet
 - (g) East SH-66 Overlay (E. SH-66 OV) District:
 - Residential Land Uses: 25-feet
 - Retail/Commercial Land Uses: 15-feet
 - Industrial/Office/Technology Land Uses: 50-feet
 - (h) FM-549 Overlay (FM-549 OV) District:
 - Residential Land Uses: 25-feet
 - Retail/Commercial Land Uses: 15-feet
 - Industrial/Office/Technology Land Uses: 50-feet
 - (i) SH-276 Overlay (SH-276 OV) District:
 - Residential Land Uses: 25-feet
 - Retail/Commercial Land Uses: 15-feet
 - Industrial/Office/Technology Land Uses: 50-feet

All other building setback regulations shall be the same as set forth in the underlying zoning district.

- (2) <u>Parking Restrictions</u>. No more than one (1) full row of parking (*i.e. two rows of parking with a drive aisle*) shall be allowed between the primary building façade and the right-of-way of the Primary Roadway (*i.e. IH-30, SH-205, FM-740, SH-66, FM-549, John King Boulevard and SH-276*).
- (3) <u>Access/Ingress/Egress</u>. In an effort to minimize potential vehicular and pedestrian conflicts, special attention must be given to the location of median breaks along major thoroughfares, the number and location of driveways providing ingress/egress, the design of driveways providing ingress/egress in relation to the parking areas and sight/visibility distances. Taking this into consideration it is important to review all site plans for the following guidelines:
 - (a) Driveways should be spaced a minimum of 100-feet from the intersection of any major thoroughfare.
 - (b) The ingress/egress driveways shall have a minimum radius of 30-feet;



- (c) Driveways should maintain an appropriate visibility triangle at ingress/egress driveways.
- (d) Main entrances should generally be located at median breaks that provide left turn access into the site.
- (e) Main entrances should connect to a straightaway aisle that does not dead end or require an immediate turn to approach the main building.
- (f) Aisles intersecting with entrance drives should be spaced at a minimum of 20-feet from the property line to provide for smooth turning movements.
- (4) <u>Cross Access</u>. Cross Access Easements may be required by the Planning and Zoning Commission at the time of site plan approval to ensure access to future median breaks and to reduce the number of curb cuts needed along roadways.
- (5) <u>Shared Parking</u>. In all office parks, shopping centers and mixed-use centers cross access and shared parking agreements may be required by the City Council along with final plat approval.
- (6) Loading and Service Areas. All loading and service areas shall be located on the rear and side of buildings where possible. In the event that a loading or service area faces towards the Primary Roadway (i.e. IH-30, SH-205, FM-740, SH-66, FM-549, John King Boulevard and SH-276), additional screening of the loading and service area may be required by the Architectural Review Board (ARB) and Planning and Zoning Commission. A minimum of a ten (10) foot masonry screening wall shall be required to screen the view of loading docks and loading spaces intended for tractor/semi-trailer delivery from any public right-of-way. This ten (10) foot masonry screening wall must screen the entire loading dock or loading space. Screening materials shall utilize similar masonry materials as the front façade of the primary building. The accommodation of adequate access for service delivery trucks shall be evaluated to determine the extent of screening required.
- (7) <u>Trash/Recycling Receptacles and Dumpster Enclosures</u>. Trash/Recycling Enclosures shall be four (4) sided. These receptacles shall be screened by a minimum eight (8) foot, solid masonry dumpster enclosure that utilizes the same masonry materials as the primary building and incorporates an opaque, self-latching gate. These enclosures shall be located to the side or rear of the primary building, and shall not front on to a public right-of-way. Every effort shall be made to reduce the visibility of these structures utilizing landscaping and/or the building.
- (8) <u>*Play Structures*</u>. Play structures shall not be placed between the primary building façade and a public right-of-way.
- (9) <u>Plan Review</u>. In addition to the other processes and factors established by this Unified Development Code (UDC), all concept plans, development plans and site plans for property situated within an established overlay district shall be reviewed for the following:
 - (a) The conformance of the proposed site plan to the site design guidelines and standards.

- (b) The conformance of the proposed landscape plan to the intent of the landscaping and screening requirements.
- (c) The conformance of the building elevations to the intent of the architectural standards.
- (d) The provision of sufficient cross access and circulation on the site plan.
- (e) The provision of sufficient visibility triangles to avoid congestion at ingress/egress driveways.
- (E) Landscape Standards.
 - <u>Landscape Buffers</u>. The minimum landscape buffer adjacent to Primary Roadways (*i.e. IH-30, SH-205, FM-740, SH-66, FM-549, John King Boulevard and SH-276*) [outside of and beyond any required right-of-way dedication] shall be as follows:
 - (a) Scenic Overlay (SOV) District: 20-feet
 - (b) SH-66 Overlay (SH-66 OV) District: 20-feet
 - (c) IH-30 Overlay (IH-30 OV) District: 20-feet
 - (d) SH-205 Overlay (SH-205 OV) District: 20-feet
 - (e) North SH-205 Overlay (N. SH-205 OV) District: 20-feet
 - (f) SH-205 By-Pass Overlay (SH-205 BY OV) District:
 - Residential Land Uses: 50-feet
 - Retail/Commercial Land Uses: 25-feet
 - Industrial/Office/Technology Land Uses: 50-feet
 - (g) East SH-66 Overlay (E. SH-66 OV) District:
 - Residential Land Uses: 25-feet
 - Retail/Commercial Land Uses: 15-feet
 - Industrial/Office/Technology Land Uses: 50-feet
 - (h) FM-549 Overlay (FM-549 OV) District:
 - Residential Land Uses: 25-feet
 - Retail/Commercial Land Uses: 15-feet
 - Industrial/Office/Technology Land Uses: 50-feet
 - (i) SH-276 Overlay (SH-276 OV) District:
 - Residential Land Uses: 25-feet
 - Retail/Commercial Land Uses: 15-feet
 - Industrial/Office/Technology Land Uses: 50-feet

All landscape buffers shall incorporate ground cover, a built-up berm and shrubbery or a combination thereof along the entire length of the frontage. Berms and shrubbery shall each have a minimum height of 30-inches and a maximum height of 48inches. In addition, two (2) canopy trees and four (4) accent trees shall be planted per 100-feet of linear frontage along the Primary Roadway. In the E. SH-66 Overlay (E SH-66 OV), FM-549 Overlay (FM-549 OV), and SH-205 By-Pass Overlay (SH-205 BY OV) Districts the required landscape buffer shall incorporate one (1) additional cedar tree per 100-feet of linear of frontage along the Primary Roadway.

(2) <u>Plant Material Sizes and Selection</u>. All canopy trees, accent trees, shrubs and ground cover proposed to be planted in any overlay district shall be in conformance to the tables depicted in <u>Appendix C</u>, <u>Landscaping Guidelines and Requirements</u>, of <u>this Unified Development Code (UDC)</u> and shall be subject to the following sizes:

- (a) Canopy Trees shall be a minimum of four (4) caliper inches at DBH.
- (b) Accent Trees shall be a minimum of four (4) feet in total height.
- (c) Deciduous Shrubs shall be a minimum of five (5) gallons in size.
- (d) Evergreen Shrubs shall be a minimum of five (5) gallons in size.
- (3) <u>Erosion Control/Retaining Walls</u>. Any slope embankments or retaining walls within the public right-of-way or within the required landscape buffer must be terraced every four (4) feet in height (maximum) with a minimum of a two (2) foot planting area provided between each vertical plane. Materials used for the vertical elements shall be natural stone or any masonry material, which matches the masonry materials used on the primary structure. The planting area must incorporate shrubs, ground cover and grasses.
- (F) <u>Signs</u>. All signage requirements and variances to these requirements shall conform to Chapter 32, Signs, of the Municipal Code of Ordinances; however, approval of any variance to the sign standards for property situated within an established overlay district shall require approval by the City Council by a supermajority vote (i.e. a three-fourths vote of those members present), with a minimum of four (4) votes in the affirmative required for approval.
- (G) <u>Lighting Standards</u>. No light standard, light fixture, light pole, pole base or combination thereof shall exceed 20-feet in total height in any overlay district with the exception of the IH-30 Overlay (IH-30 OV) District, which shall be limited to a maximum height of 30-feet.
- (H) <u>Utility Placement</u>. All overhead utilities within any overlay district shall be placed underground.
- (I) <u>Residential Standards</u>. No screening walls shall be erected adjacent to the Primary Roadway (*i.e. IH-30, SH-205, FM-740, SH-66, FM-549, John King Boulevard and SH-276*) in conjunction with any residential development. In addition, eyebrow drives with clusters of lots (*i.e. 5 – 12 homes*) shall be utilized along the Primary Roadway for residential developments. In lieu of eyebrow drives, a 50-foot landscape buffer may be utilized as an alternative. Farm fencing, including wood rail type and metal pipe and cable fencing, is allowed within the 50-foot landscape buffer. For residential developments within the SH-205 By-Pass Overlay (SH-205 BY OV) District, see Section 6.3.5, SH-205 By-Pass Overlay (SH-205 BY OV) District.

SUBSECTION 6.03: HISTORIC OVERLAY (HO) DISTRICT

(A) <u>Purpose</u>. The protection, enhancement and perpetuation of districts and landmarks of historical and cultural importance and significance are necessary to promote the economic, cultural, educational and general welfare of the public. It is recognized that within the City numerous areas, sites and structures represent the unique confluence of time and place that shaped the identity of generations of citizens, collectively and individually, and produced significant historic, architectural and cultural resources that constitute their heritage, and therefore this overlay district is intended to:

- Protect and enhance the district and landmarks which represent distinctive elements of the City's historic, architectural and cultural heritage;
- (2) Foster civic pride in the accomplishments of the past;
- (3) Protect and enhance the City's attractiveness to visitors and the support and stimulus to the economy thereby provided;
- (4) Ensure the harmonious, orderly and efficient growth and development of the City;
- (5) Promote economic prosperity and welfare of the community by encouraging the most appropriate use of such property within the City;
- (6) Stabilize and improve values of such properties;
- (7) Promote education of significance and importance of historical preservation including the exploration of tax incentives (federal, state or local) that may apply to individual property owners or properties within the historic district as a whole; and8.Provide guidance to property owners restoring and/or rehabilitating historic significant in an effort to maintain the historical integrity of the area.
- (B) <u>*Terms and Definitions*</u>. The following terms and definitions are used in the historic district ordinance and the historic guidelines.
 - <u>Applicable Property or Applicable Structure</u>. The term used for properties that meet the following criteria, and are subject to the provisions of Unified Development Code:
 - (a) Either be a designated historical landmark or be wholly or partially located within a designated historic district, and
 - (b) Either be a contributing structure or property as defined in this section or be located within 200-feet of a contributing structure or property.
 - (2) <u>Board</u>. The Rockwall Historic Preservation Advisory Board (HPAB).
 - (3) <u>Certificate of Appropriateness (COA)</u>. A document approved by the board certifying that the proposed actions meet the intent of the ordinance and guidelines, or that a waiver has been granted.
 - (4) <u>Contributing Structure or Property</u>. A building, site, structure or object which adds to the historical architectural qualities, historical associations or archaeological value for which a property or district is significant because:
 - (a) It was present during the period of significance and possesses historical integrity reflecting its character at that time or is capable of yielding important information about the period, or
 - (b) It independently meets the National Register criteria. The level by which a property is "contributing" (high-, mediumand low-contributing property) was originally determined by a historic survey of the properties within the (HO) Historic Overlay District implemented by the City community development department through the spring and summer of 2000. This survey may be amended from time to time.

- (5) <u>District</u>. A designated area within the preservation district or elsewhere in the City subject to the requirements and standards of the historic district ordinance. An identifying name will precede the word "district".
- (6) <u>Guidelines</u>. The adopted historic district design guidelines as stated in <u>Appendix D</u>, <u>Historic Preservation Guidelines</u>, of the Unified Development Code (UDC).
- (7) <u>Landmark Property</u>. A property or structure(s), not contiguous to or part of an existing historic district that is deemed worthy of preserving.
- (8) <u>Non-Contributing Structure or Property</u>. A building, site, structure, or object which does not add to the historical architectural qualities, historical associations, or archaeological value for which a property or district is significant because
 - (a) It was not present during the period of significance, or
 - (b) Due to alterations, disturbances, additions, or other changes it no longer possesses historic integrity reflecting its character at that time or is incapable of yielding important information about the period, or3.It does not independently meet the National Register criteria.
- (9) <u>Preservation District</u>. The area designated as having structures which may be suitable for inclusion in a historic district or districts.
- (C) <u>Historic Preservation Officer</u>. The Historic Preservation Officer (HPO) shall administer this section and advise the Historic Preservation Advisory Board on matters submitted to it.
- (D) <u>Designation Criteria</u>. The board may recommend to the commission and the City Council that certain properties be "landmark districts" and that specific areas be designated as "historic districts" as provided for in this Unified Development Code (UDC). Any such designation must comply with all limitations expressed Subsections (E)(5) and (E)(6) below. Such a property or district shall bear the word "landmark" or "historic" in their zoning designation.

Properties that are listed as a Recorded Texas Historic Landmark (RTHL), State Archeological Landmark (SAL) or listed on the National Register of Historic Places (NR) shall be designated as recognized local landmarks.

- (E) <u>Designation Procedures.</u>
 - (1) The City Council may designate by zoning ordinance certain areas as landmark or historic districts, providing they meet the criteria in Subsections (E)(5) and (E)(6). When so designated, the area shall bear the word "historic" or "landmark" in their zoning designation.
 - (2) The following steps shall be followed at every level in the recommendation and approval process:
 - (a) Public hearings shall be held and notices of same shall be posted, advertised, and notices sent in the manner prescribed under <u>Subsection (G)(6)</u>, <u>Public Hearing</u>, and other procedures specifically provided in the City's Unified Development Code.

- (b) Property owners and other interested parties may present testimony or documentary evidence that will become part of a record regarding the historic, architectural, or cultural importance of the proposed district. The record also may contain staff reports, public comments, or other evidence offered outside of the hearing and entered into the record.
- (3) The board shall make its recommendation to the Planning and Zoning Commission within a reasonable time period, allowing for deliberations and strict adherence to timeframes required for public hearings. The Planning and Zoning Commission shall schedule a public hearing to be held within 45-days of receiving the board's recommendation.
- (4) Upon designation of an area as a landmark or historic district, the designation should be recorded in the tax records of the City, and the City official zoning maps. All zoning maps should indicate the designated districts by an appropriate mark.
- (5) A historic landmark property may be a single property or structure not contiguous to or part of an existing historic district, but is deemed worth of preserving. A landmark district may be designated if the property meets one of the following:
 - (a) Possesses significance in history, architecture, archeology, and/or culture;
 - (b) Is associated with events that made a significant contribution to the broad patterns of local, regional, state and/or national history;
 - (c) Is associated with the lives of persons significant in the City's past;
 - (d) Embodies the distinctive characteristics of a type, period, and/or method of construction;
 - (e) Represents the work of a master designer, builder, and/or craftsman; or
 - (f) Represents an established and familiar visual historical feature of the City.
- (6) The board may recommend a historic district to the City Council to be designated if it:
 - (a) Contains a significant number of properties which meet one or more of the criteria for designation of a landmark as outlined in Subsection (E)(5) above, or
 - (b) Constitutes a distinct historical section of the City.
- (7) The boundaries of each designated historic district shall be specified in written detail and shall be filed in the City secretary's office for public inspection.
- (F) <u>Certificate of Appropriateness (COA) for Alteration or New</u> <u>Construction.</u>
 - (1) <u>Applicability of Ordinance.</u>
 - (a) <u>Included Properties</u>. The provisions of this ordinance shall apply only to those properties, hereinafter referred to as "applicable properties", which meet the following criteria:

- Either be a designated historical landmark or be wholly or partially located within a designated historic district, and
- (2) Either be a contributing property as defined in subsection B or be located within 200-feet of a contributing property.
- (b) <u>Excluded Properties</u>. Properties owned by a religious institution or used for religious purposes shall not be considered eligible for designation as a contributing property (and shall not be affected by adjacent contributing properties) unless they derive primary significance from either architectural distinction or historical importance
- (2) <u>COA Does Not Replace Other Codes</u>. The Certificate of Appropriateness (COA) is in addition to and does not replace any other city permits or codes that must be followed.
- (3) <u>Examples</u>. These are examples of situations that require a Certificate of Appropriateness (COA) for work performed on an applicable property. Additional information is located in the design guidelines contained in <u>Appendix D</u>, <u>Historic</u> <u>Preservation Guidelines</u>, of the Unified Development Code (UDC).
 - (a) Construction of a new building.
 - (b) Demolition or removal of an existing structure.
 - (c) Alterations to the façade, including additions and removals that will be visible from a public street.
 - (d) New improvements that would substantially obstruct the view of the main or front elevation as seen from a public street.
 - (e) Painting of a masonry surface not previously painted. For other painting, see design guidelines, residential properties.

Any addition or deletion of landscape materials or landscape design elements need not receive a Certificate of Appropriateness (COA) from the City Council. It is recommended, however, that all proposed landscaping used in the district be extracted from the "recommended plant list" as provided in the landscape ordinance of the City. City staff shall maintain a list of plant material that is appropriate for all designated historic areas.

Any person wishing to paint a structure within a historic district may do so without receiving a Certificate of Appropriateness (COA) from the board. City staff and/or the board shall provide review and comment as requested by the property owner about color selection and design. Such review and comment, however, shall not be binding.

The board may recommend guidelines to enable the Historic Preservation Officer (HPO) to issue a Certificate of Appropriateness (COA) for exterior restorations and renovations requiring a building permit.

(G) Application Procedure.

- <u>Application Form</u>. Prior to the commencement of any work requiring a COA the owner shall file with the Historic Preservation Officer (HPO) an application for such a certificate. The application shall contain:
 - (a) Name, address, telephone number of applicant(s), detailed description of proposed work.
 - (b) Location of the proposed work (street address) and photographs of the property and adjacent properties. (Historical photographs also may be helpful.)
 - (c) Elevation drawings of the proposed changes, if available, and preferably in color.
 - (d) Samples of materials to be used, if requested by the board.
 - (e) If applicable, a scale drawing of any signs showing the type of lettering to be used, all dimensions and colors, a description of materials be used, method of illumination (if any), and a plan showing the sign's location on the property.
 - (f) Site plan in accordance with the Unified Development Code, if applicable.
 - (g) Any other information which the board may deem necessary in order to visualize the proposed work, and any additional material the applicant wishes to submit.
- (2) <u>Building Permit</u>. A COA issued by the board is required before a building permit will be issued for any work.
- (3) <u>Time Frame for Actions</u>. The board shall deny, approve, or approve the COA with modifications within 60 days from receipt of the completed application and supporting documentation. The board shall hold a public hearing on the application at which an opportunity will be provided for proponents and opponents of the application to present their views.

Should the board not act within the 60-day period, the COA shall be automatically referred to the City Council for their approval or denial, following a public hearing.

- (4) <u>Written Decisions</u>. All decisions of the board shall be in writing. An approved Certificate of Appropriateness (COA) shall be sent to the applicant and a copy filed with the City secretary's office for public inspection. The board's decision shall state the reasons for denying or modifying any application.
- (5) <u>Standards for Approval</u>. The Historic Preservation Advisory Board must approve the application for a Certificate of Appropriateness (COA) if it determines that:
 - (a) For contributing structures, the application will not adversely affect the character of the site; and the proposed work is consistent with the regulations contained in this section and proposed preservation criteria; or
 - (b) For non-contributing structures, the proposed work is compatible with the historic district.
- (6) <u>Public Hearing</u>. A public hearing before the board is required as defined in subsection E.6 before a decision can be made on



a zoning recommendation forwarded to the Planning and Zoning Commission.

- (a) The board shall hold a public hearing on all actions considered and appeals made to it. Said public hearing shall be held, when necessary, on the third Thursday of the month. In cases where this "regularly scheduled" meeting date is not appropriate (e.g., in cases as set forth under section I, emergency procedure) an alternative meeting date will be set.
- (b) Written notice of the public hearing shall be sent to the applicant, all persons who are owners of real property lying within 200 feet of the subject property and to all other persons deemed by the board to be affected.
- (c) Written notice shall be given not less than ten days before the date set for the public hearing to all such owners of record as the ownership appears on the current on-line tax roll. The notice may be served by deposition of the same, properly addressed and postage paid, in the U.S. Post Office.
- (H) Actions After Board Decision.
 - (1) <u>Appeal Process</u>. If the Certificate of Appropriateness (COA) is denied, the applicant may appeal to the City Council by filing a written notice with the Historic Preservation Officer (HPO) within ten business days after the decision of the board. In considering an appeal, the sole issue before the City Council shall be whether the board erred in its decision. The City Council shall consider the same standards and evidence that was considered in making the decision. Appeal to the City Council constitutes the final administrative remedy.

If the Certificate of Appropriateness (COA) is approved, any property owner within the subject historic district aggrieved by any decision of the board may appeal to the City Council. Said appeals may be made by filing a written notice with the Historic Preservation Officer (HPO) within ten business days after the decision of board.

- (2) <u>Reapplication</u>. If an appeal is denied by both the board and the City Council, no further applications may be considered for the subject matter of the denied Certificate of Appropriateness (COA) for one (1) year from the date of the final decision unless:
 - (a) The Certificate of Appropriateness (COA) has been denied without prejudice; or
 - (b) The board waives the time limitation because it that there are changes or circumstances sufficient to warrant a new hearing. A simple majority vote by the board is required to grant the request for the waiver of the time limitation.
- (3) <u>Suspension of Work</u>. After the work authorized by the Certificate of Appropriateness (COA) is commenced, the applicant must make continuous progress towards completion of the work, and shall not suspend or abandon the work for a period of more than 180 days. The Historic Preservation Officer (HPO) and/or building official may, in writing, authorize a suspension of work for a period greater than 180 days upon

written request by the applicant showing circumstances beyond his control.

- (I) <u>Emergency Procedure</u>. If any applicable structure is damaged and the building official determines that it is a public safety hazard or will suffer additional damage without immediate repair, the building official may allow the property owner to temporarily protect the structure whether or not the materials used conform to the guidelines. However, in such a case, the property owner must then apply for a Certificate of Appropriateness (COA) for the restoration, rebuilding, remodeling, demolition or removal of the structure within ten days of the occurrence that caused the damage. The temporary protection authorized under this subsection must not permanently alter the architectural features of the structure.
- (J) <u>Demolition</u>.
 - (1) <u>Requires a Certificate of Appropriateness (COA)</u>. A Certificate of Appropriateness (COA) is required prior to receiving a permit for demolition of a property within a historic district, including secondary buildings. An application for demolition of a contributing structure on the grounds of hardship may be filed. The applicant must establish the following elements to prove hardship:
 - (a) The property is incapable of earning a reasonable return, regardless of whether that return represents the most profitable return possible; and
 - (b) The property cannot be adapted for any other use, whether by the current owner or by a purchaser, which would result in a reasonable return; and
 - (c) Efforts to find a purchaser interested in acquiring the property and preserving it have failed; and/or
 - (d) The structure or property is in such condition as to be irreparably damaged and as such poses a nuisance to the surrounding area and is a "threat" to the health, safety and general welfare of the community.
 - (2) <u>Demolition Delay</u>. The Historic Preservation Officer (HPO) upon receipt of an application for a demolition permit of a subject property designation as a historic landmark or located within a designated historic district shall forward on the application for demolition to the Historic Preservation Advisory Board (HPAB) for consideration at their next regularly scheduled meeting.
 - (a) The issuing of a demolition permit shall be delayed for minimum of 60-days from the date of approval of an application by the Historic Preservation Advisory Board (HPAB).
 - (b) During this 60-day delay, the Historic Preservation Officer (HPO) shall work with the Historic Preservation Advisory Board to notify all potentially interested parties of the pending demolition in order to allow such parties to take whatever steps they deem appropriate to accomplish the preservation of the subject property.
 - (c) If it is determined by the Director of Planning and Zoning in consultation with the Historic Preservation Officer (HPO) that a property poses an immediate threat to the

public health and safety, this determination shall be reported to the City manager who may instruct the building official to issue a demolition permit without delay.

- (3) <u>Expiration</u>. A Certificate of Appropriateness (COA) for the demolition or removal expires if the work authorized by the certificate for demolition or removal is not commenced within 180 days from that date of the issuance of the certificate for demolition.
- (K) <u>Enforcement</u>. All work performed pursuant to a Certificate of Appropriateness (COA) issued under this Unified Development Code (UDC) shall conform to all requirements included therein. It shall be the duty of the building inspection department to periodically inspect any such work to assure compliance. In the event work is found that is not being performed in accordance with the Certificate of Appropriateness (COA), the building inspection department may suspend the Certificate of Appropriateness (COA), issue a stop work order and all work shall immediately cease. No further work shall be undertaken on the project as long as a stop work order is in effect. A Certificate of Appropriateness (COA) may be reinstated, any stop work order lifted, and work may resume upon assurance that compliance will henceforth exist.
- (L) <u>Ordinary Maintenance</u>. Nothing in this section shall be construed to prevent the ordinary maintenance and repair of any exterior architectural feature of a landmark or property within a historic district that does not involve a change in design or material. In-kind replacement or repair is included in this definition of ordinary maintenance.
- (M) <u>Preservation Incentives</u>. To promote the goal of stabilizing and improving values of properties within the district, and encourage the rehabilitation and stabilization of structures, the City Council by resolution may offer tax incentives.
- (N) <u>Minimum Maintenance Standards</u>. No owner or person with an interest in real property designated as a landmark or a property located within a district shall permit the property to fall into a serious state of disrepair so as to result in the significant deterioration of any exterior architectural feature which would, in the judgment of the HPAB, create a detrimental effect upon the historic character of the landmark or district.
 - Serious disrepair and significant deterioration examples. Examples of serious disrepair or significant deterioration include:
 - (a) Deterioration of exterior walls, foundations, or other vertical support that causes leaning, sagging, splitting, listing, or buckling.
 - (b) Deterioration of external chimneys that causes leaning, sagging, splitting, listing, or buckling
 - (c) Deterioration or crumbling of exterior plaster finishes, surfaces or mortars.
 - (d) Ineffective waterproofing of exterior walls, roofs, and foundations, including broken windows or doors.
 - (e) Defective protection or lack of weather protection for exterior wall and roof coverings, including lack of paint, or weathering due to lack of paint or other protective covering.

- (f) Rotting, holes, and other forms of material decay.
- (g) Deterioration of exterior stairs, porches, handrails, window and door frames, cornices, entablatures, wall facings, and architectural details that causes delamination, instability, loss of shape and form, or crumbling.
- (h) Deterioration that has a detrimental effect upon the special character of the district as a whole or the unique attributes and character of the contributing structure.
- (i) Deterioration of any exterior feature so as to create or permit the creation of any hazardous or unsafe conditions to life, health, or other property.
- (O) <u>Procedure to Mitigate Demolition by Neglect</u>. Demolition by neglect refers to the gradual deterioration of a property when routine or minimum maintenance is not performed. The HPO and the development services department staff shall work together in an effort to reduce demolition by neglect involving landmarks or properties located within districts within the City. A demolition by neglect citation as determined by the HPAB may be issued against the owner of the property for failure to comply with the minimum maintenance standards by permitting the subject property to exhibit serious disrepair or significant deterioration as outlined in section N herein.
 - (1) Due to the time-consuming nature of pursuing enforcement under this section, no more than one (1) property will be under consideration during each of the following quarters (January-March, April-June, July-September, and October- December).
 - (2) While the HPO will act as the point of contact, the development services department staff shall, when needed, assist with inspections. If there is a dispute between the HPO and development services department staff, the City manager may be consulted as a mitigating party.
 - (3) <u>Citation Procedures</u>. The procedure for citing a property for Demolition by Neglect shall be as follows:
 - (a) Initial identification is made by visual inspection of the area by the HPO or an HPAB member or by referral from someone in the area. All referrals shall be made in writing and shall be submitted to the HPO.
 - (b) Once the initial identification is made, followed by a preliminary determination by the HPO, the property owner shall be notified by US mail of the defects of the building and informed of various incentive programs that may be available for repair. The owner is given 30 days in which to respond to the preliminary determination by submitting a stabilization proposal to HPO. The stabilization proposal will be presented to the HPAB at the next available meeting. If the HPAB approves the proposal, a Certificate of Appropriateness (COA), if necessary, may be issued administratively by the HPO. The approval will detail the specific work which is necessary to correct the demolition by neglect conditions, as well as a time period to begin and complete the work. The HPO shall update the HPAB on the status of the property every 30 days once work begins on the property.

- (c) If the property owner receives the letter regarding the preliminary determination, but fails to respond, a second notice shall be sent in the same manner as described above.
- (d) If the property owner fails to receive and/or respond to the letter regarding the preliminary determination after two attempts, the matter returns to the HPAB for a citation hearing. The HPO shall send a third notice via certified mail informing the owner of the hearing, the property is posted with a notice of the violation in accordance with the provisions of this Article, and a public hearing on the citation is scheduled.
- (e) At the public hearing the owner is invited to address the HPAB's concerns and to show cause why a citation should not be issued. The HPAB may act to approve any proposed work, defer the matter to give the owner more time either to correct the deficiencies or make a proposal for stabilization, or issue a citation to the owner of the property for failure to correct the demolition by neglect conditions.
- (f) If the owner is cited for the condition of demolition by neglect of the property, he is given 14 days to submit a stabilization proposal to the HPO, and at the discretion of the HPAB, up to one (1) year to correct the defects. The HPO shall update the HPAB on the status of the property every 30 days once work begins on the property.
- (g) If the owner does respond with a stabilization proposal, the matter is turned over to the City Attorney in which case the citation will be taken forward to the municipal court where the City Attorney shall request the court allow the property owner the time prescribed by the HPAB to correct the defects as described in section F.

SUBSECTION 6.04: - NORTH GOLIAD CORRIDOR OVERLAY (NGC OV) DISTRICT

- (A) <u>Purpose</u>. The North Goliad Corridor Overlay District is a specialized zoning district overlay along North Goliad Street beginning north of the Downtown District and terminating at Live Oak Street. This Corridor has been identified as one of the important entry points into the City of Rockwall. The district has been established to protect scenic and historic qualities through the use of additional development criteria. The district establishes design standards to guide the new construction and rehabilitation of buildings, streetscapes and architectural styles consistent with the existing historic residential homes and businesses located along the corridor.
- (B) <u>Application and Boundaries</u>. The boundaries of the North Goliad Corridor Overlay District are as established in the official zoning map of the City of Rockwall. The boundary generally extends from Olive Street north to Live Oak and being more particularly described herein as Exhibit "A" [Ord. No. 07-30, Exhibit A which is on file in the City secretary's office]. use or change of use within the North Goliad Corridor Overlay District.

All property developed within the Overlay District must meet both the terms and requirements of the underlying zoning classification

applicable to the property and the provisions set forth in the Overlay District. The most restrictive requirement applicable to the property shall apply.

(C) <u>Architectural Standards</u>. Most of the historic architecture of the district does not follow one specific style, but is influenced by many. The development along the corridor is an eclectic mix of buildings, but there is a similar vocabulary in the building design and construction materials. The development for the residential and commercial buildings shall generally fit within one or more of the following architectural styles.

FIGURE 14: BUNGALOW



(1) <u>Bungalow</u>. The bungalow style is a unique house type that borrows from other cultures, but is a truly American design. Developed on the west coast, the bungalow reduces the distinction between inside and outside space, reflecting open practical living. It is generally a low, small house that used natural materials and relief on simplified design. The roof structure is most often broad gables, often with a separate lower gable covering the porch, although hipped roof structures are also common. There is little ornamentation, and what is found is of simplified design. The first bungalow development period was from 1895 to 1915.

FIGURE 15: COTTAGE



(2) <u>Cottage</u>. A cottage is basically a small frame single-family home that does not use any particular architectural style or ornamentation pattern. Roof styles vary, but most often use gable, hip or a combination of the two. This is a style that often borrows elements from classic styles, but does not incorporate other elements that make the style unique.

FIGURE 16: CRAFTSMAN



(3) <u>Craftsman</u>. An extension of the early bungalow, the craftsman design included a low-pitched gabled roof with a wide, unenclosed eave overhang. Roof rafters are usually exposed and decorative beams or braces are commonly added under gables. Porches are either full or partial-width, with a roof often supported by tapered square columns. The most distinctive features of this are the junctions where the roof joins the wall, where the most ornamentation occurs. This was the dominant style for smaller homes from 1905 to early 1920s. The popularity of the style faded quickly, however, and few were built after 1930.

FIGURE 17: FOLK VICTORIAN



(4) <u>Folk Victorian</u>. The folk Victorian style uses a simple, folk type house style that is often one (1) story and has a roof that is gabled or hipped (pyramidal). It lacks the intricate, irregular roof structure of the Queen Anne style, but includes ornamentation common to Victorian-style detailing, especially spindle work. Facades are generally symmetrical.

FIGURE 18: QUEEN ANNE



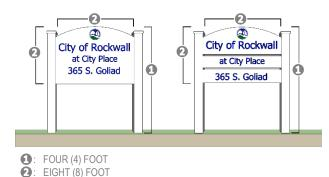
- (5) <u>Queen Anne</u>. The Queen Anne architectural style was common from about 1880 to 1910. Identifying features include a steeply pitched, irregular shaped roof, often with a dominant front-facing gable, patterned shingles, cutaway bay windows, and other features to avoid a smooth walled appearance. The decorative detailing is usually of two types:
 - (a) Spindle work includes turned posts and may also include decorative gables and ornamentation under the wall overhangs.
 - (b) Free classic detailing uses classical columns, instead of delicate turned posts, and other ornamentation is less "lacy" and delicate than that found in spindle work. This style became common after 1890.
- (D) <u>Building Design</u>. The height of new buildings shall not exceed this Unified Development Code standards: generally, one (1) and two (2) stories are allowed (36 feet maximum). New building additions and alterations should be compatible with the adjoining area and not exceed height, lot coverage and floor area ratio requirements as specified in this Unified Development Code.
 - The use of consistent architectural styles from the years 1870 to 1940 is strongly encouraged rather than additions or alterations from more recent or different design styles (see architectural styles in subsection C of this section for examples).
 - New construction should include elements such as cladding, roofing material, roof structure and ornamentation common to the district.
 - The existing pattern of building facades generally respecting pedestrian or human scale design should be incorporated into

CITY OF ROCKWALL | UNIFIED DEVELOPMENT CODE

new development projects. Roof types generally associated with residential buildings such as gable, hip or gambrel are also appropriate for structure within the North Goliad Corridor Overlay District.

- All decorative fixtures, including awnings, signs and lighting, shall be integrated with other design elements of the structures.
- Building elevations shall be submitted as part of the development application for review by the Historic Preservation Advisory Board who shall make its recommendations to Planning and Zoning Commission. Perspectives, accurate sections or a model of the project may be required to depict the height, mass and scale of the proposed project with respect to its setting and adjacent development.
- (E) <u>Parking Area Restrictions</u>. Any surface parking shall be provided in well-screened parking lots at the rear or behind the main facade of the building. All parking structures shall adhere to the standards of this Unified Development Code and any additional requirements of the underlying zoning district.
- (F) <u>Cross Access</u>. Cross access easements may be required by the planning commission and/or City Council at the time of site plan approval or platting to ensure access between adjoining properties and to reduce the number of needed curb cuts.
- (G) <u>Accessory Buildings</u>. New accessory or outbuildings, including garages and enclosures for service areas, trash or recycle containers, or storage structures should be compatible with materials, textures, colors and architectural styles of the principle buildings.
- (H) <u>Landscaping Standards</u>. Existing trees should be retained where possible. Street trees and other sidewalk area landscaping shall be incorporated if pedestrian circulation will not be obstructed. Front yards should be landscaped compatible with the majority of neighboring properties. All sites shall, as a minimum, meet the requirements of <u>Article 08</u>, <u>Landscape Standards</u>.
- (I) <u>Signs</u>. All signs shall comply with <u>Chapter 32</u>, <u>Signs</u>, of the <u>Municipal Code of Ordinances</u> and the underlying zoning district that applies to the North Goliad Corridor Overlay District and to the following additional standards. Signs shall be freestanding with two support standards. The maximum size shall be 16 square feet and shall not impede pedestrian or motor vehicle traffic. Monument signs are not allowed. All lighted signs shall be indirectly light no direct or internally light sign shall be allowed. All lighting elements such as wires, junction boxes, transformers, switches and panel boxes shall be concealed from view.

FIGURE 19: SIGNAGE REQUIREMENTS



- (J) <u>Lighting Standards</u>. In addition to the requirements of the outdoor lighting requirements no light pole, pole base or combination thereof shall exceed 20 feet in the North Goliad Corridor Overlay District. All lighting fixtures shall focus light downward and be contained on the site. Lighting elements shall be incandescent, metal Halide, or halogen only. No HID or fluorescent lights (except fluorescent bulbs that screw into standard socket fixtures) may be used on the exterior of buildings. All street lighting shall meet the specifications for a B1 & B2 contained in <u>Subsection (I)</u>, <u>Streetscape Elements</u>, of Section 04.07, <u>Downtown (DT) District</u>, of the Unified Development Code (UDC).
- (K) <u>Variance</u>. The City Council may, upon request from the applicant, grant a variance to any provision of this section where unique or extraordinary conditions exist or where strict adherence to the provisions of this section would create a hardship. Approval of any variance to any provision of this section shall require City Council approval by a three-quarter majority vote of those City Council members present with a minimum of four affirmative votes.

SUBSECTION 6.05: - SOUTHSIDE RESIDENTIAL NEIGHBORHOOD OVERLAY (SRO) DISTRICT

- (A) <u>Purpose</u>. The purpose of the overlay district is to provide the flexibility necessary for allowing infill and redevelopment of the Southside Neighborhood, while maintaining and protecting the character and integrity of the existing neighborhood.
- (B) <u>Other Requirements</u>. Any requirements not specifically stated in this section shall comply with the Single-Family 7 (SF-7) District requirements.
- (C) Area Requirements.
 - (1) Minimum lot area: 5,000 square feet.
 - (2) Maximum number of single-family detached dwellings units per lot: One.
 - (3) Minimum square footage per dwelling unit: 900 square feet.
 - (4) Minimum lot frontage on a public street: 50 feet.
 - (5) Minimum lot depth: 100 feet.
 - (6) Minimum depth of front yard setback: 20 feet.
 - (7) Minimum depth of rear yard setback: 10 feet.
 - (8) Minimum width of side yard setback:

- (a) Internal lot: 6 feet.
- (b) Abutting street: 15 feet.
- (c) Abutting an arterial: 20 feet.
- (9) Minimum distance between separate buildings on the same lot or parcel of land: ten feet.
- (10) Minimum length of driveway pavement from the public right-ofway for rear or side yards: 20 feet.
- (11) Maximum building coverage as a percentage of lot area: 40%.
- (12) Maximum building height: 32 feet.
- (13) Minimum number of paved off-street parking spaces required for:
 - (a) One single-family dwelling unit: Two (2) Parking Spaces. An enclosed garage shall not be considered in meeting the off-street parking requirements.
 - (b) All other uses: see <u>Article 06</u>, <u>Parking and Loading</u>, of the <u>Unified Development Code (UDC)</u>.
- (D) <u>Consideration of Special Request in Furtherance of Neighborhood</u> <u>Preservation</u>. The City Council may consider special requests in furtherance of neighborhood preservation and enhancement within the established neighborhood preservation overlay district. Such requests may include, but not necessarily be limited to neighborhood signage plans, the use of alternate building materials reductions in the building setbacks, or other requests submitted for consideration to the planning and zoning department.

Upon receipt of such requests, the Planning and Zoning Commission shall review the case and forward a recommendation to the City Council for consideration. The City Council may approve special request. Any such approval shall preempt any other underlying zoning restrictions in the Unified Development Code (UDC). Such special requests may be denied by the City Council by the passage of a motion to deny.

Special requests shall not include any request to change the land use of a property.

SUBSECTION 6.06: IH-30 OVERLAY (IH-30 OV) DISTRICT

- (A) <u>Purpose</u>. The intent of the IH-30 Overlay (IH-30 OV) District is to provide for consistent development of office, retail and commercial areas in concert with the most efficient and aesthetically pleasing appearance of the frontage, which serves as the initial impression to those visiting and passing through the City of Rockwall. In order to ensure that the visual impact of development does not detrimentally affect the area in which it is proposed, landscaping plans, building elevations and site plans are required. Architectural compatibility will be reviewed through the Architectural Review Board (ARB). These development requirements shall apply to non-residential and multi-family land uses only, single-family land uses shall be excluded from these standards except as otherwise stated.
- (B) <u>Application and Boundaries</u>. The IH-30 Overlay (IH-30 OV) District includes the entirety of all properties which adjoin or are located within 500-feet of the future right-of-way of IH-30. The IH-30 Overlay (IH-30 OV) District spans east to west along IH-30 from the eastern city limits (approximately 3,600-feet east of FM 549), west to the

western city limit line along Lake Ray Hubbard. The standards and regulations set forth in the IH-30 Overlay (IH-30 OV) District are superimposed and shall supersede the standards and regulations of any underlying zoning district which are in conflict.

(C) <u>Overlay District Standards</u>. If any portion of a property is situated within the boundaries of the IH-30 Overlay (IH-30 OV) District, the entire property shall be subject to the requirements of <u>Section 06.02</u>, <u>General Overlay District Standards</u>.

SUBSECTION 6.07: SH-205 OVERLAY (SH-205 OV) DISTRICT

- (A) <u>Purpose</u>. The intent of the SH-205 Overlay (SH-205 OV) District is to provide for consistent development of office, retail and commercial areas in concert with the most efficient and aesthetically pleasing appearance of the frontage, which serves as the initial impression to those visiting and passing through the City of Rockwall. In order to ensure that the visual impact of development does not detrimentally affect the area in which it is proposed, landscaping plans, building elevations and site plans are required. Architectural compatibility will be reviewed through the Architectural Review Board (ARB). These development requirements shall apply to non-residential and multi-family land uses only, single-family land uses shall be excluded from these standards except as otherwise stated.
- (B) <u>Application and Boundaries</u>. The SH-205 Overlay (SH-205 OV) District includes the entirety of all properties which adjoin or are located within 200-feet of the future right-of-way of SH-205. The SH-205 Overlay (SH-205 OV) District spans north to south along SH-205 from the intersection point of SH-205 and FM 740, south to the southern city limits (approximately 2,800-feet south of FM-1139). The standards and regulations set forth in the SH-205 Overlay (SH-205 OV) District are superimposed and shall supersede the standards and regulations of any underlying zoning district which are in conflict.
- (C) <u>Overlay District Standards</u>. If any portion of a property is situated within the boundaries of the SH-205 Overlay (SH-205 OV) District, the entire property shall be subject to the requirements of <u>Section</u> <u>06.02</u>, <u>General Overlay District Standards</u>.

SUBSECTION 6.08: SCENIC OVERLAY (SRO) DISTRICT

(A) *Purpose*. The Scenic Overlay (SOV) District is a specialized overlay district along FM-740 which has been identified in the Comprehensive Plan as a scenic thoroughfare. The identified scenic aspects of FM-740 include views of the lake, existing natural topography, and existing natural landscaping. The district has been established to protect scenic or historic qualities through the use of additional development criteria and by requiring uses compatible with both existing uses and with the visual environment. The development requirements for non-residential uses are more restrictive than in other commercial classifications in order to encourage development that will protect and enhance the existing views, topography, landscape and quality of development. This district is designed to be primarily an office and retail/commercial shopping district with an intensity of uses normally found along major thoroughfares; however, these uses may be located close to residential areas. The type of allowed uses and the more restrictive development requirements provide protection for residential areas. In order to ensure that the visual impact of development does not



detrimentally affect the area in which it is proposed, landscaping plans, building elevations and site plans are required. Architectural compatibility will be reviewed through the Architectural Review Board (ARB).

- (B) <u>Application and Boundaries</u>. The Scenic Overlay (SOV) District shall apply to all property located within the established boundary along FM-740 (as set forth in Ordinance No. 87-64). Property that has been zoned, platted and site planned at the time of adoption of the ordinance, from which this section is derived, shall be exempted from the provisions of this section unless and until an application for zoning, platting, or site planning is re-submitted on the property. All property developed within the Scenic Overlay (SOV) District must meet both the terms and requirements of the underlying zoning classification applicable to the property and the provisions set forth in the Scenic Overlay (SOV) District. The most restrictive requirement applicable to the property shall apply.
- (C) <u>Overlay District Standards</u>. If any portion of a property is situated within the boundaries of the Scenic Overlay (SOV) District, the entire property shall be subject to the requirements of <u>Section 06.02</u>, <u>General Overlay District Standards</u>.

SUBSECTION 6.09: SH-66 OVERLAY (SH-66 OV) DISTRICT

- (A) Purpose. The SH-66 Overlay (SH-66 OV) District is a specialized overlay district along SH-66 and Washington Street between Lake Ray Hubbard and SH-205, which has been identified as one of the important entry points into the City of Rockwall. The identified important scenic aspects of this corridor include views of the lake, existing natural topography, and existing natural landscaping adjacent to residential neighborhoods. The district has been established to protect scenic or historic qualities through the use of additional development criteria, and by requiring uses compatible with both existing uses and with the visual environment. The development requirements for non-residential uses are more restrictive than in other commercial classifications in order to encourage development that will protect and enhance the existing views, topography, landscape and quality of development. This district is designed to be primarily an office and retail/commercial shopping district with an intensity of uses normally found along major thoroughfares; however, these uses may be located close to residential areas. The type of allowed uses and the more restrictive development requirements provide protection for residential areas. In order to ensure that the visual impact of development does not detrimentally affect the area in which it is proposed, landscaping plans, building elevations and site plans are required. Architectural compatibility will be reviewed through the Architectural Review Board (ARB).
- (B) <u>Application and Boundaries</u>. The SH-66 Overlay (SH-66 OV) District shall apply to all property located within the established boundary along SH-66 and Washington Street, between Lake Ray Hubbard and SH-205 (as set forth in Ordinance No. 01-18). Property that has been zoned, platted and site planned at the time of adoption of the ordinance, from which this section is derived, shall be exempted from the provisions of this section unless an application for zoning, platting, or site planning is resubmitted on the property. All property developed within the SH-66 Overlay (SH-66 OV) District must meet both the terms and requirements of the underlying zoning classification applicable to the property and the provisions set forth

in the SH-66 Overlay (SH-66 OV) District. The most restrictive requirement applicable to the property shall apply.

(C) <u>Overlay District Standards</u>. If any portion of a property is situated within the boundaries of the SH-66 Overlay (SH-66 OV) District, the entire property shall be subject to the requirements of <u>Section 06.02</u>, <u>General Overlay District Standards</u>.

SUBSECTION 6.10: SH-205 BY-PASS OVERLAY (SH-205 BY OV) DISTRICT

- (A) <u>Purpose</u>. The intent of the SH-205 By-Pass Overlay (SH-205 BY OV) District is to provide for consistent development of office, retail and commercial areas in concert with the most efficient and aesthetically pleasing appearance of the frontage, which serves as the initial impression to those visiting and passing through the City of Rockwall. In order to ensure that the visual impact of development does not detrimentally affect the area in which it is proposed, landscaping plans, building elevations and site plans are required. Architectural compatibility and plan review shall be conducted through the Architectural Review Board (ARB). These development requirements shall apply to non-residential and multi-family uses only. All other residential uses shall be excluded from these standards except as otherwise stated.
- (B) <u>Application and Boundaries</u>. The SH-205 By-Pass Overlay (SH-205 BY OV) District includes the entirety of all properties which adjoin or are located within 500-feet of the current and future right-of-way of John King Boulevard. The SH-205 By-Pass Overlay (SH-205 BY OV) District extends along the current and future right-of-way of John King Boulevard to the existing city limits. The standards and regulations set forth in the SH-205 By-Pass Overlay (SH-205 BY OV) District are superimposed and shall supersede the standards and regulations of any underlying zoning district which are in conflict.
- (C) <u>Overlay District Standards</u>. If any portion of a property is situated within the boundaries of the SH-205 By-Pass Overlay (SH-205 BY OV) District, the entire property shall be subject to the requirements of <u>Section 06.02</u>, <u>General Overlay District Standards</u>.
- (D) <u>Special District Requirements</u>.
 - (1) <u>Residential Frontage Requirements</u>. To ensure proper separation of residential land uses from John King Boulevard all residential developments that have direct frontage on John King Boulevard shall utilize one (1) or a combination of the following design alternatives along the entire frontage of John King Boulevard:
 - (a) <u>Increased Landscape Buffer</u>. A minimum of a 100-foot landscape buffer maybe substituted for the required landscape buffer as depicted in Design Alternative #1.
 - (b) <u>Increased Rear Yard Building Setback</u>. A minimum of 50foot rear yard building setback may be incorporated adjacent to the required landscape buffer as depicted in Design Alternative #2.
 - (c) <u>Incorporation of a Slip Street</u>. A slip street -- meeting the Engineering Department's requirements for right-of-way design -- may be incorporated adjacent to and running parallel with the required landscape buffer. Homes are

permitted to front or side to the slip street. Examples of this design alternative are depicted in Design Alternative #3 and Design Alternative #4.

- (d) <u>Incorporation of an Eyebrow</u>. An eyebrow street meeting the -- Engineering Department's requirements for right-ofway design -- with a minimum cluster of five (5) homes and a maximum cluster of 12 homes can be incorporated with a 30-foot landscape buffer. All homes should front onto the eyebrow street and have a minimum of a 25-foot front yard building setback. An example of this design alternative is depicted Design Alternative #5.
- (2) Design Alternatives.

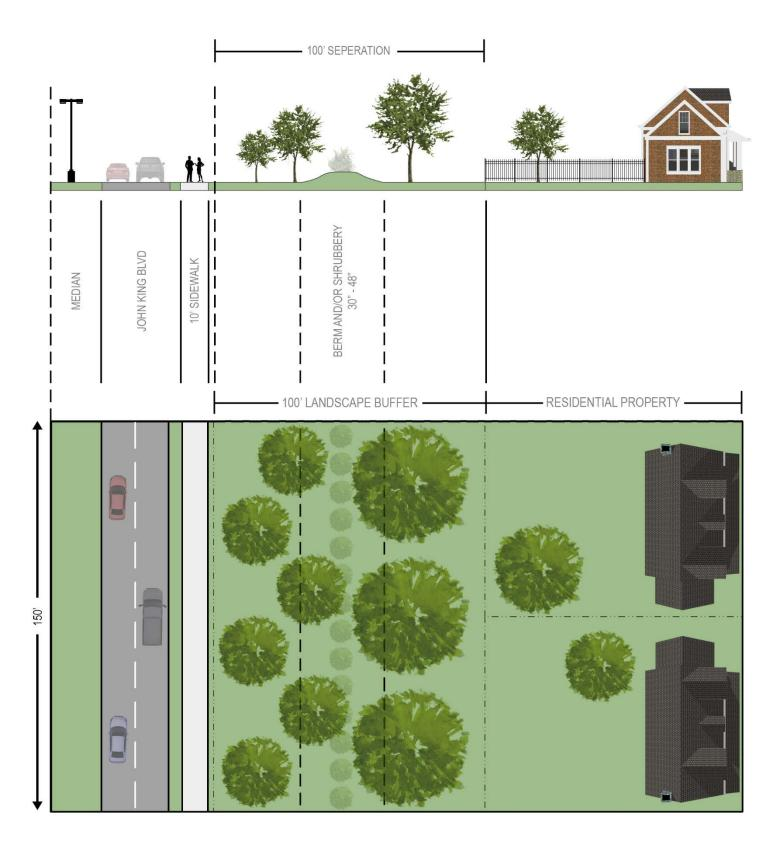


FIGURE 21: DESIGN ALTERNATIVE #2; INCREASED BUFFER

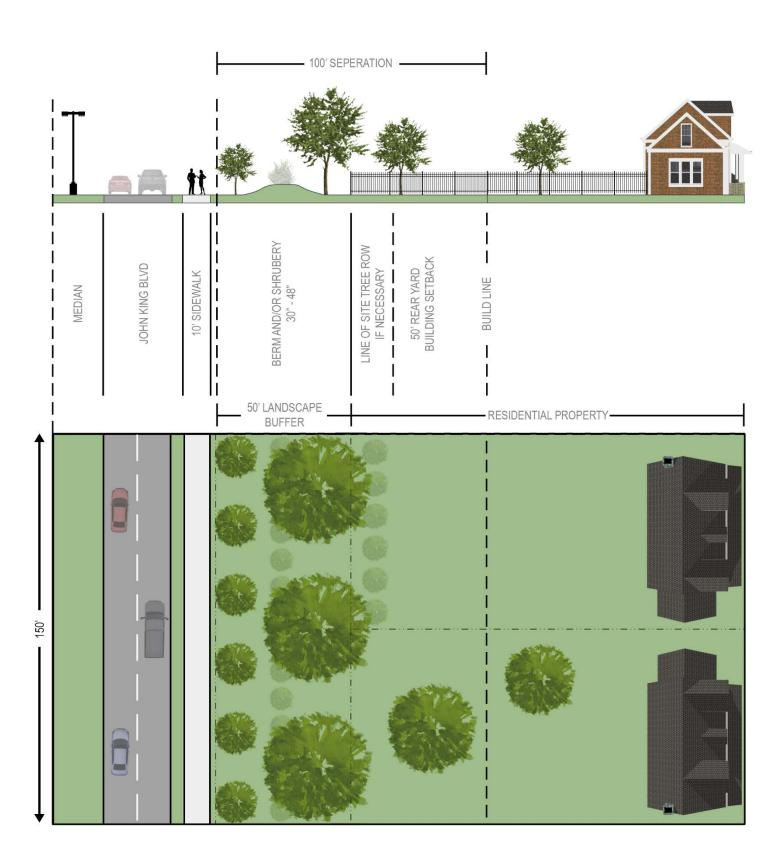


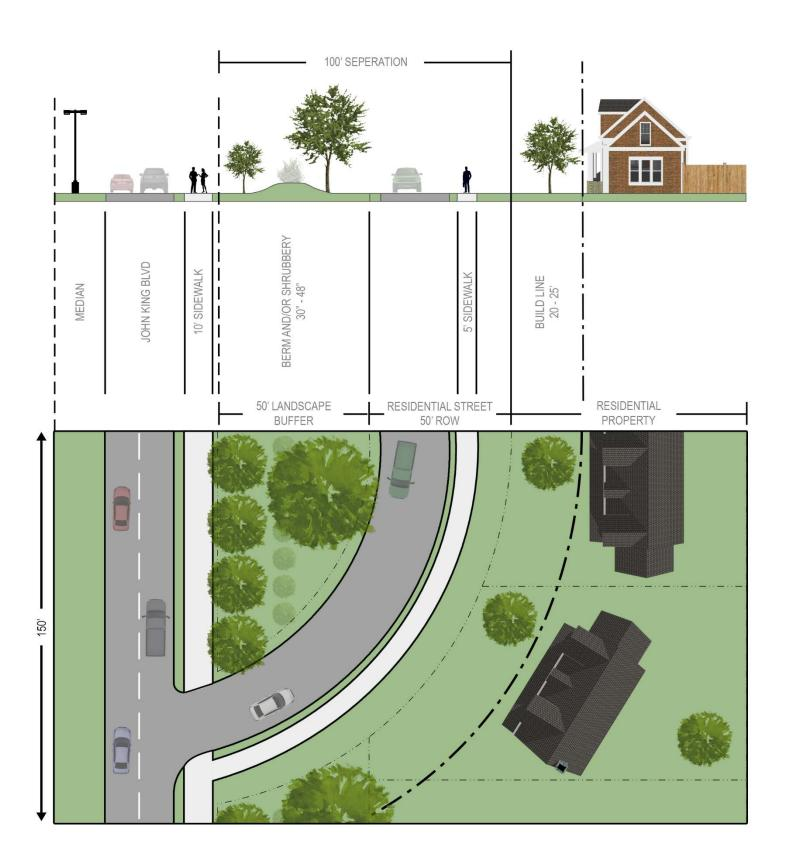
FIGURE 22: DESIGN ALTERNATIVE #3; SLIP STREET



FIGURE 23: DESIGN ALTERNATIVE #4; SLIP STREET

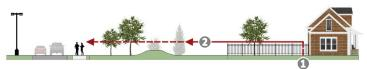


FIGURE 24: DESIGN ALTERNATIVE #5; EYEBROW STREET



(3) <u>Line of Sight Requirements</u>. Homes that back to a required landscape buffer should be built in such a manner where the required berm visually impairs visibility to John King Boulevard. In cases where a berm proves to be ineffective at screening traffic from John King Boulevard (*due to topography, height, etc.*) the developer shall be responsible for incorporating additional landscaping to provide sufficient screening in the required landscape buffer. This will be reviewed by the Planning and Zoning Commission at the time of site plan.

FIGURE 25: LINE-OF-SITE REQUIREMENTS



 REPRESENTS THE LINE OF SIGHT AT SIX (6) FEET FROM GRADE.
 THE SOLID *RED LINE* SHOWS THAT THE VISIBILITY IS IMPAIRED FROM JOHN KING BOULEVARD BY EITHER [1] A ROW OF TREES OR [2] A BERM AND ROW OF SHRUBBERY.

SUBSECTION 6.11: NORTH SH-205 OVERLAY (N. SH-205 OV) DISTRICT

- (A) <u>Purpose</u>. The intent of the North SH-205 Overlay (N. SH-205 OV) District is to provide for consistent development of office, retail and commercial areas in concert with the most efficient and aesthetically pleasing appearance of the frontage, which serves as the initial impression to those visiting and passing through the City of Rockwall. In order to ensure that the visual impact of development does not detrimentally affect the area in which it is proposed, landscaping plans, building elevations and site plans are required. Architectural compatibility will be reviewed through the Architectural Review Board (ARB). These development requirements shall apply to non-residential and multi-family land uses only, single-family land uses shall be excluded from these standards except as otherwise stated.
- (B) <u>Application and Boundaries</u>. The North SH-205 Overlay (N. SH-205 OV) District includes the entirety of all properties which adjoin or are located within 500-feet of the current or future right-of-way of N. SH-205. The North SH-205 Overlay (N. SH-205 OV) District spans north to south along SH-205 from the northern city limits (approximately 4,200-feet north of FM-552), south to the intersection point of SH-205 and Health Street. The standards and regulations set forth in the North SH-205 Overlay (N. SH-205 OV) District are superimposed and shall supersede the standards and regulations of any underlying zoning district which are in conflict.
- (C) <u>Overlay District Standards</u>. If any portion of a property is situated within the boundaries of the North SH-205 Overlay (N. SH-205 OV) District, the entire property shall be subject to the requirements of <u>Section 06.02</u>, <u>General Overlay District Standards</u>.

SUBSECTION 6.12: EAST SH-66 OVERLAY (E. SH-66 OV) DISTRICT

(A) <u>Purpose</u>. The intent of the East SH-66 Overlay (E. SH-66 OV) District is to provide for consistent development of office, retail and commercial areas in concert with the most efficient and aesthetically pleasing appearance of the frontage, which serves as the initial impression to those visiting and passing through the City of Rockwall. In order to ensure that the visual impact of development does not detrimentally affect the area in which it is proposed, landscaping plans, building elevations and site plans are required. Architectural compatibility will be reviewed through the Architectural Review Board (ARB). These development requirements shall apply to non-residential and multi-family land uses only, single-family land uses shall be excluded from these standards except as otherwise stated.

- (B) <u>Application and Boundaries</u>. The East SH-66 Overlay (E. SH-66 OV) District includes the entirety of all properties which adjoin or are located within 500-feet of the current or future right-of-way of E. SH-66. The East SH-66 Overlay (E. SH-66 OV) District extends from FM-1141 to the east approximately 2,700-feet, and on property that lies within 500-feet of the south right-of-way line of SH-66 beginning at a point approximately 2,700-feet east of FM-1141 and then continuing east to FM-549. The standards and regulations set forth in the East SH-66 Overlay (E. SH-66 OV) District are superimposed and shall supersede the standards and regulations of any underlying zoning district which are in conflict.
- (C) <u>Overlay District Standards</u>. If any portion of a property is situated within the boundaries of the East SH-66 Overlay (E. SH-66 OV) District, the entire property shall be subject to the requirements of Section 06.02, General Overlay District Standards.

SUBSECTION 6.13: FM-549 OVERLAY (FM-549 OV) DISTRICT

- (A) <u>Purpose</u>. The intent of the FM-549 Overlay (FM-549 OV) District is to provide for consistent development of office, retail and commercial areas in concert with the most efficient and aesthetically pleasing appearance of the frontage, which serves as the initial impression to those visiting and passing through the City of Rockwall. In order to ensure that the visual impact of development does not detrimentally affect the area in which it is proposed, landscaping plans, building elevations and site plans are required. Architectural compatibility will be reviewed through the Review Board (ARB). These development requirements shall apply to nonresidential and multi-family land uses only, single-family land uses shall be excluded from these standards except as otherwise stated.
- (B) <u>Application and Boundaries</u>. The FM-549 Overlay (FM-549 OV) District includes the entirety of all properties which adjoin or are located within 500-feet of the current or future right-of-way of FM-549. The FM-549 Overlay (FM-549 OV) District extends from SH-276 to a point approximately 800-feet north of IH-30 and on property that lies within 500-feet of the west right-of-way line of FM-549 from a point approximately 800-feet north of IH-30 to SH-66. The standards and regulations set forth in the FM-549 Overlay (FM-549 OV) District are superimposed and shall supersede the standards and regulations of any underlying zoning district which are in conflict.
- (C) <u>Overlay District Standards</u>. If any portion of a property is situated within the boundaries of the FM-549 Overlay (FM-549 OV) District, the entire property shall be subject to the requirements of <u>Section</u> 06.02, <u>General Overlay District Standards</u>.

SUBSECTION 6.14: SH-276 OVERLAY (SH-276 OV) DISTRICT

- (A) <u>Purpose</u>. The intent of the SH-276 Overlay (SH-276 OV) District is to provide for consistent development of office, retail and commercial areas in concert with the most efficient and aesthetically pleasing appearance of the frontage, which serves as the initial impression to those visiting and passing through the City of Rockwall. In order to ensure that the visual impact of development does not detrimentally affect the area in which it is proposed, landscaping plans, building elevations and site plans are required. Architectural compatibility will be reviewed through the Architectural Review Board (ARB). These development requirements shall apply to non-residential and multi-family land uses only, single-family land uses shall be excluded from these standards except as otherwise stated.
- (B) <u>Application and Boundaries</u>. The SH-276 Overlay (SH-276 OV) District includes the entirety of all properties which adjoin or are located within 500-feet of the current or future right-of-way of SH-276. The SH-276 Overlay (SH-276 OV) District extends from SH-205 east to the eastern city limits, as may be extended with future annexation(s). The standards and regulations set forth in the SH-276 Overlay (SH-276 OV) District are superimposed and shall supersede the standards and regulations of any underlying zoning district which are in conflict.
- (C) <u>Overlay District Standards</u>. If any portion of a property is situated within the boundaries of the SH-276 Overlay (SH-276 OV) District, the entire property shall be subject to the requirements of <u>Section</u> 06.02, <u>General Overlay District Standards</u>.

SUBSECTION 6.15. LAKE RAY HUBBARD TAKELINE OVERLAY (TL OV) DISTRICT

- (A) Purpose. The purpose of this zoning district is to permit the development of property along the shoreline of Lake Ray Hubbard under certain regulatory conditions governing permitted uses and development standards, setting forth procedures for the development of said property and establishing an appeal process for the terms of the Unified Development Code (UDC). This zoning district has its basis in and is intended to serve as one implementation tool for the Lake Ray Hubbard Master Plan, adopted by the City of Dallas; the Lake Ray Hubbard Interlocal Agreement as approved by those municipalities comprising the Lake Cities Coalition (Garland, Rockwall, and Rowlett, Texas) and the City of Dallas, Texas; and the comprehensive plan for the City of Rockwall, adopted on December 17, 2001. The adoption of this zoning district is intended to provide a means for the protection of water quality, water supply, and the preservation of the natural environment and to enhance the quality of the Lake Ray Hubbard shoreline through regulation of manmade facilities. This section is to be used in conjunction and in addition to the erosion control and engineering standards and residential sublease agreement conditions as well as other development related ordinances, such as, but not limited to, landscaping ordinance, tree preservation ordinance and outdoor lighting.
- (B) <u>Application and Boundaries</u>. The Lake Ray Hubbard Takeline Overlay District includes all property that is located between the City of Dallas "Take Line" as shown on the boundary map for Lake Ray Hubbard (File 612D-1 on file in the City of Dallas Records Vault) and the meanders of the contour line 435.5-feet mean sea level

() CITY OF ROCKWALL | UNIFIED DEVELOPMENT CODE

elevation. The standards set forth within this section shall apply only to those lots within the Lake Ray Hubbard Takeline Overlay district that are zoned and used for detached, single-family residential uses and have a minimum lot width of 45-feet when measured at the front building line, or have a minimum lot width of 35-feet at the front building line when located on a curved street or cul-de-sac.

The City Council shall have the authority to consider special exceptions to the eligibility standards set forth within this section that apply to those lots within the Lake Ray Hubbard Takeline Overlay district that are zoned and used for detached, attached or zero lot line single-family residential uses and meet the minimum lot width requirements as prescribed within this section."

- (C) <u>Definitions</u>. The terms used herein shall be defined as in the City of Rockwall's Unified Development Code (UDC), the Lake Ray Hubbard Interlocal Agreement and the sublease agreement prepared by the City of Rockwall. In addition, the following terms shall be defined as follows:
 - (1) <u>Barbecue Pit</u>: A barbecue pit is a permanent fireplace structure over which meat, poultry and other foods are roasted.
 - (2) <u>Boathouse</u>: A boathouse is a roofed structure with supporting fixed piers with a main waterside opening with an operating boatlift(s) contained within the structure and the structure built to house and protect watercraft and boat related equipment and with the boathouse structure built at the end or towards the end of an adjoining fixed pier.
 - (3) <u>Catwalk</u>: The narrow walkway of a dock providing people access to moored watercraft.
 - (4) <u>Centerline</u>: An established line that is equidistant from the surface or sides of something, such as parcel boundaries.
 - (5) <u>*Cleat*</u>: A metal fitting with two projecting homes used to wrap a rope around to secure a watercraft in position.
 - (6) <u>Deck/Patio</u>: A deck/patio is an anchored or concrete paved float floored roofless surface built either beside the normal pool elevation shoreline or incorporated into a promontory in the takeline area.
 - (7) <u>Deck/Patio Cover/Pergola</u>: A deck/patio cover/pergola is a permanent stand-alone roofed structure opened on all sides often built as a shade structure over a deck or patio. The pergola has supporting, vertical posts with rafters across the top. These are usually open and flat, running at regular intervals horizontally across the structure, and supported by side rafters. Their sides being square or rectangular in shape, they have straight lines as the basis of their structure.
 - (8) <u>Dock</u>: A lake structure used expressly for mooring and landing watercrafts and for embarking and disembarking passengers. A dock can include a fixed pier.
 - (9) <u>Dock Deck</u>: A dock deck is a flat floor surface area built over the lake water adjoining the end of a fixed pier supported by approved pilings.
 - (10) <u>Dredging</u>: The process of deepening a waterway for the safe and efficient movement of watercraft by the removal of dirt either by digging or by suction.

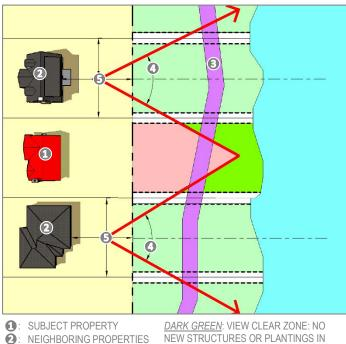
- (11) *Fixed Pier:* A fixed pier is a structure supported by approved pilings with a catwalk on top that extends from the shoreline out into the body of water with the structure being used to moor (no more than 156 consecutive hours) and land watercraft.
- (12) <u>Gazebo</u>: A gazebo is a permanent stand-alone roofed trellis structure opened on all sides, typically with places for sitting.
- (13) <u>Habitable Structure</u>: A structure fit for human habitation usually containing amenities such as a fireplace, furniture, plumbing, bathing facilities, and cooking facilities. Structures allowed by this section shall not be habitable structures and may not contain such amenities.
- (14) Lake: Refers to Lake Ray Hubbard.
- (15) <u>Lake Area</u>: The City of Dallas property, known as Lake Ray Hubbard, that is normally submerged by the lake at normal lake pool elevation (property at or below elevation 435.5 feet mean sea level).
- (16) <u>Landing/Stairs</u>: A landing is defined as the level part of staircase, as at the end of a flight of stairs. A stair is a series of steps for passing from one (1) level to another.
- (17) <u>Landscaping</u>: Landscaping is the minor modification or altering of the surrounding take area terrain and shoreline with trees, shrubs, ground cover, and native stone or interlocking brick retaining walls.
- (18) <u>Leased Area</u>: Means the take area that is within the City Limits of Rockwall, or where the Take Line is directly adjacent to the City Limits of Rockwall.
- (19) *Lift:* A temporary means of elevating a watercraft out of the water by use of a hoist.
- (20) <u>Linear Feet</u>: A type of measurement in which dimensions of a specific item are taken together from one noted point to another noted point in a straight line rather than following the curvature of the specific item's boundary.
- (21) <u>Locker Box</u>: A secured chest fixed onto a dock used for storage of watercraft equipment.
- (22) <u>Moor</u>: Securing a watercraft to a fixed object such as a fixed cleat on a seawall while the watercraft is still in the water.
- (23) <u>Mooring</u>: A place where a watercraft can be tied up and secured while in the water, such as a slip (not more than 156 consecutive hours).
- (24) <u>Outdoor Lighting</u>: Outdoor lighting is a structure or a system of structures, fixtures, and devices used to provide artificial nighttime lighting over a defined broad area, on buildings and monuments, and to emphasize landscaping, but not directed to the detriment of the traveling public or surrounding residents in the light's path.
- (25) <u>Power Source Station</u>: Used as a power supply and for lighting a dock just below watercraft level.
- (26) <u>Private Play Structures</u>: Private play structures are permanent structures used by children for play installed by private property owners.
- (27) <u>Private Utilities</u>: A private utility is a system or systems of underground cable lines, pipelines, and wiring installed by the

leasing property owner to maintain and operate improvements in the takeline area and to support recreation and enjoyment.

- (28) <u>Private Walks</u>: Private walks can be a single path or a network of paths installed by the leasing property owner in the take area.
- (29) <u>Shoreline</u>: Refers to the line along the shore of the lake, established by the normal lake pool elevation (435.5 feet mean sea level).
- (30) <u>Slip</u>: A watercraft's berth between two piers or between finger piers.
- (31) <u>Sprinkler Systems</u>: A sprinkler system is an underground irrigation network used to water and maintain trees, shrubs, grounds and the foundations of improvements.
- (32) <u>Take Area</u>: Refers to the land owned by Dallas between the take line and the normal lake pool elevation (435.5 feet mean sea level).
- (33) <u>Take Line</u>: Means the perimeter boundary of Dallas' property at the lake.
- (34) <u>Treated Wood</u>: Wood treated by the impregnation or application of chemical solutions or chemical mixtures for the purpose of retarding or preventing deterioration or destruction caused by insects, fungi, bacteria, or other wood destroying organisms.
- (35) <u>View Clear Zone</u>: Area within the view preservation angle where no new structures or plantings shall exceed six feet above the existing grade to maintain neighboring views.
- (36) <u>View Corridor</u>: A sight passage recognized as holding an intangible asset for a property owner and for a community due to the unique visual qualities of distant terrain, woodlands, wetlands, grasslands, skylines, and manmade lakes expressed through a view preservation angle from either a generally recognized center point or various center points along a road corridor or public viewing area (see Figure 26: Visual Measurements View Corridors).
- (37) <u>View Preservation Angle</u>: Determined as the center point of the leasing property owner's backyard with a 36-degree total visual angle using the property owner's owned property centerline and extending outward towards the Lake.
- (38) *Watercraft*: A craft for water transport; a boat.
 - (a) <u>Motorized Boat</u>: A boat propelled by an internal combustion engine.
 - (b) <u>Sailboat</u>: A boat with a mast and sail propelled by the wind.
- (39) <u>Water Resistant Wood</u>: Naturally untreated hard wood such as cedar, redwood, or Ironwood.
- (D) <u>Permitted Uses</u>. Permitted uses [shall be] in accordance with the specifications set forth in "table A" of this section. All permitted uses shall meet all other applicable City of Rockwall codes and permitting requirements.
 - (1) Barbeque Pit

- (2) Boat tie-ups with the installation of cleats or other approved method of providing a safe, protective means of securing a boat to a seawall.
- (3) Landscaping
- (4) Outdoor Lighting
- (5) Private Play Structures
- Private Utilities (6)
- Private Walks (7)
- (8) Fencing
- (9) Sprinkler/Irrigation Systems
- (10) Decks/patios with a maximum height of 12 inches above existing ground at the highest elevation point.
- (11) Gazebo, with a maximum height of 15 feet.
- (12) The following boat-related structures on single-family lots along the normal elevation shoreline (435.5 feet mean sea level):
 - (a) Dock Deck
 - (b) Fixed Pier
 - (c) Boathouse
- (13) Landing/Stairs
- (14) Deck/Patio Cover/Pergola
- (E) Specific Use Permit (SUP). Uses requiring a Specific Use Permit (SUP), in accordance with the specifications set forth in Subsection (G), Specifications for Permitted Uses, of this section. All specific uses shall meet all other applicable City of Rockwall codes and permitting requirements:
 - (1) Decks/patios exceeding the maximum requirements.
 - (2) Gazebo exceeding the maximum requirements.
 - (3) Landing/stairs exceeding the maximum requirements.
- (F) Visual Measurements of View Corridors.
 - Visual Measurements and Overall Regulations. View corridors (1) are established to protect property owner's views of the lake. The view corridor is defined by the view preservation angle determined as the center point of the leasing property owner's backyard with a 36-degree total visual angle using the property owner's owned property centerline and extending outward towards the lake. Those areas on the take area's adjacent properties that fail into the view preservation angle will be restricted from any type of new improvements or plantings exceeding six (6) feet in height.
 - (2) View Measurements Maintenance Access Gates and Fences/Walls.
 - (a) Maintenance access gates and fences/walls will be designed as physical barriers and to limit access into the take area residential areas and between the take area residential area subdivisions only to utility personnel and their vehicles, to emergency personnel and their vehicles,

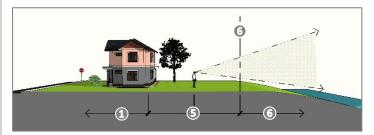




- ACCESS EASEMENT 36-DEGREE PRESERVATION
- ANGLE
- ABOVE EXISTING GRADE. LIGHT RED: BUILDABLE AREA WHITE: TYPICAL BUILDING SETBACK

THIS AREA SHALL EXCEED SIX (6) FEET

5: EQUAL DISTANCE POINT **6**: TAKELINE/TAKE AREA



to public service and maintenance personnel and their vehicles, and to public inspectors and their vehicles.

- (b) Maintenance access gates and fences/walls will be developed from the take line down to 438.0 feet mean sea level to serve as a physical barrier while accounting for lake fluctuations and water movement during flood stages.
- (c) Placement of residence street address sign centered on main waterside end of the lake with six-inch black letters on white background to be recognizable for main waterside public safety and emergency personnel.
- (d) Maintenance access gates and fences/walls will be placed at access entry points located at the following locations:
 - (1) At the northern property boundary of the Harbor Bay Marina;
 - (2) Immediately north of the property line of Lot 25, Block A, Stonebridge Meadows Phase V;

- (3) At the northern property line of the area located immediately north of the SH 66 Boat Ramp property;
- (4) At the southern property line of the Shores Country Club.
- (G) <u>Specifications for Permitted Uses</u>
 - (1) Barbecue Pit.
 - (a) <u>Description.</u> A barbecue pit is a permanent fireplace structure over which meat, poultry and other foods are roasted.
 - (b) <u>Allowances and Disallowances.</u> A barbecue pit can only be fueled by charcoal or wood products. A barbecue pit will not be fueled by any permanently buried gas products.
 - (c) <u>Building Materials.</u> A barbecue pit must be built using any combination of native stone, brick, concrete, and iron grating.
 - (d) <u>Height and Depth Regulation.</u> A barbecue pit shall not exceed six feet in height.
 - (e) Takeline Setback. No setback requirements
 - (f) <u>Side Yard Setback.</u> There will be a six-foot setback landside on both side yards
 - (g) <u>Normal Pool Elevation Setback (Landside).</u> A barbecue pit will not be allowed below 438.0 feet mean sea level. The footprint of the exterior sides of a barbecue pit ranges from a minimum size of three feet length by three feet width and the maximum size eight feet length by three feet width.
 - (h) <u>Normal Pool Elevation (Waterside).</u> No barbecue pits will be allowed at, upon or over the Lake
 - (i) <u>Additional Requirements.</u> A barbecue pit will not hinder the clear view zone of an adjacent neighbors' view corridor. Earth work construction of a barbecue pit must comply with the erosion control standards set in the Interlocal Agreement and Lease. A barbecue pit must comply with all other City of Rockwall codes.
 - (2) Landscaping.
 - (a) <u>Description.</u> Landscaping is the minor modification or altering of the surrounding take area terrain and shoreline with trees, shrubs, ground cover, and native stone or interlocking brick retaining walls.
 - (b) Allowances and Disallowances.
 - (1) The use of native stone retaining walls is allowable above 435.5 feet mean sea level elevation only
 - (2) Hedgerows and shrub rows are not allowed
 - (3) Landscaping requiring the use of pesticides, herbicides, fungicides, or preservatives is not allowed
 - (4) Landscaping that can lead to lake siltation and/or shoreline erosion is not allowed
 - (5) Mulch is prohibited below 438.0 feet mean sea level

- (c) Building Materials.
 - (1) The use of any railroad ties or treated wood is prohibited.
 - (2) The use of brick is prohibited, except for private walks
 - (3) The use of crushed rock or pea gravel is prohibited, except as a base
 - (4) The use of native stone is allowed for retaining walls and private walks
- (d) <u>Height and Depth Regulations.</u> Retaining walls as part of landscaping will be limited to three (3) feet in height.
- (e) <u>Takeline Setback.</u> No setback requirements.
- (f) <u>Side Yard Setback.</u> There will be a six-foot setback on both side yards
- (g) Normal Pool Elevation Setback (Landside).
 - Minor landscaping will be allowed provided it does not further lake siltation, shoreline erosion, water quality, or retain water
 - (2) Remedial landscaping for maintaining the integrity of the shoreline is allowed
 - (3) Landscaping will be allowed within 20 feet of the normal pool elevation shoreline (435.5 feet mean sea level), provided the landscaping does not block public safety personnel and their vehicles access for responding to emergencies, provided the landscaping does not block public maintenance personnel and their vehicles access for clearing the shoreline, and provided the landscaping trees, hedges, and shrubs are not placed in the view clear zone of a neighbor's view corridor.
- (h) <u>Normal Pool Elevation Setback (Waterside)</u>. Remedial landscaping for maintaining the integrity of the shoreline is allowed.
- (i) Additional Requirements.
 - (1) Landscaping must complement and be integrated into the existing woodlands and wetlands
 - (2) Trees will be interspersed
 - (3) Earth work construction involved with landscaping must comply with the erosion control standards set in the Interlocal Agreement and Lease
 - (4) Landscaping will not hinder the clear view zone of an adjacent neighbors' view corridor
 - (5) Landscaping must comply with all other City of Rockwall codes.
- (3) <u>Outdoor Lighting.</u>
 - (a) <u>Description</u>. Outdoor lighting is a structure or a system of structures, fixtures, and devices used to provide artificial nightime lighting over a defined broad area, on buildings and monuments, and to emphasize landscaping, but not

directed to the detriment of the traveling public or surrounding residents in the light's path. The definitions and requirements from the City of Rockwall outdoor lighting ordinance shall also apply to properties within the take area.

- (b) Allowances and Disallowances.
 - Systems and structures associated with outdoor lighting including artificial landscape lighting, monument lighting, and flood lights
 - (2) Cobra lighting fixtures not allowed on poled structures
 - (3) Fluorescent lighting fixtures are not allowed on poled structures
 - (4) It shall be unlawful to display an unshielded light source (including bare bulbs) above 15 watts, except for temporary holiday lighting.
 - (5) The operation of search lighting is prohibited.
- (c) <u>Visual Measurements.</u> poled outdoor light fixtures on leased take area grounds should be no taller than 1/3 of the distance to a neighboring property and should not exceed 12-feet.
- (d) Building Materials.
 - (1) Poles used for outdoor lighting must be either aluminum or steel.
 - (2) Wood or concrete poles used for outdoor lighting are not allowed
- (e) <u>Height and Depth Regulations</u>. The height of outdoor lighting will range from light fixtures embedded into catwalk periphery to 12 feet maximum for post structures for broader illumination.
- (f) <u>Takeline Setback</u>. No setback requirements
- (g) <u>Side Yard Setback.</u> There will be a 20-foot setback on both side yards
- (h) Normal Pool Elevation Setback (Landside).
 - (1) Outdoor lighting will not be allowed below 438.0 feet mean sea level
 - (2) Outdoor lighting will be allowed within 20 feet of the normal pool elevation shoreline (435.5 feet mean sea level), provided the outdoor lighting fixture(s) does not block public safety personnel and their vehicles access for responding to emergencies, provided the outdoor lighting fixture(s) does not block public maintenance personnel and their vehicles access for clearing the shoreline, and provided the outdoor lighting fixture(s) is not placed in the view clear zone or a neighbor's view corridor.
- (i) Additional Requirements.
 - (1) Outdoor lighting structures will not hinder the view clear zone of an adjacent neighbors' view corridor.

C (L)

- (2) Unwanted brightness and glare from outdoor lighting will not hinder the views of surrounding property owners
- (3) Outdoor lighting will not interfere with the safety of the traveling public or negatively impact surrounding residents with unwanted brightness and glare
- (4) The candlepower used on outdoor lighting will comply with Rockwall's outdoor lighting ordinance
- (5) Earth work construction involved with outdoor lighting must comply with the erosion control standards set in the interlocal agreement and lease
- (6) Light sources shall be directed down and shall be of an indirect, diffused or shielded type luminaire and so installed as not to produce harsh, bright light or direct illumination across the property line from a visible source of illumination.
- (7) All building and pole mounted luminaries exceeding 15 watts shall be directed down with either a partial cut-off or full cut-off source, as illustrated in Exhibits "A" and "B" within the City of Rockwall outdoor lighting ordinance.
- (8) A photometric plan describing compliance with the provisions of the Unified Development Code (UDC) shall be submitted to the Director of Planning and Zoning prior to the issuance of any building permit or Certificate of Occupancy (CO) that proposes additional lighting. This plan shall be prepared by an appropriate lighting professional such as a lighting engineer, architect or other gualified lighting designer. Upon installation of the lighting, the designer shall provide a letter certifying that the lighting is installed in accordance with the approved design and the Unified Development Code (UDC). The Director of Planning and Zoning shall have the authority to interpret and determine compliance with the Unified Development Code (UDC). The Planning and Zoning Commission may grant exemptions to the provisions of the Unified Development Code (UDC) when strict compliance with the requirements of this Article will result in substantial financial hardship or inequity, so long as said exemption is without harm to the public. Decisions of the Planning and Zoning Commission may be appealed to the City Council.
- (9) Lighting installed by or for a governmental agency for a public benefit that is used for activities for the public benefit, such as rights-of-way, ball fields, airports and parks. However, parking lot lighting for these activities shall meet the requirements of the Unified Development Code (UDC).
- (10) Outdoor lighting must comply with all other City of Rockwall codes.
- (4) Private Play Structures.

- (a) <u>Description.</u> Private play structures are permanent structures used by children for play installed by private property owners.
- (b) Allowances and Disallowances.
 - (1) Private play structures can consist of arched ladders, vertical ladders, horizontal ladders, clatter bridge, timber structures, slides, fort and slide playset, climber, play wall, play climbers, play pods, moon house, jungle gym, see-saw, merry-go-round, dome, rocket rider, tire swing, buoy ball, monkey bars, drums, chin-up bar, trampoline and rock wall
 - (2) Sand boxes and sand play areas will not be allowed
- (c) Building Materials.
 - (1) Private play structures can be built using aluminum, galvanized steel, rubber, and water-resistant wood
 - (2) Private play structures will not be built using railroad ties and treated wood
- (d) <u>Height and Depth Requirements.</u> The height of a private play structures will be up to eight (8)-feet maximum
- (e) Takeline Setback. No setback requirements
- (f) <u>Side Yard Setback.</u> There will be a 20-foot setback on both side yards.
- (g) Normal Pool Elevation Setback (Landside).
 - (1) Private play structures will not be allowed below 438.0 feet mean sea level
 - (2) Private play structures will be situated in a collected area no larger than 1,000 square feet maximum
 - (3) Private play structures will be allowed within 20 feet of the normal pool elevation shoreline (435.5 feet mean sea level), provided the private play structure does not block public safety personnel and their vehicles access for responding to emergencies, provided the private play structure does not block public maintenance personnel and their vehicles access for clearing the shoreline, and provided the private play structure is not placed in the view clear zone of a neighbor's view corridor
- (h) <u>Normal Pool Elevation Setback (Waterside).</u> No private play structures will be allowed at, upon or over the Lake.
- (i) Additional Requirements.
 - (1) Private play structures will not hinder the view clear zone of an adjacent neighbors' view corridor.
 - (2) Private play structure must be anchored into the ground
 - (3) The exterior color of the play structure should blend and incorporate the hues and tones of the surrounding landscape
 - (4) Earth work construction involved with private play structures must comply with the erosion control standards set in the Interlocal Agreement and Lease

- (5) Private play structures must comply with all other City of Rockwall codes.
- (5) Private Utilities.
 - (a) <u>Description.</u> Private utilities are a system of underground cable lines, pipelines, and wiring installed by the leasing property owner to maintain and operate improvements in the take area and to support recreation and enjoyment
 - (b) <u>Allowances and Disallowances.</u>
 - (1) Buried private utilities are allowed
 - (2) No overhead private utilities lines are allowed
 - (c) <u>Building Materials.</u> All building materials must meet the City of Rockwall's adopted building codes and all other applicable ordinances.
 - (d) <u>Height and Depth Regulations.</u> All private utilities will be buried according to standards set in the City of Rockwall Subdivision Ordinance (<u>Chapter 38, Subdivisions</u>, of the <u>Municipal Code of Ordinances</u>).
 - (e) <u>Takeline Setback.</u> No setback requirements
 - (f) <u>Side Yard Setback</u>. There will be a 20-foot setback on both side yards
 - (g) Normal Pool Elevation Setback (Landside).
 - (1) Private utilities will be allowed within 20 feet of the normal pool elevation shoreline (435.5 feet mean sea level), provided the utilities are built to handle load factors associated with emergency and service vehicles
 - (2) Private utilities containing electricity and communication lines built into boat-related uses will not be allowed below 436.5 feet mean sea level
 - (3) Private utilities containing natural gas, propane, gasoline, oil, diesel, or similar types of compounds will not be allowed
 - (4) Private utilities containing wastewater or any type of septic lines will not be allowed
 - (h) Normal Pool Elevation Setback (Waterside).
 - (1) No private utilities containing electricity and communication lines and built into boat-related uses for dock lighting and tying into connections with power stations will be allowed at, upon or over the Lake
 - (2) No private utilities containing natural gas, propane, gasoline, oil, diesel, or similar types of compounds will be allowed at, upon or over the Lake.
 - (3) No private utilities containing wastewater or any type of septic lines will be allowed at, upon or over the Lake.
 - (i) Easement Protection.
 - (1) Private utilities will have to be developed in consideration of existing easement/right-of-way or

identified future easement/right-of-way or identified or set aside access paths, and built to handle load factors associated with emergency and service vehicles

- (2) An existing and future easement running through a leased property will be allowed to substitute for the 12-foot-wide primary access right-of-way path provided it is 12 feet wide, suitable for access, and will connect to adjacent access paths
- (j) Additional Requirements.
 - (1) Earth work for the construction of a private utilities must comply with the erosion control standards set in the Interlocal Agreement and Lease
 - (2) Private utilities must comply with all other City of Rockwall codes.
- (6) Private Walks.
 - (a) <u>Description.</u> Private walks can be a single path or a network of paths installed by the leasing property owner in the take area no greater than 48 inches in width
 - (b) Allowances and Disallowances.
 - (1) Steps are allowed with private walks
 - (2) Walks parallel with the shoreline are prohibited without approved erosion control structure
 - (c) Building Materials.
 - (1) Private walks will be built using native stone, brick, and/or rectangular concrete pavers
 - (2) Private walks will not consist of loose stone, gravel, sand, asphalt, or concrete
 - (d) <u>Height and Depth Regulations.</u> Private walks must be flushed with the level surrounding terrain, or work within the gradient present in the surrounding terrain
 - (e) Takeline Setback. No setback requirements
 - (f) <u>Side Yard Setback.</u> There will be a ten-foot setback on both side yards
 - (g) <u>Normal Pool Elevation Setback (Landside)</u>. A private walk will be allowed up to three feet from the normal pool elevation (435.5 feet mean sea level), with 12 feet dedicated for emergency, service, and utility access and the private walk constructed to handle the load of heavy emergency and maintenance vehicles
 - (h) <u>Normal Pool Elevation Setback (Waterside).</u> No private walk will be allowed going into the Lake
 - (i) Easement Protection.
 - (1) Private walks may encroach into an existing easement/right-of-way, encroach into an identified future easement/right-of-way, or encroach into an identified or set aside access path, provided that the property owner or sublease is responsible for repair and/or replacement of the walks in the event they are

damaged or removed by the city or other public entity as a result of the necessary use of, or work within or around, such easements.

- (2) An existing and future easement running through a leased property will be allowed to substitute for the 12-foot-wide primary access right-of-way path provided it is 12 feet wide, suitable for access, and will connect to adjacent access paths
- (j) Additional Requirements.
 - (1) Earth work construction involved with private walks must comply with the erosion control standards set in the Interlocal Agreement and Lease
 - (2) Private walks must comply with all other City of Rockwall codes
- (7) Fencing.
 - (a) <u>Description.</u> A fence is a permanent barrier intended to prevent escape or intrusion or to mark a boundary.
 - (b) <u>Allowances and Disallowances.</u> A fence is only allowed to enclose an area of the takeline that is measured a maximum of 45 feet from the existing rear lot property corners along the projected lease lines
 - (c) Building Materials.
 - (1) A fence will not consist of wood or plastic
 - (2) A fence will not be a chain-link fence
 - (3) A fence will be built of wrought iron or tubular steel posts with less than four-inch spacing and no greater than two (2) inches in width
 - (d) <u>Height and Depth Regulations.</u> The height of a fence shall not exceed 48 inches as measured from adjacent grade.
 - (e) <u>Takeline Setback.</u> No setback requirements
 - (f) Side Yard Setback. No setback requirements
 - (g) <u>Normal Pool Elevation Setback (Landside).</u> No setback requirements
 - (h) <u>Normal Pool Elevation Setback (Waterside)</u>. No fence will be allowed at, upon or over the Lake
 - (i) Easement Protection.
 - (1) A fence will not encroach into an existing designated drainage way or drainage easement or right-of-way, encroach into an identified future drainage way or drainage easement or right-of-way, or encroach into an identified or set aside access path
 - (2) An existing and future easement running through a leased property will be allowed to substitute for the 12-foot-wide primary access right-of-way path provided it is 12 feet wide, suitable for access, and will connect to adjacent access paths
 - (j) Additional Requirements.
 - (1) The exterior color of a fence will be black.

- (2) A fence will not hinder the clear view zone of an adjacent neighbor's view corridor.
- (3) A fence must comply with all other City of Rockwall codes and require a building permit.
- (8) Landing/Stairs (Connected to a Retaining Wall).
 - (a) <u>Description</u>. A landing is defined as the level part of a staircase, as at the end of a flight of stairs. A stair is a series of steps for passing from one level to another.
 - (b) Allowances and Disallowances.
 - (1) Stairs with a landing shall be allowed to be constructed in conjunction with a retaining wall if the retaining wall exceeds three feet in height measured from adjacent grade to the top of the wall.
 - (2) A landing with stairs exceeding the maximum requirements shall require a specific use permit.
 - (c) <u>Building Materials.</u> A landing with stairs shall be constructed with exterior material of natural stone and iron railings.

FIGURE 27: LANDING/STAIRS EXAMPLE



- (d) <u>Height and Depth Regulations.</u> A landing with stairs will be limited to eight feet by eight feet measured at the top of the adjacent retaining wall and the staircase shall be parallel to the retaining wall with a maximum width of six feet.
- (e) Takeline Setback. No setback required.
- (f) <u>Side Yard Setback.</u> There will be a five-foot minimum setback on both side yards
- (g) <u>Normal Pool Elevation Setback (Landside)</u> A landing with stairs will be allowed within 20 feet of the normal pool elevation shoreline (435.5 feet mean sea level).
- (h) <u>Normal Pool Elevation Setback (Waterside)</u> A landing with stairs will be allowed beside the Lake, but not upon or over the Lake
- <u>Additional Requirements.</u> A landing with stairs will not hinder the view clear zone of an adjacent neighbor's view corridor.
- (j) Earth work construction of a landing with a stair must comply with the erosion control standards set in the Interlocal Agreement and Lease
- (k) A landing with stairs must comply with all other City of Rockwall codes.
- (9) Sprinkler/Irrigation Systems.
 - (a) <u>Description.</u> A sprinkler system is an underground irrigation network used to water and maintain trees, shrubs, grounds and the foundations of improvements
 - (b) <u>Allowances and Disallowances.</u> A sprinkler system will be allowed throughout most of the take area
 - (c) Building Materials.
 - (1) Sprinkler systems will be built using Schedule 40 PVC pipe
 - (2) Sprinkler systems will not be built using metal pipe
 - (3) All aboveground risers will be made of copper
 - (d) <u>Height and Depth Regulations.</u> Sprinkler systems used for shrubs will be no higher than three feet in height from the average base of the surrounding terrain (within a three-foot radius)
 - (e) Takeline Setback. No setback requirements
 - (f) <u>Side Yard Setback.</u> A sprinkler system can be placed up to the side yard centerlines
 - (g) <u>Normal Pool Elevation Setback (Landside)</u>. A sprinkler system will be allowed up to one (1) foot of the normal pool elevation shoreline (435.5 feet mean sea level) provided no part of the system could potentially result in lake siltation or shoreline erosion.
 - (h) <u>Normal Pool Elevation Setback (Waterside)</u>. No sprinkler system will be allowed at, upon or over the Lake
 - (i) <u>Easement Protection.</u> An existing and future easement running through a leased property will be allowed to

substitute for the 12-foot-wide primary access right-ofway path provided it is 12 feet wide, suitable for access, and will connect to adjacent access paths

- (j) Additional Requirements.
 - Sprinkler system must be connected to the resident's existing water supply source with approved backflow prevention devices
 - (2) Any damage or destruction to any part of a sprinkler system by public safety, utility, maintenance, or inspection personnel and their vehicles will be the responsibility of the leasing property owner
 - (3) Earth work for the construction of a sprinkler system must comply with the erosion control standards set in the Interlocal Agreement and Lease.
 - (4) A sprinkler system must comply with all other City of Rockwall codes

(10) Deck/Patio

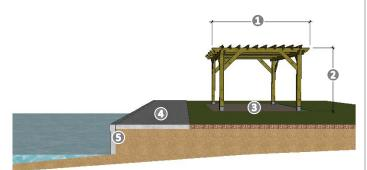
- (a) <u>Description</u>. A deck/patio is an anchored or concretepaved, flat-floored roofless surface built either beside the normal pool elevation shoreline or incorporated into a promontory in the take area, with a maximum area of 1,000 square feet.
- (b) Allowances and Disallowances.
 - (1) Stairs with handrails made of water-resistant wood will be allowed in conjunction with a deck/patio
 - (2) A deck/patio exceeding the maximum requirements shall require a specific use permit.
- (c) Building Materials.
 - (1) A deck/patio must be built using water resistant wood and/or native stone
 - (2) Any railing built on a deck/patio will have a waterresistant wood picket with steel tubing railings or water-resistant wood
- (d) <u>Height and Depth Regulations.</u> A deck/patio will be limited to 12 inches above the highest elevation at which the deck is located
- (e) <u>Takeline Setback.</u> No setback requirements
- (f) <u>Side Yard Setback.</u> There will be a 20-foot setback on both side yards
- (g) Normal Pool Elevation Setback (Landside).
 - (1) A deck/patio must be anchored into the ground
 - (2) A deck/patio will be allowed within 20 feet of the normal pool elevation shoreline (435.5 feet mean sea level), provided a deck/patio does not block public safety personnel and their vehicles access for responding to emergencies, provided a deck/patio does not block public maintenance personnel and their vehicles access for clearing the shoreline, and

provided a deck/patio is not placed in the view clear zone of a neighbor's view corridor.

- (h) <u>Normal Pool Elevation Setback (Waterside)</u>. A deck/patio will be allowed beside the Lake, but not upon or over the Lake
- (i) <u>Additional Requirements.</u>
 - (1) A deck/patio will not hinder the view clear zone of an adjacent neighbors' view corridor.
 - (2) Earth work construction of a deck/patio must comply with the erosion control standards set in the Interlocal Agreement and Lease
 - (3) A deck/patio must comply with all other City of Rockwall codes.
- (11) <u>Deck/Patio Cover-Pergola.</u>
 - (a) <u>Description</u>. A deck/patio cover pergola is a permanent stand-alone roofed structure opened on all sides often built as a shade structure over a deck or patio. The pergola has supporting, vertical posts with rafters across the top. These are usually open and flat, running at regular intervals horizontally across the structure, and supported by side rafters. Their sides being square or rectangular in shape, they have straight lines as the basis of their structure.
 - (b) <u>Allowances and Disallowances.</u>
 - A deck/patio cover pergola will not be used as a habitable dwelling structure
 - (2) A deck/patio cover pergola will not be used as a storage facility
 - (3) A deck/patio cover pergola will not be used as a shelter for domestic or wild animals
 - (4) A deck/patio cover pergola will not exceed one story
 - (5) A deck/patio cover pergola will not have an overhang greater than one foot, six inches
 - (6) A deck/patio cover pergola will have a pergola style roof with rafters across the top
 - (7) A deck/patio cover pergola roof will not be used as a deck
 - (c) Building Materials.
 - (1) The building materials shall consist of cedar, redwood, ironwood or composite materials which may include a wood composite (natural timber fibers mixed with a high-tech plastic material), fiberglass, vinyl, urethane and cellular PVC
 - (2) Pressure treated pine, railroad ties and other treated wood products are not allowed
 - (d) <u>Height and Depth Regulations.</u> The height of a deck/patio/pergola will be a maximum of 12 feet
 - (e) Takeline Setback. No setback requirements

- (f) <u>Side Yard Setback.</u> here will be a 20-foot setback on both side yards
- (g) Normal Pool Elevation (Landside).
 - A deck/patio cover pergola will be allowed below 438.0 feet mean sea level; however, it shall not hinder the clear view zone of an adjacent neighbors view corridor.
 - (2) The exterior of a deck/patio cover pergola will measure 12 feet x 20 feet maximum with a maximum height of 12 feet.
 - (3) A deck/patio cover pergola will be allowed within 20 of the normal pool elevation shoreline (435.5 feet mean sea level), provided the deck/patio cover pergola does not block public safety personnel and their vehicles access for responding to emergencies, provided the deck/patio cover - pergola does not block public maintenance personnel and their vehicles access for clearing the shoreline, and provided the deck/patio cover - pergola is not placed in the view clear zone of a neighbor's view corridor.
- (h) <u>Normal Pool Elevation (Waterside)</u>. A deck/patio cover pergola will not be allowed at, upon or over the Lake.
- (i) Additional Requirements.
 - Earth work construction of a deck/patio cover pergola must comply with the erosion control standards set in the Interlocal Agreement and Lease
 - (2) A deck/patio cover pergola must comply with all other City of Rockwall codes.

FIGURE 28: PERGOLA EXAMPLE




- 1: 20-FOOT MAXIMUM WIDTH
- 2: 12-FOOT MAXIMUM HEIGHT
- 3: 437 FINISHED FLOOR ELEVATION
- (): SIX (6) FOOT SIDEWALK (437 FINISHED FLOOR ELEVATION)
- **G**: EXISTING SEAWALL
 - (12) <u>Gazebo</u>
 - (a) <u>Description</u>. A gazebo is a permanent stand-alone roofed trellis structure opened on all sides with places for sitting
 - (b) Allowances and Disallowances
 - (1) A gazebo will not be used as a habitable dwelling structure

- (2) A gazebo will not be used as a storage facility
- (3) A gazebo will not be used as a shelter for domestic or wild animals
- (4) A gazebo will not exceed one story
- (5) A gazebo will not have an overhang greater than one foot, six (6) inches
- (6) A gazebo will have a hip roof with a slope of 2:1 ratio
- (7) A gazebo will have one cupola centered at the top of the main hip roof
- (8) A gazebo roof will not be used as a deck
- (9) A gazebo will not contain a balcony
- (10) A Gazebo exceeding the maximum requirements shall require a specific use permit.
- (c) Building Materials
 - (1) A gazebo will be built using steel reinforced concrete piers
 - (2) The side trellis of a gazebo will be built using wood
 - (3) The roof of a gazebo can match the roof of the take area leasing property owner's housing structure; otherwise, the roof of a gazebo will be built using a prefinished standing seam galvanized roof.
- (d) <u>Height and Depth Regulations.</u> The height of a gazebo will be a maximum of 15 feet.
- (e) Takeline Setback. No setback requirements
- (f) <u>Side Yard Setback.</u> There will be a 20-foot setback on both side yards
- (g) Normal Pool Elevation Setback (Landside).
 - (1) A gazebo will not be allowed below 438.0 feet mean sea level
 - (2) The exterior of a gazebo will measure ten feet by ten feet maximum with a maximum height of 15 feet.
 - (3) A gazebo will be allowed within 20-feet of the normal pool elevation shoreline (435.5 feet mean sea level), provided the gazebo does not block public safety personnel and their vehicles access for responding to emergencies, provided the gazebo does not block public maintenance personnel and their vehicles access for clearing the shoreline, and provided the gazebo is not place in the view clear zone of a neighbor's view corridor.
- (h) <u>Normal Pool Elevation Setback (Waterside).</u> A gazebo will not be allowed at, upon or over the Lake
- (i) Additional Requirements.
 - (1) A gazebo will not hinder the clear view zone of an adjacent neighbor's view corridor.
 - (2) Earth work construction of a gazebo must comply with the erosion control standards set in the Interlocal Agreement and Lease

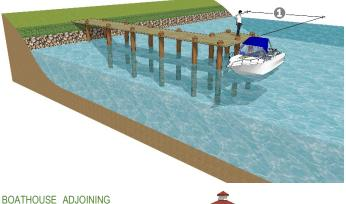
ARTICLE 05 | DISTRICT DEVELOPMENT STANDARDS


- (3) A gazebo must comply with all other City of Rockwall codes
- (H) <u>Specification for Boat-Related Uses.</u>
 - (1) <u>Descriptions and Visual Measurements.</u>
 - (a) A dock deck is a flat floor surface area built over the Lake water adjoining the end of a fixed pier:
 - (b) A fixed pier is a structure with a catwalk on top that extends from the shoreline out into the body of water with the structure being used to moor and land watercraft:
 - (c) A boathouse is a roofed structure with a main waterside opening with an operating boatlift(s) contained within the structure and the structure built to house and protect watercraft and boat related equipment and with the boathouse structure built at the end or toward the end of an adjoining fixed pier:
 - (2) <u>Boathouse Elevation.</u> See Figure 29: Specifications for All Boat-Related Uses.
 - (3) Allowances and Disallowances.
 - (a) General Requirements:
 - Each eligible parcel adjacent to the take line will be permitted one fixed pier with an adjoining dock deck and/or boathouse.
 - (2) Any combination of a fixed pier, dock deck and/or boathouse shall not exceed 30 feet in total width
 - (3) View corridor restrictions do not apply to dock decks, fixed piers or boathouses
 - (4) No boat-related structure will be used as a habitable structure
 - (5) No boat-related structure will be used as a shelter for domestic or wild animals
 - (b) <u>Structure-Specific Requirements:</u>
 - (1) Dock Decks.
 - (a) Items that can be securely attached to the edge of a dock deck include the following: personal watercraft swing lift, benches, dock deck lighting (embedded and poled), locker box, and power source station.
 - (b) A securely attached table can be placed on the edge or in the center of a dock deck.
 - (2) <u>Fixed Pier</u>.
 - (a) A fixed pier can be designed to be 'l' shaped, 'T' shaped, 'L' shaped or 'U' shaped.
 - (b) Items that can be securely attached to the top edges of a catwalk of a fixed pier include the following: personal watercraft swing lift, bench,

FIGURE 29: SPECIFICATIONS FOR ALL BOAT-RELATED USES DOCK DECK ADJOINING A FIXED PIER

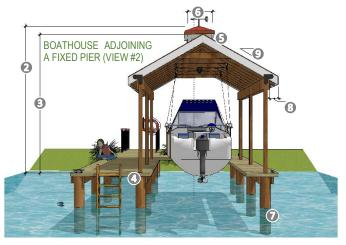


FIXED PIER





(2): 40-FOOT MAXIMUM; (2): 21-FOOT MAXIMUM; (3): 13 TO 18-FEET MAXIMUM; (3): CAT WALK (UNDERSTRUCTURE TO BE ABOVE THE 437-ELEVATION); (5): CUPOLA; (5): 3 TO 4-FEET MAXIMUM; (2): 435.5-NORMAL POOL ELEVATION; (3): 1.5-FOOT MAXIMUM OVERHANG; (2): 2:1 ROOF PITCH (HIP ROOF ONLY)



PAGE 5-57

cleats, dock ladder, dock lighting, locker box, and power source station

- (c) Watercraft are only allowed to moor at any portion of a fixed pier for no greater than 156 hours during an entire week
- (d) Stairs with handrails made of water-resistant wood are allowed at the landside end of a fixed pier
- (3) Boathouse.
 - (a) A boathouse will not exceed one story
 - (b) A boathouse will have a hip roof with either one cupola with a hip roof centered at the top of the main hip roof or two cupolas each with hip roofs at either end of the top of the main hip roof, with cupola(s) measuring from three feet to four feet in width
 - (c) A boathouse cupola will be designed to allow updraft air and winds to vent outward
 - (d) A boathouse shall be built with a 2:1 roof pitch
 - (e) A boathouse roof will not be used as a deck
 - (f) A boathouse will not have an overhang greater than 18 inches
 - (g) A boathouse will not be used for storing any other type of items except boats and boatrelated equipment
 - (h) A deck ladder will be allowed inside a boathouse
 - A boathouse can incorporate one storage unit measuring 72 inches length by 20 inches depth by 20 inches height placed on the outer dockside to be used only for storing boatrelated equipment, except fossil-fuels and hazardous materials
 - (j) A boathouse must contain an operating boatlift built within the boathouse structure
 - (k) A boathouse must incorporate either one regular boat lift or two personal watercraft boat lifts, and all stored watercraft must be covered by the boathouse roof
 - A boatlift(s) built within a boathouse must be able to hoist a watercraft(s) above 438.0 feet mean sea level
 - (m) Boat engines with a fuel efficiency rating of 95% or less will be restricted from boathouses
 - (n) A boathouse can be used for storing sailboats
- (4) <u>Building Materials.</u>
 - (a) Boat-related structures constructed below 437.0 feet mean sea level must use only pilings and materials approved by the City of Dallas.

- (b) A dock deck or fixed pier will be constructed above 437.0 feet mean sea level using only Ironwood, composite materials that are equivalent to or exceed Trex brand specifications, or powder-coated aluminum with a minimum color rating of AAMA 2604.
- (c) A boathouse will be constructed above 437.0 feet mean sea level using only structural galvanized steel and Ironwood, composite materials that are equivalent to or exceed Trex brand specifications, or powder-coated aluminum with a minimum color rating of AAMA 2604 (for decking, encasing, and on all fascia).
- (d) Water repellant sealants shall not be used to treat Ironwood on any boat-related structure.
- (e) Any benches built on a fixed pier or dock deck shall be constructed of water-resistant materials (wood is not permitted)
- (f) All fasteners binding wood must be made of stainless steel
- (g) A boathouse shall have a roof constructed of standing seam metal with a pre-finished color.
- (5) Height and Depth Regulations.
 - (a) The approved pilings used to support a dock deck, fixed pier, or boathouse must be built up to at least 17 inches above the normal pool elevation (435.5 feet mean sea level)
 - (b) The flat floor surface or catwalk for all structures must be no more and no less than 18 inches above the normal pool elevation (435.5 feet mean sea level)
 - (c) Dredging of the lake area is allowed for the berthing of a motorized boat into a fixed pier or boathouse provided that dredging does not exacerbate shoreline erosion, lake siltation, water quality degradation, wetlands instability, or the integrity of any built structure, and the dredged channel is maintained for boating maneuverability to a depth of 425.0 feet mean sea level and a width area allowable for safe boating maneuverability
 - (d) Proper authorization to dredge must be obtained from the City of Rockwall, City of Dallas, U.S. Army Corps of Engineers, and Texas Parks and Wildlife
 - (e) Disposal of dredge material must be handled by a license establishment, properly treated and disposed of at an offsite location or disposed onsite only as part of land reclamation working under City of Dallas guidelines and supervision
 - (f) The maximum height for boat-related structures shall be as follows:
 - Dock deck = Up to four pole structures incorporated into dock deck are allowed with a maximum height of eight-feet above the flat floor surface
 - (2) Fixed pier = Up to two pole structures incorporated into fixed pier are allowed with a maximum height of eight feet above the catwalk

- (3) A boathouse's height will range from 16 feet minimum to 21 feet maximum measured from the top of the fixed pier's catwalk to the vertex of boathouse's cupola roof
- (6) Takeline Setback. No setback requirements
- (7) <u>Side Yard Setback.</u> All boat-related structures permitted by the Unified Development Code (UDC) shall have a side yard setback of at least ten feet
- (8) Normal Pool Elevation (Landside).
 - (a) A dock deck or boathouse will not be allowed on land
 - (b) A fixed pier catwalk will be allowed within nine feet of the normal pool elevation shoreline (435.5 feet mean sea level)
- (9) Normal Pool Elevation (Waterside).
 - (a) The farthest point of each dock deck, fixed pier, or boathouse, or combination thereof as allowed by the Unified Development Code (UDC) will not extend more than 40 linear feet into the water measured from the seawall
 - (b) No dock deck, or fixed pier, or boathouse shall be designed so as to prevent public access to an area of water
 - (c) Size Requirements.
 - <u>Dock Deck</u>: The footprint of the exterior sides of a dock deck adjoining a fixed pier will measure eight feet by ten feet minimum and will measure 12 feet by 30 feet maximum
 - (2) <u>Fixed Pier</u>: The catwalk of a fixed pier will be a maximum of six feet in width, as measured at a 90degree angle to the main fixed pier's length, and will not enclose any portion of the water to allow the free movement of water underneath.
 - (3) The footprint of the exterior sides of a boathouse structure will measure eight feet width by 30-feet length minimum and will measure 12-feet width by 30-feet length maximum
- (10) <u>Easement Protection.</u> No dock deck, fixed pier or boathouse shall encroach into an existing or identified future easement, right-of-way, access road or path
- (11) Additional Requirements.
 - (a) All boat-related structures shall be designed to discourage swimming
 - (b) All boat-related structures must comply with most recent City of Rockwall codes
 - (c) All boat-related structures as defined in this the Unified Development Code (UDC) must be durable, having a base foundation construction of approved piling piers placed to a depth per structural engineer
 - (d) Vertical rub rails are required on all concrete piers

(e) The exterior color of all dock decks and fixed piers shall be a neutral or earth tone color subject to approval by the City of Rockwall

- (f) Accessories placed on the flat floor surface of a dock deck or catwalk of a fixed pier must be placed in an orderly manner that allows for the safe movement of people
- (g) All dock decks and fixed piers shall be designed to be clearly visible during all seasons of the year and fluctuations in pool elevation
- (h) All structures shall be designed with safety reflectors to be clearly visible on three sides on the main waterside end of the structure. Safety reflectors are required on either side of the main waterside end and the two sides at a minimum increment of ten feet starting at the structure's main waterside end and working back to the shoreline. Safety reflectors will be white, blue, or red and no less than three inches diameter or square in size, kept clean, firmly attached to the structure, and maintained in good condition.
- The placement of a residence street address sign with sixinch black letters on white background must be displayed outward towards the main body of the Lake to be recognizable for waterside public safety and emergency personnel is required on all boat-related structures (or combination thereof)
- (j) Interior and exterior lighting for any boat-related structure shall not hinder adjacent neighbors' lake area views, negatively impact surrounding residents with unwanted brightness and glare, or interfere with the safety of the traveling public
- (k) Interior lighting for a boathouse will be directed to the ceiling of the structure and the stored watercraft
- (I) Exterior lighting for a boathouse will be directed downwards toward the fixed pier with light fixtures incorporated either into the roof's overhang or the structure's columns
- (m) Safety lighting may be placed onto the interior edges of the flat floor surface of a dock deck or the catwalk of a fixed pier at ten-foot increments, with the cover housing the lighting source no higher than six inches maximum
- (n) Two light post structures with a maximum height of eight feet can be placed along the periphery of a dock deck or at the end of a fixed pier

SUBSECTION 6.16: VARIANCES TO THE GENERAL OVERLAY DISTRICT STANDARDS

See <u>Subsection 09.02</u>, Variances to the General Overlay Districts Standards, of Article 11, Development Applications and Review Procedures.

SECTION 07 | DISTRICT DEVELOPMENT STANDARDS

See next page.

SUBSECTION 7.01: RESIDENTIAL DISTRICT DEVELOPMENT STANDARDS

ZONING DISTRICTS → DEVELOPMENT STANDARDS ↓		SINGLE-FAMILY ESTATE 1.5 (SFE-1.5) DISTRICT	SINGLE FAMILY ESTATE 2.0 (SFE-2.0) DISTRICT	SINGLE-FAMILY ESTATE 4.0 (SFE-4.0) DISTRICT	SINGLE-FAMILY 1 (SF-1) DISTRICT	SINGLE-FAMILY 16 (SF-16) DISTRICT	SINGLE-FAMILY 10 (SF-10) DISTRICT	SINGLE-FAMILY 8.4 (SF-8.4) DISTRICT	SINGLE-FAMILY 7 (SF-7) DISTRICT	ZERO LOT LINE (ZL-5) DISTRICT	TWO-FAMILY (2F) DISTRICT	AGRICULTURAL (AG) DISTRICT
ABBREVIA	ATION	SFE-1.5	SFE-2.0	SFE-4.0	SF-1	SF-16	SF-10	SF-8.4	SF-7	ZL-5	2F	AG
DWELLING	G UNITS/LOT	1.0	1.0	1.0	1.0	1.0	1.0	1.0	1.0	1.0	2.0	1.0
DWELLING	G UNITS/ACRE	0.67	0.5	0.25	1.0 1	2.7	4.4	5.2	6.2	8.7	12.4	0.1 ¹¹
MINIMUM	DWELLING UNIT (SF)	2,000	2,200	2,500	2,500	2,400	2,200	1,500	1,100	1,000	800	1,600
OT	AREA (SQUARE FEET)	65,340	87,120	174,240	8,400	16,000	10,000	8,400	7,000	5,000	7,000	43,560
MINIMUM LOT REQUIREMENTS	WIDTH (FEET) ²	150	150	200	70	90	80	70	60	50	60	100
MIN Requ	DEPTH (FEET)	250	250	250	100	100	100	100	100	90	100	200
N SS	FRONT (FEET)	50	50	50	20	25	20	20	20	20	20	40
MINIMUM SETBACKS	REAR (FEET)	10	10	10	10	10	10	10	10	10	10	10
SE	SIDE (FEET) ³	25	25	25	6	8	6	6	6	0 10 <mark>4</mark>	05 66	6
BETWEEN BUILDINGS (FEET)		10	10	10	10	10	10	10	10	10	10	12
BUILDING HEIGHT (FEET)		36	36	36	36	36	36	36	32	30	32	36
MAXIMUM	LOT COVERAGE (%)	35	35	35	45	45	45	45	45	50	45	N/A
REQUIRE	D PARKING SPACES ⁷	28	2 ⁸	2 ⁸	2 ⁸	2 ⁸	28	2 ⁸	2 ⁸	2 ⁹	2 10	28

ADDITIONAL REQUIREMENTS:

1: THE SINGLE FAMILY 1 (SF-1) DISTRICT ALLOWS FOR ONE (1) UNIT PER GROSS ACRE.

2: FRONTAGE ON A PUBLIC STREET

3: THE SIDE SETBACK ADJACENT TO A STREET IS TREATED THE SAME AS A FRONT YARD BUILDING SETBACK.

4: MINIMUM MAINTENANCE EASEMENT IS TEN (10) FEET. MINIMUM MAINTENANCE EASEMENT ON THE NON-ZERO LOT LINE SIDE, WHEN ADJACENT TO ANOTHER LOT IN THE SAME ZONING DISTRICT IS FIVE (5) FEET (THIS EASEMENT SHALL BE MAINTAINED AS AN OPEN SPACE EXCEPT UPON A FINDING BY THE BUILDING OFFICIAL THAT THE PROPOSED IMPROVEMENTS DO NOT IMPEDE THE USE OF SAID EASEMENT FOR MAINTENANCE OF THE ADJOINING STRUCTURE).

5: ABUTTING STRUCTURES SEPARATED BY FIRE RETARDANT WALLS.

6: TOWNHOUSES SEPARATED BY FIREWALL MEETING THE REQUIREMENTS OF THE BUILDING CODE MAY BUILD TO THE PROPERTY LINE WHERE SUCH STRUCTURES ABUT.

7: MINIMUM LENGTH OF DRIVEWAY PAVEMENT FROM PUBLIC RIGHT-OF-WAY FOR REAR AND SIDE YARD IS 20-FEET.

8: AN ENCLOSED GARAGE SHALL NOT BE CONSIDERED IN MEETING THE OFF-STREET PARKING REQUIREMENTS. FOR ALL OTHER USES SEE <u>ARTICLE 06</u>, *PARKING* <u>AND LOADING</u>.

9: A TWO (2) CAR GARAGE IS REQUIRED.

10: TWO (2) OFF-STREET PARKING SPACES PLUS ONE (1) GARAGE PARKING SPACE FOR EACH DWELLING UNIT IS REQUIRED.

11: A MINIMUM LOT SIZE OF TEN (10) ACRES IS REQUIRED FOR THE CONSTRUCTION OF ANY SINGLE-FAMILY DWELLING.

SUBSECTION 7.02: MULTI-FAMILY DISTRICT DEVELOPMENT STANDARDS

ZONING DISTRICTS →		MULTI-FAMILY 14 (MF-14) DISTRICT ¹	
DEVELOPMENT STANDARDS ↓			
ABBREVIA	TION	MF-14	
DWELLING	UNITS/ACRE	14.0 ²	
L S L	SITE AREA (SQUARE FEET)	10,000	
MLO	LOT AREA (SQUARE FEET)	2,000 (PER UNIT)	
MINIMUM LOT REQUIREMENTS	WIDTH (FEET) ³	60	
REO	DEPTH (FEET)	100	
	FRONT (FEET)	25	
MINIMUM SETBACKS	REAR (FEET) W/ RESIDENTIAL ADJACENCY (FEET) 3 & 8	ONE STORY = 25 TWO STORIES = 50 THREE STORIES = 75	
M SET	REAR (FEET)	10	
MINIM	SIDE W/ RESIDENTIAL ADJACENCY (FEET) ^{4 & 8}	ONE STORY = 25 TWO STORIES = 50 THREE STORIES = 75	
	SIDE (FEET)	ONE STORY = 10 TWO OR MORE STORIES = 15	
BETWEEN	BUILDINGS (FEET)	MAIN TO ACCESSORY = 10 TWO MAIN BUILDINGS W/ DOORS OR WINDOWS IN FACING WALLS = 20 TWO MAIN BUILDINGS W/O DOORS OR WINDOWS IN FACING WALLS = 15	
BUILDING HEIGHT (FEET)		36	
MAXIMUM LOT COVERAGE (%)		45 5	
MINIMUM LANDSCAPING (%) ⁷		30% OF TOTAL LOT AREA W/ 30% OF TOTAL REQUIRED IN THE FRONT AND ALONGSIDE BUILDINGS W/ STREET FRONTAGE ⁶	
REQUIRED	PARKING SPACES	SEE ARTICLE 06, PARKING AND LOADING	

ADDITION REQUIREMENTS:

1: DUPLEXES SHALL MEET THE REQUIREMENTS OF THE TWO-FAMILY (2F) DISTRICT, WITH ONLY ONE (1) DUPLEX PER LOT.

²: DENSITY IS CALCULATED BY GROSS ACRE.

- 3: UNENCLOSED CARPORTS MAY BE BUILT WITHIN FIVE (5) FEET OF ANY PROPERTY LINE THAT ABUTS AN ALLEY, BUT NO CLOSER THAN 20-FEET FROM ANY STREET INTERSECTION.
- ⁴: SIDE ON STREET IS TREATED THE SAME AS A FRONT YARD BUILDING SETBACK.
- 5: EACH DEVELOPMENT CONTAINING OVER 100 DWELLING UNITS SHALL PROVIDE 300 SF OF OPEN SPACE PER TWO (2) AND THREE (3) BEDROOM UNITS, WITH AT LEAST ONE (1) OPEN AREA WITH THE MINIMUM DIMENSIONS OF 200-FEET BY 150-FEET. SWIMMING POOLS, TENNIS COURTS AND OTHER RECREATIONAL FACILITIES CAN BE COUNTED TOWARD THE OVERALL OPEN SPACE REQUIREMENT, BUT NOT TOWARD THE REQUIRED 200-FEET BY 150-FEET AREA.
- ⁶: ANY PARKING LOT WITH MORE THAN TWO (2) ROWS OF PARKING SPACES SHALL HAVE A MINIMUM OF TWO (2) PERCENT OF THE INTERIOR OF THE PARKING LOT LANDSCAPED. SUCH LANDSCAPING SHALL BE COUNTED TOWARD THE LANDSCAPING REQUIREMENT.
- 7: ALL REQUIRED LANDSCAPED AREAS SHALL BE PERMANENTLY MAINTAINED AND SHALL HAVE AN IRRIGATION SYSTEM INSTALLED MEETING ALL APPLICABLE CITY CODES.
- 8: LOTS WITH MORE THAN FIVE (5) DWELLING UNITS THAT ARE CONTIGUOUS TO A RESIDENTIAL ZONING DISTRICT, MUST BE SEPARATED BY A BUFFER AS ESTABLISHED IN <u>ARTICLE 08, LANDSCAPE AND FENCE STANDARDS</u>.

SUBSECTION 7.03: NON-RESIDENTIAL DISTRICT DEVELOPMENT STANDARDS

*: FOR DEVELOPMENT IN THE DOWNTOWN (DT) DISTRICT SEE THE STANDARDS IN <u>SECTION 04.08,</u> DOWNTOWN (DT) DISTRICT.		RESIDENTIAL-OFFICE (RO) DISTRICT	NEIGHBORHOOD SERVICES (NS) DISTRICT	GENERAL RETAIL (GR) DISTRICT	COMMERCIAL (C) DISTRICT	HEAVY COMMERCIAL (HC) DISTRICT	LIGHT INDUSTRIAL (LI) DISTRICT	HEAVY INDUSTRIAL (HI) DISTRICT
DEVELOPM	ZONING DISTRICTS → ENT STANDARDS ↓	RESIDEN	NEIG	GENER	COMMER	HEAVY C	LIGHT I	HEAVY
ABBREVIA		RO	NS	GR	С	HC	LI	HI
	BUILDING SIZE (SF)	N/A	5,000 ¹	25,000 ²	N/A	N/A	N/A	N/A
MINIMUM LOT REQUIREMENTS	AREA (SF)	6,000 <mark>3</mark>	6,000	6,000 43,560	10,000 43,560	12,500 43,560	12,500 43,560	87,120
UIREM	WIDTH (FEET)	60	60	60 200	60 200	100 200	100 200	200
REQ	DEPTH (FEET)	100	100	100 200	100 200	125 200	125 200	350
	FRONT (FEET)	25 4, 12	15 ⁵	15 ^{4, 5}	15 4 , 5	25 <mark>4</mark>	25 <mark>4</mark>	50+1/2 <i>H</i> >36 ⁷ 50 ⁴
		20	20 W/O FRW & ALLEY	10 W/O FRW & ALLEY	10 W/O FRW & ALLEY	20 W/O FRW & ALLEY	10 W/O FRW <mark>7</mark>	20 + 1/2 H >36 W/O FRW <mark>7</mark>
BACKS	REAR (FEET)	30	0 W/ FRW & ALLEY	0 W/ FRW & ALLEY	0 W/ FRW & ALLEY	1/2 H >36 W/ FRW & ALLEY	1/2 H >36 W/ FRW & ALLEY 7	8 + 1/2 H >36 W/ FRW & ALLEY ⁷
MINIMUM SETBACKS	REAR ADJACENT RESIDENTIAL (FEET) ⁶	N/A	20	20 + 1/2 H >36 ⁷	20 + 1/2 H >36 ⁷	20 + 1/2 H >36 ⁷	20 + 1/2 <i>H</i> >36 ⁷	50 + 1/2 H >36 ⁷
INIMU		10	5 W/O FRW	10 W/O FRW	10 W/O FRW	15 + 1/2 H >36 W/O FRW <mark>7</mark>	15 + 1/2 H >36 W/O FRW 7	15 + 1/2 H >36 W/O FRW <mark>7</mark>
2	SIDE (FEET)	10	0 W/ FRW	0 W/ FRW	0 W/ FRW	1/2 H >36 W/ FRW ⁷	1/2 H >36 W/ FRW 7	8 + 1/2 H >36 W/ FRW ⁷
	SIDE ADJACENT RESIDENTIAL (FEET) ⁶	20	20	20 + 1/2 H >36 ⁷	20 + 1/2 H >36 ⁷	20 + 1/2 H >36 ⁷	20 + 1/2 <i>H</i> >36 ⁷	50
		15 W/O FRW	15 W/O FRW	RW 15 W/O FRW	15 W/O FRW	15 + 1/2 H >36 W /O FRW ⁷	15 + 1/2 H >36 W/O FRW 7	25 + 1/2 H >36 W/O FRW ⁷
BEIWEEN	BUILDINGS (FEET)	0 W/ FRW	0 W/ FRW	0 W/ FRW	0 W/ FRW	1/2 H >36 W/ FRW ⁷	1/2 <i>H</i> >36 W/ FRW 7	16 + 1/2 H >136 W/ FRW ⁷
BUILDING I	BUILDING HEIGHT [H] (FEET)		36	36 ⁸	60 ⁹	60 ⁹	60 13	60 13
MAXIMUM LOT COVERAGE (%)		36 40	40	40	60	60	60	85
FLOOR AREA RATIO (FAR)		0.33	N/A	2:1	4:1	4:1	2:1	4:1
	IPERVIOUS PARKING (%)	75-80 <mark>11</mark>	80-85	85-90	85-90	90-95	90-95	90-95
R OF VCES SR	ARTERIAL STREETS	1/200 ¹⁰	1/200 ¹⁰	1/200 ¹⁰	1/200 ¹⁰	1/200 ¹⁰	1/200 ¹⁰	1/200 ¹⁰
MAXIMUM NUMBER OF ENTRANCES AND/OR	COLLECTOR STREETS	1/100 10	1/100 10	1/100 10	1/100 10	1/100 10	1/100 10	1/100 10
	LOCAL STREETS	1/50 10	1/50 10	1/50 10	1/50 10	1/50 10	1/50 10	1/50 10
MINIMUM L	ANDSCAPING (%)		SE	E ARTICLE 08. LA	ANDSCAPE AND I	-ENCE STANDAR	DS	

MINIMUM LANDSCAPING (%) SEE <u>ARTICLE 08, LANDSCAPE AND FENCE STANDARDS</u>

KEY: BLUE: WHEN ADJACENT TO INTERSTATE 30; H: BUILDING HEIGHT; 1/2H>36: ONE-HALF THE BUILDING HEIGHT OVER 36-FEET; FRW: FIRE RETARDANT WALL W/O FRW: WITHOUT FIRE RETARDANT WALL

ADDITIONAL REQUIREMENTS:

- 1: A MAXIMUM BUILDING SIZE OF 5,000 SF IN AREA, UNLESS OTHERWISE APPROVED THROUGH A SUP BY THE PLANNING AND ZONING COMMISSION AND CITY COUNCIL.
- 2. A MAXIMUM BUILDING SIZE OF 25,000 SF IN AREA, UNLESS OTHERWISE APPROVED THROUGH A SUP BY THE PLANNING AND ZONING COMMISSION AND CITY COUNCIL.
- 3: MAXIMUM LOT AREA IS 43,560 SF.
- 4: FROM FUTURE RIGHT-OF-WAY AS SHOWN ON THE ADOPTED MASTER THOROUGHFARE PLAN OR AS ACTUALLY EXISTS, WHICHEVER IS GREATER.
- 5: PARKING SHOULD NOT BE LOCATED BETWEEN THE FRONT FAÇADE AND THE PROPERTY LINE.
- 6: LOTS WITH NON-RESIDENTIAL USES THAT HAVE A SIDE OR REAR YARD CONTIGUOUS OR SEPARATED ONLY BY AN ALLEY, EASEMENT, OR STREET, FROM ANY RESIDENTIAL DISTRICT MUST BE SEPARATED FROM SUCH RESIDENTIAL DISTRICT BY A BUFFER AS DEFINED IN <u>ARTICLE 08</u>, LANDSCAPE AND FENCE STANDARDS, OR AS APPROVED BY THE PLANNING AND ZONING COMMISSION.

7: NOT TO EXCEED 50-FEET.

- 8: BUILDING HEIGHT MAY BE INCREASED UP TO 60-FEET IF APPROVED THROUGH A SUP BY THE PLANNING AND ZONING COMMISSION AND CITY COUNCIL.
- 9: BUILDING HEIGHT MAY BE INCREASED UP TO 240-FEET IF APPROVED THROUGH A SUP BY THE PLANNING AND ZONING COMMISSION AND CITY COUNCIL.
- 10: (OR) AS APPROVED BY PLANNING AND ZONING COMMISSION.
- 11: A MINIMUM OF SEVEN (7) PERCENT OF THE INTERIOR OF THE PARKING LOT -- NOT INCLUDING THE SETBACK AND LANDSCAPE BUFFER -- SHALL BE PERVIOUS LAND AREA WITH ADDITIONAL PLANTINGS TO CREATE AN AMENITY OPEN SPACE.
- 12: PARKING SHALL NOT BE PERMITTED IN THE REQUIRED SETBACK.
- 13: BUILDING HEIGHT MAY BE INCREASED UP TO 120-FEET IF APPROVED THROUGH A SPECIFIC USE PERMIT (SUP) BY THE PLANNING AND ZONING COMMISSION AND CITY COUNCIL.

SUBSECTION 7.04: ACCESSORY STRUCTURE DEVELOPMENT STANDARDS

		ACCESSORY STRUCTURES & ACCESSORY BUILDINGS 1 & 3							AS,
ZONING DISTRICTS OR ACCESSORY STRUCTURE TYPE → DEVELOPMENT STANDARDS ↓		SINGLE FAMILY ESTATE 1.5 (SFE-1.5) DISTRICT	SINGLE FAMILY ESTATE 2.0 (SFE-2.0) DISTRICT	SINGLE FAMILY ESTATE 4.0 (SFE-4.0) DISTRICT	ALL OTHER SINGLE-FAMILY ZONING DISTRICTS (I.E. SF-7, SF-8.4, SF-10, SF-16 & SF-11	TWO FAMILY (2F) DISTRICT	PORTABLE ACCESSORY BUILDING 0 SF – 120 SF ⁸	DETACHED GARAGE 889	COVERED PORCHES, PERGOLAS, AND CARPORTS 7 & 8
NUMBER OF ACCESSORY STRUCTURES OR NUMBER OF SPECIFIC ACCESSORY STRUCTURE		2 2	2 2	2 2	2	1	1	1	1 12
MAXIMUM SF OF ACCESSORY STRUCTURE 5		1,000 <mark>2</mark>	1,000 <mark>2</mark>	1,250 <mark>2</mark>	144 ⁶	100	120	625	500 ¹¹
	REAR (FEET)	10	10	10	3	3	3	10	10 10 & 11
MINIMUM SETBACKS	REAR W/ ALLEYWAY (FEET)	20 <mark>4</mark>	20 4	20 4	3	3	3	20 4	20 10 & 11
S R	SIDE (FEET)	SEE ZONING DISTRICT	SEE ZONING DISTRICT	SEE ZONING DISTRICT	SEE ZONING DISTRICT	3	3	SEE ZONING DISTRICT	SEE ZONING DISTRICT 10 & 11
BETWEEN BUILDINGS (FEET)		10	10	10	6	3	3	10	10
BUILDING H	EIGHT (FEET) ⁸	15	15	15	15	10	10	15	15

ADDITIONAL REQUIREMENTS:

- 1: ACCESSORY BUILDINGS AND ACCESSORY STRUCTURES SHALL BE ACCESSORY TO A RESIDENTIAL USE AND LOCATED ON THE SAME LOT. UNLESS STIPULATED ABOVE, ONLY TWO (2) ACCESSORY STRUCTURES ARE PERMITTED PER SINGLE-FAMILY LOT; EXCLUDING CARPORTS THAT ARE INTEGRATED INTO THE MAIN ACCESSORY STRUCTURE.
- 2: IF MORE THAN ONE (1) ACCESSORY BUILDING IS PROPOSED OR IF AN ACCESSORY BUILDING, 625 SF OR LESS, IS EXISTING THEN THE MAXIMUM ACCESSORY BUILDING THAT CAN BE CONSTRUCTED IS 400 SF. IF THERE IS AN EXISTING ACCESSORY BUILDING GREATER THAN 625 SF NO ADDITIONAL ACCESSORY BUILDINGS OR STRUCTURES ARE PERMITTED.
- 3: ACCESSORY BUILDINGS AND STRUCTURES SHALL BE ARCHITECTURALLY COMPATIBLE WITH THE PRIMARY STRUCTURE, AND BE SITUATED BEHIND THE FRONT FAÇADE OF THE PRIMARY STRUCTURE.
- 4: IF THE ACCESSORY BUILDING DOES NOT HAVE GARAGE DOORS FACING THE ALLEYWAY THE SETBACK IS THE SAME AS THE BASE ZONING DISTRICT.
- 5: ACCESSORY BUILDINGS AND STRUCTURES NOT MEETING THE SIZE REQUIREMENTS STIPULATED BY THIS SECTION SHALL REQUIRE A SPECIFIC USE PERMIT (SUP).
- 6: EACH PROPERTY SHALL BE PERMITTED ONE (1) DETACHED GARAGE UP TO 625 SF AND ONE (1) ACCESSORY BUILDING UP TO 144 SF.
- 7: IN RESIDENTIAL DISTRICTS, CARPORTS MUST BE OPEN ON AT LEAST TWO (2) SIDES, ARCHITECTURALLY INTEGRATED INTO THE PRIMARY STRUCTURE, AND BE LOCATED 20-FEET BEHIND THE CORNER OF THE FRONT FAÇADE AND MEET THE GARAGE SETBACK ADJACENT TO AN ALLEY. PORTE-COCHERES ARE NOT CONSIDERED CARPORTS, AND ARE ALLOWED, IF THEY ARE ATTACHED AND INTEGRAL WITH THE DESIGN OF THE HOUSE.
- 8: TWO (2) STORY ACCESSORY BUILDINGS OR STRUCTURES SHALL BE PROHIBITED.
- 9: SHALL INCLUDE A MINIMUM OF ONE (1) GARAGE BAY DOOR LARGE ENOUGH TO PULL A STANDARD SIZE MOTOR VEHICLE THROUGH.
- 10: COVERED PORCHES AND PERGOLAS THAT ARE DETACHED OR NOT CONTIGOUS WITH THE PRIMARY STRUCTURE SHALL BE PERMITTED TO BE LOCATED WITHIN THREE (3) FEET OF THE REAR (OR REAR WITH ALLEYWAY) AND SIDE YARD PROPERTY LINE.
- 11: COVERED PORCHES AND PERGOLAS THAT ARE ATTACHED OR CONTIGOUS WITH THE PRIMARY STRUCTURE SHALL BE EXEMPTED FROM THE SIZE RESTRICTIONS BUT SHALL BE REQUIRED TO MEET THE SAME SETBACKS AS THE PRIMARY STRUCTURE.
- 12: PERGOLAS ARE NOT SUBJECT TO THE NUMBER OF ACCESSORY STRUCTURE REQUIREMENTS, BUT DO COUNT AGAINST THE RESIDENTIAL LOT COVERAGE REQUIREMENTS FOR THE ZONING DISTRICT.

ARTICLE 06 | PARKING AND LOADING

SECTION 01 | PURPOSE SECTION 02 | APPLICABILITY SECTION 03 | GENERAL PROVISIONS SECTION 04 | RESIDENTIAL PARKING SECTION 05 | OFF-STREET PARKING REQUIREMENTS SECTION 06 | OFF-STREET LOADING REQUIREMENTS



SECTION 01 | PURPOSE

SUBSECTION 01.01: PARKING

The purpose of this Article is to regulate the number of required off-street vehicular parking spaces so as:

- To provide for the needs of occupants, customers, visitors or others involved in the use or occupancy of any building, structural improvement or place of assembly;
- To eliminate undue use of the street system for parking purposes;
- To avoid the occurrence of nonresident on-street parking in adjoining neighborhoods;
- To protect the environment by promoting trip reduction and efficient land use through an analytic process in which the amount of parking may be limited to what is realistically needed for the uses on the site, thus reducing concrete/asphalt areas, heat islands and air pollution;
- To promote and protect the public health, safety, comfort, convenience and general welfare; and
- To grant and define the administrative powers and duties necessary to enforce this Article.

SUBSECTION 01.02: LOADING

It is also the purpose of this Article to require allocation of sufficient offstreet/on-site loading facilities by businesses and industry to ensure that the loading and unloading of vehicles will not interfere with traffic flow or block roadways or fire lanes.

SECTION 02 | APPLICABILITY

SUBSECTION 02.01: CONSTRUCTION OR CREATION OF USE

Any building, improvement, or use of land approved or erected shall include the necessary off-street parking spaces, and require off-street/on-site loading facilities subject to the standards established in this Article.

SUBSECTION 02.02: CHANGE OF USE

Whenever any building, improvement, or use of land is proposed to be changed to a new use, the provision of off-street parking and loading shall be required for the new use in accordance with this Article.

SUBSECTION 02.03: EXPANSION OF AN EXISTING USE

If any building, improvement, or use of land is expanded, the provisions for parking and loading shall be provided for the portion of land use and/or building that has been added.

SUBSECTION 02.04: RENOVATION OR REDEVELOPMENT

Notwithstanding Subsection 02.02 above, if any building, improvement, or use of land is repaired, renovated, altered, expanded or redeveloped, and the cost of such changes exceed 50% of the fair market value of the building improvement prior to the subject improvements, the parking and loading facilities set forth in this Article shall be made conforming, unless

a specific use permit has been approved for such reduction in the provision of parking or loading.

SECTION 03 | GENERAL PROVISIONS

SUBSECTION 03.01: CALCULATION OF SPACES

- (A) <u>Fractional Number of Spaces</u>. In determining the required number of parking spaces, fractional spaces shall be counted to the nearest whole space. Parking spaces located in buildings used for repair garages or auto laundries shall not be counted as meeting the required minimum parking.
- (B) <u>Parking Structures Excluded</u>. Floor area of structures devoted to off-street parking of vehicles shall be excluded in computing the floor area for off-street parking requirements.
- (C) <u>Requirements for Uses Not Listed</u>. The off-street parking requirements for a use not specifically listed in the schedule below shall be the same as required for a use of a similar nature as determined by the Director of Planning and Zoning.

SUBSECTION 03.02: PAVING MATERIALS

All required parking and loading areas, public and private drives, and fire lanes shall be constructed of concrete, but may have a surface treatment of brick, stone or other similar material. However, cast interlocking concrete, brick, or stone pavers installed on a prepared base may be used in parking areas and on public and private drives where approved by the City Engineer.

SUBSECTION 03.03: LOCATION OF COMMERCIAL PARKING AND LOADING SPACES

The required off-street parking and loading spaces shall be located on the same lot as the building or use served; except, off-street parking may also be located as follows:

- (A) Parking May Be Located Off-Site.
 - (1) When an increase in the number of off-street parking spaces is required by a change or enlargement of use, or where offstreet parking spaces are provided collectively or used jointly by two (2) or more buildings or establishments, the required off-street parking spaces may be located at a distance not to exceed 400-feet from the building being served; provided, however, that a written agreement thereto is properly executed and filed as provided below.
 - (2) The distance from the land use requiring parking to the offsite parking site shall be measured along the shortest legal pedestrian path between one site and the other.
 - (3) All off-site parking must first be approved by City Council.
- (B) <u>Joint Use of Parking</u>. Parking adjustments may be allowed according to the following percentages by time of day:

TABLE 1: JOINT USE OF PARKING CALCULATIONS

TIME OF DAY	OFFICE	RETAIL	RESTAURANT	THEATER	HOTEL
6:00 AM - 12:00 PM	1.00	0.97	0.50	0.30	1.00
12:00 PM - 1:00PM	0.90	1.00	0.70	0.70	0.30
1:00 PM - 4:00 PM	0.97	0.97	0.60	0.70	0.45
4:00 PM - 6:00 PM	0.47	0.82	0.90	0.80	0.70
6:00 PM - 8:00 PM	0.07	0.89	1.00	1.00	1.00
8:00 PM - 12:00 AM	0.03	0.61	1.00	1.00	1.00

EXAMPLE 1: JOINT USE OF PARKING CALCULATIONS

An example of a mixed-use development comprised of the below land uses would be as follows:

<u>Step 1</u>: Development Square Footages

- Office: 50,000 SF
- Retail: 20,000 SF
- Restaurant: 8,000 SF

Step 2: Individual Parking Requirements

		PARKING	
LAND USE	SF	REQUIREMENT	REQUIRED PARKING
OFFICE	50,000	1/300 SF	167
RETAIL	20,000	1/250 SF	80
RESTAURANT	8,000	1/100 SF	80
		TOTAL:	327

Step 3: Shared Parking Requirements

TIME OF DAY	OFFICE	RETAIL	RESTAURANT	TOTAL
6:00 AM - 12:00 PM	1.00x167=167	0.97x80=78	0.50x80=40	285
12:00 PM - 1:00PM	0.90x167=150	1.00x80=80	0.70x80=56	286
1:00 PM - 4:00 PM	0.97x167=162	0.97x80=78	0.60x80=48	288
4:00 PM - 6:00 PM	0.47x167=78	0.82x80=66	0.90x80=72	216
6:00 PM - 8:00 PM	0.07x167=12	0.89x80=71	1.00x80=80	163
8:00 PM - 12:00 AM	0.03x167=5	0.61x80=49	1.00x80=80	134

<u>Step 4</u>: The parking required is 288 parking spaces. This is a reduction of 39 parking spaces or 11.9% over the individual parking requirements.

(C) Off-Site Parking Agreement.

- (1) When the required off-street parking spaces are not located on the same lot with the building or use served, or when the required off-street parking spaces are provided collectively or used jointly by two (2) or more establishments, a written agreement which ensures the retention of such spaces for this purpose, and for a period of not less than two (2) years, shall be drawn and executed by the parties concerned, approved as to form by the City Attorney, and filed with the application for a building permit or Certificate of Occupancy (CO) if a change in use is involved.
- (2) If the off-site parking is terminated for any reason, then alternative parking meeting the standards of this Article, shall be required, or the property shall lose its Certificate of Occupancy (CO).



- (D) <u>Parking in Front Yards of Residential and Agriculture</u>. No required off-street parking space shall be located in the required front yard in any residential or agricultural district.
- (E) <u>Parking in Front Yards of Non-Residential</u>. In any nonresidential district, the required off-street parking space may be located in the required front yard provided that it meets landscaping and screening requirements in Article 08, Landscape Standards.

SUBSECTION 03.04: LIGHTING OF PARKING AND LOADING AREAS

- (A) <u>Spill-Over Lighting</u>. All lighting facilities shall be so arranged as to reflect the illumination away from any adjacent property. Such lighting facilities shall provide illumination within parking areas not to exceed a maintained average of 1½- footcandles at ground level, and shall distribute not more than 0.2 of one (1) footcandle of light upon any adjacent residential property. (*also see <u>Section</u> 03, Outdoor Lighting for Non-Residential Properties, of Article 07, Environmental Standards*).
- (B) <u>Lighting as a Nuisance or Safety Hazard</u>. All lighting facilities shall be placed, masked or otherwise arranged such that illumination or glare shall not intrude on residential property or create a hazard to motorists on any street, alley or other public way.

SUBSECTION 03.05: PAY PARKING LOTS

No charge may be made for at-grade visitor parking spaces, unless approved by City Council as part of a specific Use Permit.

SUBSECTION 03.06: SHARED PARKING/CROSS ACCESS

In master planned retail centers, cross access and shared parking agreements are required for final platting.

SECTION 04 | RESIDENTIAL PARKING

SUBSECTION 04.01: LOTS LESS THAN FIVE (5) ACRES

- (A) <u>Location</u>. All required residential parking shall be located onsite except in the Downtown District.
- (B) <u>Garages</u>. In single-family or duplex districts, parking garages must be located at least 20-feet behind the front building facade for front entry garages, unless it is a *J-Swing* garage where the garage door is perpendicular to the street.
- (C) <u>Carports</u>. In single-family or duplex districts, carports must be located at least 20-feet behind the front building facade and be architecturally integrated with the main residential structure.

SECTION 05 | OFF-STREET PARKING REQUIREMENTS SUBSECTION 05.01: OFF-STREET PARKING REQUIREMENTS

The schedule of off-street parking requirements in <u>Table 5</u> establishes parking requirements for all zoning districts.

SUBSECTION 05.02: CONVENTIONS USED IN PARKING REQUIREMENT SCHEDULE

- (A) <u>Square Feet</u>. The term SF means gross square feet of building, unless otherwise noted.
- (B) <u>Site Area Parking Requirements</u>. The parking requirement for a use of site area is based on the net site area exclusive of parking and buildings.
- (C) <u>Land Uses</u>. Land uses listed under Permitted Uses in the accompanying schedule does not mean that this use is permitted within the City. Please refer to <u>Article 04</u>, Permissible Uses.

SUBSECTION 05.03: OFF-STREET PARKING STANDARDS

- (A) <u>Head-In Parking</u>. An off-street parking space shall not be located on a public street. Head-in parking adjacent to a public street wherein the maneuvering of the vehicle in parking or leaving a parking space is done directly onto a public street, shall not be allowed in nonresidential zoning districts nor shall it be allowed in conjunction with multi-family residential land uses unless specifically approved as part of a special district zoning ordinance such as for the downtown.
- (B) <u>Parking Spaces and Aisle Surfaces</u>. All parking spaces, aisles and maneuvering areas shall have an all-weather surface, whether enclosed or unenclosed, and shall be connected by an all-weather surfaced driveway to a street or alley.
- (C) <u>Parking Space and Aisle Dimensions</u>. All parking spaces and aisle dimensions shall conform to the off-street parking requirements contained in the City's <u>Standards of Design and Construction</u> manual, as amended, unless otherwise approved by the Planning and Zoning Commission and City Council.
- (D) <u>Site Access for Vehicles</u>. Access to a lot or tract shall conform to the access control guidelines in the driveway ordinance. A driveway conforming to City driveway standards shall be constructed for each approved access point. A permit much be obtained from the City to construct a driveway within the City.

SUBSECTION 05.04: HANDICAPPED PARKING

In each parking facility, a portion of the total number of parking spaces shall be specifically designated as handicapped accessible parking spaces and reserved for vehicles licensed by the state for use by the handicapped. The following parking and passenger loading standards shall apply to any new construction within the City.

(A) Space Required.

TABLE 2: HANDICAPPED PARKING SPACE REQUIREMENT

TOTAL REQUIRED PARKING IN LOT	REQUIRED NUMBER OF HANDICAPPED SPACES
1-25	1
26-50	2
51-75	3
76-100	4
101-150	5
151-200	6
201-300	7
301-400	8
401-500	9
501-1,000	2% OF TOTAL
1,001+	20 + 1/100 OVER 1,000

- (B) <u>Construction Standards</u>. Parking spaces and facilities intended for use by the handicapped shall be designed and constructed in accordance with the standards established by state law, City ordinances and the Americans with Disabilities Act (ADA).
- (C) <u>Size of Spaces</u>. Accessible parking spaces shall be at least 108inches wide and shall be served by a pedestrian maneuvering access aisle at least 60-inches wide. The access aisle shall be part of an accessible route to the building or facility entrance. Two (2) accessible parking spaces may share a common access aisle. Accessible parking spaces and access aisles shall be level with surface slopes not exceeding 2% in any direction.
- (D) <u>Van Accessible Spaces</u>. One (1) in every eight (8) accessible spaces, but not less than one (1), shall be served by an access aisle not less than 108-inches wide and provide a minimum vertical clearance of 98-inches at the parking space and along at least one (1) vehicle access route to such parking space from site entrance and exit. All such spaces shall be designated "van accessible" and may be grouped on one (1) level of a parking structure.
- (E) <u>Sign Handicapped Accessible Spaces</u>. Accessible spaces shall be designated as reserved by a sign showing a symbol of accessibility. Such signs shall be located so they cannot be obscured by a vehicle parked in the space.
- (F) <u>Accessible Routes to the Building or Facility</u>. At least one (1) accessible route within the boundary of a site shall be provided from public transportation stops (*if available*), accessible parking and accessible passenger loading zones, and public streets or sidewalks to the accessible building entrance. The accessible route shall, to the maximum extent feasible, coincide with the route for the general public.
- (G) <u>Accessible Routes On-Site</u>. At least one (1) accessible route shall connect accessible buildings, facilities, elements and spaces that are on the same site.
- (H) <u>Accessible Route Design Standards</u>. An accessible route shall have a minimum clear width of 36-inches and provide adequate space for a wheel chair turn around. If an accessible route has less than 60-inches clear width, then passing spaces of at least 60inches by 60-inches shall be located at reasonable intervals, not to exceed 200-feet. A 'T' intersection of two (2) corridors or walks is an acceptable passing place.

SECTION 06 | OFF-STREET LOADING REQUIREMENTS SUBSECTION 06.01: APPLICABILITY

All non-residential structures which contain a gross floor area of 10,000 square feet or more shall provide and maintain off-street loading facilities on the same lot. Such off-street loading facilities shall be located adjacent to a public way or private service drive, in accordance with the following requirements:

(A) Unless an alternative is supported by design standards and approved as part of the detailed site plan, no area allocated to loading and unloading facilities may be used to satisfy the area requirements for off-street parking, nor shall any portion of any offstreet parking area be used to satisfy the area requirements for loading and unloading facilities.

- (B) Any loading dock or loading area must provide a maneuvering area located entirely on private property, and shall not utilize any public right-of-way, and shall not block any drive, aisle or fire lane.
- (C) Loading docks that are within 400-feet of a residential district shall be equipped with noise attenuation devices and screened from view of adjacent residential lots.

SUBSECTION 06.02: LIGTING OF LOADING AREAS

All lighting facilities shall be so arranged as to reflect the illumination away from any adjacent property. Such lighting facilities shall provide illumination within loading areas not to exceed 1.5 Foot Candles (FC) at ground level, and shall distribute not more than 0.2 of one (1) FC of light upon any adjacent property.

All lighting facilities shall be placed, masked or otherwise arranged such that illumination or glare shall not intrude on residential property or create a hazard to motorists on any street alley or other public way.

SUBSECTION 06.03: DUMPSTER TRASH RECEPTACLES

All driveways to trash receptacles shall be designed to accommodate the weight of a 56,000 gross vehicular weight (GVW) sanitation truck. Lifting aprons shall be provided in front of each trash receptacle location to accommodate the front wheels of the sanitation truck. Access to the trash receptacle and lift apron shall be in a *straight in* manner, or other manner as approved by the City Engineer. Trash receptacles shall not be located beneath any overhead utility line.

SUBSECTION 06.04: SIZE

Loading spaces shall be a minimum of 12-feet in width, 65-feet in length, and 14-feet in height except as may otherwise be approved by the City Engineer.

SUBSECTION 06.05: OFF-STREET LOADING REQUIREMENTS

Any use that receives or distributes material, supplies or merchandise by motor vehicle shall provide off-street loading space in accordance with the following requirements.

(A) Retail, Commercial, and Industrial Land Uses.

TABLE 3: COMMERCIAL OFF-STREET LOADING REQUIREMENTS

GROSS FLOOR AREA (SF)	MINIMUM REQUIRED LOADING SPACES
0 - 10,000	0
10,001 - 40,000	1
40,001 - 100,000	2
100,001 - 160,000	3
160,001 - 240,000	4
240,001 - 320,000	5
320,001 - 400,000	6
400,001+	PARKING STUDY REQUIRED

(B) Auditoriums, Exhibition Halls, Hotels and Sports Arenas.

TABLE 4: RESTAURANTS AND PUBLIC FACILITIES LOADING REQUIREMENTS

	MINIMUM REQUIRED
GROSS FLOOR AREA (SF)	LOADING SPACES
0 - 10,000	0
10,001 - 150,000	2
150,001 - 300,000	4
300,001 - 600,000	5
600,000+	PARKING STUDY REQUIRED

TABLE 5: PARKING REQUIREMENT SCHEDULE

LAND USE	MINIMUM PARKING REQUIRED
Agricultural Uses on Un-Platted Land (25-Acre+)	N/A
Animal Hospital or Clinic	1/500 SF
Animal Production	1/200 SF
Crop Production	N/A
Commercial Corral or Stable	1/2 Horse Stalls
Private Horse Corral or Stable	1/2 Horse Stalls
Wholesale Nursery (Growing Only)	N/A
RESIDENTIAL	
LAND USE	MINIMUM PARKING REQUIRED
Boarding or Rooming House	1/75 SF (Sleeping Area Only)
Duplex	2/Dwelling Unit
Guest Quarters/Domestic or Security Unit	1.5/Unit
Multi-Family Unit with One (1) Bedroom	1.5/Unit
Multi-Family Unit with Two (2) Bedroom	2.0/Unit
Multi-Family Unit with Three (3) Bedroom	2.5/Unit
Servants/Caretakers Quarters	1/Bedroom
Single-Family Attached	2/Dwelling Unit
Single-Family Detached	2/Dwelling Unit
Single-Family Townhome	2/Dwelling Unit
Single-Family Zero Lot Line	2/Dwelling Unit
INSTITUTIONAL AND COMMUNITY SERVICE LA	AND USES
LAND USE	MINIMUM PARKING REQUIRED
Auditorium or Assembly Hall	1/3 Seats or 1/100 SF ¹
Church/House of Worship	1/4 Seats
Collogo University or Seminary	1/1 Students

Church/House of Worship	1/4 Seats
College, University, or Seminary	1/4 Students
Community Center	1/200 SF
Convalescent Care Facility	1/Bed & 1/Employee on Shift ³
Nursing Home	1/6 Beds & 1/Employee on Shift ³
Daycare with Seven (7) of More Children	1/300 SF & 4 Cueing Pickup/Drop-Off
Emergency Ambulance Service	1/300 SF & 1/750 SF of Site Area
Government Facility	1/300 SF
Hospice	1/6 Beds & 1/Employee on Shift ³
Hospital	1/Bed ²
Library, Art Gallery, or Museum	1/350 SF
Post Office	1/300 SF Customer Service Area
Retirement Home	1/Bedroom
Residential Care Facility	1/6 Beds & 1/Employee on Shift ³
Vocational School	1/Student
Public or Private Primary School	1/25 Students
Public or Private Secondary School	1/5 Students

OFFICE AND PROFESSIONAL LAND USES

LAND USE	MINIMUM PARKING REQUIRED
Financial Institution with or without Drive-Through	1/300 SF
Medical Office	1/200 SF
Office Building	1/300 SF

RECREATION, ENTERTAINMENT, AND AMUSEMENT LAND USES

LAND USE	MINIMUM PARKING REQUIRED		
Billiard Parlor or Pool Hall	1/100 SF or 1/4 Seats ¹		
Indoor Commercial Amusement/Recreation	1/3 Occupancy		
Public or Private Community or Recreation Club	3/Game Court or Bowling Alley, 1/250 SF of Assembly Area, & 25% Permitted on Pervious Surface		
Public or Private Golf Course	5/Golf Green		
Park or Playground	1/1,000 SF of Site Area		
Recreation Facility, Health Club, or Gym	3/Game Court & 1/200 SF		
Sports Arena, Stadium, and/or Track	1/3 Seats		
Private Club	1/100 SF or 1/4 Seats ¹		
Theater	1/3 Seats		
RECREATION, ENTERTAINMENT, AND AMUSEMENT LAND USES			
	MINIMI IM PARKING REALIIRED		

LAND USE	MINIMUM PARKING REQUIRED
Antique/Collectable	1/250 SF
Auto/Truck Parts and Accessories	1/250 SF
Hair Salon, Manicurist, or Barbershop	1/250 SF
Hotel	1/Unit & 50% of Accessory Uses
Motel	1/Unit & 50% of Accessory Uses
Laundry/Dry Cleaning	1/250 SF

Mailing Service	1/300 SF
Full Service Restaurant	1/100 SF or 1/4 Seats ¹
Limited Service Restaurant	1/250 SF
Retail Store with Gasoline Sales	1/250 SF
General Retail Store	1/250 SF
Art, Photography, or Music Studio	1/250 SF
Veterinarian (i.e. Not a Hospital or Clinic)	1/300 SF

COMMERCIAL AND BUSINESS SERVICES LAND USES LAND USE MINIMUM PARKING REQUIRED Building and Landscape Materials 1/250 SF with a Minimum of 5 Commercial Other than Listed As Determined by the Director Exhibit Hall 1/100 SF As Determined by the Director 1/300 SF & 1/100 SF for Chapel Medical or Scientific Research Laboratory Mortuary or Funeral Home Research and Technology 1/500 SF or 1/Employee¹ Shoe and Boot Repair and Sales 1/250 SF Trade School 1/20 SF of Classroom Area AUTO AND MARINE LAND USES LAND USE MINIMUM PARKING REQUIRED

2/110 002	MINIMONI FARMA
Auto Body Repair	2/Service Bay
Auto Mechanical Repair	2/Service Bay
Quick Lube/Oil Change	2/Service Bay
Truck Stop with Fuel and Accessory Services	1/200 SF for Retail/Restaurant, 2/Service Bay, & Mix of Truck and Car
	Stalls to be Determined by the Director
Truck/Trailer Rental	1/200 SE with a Minimum of 5

INDUSTRIAL AND MANUFACTURING LAND USES MINIMUM PARKING REQUIRED LAND USE 1/200 SF Apparel Manufacturing Asphalt or Concrete Batch Plant As Determined by the Director Industrial and Manufacturing Other Than Listed As Determined by the Director 1/500 SF or 0.75/Employee1&3 Light Assembly and Fabrication Heavy Manufacturing 1/500 SF or 0.75/Employee1&3 Printing, Engraving, and Related Businesses 1/300 SF or 1/Employee¹ Welding Repair 1/500 SF or 1/2 Employees¹ INDUSTRIAL AND MANUFACTURING LAND USES LAND USE MINIMUM PARKING REQUIRED Distribution of Books or Other Printed Materials 1/1,000 or 1/2 Employees¹ Gas/Chemical Bulk Storage 1/2,000 SF of Site Area Mini-Warehouse 3 Parking Spaces & 1/100 Units 1/2,000 SF of Site Area or 1/2 Packaging and/or Distribution Employees¹ 1/1,000 SF or 1/Employee¹ Recycling Collection Center and/or Storage Warehouse with Inside Storage 1/1,000 Outside Storage As Determined by the Director Warehouse Distribution Center As Determined by the Director

UTILITIES, TRANSPORTATION, AND COMMUNICATION LAND USES

LAND USE	MINIMUM PARKING REQUIRED
Commercial Antenna	1 Parking Space
Telephone Switching Station	1 Parking Space
Electrical Substation	1 Parking Space
Utility Shop and Storage	1/2,000 SF of Site Area
Airport, Heliport, or Landing Field	As Determined by the Director
Heliotop	5 Spaces for Commercial and
Helistop	3 Spaces for Non-Commercial

Notes:

1: Whichever is greater.

2: As determined by the Director of Planning and Zoning.

³: Number of employees.

ARTICLE 07 | ENVIRONMENTAL PERFORMANCE

SECTION 01 | PURPOSE SECTION 02 | APPLICABILITY SECTION 03 | OUTDOOR LIGHTING FOR NON-RESIDENTIAL PROPERTIES SECTION 04 | NOISE SECTION 05 | SMOKE AND PARTICULATE MATTER SECTION 06 | ODOROUSE MATTER SECTION 06 | ODOROUSE MATTER SECTION 07 | TOXIC AND NOXIOUS MATTER SECTION 08 | VIBRATION SECTION 09 | FIRE OR EXPLOSIVE HAZARD MATERIAL SECTION 10 | WATER AND WASTE POLLUTION



CITY OF ROCKWALL | UNIFIED DEVELOPMENT CODE



The purpose of this Article is to set forth regulations which protect the public from the potential negative effects of industrial and intense commercial development by regulating smoke and particulate matter, odorous matter, fire or explosive materials, toxic and noxious matter, vibration, open storage, glare and fuel supply in the vicinity of such sites.

SECTION 02 | APPLICABILITY

The following performance standards shall apply to all zoning districts in the City of Rockwall.

SECTION 03 | OUTDOOR LIGHTING FOR NON-RESIDENTIAL PROPERTIES

SUBSECTION 03.01: DEFINITIONS

- <u>Candela</u>. A measurement quantified in unit(s) of luminous intensity in any given direction. It is also commonly referred to as candlepower(s).
- (2) <u>Floodlight</u>. An artificial illumination in broad beam, above 15 watts with a light source that extends more than two inches below the horizontal plane of the laminar.
- (3) <u>Footcandle (FC)</u>. means the amount of illumination provided by one lumen uniformly distributed on one square foot of surface.
- (4) <u>Full Cut-Off</u>. A light source that does not extend below the horizontal plan of the luminaire.
- (5) <u>Light Source</u>. The device which produces visible energy, such as a bulb.
- (6) <u>Lumen</u>. The quantity of luminous flux intercepted by a surface of one square foot, all points of which are one foot from a uniform source of one candela. A one-candela source provides 12.57 lumens.
- (7) <u>Luminaire</u>. A complete lighting unit including a light source and all necessary mechanical, electrical, reflective, and decorative parts.
- (8) <u>Partial Cut-Off</u>. A light source that extends no more than one inch below the horizontal plan of luminaire.
- (9) Standard. The light pole and base.
- (10) <u>*Temporary Holiday Lighting*</u>. The type of lighting typically used during the holiday periods.

SUBSECTION 03.02: PROHIBITED LIGHTING

It shall be unlawful to display or operate the following:


- (A) An unshielded light source, including bare bulbs, above 15 watts, except for temporary holiday lighting.
- (B) The operation of search lighting is prohibited except it shall be permitted for a period not to exceed 14 days from grand openings and promotional events with permission of the building official.

SUBSECTION 03.03: MINIMUM REQUIREMENTS

(A) <u>Glare</u>. In order to preserve the night sky and to reduce glare on roadways, pedestrian areas and adjacent development, light sources (*e.g. light bulbs*) shall be oriented down and toward the center of the site or shielded so as to not be visible from the property line. This applies to refractory lenses which extend beyond the lighting fixture and are designed to redirect the lighting source horizontally. This does not apply to neon or internally lit signs, or to decorative lighting with 15 watts or less per bulb.

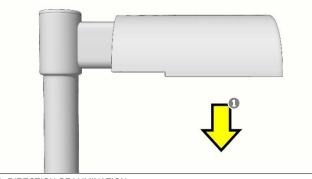
- (B) <u>Light at Residential Property Line</u>. The allowable maximum light intensity measured at the property line of a residentially zoned lot shall be 0.2 of one footcandle.
- (C) <u>Light at Non-Residential Property Line</u>. The allowable maximum light intensity measured at the property line of any non-residentially zoned lot shall be 0.2 of one (1) footcandle or 0.2 FC. For planned shopping centers or other commercial developments that contain more than one lot, the Planning and Zoning Commission may consider lighting plans that are intended to increase lighting efficiency and reduce the number of overall light fixtures, but result in light spillover across common lot lines within the same development. However, in no case shall light levels exceed 0.2 FC at the property lines adjacent to the street and/or along the perimeter of the development.
- (D) <u>Height</u>. No light pole, base or combination thereof shall exceed 30 feet, unless further restricted within an Overlay District as specified in <u>Article 05</u>, <u>District Development Standards</u>, of the Unified <u>Development Code (UDC)</u>.
- (E) <u>Building and Pole Mounted Lighting</u>. All building and pole mounted luminaries exceeding 15-watts shall be directed down with either a partial cut-off or full cut-off source. See Figures 1-4 below.

FIGURE 1: EXAMPLE OF FULL CUT-OFF BUILDING MOUNTED FIXTURE



IRECTION OF LUMINATION


FIGURE 2: EXAMPLE OF FULL CUT-OFF POLE MOUNTED FIXTURE



1: DIRECTION OF LUMINATION



FIGURE 3: EXAMPLE OF PARTIAL CUT-OFF BUILDING MOUNTED FIXTURE





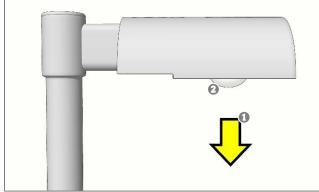
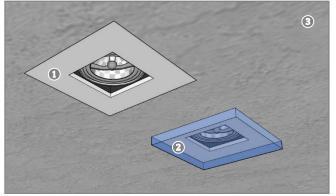


FIGURE 4: EXAMPLE OF PARTIAL CUT-OFF POLE MOUNTED FIXTURE

■: DIRECTION OF LUMINATION; 2: ONE (1) INCHE MAXIMUM REVEAL

(F) <u>Under-Canopy Lighting</u>. All under-canopy lighting, including, but not limited to, those fixtures utilized at fueling stations, drive-through lanes, and covered parking structures, shall be fully recessed into the canopy (See Figure 5).

FIGURE 5: EXAMPLES OF UNDER-CANOPY LIGHTING



●: FLUSH LENS (*I.E. FULLY RECESSED*); ②: PROJECTING LENDS (*I.E. NOT FULLY RECESSED*); ③: CEILING

(G) <u>Illumination</u>. The maximum outdoor maintained, computed and measured illumination level within any nonresidential development

shall not exceed 20 FC outdoors at any point on the site, with the following exceptions:

- (1) Under-canopy lighting (*e.g., fuel stations, drive-through lanes and covered parking structures*) shall not exceed 35 FC. The remainder of the property shall comply with the 20-FC maximum.
- (2) Lighting for motor vehicle dealerships shall not exceed 30 FC within the front yard(s) of the development. The remainder of the property shall comply with the 20-FC maximum.
- (H) <u>Exemptions</u>. Historic or antique-style pedestrian light fixtures approved by the Planning and Zoning Commission are excluded from these standards.

SUBSECTION 03.04: PLAN REQUIRED

A photometric plan describing compliance with the provisions of this section shall be submitted to the Director of Planning and Zoning prior to the issuance of any building permit or Certificate of Occupancy (CO) that proposes additional lighting. This plan shall be prepared by an appropriate lighting designer such as a lighting engineer, architect or other qualified lighting designer. Upon installation of the lighting, the designer shall provide a letter certifying that the lighting is installed in accordance with the approved design and this section. The Director of Planning and Zoning shall have the authority to interpret and determine compliance with this section. The Planning and Zoning Commission may grant exemptions to the provisions of this Article if compliance will result in substantial financial hardship or inequity, so long as said exemption is without harm to the public. Decisions of the Planning and Zoning Commission may be appealed to the City Council.

SUBSECTION 03.05: NON-CONFORMING LIGHTING

Luminaries installed prior to the adoption of this Unified Development Code (UDC) shall be exempt from the requirements herein.

SUBSECTION 03.06: EXEMPTIONS

Lighting installed by or for a governmental agency for the public benefit that is used for activities for the public benefit such as right of way, ball fields, airports and parks. However, parking lot lighting for these activities shall be meet the requirements of the section.

SECTION 04 | NOISE

SUBSECTION 04.01: IN GENERAL

Refer to <u>Article IV</u>, <u>Noise</u>, of <u>Chapter 16</u>, <u>Environment</u>, of the <u>Municipal</u> <u>Code of Ordinances</u> for noise regulations.

SECTION 05 | SMOKE AND PARTICULATE MATTER SUBSECTION 05.01: STANDARDS

No industrial operation or use shall cause, create, or allow the emission for more than three minutes in any one hour, of air contaminants which at the emission point or within the bounds of the property are:

- (A) In violation of the standards specified by the Texas Natural Resource Conservation commission, or subsequent agency; or
- (B) Of such capacity as to obscure an observer's view to a degree equal to or greater than does smoke or contaminants in the standard

prescribed in *Subsection A* above except that, when the presence of steam is the only reason for failure to comply or when such contaminants are emitted inside a building which prevents their escape into the outside atmosphere, performance shall be considered to comply with this section.

SUBSECTION 05.02: COMBINED STANDARDS

The emission of particulate matter from all sources in a district subject to this Article shall not exceed the level specified by the Texas Natural Resource Conservation Commission, or subsequent agency.

SUBSECTION 05.03: STANDARDS MEASURED AT THE PROPERTY LINE

Open storage and open processing operations, including on-site transportation movements which are the source of wind or airborne dust or other particulate matter; or which involve dust or other particulate air contaminant generating equipment including, but not limited to, paint spraying, grain handling, sand or gravel processing or storage or sand blasting shall be so conducted such that dust and other particulate matter so generated are not transported across the boundary property line or the tract on which the use is located in concentrations exceeding standards set by the Texas Natural Resource Conservation Commission.

SECTION 06 | ODOROUSE MATTER

SUBSECTION 06.01: APPLICABILITY

No use shall be operated in any zoning district in such a manner that the emission of odorous matter occurs in such quantity or volume as to produce a nuisance, source of discomfort or hazard beyond the bounding property lines of such use.

SUBSECTION 06.02: DETERMINATION

The odor threshold as herein referred to shall be determined by observation by a person or persons designated by the City Council. In any case, where the operator of an odor-emitting use may disagree with the enforcing officer where specific measurement of odor concentration is required, the method and procedures specified by the American Society for *Testing Materials ASTMD 1391-57* entitled Standard Method for Measuring Odors in Atmosphere shall be used.

SECTION 07 | TOXIC AND NOXIOUS MATTER

No industrial operation or other use shall emit toxic or noxious matter in any concentration across the bounding property line of the tract on which operation or use is located. The requirements of the Texas Air Control Board shall be met.

SECTION 08 | VIBRATION

Any industrial operation or activity which shall cause at any time and at any point along the nearest adjacent property line, earthborn vibrations in excess of the limits set forth in column I (below) are prohibited. In addition, any industrial operation or activity which shall cause at any time and at any point along a zone boundary line, earthborn vibrations in excess of the limits set forth in column II are prohibited. Vibrations shall be expressed as resultant displacement in inches.

TABLE 1: VIBRATION STANDARDS

FREQUENCY (CYCLES PER SECOND)	DIPLACEMENT I (INCHES)	DISPLACEMENT II (INCHES)
0 – 10	0.0008	0.0004
10 - 20	0.0005	0.0002
20 - 30	0.0002	0.0001
30 - 40	0.0002	0.0001
40+	0.0001	0.0001

This tabulation is for steady state vibration; which is defined as continuous vibration in contrast to discrete pulses. Impact vibration, that is, discrete pulses which do not exceed 100 pulses per minute, shall not produce in excess of twice (two times) the displacement stipulated above.

SECTION 09 | FIRE OR EXPLOSIVE HAZARD MATERIAL

SUBSECTION 09.01: EXPLOSIVE AND/OR FLAMMABLE MATERIAL

The storage, manufacture and/or use of all explosive and/or flammable liquids, solids or gases shall be permitted only when such storage, manufacture or use conforms to the standards and regulations established in <u>Chapter 18</u>, *Fire Prevention and Protection*, of the <u>Municipal Code of Ordinances</u>, as well as all other applicable city codes.

SECTION 10 | WATER AND WASTE POLLUTION

SUBSECTION 10.01: WATER POLLUTION

No operation or activity shall discharge or cause to be discharged, liquid or solid waste into public waters unless in conformance with the provisions of the Texas Water Quality Board.

SUBSECTION 10.02: LIQUID OR SOLID WASTE

No discharge at any point will be allowed into any public sewer, private sewer disposal system, or stream or into the ground, except in accordance with standards approved by the state health department or standards equivalent to those approved by such department, for similar uses, of any materials of such nature or temperature as can contaminate any water supply, interfere with bacterial processes in sewage treatment or otherwise cause the emission of dangerous or offensive elements. All discharges shall comply with all applicable city ordinances.

ARTICLE 08 | LANDSCAPE AND FENCE STANDARDS

SECTION 01 | PURPOSE SECTION 02 | APPLICATION OF ARTICLE SECTION 03 | LANDSCAPE PLAN SECTION 04 | APPROVED LANDSCAPE MATERIALS SECTION 05 | LANDSCAPE STANDARDS SECTION 06 | LANDSCAPE CREDITS SECTION 06 | LANDSCAPE CREDITS SECTION 07 | COMPLETION OF LANDSCAPING SECTION 08 | FENCE STANDARDS SECTION 09 | GENERAL MAINTENANCE



SECTION 01 | PURPOSE

The purpose of Article 08, *Landscape and Fence Standards*, is to create standards for landscaping and fencing that will complementary to the design and location of existing buildings, streets, sidewalks, and open spaces in the City of Rockwall. By doing this, this Article acknowledges the unique natural beauty of the City, its environment, and the existing vegetation and tree canopy, and sets forth standards that ensure their protection. This Article also strives to create natural barriers and soft transition for land uses through the use of natural screening methods and non-transparent fencing.

SECTION 02 | APPLICATION OF ARTICLE

SUBSECTION 02.01: APPLICABILITY

- (A) Landscape and Screening.
 - (1) The landscape and screening provisions of this Article shall apply to:
 - (a) All new residential or non-residential development within the corporate limits of the City of Rockwall with the exception of the exemptions listed in Subsection 02.01.(A)(2).
 - (b) The expansion of a non-residential building or structure that increases the existing floor area by 30% or that adds 2,000 SF of floor area.
 - (c) The expansion of a non-residential parking lot that increases the existing impervious area by 30% or that adds 2,000 SF of impervious coverage.
 - (2) The landscape and screening provisions of this Article shall <u>not</u> apply to:
 - (a) Any property with a Landscape Plan and/or Site Plan that was approved prior to the adoption of this Article, unless an amended Landscape Plan and/or Site Plan is required by the requirements of Subsection 02.01(A) or <u>Article 11,</u> <u>Development Applications and Review Procedures</u>.
 - (b) The restoration of a building or structure that has been damaged by fire, flood, explosion, riot, act of the public enemy, natural disaster, or accident of any kind and is permitted by <u>Section 06</u>, <u>Non-Conforming Uses</u>. <u>Structures, and Sites</u>, of <u>Article 04</u>, <u>Permissible Uses</u>. For the purposes of this exemption restoration is defined as repairing a building or structure to return it to its former state.
 - (c) Properties containing only single-family and/or duplex land uses.
 - (d) Properties zoned Downtown (DT) District, as defined by <u>Subsection 04.07</u>, <u>Downtown (DT) District</u>, of Article 05, <u>District Development Standards</u>.
- (B) Fences.
 - (1) The fence provisions of this Article shall apply to:
 - (a) The construction of all new residential or non-residential fences.

- (b) The repair of an existing residential or non-residential fence that requires the replacement of 25-linear feet or more.
- (c) The repair of an existing residential or non-residential fence that requires the replacement of five (5) or more posts.
- (2) The fence provisions of this Article shall <u>not</u> apply to:
 - (a) The repair of a residential or non-residential fence that does not require a fence permit and that is not subject to the requirements of Subsection 02.01(B)(1).
- (C) <u>Overlay Districts</u>. In addition to the requirements contained in this Article, properties within an establish Overlay District shall be subject to the requirements stipulated by <u>Subsection 06.02</u>, <u>General Overlay District Standards</u>, of Article 05, <u>District Development Standards</u>. In instances where the requirements of this Article conflict with the requirements of the <u>General Overlay District Standards</u>, the more restrictive standard will apply.
- (D) <u>Planned Development Districts</u>. The landscaping requirements contained in this Article shall be incorporated into all new or amended Planned Development Districts, unless otherwise approved by the City Council upon recommendation from the Planning and Zoning Commission.

SUBSECTION 02.02: EXCEPTIONS TO THE LANDSCAPING STANDARDS

The Planning and Zoning Commission may grant an exception to the landscaping standards contained in this Article upon a finding that the resulting landscaping or landscaping plan will be equivalent to or exceed the requirements stipulated by this Article, and provide an improvement to the aesthetics of the surrounding area. All exceptions to these requirements will be subject to the approval criteria and voting requirements of <u>Section 09.01</u>, <u>Exceptions to the General Standards</u>, of Article 11, <u>Development Applications and Review Procedures</u>.

SUBSECTION 02.03: EXCEPTIONS TO THE FENCE STANDARDS

All exceptions to the fence standards contained in this Article will be subject to the requirements of <u>Section 08</u>, *Fence Standards*.

SECTION 03 | LANDSCAPE PLAN

SUBSECTION 03.01: LANDSCAPE PLAN SUBMITTAL

- (A) <u>Submittal of a Landscape Plan</u>. A Landscape Plan is required to be submitted as part of an application for a Site Plan or an Amended Site Plan as stipulated by <u>Section 03</u>, <u>Site Plans</u>, of <u>Article 11</u>, <u>Development Applications and Review Procedures</u>.
- (B) <u>Landscape Plan Content</u>. The Director of Planning and Zoning or his/her designee shall establish and maintain a list of the required criteria necessary for the submittal of a Landscape Plan.
- (C) <u>Preparation of a Landscape Plan</u>. Landscape Plans shall be prepared by a Landscape Architect or a member in good standing of the American Society of Landscape Architects (ASLA) unless otherwise permitted by the Director of Planning and Zoning.



SUBSECTION 03.02: APPROVAL OF A LANDSCAPE PLAN

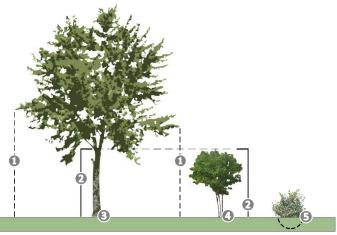
- (A) <u>Administrative Approval</u>. Landscape Plans that are submitted in conjunction with a Site Plan or an Amended Site Plan that can be reviewed and acted upon at an administrative level -- as defined in <u>Section 03, Site Plans, of Article 11, Development Applications and Review Procedures</u> -- may be approved, approved with condition, or denied by the Director of Planning and Zoning or his/her designee.
- (B) <u>Approval by the Planning and Zoning Commission</u>. The Planning and Zoning Commission may approve a Landscape Plan in accordance with the procedures for approving a Site Plan or an Amended Site Plan as stipulated by <u>Section 03</u>, <u>Site Plans</u>, of <u>Article</u> <u>11</u>, <u>Development Applications and Review Procedures</u>.

SECTION 04 | APPROVED LANDSCAPE MATERIALS

In satisfying the landscape requirements of this Article, it is recommended that all landscaping utilize high-quality, hardy plant materials. Such plant materials shall adhere to the following requirements:

- (A) Approved Planting Materials.
 - (1) All planting materials should conform to the recommended planting materials outlined in <u>Appendix C, Landscape</u> <u>Guidelines and Requirements</u>; however, alternative tree, shrub, and grass varieties may be approved by the Director of Planning and Zoning pending the submission of a Landscape Plan and/or a written request.
 - (2) Unless otherwise noted in this Unified Development Code (UDC), the minimum tree and shrub size at the time of installation shall be as follows:
 - (a) *Canopy Trees* shall be a minimum of four (4) caliper inches at DBH.
 - (b) Accent Trees shall be a minimum of four (4) feet in total height.
 - (c) Shrubs shall be a minimum of three (3) gallons in size.

FIGURE 1: APPROVED PLANTING MATERIALS AND SIZE



●: DRIP LINE;
 ●: FOUR (4) FEET;
 ●: CANOPY TREE;
 ④: ACCENT TREE;
 ●: ACCENT TREE;

- (3) For the purposes of this section, the height of an Accent Tree shall be measured from the root flare or from the soil level if still in the container.
- (4) DBH or *Diameter at Breast Height* is the standard dendrometric measurement for trees, and is measured at a height of four (4) feet above grade.
- (5) The City of Rockwall encourages developments to incorporate xeriscaping/smartscaping to promote reduced water usage through the use of drought tolerant plants. The City's *Xeriscaping/Smartscaping Standards and Guidelines* are outlined in <u>Section 05.05</u>, *Xeriscaping and Smartscaping Standards*.
- (B) <u>Prohibited Planting Materials</u>.
 - (1) Artificial or synthetic plant materials (*e.g. artificial grass, turf, trees shrubs*) shall be prohibited.

SECTION 05 | LANDSCAPE STANDARDS

SUBSECTION 05.01: LANDSCAPE BUFFERS

The minimum requirements for landscape buffers shall be as follows:

- (A) <u>Residential Landscape Buffers in Subdivisions</u>. (see Figure 2: Residential Landscape Buffers Example)
 - (1) <u>Abutting a Collector Street</u>. A minimum of a ten (10) foot wide landscape buffer shall be required along the entire length of any residential lot or subdivision that abuts a collector street. All residential lots adjacent to a collector street shall incorporate one (1) canopy tree per 50-linear feet of frontage along the collector street inside the required landscape buffer. Clustering of trees shall be permitted as long as all required trees are situated within the landscape buffer.
 - (2) <u>Abutting a Perimeter Collector Street or Arterial Roadway</u>. A minimum of a ten (10) foot wide landscape buffer shall be required along the entire length of any residential lot or subdivision that abuts a perimeter collector street or arterial roadway. All landscape buffers adjacent to a perimeter collector street or arterial roadway. All landscape buffers adjacent to a perimeter collector street or arterial roadway shall incorporate ground cover, a *built-up berm* and shrubbery along the entire length of the frontage. Berms and shrubbery shall have a total minimum height of 30-inches. In addition, one (1) canopy tree and one (1) accent tree shall be required to be planted in the required landscape buffer per 50-linear feet of frontage along the perimeter collector street or arterial roadway. Clustering of trees shall be permitted as long as all required trees are situated within the landscape buffer.
- (B) <u>Non-Residential Landscape Buffers</u>. (see Figure 3: Commercial Landscape Buffers Example)
 - (1) <u>Abutting a Public Right-of-Way</u>. A minimum of a ten (10) foot wide landscape buffer shall be required along the entire length of any non-residential lot that abuts a public right-of-way (*i.e. collector street, arterial roadway, or alleyway*) or a residentially zoned or used property that is located directly across a public street (*regardless of the size of the street*). All landscape buffers adjacent to a public right-of-way shall incorporate ground cover, a *built-up berm* and shrubbery along the entire

CITY OF ROCKWALL | UNIFIED DEVELOPMENT CODE

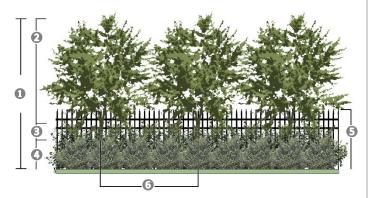
length of the frontage. Berms and shrubbery shall have a total minimum height of 30-inches. In these areas a minimum of one (1) canopy tree and one (1) accent tree shall be incorporated into the landscape buffer per 50-linear feet of frontage along the adjacency. Clustering of trees shall be permitted as long as all required trees are situated within the landscape buffer.

- (2) <u>Abutting Residential</u>. A minimum of a 20-foot wide landscape buffer shall be required along the entire length of any nonresidential lot that abuts a residentially zoned or used property. For planting requirements in these landscape buffers see <u>Subsection 05.02(B)</u>, <u>Screening from Residential</u>.
- (C) <u>Buildings and Paving within a Required Landscape Buffer</u>. Buildings and paving (*e.g. parking lots*) shall not be permitted within any required landscape buffer; however, sidewalks and trails shall be permitted.

SUBSECTION 05.02: LANDSCAPE SCREENING

- (A) <u>Loading Docks and Outside Storage Areas</u>. Off-street loading docks and outside storage areas shall be screened from all public streets, open space, adjacent properties and any residential zoning districts or residentially used properties that abut or are directly across a public street or alley from the loading dock or outside storage area in accordance with the requirements of <u>Subsection 01.05</u>, <u>Screening Standards</u>, of <u>Article 05</u>, <u>District Development Standards</u>. As an alternative, the Planning and Zoning Commission may approve an alternative screening method that incorporates one (1) of the following options:
 - <u>Alternative #1</u>. A wrought iron fence and three (3) tiered screening (*i.e. small to mid-sized shrubs, large shrubs or* accent trees, and canopy trees) along the entire length of the adjacency. The canopy trees shall be placed on 20-foot centers.

FIGURE 4: ALTERNATIVE #1



(): THREE (3) TIERED SCREEN; (2): CANOPY TREE; (3): ACCENT TREE OR LARGE SHRUB; (3): SMALL SHRUB; (5): MINIMUM SIX (6) FOOT WROUGHT IRON FENCE; (5): CANOPY TREES 20-FOOT ON CENTER

(2) <u>Alternative #2</u>. A wrought iron fence with a mix of two (2) rows of staggered mature evergreen trees and one (1) row of deciduous canopy trees (a minimum six [6] caliper inches) along the entire length of the adjacency. All trees will be planted on 20-foot centers.

FIGURE 2: RESIDENTIAL LANDSCAPE BUFFERS EXAMPLE



③: RESIDENTIAL PROPERTY;
 ②: BUILD LINE;
 ③: COLLECTOR STREET;
 ③: TEN (10) FOOT LANDSCAPE BUFFER;
 ⑤: PERIMETER COLLECTOR OR ARTERIALS ROADWAY

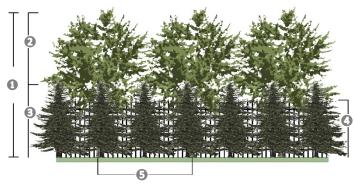
FIGURE 3: COMMERCIAL LANDSCAPE BUFFERS EXAMPLE



 STREET; 2: RESIDENTIALLY ZONED OR USED PROPERTY;
 INDUSTRIAL OR COMMERCIAL ZONING/USE; 4: ALLEYWAY; 5: TEN
 FOOT LANDSCAPE BUFFER WITH ACCENT AND CANOPY TREES; 5: 20-FOOT LANDSCAPE BUFFER WITH THREE (3) TIERED SCREENING

CITY OF ROCKWALL | UNIFIED DEVELOPMENT CODE

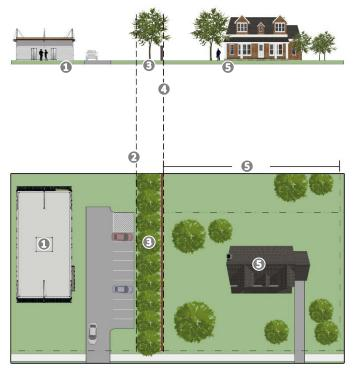
FIGURE 5: ALTERNATIVE #2



(1): THREE (3) TIERED SCREEN; (2): CANOPY TREE; (5): TWO (2) ROWS OF EVERGREEN ACCENT TREES 20-FOOT OFFSET; (5): MINIMUM SIX (6) FOOT WROUGHT IRON FENCE; (5): CANOPY TREES 20-FOOT ON CENTER

(B) <u>Screening from Residential</u>. Any non-residential or multi-family land use or parking area that has a side or rear contiguous to any residentially zoned or used property shall be screened with a masonry fence a minimum of six (6) feet in height with canopy trees planted on 20-foot centers (as depicted in Figures 6 & 7 below). As an alternative, the Planning and Zoning Commission may approve an alternative screening method that incorporates a wrought iron fence and three (3) tiered screening (*i.e.* [1] small to mid-sized shrubs, large shrubs or accent trees, and canopy trees or [2] evergreen trees and canopy trees) along the entire length of the adjacency (as depicted in Figure 8, 9, & 10 below). The canopy trees shall be placed on 20-foot centers.

FIGURE 6: MASONRY FENCE WITH CANOPY TREES IN PLAN VIEW



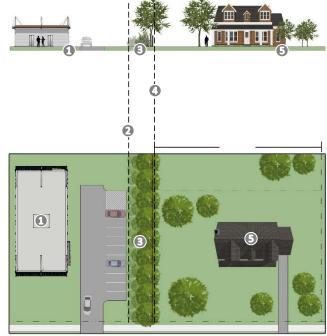
(): COMMERCIAL PROPERTY; (2): 20-FOOT LANDSCAPE BUFFER; (3): CANOPY TREES 20-FOOT ON CENTER; (3): MINIMUM SIX (6) FOOT MASONRY WALL ON PROPERTY LINE; (3): RESIDENTIAL PROPERTY;

FIGURE 7: MASONRY FENCE WITH CANOPY TREES IN PERSPECTIVE VIEW




●: CANOPY TREES 20-FOOT ON CENTER; ②: MINIMUM SIX (6) FOOT MASONRY WALL:

FIGURE 8: WROUGHT IRON FENCE WITH THREE (3) TIERED SCREENING IN PLAN VIEW



 COMMERCIAL PROPERTY; 2: 20-FOOT LANDSCAPE BUFFER;
 THREE (3) TIERED SCEENING; 2: MINIMUM SIX (6) FOOT WROUGHT IRON FENCE ON PROPERTY LINE; 5: RESIDENTIAL PROPERTY

FIGURE 9: ALTERNATIVE #1 [WROUGHT IRON FENCE WITH THREE (3) TIERED SCREENING IN PERSPECTIVE VIEW]



(1): THREE (3) TIERED SCREEN; (2): CANOPY TREE; (3): LARGE SHRUB/ACCENT TREE; (3): SMALL SHRUB; (5): SIX (6) FOOT WROUGHT IRON FENCE; (5): CANOPY TREES 20-FOOT ON CENTER

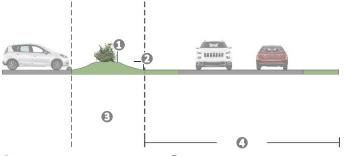
FIGURE 10: ALTERNATIVE #2 [WROUGHT IRON FENCE WITH TIERED SCREENING IN PERSPECTIVE VIEWI



(1): THREE (3) TIERED SCREEN; (2): CANOPY TREE; (3): TWO (2) ROWS OF EVERGREEN ACCENT TREES 20-FOOT OFFSET; (4): MINIMUM SIX (6) FOOT WROUGHT IRON FENCE; (5): CANOPY TREES 20-FOOT ON CENTER

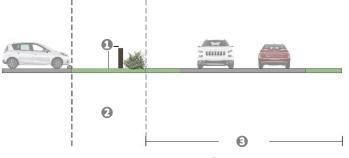
- (C) <u>Headlight Screening</u>. Head-in parking adjacent to a street shall incorporate one (1) of the following screening methods to mitigate the potential hazard that headlights may pose for on-street vehicular traffic:
 - <u>Alternative #1</u>. A minimum of a two (2) foot berm with mature evergreen shrubs along the entire adjacency of the parking areas.

FIGURE 11: ALTERNATIVE #1 [HEADLIGHT SCREENING USING LANDSCAPING AND A BERM]



- MINIMUM THREE (3) FOOT SHRUB;
 MINIMUM TWO (2) FOOT BERM;
 20-FOOT LANDCSAPE BUFFER;
 STREET OR ALLEYWAY
 - (2) <u>Alternative #2</u>. A minimum of a three (2) foot masonry wall with mature shrubs situated between the wall and the right-of-way along the entire adjacency of the parking areas.

FIGURE 12: ALTERNATIVE #2 [HEADLIGHT SCREENING USING A MASONRY WALL AND LANDSCAPING]



●: MINIMUM THREE (3) FOOT MASONRY WALL; ②: 20-FOOT LANDCSAPE BUFFER; ③: STREET OR ALLEYWAY

- (D) <u>General Screening Requirements</u>. All screening shall meet the following requirements:
 - (1) <u>Approval of a Screening Plan.</u> Prior to construction of any required screening, a site plan and landscape plan shall be approved by the Planning and Zoning Commission showing the type of screening, the proposed materials, and the plant spacing. In approving screening plans, the Planning and Zoning Commission shall determine:
 - (a) If the proposed screening plan will adequately screen the non-residential land use.
 - (b) If the proposed screening plantings will withstand the pressures of time and nature.
 - (2) <u>Certificate of Occupancy (CO)</u>. Prior to the issuance of a Certificate of Occupancy (CO), the proposed screening shall be installed and verified by the Director of Planning and Zoning or his/her designee.

SUBSECTION 05.03: LANDSCAPE REQUIREMENTS

(A) <u>Amount of Landscaping</u>. The following landscaping percentages shall be required and shall apply to the total site area to be developed:

TABLE 1: REQUIRED LANDSCAPING BY ZONING DISTRICT

	REQUIRED	REQUIRED WITH
ZONING DISTRICT	LANDSCAPING	MAXIMUM CREDIT
Multi-Family 14 (MF-14) District	35%	221/2%
Residential Office (RO) District	30%	171/2%
Neighborhood Services (NS) District	25%	121/2%
General Retail (GR) District	20%	71/2%
Commercial (C) District	20%	71/2%
Heavy Commercial (HC) District	15%	21/2%
Light Industrial (LI) District	15%	21/2%
Heavy Industrial (HI) District	10%	21/2%
Downtown (DT) District	See Subsection 04.07; Article 05	

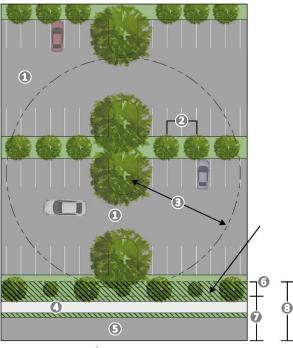
- (B) <u>Location of Landscaping</u>. A minimum of 50% of the required landscaping shall be located in the front of and along the side of buildings with street frontage in the Multi-Family 14 (MF-14), Residential Office (RO), Neighborhood Services (NS), General Retail (GR) and Commercial (C) Districts. A minimum of 100% of the total required landscaping shall be located in front of and along the side of buildings with street frontages in the Heavy Commercial (HC), Light Industrial (LI), and Heavy Industrial (HI) Districts.
- (C) <u>Minimum Size of Required Landscape Areas</u>. All required landscaping shall be no less than five (5) feet wide and be a minimum of 25 SF in area unless it is within ten (10) feet of a building on the same lot.
- (D) <u>Detention Basins</u>. Detention basins shall be landscaped in a natural manner using ground cover, grasses, shrubs, berms, and accent and canopy trees. There shall be a minimum of one (1) Canopy Tree per 750 SF and one (1) Accent Tree of detention area.
- (E) <u>Parking Lot Landscaping</u>. The following landscape requirements will apply to parking lots:
 - (1) Parking lots with more than two (2) rows of parking spaces (*i.e.* one [1] drive isle with rows of parking on either side) shall have

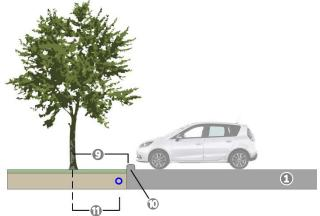
CITY OF ROCKWALL | UNIFIED DEVELOPMENT CODE

a minimum for five (5) percent or 200 SF of landscaping -whichever is greater -- in the interior of the parking lot area. Such landscaping shall be counted toward the total required landscaping.

- (2) If the parking and maneuvering space exceeds 20,000 SF, one
 (1) large canopy tree for every ten (10) parking spaces shall be required to be planted internal to the parking areas.
- (3) No tree shall be planted closer than five (5) feet to the edge of pavement or five (5) feet from any water or wastewater line that is less than 12-inches. Water and wastewater lines that are 12-inches and greater require trees to be planted a minimum of ten (10) feet from the centerline of the pipe.

FIGURE 13: LANDSCAPE REQUIREMENTS





PARKING LOT; 2: 20-FOOT SEPERATION; 3: 80-FOOT BUFFER;
SIDEWALK; 5: STREET; 5: TEN (10) FOOT LANDSCAPE BUFFER;
RIGHT-OF-WAY; 3: AREA REQUIRED TO BE IMPROVED WITH SOD (*I.E. HYDOMULCH IS PROHIBITED*); 9: TREE MUST BE A MINIMUM OF FIVE (5) FEET FROM THE EDGE OF PAVEMENT; 10: VEHICLE PROTECTION; 10: TREE MUST BE A MINIMUM OF FIVE (5) FEET OFF THE WATER/SEWER LINE

- (4) No required parking spaces may be located more than 80-feet from the trunk of a canopy tree.
- (F) <u>Protection of Landscape Areas</u>. Required landscape areas must be protected from vehicular traffic through the use of a concrete curb, or other permanent barrier.
- (G) <u>Landscaping in Landscape Buffers and Public Right-of-Way</u>. All landscape buffers and public right-of-way located adjacent to a proposed development shall be improved with grass (*i.e. sod -hydro mulch shall be prohibited in these areas*) prior to the issuance of a Certificate of Occupancy (CO). In addition, it shall be the responsibility of the developer to design the irrigation system within the lot to ensure that the grass placed in public right-of-way is watered and maintained, and to ensure that minimal water will be shed on to the street. The designer of the irrigation system shall base the systems design on the ultimate proposed width of the street. The plans for design of the irrigation system shall be approved by the Building Inspections Department prior to installation and acceptance of the project.

SUBSECTION 05.04: IRRIGATION REQUIREMENTS

- (A) <u>General Irrigation Requirements</u>. The owner shall be responsible for the health and vitality of plant material through the irrigation of all landscaped areas, turf and plant materials, and shall:
 - (1) Provide a moisture level in an amount and frequency adequate to sustain growth of the plant materials on a permanent basis.
 - (2) Be in place and operational at the time of the landscape inspection for Certificate of Occupancy (CO).
 - (3) Be maintained and kept operational at all times to provide for efficient water distribution.
- (B) Irrigation Methods.
 - <u>Landscaped Areas</u>. One (1) of the following irrigation methods shall be used to ensure adequate watering of plant material in landscaped areas:
 - (a) <u>Conventional System</u>. An automatic or manual underground irrigation system that may be a conventional spray or bubbler type heads.
 - (b) <u>Drip or Leaky-Pipe System</u>. An automatic or manual underground irrigation system in conjunction with a watersaving system such as a drip or a leaky pipe system.
 - (c) <u>Temporary and Aboveground Watering</u>. Landscape areas utilizing xeriscape plants and installation techniques, including areas planted with native grasses and wildflowers, may use a temporary and above ground system, and shall be required to provide irrigation for the first two (2) growing seasons only.
 - (2) <u>Natural and Undisturbed Areas</u>. No irrigation shall be required for undisturbed natural areas or undisturbed existing trees.
 - (3) <u>Compliance with State Law</u>. All irrigation systems shall comply with the irrigation code of <u>Chapter 10</u>, <u>Buildings and Building</u> <u>Regulations</u>, Article XVI, <u>Irrigation Code</u>, of the City of

Rockwall Code of Ordinances, and all applicable state laws, as may be amended.

SUBSECTION 05.05: XERISCAPING/SMARTSCAPING STANDARDS

- (A) <u>Purpose</u>. The purpose of this section is to promote the establishment of water conscious landscaping through the implementation of xeriscaping/smartscaping principles. Additionally, this section is intended to provide an alternative to the typical landscape requirements for commercial properties.
- (B) <u>Principles</u>. All xeriscaping/smartscaping plans submitted to the city should demonstrate conformance with the following principles:
 - (1) <u>Planning and Design</u>. Landscape designs and plans should take into account the regional and microclimatic conditions of the site, its existing vegetation and topographical conditions, the intended use, and the zoning (*i.e. vegetation zone*) of plant materials according to their unique water needs. Plans should take into account the various heights of landscaping materials. If the landscape plan is proposed in phases, to account for optimum planting times, all future phases should be included on the submitted landscape plan. In reviewing plans to ensure proper site planning and design, staff shall ensure that the plan: [1] preserves and protects existing vegetation, [2] preserves and protects topsoil, [3] stabilizes and covers all bare soil areas, and [4] incorporates energy/water conservation.
 - (2) <u>Soil Improvement</u>. Since soil tends to vary from site to site all soil should be analyzed to determine what plants are suitable to include on the landscape plan and if any soil amendments are required. Soil may require additional organic material be added to ensure the continued health of plants.
 - (3) <u>Appropriate Plant Selection</u>. Plant selection should be based on the plant's adaptability to the existing site conditions and need for supplemental watering. Most xeriscape/smartscaping plants will not require supplemental watering. In selecting plant materials, mature plants and shrubs should be used to ensure establishment after installation. A list of plants that are native and acceptable within the city has been provided in <u>Appendix</u> <u>C</u>, <u>Recommended Plantings</u>; however, staff may approve alternate plantings if they are deemed appropriate for the site. In reviewing plans for conformance to this principle staff will consider the: [1] diversity of the plant species being proposed, [2] size, maturity and water requirements of the selected plantings, and [3] variation of height, spread and color.
 - (4) <u>Practical Turf Areas</u>. The type and location of turf areas are considered to be a major design element in xeriscape/smartscaping plans. Turf in this case involves typical varieties of Bermuda, St. Augustine, Ryegrass blends, etc. The maintenance needs of turf can be minimized by the shape, area, irrigation equipment, and turf type selected. Drainage areas and sloped areas are especially suited to the use of native grasses as opposed to turf. In reviewing plans to ensure that the turf areas being proposed are practical staff will review: [1] the design of the turf areas (with rounded, compact turf areas being more efficient), [2] turf areas should be designed to be on a separate zone from other landscaping, [3] turf should be appropriate for the selected location, [4] turf should be

avoided on slopes and drainage areas in favor of native grasses, and [5] minimize turf areas by using native grasses, hardscape elements and alternatives.

- (5) <u>Efficient Irrigation</u>. All landscaping is required to have an irrigation system that is designed by a licensed irrigator. Additionally, all irrigation systems should be designed to be water efficient utilizing low-flow irrigation equipment. The plan should show that turf areas should be watered separately, and plants should be grouped in separate zones based on water need. Finally, all irrigation systems are required to be maintained in proper working order.
- (6) <u>Use of Mulches</u>. Mulches minimize evaporation, reduce weed growth, slow erosion and help maintain soil temperature. In reviewing the use of mulches in xeriscape/smartscaping plans staff shall ensure: [1] the use of a deep layer of mulch in planting beds (*typically three to four inches*) is utilized, and [2] mulches should be locally or regionally derived materials. Additionally, mulches may include the use of pea gravel, crushed granite, rock or pebbles in unplanted areas.
- (7) <u>Appropriate Maintenance</u>. Proper pruning, weeding and fertilization as required with all landscape plans shall be required. Typically, xeriscape/smartscaping plans require less maintenance, fertilizer and other chemicals and pesticides.
- (C) <u>Standards</u>.
 - (1) If approved with a Landscape Plan native grasses shall be exempt from the rules and requirements of <u>Section 16-43</u>, <u>Weeds, Brush and Grass</u>, of Chapter 16, <u>Environment</u>, of the <u>Municipal Code of Ordinances</u>; however, the grass should be maintained to a height typical for the particular native grass.
 - (2) Drainage or detention areas that utilize native grasses in lieu of turf shall be exempt from the requirements stipulated by <u>Subsection 05.03(D)</u> (*i.e. one [1] tree per every 750 SF and one [1] accent tree per 1,500 SF of detention area*). Instead, a shrub or ornamental grass per every 750 SF of dry land area shall be required to be planted on the site or around the detention area.
 - (3) A maximum of 30% mulches or hardscape is permitted to be incorporated into all xeriscape plans. This may be increased by the Planning and Zoning Commission if deemed appropriate and necessary for the proposed plan.
- (D) <u>Approval of Xeriscape/Smartscape Plans</u>. All xeriscape/smartscape plans shall require approval by the Planning and Zoning Commission, upon a recommendation by staff concerning conformance to the requirements of this section, at the time of site plan approval.

SECTION 06 | LANDSCAPE CREDITS

Credits to the landscape requirements may be achieved as follows:

SUBSECTION 06.01: CREDIT FOR REQUIRED LANDSCAPE BUFFERS BETWEEN NON-RESIDENTIAL AND RESIDENTIAL USED OR ZONED LAND

The overall landscape requirement may be reduced by five (5) percent when the required landscape buffer between a non-residential or multifamily land use and a residentially zoned or used property is increased from 20-feet to 40-feet, and utilizes a berm along the entire length of the required landscape buffer. The length of the landscape buffer must be at least the length of the minimum lot depth of the zoning district for which the subject property is located as stipulated by <u>Article 05, District Development Standards</u>.

SUBSECTION 06.02: CREDIT FOR REQUIRED LANDSCAPE BUFFER ADJACENT TO A PUBLIC STREET

The overall landscape requirement may be reduced by five (5) percent when the required landscape buffer adjacent to a public street is increased from ten (10) feet to 20-feet, and a minimum of two (2) Canopy Trees and four (4) Accent Trees are added per 100-linear feet of frontage. The landscape buffer shall also incorporate a *built-up* berm and/or shrubbery or a combination thereof along the entire length of the frontage. The berm and/or shrubbery shall have a minimum height of 30inches and a maximum height of 48-inches.

SUBSECTION 06.03: CREDIT FOR XERISCAPING/SMARTSCAPING

The overall landscaping requirement may be reduced by 2½% when the Director of Planning and Zoning or his/her designee determines that the standards stipulated by <u>Section 05.05, Xeriscaping/Smartscaping</u> <u>Standards</u>, of this Article have been satisfied.

SECTION 07 | COMPLETION OF LANDSCAPING

SUBSECTION 07.01: IN ACCORDANCE WITH APPROVED PLANS

Except as otherwise provided in <u>Subsection 07.02</u>, all landscaping must be completed in accordance with the approved *Landscape Plan* before a Certificate of Occupancy (CO) may be issued for any building on the lot; however, during drought or water emergency response stages the Director of Planning and Zoning or his/her designee can grant an applicant permission to delay the installation of required landscaping (independent of <u>Subsection 07.02</u>) upon receipt of a letter from the applicant stating that the landscaping will be installed by a specific date that is within a reasonable time period not to exceed six (6) months. The Director of Planning and Zoning may extend the agreement for successive terms if the City is still under drought or water emergency response stages.

SUBSECTION 07.02: ESCROW AND ASSURANCE

If, due to circumstances beyond the property owner's control, the required landscaping cannot be installed prior to completion of the building and if the property owner provides the Chief Building Official with documented assurance that the landscaping will be completed within six (6) months and the funds required to complete the project are placed in escrow with the City, the Chief Building Official may issue one (1), six (6)

month temporary Certificate of Occupancy (CO) and permit the property owner to complete his landscaping during the six (6) month period. For purposes of this subsection, "documented assurance" means a copy of a valid contract to install the landscaping in accordance with the landscape plan within the six (6) month period. The City shall hold the funds in escrow until such time as the landscaping is completed in accordance with the approved plan.

SUBSECTION 07.03: FORFEITURE OF ESCROW

If a temporary Certificate of Occupancy (CO) is issued under <u>Subsection</u> <u>07.02</u> and, at the end of the six (6) month period, no permanent Certificate of Occupancy (CO) has been issued because the landscaping has not been installed in accordance with the landscape plan, the property owner shall be deemed in violation of this section, the funds placed in escrow shall be forfeited, and the City shall issue a citation for said violation, unless an extension is granted by the City Manager.

SECTION 08 | FENCE STANDARDS

SUBSECTION 08.01: FENCE PERMIT

No fence shall be constructed within the City without the owner or authorized agent of the owner having secured a permit from the Chief Building Official or his/her designee. A fence repair permit shall be required for the replacement of 25-feet or more of fencing and/or the replacement of five (5) or more posts. The Chief Building Official or his/her designee shall establish and maintain an application for a fence permit that can be utilized for the purpose of issuing fence permits. The fees for such permits shall be established by resolution by the City Council.

SUBSECTION 08.02: GENERAL FENCE STANDARDS

The following general fencing requirements shall apply for all residential and non-residential fences:

- (A) <u>Projections</u>. No fence guy wire, brace, light standard, sign, vee arm barbed wire base and arm, or any structure attached to a fence shall protrude over any property line.
- (B) <u>Material Requirements</u>. Unless otherwise provided for in this section [*i.e.* <u>Section 08</u>, <u>Fence Standards</u>], the following material requirements shall apply to all residential and non-residential fences:
 - (1) Permitted fencing materials are limited to wood pickets, vinyl coated chain link, wrought iron, decorative metal (*i.e. with the appearance of wrought iron but is made of powder-coated steel, aluminum or covered with a corrosion protection finish*), brick, stone, split face CMU or burnished block, vinyl, fiberglass composite, and concrete with stone face/form liner.
 - (2) Steel pipe shall be allowed for residential fences as specified in <u>Subsection 08.03(C)</u>.
 - (3) Barb wire fences may be used without restrictions when in conjunction with an agricultural related land use; however, no barbed wire fence shall be located on any property that is zoned or used as a residential property. In areas where barbed wire fences are allowed, arms or base and arms with barbed wire shall not have more than three (3) stands a fixed to the arm or base and arm. Constantine or razor wire is prohibited.


CITY OF ROCKWALL | UNIFIED DEVELOPMENT CODE

Any projection of an arm or base for the purpose of affixing barb wire will be considered a part of the fence for the purposes of determining the maximum height.

- (4) It shall be unlawful for any person to construct or maintain any electrical fence or electrical attachment to a fence.
- (5) Precast, smooth face CMU, and corrugated or *R-Panel* fencing shall be prohibited.
- (6) Solid wood fencing exceeding 48-inches in height shall be constructed using metal posts set in concrete, or brick, stone or a combination of brick and stone columns.
- (C) <u>General Fence Details</u>. Unless otherwise specified in this section, fences constructed in the City of Rockwall shall generally conform to the following minimum fence details:
 - (1) Wood Fences.



1 Top Rail; 2: Galvanized or Stainless-Steel Post (*Recommended Minimum of* 2.375");
 1 Stinger Board (Recommended Minimum of 2" x 3");
 2 Minimum ¹/₂" Wood Screen.



(3) <u>Masonry Wall</u>.



Rowlock Cap; 2: Running Bond; 3: 3/8" Tooled Joints (*Typical*);
 Concrete Footing/Mow Strip.

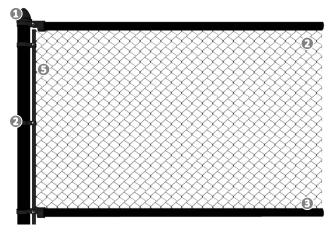
(4) Fence with Masonry Columns.



Rowlock Cap; 2: Running Bond; 3/8" Tooled Joints (*Typical*);
 Wrought Iron or *Board-On-Board* Wood Fence.

ARTICLE 08 | LANDSCAPE AND FENCE STANDARDS

(5) Vinyl Coated Chain-Link Fence.



Post Cap; 2: Top Rail; 3: Bottom Rail; 4: Tension Band;
Tension Bar.

- (D) <u>Fence Height Requirements</u>. All fence heights shall be measured vertically from the inside natural or mean grade elevation of the yard, and shall adhere to the following height requirements:
 - (1) Residential fencing shall have a maximum height of eight (8) feet.
 - (2) Non-residential fencing shall have a maximum height of 12-feet.
- (E) <u>Temporary Fences</u>. The Chief Building Official or his/her designee may permit temporary fencing for the purpose of protecting or securing a construction site. The temporary fences duration of use, location, height, and materials of the temporary fence shall be stated in the request to the Chief Building Official or his/her designee. Barbed wire fencing may be permitted for temporary use; however, Constantine or razor wire is prohibited.

SUBSECTION 08.03: RESIDENTIAL FENCES

- (A) <u>Fence Standards for New Subdivisions</u>. All individual residential fencing and walls proposed for new subdivisions shall be architecturally compatible with the design, materials, and colors of the primary structure or structures on the same lot or within the subdivision, and meet the following minimum standards:
 - (1) <u>Solid Fencing</u>. All solid fencing shall be constructed utilizing standard cedar fencing materials (spruce fencing is prohibited) that are a minimum of ½-inch or greater in thickness. Fences shall be board-on-board panel fence that is constructed a minimum of six (6) feet in height and a maximum of eight (8) feet in height. Posts, fasteners, and bolts shall be formed from hot dipped galvanized or stainless steel. All cedar pickets shall be placed on the *public side* (*i.e. facing streets, alleys, open space, parks, and/or neighboring properties*). All posts and/or framing shall be placed on the *private side* (*i.e. facing towards the home*) of the fence. All wood fences shall be smooth-finished, free of burs and splinters, and be stained and sealed on both sides of the fence. Painting a fence with oil or latex based paint shall be prohibited. All solid fences shall

CITY OF ROCKWALL | UNIFIED DEVELOPMENT CODE

FIGURE 15: CORNER LOTS

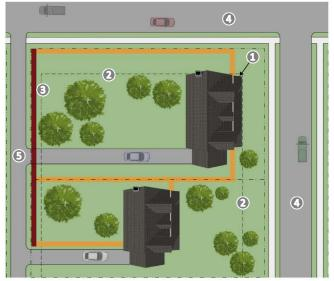
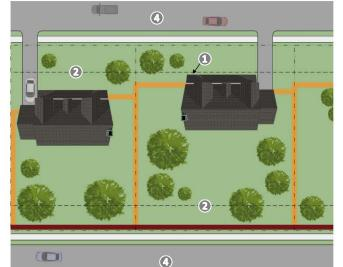
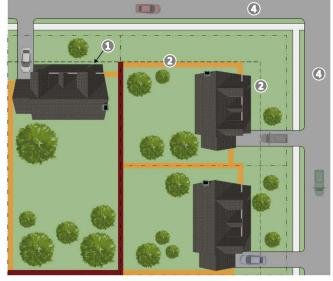


FIGURE 16: FENCES BACK TO A STREET







PORCH;
 : 20-FOOT BUILD LINE;
 : STREET;
 : ALLEYWAY;
 REAR YARD FENCE;
 SIDE YARD FENCE

incorporate a decorative top rail and/or cap detailing the design of the fence.

- (2) <u>Transparent Fencing</u>. All transparent fencing shall be wrought iron that is a minimum of four (4) feet in height and a maximum of eight (8) feet in height. Transparent fencing is required adjacent to all perimeter roadways (*i.e. along the perimeter of the subdivision*), abutting open spaces, greenbelts and parks.
- (3) <u>Corner Lots</u>. Corner lot fences (*i.e. adjacent to a street, open space, or parks*) shall provide masonry columns at 45-feet off center spacing that begins at the rear of the property line. A solid cedar *board-on-board* panel fence that is a minimum of six (6) feet in height and a maximum of eight (8) feet in height shall be allowed between the masonry columns along the side and/or rear lot adjacent to an interior street. The fence shall be setback from the side property line adjacent to a street a minimum of five (5) feet. The property owner shall be required to maintain both sides of the fence.
- (4) <u>Perimeter Subdivision Fencing</u>. Perimeter subdivision fencing shall be constructed of six (6) foot tall tubular steel or wroughtiron type fencing with masonry columns, landscaping, and entry features. All common areas and perimeter subdivision fencing shall be maintained by a Homeowner's Association (HOA) as specified in the City's subdivision regulations.
- (5) <u>Exceptions</u>. The Planning and Zoning Commission may consider alternative materials that are permitted by <u>Subsection</u> <u>08.02(B)</u> (e.g. vinyl or split rail fencing) or alternative screening for perimeter fencing (e.g. earthen berms with landscaping) on a case-by-case basis at the time of preliminary plat and/or site plan for all new residential subdivisions. These exceptions will <u>not</u> be subject to the approval criteria and voting requirements stipulated by <u>Section 09.01</u>, <u>Exceptions to the General Standards</u>, of Article 11, <u>Development Applications and Review Procedures</u>.
- (B) <u>Fence Standards for Existing and Infill Single-Family and Duplex</u> <u>Properties</u>. All fences being proposed in established residential areas (*i.e.* established single-family or duplex subdivision or areas) -- that are not regulated by a Planned Development District ordinance -- shall be architecturally compatible with the design, materials, and colors of the existing fences in the area; however, the following minimum standards shall apply to all fences requiring a fence permit in these areas:
 - (1) <u>Solid Fencing</u>. All solid fencing shall be constructed utilizing standard cedar fencing materials (spruce fencing is prohibited) that are a minimum of ½-inch or greater in thickness. Fences shall be constructed a minimum of six (6) feet in height and a maximum of eight (8) feet in height. Posts, fasteners, and bolts shall be formed from hot dipped galvanized or stainless steel. All cedar pickets shall be placed on the public side (i.e. facing streets, alleys, open space, parks, and/or neighboring properties). All posts and/or framing shall be placed on the private side (i.e. facing towards the home) of the fence. All wood fences shall be smooth-finished, free of burs and splinters, and be stained and sealed on both sides of the fence. Painting a fence with oil or latex based paint shall be prohibited. All solid fences shall incorporate a decorative top rail and/or cap detailing the design of the fence.

FIGURE 18: THROUGH LOTS

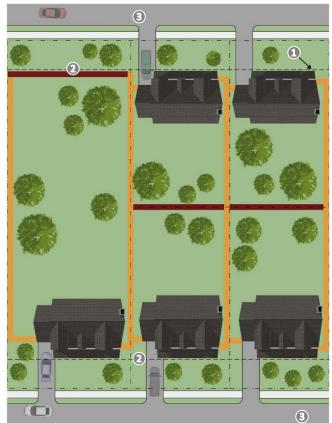
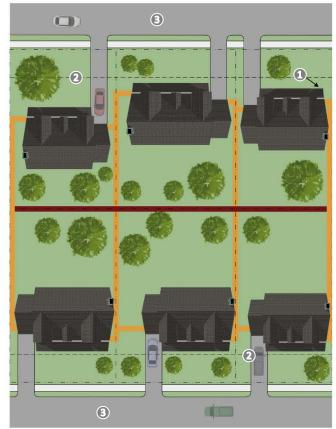


FIGURE 19: FENCES WITH COMMON REAR YARDS



●: PORCH; ②: 20-FOOT BUILD LINE; ⑤: STREET; REAR YARD FENCE; SIDE YARD FENCE

(2) Transparent Fencing.

- (a) <u>Wrought Iron Fences</u>. All new transparent fencing shall be wrought iron that is a minimum of four (4) feet in height and a maximum of eight (8) feet in height.
- (b) Chain-Link Fences.
 - (I) New Chain-Link Fences. New chain-link fences shall be prohibited.
 - (II) <u>Replacement of an Existing Chain-Link Fence</u>. Existing chain-link fences maybe replaced with a new vinyl coated, chain-link fence that is a minimum of four (4) feet in height and a maximum of six (6) feet in height. Replacement chain-link fences may only be placed in the location of the existing chainlink fence.
 - (III) <u>Chain-Link Fences in Conjunction with an Accessory</u> <u>Use</u>. Chain-link fences that are integral to the design of an accessory use (e.g. dog run, batting cage, etcetera) maybe be permitted; however, the fence shall be placed a minimum of ten (10) feet from the property lines unless completely screened from adjacent properties, open spaces, right-of-way, and parkland by a structure, fence or solid landscape screen.
- (3) <u>Special Exceptions</u>. The Planning and Zoning Commission may consider alternative materials that are permitted by <u>Subsection 8.02(B)</u> (e.g. vinyl or split rail fencing) and/or alternative fence standards on a case-by-case basis. These exceptions will <u>not</u> be subject to the approval criteria and voting requirements stipulated by <u>Section 09.01</u>, <u>Exceptions to the</u> <u>General Standards</u>, of Article 11, <u>Development Applications</u> <u>and Review Procedures</u>.
- (C) <u>Fence Standards for Agricultural and Single-Family Estate</u> <u>Properties</u>. Fences in the Agricultural (AG), Single-Family Estate 1.5 (SFE-1.5), Single-Family Estate 2.0 (SFE-2.0), and Single-Family Estate 4.0 (SFE-4.0) Districts shall meet all the requirements stipulated for <u>Subsections 08.03(A)</u> & <u>08.03(B)</u>; however, a metal split-rail or pipe fencing shall be permitted in these districts. Metal split-rail or pipe fencing shall be a minimum of four (4) feet and a maximum of eight (8) feet in height.

FIGURE 14: EXAMPLES OF SPLIT-RAIL AND/OR PIPE FENCING



- (D) Fence Placement.
 - <u>Fences in the Rear and Side Yard</u>. Fences may be placed in the rear and side yards; however, the following conditions shall apply:



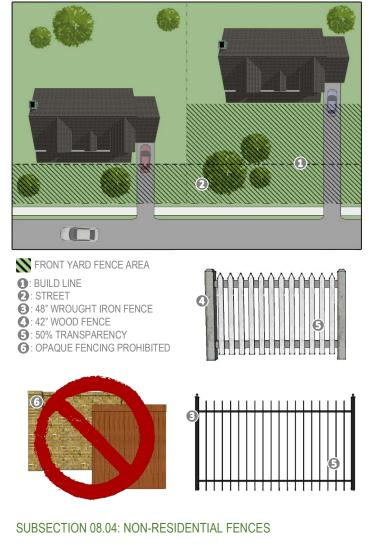
- (a) <u>Side Yard Fences</u>. Side yard fences shall not extend beyond the front façade of a single-family structure. In cases where a structure has a front porch or other encroachment, the fence shall not extend beyond where the front porch or encroachment meets the front façade of the single-family structure (as depicted in Figure 18).
- (b) <u>Abutting an Alleyway</u>. Fences abutting an alleyway are permitted to be constructed on the side or rear property lines (as depicted in Figure 14).
- (c) <u>Through Lots</u>. Fences proposed for Through Lots (i.e. lots that have street frontage adjacent to the front and rear yard property lines) may construct a fence on the rear yard property line if all lots within the block have the same lot configuration (i.e. if all lots are Through Lots fronting in the same direction) (as depicted in Figure 15). If a Through Lots' rear property line is adjacent to a house, the rear yard fence for the Through Lot shall not extend past the front yard building line (as depicted in Figure 17).
- (d) <u>Corner Lots</u>. Corner lots shall be permitted to construct a fence along the side yard property line adjacent to a street (as depicted in Figure 14); however, in cases where a house is facing in the same direction as the side yard of a corner lot, the side yard fence adjacent to the street shall not extend beyond the front yard building setback (as depicted in Figure 16).
- (2) <u>Fences in the Front Yard</u>. No fence shall be constructed in the front yard of a residential property without being granted an exception from the Planning and Zoning Commission unless specifically permitted by Subsection 08.03(D)(3). For the purposes of this provision the front yard is defined as the area between the front façade of the primary structure and the front property line (as depicted in Figure 14). The Planning and Zoning Commission may authorize the issuance of an exception for the construction of a front yard fence subject to the following provisions:
 - (a) <u>Wood Fences</u>. Wood fences that are 50% transparent (e.g. as depicted in Figure 14) shall not exceed 42-inches in height.
 - (b) <u>Wrought Iron or Decorative Metal Fences</u>. Wrought iron or decorative metal fences that are 50% transparent (e.g. as depicted in Figure 14) shall not exceed 48-inches in height.
 - (c) <u>Opaque Fences</u>. Opaque fences are prohibited in the front yard of residential properties.

In considering a front yard fence, the Planning and Zoning Commission may require applicants to provide additional information, plans, drawings, and/or other information concerning the proposed front yard fence. In addition, the Planning and Zoning Commission may establish additional conditions of construction for any fence.

(3) <u>Exemptions to the Front Yard Fence Requirements</u>. The following front yard fences are exempted from the exception process for front yard fences:

- (a) <u>Model Homes</u>. Model homes that incorporate a fence that is 50% transparent (e.g. as depicted in Figure 14), and that does not exceed a maximum height of 42-inches may establish a front yard fence; however, these fences are considered to be temporary and must be removed at the time a permanent residence is established. Alternatively, an exception for a front yard fence can be approved in accordance with the procedures outline in <u>Subsection</u> <u>08.03(D)(2)</u>.
- (b) <u>Single-Family Estate Properties</u>. Properties in a Single-Family Estate 1.5 (SFE-1.5), Single-Family Estate 2.0 (SFE-2.0), or Single-Family Estate 4.0 (SFE-4.0) District shall be permitted to construct a front yard fence that is 50% transparent (*e.g. as depicted in Figure 14*) and that does not exceed 48-inches in height as long as the fence is [1] architecturally harmonious with the development, and [2] constructed of metal split rail, wood picket, vinyl, wrought iron, and/or painted steel.

FIGURE 20: RESIDENTIAL FRONT YARD FENCES



(A) <u>Fence Standards for Properties in a Commercial District</u>. Nonrequired fences in the Neighborhood Services (NS), General Retail (GR), and Commercial (C) Districts, shall be constructed of the materials outlined in <u>Subsection 8.02(B)</u>; however, wood and vinyl coated chain-link fences shall be prohibited.

- (B) <u>Fence Standards for Properties in the Residential Office (RO) and</u> <u>Downtown (DT) Districts</u>. Fences in the Residential Office (RO) District and the Downtown (DT) District shall be constructed of the materials outlined in <u>Subsection 8.02(B)</u>. Unless otherwise specified in <u>Subsection 04.07</u>, <u>Downtown (DT) District</u>, of Article 05, <u>District Development Standards</u>, wood fences proposed in a Residential Office (RO) District or Downtown (DT) District -- in conformance with the requirements of <u>Subsection 08.03(B)</u> -- shall be permitted on properties that have adjacency with a residential zoning district, residentially used property, or a property that has an existing wood fence.
- (C) <u>Fence Standards for Properties in an Industrial District</u>. Nonrequired fences in the Heavy Commercial (HC), Light Industrial (LI), and Heavy Industrial (HI) Districts, shall be constructed of the materials outlined in <u>Subsection 8.02(B)</u>; however, wood fences shall be prohibited.
- (D) Fence Placement.
 - (1) <u>Side and Rear Yard Fences</u>. Fences may be placed on the side and/or rear yard property line of any non-residential property; however, the Planning and Zoning Commission may require a fence location to be adjusted to account for site constraints through the site plan process.
 - (2) <u>Front Yard Fences</u>. No fence shall be constructed in the front yard of a non-residential property without being granted an exception from the Planning and Zoning Commission. For the purposes of this provision the front yard is defined as the area between the front façade of the primary structure and the front property line (as depicted in Figure 15). The Planning and Zoning Commission may authorize the issuance of an exception for the construction of a front yard fence subject to the following provisions:
 - (a) <u>Location</u>. Properties adjacent to IH-30, John King Boulevard, and SH-205 shall be prohibited from having a front yard fence.
 - (b) <u>Wrought Iron or Decorative Metal Fences</u>. Wrought iron or decorative metal fences (e.g. as depicted in Figure 15) shall not exceed eight (8) feet in height.
 - (c) <u>Vinyl Coated Chain-Link</u>. In the Heavy Commercial (HC), Light Industrial (LI), and Heavy Industrial (HI) District a vinyl coated chain-link fence may be established in the front yard pending that it [1] is situated a minimum of ten (10) feet off of the front property line, and [2] three (3) tiered screening (*i.e. small to mid-sized shrubs, large shrubs or accent trees, and canopy trees*) is established in front of the proposed front yard fence along the entire length of the front property line.
 - (d) <u>Opaque Fences</u>. Opaque fences are prohibited in the front yard of non-residential properties.


In considering a front yard fence, the Planning and Zoning Commission may require applicants to provide additional information, plans, drawings, and/or other information




concerning the proposed front yard fence. In addition, the Planning and Zoning Commission may establish additional conditions of construction for any fence.

FIGURE 21: NON-RESIDENTIAL FRONT YARD FENCES







- N FRONT YARD FENCE AREA **1**: BUILD LINE; **2**: STREET; S: WROUGHT IRON OR DECORATIVE METAL FENCE MAXIMUM OF EIGHT (8) FFFT
- : VINYL COATED CHAIN-LINK FENCE **(**): OPAQUE FENCING PROHIBITED

SECTION 09 | GENERAL MAINTENANCE

SUBSECTION 09.01: MAINTENANCE REQUIREMENTS FOR LANDSCAPING

Required landscaping must be maintained in a healthy, growing condition at all times. The property owner is responsible for regular weeding, mowing of grass, irrigation, fertilizing, pruning, or other maintenance of all plantings as needed. Any plant that dies must be replaced with another approved plant variety, generally of the same size, that complies with the approved Landscape Plan within 90 days after notification by the City.

SUBSECTION 09.02: MAINTENANCE AND INSPECTION REQUIREMENTS FOR FENCES

For information concerning the inspection and maintenance of fences see Article XI, Fences, of Chapter 10, Building and Building Regulations, of the Municipal Code of Ordinances.

SUBSECTION 09.03: UTILITY LINES AND RIGHT-OF-WAY

Any damage to utility lines resulting from the negligence of the property owner, his agents, or employees in the installation and maintenance of required landscaping in a utility easement is the responsibility of the property owner. If a public utility disturbs a landscaped area in a utility easement, it shall make every reasonable effort to preserve the landscaping materials, and return them to their prior locations after the utility work. If, nevertheless, some plant materials die, it is the obligation of the property owner to replace the plant materials.

ARTICLE 09 | TREE PRESERVATION

SECTION 01 | PURPOSE, APPLICABILITY, AND EXEMPTIONS SECTION 02 | DEFINITIONS SECTION 03 | TREESCAPE PLAN SECTION 04 | TREE REMOVAL PERMIT SECTION 05 | TREE MITIGATION REQUIREMENTS SECTION 06 | TREE PLANTING AND TRANSPLANTING REQUIREMENTS SECTION 07 | TREE PROTECTION DURING CONSTRUCTION SECTION 08 | TREE PRUNING SECTION 09 | TREE FUND SECTION 10 | VIOLATIONS



SECTION 01 | PURPOSE, APPLICABILITY, AND EXEMPTIONS

SUBSECTION 01.01: PURPOSE

The purpose of this Article is to secure the preservation of mature, healthy trees and natural areas, and to ensure the consideration of protected trees during the planning and design process for development and/or redevelopment within the City. In addition, this Article is intended to layout procedures for the protection of trees during the construction process, and outline the requirements for the replacement and replanting of trees that have been removed. This Article also provides protection for the indiscriminate clearing of any property within the City.

SUBSECTION 01.02: APPLICABILITY

The terms and provisions of this Article shall apply to all real property within the City's corporate limits that meets one of the following criteria:

- (A) The establishment of a new subdivision of land.
- (B) The replatting of undeveloped land for the purpose of combining and/or subdividing real property.
- (C) The development of a residential tract of land that is greater than or equal to three (3) acres.
- (D) The development and/or removal of trees on a non-residential tract of land that is greater than or equal to one acre.
- (E) A submission of a site plan and/or plat for the purpose of developing, subdividing or combing non-residential land.

SUBSECTION 01.03: EXEMPTIONS

The terms and provisions of this Article shall not apply if the following conditions exist:

- (A) <u>Agricultural Property</u>. Property zoned Agricultural (AG) District and being actively used for agricultural purposes shall be exempt from the requirements specified by this Article; however, clear-cutting of land on property zoned Agricultural (AG) District that is not being actively used for agricultural purposes is prohibited.
- (B) <u>Damaged/Diseased Trees</u>. If a certified arborist establishes that the tree is dead, diseased, damaged beyond the point of recovery, or in danger of falling the tree maybe removed.
- (C) <u>Residential Property</u>. The owner of a property with an existing single-family home shall be exempt from the tree protection and replacement requirements specified by this Article as it pertains to that property on which the home is located.
- (D) <u>Public Safety</u>. If the City determines that a tree or trees create unsafe vision clearance or conflicts with other ordinances or regulations, or the tree or trees are determined to be in a diseased, dead, hazardous or dangerous condition so as to endanger the public health, safety or welfare of the general public, the City or property owner may remove the tree or trees without being required to follow the terms and provisions of this ordinance.
- (E) <u>Utility Service Interruption</u>. The tree has disrupted a public utility service due to tornado, flood or another act of God. Removal shall be limited to the part of the tree that is found necessary to be removed to reestablish and maintain the utility service.
- (F) <u>Utility Companies, Utility Service and or Distribution/Transmission</u> <u>Lines</u>. Utility companies shall not be subject to the tree protection or

replacement requirements in this Article when establishing distribution and transmission lines. When establishing new utility service, services should be routed between the service pole or transmission and distribution lines and the building being served in a manner that does not require the removal of a protected of feature tree. All right-of-way, easements or similar types of public property maintained by utility companies shall not be subject to the tree protection or replacement requirements of this Article.

(G) <u>Public Property</u>. All right-of-way, easements or similar types of public property maintained by the City shall not be subject to the terms and provisions of this Article.

SECTION 02 | DEFINITIONS

- <u>Critical Root Zone (CRZ)</u>. The area of undisturbed natural soil around a tree defined by a concentric circle with a radius equal to the distance from the trunk to the outermost portion of the drip line but not less than a one-foot radius for each one-inch DBH.
- (2) <u>*Clear-Cutting*</u>. The removal of all trees or a significant majority of the trees within an area.
- (3) <u>Diameter at Breast Height (DBH)</u>. The diameter in inches of a tree as measured through the main trunk at a point 4½-feet above the natural ground level.
- (4) <u>Drip Line.</u> A vertical line running through the outermost portion of the crown of a tree and extending down to the ground.
- (5) <u>Feature Tree.</u> Any tree -- excluding non-protected trees -- that has a DBH of greater than 25-inches. Feature trees may not be removed without approval of the Planning and Zoning Commission.
- (6) <u>Limits of Construction</u>. A delineation on the treescape plan that shows the boundary of the area within which all construction activity will occur.
- (7) <u>Non-Protected Tree.</u> All Bois d'Arc, willow, cottonwood, locust, and Chinaberry regardless of size and hackberry and cedar trees less than 11-inches shall be considered non-protected trees and do not require mitigation to be removed.
- (8) <u>Primary Protected Tree.</u> Any tree -- excluding non-protected trees and hackberry and cedar trees -- that have a DBH of four (4) inches or greater. The removal of any protected tree shall require the approval of the Planning and Zoning Commission. The diameter of a multi-trunk tree shall be determined by adding the total diameter of the largest trunk at DBH to one-half (½) the diameter of each additional trunk.
- (9) <u>Protective/Temporary Fencing.</u> Snow fencing, chain-link fencing, orange vinyl construction fencing or similar fencing with a four-foot approximate height. The Director of Planning and Zoning and zoning or his/her designee, shall determine the appropriate type of fencing for any particular property or portion thereof.
- (10) <u>Replacement Tree.</u> A tree from the reclamation/tree preservation list contained in *Table 1.1: Required Trees by District* contained in <u>Appendix C, Landscape Guidelines and Requirements</u>, of the <u>Unified Development Code (UDC)</u> with a minimum caliper size of four (4) inches and height of seven (7) feet. For the purpose of determining size, replacement trees should be measured at DBH.

- (11) <u>Secondary Protected Tree.</u> Any hackberry or cedar tree that measures 11-inches or more. The removal of any protected tree shall require the approval of the Planning and Zoning Commission. The diameter of a multi-trunk tree shall be determined by adding the total diameter of the largest trunk at DBH to one-half the diameter of each additional trunk.
- (12) <u>Tree.</u> Any self-supported woody perennial plant that will attain a trunk diameter of three (3) inches DBH and normally attains an overall height of at least 15-feet at maturity; usually with one main stem or trunk and many branches.

SECTION 03 | TREESCAPE PLAN

SUBSECTION 03.01: TREESCAPE

A treescape plan is a plan showing the exact location, size (*i.e. trunk diameter and height*), and common name of all trees, four (4) inches and greater and indicating the trees that are proposed to be removed, transplanted or replaced. A treescape plan shall be prepared by a landscape architect or design professional, be drawn to the largest scale practical, and incorporate the following elements:

- (A) The location of all existing and/or proposed structures, or building pads as shown on the grading plan and all improvements properly dimensioned and referenced to the property lines.
- (B) The building setbacks.
- (C) All existing and proposed site elevations, grades, major contour lines and the limits of construction.
- (D) The location of all existing or proposed utilities and easements.
- (E) The location of all protected and feature trees.
- (F) The location of all trees to be removed from the site and the location of all replacement trees.
- (G) A spreadsheet indicating all trees by species, location key shown on the treescape plan, the DBH, the physical condition of tree, and an indication of whether or not the applicant is proposing to remove that tree. Each column with numeric values shall be totaled.
- (H) A title block stating street address, lot and block, subdivision name, date and project number.
- (I) The name, address, and phone number of the person preparing the plan and the developer/property owner.

SUBSECTION 03.02: TREESCAPE PLAN REQUIRED

No person, directly or indirectly, shall cut down, destroy, remove or move, or effectively destroy through damaging, any tree situated on a property regulated by this Article without first submitting and receiving approval of a treescape plan unless otherwise allowed by this Article.

For properties that have no protected or feature trees or where the development of the property will not require the removal of any protected or feature trees, the developer or property owner may submit a letter certifying that no protected or feature trees will be affected as a result of the proposed development. This letter will be submitted with the understanding that if it is determined that there are protected or feature trees on the property any violation of the provisions of this Article shall be subject to the violation provisions and fines stipulated in <u>Section 10</u>, <u>Violations</u>.

Staff may administratively approve any treescape plan or letter that does not involve the removal of any protected or feature trees.

SUBSECTION 03.03: TREESCAPE APPLICATION

All applications for treescape plans shall be submitted to the Director of Planning and Zoning or his/her designee. In addition to the application, an applicant shall also submit [1] a treescape plan conforming to the requirements of this Article and [2] a letter from the applicant or property owner indicating the reason for the removal of any protected or feature trees. A treescape plan may also be required with an application for a site plan and/or a preliminary plat, replat, or final plat.

SUBSECTION 03.04: TREESCAPE PLAN REVIEW PROCESS

The Director of Planning and Zoning, or his/her designee, shall review the treescape plan and approve the plan per the requirements of this Article, or forward any recommendations to the Planning and Zoning Commission. As part of the treescape plan review process, the City has the right to request changes or adjustments in the layout and design of a development to save trees. The Planning and Zoning Commission will review and approve or disapprove the treescape plan. The decision of the Planning and Zoning Commission may be appealed to the City Council.

SUBSECTION 03.05: TREESCAPE PLAN EXPIRATION

A treescape plan shall be valid for two years from the approval date. A treescape plan that is approved in conjunction with a preliminary plat, final plat, site plan, and/or building permit shall be valid for the same amount of time as the corresponding plan and/or permit.

SUBSECTION 03.06: BUILDER/CONTRACTOR RESPONSIBILITY

It shall be the responsibility of the builder/contractor to verify that a parcel of land has an approved treescape plan prior to commencing work on a property. In addition, the builder/contractor shall be responsible for ensuring that all construction activities meet the requirements of this Article.

SECTION 04 | TREE REMOVAL PERMIT

Once a treescape plan has been approved for a property, a tree removal permit will be required to remove any tree(s). Tree removal permits may be approved administratively by the Director of Planning and Zoning or his/her designee, or forwarded on to the Planning and Zoning Commission for approval. Feature trees may not be removed without the approval of the Planning and Zoning Commission. All trees removed through this process will require mitigation in accordance with the sections contained in this Article.

SECTION 05 | TREE MITIGATION REQUIREMENTS

The tree mitigation requirements shall apply for all properties that do not fall under the exemptions listed in <u>Section 01.03</u>, <u>Exemptions</u>, of this Article. In addition, if a treescape plan or tree removal permit allows for the removal of a protected or feature tree(s), the applicant and/or property owner shall account for the number of inches of tree being removed using the following criteria:

- (A) <u>Primary Protected Trees</u>. Primary protected trees measuring four inches through 25-inches DBH shall be replaced on an inch-for-inch basis (*i.e.* the total number of caliper inches of tree being replaced shall equal the total number of caliper inches being removed).
- (B) <u>Secondary Protected Trees</u>. Hackberry and cedar trees measuring 11-inches through 25-inches DBH shall be replaced with a half-inch for every inch removed (*i.e. the total number of caliper inches of tree required to be replaced shall be half (½) of the inches being removed*).
- (C) <u>Featured Trees</u>. Featured trees (*i.e. all trees greater than 25-inches*) shall be replaced with twice the number of inches being removed (*i.e. the total number of caliper inches of tree being replaced shall be twice the number of caliper inches being removed*).
- (D) <u>Non-Protected Tree</u>. No mitigation will be required for the removal of any tree that is less than four (4) inches DBH or less than 11inches DBH for hackberry and cedar trees. In addition, no mitigation shall be required for the removal of Bois d'Arc, willow, cottonwood, locust and Chinaberry trees.

TABLE 1: SUMMARY OF MITIGATION REQUIREMENTS

Type of Tree	Mitigation Value	Mitigation Requirement	Example of Mitigation Requirements
Primary Protected Trees	4" – 25"	1":1"	A 20-inch tree would require 20-inches of mitigation.
Secondary Protect Trees	11" – 25"	1":½" or 1":0.5"	A 20-inch tree would require ten (10) inches of mitigation.
Featured Trees	Greater Than 25"	1":2"	A 30-inch tree would require 60-inches of mitigation.

- (E) Tree preservation credits. For each saved oak, pecan or elm tree(s) 25-inches DBH or greater the mitigation balance can be reduced on an inch-for-inch basis for up to 20% of the total mitigation balance (*i.e. total mitigation balance × 20% = total eligible tree preservation credit*).
- (F) *Mitigation balance.* The total mitigation balance (*i.e. mitigation balance tree preservation credits = total mitigation balance*) may be satisfied through one or a combination of the following:
 - (1) The developer/property owner can provide the required number of trees -- four (4) inch caliper DBH minimum -- on the subject property to offset the total mitigation balance (e.g. if the total mitigation balance is 12-inches then three (3), four (4) inch caliper trees could be planted on-site to satisfy the mitigation requirements).
 - (2) The developer/property owner may petition the parks and recreation department to accept the required number of trees four (4) inch caliper DBH minimum -- to offset the total mitigation balance (e.g. if the total mitigation balance is 12inches then three (3), four (4) inch caliper trees could be submitted to the parks and recreation department to satisfy the mitigation requirements). Depending on the number of trees being submitted the Director of Parks and Recreation or his/her designee could require a facilities agreement be approved prior to accepting the trees.
 - (3) Tree preservation credits may be purchased at a rate of \$200.00 per inch for up to 20% of the total replacement inches. For example, if total mitigation required was 100-inches the developer/property owner could pay a total of \$4,000.00 [*i.e.*

 $(20\% \times 100) \times \$200.00 = \$4,000.00]$ into the City's tree fund; however, the developer/property owner would still be required to satisfy a remaining tree mitigation balance of 80-inches. In addition, if the developer/property owner plants a tree on [1] the property for which the tree preservation credit was assessed or [2] a location that is mutually agreed upon by the City and the developer/property owner, the developer/property owner shall be eligible for a reduction in the cost of tree preservation credits of up to 50%. These funds will be deposited in the City's tree mitigation fund and will be used for planting trees in the City's parks, medians, street rights-of-way, or other similar areas as determined by the parks and recreation department.

- (4) Trees required by <u>Article 08, Landscape Standards, of the</u> <u>Unified Development Code (UDC)</u> shall be permitted to be subtracted from the total mitigation balance if provided on site as part of the required landscaping.
- (G) Alternative tree mitigation settlement agreements. In certain cases, the City Council -- upon recommendation from the Planning and Zoning Commission -- may consider an alternative tree mitigation settlement agreement where, due to hardship, the applicant is unable to meet the requirements of this Article or where it is determined that adherence to the tree mitigation requirements will create a hardship for an applicant. These funds will be deposited in the City's tree mitigation fund and will be used for planting trees in the City's parks, medians, street rights-of-way, or other similar areas as determined by the parks and recreation department.

SECTION 06 | TREE PLANTING AND TRANSPLANTING REQUIREMENTS

SUBSECTION 06.01: REPLACEMENT TREES

All replacement trees shall be subject to the following planting requirements:

- (A) All replacement trees must be maintained in a healthy growing condition for a minimum of two (2) years from the date of planting.
- (B) Replacement trees shall not be planted within an area such that the mature root zone will interfere with underground public utility lines, and/or where the mature canopy of the tree will interfere with overhead utility lines. In addition, no tree shall be planted within five (5) feet of an existing fire hydrant, water line or sewer line.
- (C) Replacement trees shall be selected from the reclamation/tree preservation section of *Table 1.1: Required Trees by District* contained in <u>Appendix C, Landscape Guidelines and Requirements</u>, of the Unified Development Code (UDC).
- (D) All replacement trees shall be a minimum of four (4) caliper inches DBH.

SUBSECTION 06.02: TRANSPLANTING TREES

All trees conforming to the species permitted in the reclamation/tree preservation section of *Table 1.1: Required Trees by District* contained in <u>Appendix C, Landscape Guidelines and Requirements</u>, of the Unified <u>Development Code (UDC)</u> can be transplanted to meet the replacement requirements and shall be subject to the following planting requirements:



- (A) All trees three (3) caliper inches DBH through six (6) caliper inches DBH are eligible for transplanting.
- (B) All transplanted trees must survive and be maintained in a healthy condition for a minimum of two (2) years from the date of transplanting. The developer/property owner who received the transplanting credit must replace trees that do not meet these criteria.
- (C) Transplanted protected trees will be listed in the tree survey with the notation that they are being transplanted.

SECTION 07 | TREE PROTECTION DURING CONSTRUCTION SUBSECTION 07.01: TREE PROTECTION

- (A) Prior to any construction or land development, the developer shall clearly mark all protected and feature trees with an aluminum tag -indicating the trees relationship to the treescape plan -- and flag (i.e. bright fluorescent red vinyl tape). The red tape should be wrapped around the main trunk of the protected and/or feature tree at a height of approximately five (5) feet so that the tape is clearly visible during construction. In those instances where a protected tree is so close to the construction area that construction equipment could possibly damage the tree, a protective fence shall be required. The protective fence must be maintained during all construction phases until the project is finished.
- (B) The developer or property owner shall be responsible for preserving all protected and feature trees during construction. This includes hiring an arborist, if necessary.

SUBSECTION 07.02: MATERIAL AND EQUIPMENT STORAGE

The developer or contractor shall not store any material or equipment under the canopy of any protected or featured tree. During the construction stage of the development no cleaning or storage of equipment or material shall be allowed within the drip line of any tree scheduled to be preserved on an approved treescape plan. Those materials include, but are not limited to, oils, solvents, mortar, asphalt and concrete.

SUBSECTION 07.03: SIGNS

No signs, wire or other attachments shall be affixed to any tree scheduled to be preserved on an approve treescape plan.

SUBSECTION 07.04: TRAFFIC

No vehicular traffic, construction equipment traffic or parking shall take place within the drip line of any tree unless on existing street pavement. This restriction does not apply to single incident access for purposes of clearing underbrush, establishing the building pad and associated lot grading, vehicular traffic necessary for routine utility maintenance or emergency restoration of utility service or routine mowing operations.

SUBSECTION 07.05: GRADE

No grade change in excess of two (2) inches shall be allowed within the drip line of any protected or featured tree unless adequate construction methods are approved beforehand. If approved, major grade changes (*i.e. two [2] inches or greater*) within the critical root zone of a protected or featured tree will require additional measures to maintain proper

oxygen and water exchange with the roots. Root pruning will be required when disturbance will result in root exposure.

SUBSECTION 07.06: TREE FLAGGING

At the time of submittal of a treescape plan all protected trees or feature trees should be marked with an aluminum tag, which indicates its relationship to the treescape plan, and clearly flagged with bright fluorescent red vinyl tape. The red tape should be wrapped around the main trunk of the protected tree at a height of approximately four (4) feet so that the tape is clearly visible.

SUBSECTION 07.07: BORING

Boring of utilities under protected or feature trees shall be required in those circumstances where it is not possible to trench around the critical root zone of a protected or feature tree. When required, the length of the bore shall be the width of the critical root zone plus two (2) feet on either side of the critical root zone and shall be at a minimum depth of 48-inches.

SUBSECTION 07.08: DAMAGE

Any physical damage to a tree being preserved for a tree credit that is considered to place the survival of the tree in doubt shall be eliminated as a credited tree and will require additional trees to planted in its place at the required ratio. A certified arborist shall be consulted to determine whether physical damage to a tree places the survival of the tree in doubt.

SECTION 08 | TREE PRUNING

SUBSECTION 08.01: GENERAL

No protected or featured tree shall be pruned in a manner that would significantly disfigure the tree, or in a manner that would lead to the death of the tree.

SUBSECTION 08.02: PRUNING BY UTILITY COMPANIES

Utility companies may prune trees as necessary to reestablish disrupted service or maintain existing service without obtaining a permit.

SUBSECTION 08.03: ALLOWED PRUINING

A protected or featured tree may be pruned in cases where it is necessary to remove branches broken during the course of construction, or where protected or featured trees must be pruned to allow construction of a structure. Pruning should be done in manner that does not significantly disfigure the tree or lead to the death of the tree.

SECTION 09 | TREE FUND

SUBSECTION 09.01: ADMINISTRATION OF THE TREE FUND

The City shall administer the tree fund. The funds shall be used to purchase plant material as permitted by this ordinance, install (*including the equipment or labor necessary to install the plant materials*) and maintain trees on public property including the necessary irrigation equipment, to acquire wooded property that remains in a naturalistic state in perpetuity, to perform and maintain a city-wide tree inventory and to educate citizens and developers on the benefits and value of trees. The City Council shall have the ability to adopt alternative methods of creating E

tree credits and methods of distribution of trees and/or funds for purchasing trees.

Funds collected as a result of the mitigation of trees may be used to purchase trees, both deciduous and coniferous, any woody type plant or any perennial appropriate for the climatic conditions of the north Texas region.

SUBSECTION 09.02: COLLECTION OF MONEY FOR THE TREE FUND

Money contributed to the tree fund shall be paid prior to the issuance of a building permit and/or prior to the filing of a final plat.

SECTION 10 | VIOLATIONS

Any person, firm, corporation, agent or employee thereof who violates any of the provisions of this Article shall be fined \$500.00 for each offense. The unlawful damage, destruction or removal of each tree shall be considered a separate incident and each offence subjects the violator to the maximum penalty of \$500.00 for the first tree with each subsequent tree increasing by \$500.00 increments.

No acceptance of public improvements shall be authorized and no Certificates of Occupancy (CO) shall be issued until all fines for violations of this Article have been paid to the City.

ARTICLE 10 | PLANNED DEVELOPMENT REGULATIONS

SECTION 01 | GENERAL

SECTION 02 | PLANNED DEVELOPMENT DISTRICT STANDARDS

SECTION 03 | PLANNED DEVELOPMENT PROCEDURES

SECTION 04 | EFFECT ON EXISTING PD'S

SECTION 05 AMENDMENTS TO APPROVED PD APPLICATIONS





SUBSECTION 01.01: PURPOSE

The purpose of this Article is to provide for the creation of Planned Development zoning districts (*PD Districts*). PD Districts are intended to provide for the development of land as an integral unit for single or mixed use in accordance with a PD Concept Plan that may include uses, regulations and other requirements that vary from this Unified Development Code (UDC) or from other ordinances, rules or regulations of the city. PD Districts are intended to implement the goals and objectives of the city's Comprehensive Plan, but may be accompanied by specific amendments to provisions of the Comprehensive Plan, the parks and open space plan or the thoroughfare plan. PD Districts are also intended to encourage flexible and creative planning, to ensure the compatibility of land uses, and to allow for the adjustment of changing demands to meet the current needs of the community by meeting one or more of the following purposes:

- To provide for a superior design of lots or buildings;
- To provide for increased recreation and/or open space opportunities for public use;
- To provide amenities or features that would be of special benefit to the property users or community;
- To protect or preserve natural amenities and environmental assets such as trees, creeks, ponds, floodplains, slopes or hills and view corridors;
- To protect or preserve existing historical buildings, structures, features or places; or
- To provide an appropriate balance between the intensity of development and the ability to provide adequate supporting public facilities and services.

SUBSECTION 01.02: NATURE OF PD DISTRICTS

Each Planned Development (PD) District is intended to be a freestanding zoning district in which land uses and intensities of land use may be tailored to fit the physical features of the site and to achieve compatibility with existing and planned adjacent uses. In order to ensure that a PD District implements the policies of the Comprehensive Plan, and to further ensure that the PD District is in accordance with a Comprehensive Plan of zoning regulation, it is necessary to establish minimum standards for residential and nonresidential uses proposed for the PD District that must be incorporated within an ordinance adopted by the City Council (*the PD Ordinance*).

SUBSECTION 01.03: PD PLANS REQUIRED

There are three (3) types of plans that may be required as part of the development process within a PD District. Each successive plan may modify the previous plan provided that it does not substantially change the general intent of the original PD district. Each successive plan becomes part of the zoning ordinance governing the property and replaces the previously approved plan.

(A) <u>PD Concept Plan</u>. The PD Concept Plan is mandatory and is intended to be used as the first step in the PD development process. It establishes the most general guidelines for the PD District by identifying the land uses and intensities, thoroughfare locations, and open space boundaries (*including public trail systems*). It may include images of intended style and type of development. The concept plan illustrates the integration of these elements into a master plan for the whole PD District. The PD Concept Plan establishes the development standards for the PD district.

- (B) <u>PD Development Plan</u>. A PD Development Plan is optional and is intended to be used where appropriate as the second step of the PD development process. It may be required by the PD Ordinance, or it may be submitted voluntarily by the property owner. A PD Development Plan constitutes an amendment to the approved PD Concept Plan and PD Ordinance and may be used where the developer requests, or the City Council requires, certain standards for the PD District to be specified after initial establishment of the PD District. A PD Development Plan includes more detailed information as to the specific development standards and land uses, including their boundaries. The purposes of a PD Development Plan are to allow flexibility in the development process by deferring specification of all development standards at the time of PD District creation and to enable developers to satisfy conditions imposed on creation of the District prior to submittal of a PD Site Plan.
- (C) <u>PD Site Plan</u>. A PD Site Plan is mandatory and is the final step of the PD development process. The purposes of a PD Site Plan are to ensure that the development of individual building lots, parcels, or tracts within the PD District are consistent with the approved concept plan and development plan, if any, and to ensure that the standards applicable within the PD District are met for each such lot, parcel or tract. A PD Site Plan shall continue to be valid for a period of two (2) years after it is approved by the commission; however, such period may be extended by the City Council upon recommendation of the planning commission.
 - (1) The site plan shall be accompanied by building elevations and landscape and master sign plans, which shall be reviewed by the Architectural Review Board (ARB) for consistency with the overall objectives of the district. The board's recommendation shall be forwarded to the Planning and Zoning Commission for consideration in their recommendation to City Council, if applicable.
 - (2) A PD Site Plan shall terminate at the end of a two (2) year period (or more with an extension approved by the City Council) unless, within such period, a preliminary or master plat as required by the city's subdivision ordinance has been filed with the city for all of the land covered by the PD Site Plan. In which case, the site plan will remain valid as long as there is an approved plat for the property. If a PD Site Plan terminates, development of the land covered by the terminated plan cannot occur until a new PD Site Plan has been approved for the land as provided by this Article.

SUBSECTION 01.04: PD COMPLIANCE WITH APPROVED PLANS

Except as otherwise provided by the subdivision provisions of this Unified Development Code (UDC), no development shall begin and no building permit shall be issued for any land within a PD District until a PD Site Plan that is consistent with the PD Concept Plan and applicable PD Development Plan has been approved. Each PD District shall be developed, used, and maintained in compliance with the approved PD Site Plans for the district. Compliance with the PD Ordinance shall be

construed as a condition precedent to granting of Certificates of Occupancy (CO's).

SECTION 02 | PLANNED DEVELOPMENT DISTRICT STANDARDS

SUBSECTION 02.01: GENERAL STANDARDS FOR PLANNED DEVELOPMENT DISTRICTS

All Planned Development (PD) District ordinances shall conform to the following general standards:

- (A) <u>Size and Acreage Requirements</u>. A Planned Development (PD) District requires a minimum of 15 contiguous acres for nonresidential PD Districts, and 25 contiguous acres for residential PD Districts; however, PD Districts may be less than the stated acreages when the Director of Planning and Zoning determines that the PD District will be in conformance with the policies and guidelines contained in the City's Comprehensive Plan or will serve the public's interest.
- (B) <u>Permitted Land Uses</u>. Unless otherwise provided by the Planned Development (PD) District ordinance, only those uses authorized by <u>Article 04</u>, <u>Permissible Uses</u>, shall be permitted within a PD District.
- (C) <u>Base Zoning</u>. All Planned Development (PD) District ordinances shall reference an appropriate base zoning district that can provide standards for density and dimensional requirements not specifically addressed in the PD District ordinances. If the standards of the base zoning district are amended, then the amended standards shall apply to a PD District unless the standards are specifically addressed in the PD District ordinance. Any amendments to a base zoning district that affect a PD District do not require special notice to be provided to the properties within the PD District.

SUBSECTION 02.02: MINIMUM STANDARDS FOR RESIDENTIAL PLANNED DEVELOPMENT DISTRICTS

The minimum requirements for residential Planned Development (PD) Districts shall be in accordance with <u>Section 03</u>, <u>Residential Districts</u>, of <u>Article 05</u>, <u>District Development Standards</u>, unless otherwise specified below. If the subject property is situated within an established overlay district -- as noted in <u>Section 06</u>, <u>Overlay Districts</u>, of <u>Article 05</u>, <u>District Development Standards</u>, and a particular use or standard conflicts with the below minimum requirements then the more restrictive standard would apply.

- (A) <u>Density</u>. Residential Planned Development (PD) Districts shall allow for density in conformance to the density guidelines contained in the Comprehensive Plan or as otherwise approved by the City Council upon a recommendation from the Planning and Zoning Commission.
- (B) <u>Roof Pitch</u>. A minimum of an 8:12 roof pitch is required on all structures with the exception of sunrooms and porches, which shall have a minimum of a 4:12 roof pitch. Rear elevations may have a minimum of 6:12 roof pitch.
- (C) <u>Fencing Standards</u>. The fence standards contained in a Planned Development (PD) District ordinance shall -- at a minimum -conform to the requirements contained in <u>Section 08, Fence</u> <u>Standards</u>, of Article 08, Landscape and Fence Standards.

- (D) Landscape and Hardscape Standards.
 - (1) <u>Landscape Buffer</u>. A minimum of a 30-foot landscape buffer shall be provided adjacent to all perimeter roadways (outside of and beyond any required right-of-way dedication), and shall incorporate ground cover, a built-up berm and shrubbery along the entire length of the frontage. Berms shall have a minimum height of 30-inches and a maximum height of 48-inches. In addition, three (3) canopy trees and four (4) accent tress shall be planted per 100-feet of linear frontage.
 - (2) <u>Street Trees</u>. The Homeowner's Association (HOA) shall be responsible for the maintenance of all street trees and will be required to maintain a minimum of 14-feet vertical clearance height for any trees overhanging a public right-of-way.
 - (3) <u>Hardscape</u>. Hardscape plans indicating the location of all sidewalks and trails shall be reviewed and approved with the PD Site Plan.
- (E) <u>Open Space</u>. A minimum of 20% of the gross land area within the entire Planned Development (PD) District shall be devoted to public and private open space. Floodplains shall be counted towards open space requirement at a rate of ½-acre for every acre of dedicated floodplain. Open space for PD Districts may be satisfied by either public, private, or a combination of public and private open space. Open space requirements specified in this subsection are in addition to the requirements for site landscaping and buffering. Public open space shall be dedicated to the City. In addition, open space in a PD District shall adhere to the following:
 - <u>Preservation of Natural Areas</u>. Floodplain areas shall be preserved and maintained as open space. Significant stands of native trees and shrubs shall be preserved and protected from destruction or alteration.
 - (2) <u>Multi-Phase Developments</u>. Open space requirements shall be satisfied for each phase of a multi-phased residential development. If open space is not to be provided proportionally among phases of the development, the applicant must execute a reservation of open space in a form that will assure the City that such open space will be provided. The City may require that all open space within the district be provided prior to completion of development within the Planned Development (PD) District.
 - (3) <u>Open Space Proximity Requirements</u>. In a residential Planned Development (PD) Districts, all lots less than 12,000 SF shall be located within 800-feet of a neighborhood-oriented park or open space (*i.e. private or public*). All open space areas shall be landscaped and serve as a visual amenity and/or gathering place for socializing with neighbors.
- (F) <u>Lighting Standards</u>. Light poles shall not exceed 20-feet in total height (i.e. base and lighting standard). All fixtures shall be directed downward and positioned to contain all light within the developed area.
- (G) <u>Buried Utilities</u>. New distribution power-lines required to serve the Subject Property shall be placed underground, whether such lines are located internally or along the perimeter of the Subject Property, unless otherwise authorized by the City Council. Temporary powerlines constructed across undeveloped portions of the Subject

Property necessary to facilitate development phasing and looping may be allowed above ground, but shall not be considered existing lines at the time the area is developed, and if they are to become permanent facilities, such lines shall be placed underground pursuant to this paragraph. Franchise utilities shall be placed within a ten (10) foot public utility easement behind the sidewalk, between the home and the property line.

- (H) <u>Homeowner's Association (HOA)</u>. A Homeowner's Association shall be created to enforce the restrictions established in accordance with the requirements of <u>Chapter 38</u>, <u>Subdivisions</u>, of the <u>Municipal Code</u> <u>of Ordinances</u> of the City of Rockwall. The HOA shall also maintain all neighborhood parks, trails, open space and common areas (including drainage facilities), irrigation, landscaping, amenity center, screening fences and neighborhood signage associated with this development.
- (I) <u>Variances</u>. The variance procedures and standards for approval that are set forth in Section 9, Exceptions and Variances, of <u>Article 11,</u> <u>Development Applications and Review Procedures</u>, shall apply to all Planned Development (PD) Districts.

SUBSECTION 02.03: MINIMUM STANDARDS FOR NON-RESIDENTIAL PLANNED DEVELOPMENT DISTRICTS

Unless otherwise specified in the Planned Development (PD) District ordinance, the minimum standards for all non-residential development shall conform to the minimum standards for overlay districts, which are outlined in <u>Subsection 06.02</u>, <u>General Overlay District Standards</u>, of <u>Article 05</u>, <u>District Development Standards</u>. In cases where the standards differ by overlay district, the most restrictive standard shall apply.

SECTION 03 | PLANNED DEVELOPMENT PROCEDURES

SUBSECTION 03.01: ESTABLISHMENT OF A PD DISTRICT

- (A) <u>Zoning Amendment</u>. An application for the establishment of a PD District shall be made to the [planning and zoning] commission. The application shall:
 - (1) Be accompanied by a PD Concept Plan;
 - (2) Be accompanied by a list of proposed PD District development standards;
 - (3) Identify the city's then-current zoning district which shall apply to the extent not otherwise provided by the PD Concept Plan or by the proposed PD District development standards;
 - (4) Be accompanied by a concept plan informational statement, and traffic impact analysis unless waived by the City Council.
 - (a) Except to the extent provided by the PD Concept Plan and the PD Ordinance, development within the PD District shall be governed by all of the ordinances, rules, and regulations of the city in effect at the time of such development (*including the standards of the city's zoning district so identified in the application*). In the event of any conflict between:
 - (1) The PD Concept Plan and the PD Ordinance; and
 - (2) The then-current ordinances, rules, and regulations of the city;

- (3) the terms, provisions, and intent of the PD Concept Plan and PD Ordinance shall control. In addition, prior to action by the commission on the establishment of the PD District, the applicant shall submit a traffic impact analysis.
- (B) <u>PD Concept Plan</u>. A PD Concept Plan (*or, at the applicant's option, a PD Development Plan*) shall be processed simultaneously with the zoning amendment application, and if the zoning amendment application is approved, the PD Concept Plan (*or PD Development Plan*) shall be incorporated as part of the PD Ordinance. The graphic depictions contained on a PD Concept Plan shall be considered as regulatory standards. Each PD Concept Plan shall be prepared on one or more standard sheets of sizes of 30-inches by 42-inches or 24-inches by 36-inches and at an engineering scale of one (1) inch equals 100-feet or larger. If multiple sheets are required, an overall plan shall be submitted as well (*which may be to any scale*). Unless waived by the City Council on recommendation of the Director of Planning and Zoning, each PD Concept Plan shall graphically depict the following:
 - (1) A diagram or drawing of the boundaries of the proposed PD District;
 - (2) Proposed and existing land uses by category (including, if applicable, proposed and existing land uses by category for any sub-areas to be developed within the PD District);
 - (3) Proposed density by type of residential uses, including the maximum numbers of dwelling units for residential uses other than single-family detached, and lot sizes for single-family detached;
 - (4) Proposed estimated total floor area and floor area ratios by category of nonresidential uses, together with residential view analysis, if any;
 - (5) Proposed configuration of public and private open space serving the development, showing the relationship to the city's parks and open space plan, including trail system and access points to the trail system, estimated dimensions and approximate area, and areas to be dedicated to the public or to a private maintenance organization, if known;
 - (6) Proposed and existing thoroughfares, boulevards and roadways;
 - (7) To the extent known for adjoining land, existing land uses (by zoning district), existing thoroughfares; and existing open space for such adjoining land; and
 - (8) A general plan for circulation of traffic and pedestrians within and external to the development, including designated points of access.
- (C) <u>Concept Plan Informational Statement</u>. A PD Concept Plan shall be accompanied by an informational statement containing the information set forth below. If the zoning amendment application is approved, the informational statement shall not be binding on the applicant or the land owner and shall not be considered part of the PD Concept Plan or the PD Ordinance. Informational statements shall be updated concurrently with any amendment to the PD Concept Plan and with each PD Development Plan. Each statement shall include the following:



- (1) A general statement setting forth how the proposed PD District will relate to the city's Comprehensive Plan;
- (2) The total acreage within the proposed PD District;
- (3) If the development is to occur in phases, a conceptual phasing plan that identifies the currently anticipated general sequence of development, including the currently anticipated general sequence for installation of major capital improvements to serve the development; and
- (4) An aerial photograph with the boundaries of the PD Concept Plan clearly delineated.
- (D) <u>Proposed PD Development Standards</u>. Proposed PD District development standards shall be processed simultaneously with the zoning amendment application, and if the zoning amendment application is approved, such standards shall be incorporated as part of the PD Ordinance. Such proposed development standards may include (but shall not be limited to) uses; density; lot size; lot dimensions; setbacks; coverage; height; landscaping; lighting, fencing, parking and loading; signage; open space; drainage; and utility and street standards. Any graphic depictions used to illustrate such standards, unless otherwise provided in the PD Ordinance, shall be considered as regulatory standards.
- (E) <u>Traffic Impact Analysis</u>. Prior to or simultaneous with submission of an application for the establishment of a PD District, the applicant shall submit to the City Engineer a traffic impact analysis for the proposed PD District, unless waived by the City Council. The analysis must be approved by the City Council prior to or concurrently with the approval by the City Council of the PD District. The traffic analysis shall not be considered part of the PD Concept Plan or the PD Ordinance but may be used to condition the density or intensity of uses or the timing of development within the district based upon the existence of a supporting roadway network adequate to accommodate the traffic expected to be generated. The traffic impact analysis shall be updated with each PD Site Plan.
- (F) <u>Complete Application</u>. No application for the establishment of a PD District shall be deemed to be filed with the city until the Director of Planning and Zoning has determined that the PD Concept Plan is complete, that the proposed PD District development standards have been identified, a traffic impact analysis has been submitted, and that the informational statement is complete. Fifteen copies of all such materials shall be submitted.
- (G) <u>Commission Recommendation</u>. The commission, after notice and public hearing in accordance with this Unified Development Code (UDC) procedures, shall formulate its recommendation with respect to establishment of a PD District. The recommendation of the commission shall be forwarded to the City Council for decision.
- (H) <u>Council Decision</u>. Following receipt of the commission's recommendation, the City Council, after notice and public hearing in accordance with the Unified Development Code (UDC) procedures, shall conduct a public hearing and shall approve, approve with conditions, or deny the application for establishment of the PD District.
- <u>Approval Criteria</u>. Based upon the PD Concept Plan, the commission, in making its recommendations to the City Council, and the City Council, in determining whether the PD District should be

established, shall consider whether the following criteria have been met:

- The plan of development is generally consistent with the city's Comprehensive Plan (as such plan may be amended prior to or concurrently with approval of the PD District);
- (2) Proposed uses and the configuration of uses are compatible with existing and planned adjoining uses;
- (3) The general arrangement of streets conforms to the city's thoroughfare plan (as such plan may be amended prior to or concurrently with approval of the PD District);
- Proposed uses, development densities and intensities, and development regulations are generally consistent with this Article;
- (5) The configuration of the proposed open space serving the development is consistent with the city's parks and open space plan (as such plan may be amended prior to or concurrently with approval of the PD District);
- (6) The amenities proposed justify proposed densities or intensities;
- (7) The proposed plan of development furthers the public health, safety and general welfare of the community; and
- (8) The traffic impact analysis demonstrates that the capacity of the proposed roadways shown on the proposed PD Concept Plan, together with any roadways within related PD Districts and the supporting roadway network, are adequate to accommodate the traffic expected to be generated by the uses, densities and intensities of use shown on the PD Concept Plan in and authorized in the PD Ordinance in a timely and efficient manner.
- (J) <u>Conditions</u>. The commission may recommend, and the City Council may require, such conditions to the establishment of a PD District and to the approval of a PD Concept Plan as are reasonably necessary to ensure that the purposes of the district and the approval criteria for the PD Concept Plan are met. Such conditions may include the requirement of a PD Development Plan.
- (K) <u>Adopting Ordinance</u>. The PD Ordinance shall include the PD Concept Plan as an exhibit to this Article and shall include the following:
 - (1) A statement of the purpose and intent of the PD District;
 - (2) A metes and bounds description of the land within the PD District;
 - (3) A list of the specific land uses permitted within the PD District, together with a description of the sub-areas, if any, in which such uses are allowed;
 - (4) The maximum density or intensity of each permitted land use;
 - (5) A list of all the PD District development standards, together with necessary graphic illustrations;
 - (6) Identification of the city's then-current zoning district standards that shall apply to the extent not otherwise provided by the PD Concept Plan or PD Ordinance;

- (7) Identification of the development standards, if any (whether in the PD Ordinance or in the then-existing ordinances, rules, or regulations of the city), that may be deferred for specification until approval of a PD Development Plan or that may be varied by the City Council as part of the approval process for a PD Site Plan;
- (8) Unless otherwise identified on the PD Concept Plan, the general location and size of open space serving the development, including any proposed dedication of open space to the public or to a maintenance organization;
- (9) Provisions governing amenities, if any, to justify densities or intensities;
- (10) Such additional conditions as are established by the City Council to ensure that the PD District and PD Concept Plan are consistent with the purposes of the district and the approval criteria for the concept plan.

SUBSECTION 03.02: PD DEVELOPMENT PLANS

If the City Council requires as a condition of establishing the PD District and approving a PD Concept Plan that PD Development Plans be submitted prior to submittal of a PD Site Plan, a PD Development Plan may be prepared and submitted for the entire development at one time or for individual phases of development. Each required copy of the PD Development Plan shall be accompanied by [1] a development plan informational statement and [2] a preliminary drainage study for the area covered by the proposed plan. If deemed necessary by the City Engineer or Director of Planning and Zoning, the applicant for a PD Development Plan shall also submit an updated traffic impact analysis prior to commission action.

- (A) Submittal Requirements for PD Development Plans.
 - Approximations of the following: site boundaries and dimensions, lot lines, site acreage and square footage, and distances to the nearest cross streets;
 - (2) Location map, north arrow, title block and site data summary table;
 - (3) Existing land uses and zoning classifications on adjacent properties;
 - (4) Preliminary tree survey;
 - (5) Any features omitted from the PD Concept Plan upon City Council authorization; and
 - (6) Such additional features as are necessary to ensure compliance with conditions established by the City Council to be satisfied by the development plan.
- (B) <u>PD Development Standards</u>. Development standards that were not specified in the PD Ordinance, as authorized by the City Council, shall be submitted and approved as an amendment to the PD Ordinance and incorporated therein, in conjunction with approval of the PD Development Plan.
- (C) <u>Development Plan Informational Statement</u>. Each PD Development Plan shall be accompanied by an informational statement containing the information set forth below. Informational statements shall be updated concurrently with any amendment to a PD Development

Plan and with each PD Site Plan. Each informational statement shall include the following:

- (1) Name and address of landowner and date of preparation of the PD Development Plan;
- (2) Name and address of architect, landscape architect, planner, engineer, surveyor, or other persons involved in the preparation of the PD Development Plan;
- (3) A table listing the specific permitted uses proposed for the property, and, if appropriate, the boundaries of the different land uses and the boundary dimensions;
- (4) Development standards for each proposed land use, as follows:
 - (a) Minimum lot area;
 - (b) Minimum lot width and depth;
 - (c) Minimum front, side, and rear yard areas;
 - (d) Maximum height of building; and
 - (e) Maximum building coverage;
- (5) A list of the development standards, if any (whether in the PD Ordinance or in the then-existing ordinances, rules, or regulations of the city that apply to development within the PD District), for which the applicant is seeking amendment by the City Council as part of the PD Development Plan approval process;
- (6) If the City Council approval of any height increase is being requested, a view analysis of the impact of such requested variance on adjacent residential areas of the city;
- (7) Preliminary and approximate building locations and building footprints;
- (8) Preliminary elevations and perspectives to show the relationship of building heights to surrounding topography;
- (9) Location of parking areas and structures for multi-family and nonresidential uses, including areas for off-street parking;
- (10) A detailed description of how open space serving the development will be satisfied for the phase of development represented by the PD Development Plan, including any proposed dedications of open space to the public or to a private maintenance organization;
- (11) If the PD Development Plan is a phase of the project (as described in the applicant's original informational statement submitted with the PD Concept Plan), depiction of the area subject to the development in relation to the then-current phasing plan, together with any updates of the then-current phasing plan that was submitted as part of the applicant's original informational statement; and
- (12) A list identifying each proposed addition or amendment to the PD Ordinance.
- (D) <u>Preliminary Drainage Study</u>. Each PD Development Plan shall be accompanied by a preliminary drainage study for the area covered by the study. The study shall be prepared by a professional engineer



licensed in the State of Texas and experienced in the study of drainage issues.

- (1) *Purpose.* The purposes of the drainage design policies are to prevent flooding of adjacent properties, owned by third parties and to regulate water surface elevations and peak discharges. Development within the PD District shall not produce any increase in the water surface elevation (either upstream or downstream) due to a five (5) year, ten (10) year, 50-year, or 100-year storm. If the discharge from the area proposed for development would increase the water surface elevation above predevelopment conditions on any property owned by third parties due to any of such storms, then such peak discharge must be regulated to the extent necessary to eliminate the increased water surface elevation. The regulation of discharges to eliminate such increases may be achieved using either on-site or off-site stormwater management facilities (such as detention areas, retention areas, and infiltration and sedimentation ponds).
- (2) <u>Content</u>. The preliminary drainage study shall:
 - (a) Contain a topographical map of the area proposed for development to a scale not smaller than one (1) inch equals 200 feet;
 - (b) Generally, describe how the proposed development will comply with the drainage design policies set forth below;
 - (c) Include all information deemed necessary by the preparing engineer to support his determination that the proposed development will comply with the drainage design policies; and
 - (d) Include all information reasonably requested by the City Engineer to support his review of the preliminary drainage study.
- (E) <u>Updated Traffic Impact Analysis</u>. If deemed necessary by the City Engineer or if required by the PD Ordinance, the applicant for a proposed PD Development Plan shall submit an updated traffic impact analysis prior to action by the commission. The purpose of the updated analysis is to determine whether the traffic estimated to be generated by the development shown on the proposed PD Development Plan will necessitate specific on-site or adjacent traffic improvements (*e.g., turn lanes, stacking lanes, signalization, etc.*) and to determine whether conditions attached to the concept plan based on the original traffic impact analysis have been met.
- (F) <u>Commission Recommendation</u>. The commission, after notice and public hearing in accordance with this Unified Development Code (UDC) procedures, shall recommend to the City Council whether to approve, approve with conditions, or disapprove each PD Development Plan, together with each proposed amendment to the PD Ordinance.
- (G) <u>Council Decision</u>. Upon receipt of the commission's recommendation, the City Council, after notice and public hearing in accordance with this Unified Development Code (UDC) procedures, shall approve, approve with conditions, or disapprove each PD Development Plan and each proposed addition or amendment to the PD Ordinance.

- (H) <u>Approval Criteria</u>. The commission, in making its recommendation to the City Council, and the City Council, in acting upon each PD Development Plan and proposed addition or amendment to the PD Ordinance, shall determine whether the proposed PD Development Plan and ordinance addition or amendment meets the following criteria:
 - (1) The plan generally is consistent with the approved PD Concept Plan (*including open space, trails, and thoroughfares*);
 - (2) The plan generally is consistent with the development standards set forth in the PD Ordinance;
 - (3) The plan satisfies any conditions established by the City Council in the PD Ordinance relating to development plan approval;
 - (4) The plan is generally consistent with the standards and conditions of this Unified Development Code (UDC) and of other ordinances, rules and regulations of the City (to the extent that such standards and conditions are applicable to development within the PD District);
 - (5) The traffic estimated to be generated by the plan is generally consistent with the original, City Council approved traffic impact analysis and any conditions to be satisfied at the time of the development plan approval have been met;
 - (6) The plan includes the necessary on-site or adjacent traffic improvements to accommodate traffic generated by the plan (e.g., turn lanes, stacking lanes, signalization, etc.); and
 - (7) The preliminary drainage study for the plan indicates that the proposed development can be achieved without increasing the upstream or downstream water surface elevation on property owned by third parties and that detention and drainage areas can be improved in a natural manner.
- <u>Conditions</u>. The commission may recommend, and the City Council may require, such conditions to the approval of a PD Development Plan as are reasonably necessary to ensure that the approval criteria are met.
- (J) <u>Approving Ordinance</u>. The development plan shall be incorporated within an ordinance amending the PD Ordinance and the concept plan. The amending ordinance shall set forth all standards necessary for development of the land subject to the development plan that were not included in the PD Ordinance. The amending ordinance also shall repeal or amend any conditions that were attached to the PD Ordinance that have been satisfied as a result of approving the development plan and associated amendments.

SUBSECTION 03.03: PD SITE PLANS

- (A) <u>Delegation to Commission</u>. The commission hereby is delegated the authority to approve, conditionally approve, or deny PD Site Plans and all amendments thereto, subject to appeal to the City Council. Any site plan subject to a request for variances or other modifications that are reserved for the City Council by these PD regulations shall be decided by the City Council upon recommendation of the commission.
- (B) <u>Submittal Requirements</u>. The following requirements apply to each application for PD Site Plan approval:

- (1) <u>Size</u>. PD Site Plans shall be prepared on one or more standard sheets of sizes of 30-inches by 42-inches or 24-inches by 36inches and at an engineering scale of one (1) inch equals 100feet or larger. If multiple sheets are required, an overall plan shall be submitted as well (*which may be to any scale*). PD Site Plans shall be prepared by a registered engineer, architect, or landscape architect.
- (2) General Information.
 - (a) North arrow;
 - (b) Total site acreage;
 - (c) Submission date;
 - (d) Scale (written and graphic);
 - (e) Vicinity map;
 - (f) Names, addresses, and telephone numbers of designer, engineer, developer, and owner;
 - (g) A boundary survey of the site with the location of proposed land uses;
 - (h) Adjacent subdivision names and property lines; and
 - (i) Adjacent land uses and structures.
- (3) <u>Structures</u>.
 - Location, dimensions, and use of all existing facilities and proposed building sites;
 - (b) Setback and separation distances between building sites;
 - (c) Proposed construction type and facade materials for all multi-family and nonresidential buildings (*the commission may require elevations and perspective drawings*);
 - (d) Proposed density of each use;
 - (e) Proposed location of screening along public roadways shown on the PD Concept Plan;
 - (f) Location and types of signs, including lighting and heights;
 - (g) Elevation drawings citing proposed exterior finish materials; and
 - (h) Location of solid waste collection facilities.
- (4) <u>Streets and Sidewalks</u>.
 - (a) Location and width of all rights-of-way and easements;
 - (b) Location and dimensions of all pavement and curbing;
 - (c) Location and width of all sidewalks;
 - (d) Location and width of all ingress/egress points;
 - (e) Location and width of all medians and median breaks;
 - (f) Location of any special traffic regulation facilities;
 - (g) Location of fire lanes; and
 - (h) Street names on proposed streets.
- (5) Off-street parking and loading areas.

- (a) Number, location, and dimension of spaces;
- (b) Type of surface material of parking facility;
- (c) Dimension of aisles, driveways, maneuvering areas, and curb return radii;
- (d) Distance between spaces and adjacent rights-of-way;
- (e) Location of all existing and proposed fire lanes and hydrants; and
- (f) Proposed lighting diagram.
- (6) Landscaping
 - (a) Location and size of major tree groupings and existing hardwood trees of four (4) inches caliper or greater, and other protected trees as specified in <u>Article 09, Tree</u> <u>Preservation</u>, noting whether they are to be removed or retained;
 - (b) Location and size of proposed plant materials, including paving, together with type and species of plants;
 - (c) Number and type of each landscape element;
 - (d) Height and type of all fencing or buffering;
 - (e) Height of all planters, sculptures, and decorative screens;
 - (f) Location and type of trash receptacle screening;
 - (g) Location and type of lighting for streets, signage, and parking areas; and
 - (h) Location of visibility triangles, where required.
- (7) <u>Drainage</u>
 - (a) Direction of water flow;
 - (b) Quantity of on-site and off-site water generation;
 - (c) Topographic contours at a minimum of five (5) foot intervals;
 - (d) Points of concentrated water discharge;
 - (e) Areas where special design and construction may be necessary due to slope or soil conditions;
 - (f) Location and design of all water detention and drainage areas; and
 - (g) Drainage ways, creeks, and limits of the 100-year floodplain and floodway as shown on current FEMA mapping or the city's master drainage plan, including location and acreage, together with a general plan for accommodating flood waters and drainage.
- (8) Preliminary Service Plan.
 - (a) A preliminary drainage plan of the area showing the size and location of each existing and proposed drainage way and retention or detention area. If no development plan has been required and approved by the City Council, the drainage plan shall incorporate the requirements of the preliminary drainage study;
 - (b) The proposed method of providing water and sewer service; and

- CITY OF ROCKWALL | UNIFIED DEVELOPMENT CODE
- (c) If no development plan has been required and approved by the City Council, an updated traffic impact analysis.
- (9) <u>Special Exceptions</u>. A list of the development standards, if any (whether in the PD Ordinance or in the then-existing ordinances, rules, or regulations of the city that apply to development within the PD District), for which the applicant is seeking a special exception by the City Council as part of the PD Site Plan approval process.
- (C) <u>Commission Decision</u>. The commission shall approve, approve subject to conditions, or deny each PD Site Plan.
- (D) <u>Approval Criteria</u>. The commission, in approving, conditionally approving, or denying a PD Site Plan, shall consider the following criteria:
 - The plan complies with the applicable PD Concept Plan or development plan, if any, and with the PD Ordinance, expressly including conditions attached to the concept plan, development plan or PD Ordinance;
 - (2) The plan complies with the standards and conditions of this Unified Development Code (UDC) and other ordinances, as well as other rules and regulations of the City (to the extent that such standards and conditions are applicable to development within the PD District);
 - (3) If no development plan was required and approved by the City Council, the traffic estimated to be generated by the plan is generally consistent with the original City Council-approved traffic impact analysis;
 - (4) If no development plan was required and approved by the City Council, the plan includes the necessary on-site or adjacent traffic improvements to accommodate traffic generated by the plan (*e.g., turn lanes, stacking lanes, signalization, etc.*);
 - (5) If no development plan was required and approved by the City Council, the preliminary drainage study for the plan indicates that the proposed development can be achieved without increasing the upstream or downstream water surface elevation on property owned by third parties and that detention and drainage areas can be improved in a manner approved by the City Council; and
 - (6) Landscaping promotes continuity and unity consistent with the landscape plan for the development and encourages views to public open space and public landmarks.
- (E) <u>Conditions</u>. The commission, or the City Council on appeal, may establish such conditions to the approval of a PD Site Plan as are reasonably necessary to ensure that the approval criteria are met.
- (F) <u>Appeal from Commission Action</u>. If the commission approves a PD Site Plan with conditions or if it disapproves a PD Site Plan, the applicant may appeal the decision to the City Council by filing a written request with the city secretary within ten (10) days after the commission's decision.
- (G) <u>Variances</u>. The granting of variance for Planned Development District regulations shall be the purview of City Council, not the board of adjustment. If the applicant requests a variance from PD Ordinance standards or other ordinance requirements, the variance

request will be forwarded to the City Council with the commission's recommendation for decision. Procedures and criteria for approval shall be those applicable to special exceptions under <u>Section 09.01</u>, <u>Exceptions to the General Standards</u>, <u>Article 11</u>, <u>Development Applications and Review Procedures</u>.

SUBSECTION 03.04: AMENDMENT OF PD PLANS

- (A) <u>PD Concept Plans</u>. PD Concept Plans (excluding informational statements) are considered part of the PD Ordinance. Any amendment to a PD Concept Plan shall be considered a zoning change, and the provisions of <u>Chapter 211</u>, <u>Municipal Zoning Authority</u>, of the Local Government Code relating to notices, public hearings, and written protests for changes in zoning districts or regulations shall apply. If a PD District is established subject to approval of PD Development Plans, the provisions of this subsection shall apply to such PD Development Plan.
- (B) <u>PD Site Plans</u>. PD Site Plans are not considered part of a PD Ordinance. Except as otherwise provided, any amendment to an approved PD Site Plan must be approved by the Planning and Zoning Commission. However, *minor modifications* to any PD Site Plan may be approved by the Director of Planning and Zoning. If the Director of Planning and Zoning believes that a request for *minor modification* entails a significant change in the site plan, he may refer the request to the commission for determination. A *minor modification* to a PD Site Plan is defined as any modification that does not:
 - (1) Alter the basic relationship of proposed development to adjacent property;
 - (2) Change the uses permitted;
 - (3) Increase the maximum density, floor area, or height;
 - (4) Decrease the amount of off-street parking, unless parking remains sufficient in number and conforms to this Articles' requirements; or
 - (5) Reduce the minimum yards or setbacks.

SUBSECTION 03.05: PERIODIC REVIEW

- (A) <u>Applicability</u>. Each tract of land not yet fully developed, for which (PD) Planned Development District zoning has been granted, shall be reviewed by the Planning and Zoning Commission in order to make inquiry and ascertain the following:
 - (1) Whether a preliminary plan and/or development plan can reasonably be expected to be filed;
 - (2) If a preliminary plan and/or development plan can be reasonably expected to be filed at any time within the two (2) year interval as set out herein;
 - (3) Whether the granted uses for the tract of land under consideration continues to have a desired relationship with the surrounding area; and
 - (4) If such density and other design standards originally granted are in accordance with the current community growth patterns and values.

- (B) <u>Determination</u>. If, upon inquiry and review, the Planning and Zoning Commission finds that a particular tract of land zoned Planned Development (PD) District is not reflective of current community growth patterns or community design policies, or is not in accordance with the Comprehensive Plan, it may request the City Council to initiate hearings on the particular tract of land to consider:
 - (1) Reform or modification of the PD District on the particular tract; or
 - (2) Change the zoning to a more suitable land use classification.
- (C) <u>Frequency</u>. The Planning and Zoning Commission shall review each tract of land for which Planned Development zoning has been granted beginning in January of each year, at least on two (2) year intervals. The Planning and Zoning Commission may review certain tracts (for which Planned Development zoning has been granted) more frequently if it determines such review is necessary.

SECTION 04 | EFFECT ON EXISTING PD'S

SUBSECTION 04.01: DISTRICT AMENDMENTS

If an amendment is proposed -- after the effective date of the Unified Development Code (UDC) from which this Article is derived -- to any Concept Plan, Development Plan, Site Plan or Planned Development Ordinance approved prior to the effective date of the ordinance from which this Article is derived under prior development regulations, the provisions of this Article shall apply to those amendments.

SUBSECTION 04.02: SITE PLANS

For any PD District established under prior planned development regulations for which at least one (1) site plan has been approved pursuant to such prior regulations, the provisions of this Article shall not apply, except that procedures related to approval of PD Site Plans pursuant to this Article shall apply to any application for PD Site Plan approval submitted more than 30-days after the effective date of this Article.

SECTION 05 | AMENDMENTS TO APPROVED PD APPLICATIONS

SUBSECTION 05.01: PROCESSING AMENDMENTS

- (A) Amendments to all applications and approvals shall be processed in the same manner as the original application. However, the applicant shall submit a summary of all elements that are proposed to be changed along with the revised plans and application.
- (B) Notwithstanding the above, the Director of Planning and Zoning may approve minor modifications in an approved site plan or PD Site Plan administratively, provided that they do not:
 - (1) Alter the basic relationship of proposed development to adjacent property;
 - (2) Change the uses permitted;
 - (3) Increase the maximum density, floor area, or height;
 - (4) Decrease the amount of off-street parking, unless parking remains sufficient in number and conforms to this Articles' requirements;
 - (5) Reduce the minimum yards or setbacks; or

(6) Detrimentally change or alter the characteristics of the elevation drawings or site plan as approved, but rather allow for some flexibility in minor modification to same.

ARTICLE 11 | DEVELOPMENT APPLICATIONS AND REVIEW PROCEDURES

SECTION 01 | GENERAL SECTION 02 | ZONING SECTION 03 | SITE PLANS SECTION 04 | PLATS SECTION 05 | MISCELLANEOUS CASES SECTION 06 | CERTIFICATE OF APPROPRIATENESS (COA) SECTION 06 | CERTIFICATE OF APPROPRIATENESS (COA) SECTION 07 | BUILDING PERMIT FEE WAIVER SECTION 08 | SMALL MATCHING GRANTS SECTION 09 | EXCEPTIONS AND VARIANCES SECTION 10 | FEE SCHEDULE





SUBSECTION 01.01: PRE-APPLICATION MEETING

An applicant proposing to [1] establish a land use requiring a Specific Use Permit (SUP) on a property or properties, [2] the subdivision or assembly of property or properties, [3] the change in zoning classification of a property or properties, or [4] any other development related activity in the City of Rockwall is encouraged to request a Pre-Application Meeting with the Development Review Committee (DRC). Prior to a Pre-Application Meeting Request form and provide a concept plan showing the proposed development activities in as much detail as possible. Based on the information provided by the applicant, the DRC will provide initial comments concerning the merits of the proposed development and inform the applicant of any additional requirements that will need to be addressed in the preparation of a development application.

SUBSECTION 01.02: SUBMISSION OF AN APPLICATION

- (A) <u>Authority to Submit an Application</u>. Unless otherwise stated in this Article, the following shall apply when submitting an application for a request:
 - (1) Development Application. All zoning, site plan, platting, and miscellaneous cases shall be initiated by the owner of the affected property or his/her authorized representative who files a Development Application and pays the appropriate fee.
 - (2) Historic Preservation Advisory Board Application. All Certificate of Appropriateness (COA), small matching grant, and building permit fee waiver requests shall be initiated by the owner of the affected property or his/her authorized representative who files a Historic Preservation Advisory Board Application.
 - (3) Board of Adjustments Application. All variance and special exceptions to be considered by the Board of Adjustments (BOA) shall be initiated by the owner of the affected property or his authorized representative or any aggrieved party who files the required application and pays the appropriate fee, or by any person aggrieved by the decision of an administrative officer with authority over any matter that can be appealed to the Board of Adjustments (BOA) per <u>Subsection 04.03</u>, <u>Jurisdiction</u>, of Article 02, <u>Development Review Authority</u>, by an officer of the City, or appropriate board/commission of the City.
- (B) <u>Ownership</u>. In the event that the ownership stated on an application is different than the ownership shown on the City's Certified Tax Roll, the Director of Planning and Zoning may require additional written proof of ownership be provided with an application.
- (C) <u>Submission Development Application</u>. All application requests to be considered by the Historic Preservation Advisory Board (HBAP), Board of Adjustments (BOA), Planning and Zoning Commission and/or the City Council, shall be initiated by filing an application with the Director of Planning and Zoning or his/her designee. All applications shall be required to be submitted on the official submittal date. Applications received on a date other than an official submittal date shall not be accepted and shall be returned to the applicant.

- (D) <u>Completed Application</u>. To ensure the submission of adequate information, the Director of Planning and Zoning is hereby empowered to maintain and distribute a list of specific submittal requirements that constitutes a completed application. Any application that does not provide all items required by the Director of Planning and Zoning shall be considered to be incomplete, and shall not be accepted by the City. These requirements may be modified by the Director of Planning and Zoning as deemed necessary.
- (E) <u>Plans and Exhibits</u>. All plans, surveys, plats, and/or other exhibits submitted as part of any application shall be prepared by a registered architect, engineer, landscape architect, surveyor, planner, or other design professional.

SUBSECTION 01.03: APPLICATION WITHDRAWAL

Any request for the withdrawal of an application must be submitted in writing to the Director of Planning and Zoning or his/her designee. If an application requires notice to be published in the newspaper and/or notifications of a public hearing sent to affected property owners, such request for withdrawal of an application must be placed on the public hearing agenda and acted upon by the applicable body. In all requests for withdraw, application fees will not be refunded except in cases where the Director of Planning and Zoning determines that an application was [1] submitted in error, or [2] the fee paid exceeds the amount due under the provisions of <u>Section 10, *Fee Schedule*</u>. In cases where the fee paid exceeds the amount due, only the amount of the overpayment may be refunded.

SUBSECTION 01.04: DENIAL OF AN APPLICATION

Unless otherwise stated in this Article, if an application for site plan, plat, miscellaneous case, Certificate of Appropriateness (COA), small matching grant, or building permit fee waiver is denied with prejudice by the Historic Preservation Advisory Board (HPAB), Planning and Zoning Commission, or City Council, a new application for the same request may not be submitted for the same lot or tract of land -- or any portion thereof -- for a period of one (1) year unless the request is deemed to be more restrictive or less intense than the previously denied request. A failure to indicate that a denial is with or without prejudice, in making a motion to deny, shall be consider a denial with prejudice.

SUBSECTION 01.05: REAPPLICATION

A request for site plan, plat, miscellaneous case, Certificate of Appropriateness (COA), small matching grant, or building permit fee waiver which has been previously denied with prejudice by the Historic Preservation Advisory Board (HPAB), Planning and Zoning Commission, or City Council may be resubmitted within one (1) year if there is: [1] An actual change in condition relating to the lot or tract of land -- or any portion thereof -- or any surrounding properties, or [2] the new request is more restrictive or less intense than the previous request. In this event, the applicant must submit a written request to the Director of Planning and Zoning detailing the change in condition or the more restrictive/less intense request. The Director of Planning and Zoning or his/her designee will review the claim and report to the Planning and Zoning Commission whether or not such request meets the aforementioned criteria. Upon hearing this report, the Planning and Zoning Commission shall either grant or deny the request to refile an application for site plan, plat,

CITY OF ROCKWALL | UNIFIED DEVELOPMENT CODE

miscellaneous case, Certificate of Appropriateness (COA), small matching grant, or building permit fee waiver.

SECTION 02 | ZONING

SUBSECTION 02.01: AUTHORITY

- (A) <u>Authority to Amend the Zoning Map and Unified Development Code</u> (UDC). The City Council may from time-to-time -- on its own motion or at the request of the Planning and Zoning Commission or Director of Planning and Zoning -- direct the Director of Planning and Zoning to prepare amendments, changes, and/or supplements to the regulations contained in the Unified Development Code (UDC), and/or the boundaries or designations specified on the City's Zoning Map.
- (B) <u>Authority to Request Changes to the Zoning Map</u>. A request that proposes a change to the City's Zoning Map (*i.e. zoning changes and Specific Use Permits*) may be requested by the:
 - (1) City Council;
 - (2) Planning and Zoning Commission;
 - (3) Director of Planning and Zoning;
 - (4) Owner of real property located within the corporate boundaries of the City of Rockwall; or
 - (5) Authorized representative of an owner of real property located within the corporate boundaries of the City of Rockwall.
- (C) <u>Authority to Order Changes to the Unified Development Code</u> (<u>UDC</u>). Changes to the Unified Development Code (UDC) may be ordered by the:
 - (1) City Council;
 - (2) Planning and Zoning Commission; or
 - (3) Director of Planning and Zoning.

SUBSECTION 02.02: SPECIFIC USE PERMITS (SUP)

- (A) Purpose. The purpose of a Specific Use Permit (SUP) is to allow discretionary consideration of certain uses that would typically be considered incompatible within certain locations of a zoning district, but may become compatible with the addition of special provisions, conditions or restrictions. A SUP does not change the base zoning; it allows a particular use that would not normally be permitted in that zoning district. The SUP requirement for any land use is identified in the Permitted Land Use table contained in Article 04, Permissible Uses, of this Unified Development Code (UDC). The discretionary SUP procedure is designed to enable the Planning and Zoning Commission and the City Council to impose conditions upon such uses and structures that are designed to avoid, minimize or mitigate potentially adverse effects upon the community or other properties in the vicinity of the proposed use or structure, and to deny requests for a SUP when it is apparent that a proposed use or structure will or may occasionally harm the community or cause injury to the value, lawful use, and reasonable enjoyment of other properties in the vicinity of the proposed use or structure.
- (B) <u>Operational Conditions</u>. In considering a SUP, staff and/or the Planning and Zoning Commission may recommend and the City

Council may adopt additional conditions and operational constraints to ensure compatibility with adjacent land uses. These additional conditions and operational constraints will be incorporated into the SUP ordinance, and may relate to: [1] a property's specific site conditions, [2] increased performance standards, [3] compatibility with adjacent properties, [4] mitigation of potentially negative or adverse effects of a request, and [5] anything that could have a negative impact on the public's health, safety and general welfare.

- (C) <u>Compliance</u>.
 - (1) In considering a Special Use Permit (SUP) application, the Planning and Zoning Commission may recommend, and the City Council may impose such conditions, safeguards and restrictions upon the premises benefited by the special use as may be necessary to avoid, minimize, or mitigate any potentially injurious effect of such special uses upon other property in the neighborhood, and to carry out the general purpose and intent of this ordinance. Such conditions shall be set out in the ordinance approving the SUP.
 - (2) Prior to a SUP being issued, the property owner of the affected property shall agree, comply and be bound to the conditions and operational constraints approved by the City Council and contained in the SUP ordinance.
 - (3) A SUP is considered to be transferable from property owner to property owner for a specific property; however, the conditions and operational constraints of the SUP shall remain in effect and be applicable to the new property owner(s) and/or occupant(s). SUPs cannot be transferred from property to property.
- (D) <u>Abandonment, Expiration and Revocation of a Specific Use Permit</u> (<u>SUP</u>).
 - (1) Abandonment. A SUP approved by the City Council that remains vacant or inactive for a period of one (1) year shall be deemed to be abandoned and shall automatically expire. Vacancy or inactivity can be determined by the following:
 - (a) The water and/or electrical services have been disconnected or discontinued on the property; and/or
 - (b) The subject property (*e.g. lease space, parcel or parcels of land, lot, tract etc.*) is unoccupied; and/or
 - (c) The use is abandoned due to the issuance of a Certificate of Occupancy (CO) for a use other than (*and exclusive from*) the use approved with the SUP.
- (E) <u>Expiration</u>. A Specific Use Permit (SUP) shall automatically expire due to inactivity if:
 - (1) A building permit has not been issued within one (1) year of the approval date of the SUP ordinance, and/or a Certificate of Occupancy (CO) has not been issued within one (1) year of a building permit due to inactivity on the site (inactivity in this case is defined as no progress towards construction for six [6] months), or one (1) year of the approval date of this ordinance if no building permit is necessary; or

CITY OF ROCKWALL | UNIFIED DEVELOPMENT CODE

- (2) A building permit or Certificate of Occupancy (CO) expires, is terminated or revoked under the requirements of the Codes of the City of Rockwall.
- (F) <u>Revocation</u>. The City Council reserves the right to revoke or rescind any SUP in which the business, property or property owner operating under the guidelines of the SUP ordinance fails to meet the minimum operation requirements set forth in the Specific Use Permit (SUP) ordinance and/or outlined in the Unified Development Code or the Rockwall Municipal Code of Ordinances. The procedure for revocation or rescinding a Specific Use Permit (SUP) shall be the same procedure for requesting a new Specific Use Permit (SUP).
- (G) <u>Extension of a Specific Use Permit (SUP)</u>. Upon recommendation from the Planning and Zoning Commission, the City Council may grant a one (1) time extension to the expiration requirements stated above for a period not to exceed one (1) year. To apply for an extension a property owner shall file a written request with the Director of Planning and Zoning or his designee at least ninety (90) days prior to the expiration date. Extension requests shall not require a public hearing. No additional extension shall be granted without complying with the notice and hearing requirements for an initial application for a SUP.
- (H) Existing Specific Use Permits (SUP) and Conditional Use Permits (CUP). Specific Use Permits (SUP) and Conditional Use Permits (CUP) in existence at the time this section was adopted by the City Council shall automatically terminate one (1) year from the adoption date of this section if a building permit -- or a Certificate of Occupancy (CO) if no building permit is necessary -- has not been issued or an extension is not requested under Subsection 02.02(E).

SUBSECTION 02.03: PROCEDURES FOR ZONING APPLICATIONS

All zoning applications (*i.e. zoning changes, Specific Use Permits, and text amendments*) shall be subject to the following procedures:

- (A) Notice of Public Hearing.
 - (1) Notice of Public Hearing for Zoning Changes and Specific Use Permits (SUP's). Written notice of all public hearings for zoning changes and Specific Use Permits (SUP's) shall be sent to all property owners listed on the certified tax roll, and to the actual property address if the property owner does not reside at the physical address, for properties within a distance of at least 500-feet from the boundaries of the subject property at least ten (10) days prior to the public hearing date. Such notice shall be sent via first class mail and display a stamp on the outside of the envelope with the wording Zoning Change Requested. In cases that require notices to be sent to a multi-family property, written notice shall be sent to the property owner and the leasing office of the housing complex or apartment building (i.e. individual notices to each unit are not required). In addition, written notice shall be sent to all known Homeowners Association (HOA) representative(s) within 1,500-feet of the subject property at least ten (10) days prior to the public hearing date.
 - (2) <u>Newspaper Notice for Zoning Changes and Specific Use</u> <u>Permits (SUP's)</u>. Notice of all public hearing for zoning changes and Specific Use Permits (SUP's) shall be published

in a newspaper of general circulation in the City announcing the time and date of the public hearing a minimum of ten (10) days prior to the date of the public hearing.

- (3) <u>Newspaper Notice for Text Amendments</u>. Notice of all public hearing for a text amendment to the Unified Development Code (UDC) shall be published in a newspaper of general circulation in the City announcing the time and date of the public hearing a minimum of 15-days prior to the date of the public hearing.
- (B) <u>Conduct of a Public Hearing</u>. Subject to the presiding officer's inherent authority to conduct a meeting, a public hearing shall generally be conducted in the following manner:
 - (1) A report outlining the details of the request shall be given from the Director of Planning and Zoning or his/her designee.
 - (2) The presiding officer shall open the public hearing.
 - (3) The applicant will be asked to provide a presentation or comment on the proposed request.
 - (4) The presiding officer will ask for public comment, questions, and/or testimony.
 - (5) The applicant will be given a rebuttal to address the public's comments, questions, and/or testimony.
 - (6) The presiding officer will close the public hearing.
 - (7) The Planning and Zoning Commission or City Council will be given a chance to discuss the request and ask questions of the Director of Planning and Zoning or his/her designee and/or the applicant.
 - (8) The Planning and Zoning Commission or City Council will deliberate, make a motion and vote on the request.
- (C) Postponement, Recess, and Continuation of a Public Hearing.
 - (1) <u>Postponement</u>. A public hearing that was noticed in the manner prescribed by Subsection 02.03(A) may be postponed by announcing the postponement at the time and place of the noticed public hearing. The postponement of a public hearing shall be to a specific time and date no later than 30-days from the first or most recent public hearing. A postponed public hearing shall be presumed to be held in the same location as the initial public hearing, unless a different location is announced. The announcement of a postponement at a public hearing shall be sufficient notice and no additional notice is required.
 - (2) <u>Recess</u>. A public hearing may be recessed by the Planning and Zoning Commission or City Council any time after the public hearing has commenced.
 - (3) <u>Continuation</u>. A public hearing may be continued by the Planning and Zoning Commission or City Council any time after the public hearing has commenced. The continuation of a public hearing shall be to a specific time and date no later than 30-days from the first or most recent public hearing. A continued public hearing shall be presumed to be held in the same location as the initial public hearing, unless a different location is announced. The announcement of a continuation



at a public hearing shall be sufficient notice and no additional notice is required.

- (D) Submitting Additional Information. New matters of evidence not presented to the Planning and Zoning Commission shall not be heard or considered by the City Council with relation to public hearing for zoning changes, Specific Use Permits (SUP), or text amendments. In the event new evidence develops between the date of the public hearing by the Planning and Zoning Commission and the hearing of the City Council on any zoning change, Specific Use Permit (SUP), or text amendment, or if for any other valid reason a person wishes to present new evidence to the City Council -- which was not presented to the Planning and Zoning Commission -- the City Council shall refer the zoning change, Specific Use Permit (SUP), or text amendment back to the Planning and Zoning Commission for a further public hearing to consider the new evidence. Nothing contained herein shall be construed to prohibit anyone from speaking in a public hearing related to a zoning change, Specific Use Permit (SUP), or text amendment.
- (E) <u>Failure to Appear at a Public Hearing</u>. If an applicant is not present at a meeting where a public hearing is scheduled, the Planning and Zoning Commission or City Council may deny the request.
- (F) <u>Joint Public Hearings</u>. The City Council may hold a public hearing after publishing the required notice -- jointly and with any public hearing required to be held by the Planning and Zoning Commission; however, the City Council shall not act until it has received a recommendation from the Planning and Zoning Commission.
- (G) Protest of a Zoning Change. Property owners adjacent to and within a radius of 200-feet of a property for which a zoning change or Specific Use Permit (SUP) is being considered have the right to file a written protest against the request. The land area of this 200-foot radius includes public right-of-way, open space and parkland. Whenever such written protest is signed by the owners of 20% or more of the area of the lots or land included in the request, or of the lots or land immediately adjoining the same and within the above mentioned 200-foot radius, or if such change is recommended for denial by the Planning and Zoning Commission, such zoning change or Specific Use Permit (SUP) shall require a supermajority vote (i.e. a three-fourths vote of those members present), with a minimum of four (4) votes in the affirmative required for approval. For purposes of determining representation on this written protest, the written protest of any one (1) owner of land owned by two (2) or more persons shall be presumed to be the protest of all owners.

SUBSECTION 02.04: PLANNING AND ZONING COMMISSION RECOMMENDATION

- (A) <u>Consideration of a Zoning Change or Specific Use Permit (SUP)</u>. When considering a request for a zoning change or Specific Use Permit (SUP), the Planning and Zoning Commission shall consider the following:
 - (1) Whether the land uses proposed with the zoning change or Specific Use Permit (SUP) are consistent with the Future Land Use Plan contained in the Comprehensive Plan.
 - (2) Whether the proposed zoning change or Specific Use Permit (SUP) is in accordance with any existing or proposed plans for

providing streets, water, wastewater, and/or other utilities or public facilities.

- (3) The availability of existing infrastructure to properly serve any development proposed with the zoning change or Specific Use Permit (SUP), and the timing of the development compared to the City's Capital Improvements Plan (CIP).
- (4) The findings of any studies (*e.g. Traffic Impact Analysis [TIA] or Infrastructure Study*) submitted with the zoning change or Specific Use Permit (SUP).
- (5) The amount of vacant land that is currently designated for similar zoning/land uses in the vicinity of the zoning change or Specific Use Permit (SUP) or elsewhere in the City.
- (6) The rate at which land is being developed and the rates conformance with the policies and goals of the Comprehensive Plan.
- (7) The zoning change or Specific Use Permit's (SUP's) anticipated impact on the environment with regard to floodplains, topography, vegetation, drainage and detention.
- (8) The requests consistency with the Unified Development Code (UDC), Comprehensive Plan, Parks and Recreation Master Plan, and the Municipal Code of Ordinances.
- (9) Any other factors which will substantially affect the health, safety, and/or general welfare of the community.
- (B) <u>Consideration of a Text Amendment</u>. When considering a request for a text amendment, the Planning and Zoning Commission shall consider the following:
 - (1) Whether the proposed text amendment is in conformance with the goals and policies contained in the Comprehensive Plan.
 - (2) How the proposed text amendment will affect the City's ability to attract and retain high quality development consistent with the City's existing community character.
 - (3) The impact of the text amendment to the City's environment with regard to floodplains, topography, vegetation, drainage and detention.
 - (4) The requests consistency with the Unified Development Code (UDC), Comprehensive Plan, Parks and Recreation Master Plan, and the Municipal Code of Ordinances.
- (C) <u>Recommendation to the City Council</u>. In making a recommendation to the City Council on a zoning application (*i.e. zoning change*, *Specific Use Permit*, or text amendment), the Planning and Zoning Commission may recommend:
 - (1) That the zoning change, Specific Use Permit (SUP) or text amendment be approved or enacted;
 - (2) That the zoning change, Specific Use Permit (SUP) or text amendment be approved or enacted as modified to a more restrictive classification or subject to appropriate conditions as permitted by law; or
 - (3) That the zoning change, Specific Use Permit (SUP) or text amendment be denied.

- (D) <u>Justification for Denial</u>. If the Planning and Zoning Commission approves a motion to deny a zoning change, Specific Use Permit (SUP), or text amendment, it shall offer reasons for the denial that can be provided to the City Council.
- (E) <u>Failure to Approve a Motion</u>. If the Planning and Zoning Commission fails to approve a motion by a majority vote for any zoning application (i.e. zoning change, Specific Use Permit, or text amendment), then a recommendation for denial shall be forwarded to the City Council.

SUBSECTION 02.05: CITY COUNCIL ACTION

- (A) <u>Recommendation from the Planning and Zoning Commission</u>. The City Council shall not act upon any zoning change, Specific Use Permit (SUP), or text amendment prior to a recommendation being forwarded from the Planning and Zoning Commission.
- (B) <u>Action by the City Council</u>. After the public hearing is closed the City Council shall take one (1) of the following actions with regard to a zoning application (*i.e. zoning change, Specific Use Permit, or text* amendment):
 - (1) <u>Approval</u>. The City Council may approve a request for a zoning change, Specific Use Permit (SUP), or text amendment either as requested or in a more restrictive form as subject to such appropriate conditions allowed by law. Such approval of any request for a text amendment to the Unified Development Code (UDC), or zoning change or Specific User Permit (SUP) as a map amendment shall be granted only if the City Council determines that the request or amendment is consistent with the Comprehensive Plan and/or the Unified Development Code (UDC). In the event of approval of any zoning change, Specific Use Permit (SUP), or text amendment, the City Council shall enact an ordinance amending the Unified Development Code (UDC) or official zoning map (whichever is applicable).
 - (2) <u>Denial</u>. The City Council may deny a request for a zoning change, Specific Use Permit (SUP), or text amendment with or without prejudice. If a request or amendment is denied with prejudice, a new application may not be submitted for the same lot or tract of land -- or any portion thereof -- for a period of one (1) year unless the request is for a more restrictive or less intense land use than the previously denied request and is submitted in conformance with Subsection 02.05(C). If a request or amendment is denied without prejudice, no restrictions on resubmitting an application shall apply (i.e. an application for the same request may be filed at the applicant's discretion). A failure to indicate a denial is with or without prejudice in making a motion to deny a request or amendment shall be consider a denial with prejudice.
- (C) <u>Reapplication</u>. A request for a zoning change, Specific Use Permit (SUP), or text amendment which has previously been denied with prejudice by the City Council may be resubmitted within one (1) year if there is:
 - (1) An actual change in conditions relating to the lot or tract of land -- or any portion thereof -- or any surrounding properties; or,
 - (2) The new request is for a more restrictive or less intense land use that the previously denied requested.

In this event, the applicant must submit a written request to the Director of Planning and Zoning detailing the change in condition or the more restrictive/less intense land use. The Director of Planning and Zoning or his/her designee will review the claim and report to the Planning and Zoning Commission whether or not such request meets the aforementioned criteria. Upon hearing this report, the Planning and Zoning Commission shall either grant or deny the request to refile an application for a zoning change, Specific Use Permit (SUP), or text amendment.

SECTION 03 | SITE PLANS

SUBSECTION 03.01: PURPOSE

The purpose of a site plan is to ensure compliance with the City's development standards, and/or other regulations enforceable by the City of Rockwall that may apply to a particular property. Site plans are also intended to be reviewed to promote the safe, efficient, and harmonious use of land through the application of the City's Unified Development Code (UDC), the Comprehensive Plan, City adopted design guidelines, and the Municipal Code of Ordinances.

SUBSECTION 03.02: APPLICABILITY

- (A) <u>Site Plan</u>. A Site Plan shall be required to be submitted for all new development within the City of Rockwall with the exception of singlefamily and/or duplex land uses, temporary land uses not requiring a Specific Use Permit (SUP), and agricultural buildings or structures for non-commercial land uses.
- (B) <u>Amended Site Plan</u>. An Amended Site Plan shall be required for:
 - All expansions of an existing non-residential building or structure that increases the existing floor area by 30% or that adds 2,000 SF of floor area.
 - (2) All expansions of non-residential parking lots that increase the existing impervious area by 30% or that adds 2,000 SF of impervious coverage.
- (C) <u>Waiver of a Required Site Plan or Amended Site Plan</u>. In certain circumstances the Director of Planning and Zoning or his/her designee may waive the site plan or amended site plan requirements when it is determined that requiring a site plan [1] is not necessary for the development of a property, and/or [2] it does not serve the public's interest.

SUBSECTION 03.03: GENERAL

- (A) <u>Notification</u>. No public notification is required for the consideration of a site plan or an amended site plan, beyond posting an agenda for the Planning and Zoning Commission meeting.
- (B) <u>Engineering Plans</u>. No engineering plans shall be submitted for a project prior to the approval of a site plan except when waived by the City Engineer or his/her designee.
- (C) <u>Building Plans</u>. No building plans shall be submitted for a project prior to the approval of a site plan except when waived by the Director of Planning and Zoning or his/her designee.
- (D) <u>Construction Permits</u>. No building, fence, or sign permits shall be issued for a property without an approved site plan being approved.



SUBSECTION 03.04: SITE PLAN SUBMITTAL REQUIREMENTS

- (A) <u>Site Plan Content</u>. The Director of Planning and Zoning shall establish forms outlining the information, standards, content, and formatting required to constitute a complete application submittal for a site plan or amended site plan.
- (B) <u>Additional Requirements</u>. When deemed necessary by the Director of Planning and Zoning or the Planning and Zoning Commission, the following plans may be required prior to the approval of a site plan:
 - (1) Traffic Impact Analysis
 - (2) Traffic Circulation Study
 - (3) Infrastructure Study
 - (4) Flood Study

SUBSECTION 03.04: SITE PLAN REVIEW

- (A) <u>Procedure</u>. All site plans and amended site plans shall be subject to the following review procedures unless otherwise indicated within this Article:
 - (1) <u>Architectural Review Board (ARB)</u>. All site plans that [1] propose alterations to the exterior of an existing building, [2] propose the construction of a new building, or [3] that request approval of a variance or exception shall be subject to review and recommendation by the Architectural Review Board (ARB). In reviewing these site plans, the Architectural Review Board (ARB) shall recommend approval, approval with conditions, or denial of the site plan based on the merits of what is being proposed and the conformance of the site plan with the City's Unified Development Code (UDC).
 - (2) <u>Planning and Zoning Commission</u>. The Planning and Zoning Commission may approve, approve with conditions, or deny a Site Plan -- upon recommendation from the Architectural Review Board (ARB) if necessary -- based on the approval criteria listed in Section 3.04(B). The Planning and Zoning Commission shall not approve a site plan prior to review and recommendation by the Architectural Review Board (ARB) if necessary.
- (B) <u>Criteria for Approval of a Site Plan</u>. In approving, approving with conditions, or denying a site plan, the following criteria shall be considered:
 - The extent to which the site plan fulfills the goals, objectives and standards in the City's Comprehensive Plan, Parks and Open Space Master Plan, and the Unified Development Code (UDC).
 - (2) Safety of the motoring and pedestrian public using the facility and the area surrounding the site.
 - (3) Safety from fire hazards and measures of fire control.
 - (4) Protection from flooding and water damage.
 - (5) Noise and lighting glare effects on adjacent neighbors.
 - (6) Relations of signs to traffic control and their effect on adjacent properties.

- (7) Adequacy of streets to accommodate the traffic generation of the proposed development.
- (8) Adequacy of off-street parking and loading facilities for the uses specified.
- (9) Landscaping and screening provisions appropriately placed per code requirements.
- (10) Position of structures and other improvements relative to required setbacks, height limitations, and other density and dimensional requirements.
- (11) The impact of the proposed development on slopes, protected vegetation, the open space system, and adjacent properties.
- (12) Such other measures as might secure and protect the public health, safety, morals and general welfare.

SUBSECTION 03.05: EFFECT OF SITE PLAN APPROVAL

- (A) <u>Site Plan Expiration</u>. If development of a lot or tract with an approved site plan has not been completed within two (2) years, or more with an extension, of its final approval, the site plan shall be deemed to have expired and a new review and approval of a site plan for development of the property shall be undertaken, and this new approval shall be required before a building permit is issued for development. This review and approval shall be evaluated according to the standards of the Unified Development Code (UDC), taking into account all changes to the Unified Development Code (UDC) which have occurred subsequent to the prior site plan approval.
- (B) <u>Phasing Plan Expiration</u>. If the site plan is submitted in conjunction with an approved phasing plan for the development of the lot or tract, the site plan shall be deemed to have expired if any phase is not completed within the time period approved for such phase. No site plan phase may be planned to exceed three (3) years unless specifically authorized by the Planning and Zoning Commission when demonstrated that due to the size or complexity of the site the three (3) year time period would create a hardship. If any phase is not completed within the time period approved, the entire remaining uncompleted site plan shall be deemed to have expired and the provisions of Subsection 3.05(A) above shall be followed.
- (C) <u>Extension of Site Plan</u>. Extension of an approved site plan may be granted by the Planning and Zoning Commission upon submission of a request for such extension by the property owner at least 90 days prior to the expiration of the plan. The Planning and Zoning Commission shall take into consideration any changes that have occurred in the Unified Development Code (UDC) subsequent to original approval of the plan and the property owner may be required to bring such plan into compliance with the current requirements. The period of time approved for any such extension shall be indicated in any approval, but in no case, shall the period for extension exceed three (3) years.

SUBSECTION 03.06: AMENDED SITE PLAN

Minor modifications to a site plan may be approved by the Director of Planning and Zoning or his/her designee after the submission of a development application, application fee, and updated plans in accordance with <u>Subsection 01.02</u>, <u>Submission of an Application</u>. In the

event the Director of Planning and Zoning determines that the modifications entail a significant change in the site plan, the Director of Planning and Zoning may defer the approval of the site plan to the Planning and Zoning Commission.

SECTION 04 | PLATS

SUBSECTION 04.01: SUBDIVISION ORDINANCE

For the City of Rockwall's platting requirements within the corporate limits and the Extraterritorial Jurisdiction (ETJ) refer to <u>Chapter 38</u>, <u>Subdivisions</u>, of the Municipal Code of Ordinances.

SECTION 05 | MISCELLANEOUS CASES

- (A) <u>Purpose</u>. The purpose of a Miscellaneous Case is to allow certain requests (e.g. variances, exceptions, Tree Preservation Plans, etc.) to be considered by the Planning and Zoning Commission and/or City Council independent of a site plan for the purpose of facilitating development.
- (B) <u>Procedures</u>. Unless otherwise specified in the Unified Development Code (UDC), Miscellaneous Cases shall be subject to the procedures provided for in Section 9, Exceptions and Variances.

SECTION 06 | CERTIFICATE OF APPROPRIATENESS (COA) SUBSECTION 06.01: GENERAL

- (A) <u>Applicability</u>. Any person carrying out any work that requires a building permit for exterior alteration, restoration, reconstruction, new construction, moving or demolition of a property within a historic district that is visible must first obtain a Certificate of Appropriateness (COA) from the Historic Preservation Advisory Board (HPAB) as provided for in Subsection 06.02, Historic Overlay District, of Article 05, District Development Standards.
- (B) <u>Criteria for the Approval of a Certificate of Appropriateness (COA)</u>. The Historic Preservation Advisory Board (HPAB) shall follow the design guidelines as adopted by the City Council in its consideration of all applications for a Certificate of Appropriateness (COA). These standards shall be made available to the property owners of historic landmarks or within a historic district. The Historic Preservation Officer (HPO) shall coordinate with the appropriateness (COA) applications.
- (C) <u>Permits</u>. No building or fence permits shall be issued for site improvement or other construction until a Certificate of Appropriateness (COA) has been approved by the Historic Preservation Advisory Board (HPAB).

SUBSECTION 06.02: SUBMITTAL REQUIREMENTS

The procedures and requirements for a Certificate of Appropriateness (COA) are outlined in <u>Subsection 06.03</u>, *Historic Overlay District*, of <u>Article 05</u>, *District Development Standards*.

SECTION 07 | BUILDING PERMIT FEE WAIVER

SUBSECTION 07.01: PURPOSE

The Building Permit Waiver and Reduction Program was established for eligible properties located within the City's Historic Districts for the

purpose of encourage development and redevelopment within these districts. The program will be administered by the City's Historic Preservation Advisory Board (HPAB) under the direction of the Planning and Zoning Department of the City of Rockwall.

SUBSECTION 07.02: ELEGIBILITY

The Building Permit Waiver and Reduction Program is eligible for the following properties:

- (A) Commercial Property.
 - (1) Commercial properties located within the Old Town Rockwall (OTR) Historic District, Planned Development District 50 (PD-50), the Southside Residential Neighborhood Overlay (SRO) District, and the Downtown (DT) District are eligible for a 50% reduction in building permit fees for projects that include a substantial rehabilitation involving a minimum investment of \$50,000.00 that involves work that 1) changes the use of the property (i.e. residential to commercial) or 2) includes an addition, alteration or change that necessitates accessibility requirements to be met. New development projects shall not be eligible for fee reductions or waivers.
 - (2) Landmarked Properties shall be eligible for a full waiver of building permit fees for projects that include a substantial rehabilitation involving a minimum investment of \$25,000.00 that involves work that 1) changes the use of the property (i.e. residential to commercial) or 2) includes an addition, alteration or change that necessitates accessibility requirements to be met.
 - (3) To be eligible for the program, a project must include exterior improvements. Interior work may be included in the overall permitting cost; however, exterior improvements of a substantial nature are required.
- (B) <u>Residential Property</u>.
 - (1) Residential properties located within the Old Town Rockwall (OTR) Historic District or the Southside Residential Neighborhood Overlay (SRO) District are eligible for a 50% reduction or a full waiver of building permit fees for projects involving a minimum investment of \$5,000.00 that are associated with the rehabilitation or restoration of a property. New development projects shall not be eligible for fee reductions or waivers.
 - (2) Properties classified as Non-Contributing shall be eligible for a 50% reduction of the require building permit fees.
 - (3) Properties classified as Contributing (i.e. High, Medium or Low Contributing) shall be eligible for a full waiver of building permit fees.
 - (4) To be eligible for the program, a project must include exterior improvements. Interior work may be included in the overall permitting cost; however, exterior improvements of a substantial nature are required.

SUBSECTION 07.03: APPLICATION

All applications shall be submitted to City staff in accordance with the Historic Preservation Advisory Board's (HPAB's) submittal deadlines prior to or concurrently with the submittal of a building permit. Once a

CITY OF ROCKWALL | UNIFIED DEVELOPMENT CODE

building permit has been issued for a project, that project is no longer eligible for the program. The HPAB may review the application concurrently with a building permit submittal; however, no building permit can be issued while a program application is in process. The HPAB has the ability to approve, deny or modify a request at their discretion. A complete application for the program will consist of [1] the application form, [2] a list of all improvements associated with the project, and [3] any additional information deemed necessary for the HPAB to make a determination. It shall be the Planning and Zoning Department's policy not to accept incomplete applications.

SECTION 08 | SMALL MATCHING GRANTS

SUBSECTION 08.01: PURPOSE

The Small Matching Grants Program was established for eligible properties located within the City's Historic Districts for the purpose of encouraging small improvement and beautification projects. The program will be administered by the City's Historic Preservation Advisory Board (HPAB) under the direction of the Planning and Zoning Department of the City of Rockwall.

SUBSECTION 08.02: ELIGIBILITY

The Small Neighborhood Matching Grants Program is eligible for the following properties:

- (A) Residential Property.
 - (1) Residential properties located within the Old Town Rockwall (OTR) Historic District or the Southside Residential Neighborhood Overlay (SRO) District are eligible for the program. The programs shall provide matching funds up to 50% of the total project cost.
 - (2) Properties classified as Non-Contributing shall be eligible for a total grant amount up to \$500.00.
 - (3) Properties classified as Contributing (i.e. High, Medium or Low Contributing) or as a Landmarked Property shall be eligible for a grant amount up to \$1,000.00.
 - (4) Regardless of a properties status no matching grant shall be approved for an amount of less than \$100.00 (i.e. a project minimum of \$200.00).
 - (5) Only projects proposing improvements to the exterior of a property that will be visible from the street shall be eligible for the program. Examples of these projects include but are not limited to landscaping, painting, replacement of windows, replacement of sidewalks and/or driveways, and etcetera.

SUBSECTION 08.03: APPLICATION

All applications shall be submitted to City staff in accordance with the Historic Preservation Advisory Board's (HPAB's) submittal deadlines prior to the commencement of the proposed project. Once a project has commenced, that project or the portion of project that has commenced shall no longer be eligible for grant monies. The HPAB has the ability to approve, deny or modify a request at their discretion. A complete application for the program will consist of [1] the application form, [2] a list of all improvements associated with the project, and [3] any additional information deemed necessary for the HPAB to make a determination. It

shall be the Planning and Zoning Department's policy not to accept incomplete applications.

SUBSECTION 08.04: CERTIFICATION AND VERIFICATION PROCESS

Applications for the Small Neighborhood Matching Grants pursuant to <u>Subsection 08.03</u> of this resolution shall be filed with the Planning and Zoning Department. Upon receipt of a completed application, City staff shall process the request, verify that the improvements have not commenced, and prepare a memorandum to the Historic Preservation Advisory Board (HPAB) outlining the request. Within 60-days of the receipt of an application, the HPAB shall act to approve, deny or modify a request based on the requirements of this resolution. Upon action by the HPAB work may commence on the proposed project.

Once a proposed project has been completed, the applicant shall be required to submit a sworn statement of completion acknowledging that the project has been completed in accordance with the application submitted and approved by the HPAB. In addition, the applicant will be required to submit all receipts for the cost of the project. Within 15-days of the receipt of the sworn statement of completion, City staff shall verify that the improvements have been completed as required by the HPAB and document the improvements for the City's records. If the improvements have been completed as approved, staff will issue a check request in the applicant's name to the Finance Department for half the amount depicted on the receipts up to the full amount approved by the HPAB.

SECTION 09 | EXCEPTIONS AND VARIANCES

SUBSECTION 09.01: EXCEPTIONS TO THE GENERAL STANDARDS

Unless otherwise specified by the Unified Development Code (UDC), an applicant may request the Planning and Zoning Commission grant an exception to the provisions contained in the Unified Development Code (UDC), where unique or extraordinary conditions exist or where strict adherence to the technical requirements of the Unified Development Code (UDC) would create an undue hardship. In cases where an exception or exceptions is/are being requested, the applicant shall provide compensatory measures that directly offset the requested exception. These may include -- but are not limited to -- any two (2) of the following options:

- (A) Increased landscape buffer.
- (B) Increased landscaping (*i.e.* additional canopy trees, accent trees, landscaping percentage, etc.).
- (C) Increased open space.
- (D) The provision of trails above and beyond the requirements of the City's Master Trail Plan.
- (E) Increased building articulation.
- (F) The provision of four (4) sided architecture (where not already required).
- (G) Masonry building materials in percentages equal to or greater than surrounding properties. Where there are no properties adjacent to the subject property the percentage shall be 90% masonry (*i.e. brick, stone, or cultured stone*).

- (H) The inclusion of 20% natural or cultured stone.
- Increased architectural elements (i.e. canopies, awnings, porticos, arcades, peaked roof forms, arches, outdoor patio/plaza space, display windows, articulated cornice lines, varied roof heights, etc.).
- (J) Undergrounding existing overhead utility lines.
- (K) Compliance with the General Overlay District Standards detailed in <u>Section 06, Overlay Districts, of Article 05, District Development</u> <u>Standards</u>.
- (L) Other additional standards that are above and beyond the general standards that appropriately offset the requested exception or exceptions.

In requesting an exception or exceptions, the applicant shall provide a written appeal to the Director of Planning and Zoning or his/her designee outlining [1] the reason or reasons for the exception or exceptions being requested, [2] the unique or extraordinary condition that exist and/or the undue hardship created by strict adherence to the technical requirements, and [3] the proposed compensatory measures as detailed above.

If the Planning and Zoning Commission denies a request for an exception, the applicant may appeal the decision to the City Council by filing a written appeal to the Director of Planning and Zoning or his/her designee. Approval of any exception to the requirements of this section by the Planning and Zoning Commission or City Council shall require a supermajority vote (*i.e. a three-fourths vote of those members present*), with a minimum of four (4) votes in the affirmative required for approval.

SUBSECTION 09.02: VARIANCES TO THE GENERAL OVERLAY DISTRICT STANDARDS

Unless otherwise specified by the Unified Development Code (UDC), an applicant may request the Planning and Zoning Commission grant a variance to any provision contained in <u>Section 06.02</u>, *General Overlay Districts Standards*, of Article 05, *District Development Standards*, where unique or extraordinary conditions exist or where strict adherence to the technical requirements of this section would create an undue hardship. In cases where a variance or variances is/are being requested, the applicant shall provide compensatory measures that directly offset the requested exception. These may include -- but are not limited to -- any two (2) of the following options:

- (A) Increased landscape buffer.
- (B) Increased landscaping (*i.e.* additional canopy trees, accent trees, landscaping percentage, etc.).
- (C) Increased open space.
- (D) The provision of trails above and beyond the requirements of the City's Master Trail Plan.
- (E) Increased building articulation.
- (F) Masonry building materials in percentages equal to or greater than surrounding properties. Where there are no properties adjacent to the subject property the percentage shall be 90% masonry (*i.e. brick, stone, or cultured stone*).
- (G) The inclusion of 20% natural or cultured stone.

- (H) Increased architectural elements (i.e. canopies, awnings, porticos, arcades, peaked roof forms, arches, outdoor patio/plaza space, display windows, articulated cornice lines, varied roof heights, etc.).
- (I) Undergrounding existing overhead utility lines.
- (J) Other additional standards that are above and beyond the general standards that appropriately offset the requested exception or exceptions.

In requesting a variance or variances, the applicant shall provide a written appeal to the Director of Planning and Zoning or his/her designee outlining [1] the reason or reasons for the variance or variances being requested, [2] the unique or extraordinary condition that exist and/or the undue hardship created by strict adherence to the technical requirements, and [3] the proposed compensatory measures as detailed above.

If the Planning and Zoning Commission denies a request for a variance, the applicant may appeal the decision to the City Council by filing a written appeal to the Director of Planning and Zoning or his/her designee. Approval of any variance to the requirements of this section by the Planning and Zoning Commission or City Council shall require a supermajority vote (*i.e. a three-fourths vote of those members present*), with a minimum of four (4) votes in the affirmative required for approval.

SUBSECTION 09.03: CRITERIA FOR GRANTING A VARIANCE OR EXCEPTION

In reviewing a request for a variance or an exception, the Planning and Zoning Commission should review the request to determine:

- (A) If the proposed compensatory measures sufficiently offset the requested variance or exception.
- (B) If such a request will substantially or permanently injure the appropriate use of adjacent property.
- (C) If such a request will adversely affect the health, safety, and/or general welfare of the public.
- (D) If such a request will be contrary to the public interest.
- (E) If such a request will authorize the operation of a use other than those uses specifically authorized for the district in which the subject property is located.
- (F) If such a request will be in harmony with the spirit and intent of the Unified Development Code (UDC), Comprehensive Plan, and/or other City policies.
- (G) If such a request will alter the essential character of the district in which the subject property is located.
- (H) If such a request will substantially weaken the general purpose of the zoning requirements established for the district in which the subject property is located.

SECTION 10 | FEE SCHEDULE

(A) <u>Establishment of Fees</u>. Fees for all development related applications in the City of Rockwall shall be established by the City Council upon recommendation of the City Council. Such fees shall be for the sole purpose of recovering the administrative cost of processing development applications, advertising zoning requests, and holding public hearings required by this Article. Such fee shall



not be designed to generate revenue for the City other than recovery of actual administrative costs.

(B) <u>Fees</u>. The fees for development related applications in the City of Rockwall shall be as follows:

(C) <u>Calculation of Fees.</u> Fees that have a scaled fee structure (*i.e. that are based on the acreage of the property*) are calculated by multiplying the acreage of the property by the scalable fee and adding the base fee. For example, a 5.25-acre property that is requesting a zoning change would be calculated as follows:

5.25-acres x \$15.00/Acres = \$78.75 + \$200.00 [Base Fee] = \$278.75 [Fee Due]

Properties that are less than one (1) acre in total size shall be calculated as one (1) acre. No other rounding methods shall be used in the calculation of a fee.

ARTICLE 12 | ENFORCEMENT

SECTION 01 | PENALTIES SECTION 02 | STOP WORK ORDER SECTION 03 | OCCUPANCY, BUILDING, AND USE PERMITS SECTION 04 | EFFECT ON EXISTING PERMITS, AGREEMENTS, RIGHTS, ETC. SECTION 05 | PRESERVING RIGHTS IN PENDING LITIGATION AND VIOLATIONS UNDER EXISTING ORDINANCES





SUBSECTION 01.01: COMPLIANCE AND FINES

Any person who violates or fails to comply with the requirements of the Unified Development Code (UDC) or who builds or alters any building in violation of any plan or statement submitted and approved hereunder, shall be guilty of a misdemeanor and shall be liable to a fine of not more than \$2,000.00. Each day such violation shall be permitted to exist shall constitute a separate offense. The owner of any building or premises or part thereof, where anything in violation of the Unified Development Code (UDC) shall be placed or shall exist shall be guilty of a separate offense and upon conviction thereof shall be fined as herein provided.

SUBSECTION 01.02: OTHER ACTIONS

Nothing herein contained shall prevent the City from taking such other lawful action as is necessary to prevent or remedy any violation.

SECTION 02 | STOP WORK ORDER

SUBSECTION 02.01: STOP WORK ORDER

When the City determines that there has been non-compliance with any material term, condition or requirement of the Unified Development Code (UDC), the City may order any person having a proprietary interest in the property or any person engaged in the development or construction on the property to cease and desist from engaging in any further development or construction activities on the site. The *Stop Work Order* shall be in writing and shall be posted on the site. The order shall specifically state the nature of the non-compliance and the acts prohibited.

The City may bring suit in a court of competent jurisdiction to restrain and enjoin any person attempting or allowing development or construction without a permit or other authorization or who fails to cease and desist from further development or construction after notice of a stop work order has been posted in accordance with this Article.

When the City determines that there has been non-compliance with the Unified Development Code (UDC) which constitutes a health or safety hazard, a stop work order shall be issued and shall remain in effect until there has been compliance with the Unified Development Code (UDC). This Article shall not override the county health director or designee's ability to suspend, or reinstate food or child care permits in conformance with state and federal laws.

SUBSECTION 02.02: APPEAL PROCESS

Appeal of a *Stop Work Order*, suspension or revocation may be made to the City Council or the appropriate board or commission, by any person aggrieved, by giving written notice no later than three (3) days after the stop work order is posted, or notice of the suspension or revocation is received. The notice shall state:

- (A) The name and address of the person making the appeal;
- (B) The facts surrounding of particular appeal;
- (C) The nature of the Stop Work Order, suspension or revocation; and
- (D) The reasons why the ruling should be set aside.

The City Council or appropriate board or commission shall hear the appeal at its next regularly scheduled meeting following receipt of the

notice of appeal provided that the appeal is received at least three working days prior to that meeting. The City Council or appropriate board or commission shall either affirm or reverse the decision appealed no later than seven (7) days after the close of the hearing.

An appeal brought under this section shall not stay the *Stop Work Order*, suspension or revocation.

SECTION 03 | OCCUPANCY, BUILDING, AND USE PERMITS

SUBSECTION 03.01: BUILDING PERMITS REQUIRED

No building or other structure shall be erected, moved, added to, or structurally altered without a permit issued by the Chief Building Official, as required by <u>Chapter 10</u>, <u>Building and Building Regulations</u>, of the <u>Municipal Code of Ordinances</u>. A building permit shall not be issued except in conformity with the provisions of the Unified Development Code (UDC), unless otherwise authorized by the Board of Adjustment (BOA) in the form of a variance as provided by the Unified Development Code (UDC).

SUBSECTION 03.02: CERTIFICATES OF OCCUPANCY FOR NEW, ALTERED, OR NON-CONFORMING USES

- (A) It shall be unlawful to use, occupy, or permit the use or occupancy of any building or premises or both, or part thereof, hereafter created, erected, changed, converted or altered or enlarged in its use or structure, nor will permanent utility connections to serve the premises be made until a Certificate of Occupancy (CO) is issued by the Director of Planning and Zoning or his/her authorized representative stating that the proposed use of the land conforms to the requirements of the Unified Development Code (UDC).
- (B) Failure to obtain a Certificate of Occupancy (CO) shall be a violation of the Unified Development Code (UDC), and punishable under the provisions of the Unified Development Code (UDC).
- (C) A Certificate of Occupancy (CO) shall be issued within ten (10) days after the erection or structural alteration of such building has been completed in conformity with the provisions of the Unified Development Code (UDC) and other applicable ordinances.
- (D) A Temporary Certificate of Occupancy (TCO) may be issued by the Director of Planning and Zoning or his/her authorized representative for a period not exceeding six (6) months during alterations or partial occupancy of a building pending its completion, provided that such temporary certificate may include such conditions and safeguards as will protect the safety of the occupants and the public. Such temporary certificates shall not be construed as in any way altering the respective rights, duties, or obligations of the owners or of the City relating to the use or occupancy of the premises, or any other matter covered by the Unified Development Code (UDC).

SUBSECTION 03.03: CONSTRUCTION AND USE TO BE AS PROVIDED IN APPLICATIONS, PLANS, AND PERMITS

(A) <u>Revocation of Building Permit</u>. A building permit may be revoked by the Chief Building Official at any time prior to the completion of the building or structure for which it was issued, when it appears that there is a departure from the plans, specifications or conditions as required under terms of the permit; that it was procured by false representation; that it was issued by mistake; or that any of the



provisions of this Unified Development Code (UDC) are being violated.

(B) <u>Stop Work Order</u>. Upon the failure, refusal or neglect of any owner, his agent, contractor or duly authorized representative to secure such permit and pay the prescribed fee, the building inspector may issue a *Stop Work Order*, provided, however, 24-hours written notice of such revocation or order to stop has been served upon the owner, his agent or contractor, or upon any person employed upon the building or structure for which permit was issued. After such notification, all construction must cease.

SECTION 04 | EFFECT ON EXISTING PERMITS, AGREEMENTS, RIGHTS, ETC.

The Unified Development Code (UDC) is not intended to abrogate or annul:

- (1) Any permits issued before the effective date of the ordinance from which this Unified Development Code (UDC) is derived; or
- (2) Any easement, covenant, or any other private agreement.

SECTION 05 | PRESERVING RIGHTS IN PENDING LITIGATION AND VIOLATIONS UNDER EXISTING ORDINANCES

By the passage of the Unified Development Code (UDC), no presently illegal use shall be deemed to have been legalized unless such use falls specifically within a use district where the actual use is a conforming use. Otherwise, such uses shall remain non-conforming uses where recognized, or an illegal use, as the case may be. It is further the intent and declared purpose of the Unified Development Code (UDC) that no offense committed, and no liability, penalty, or forfeiture, either civil or criminal, shall be discharged or affected by the adoption of the Unified Development Code (UDC); but prosecution and suits for such offenses, liabilities, penalties, or forfeitures may be instituted, or causes presently pending be proceeded with, in all respects as if such prior ordinance had not been repealed.

ARTICLE 13 | DEFINITIONS

SECTION 01 | GENERAL SECTION 02 | WORDS, TERMS, AND LAND USES DEFINED





SUBSECTION 01.01: USAGE

For the purposes of this Unified Development Code (UDC), certain terms and/or words are used and interpreted as defined below. Unless the context clearly indicates to the contrary, words used in the present tense include the future tense and words used in the plural include the singular. The word <u>shall</u> wherever used in this Article will be interpreted in its mandatory sense and the word <u>may</u> shall be deemed as permissive. The word <u>building</u> includes the word structure unless otherwise indicated in the definition. The word <u>lot</u> also means <u>plot</u> or <u>tract</u>. The term <u>used for</u> includes the meaning <u>designed for</u> or <u>intended for</u>.

SECTION 02 | WORDS, TERMS, AND LAND USES DEFINED

SUBSECTION 02.01: GENERAL DEFINITIONS

- <u>Adopted Policies</u>. A written administrative directive discussed at a public meeting and officially adopted by a majority vote of the City Council.
- (2) <u>Agriculture</u>. The planting, cultivating, harvesting and storage of grains, hay or plants, or vineyards, commonly grown in Rockwall County. The raising and feeding of livestock and poultry shall be considered an agricultural venture if the area in which the livestock or poultry is kept is three acres or more in area, and if such raising of livestock and poultry is incidental or supplemental to the raising of crops and is not primarily for the raising or fattening of livestock. A feed lot exclusively for the fattening of livestock is not considered an agricultural use.
- (3) <u>Alley</u>. A minor way which is used primarily for vehicular service access to the back or side of properties otherwise abutting on a street; it is also public space or way, 20 feet or less in width, which has been dedicated or deeded for public use.
- (4) <u>Alteration</u>. Any addition, removal, extension, or change in the location of any exterior wall of a main building or accessory building, or change or modification in construction or occupancy.
- (5) <u>Apartment</u>. A room or suite of rooms within an apartment house arranged, intended or designed for a place of residence of a singlefamily or group of individuals living together as a single housekeeping unit and who do their cooking therein. (See Dwelling unit.)
- (6) <u>Apartment house or building</u>. A building arranged, intended or designed for more than two families. (See Dwelling unit, "multiple.")
- (7) <u>Associated recreation</u>. Recreational uses which are an integral part of a common ownership or associated with high density residential development (example: homeowners association with a private club, swimming pool, and tennis courts).
- (8) <u>Authorized agent</u>. An architect, builder, developer, or other person empowered to act on behalf of other persons.
- (9) <u>Bar, cocktail lounge, tavern, saloon, cantina</u>. An establishment where alcoholic beverages are sold for on-premises consumption, other than a restaurant as defined in this section.
- (10) <u>Basement or cellar</u>. A story having more than one-half of its height below the average level of the adjoining ground. A cellar shall not be counted as a story for the purposes of height measurement.

- (11) <u>Block</u>. A piece or parcel of land entirely surrounded by public highways or streets, other than alleys. In cases where the platting is incomplete or disconnected, the building official shall determine the outline of the block.
- (12) <u>Boardinghouse or lodginghouse</u>. A building other than a hotel, occupied as a single housekeeping unit, where lodging or meals are provided for five or more persons for compensation, pursuant to previous arrangements, but not for the public or transients.
- (13) <u>Buffer</u>. A visual screen constructed of wood, concrete block, masonry, or landscape material including earthen berms in such a manner that adjacent property will be screened from the use contemplated, so noise, solid waste, or other objectionable influences will be avoided. Such buffer shall be horizontal to the ground, opaque, and a minimum of six feet in height.
- (14) <u>Buildable area</u>. The "buildable area" of the lot is the maximum amount of allowable space upon which a structure or building may be erected, after meeting the coverage, yard and other requirements of this Unified Development Code (UDC).
- (15) <u>Building</u>. An enclosed structure, anchored to permanent foundation, and having exterior or party walls and a roof, designed for the shelter of persons, animals, or property. When divided by other than common or contiguous walls, each portion or section of such building shall be regarded as a separate building, except that two buildings connected by a breeze way shall be deemed as one building. Parking structures shall not be considered as buildings when calculating building coverage.
- (16) <u>Building area</u>. The building area of the lot is the gross area covered by the structures when placed on the lot.
- (17) <u>Building coverage</u>. Percentage of the lot that is occupied by the building area, including parking structures and accessory buildings.
- (18) <u>Building height</u>. The height of the building shall be measured from the average elevation of the finished grade along the front of the building to the highest point of the roof or parapet of the building if it is a flat, mansard or shed roof; or to the midpoint of the roof if it is gable, hip or gambrel roof.
- (19) <u>Building official</u>. The duly authorized employee or representative of the city charged with implementation, inspection and enforcement of the building codes.
- (20) <u>Building, principal</u>. A principal building is one in which a main use of the lot on which it is located is conducted.
- (21) <u>Building setback line</u>. A line defining an area on the building lot between the street right-of-way line and all other property lines and the building line within which no building or structure shall be constructed (also referred to as a "yard"), encroach or project except as specifically authorized in an adopted ordinance of the City of Rockwall. In the GR, C, DT, HC, RT, LI, [and] HI districts, underground parking garages shall not be required to meet side or rear setback requirements, but may be constructed from lot line to lot line.
 - (a) <u>Front building setback line (defining a front yard)</u>. A line parallel to the street right-of-way line which the building faces, and takes its primary access from. Where lots have multiple frontages on one or more streets, the required front



yard shall be provided on each street (see examples).

- (b) <u>Side building setback line (defining a side yard)</u>. A line parallel to an adjacent lot which the building sides up to.
- (c) <u>Rear building setback line (defining a rear yard)</u>. A line parallel to an adjacent lot or alley, which the building backs up to and has its rear or secondary access from.
- (22) <u>Caliper</u>. The diameter of the trunk measured six inches above ground level up to and including four (4) inch caliper size, and measured 12 inches above ground level if the measurement taken at six inches above ground level exceeds four inches. If a tree is of a multi-trunk variety, the caliper of the tree is the total caliper of all of its trunks at the elevation being measured.
- (23) <u>Canopy or shade tree</u>. A species of tree which normally bears crown foliage no lower than six feet above ground level upon maturity.
- (24) <u>Carport</u>. A structure which is open on at least two (2) sides, covered with a roof and constructed specifically for the storage of one or more automobiles; utility room may be included.
- (25) <u>Certificate of occupancy</u>. A certificate issued by the zoning administrator or his authorized representative stating that the proposed use of the land and/or building conforms to the requirements of this Unified Development Code (UDC).
- (26) <u>City</u>. The City of Rockwall, Texas.
- (27) <u>Clinic</u>. An institution, public or private, or a station for the examination and treatment of outpatients by a group of doctors, dentists, opticians, ophthalmologists, orthopedists, or other similar professional physicians.
- (28) <u>Cluster development</u>. A method of development of land that permits variation in lot sizes without an increase in overall density of population or development. The use of permanent, open space may be one method used to offset the increased density of smaller residential lots.
- (29) <u>Commercial Development.</u> Any development on private land that is not classified as industrial or residential development (*i.e. that* consists of development being performed within the Residential Office [RO], Neighborhood Services [NS], General Retail [GR], Heavy Commercial [HC], or Commercial [C] Districts and that is based in office, retail, personal services, or similar land uses).
- (30) <u>Commission</u>. The Planning and Zoning Commission of the City of Rockwall, Texas.
- (31) <u>Comprehensive plan</u>. The comprehensive plan of the City of Rockwall and includes any unit or a part of such unit separately adopted and any amendment to such plan or parts thereof.
- (32) <u>Condominium</u>. A multi-family dwelling unit, within which designated dwelling units are conveyed fee simple title, with an undivided interest in the building's common elements, to include, but not be limited to, halls, stairs, elevators, roof, parking space, and the land when the building is not constructed on leased land.
- (33) <u>Court</u>. An open unoccupied space, other than a yard, on the same lot with a building and which is bounded on two or more sides by the building.

- (34) <u>Curb level</u>. The level of the established curb in front of the building measured at the center of such front, or in the case of a corner lot, along the abutting street where the mean curb level is the highest. Where no curb has been established, the City Engineer shall establish such curb or its equivalent for the purpose of this Unified Development Code (UDC).
- (35) <u>Density</u>. The ratio of dwelling units per gross acre of platted area being developed.
- (36) <u>District</u>. A zone or geographic area within the municipality within which certain zoning or development regulations apply.
- (37) <u>Dwelling unit</u>. Any building or portion thereof which is designed for or used primarily for residential occupancy, but not including hotels, boardinghouses or mobile homes, trailers, motor coaches or other recreational vehicles.
 - (a) <u>*Triplex.*</u> A building designed for and/or occupied exclusively by three families living independently of each other.
 - (b) <u>Fourplex</u>. A building designed for and/or occupied exclusively by four families living independently of each other.
 - (c) <u>Multiple</u>. A building designed for and/or occupied exclusively by five or more families living independently of each other.
 - (d) The determination of whether one family is living independently of another is based on one or more of the following criteria:
 - (1) Separate sanitary facilities.
 - (2) Separate kitchen facilities.
 - (3) Separate entrances.
 - (4) Separate utilities.
- (38) <u>Dwelling unit, minimum square footage</u>. The minimum square footage required in each zoning district shall not include garages, porches, patios, eaves and/or other areas not part of the main, airconditioned living space of the dwelling unit.
- (39) <u>Enhanced pavement</u>. Any permeable or non-permeable decorative pavement material intended for pedestrian or vehicular use. Examples of enhanced pavement include brick or stone pavers, grass paver, exposed aggregate concrete, and stamped and stained concrete.
- (40) <u>Evergreen tree or shrub</u>. A tree or shrub of a species which normally retains its leaves throughout the year.
- (41) <u>Family</u>. One or more persons who are related by blood, adoption or marriage, living together and occupying a single housekeeping unit with single kitchen facilities, or a group of not more than five (excluding servants) living together by joint agreement and occupying a single housekeeping unit with single kitchen facilities, on a nonprofit, cost-sharing basis.
- (42) <u>Fence</u>. Any wall or structure of any material for which the purpose is to provide protection from intrusion, both physical and visual, to prevent escape, mark a boundary, enclose, screen, restrict access to, or decorate any lot, building, or structure.
- (43) <u>Floor area ratio</u>. The relationship of the gross floor area of all buildings on a lot to the total lot area. Parking structures shall be

excluded in the calculation of the floor area ratio.

- (44) <u>Frontage</u>. All the property abutting on one side of a street between two intersecting streets, measured along the street line.
- (45) Garage apartment. A dwelling unit attached to a private garage.
- (46) <u>Garage, community</u>. A building or portion thereof, other than a public, private or storage garage as defined below, providing storage for motor vehicles with facilities for washing, but no other services, such garage to be in lieu of private garages within a block or portion of a block.
- (47) <u>Garage, public</u>. A building or portion thereof, designed or used for the storage, sale, hiring, care or repair of motor vehicles, which is operated for commercial purposes.
- (48) <u>Garage, storage</u>. A building or portion thereof, except those defined as private, a public, or a community garage providing storage for more than four motor vehicles, with facilities for washing but no other services.
- (49) <u>Ground cover</u>. Natural mulch or plants of species which normally reach a height of less than two feet upon maturity, installed in such a manner so as to form a continuous cover over the ground.
- (50) <u>Height of yard or court</u>. The vertical distance from the lowest level of such yard or court to the highest point of any boundary wall.
- (51) <u>Impervious cover</u>. Roads, parking areas, buildings and other impermeable construction covering the natural land surface that prevent absorption of the water. Water quality basins, swells and other conveyances for overland drainage shall not be calculated as impervious cover.
- (52) <u>Industrial Development.</u> Any development on private land that is not classified as commercial or residential development (*i.e. that* consists of development being performed within the Light Industrial [LI] or Heavy Industrial [HI] Districts and that is based in warehouse, research/technology, light or heavy manufacturing, or similar land uses).
- (53) <u>Institutional use</u>. A nonprofit organization or building, public or private, for the benefit of the public including YMCA, YWCA, Boys Clubs, Scouts; educational facilities and schools, including day care centers and kindergartens; churches, temples, cemeteries, mausoleums or crematories for the deposit of the human dead; hospitals, civic clubs, private parks, private libraries, museums, etc.
- (54) <u>*Kindergarten.*</u> A school for more than five children of preschool age, in which constructive endeavors, object lessons or educational games are prominent features of the curriculum.
- (55) <u>Landscape architect</u>. A person licensed to practice or teach landscape architecture in the State of Texas pursuant to state law.
- (56) Landscape buffer. A strip of land:
 - (a) Which serves a buffer function on the perimeter of a building site adjacent to another building site or to a public or private street or alley; and
 - (b) At least 80% of which is covered by natural grass, ground cover, or other natural plant materials (excluding screening).
- (57) Landscaping. Trees, shrubs, ground cover, earthen berms, vines,

grass, water, decorative features such as fountains, or other material approved by the City Council.

- (58) <u>Large shrub</u>. A shrub which normally reaches a height of six feet or more upon maturity.
- (59) *Large tree*. A tree of a species which normally reaches a height of 30 feet or more upon maturity.
- (60) <u>Legislative or governing body</u>. The City Council of the City of Rockwall, Texas.
- (61) <u>Loading space</u>. A space within the main building or on the same lot therewith, providing for the standing, loading, or unloading of trucks and having a minimum dimension of 12 [feet] by 65 feet and a vertical clearance of at least 14 feet.
- (62) <u>Lot</u>. An undivided tract or parcel of land having frontage on a public street, or upon an approved open space, having direct street access, and which is, or in the future may be, offered for sale, conveyance, transfer, or improvement, which is designated as a distinct and separate tract, and which is identified by a tract or lot number or symbol in a duly approved subdivision plat which has been properly filed of record.
- (63) <u>Lot area, minimum</u>. Includes internal sidewalks, recreation areas, floor space, parking area, open space and utility easements, but does not include any public right-of-way street easements or alley easements.
- (64) <u>Lot, corner</u>. A lot abutting upon two or more streets at their intersection. A corner lot shall be deemed to front on that street on which it has its least dimension, unless otherwise specified by the building official, or as specified on an approved plat.
- (65) <u>Lot depth</u>. The length of a line connecting the midpoints of the front and rear lot lines.
- (66) <u>Lot, Double Frontage, or Through Lot</u>. A lot abutting on two nonintersecting public streets as distinguished from a corner lot.
- (67) *Lot, frontage*. The length of street frontage between property lines.
- (68) Lot, interior. A lot whose side lot lines do not abut upon any street.
- (69) <u>Lot, irregular</u>. Any lot not having equal front and rear lot lines, or equal side lot lines; a lot, the opposite lot lines of which vary in dimension and the corners of which have an angle of either more or less than 90 degrees. A lot fronting on a sharp curve or cul-desac.
- (70) *Lot lines*. The lines bounding a lot as defined herein.
 - (a) <u>Front lot line</u>. The property line between the front yard(s) and the contiguous street right-of-way boundary.
 - (b) <u>Rear lot line</u>. The boundary line which is opposite and most distinct from the front street line; except that in the case of uncertainty the building inspector shall determine the rear line.
 - (c) <u>Side lot line</u>. The property line between two adjacent lots. Where lots have multiple frontages on one or more streets, the required front yard shall be provided on each street.
- (71) <u>Lot of record</u>. A parcel of land which is part of a subdivision, the map or plat of which has been recorded in the office of the county clerk of Rockwall County; or a parcel of land not a part of an urban



or town lot subdivision, the deed of which has been recorded in the office of the county clerk of Rockwall County prior to the adoption date of the ordinance from which this Unified Development Code is derived which has not been divided since recording.

- (72) <u>Lot, reverse corner</u>. A corner lot whose front line faces at right angles to the front lot lines of the interior lots or whose rear lot line abuts the side lot lines of interior lots.
- (73) <u>Lot width</u>. The horizontal distance between side property lines, measured at the front setback line.
- (74) Lots in separate ownership at the time of the passage of this <u>Unified Development Code (UDC)</u>. A lot whose boundary lines, along their entire length touched lands under other ownership as shown by plat or deed recorded in the office of the county clerk of Rockwall County on or before the date of the adoption of the ordinance from which this Unified Development Code was derived.
- (75) <u>Maneuvering space</u>. The space entirely on private property required for maneuvering vehicles in such a manner as to preclude the backing of any vehicle into any street right-of-way.
- (76) <u>Manufactured home or HUD-code manufactured home</u>. A dwelling structure meeting the definitions and requirements specified in chapter 1201 of the State of Texas Occupational Code.
- (77) <u>Masonry</u>. Masonry construction shall be defined as construction composed of materials in the categories listed below and shall not include hollow clay tile or exposed lightweight block such as cinder block.

<u>Modular</u>.

Brick.

- Natural or quarried stone.
- Cast or cultured stone.
- Glass block or glass.
- Tile.
- Custom concrete masonry units (normal or heavy weight blocks with an integral color that is sandblasted, burnished or has a split face).
- (78) <u>Mobile home</u>. A dwelling structure meeting the definitions and requirements specified in chapter 1201 of the State of Texas Occupational Code.
- (79) <u>Modular homes</u>. Any permanent, single-family dwelling unit which has been prefabricated or factory constructed as a single unit or in sections or modules, and assembled at the factory or construction site and moved to a permanent location as a unit or in sections or modules, as a permanent single-family dwelling unit placed on a permanent foundation at such site and connected with all required utility services.
- (80) <u>Municipal uses</u>. Facilities owned or controlled by the City of Rockwall, including, but not limited to, office buildings, maintenance shops, treatment plants; community centers.
- (81) <u>Nonconforming use, building or yard</u>. A use, building or yard, which does not, by reason of design, use or dimensions, conform to the regulations of the district in which it is situated. It is a legal

nonconforming use if established prior to the passage of this Unified Development Code (UDC).

- (82) <u>Non-Permeable Coverage</u>. Coverage with non-permeable pavement.
- (83) <u>Parking area</u>. Space used exclusively for the parking of vehicles and where no other business is conducted paved to city specifications.
- (84) <u>Parking space</u>. Area, not closer than six feet from the back edge of the curb, the width and length of which shall exceed by a minimum of two feet the dimensions of the type of vehicle normally to be parked in the space, and connected to a street or alley by a driveway affording satisfactory ingress and egress. The minimum dimension of a parking space shall be in accordance with the adopted ordinances of the City of Rockwall regarding off-street parking.
- (85) <u>Patio home</u>. A single-family, residential dwelling unit that is most often a one-story L-shaped or U-shaped home utilizing the entire lot with an enclosed garden court for open space area. Fire retardant walls are utilized and additional open space is often provided by clustering the units.
- (86) <u>Paving</u>. Material which provides an all-weather surface for the parking of vehicles. All required paving shall meet the standards specified by applicable city specifications.
- (87) <u>Permitted use</u>. A use specifically allowed in one or more of the various districts without the necessity of obtaining a use permit.
- (88) <u>Person</u>. Any individual, association, firm, corporation, governmental agency or political subdivision.
- (89) <u>Place</u>. An open, unoccupied space other than a street or alley permanently established or dedicated as the principal means of access to property abutting thereon.
- (90) <u>Planned development (PD)</u>. Includes a combination of different dwelling types and/or a variety of land uses which creatively complement each other and harmonize with existing and proposed land uses in the vicinity, and comply with provisions of the ordinances governing planned developments.
- (91) <u>Planned shopping center</u>. A group of architecturally unified commercial establishments built on a site which is planned, developed, owned and managed as one operating unit related in its location, size, and type of shops to the trade area that the unit serves. The unit provides on-site parking in definite relationship to the types and total size of the stores.
- (92) <u>*Planning consultant*</u>. A private practitioner in planning, who is a member of the American Institute of Certified Planners (AICP).
- (93) <u>*Plat.*</u> A map of a subdivision or site plan that represents a tract of land, showing the boundaries and location of individual properties and streets.
- (94) <u>Recreational vehicle or travel trailer</u>. A vehicle which is:
 - (a) Built on a single chassis;
 - (b) 400 square feet or less when measured at the largest horizontal projections;
 - (c) Designed to be self-propelled or permanently towable by a

light duty truck; and

- (d) Designed primarily not for use as a permanent dwelling but as temporary living quarters for recreational, camping, travel, or seasonal use.
- (95) <u>Residential Development.</u> Any development on private land that is not classified as industrial or commercial development (*i.e. that* consists of development being performed within the Agricultural [AG], Single-Family Estate 1.5 [SFE-1.5], Single-Family Estate 2.0 [SFE-2.0], Single-Family Estate 4.0 [SFE-4.0], Single-Family 1 [SF-1], Single-Family 16 [SF-16], Single-Family 10 [SF-10], Single-Family 8.4 [SF-8.4], Single-Family 7 [SF-7], Zero Lot Line [ZL-5], Two-Family [2F], or Multi-Family 14 [MF-14] Districts that is based in residential land uses).
- (96) <u>Restaurant (limited service)</u>. A building or portion of a building, where the primary business is the on-premises sale of prepared food where patrons generally order or select items and pay before eating. Food and drink may be consumed on premises, taken out, or delivered to customers' location. Drive-through "pickup/order" window permitted provided that there is no public address system or speakers.
- (97) <u>Retail</u>. The sale of goods directly to a consumer. Engaged in, pertaining to, or relating to the sale of merchandise at retail. To sell by individual items or by the piece, directly to a consumer.
- (98) <u>Retail food store</u>. A retail establishment selling meats, fruits, vegetables, bakery products, light hardware, and other similar items which are purchased for use and consumption off the premises (may be drive-in or supermarket type).
- (99) <u>Right-of-way line</u>. A dividing line between a lot, tract, or parcel of land and the public right-of-way.
- (100) <u>Screening</u>. Screening that complies with the construction and maintenance regulations in <u>Section 05.02</u>, <u>Landscape Screening</u>, of Article 08, <u>Landscape and Fence Standards</u>, of the Unified <u>Development Code (UDC)</u>.
- (101) <u>Semi-public uses</u>. Public facilities including sanitary landfills, water treatment and supply facilities, and wastewater treatment facilities, but not including facilities owned or controlled by the city.
- (102) <u>Setback</u>. See Building setback line.
- (103) <u>Sign</u>. A name, identification, image, description, display or illustration which is affixed to, painted, or represented directly or indirectly upon a building, structure or piece of land, and which directs attention to an object, product, place, activity, facility, service, event, attraction, person, institution, organization or business which is visible from any street, right-of-way, sidewalk, alley, park or other public property. Customary displays of merchandise or objects and material without lettering placed behind a store window are not signs.
- (104) <u>Site</u>. A combination of continuous lots that may or may not be owned separately, that will be developed under one unified plan, as if it were a single parcel of land.
- (105) <u>Site plan</u>. The development plan for one or more lots on which is shown the existing and proposed conditions of the lot including: topography, vegetation, drainage, floodplain, marshes and waterways; open spaces, walkways, means of ingress and egress,

utility services, landscaping, structures and signs, lighting, and screening devices; any other information that reasonably may be required in order that an informed decision can be made by the approving authority.

- (106) <u>Small tree</u>. A tree of a species which normally reaches a height of less than 30 feet.
- (107) Soil. A medium that plants will grow in.
- (108) <u>Space</u>. A plot of ground within a mobile home or recreational vehicle park designated for the accommodation of one mobile home or one recreational vehicle, together with such open space as required by this chapter.
- (109) <u>Storage</u>. The accumulation, stocking, or depositing of materials or items. These may include materials for the eventual use or sale in a commercial enterprise, but does not include the storing of a personal car or truck on an individual residential lot.
- (110) <u>Story</u>. That part of a building included between the surface of one floor and the surface of the floor next above, or, if there be no floor above, that part of the building which is above the surface of a floor and the ceiling next above. A top story attic is a half-story, when the main line of the eaves is not above the middle of the interior height of such story. The first story is a full story when over 50% of its exterior walls are exposed to outside light and air entirely above grade and which exterior walls contain windows or doors permitting entrance of daylight and outside air.
- (111) <u>Street</u>. A public or approved private thoroughfare which affords the principal means of access to abutting property, excluding alleys, and as defined in the city's thoroughfare plan.
- (112) <u>Street line</u>. The dividing line between the street right-of-way and the abutting property.
- (113) <u>Structural alterations</u>. Any alteration involving a change in or addition to the supporting members of a building, such as bearing walls, columns, beams or girders.
- (114) <u>Structure</u>. Anything constructed or erected, which requires location on the ground, or attached to something having a location on the ground, including, but not limited to, signs, and excluding utility poles, fences and retaining walls.
- (115) <u>Subdivision</u>. The division of a lot, tract or parcel of land into two or more lots, tracts, parcels or other divisions of land for sale, development or lease.
- (116) <u>Urban Agriculture</u>. An industry located within or on the fringe of a town, a city or metro-area, which grows and raises, processes and distributes a diversity of food and non-food products, using largely human and natural resources, products and services found in and around the urban area, and in turn supplying human and material resources, products and services largely to the urban area.
- (117) <u>Variance</u>. Relief from or variation of the provisions of these regulations, other than use regulations, as applied to a specific piece of property, as distinct from rezoning, as further set out hereinafter in powers and duties of the board of adjustment.
- (118) <u>Visibility Triangle</u>. The term visibility triangle as defined in <u>Section</u> 01.08, <u>Public Right-of-Way Visibility</u>, of Article 05, <u>District</u> <u>Development Standards</u>, of the Unified Development Code (UDC).

- (119) Wall, exterior. Any wall or element of a wall, or any member or group of members, which defines the exterior boundaries or courts of a building and which has a slope of 60 degrees or greater with the horizontal plane.
- (120) Wholesale. The sale of commodities for the purpose of resale, as to retailers or jobbers rather than to consumers directly; opposed to retail. Of, pertaining to, or engaged in sale at wholesale.
- (121) Xeriscaping. A type of landscaping design that uses a combination of native plants and grasses, approved hardscapes and drought tolerant ground covers and planting materials for the purpose of conserving water and protecting the local environment.

SUBSECTION 02.02: LAND USE DEFINITIONS

- (A) Agricultural and Animal Related Land Uses.
 - (1) Agricultural Uses on Unplatted Land. Any area used for growing farm products, vegetables, fruits, trees, and grain and/or for the raising of farm animals (e.g. horses, cattle, sheep, etc.) -- including the necessary accessory uses for raising, treating, and storing products raised on the premises --, but not including the commercial feeding, cultivation of offal (i.e. entrails or internal organs) to swine or other animals and not including any type of agriculture or cultivation that is specifically prohibited by this federal, state, or local law.
 - (2) Animal Boarding/Kennel. Any premises in which more than three (3) dogs or three (3) cats or three (3) of any other domesticated animal over the age of three (3) months -- not including livestock or farm animals -- are housed, boarded, raised or trained as a commercial enterprise. This definition does not include pet shops.
 - (3) Animal Clinic for Small Animals without Outdoor Pens. An establishment where small animals and pets are admitted for examination, medical treatment, and boarding of animals is limited to short-term care incidental and subordinate to the clinic use.
 - (4) Animal Hospital or Clinic. A facility for the diagnosis, treatment, or hospitalization of animals.
 - (5) Animal Production or Husbandry. An agricultural operation specifically concerned with the raising of animals for meat, milk, eggs, or other products. Animal Production or Husbandry includes the *day-to-day* care, selective breeding and the raising of livestock.
 - (6) Animal Shelter or Loafing Shed. An agricultural structure that is typically built inside a pasture or paddock area that provides livestock with shade, water, and/or food.
 - (7) Barn or Agricultural Accessory Building. A barn or agricultural accessory building is a building that is located on a property that is a minimum of ten acres in size, zoned Agricultural (AG) District, and is intended to be used to store agricultural equipment used for animal production, crop production and/or other agricultural related uses.
 - (8) Crop Production. An area for raising or harvesting agricultural crops such as wheat, field forage, and other plant crops intended to provide food or fiber.

(9) Commercial Horse Corral or Stable. A facility or area where horses, mules, or other domestic animals are kept, housed, boarded, lodged, fed, hired, trained, sold, or bred as a commercial activity. The definition includes accessory uses such as riding lessons, clinics, and similar activities.

CITY OF ROCKWALL | UNIFIED DEVELOPMENT CODE

- (10) Private Horse Corral or Stable. A facility or area where horses, mules, or other domestic animals are kept, housed, boarded, lodged, fed, trained, or bred for the private use of the property owner.
- (11) Community Garden. A use in which an area of land is managed and maintained by a group of individuals to grow and harvest food and/or horticultural products for personal or group consumption or for sale or donation. A community garden area may be divided into separated garden plots for cultivation by one or more individuals, or may be farmed collectively by members of the group. A community garden may include common areas (e.g., hand tool storage sheds) maintained and used by the group.
- (12) Urban Farm. A use in which plants are grown for sale as products, and in which the plants or their biproducts are sold at the lot where they are grown or off-site, or both, and in which no other items are sold (e.g. flower and vegetable raising, orchards and vineyards, etc.).
- (13) Wholesale Nursery (i.e. without Retail Sales On-Site). An establishment for the cultivation and propagation, display, storage and wholesale of large plants, shrubs, trees and other materials used in the indoor or outdoor plantings; and the contracting for installation and/or maintenance of landscape materials as an accessory use.
- (B) Residential and Lodging Land Uses.
 - (1) Residential Accessory Building or Structure. A subordinate building having a use customarily incidental to and located on the lot occupied by the main building; or a use customarily incident to the main use of the property. A building housing an accessory use is considered an integral part of the main building when it has any part of a wall in common with the main building, or is under an extension of the main roof and designed as an integral part of the main building.
 - (2) Bed and Breakfast. A single-family owner-occupied house offering rooms with breakfast on a nightly basis for a fee.
 - Caretakers Quarters/Domestic or Security Unit. A residence (3) located on premises with a main residential or non-residential use and occupied only by a caretaker or guard employed on the premises.
 - (4) Convent, Monastery, or Temple. A facility or building occupied by a community of monks, nuns, priests, or similar sects living under religious vows.
 - (5) Duplex. A building designed and/or occupied exclusively by two (2) families living independently of each other on one (1) lot or parcel of land.
 - (6) <u>Commercial Garage</u>. Any premises and/or structures used for housing more than three (3) motor vehicles or where any

vehicles are kept for remuneration, hire, or sale and where a retail service station may be maintained as a secondary use.

- (7) <u>Residential Garage</u>. A residential accessory building used for the storage motor vehicles. These structures are typically attached to the primary structure; however, they may also be a detached structure.
- (8) <u>Guest Quarters/Secondary Living Unit</u>. An accessory building designed for the temporary occupancy of guests of the primary dwelling for which there is no remuneration and is not rented or otherwise used as a separate domicile.
- (9) <u>Home Occupation</u>. A commercial use customarily carried on in the home by members of the occupant family without structural alterations in the principal building or any of its rooms, without offering any commodity or service for sale on premises, without the installations of machinery or additional equipment other than that customary to normal household operations, without the employment of additional persons, without the use of a sign to advertise the occupations, and which does not cause the generation of other than normal noise, and pedestrian and vehicular traffic.
- (10) <u>Limited-Service Hotel</u>. A building or group of buildings used as a temporary dwelling place for individuals in exchange of financial consideration where customary hotel services such as linen, maid service, and telephone are provided. Hotel room units are accessed through doorways into an internal hallway, courtyard, or lobby. Financial consideration for hotel room units is generally calculated on a nightly basis.
- (11) <u>Full-Service Hotel</u>. A building or group of buildings designed for and occupied as a temporary dwelling place. Access to guestrooms shall be restricted exclusively to interior corridors, that shall be accessed via the main lobby of the building or entryways individually equipped with some form of securitycontrolled access system. Customary hotel services such as linen, maid service, telephone, and other guest amenities are provided and may also contain various personal service shops.
- (12) <u>Residence Hotel</u>. A building or group of buildings used as a temporary dwelling place for individuals in exchange for financial consideration where customary hotel services such as linen, maid service, and telephone are provided. Residence hotel room units are designed to be suitable for long-term occupancy with financial consideration being calculated on a nightly, weekly, and/or monthly basis. Typical residence hotel attributes include, but are not limited to, kitchen facilities, twostory design, and external doorways into room units.
- (13) <u>Motel</u>. A building or group of buildings used as a temporary dwelling place for individuals in exchange for financial consideration where customary hotel services such as linen, maid service, and telephone are provided. Each motel room unit has direct access to the outside. Financial consideration for motel room units is generally calculated on a nightly basis.
- (14) <u>Multi-Family Structure or Development</u>. A development consisting of at least three (3) single-family dwelling units grouped into a single building or multiple buildings on an individual parcel of land. Examples of a *Multi-Family*

Development include Triplexes, Quad or Fourplexes, apartments, condominiums, and etcetera.

- (15) <u>Portable Building</u>. A temporary building that may or may not have a foundation and is transportable.
- (16) <u>Residential Infill in or Adjacent to an Established Subdivision</u>. The new development of a single-family home or duplex on an existing vacant or undeveloped parcel of land or the redevelopment of a developed parcel of land for a new singlefamily home or duplex within an established subdivision that is mostly or entirely built-out.
- (17) <u>Single-Family Attached Structure</u>. A single-family residential structure that is occupied by one (1) family and shares a common wall or walls with another single-family residential structure, but that is on an individual lot and can be conveyed individually (*i.e.* one [1] dwelling unit per lot).
- (18) <u>Single-Family Detached Structure</u>. A single-family residential structure that is occupied by one (1) family, is situated on a single parcel of land, does not share a common wall or wall with any adjacent structures, and can be conveyed individually (*i.e.* one [1] dwelling unit per lot).
- (19) <u>Single-Family Zero Lot Line Structure</u>. A single-family detached structure that has a wall or walls that comes up to, or very near to, the edge of the property line on one (1) side of the property.
- (20) <u>Private Swimming Pool</u>. A swimming pool constructed for the exclusive use of the property owner and/or residents of a single-family, duplex, multi-family structure or development. A private swimming pool shall not be operated as a business.
- (21) <u>Private Tennis Court</u>. A surface designed and constructed for playing the game of tennis along with all fencing, nets and related appurtenances but excluding lighting for night play in residential areas except as may be otherwise permitted.
- (22) <u>Townhouse</u>. A single-family residential structure that is occupied by one (1) family and shares a common wall or walls with another single-family residential structure, but that is on an individual lot and can be conveyed individually (*i.e. one [1] dwelling unit per lot*). These units are typically constructed in a series or group of units.
- (23) <u>Urban Residential</u>. A development situated within the City's Downtown (DT) District -- which is also referred to as the urban core -- that allows for multiple single-family dwelling units grouped into a single building. This type of structure typically contains a mix of office, retail, and residential land uses.
- (C) Institutional and Community Service Land Uses.
 - (1) Assisted Living Facility. A facility that is licensed under Chapter 247, Assisted Living Facilities, of the Texas Health and Safety Code that furnishes -- in one (1) or more buildings - food, shelter, and limited assistance to persons who are unrelated to the proprietor of the establishment, and also provides personal care services.
 - (2) <u>Blood or Plasma Donation Center</u>. A facility that allows for a person or persons to donate or sell blood or plasma for use in medical or other products.

- (3) <u>Cemetery/Mausoleum</u>. A land used intended to be used for the burial of the human or animal remains and dedicated for cemetery purposes, including crematories, mortuaries and funeral chapels if operated in connection with and within the boundaries of such cemetery.
- (4) <u>Church/House of Worship</u>. A facility or area where people gather together for public worship, religious training, or other religious activities including a church, temple, mosque, synagogue, convent, monastery, or other structure, together with its accessory structures, including a parsonage or rectory. This use does not include home meetings or other religious activities conducted in a privately occupied residence.
- (5) <u>College, University, or Seminary</u>. An institution established for educational purposes offering courses for study beyond the secondary education level. This land use shall exclude *Trade Schools*.
- (6) <u>Convalescent Care Facility/Nursing Home</u>. A facility providing primarily inpatient health care, personal care, or rehabilitative services on a 24-hour basis over a long period of time to persons chronically ill, aged, or disabled who need ongoing health supervision, but not hospitalization.
- (7) <u>Congregate Care Facility/Elderly Housing.</u> A facility for longterm residence -- exclusively for persons 62 years of age or older -- who may need limited assistance with daily living activities, and which includes at a minimum each of the following amenities and personal care services: [1] private living quarters that are designed for a maximum of double occupancy and which no full kitchen facilities are permitted (i.e. no dishwasher or oven); [2] daily prepared meals in a common dining area; [3] housekeeping, laundry service, and private bus transportation service; [4] dedicated areas for social activities; and [5] dedicated areas for indoor and outdoor recreation activities.
- (8) <u>Crematorium</u>. A facility licensed, or qualified to be licensed, by the State of Texas for the cremation of human remains.
- (9) <u>Daycare with Seven (7) or More Children</u>. A state licensed facility -- other than a public, parochial, or private school -providing care for seven (7) or more children under the age of 14 years old for less than 24-hours per day (*typically daytime hours only*) at a location other than a residence.
- (10) <u>Emergency Ground Ambulance Services</u>. A facility that houses Emergency Medical Service (EMS) motor vehicles or ambulances that are dispatched to offer emergency paramedic services that require an urgent medical response.
- (11) <u>Group or Community Home</u>. A home for disabled persons whose ability to care for themselves, perform manual tasks, learn, work, walk, see, hear, speak or breath is substantially limited because the person has an orthopedic, visual, speech, or hearing impairment, Alzheimer's disease, pre-senile dementia, cerebral palsy, epilepsy, muscular dystrophy, multiple sclerosis, cancer, heart disease, diabetes, mental retardation, autism, or emotional illness.
- (12) <u>Government Facility</u>. An office of a governmental agency that provides administrative and/or direct services to the public,

such as, but not limited to: City services/offices, employment offices, police and fire stations, and/or motor vehicle licensing and registration services.

- (13) <u>Halfway House</u>. A facility where persons are aided in readjusting to society following a period of imprisonment, hospitalization, homelessness, or institutionalized treatment.
- (14) <u>Hospice</u>. A facility designed to provide a centralized program for palliative and supportive services to dying persons and their families in the form of physical, psychological, social, and spiritual care either directly or on a consulting basis.
- (15) <u>Hospital</u>. An institution providing health services primarily for human inpatient medical or surgical care for the sick or injured and including related facilities such as laboratories, outpatient departments, training facilities, central services facilities, and staff offices which are an integral part of the facilities.
- (16) <u>Public Library, Art Gallery, or Museum.</u> An institution for the collection, display and distribution of objects of art, science, or library sciences and which are sponsored by a public or quasipublic agency that is open to the general public.
- (17) <u>Mortuary or Funeral Chapel.</u> A place for the storage of human bodies prior to their burial or cremation, or a building used for the preparation of a deceased for burial and/or the display of the deceased through ceremonies prior to burial or cremation.
- (18) <u>Local Post Office.</u> A local branch of the United States Postal Services or a private commercial venture engaged in the distribution of mail, packages, and incidental services.
- (19) <u>Regional Post Office</u>. A branch of the United States Postal Services or a private commercial venture engage in the regional distribution of mail and packages to local post offices.
- (20) <u>Prison/Custodial Institution.</u> A facility responsible for the incarceration of adults that provides 24-hour supervision by professionals. These types of facilities include prisons, jails, and probation facilities.
- (21) <u>Public or Private Primary School</u>. A school that is either owned and operated by the independent school district or a private commercial organization for children from five (5) to 11-years of age to receive their primary or elementary education.
- (22) <u>Public or Private Secondary School</u>. A school that is either owned and operated by the independent school district or a private commercial organization for children from 11 to 18years of age to receive their secondary or high school education.
- (23) <u>Temporary Education Buildings for a Public or Private School</u>. A temporary building for classrooms, recreation and administrative needs for the independent school district or a private commercial organization as defined by Section 1202, *Industrialized Housing and Buildings*, of the Texas Occupations Code.
- (24) <u>Rescue Mission or Shelter for the Homeless</u>. A non-profit housing shelter operating as an accessory use to a religious facility, providing temporary free lodging for indigent individuals or families with no regular home or residential address. A *Rescue Mission or Shelter for the Homeless* shall house a

maximum of 15 individuals for a period not to exceed a maximum of 30-days.

- (25) <u>Social Service Provider (Except Rescue Mission or Shelter for</u> <u>the Homeless</u>). Any organization operating under a non-profit charter, the activities of which are devoted exclusively to charitable, benevolent, patriotic, employment related, or educational purposes not currently listed elsewhere in <u>Section</u> <u>01, Land Use Schedule</u>, of Article 04, Permissible Uses.
- (D) Office and Professional Land Uses.
 - (1) <u>Financial Institution</u>. A facility that is open to the public for the deposit, custody, loan, exchange or issue of money, the extension of credit, and/or facilitating the transmission of funds and that is licensed by the appropriate state or federal agency as a bank, savings and loan association, or credit union. Accessory uses may include automatic teller machines, drive through service, offices, and parking. This excludes bail bonds, pawnshops, payday advance/loan businesses, and motor vehicle title loan businesses.
 - (2) <u>Office Building</u>. A facility that provides executive, management, administrative, or professional services not specifically listed elsewhere in <u>Section 01, Land Use Schedule, of Article 04, Permissible Uses</u>, but not involving the sale of merchandise except as incidental to a permitted use. Typical examples include real estate, insurance, property management, investment, employment, travel, advertising, law, architecture, design, engineering, accounting, call centers, and similar offices. Accessory uses may include cafeterias, health facilities, parking, or other amenities primarily for the use of employees in the firm or building.
- (E) Recreation, Entertainment and Amusement Land Uses.
 - (1) <u>Temporary Carnival, Circus, or Amusement Ride</u>. A temporary, traveling show or exhibition that has no permanent structure or installation, and is intended to attract people to a site where there may or may not be an admission charge. These activities include: carnivals, circuses, rides, entertainment, gaming booths, food stands, exhibitions, and animal displays. Outdoor or indoor commercial amusement provided on a temporary basis.
 - (2) <u>Indoor Commercial Amusement/Recreation</u>. Any enterprise whose main purpose is to provide the general public with a variety of amusing or entertaining activities, including such activities as skating rinks, bowling alleys, video arcades, billiard tables and similar enterprises, but does not include theaters and auditoriums.
 - (3) <u>Outdoor Commercial Amusement/Recreation</u>. An amusement enterprise that offers entertainment or games of skill to the general public for a fee or charge wherein any portion of the activity takes place in the open.
 - (4) <u>Public or Private Community Recreation Club as an Accessory</u> <u>Use.</u> (1) <u>Public:</u> A facility or area that is owned and/or operated by a nonprofit organization and that provides for sports, leisure, and recreation activities operated for the general public. (2) <u>Private:</u> A recreation facility operated for the exclusive use of private residents or neighborhood groups and their guests, and not the general public.

- (5) <u>Private Country Club.</u> A facility or area laid out for recreational, athletic, and social purposes, with limited membership, and the use of which is primarily restricted to members and their guests. A golf course may be included as an additional principal use. Accessory uses may include retail sales, a club house, and other recreational facilities.
- (6) <u>Golf Driving Range.</u> An area improved with trees, greens, fairways, hazards, and which may include a clubhouse, dining room, and accessory recreational uses.
- (7) <u>Temporary Fundraising Events by Non-profit</u>. An event sponsored by a recognized legal nonprofit organization, intended to attract people to a site where there may or may not be an admission charge.
- (8) <u>Gun Club with Skeet or Target Range.</u> A facility or area for the sport of shooting at targets to test accuracy in rifles, pistols, or archery practice, owned or operated by a corporation, association, or persons.
- (9) <u>Health Club or Gym.</u> A public or private facility operated to promote physical health and fitness. Activities may include exercise, physical therapy, training, and education pertaining to health and fitness. Uses or combinations of uses or facilities would typically include -- *but are not limited to* -- game courts, weight lifting and exercise equipment, aerobics, swimming pools and spas, and running or jogging tracks.
- (10) <u>Private Club, Lodge or Fraternal Organization.</u> (1) <u>Private Club.</u> Private quarters for a private organization, a principal purpose of which is the preparation and service of food and/or drink for members and their guests only and falling within the definition of and permitted by Chapter 32, *Private Club Registration Permit*, of the Texas Alcoholic Beverage Code. (2) <u>Lodge or Fraternal Organization.</u> A facility or area for a special purpose organization or for the sharing of sports, arts, literature, politics, or other similar interests, but not primarily for profit or to render a service that is customarily carried on as a business, excluding churches, synagogues, or other houses of worship or religious assembly.
- (11) <u>Private Sports Arena, Stadium, and/or Track.</u> An athletic field or stadium that is not owned or operated by a public agency such as a city or school and operated for the exclusive use of its members and their guests and not the general public
- (12) <u>Public Park or Playground.</u> A facility or area for recreational, cultural, or aesthetic use owned or operated by a public agency and available to the general public. This definition may include -- but is not limited to -- lawns, decorative plantings, walkways, active and passive recreation areas, playgrounds, fountains, swimming pools, pavilions, wooded areas, and water courses.
- (13) <u>Sexually Oriented Businesses.</u> See <u>Article XI, Sexually</u> <u>Oriented Businesses</u>, of Chapter 12, <u>Businesses and Sales</u>, of the Municipal Code of Ordinances.
- (14) <u>Tennis Courts (i.e. Not Accessory to a Public or Private Country Club).</u> A surface designed and constructed for playing the game of tennis along with all fencing, nets and related appurtenances. This would be the primary use for a property and not attached to a Public or Private Country Club.

- (15) <u>Theater.</u> A structure that is open to the public and is used for dramatic, operatic, musical, motion picture, or other performance or entertainment-related activities, where admission is charged per performance or event, and where there is no audience participation other than as spectators. Such establishments may include incidental services such as food and beverage sales and other concessions.
- (F) Retail and Personal Service Land Uses.
 - <u>Antique/Collectible Store</u>. A retail establishment that engages in the selling of works of art, furniture or other artifacts of an earlier period.
 - (2) <u>Astrologer, Hypnotist, or Psychic</u>. An establishment providing predictions or readings of the future based on intuitive or mental powers, astrology, card or tea reading, crystal gazing, palmistry, or spiritual reading.
 - (3) <u>Banquet Facility/Event Hall</u>. An establishment that is leased on a temporary basis before the day of the event by individuals or groups who reserve the facility to accommodate private functions, including, but not limited to, banquets, weddings, anniversaries, receptions, business and organizational meetings, and other similar functions, to which the general public is not admitted and for which no admission charge is imposed. Such establishments may include kitchen facilities for the preparation of food or catering of food and areas for dancing, dining, and other entertainment activities that customarily occur in association with banquets, weddings, or receptions.
 - (4) <u>Portable Beverage Service Facility</u>. A portable beverage service facility is an establishment that sells beverages from a structure that can be moved from place to place but that stays at one location during a normal business day; food sales are prohibited in these facilities.
 - (5) <u>Brewpub.</u> A brewpub is a restaurant that incorporates a craft or microbrewery as an accessory use. The craft or microbrewery in conjunction with the restaurant allows for the manufacturing of beer -- in limited quantities -- for both on-premise and offpremise consumption.
 - (6) <u>Business School.</u> A business organized to operate for profit that offers instruction and training in a service or art such as secretarial school, barber college, beauty school or commercial art school, but not including manual trade schools.
 - (7) <u>Catering Service.</u> A food establishment without on-site banquet facilities that provides, prepares, and/or serves food at off-site locations for groups, where all food and service expenses are paid by the group and not for individual sale.
 - (8) <u>Temporary Christmas Tree Sales Lot and Similar Uses.</u> A building or land area that provides seasonal uses such as the sale of Christmas trees, pumpkins, and other temporary uses which occur at certain times of the year.
 - (9) <u>Copy Center.</u> An establishment that reproduces, in printed form, individual orders from a business, profession, service, industry, or government organization.



- (10) <u>Craft/Micro Brewery, Distillery and/or Winery.</u> A <u>craft/microbrewery</u> is a small-scale brewing facility designed for the production of malt liquors such as beer and ale, using grains such as oats, hops, rice, wheat, and barley, designed and managed to brew no more than 75,000 barrels of beer per year. A <u>distillery and/or winery</u> is a small-scale facility designed for the manufacture, bottling, labeling, packaging, and sale of wine containing not more than 24% alcohol by volume, distilled spirits and other liquors.
- (11) <u>Incidental Display.</u> An outdoor retail sale or commercial promotion, not in excess of thirty (30) days during any 12-month period, adjacent to an existing permanent business operated in the city where the products displayed or sold outdoors are the same as those sold inside the existing permanent business and where such activity is incidental to the normal conduct of business operated by the same merchant or his employer in an on-site building for which a valid Certificate of Occupancy (CO) exists and when permitted by the City.
- (12) <u>Food Truck/Trailer.</u> A food truck or trailer is a mobile food vendor that sells food and/or beverages that are either prepackaged or prepared in the confines of a portable truck/trailer, which can be moved from place to place, but is typically in a fixed location for extended periods of time.
- (13) <u>Garden Supply/Plant Nursery.</u> An establishment for the cultivation and propagation, display, storage and sale (*i.e. retail and wholesale*) of large plants, shrubs, trees and other materials used for in indoor or outdoor plantings; and the contracting for installation and/or maintenance of landscape material as an accessory use.
- (14) <u>General Personal Service.</u> Establishments primarily engaged in providing services generally involving the care of the person and/or his/her apparel including but not limited to barber and beauty shops, dressmaking, shoe shining, dry-cleaning and laundry pick-up stations, tailor or seamstress, and reducing salons/health clubs.
- (15) <u>General Retail Store.</u> A facility or area for the retail sale of general merchandise or food to the public for direct consumption and not for wholesale. Typical general merchandise includes clothing and other apparel; equipment for hobbies or sports; gifts; flowers and household plants; dry goods; groceries, convenience, and specialty foods; toys; furniture; books and stationery; pets; drugs; hardware; and similar consumer goods. This use does not include uses that are specifically addressed in <u>Section 01, Land Use Schedule, of Article 04, Permissible Uses</u>.
- (16) <u>Hair Salon and/or Manicurist.</u> A business that provides customers with beauty treatments including -- *but not limited to* -- haircuts, manicures, pedicures, and other similar treatments.
- (17) <u>Laundromat with Dropoff/Pickup</u>. A personal service shop that specializes in cleaning clothes that may or may not include coin-operated washing machines and dryers for public use.
- (18) <u>Self-Service Laundromat.</u> A facility where patrons wash, dry or dry clean clothing and other fabrics in machines operated by the patron.

- (19) <u>Massage Therapist.</u> Any building, room, place, or establishment other than where regularly licensed non-medical or non-surgical manipulative exercises or devices are practiced upon the human body manually or otherwise by a licensed massage therapist, physician, surgeon, dentist, occupational or physical therapist, chiropractor, or osteopath, with or without the use of therapeutic, electrical, mechanical, or bathing devices.
- (20) <u>Private Museum or Art Gallery.</u> An institution for the collection, display and distribution of objects of art or science, and which is sponsored by a public or quasi-public agency in a facility that is open to the general public.
- (21) <u>Night Club, Discotheque, or Dance Hall.</u> An establishment, facility, or room that offers or provides entertainment of any kind for remuneration, whether through fees, ticket sales, cover charges, membership, dues, or portion of funds generated in any other manner, usually collected at the time of customer entry into the establishment. Such establishments may provide accommodations for patron dancing; dispense alcoholic beverages for consumption on the premises; provide live, recorded, or televised music or comedy performances; and/or serve food as an ancillary service. Night Club shall not include indoor theaters, auditoriums and stadiums with fixed row seating, private clubs, bars, teen clubs, banquet halls, or establishments defined elsewhere in <u>Section 1, Land Use Schedule</u>.
- (22) <u>Pawn Shop.</u> A retail operation which provides for the lending of money with personal items held as collateral, or the purchasing, or the repurchasing of gold, silver, jewelry, watches, and gems in addition to other merchandise.
- (23) <u>Permanent Cosmetics.</u> A cosmetic technique which employs permanent pigmentation of the dermis as a means of producing designs that resemble makeup, such as eye-lining and other permanent enhancing colors to the skin of the face, lips, and eyelids.
- (24) <u>Pet Shop.</u> A Pet Shop is a retail business which sells different kinds of animals to the public. A variety of animal supplies and pet accessories are also sold in *Pet Shops*. The products typically sold in these establishments include -- *but are not limited to* -- food, treats, toys, collars, leashes, cat litter, cages and aquariums.
- (25) <u>Temporary Real Estate Sales Office.</u> Temporary on-site Real Estate Sales Offices located on property being sold, shall be limited to the period of sale of the lots with a two (2) year initial period and one (1) year extensions being authorized by the Chief Building Official.
- (26) <u>Rental Store without Outside Storage and/or Display.</u> A retail business that sells, rents, or leases tools, equipment, or other goods on a short-time basis to customers to the extent that the item is actually used by the customer.
- (27) <u>Restaurant with Drive Through or Drive-In.</u> A place of business whose primary source of revenue is derived from the sale of prepared food to the general public for consumption onpremise or off-premises and/or in a personal vehicle or where facilities are provided on the premises that encourages the

serving and consumption of food in a personal vehicle on or near the restaurant premises. The term shall not include a bakery, pastry shop, meat market, or ice cream parlor if onpremises consumption of food is not allowed.

- (28) <u>Restaurant without Drive Through or Drive-In.</u> A place of business whose primary source of revenue is derived from the sale of prepared food to the general public for consumption onpremise or off-premise and does not provide facilities that allow the serving and consumption of food in personal vehicles on or near the restaurant premises. The term shall not include a bakery, pastry shop, meat market, or ice cream parlor if onpremises consumption of food is not allowed.
- (29) <u>Retail Store with Gasoline Sales.</u> An establishment that engages in the sale of fuel, lubricants, and/or accessories for motor vehicles, and that may have ancillary retail sales of convenience goods. A dispenser in a <u>Retail Store with Gasoline Sales</u> is assumed to serve two (2) standard motor vehicles.
- (30) <u>Second Hand Dealer.</u> An establishment for the sale of any goods, materials, or other articles of merchandise that are not new (*e.g. consignment stores*). This definition includes items that have been used or worn previously by another.
- (31) <u>Art, Photography, or Music Studio.</u> A workplace for the teaching, preparation, or practice of an art such as animation, ceramics, dance, graphic design, music, painting, photography, pottery, scrapbooking, and sculpture.
- (32) <u>*Tailor, Clothing, and/or Apparel Shop.</u>* An establishment engaged in custom making, altering, or the repair of clothing.</u>
- (33) <u>Tattoo and/or Body Piercing.</u> An establishment whose principal business activity, either in terms of operation or as provided to the general public, is the practice of one (1) or more of the following: [1] placing of designs, letters, figures, symbols, or other marks upon or under the skin of any person, using ink or other substances that result in the permanent coloration of the skin, by means of the use of needles or other instruments designed to contact or puncture the skin; [2] creation of an opening in the body of a person for the purpose of inserting jewelry or other decoration.
- (34) <u>Taxidermist Shop.</u> A facility engaged in the preserving of an animal's body via mounting or stuffing for the purpose of display or study.
- (G) Commercial and Business Services Land Uses.
 - (1) <u>Bail Bonds</u>. An establishment that solicits, negotiates, and executes bonds or other security to guarantee the appearance in court of a person accused of a crime.
 - (2) <u>Building and Landscape Material.</u> An establishment for the sale of materials customarily used in the construction of buildings and other structures, including sales of lumber, drywall and similar construction materials.
 - (3) <u>Building Maintenance, Service, and Sales</u>. A facility or area for contracting services such as building repair and maintenance; the installation of plumbing, electrical, air conditioning, and heating equipment; janitorial services; and exterminating



services. The retail sale of supplies is permitted as an accessory use.

- (4) <u>Commercial Cleaners</u>. A facility or area for cleaning items in bulk quantities such as clothes and linens. This definition includes cleaning for hospitals, restaurants, hotels, diaper cleaning services, and other similar accounts, as well as rug and dry-cleaning plants where on-premise retail services to individual households are incidental to the operation of the plant.
- (5) <u>Custom and Craft Work</u>. A facility or area in which finished, personal, or household items that are either made to order or that involve considerable handwork are produced. Examples include but are not limited to textiles, pottery, furniture repair or refinishing, wood working, upholstery, sculpting, and other work or wood products on an individualized single item basis. Cabinetmaking and cabinet assembly shops are not included in this definition. The use of mechanized assembly line production is excluded from this definition.
- (6) <u>Electrical, Watch, Clock, Jewelry, and Similar Repair</u>. An establishment that designs, makes, sells or repairs small consumer goods.
- (7) <u>Feed Store, Ranch Supply</u>. An establishment for the selling of corn, grain, and other food stuffs for animals and livestock, and including other implements and goods related to agricultural processes, but not including farm machinery.
- (8) <u>Furniture Upholstery/Refinishing and Resale</u>. A furniture upholstery refinishing or resale business is a business that engages in the act of reupholstering, repairing, stripping, refinishing, restoring or rebuilding furniture for the purpose of retailing the finished good.
- (9) <u>Gunsmith Repair and Sales.</u> An establishment that specializes in the repair and/or sale of small fire arms (e.g. handguns and shotguns) for individuals.
- (10) <u>Heavy Machinery and Equipment Rental, Sales, and Service</u>. A building or open area, other than a right-of-way or a public parking area, used for the display, sale, rental, and storage of heavy machinery, either machines in general or as a functioning unit. Heavy machinery includes -- but is not limited to -- tractors, farm machinery, bulldozers, street graders, and paving devices.
- (11) *Locksmith*. A business that works with locks, keys and security systems.
- (12) <u>Machine Shop</u>. A shop wherein there are facilities and tools, which are utilized in the shaping and forging, welding or fabricating of metal products and/or related items.
- (13) <u>Medical or Scientific Research Lab</u>. A facility or area for conducting medical or scientific research, investigation, testing, or experimentation, but not facilities for the manufacture or sale of products, except as incidental to the main purpose of the laboratory. This definition also includes labs for the manufacture of dentures and prostheses.
- (14) <u>Manufactured Homes Sales</u>. The offering for sale, storage, or display of new and/or used manufactured homes on a parcel

of land but excluding the use of such facilities as dwellings either on a temporary or permanent basis.

- (15) <u>Research and Technology/Light Assembly</u>. An indoor facility that includes laboratories and experimental equipment for medical testing, prototype design and development, and product testing.
- (16) <u>Shoe and Boot Repair and Sales</u>. A business that specializes in the sale and repair of shoes and boots.
- (17) <u>*Trade School.*</u> Establishments, other than public or parochial schools, private primary or secondary schools, or colleges, offering training or instruction in a trade, art, or occupation.
- (18) <u>Temporary On-site Construction Office</u>. A structure or shelter used in connection with a development or building project for housing on the site of temporary administrative and supervisory functions and for sheltering employees and equipment.
- (H) Auto and Marine-Related Land Uses Conditions.
 - (1) <u>Major Auto Repair Garage</u>. Major repair, rebuilding or reconditioning of engines, transmissions, or other major components for motor vehicles; collision services including body, frame, or fender straightening or repair; customizing; overall painting or paint shop; automotive glass and upholstery; those uses listed under Automobile repair, minor, and other similar uses. All repair work shall be performed inside an enclosed building. Vehicles shall not be stored on site no longer than 90-days.
 - (2) <u>Minor Auto Repair Garage</u>. Minor repair or replacement of parts, tires, tubes, and batteries; diagnostic services; minor motor services such as grease, oil spark plugs, and filter changing; tire alignment; tune-ups, emergency road service; replacement of starters, alternators, hoses, brake parts, mufflers; performing state inspections and making minor repairs necessary to pass said inspection; servicing of airconditioning systems, and similar minor services for motor vehicles except heavy land vehicles, but not including any operation named under Automobile repair, major, or any other similar use. All work must be performed inside an enclosed building. Vehicles shall not be stored on site for longer than 14 days.
 - (3) <u>Automobile Rental</u>. A business that engages in the rental of light load motor vehicles for short periods of time for a fee. This use excludes the truck and heavy equipment rental.
 - (4) <u>Boat and Trailer Dealerships (New and Used)</u>. A business that buys and sell boats and boat trailers that are both new and used.
 - (5) <u>Car Wash</u>. A facility or area for the cleaning or steam cleaning, washing, polishing, or waxing of passenger vehicles by machine or hand-operated facilities. A car wash may be [1] a single unit type that has a single bay or a group of single bays with each bay to accommodate one vehicle only; or [2] a tunnel type that allows washing of multiple vehicles in a tandem arrangement while moving through the structure.

- (6) <u>New and/or Used Indoor Motor Vehicle Dealership/Showroom</u>. The indoor storage of operable automobiles in a fully enclosed building for the purpose of holding such vehicles for sale, lease, distribution, or storage.
- (7) <u>Motor Vehicle Dealerships for Cars and Light Trucks</u>. Retail sales of new automobiles or light load vehicles, including, as a minor part of the business, the sales of used automobiles or light load vehicles and the service of new or used vehicles within an area or enclosed building.
- (8) <u>Commercial Parking Lot.</u> An area or structure intended for parking that is operated as a business enterprise with a service charge or fee being paid to the owner or operator for the storage or parking of privately-owned vehicles, and is not reserved or required to accommodate occupants, clients, customers, or employees of a particular establishment or premises.
- (9) <u>Non-Commercial Parking Lot</u>. An area, structure, or shared area that is open to the general public for the temporary parking of operable personal and light commercial vehicles.
- (10) <u>Recreational Vehicle (RV) Sales and Service.</u> An establishment that engages in the sale and/or leasing of new and/or used recreation vehicles (including as an accessory use) and the repair and service of these vehicles.
- (11) <u>Service Station</u>. An establishment where gasoline and other petroleum products are sold as the principal use of the property. Light maintenance activities such as engine tuneups, lubrication, and minor repairs may also be provided if incidental to such principal use.
- (12) <u>Towing and Impound Yard</u>. Any lot that two (2) or more motor vehicles of any kind of for the purpose of holding such vehicles in reserve or incapable of being operated due to condition or lack of license have been placed for the purpose of obtaining parts for recycling or resale.
- (13) <u>Towing Service without Storage</u>. Establishment that provides for the removal of vehicles but does not include disposal, permanent disassembly, salvage or accessory storage of inoperable vehicles.
- (14) <u>*Truck Rental.*</u> The display and rental of new or used heavy commercial vehicles or trucks in operable condition.
- (15) <u>Truck Stop with Gasoline Sales and Accessory Services</u>. An area for parking heavy commercial vehicles and/or trucks for storage purposes including the retail dispensing and/or sales of truck and automobile fuels, lubricants and/or accessories as an accessory use and not including automotive repair services.
- (I) Industrial and Manufacturing Land Uses.
 - (1) <u>Asphalt or Concrete Batch Plant</u>. A permanent manufacturing facility for the production of concrete or asphalt.
 - (2) <u>Temporary Asphalt or Concrete Batch Plant</u>. A temporary manufacturing facility for the production of concrete or asphalt during construction of a project and to be removed when the project is completed.

- (3) <u>Bottle Works, Milks, or Soft Drinks</u>. A facility for food or beverage processing that uses mechanized assembly line production for canned or bottled goods.
- (4) <u>Brewery or Distillery</u>. A brewery or distillery is an industrial facility where the primary purpose of the facility is the manufacturing of malt, brewed and/or distilled beverages produced on the premises for sale or distributed for off-premise consumption.
- (5) <u>Carpet and Rug Cleaning</u>. A personal service business that specializes in the cleaning of carpet and rugs in both residential and non-residential structures.
- (6) <u>Environmentally Hazardous Materials</u>. Any solid, liquid, or gaseous matter which is present in sufficient quantities to endanger health, safety, or comfort of persons in the vicinity or which may cause injury or damage to property.
- (7) <u>Food Processing with No Slaughtering.</u> A facility or area in which food for human consumption in its final form, such as candy, baked goods, tortillas, and ice cream is produced, and the food is distributed to retailers or wholesalers for resale on or off the premises. Food or beverage processing using mechanized assembly line production of canned or bottled goods is excluded from this definition. Sales may either be retail or wholesale, and are generally made to businesses rather than to individual households.
- (8) <u>Light Assembly and Fabrication.</u> A business where parts, manufactured elsewhere, are assembled with the assistance of power-driven machines and materials-handling equipment, and manipulated primarily by hand which produces low dust and fiber, and all materials are assembled and stored within an enclosed building.
- (9) <u>Heavy Manufacturing</u>. A facility or area for generally massproducing goods usually for sale to wholesalers or other industrial or manufacturing uses. A heavy manufacturing use is one which employs the following or similar types of processes: [1] the milling of grain as retail sales and service; [2] producing animal food and tanning animal hides; [3] production of large durable goods such as but not limited to motorcycles, cars, manufactured homes, or airplanes; [4] canning or bottling of food or beverages for human consumption using a mechanized assembly line; [5] manufacturing of paint, oils, pharmaceuticals, cosmetics, solvents, and other chemical products, and use of a foundry for metals; [6] production of items made from stone, clay, metal, or concrete; and, [7] tire recapping or retreading.
- (10) <u>Light Manufacturing</u>. A facility or area for producing goods without the use of chemical processing of materials. Light manufacturing activities include -- but are not limited to -- the following activities: [1] assembly, finishing, and/or packaging of small items from component parts made at another location (examples include but are not limited to cabinetmaking, or the assembly of clocks, electrical appliances, or medical equipment); [2] production of items made from materials derived from plants or animals, including but not limited to leather, pre-milled wood, rubber, paper, wool, or cork, or from textiles or plastics; [3] electrical component manufacturing; [4] reproduction, cutting, printing, or binding of written materials,



drawings, or newspapers on a bulk basis using lithography, offset printing, blue printing, and other similar methods; [5] machine or welding shop where material is processed by machining, cutting, grinding, welding, or similar processes; and, [6] spray painting or motor vehicle conversion.

- (11) <u>Metal/Electro Plating</u>. The process that uses an electric current to reduce dissolved metal cations so that they form a thin coherent metal coating on an electrode.
- (12) <u>Mining and Extraction (Sand, Gravel, Oil and Other)</u>. The process of extracting natural resources from the earth that includes -- but is not limited to -- sand, gravel, stone, and petroleum.
- (13) <u>Printing and Publishing.</u> An establishment whose primary service is long-run printing including -- *but not limited to* -- book, magazine, and newspaper publishing.
- (14) <u>Indoor Salvage or Reclamation of Products.</u> An indoor facility for storing, keeping, selling, dismantling, or salvaging scrap or discarded material or equipment not listed elsewhere in this Code. The term "scrap or discarded materials" includes but is not limited to metal, paper, rags, tires, bottles, inoperable or wrecked motor vehicles, motor vehicle parts, machinery, structural steel, equipment, and appliances. This definition includes indoor facilities for recycling recoverable resources, such as newspapers, magazines, books, and other paper products; glass, metal cans, and other products, to return such products to a condition in which they may again be used for production.
- (15) <u>Outdoor Salvage of Products.</u> An outdoor or partially outdoor facility or area for storing, keeping, selling, dismantling, or salvaging scrap or discarded material or equipment not listed elsewhere in this Code. The term "scrap or discarded materials" includes but is not limited to metal, paper, rags, tires, bottles, inoperable or wrecked motor vehicles, motor vehicle parts, machinery, structural steel, equipment, and appliances. This definition includes outdoor or partially outdoor facilities for recycling recoverable resources, such as newspapers, magazines, books, and other paper products; glass, metal cans, and other products, to return such products to a condition in which they may again be used for production.
- (16) <u>Sheet Metal Shop.</u> A company that specializes in the creation of metal structures by cutting, bending and assembling processes.
- (17) <u>Tool, Dye, Gauge, and Machine Shop</u>. A workshop were metal fabrication tools, including but not limited to lathes, presses, and mills, are used for making finishing, or repairing machines or machine parts.
- (18) <u>Welding Repair</u>. A technique in which a cracked material is removed by arc gouging and the element is welded to re-join the material on either side of the crack.
- (19) <u>Winery</u>. A winery is the industrial manufacturing, bottling, labeling and packaging of wine in accordance with the Texas Local Government Code (TLGC).
- (J) Wholesale, Distribution and Storage Land Uses.

- <u>Cold Storage Plant.</u> A commercial establishment where foods are stored either in lockers, rented or leased, or in vaults in bulk for distribution to the home or other commercial businesses. There is no slaughtering of animals on the premises.
- (2) <u>Heavy Construction/Trade Yard.</u> A land or structure used primarily for the storage of equipment, vehicles, machinery, building materials, paint, piping, or electrical components being used by the owner or occupant of the premises in the conduct of a building trade.
- (3) <u>Landfill.</u> A tract of land used for the burial of farm, residential, institutional, or commercial waste that is not hazardous, medical, or radioactive.
- (4) <u>Mini-Warehouse</u>. A Mini-Warehouse (or self-storage facility) is an enclosed storage facility containing independent, fully enclosed bays that are generally leased to individuals for longterm storage of their household goods or personal property.
- (5) <u>Outside Storage and/or Outside Display</u>. The permanent or continuous keeping, displaying, or storing of unfinished goods, material, merchandise, equipment, service vehicles or heavy vehicles outside of a building on a lot or tract overnight or for more than 24-hours.
- (6) <u>Recycling Collection Center</u>. An enclosed trailer used for the collection and temporary storage of empty beverage containers, aluminum, glass, plastic, paper, clothing, or similar materials for recycling purposes. This definition includes automated can banks that crush cans as they are deposited. This definition does not include donation boxes for clothing, toys, household goods, and similar items.
- (7) <u>Warehouse/Distribution Center</u>. A building used primarily for the storage and distribution of goods, merchandise, supplies, and equipment including wholesalers which display, sell, and distribute merchandise to business representatives for resale but excluding *Truck Terminal*.
- (8) <u>Wholesale Showroom Facility</u>. An establishment that primarily consists of sales offices and sample display areas for products and/or services delivered or performed off-premises. Catalog and telephone sales facilities are appropriate. Incidental retail sales of products associated with the primary products and/or services are permitted. Warehousing facilities shall be incidental to the primary use and shall not exceed 50% of the total floor area.
- (K) Utilities, Communications, and Transportation Land Uses.
 - (1) <u>Airport, Heliport, or Landing Field.</u> An area used or intended for use for the landing and takeoff of aircraft and other aviation uses; An appurtenant area used or intended for use for an airport building or other airport facility or right-of-way, including a building or facility for the shelter, supply, repair, and maintenance of aircraft and related purposes; An airport building or facility located on an appurtenant area; Facilities for the fueling of aircraft; Buildings for office use; and Related uses and buildings and other uses and buildings incidental to any of the foregoing.
 - (2) <u>Accessory Antenna.</u> Any structure or device used to collect, receive, transmit, or radiate electromagnetic waves. Antennae

may be mounted on towers or on buildings, and may be concealed or unconcealed.

- (3) <u>Commercial Antenna.</u> Any antenna system that provides the transmission, retransmission, and/or reception of radio, television, electromagnetic, or microwave signals primarily for the purpose of operating a business and/or for financial gain.
- (4) <u>Antenna for Amateur Radio.</u> Any antenna system that provides the transmission, retransmission, and/or reception of radio, television, electromagnetic, or microwave signals for private or personal use and not for the purpose of operating a business and/or for financial gain.
- (5) <u>Antenna Dish.</u> An antenna that is parabolic or bowl-shaped and that receives and/or transmits signals in a specific directional pattern
- (6) <u>Commercial Freestanding Antenna.</u> A self-supporting, tubularshaped antenna support structure which consists of a single vertical pole fixed into the ground and/or attached to a foundation.
- (7) <u>Mounted Commercial Antenna.</u> Any exterior transmitting or receiving device mounted on or within a support structure, building, or structure and used in communications that radiate or capture electromagnetic waves, digital signals, analog signals, radio frequencies (excluding radar signals), wireless telecommunications signals, television signals, or other communications signals.
- (8) <u>Bus Charter and Service Facility.</u> A facility for the loading and discharging of train or bus passengers.
- (9) <u>Helipad.</u> An area of land or water or a structural surface which is used, or intended for use, for the landing and takingoff of helicopters, and any appurtenant areas which are used, or intended for use, for heliport buildings and other heliport facilities.
- (10) <u>Non-Municipally Owned or Controlled Utilities.</u> The use of land for lines and facilities related to the provision, distribution, collection, transmission, or disposal of water, storm and sanitary sewage, oil, gas, power, information, telecommunication and telephone cable, and facilities for the generation of electricity, which are non-municipally owned or controlled.
- (11) <u>Municipally Owned or Controlled Facilities, Utilities, and Uses.</u> The use of land for lines and facilities related to the provision, distribution, collection, transmission, or disposal of water, storm and sanitary sewage, oil, gas, power, information, telecommunication and telephone cable, and facilities for the generation of electricity, which are municipally owned or controlled.
- (12) <u>Private Streets.</u> A private vehicular access way shared by and serving two (2) or more lots, which is not dedicated to the public and is not publicly maintained. Private streets and alleys may be established only under the terms of the Subdivision Ordinance. The term "private street" shall be inclusive of alleys.
- (13) <u>Radio Broadcasting.</u> A land use that broadcasts amplitude modulation or frequency modulation audio signals for general public reception.

- (14) <u>Railroad Yard or Shop.</u> A facility used for the storage of railway cars, boxcars and engines and related equipment.
- (15) <u>Recording Studio.</u> A facility that provides an environment for the purposes of writing, collaborating, preforming, instruction, preparing, or completing audio recordings.
- (16) <u>Satellite Dish.</u> An oval or round, parabolic apparatus capable of receiving television communications.
- (17) <u>Solar Energy Collector Panels and Systems</u>, A ground- or building-mounted solar collection system consisting of solar photovoltaic cells, panels, or arrays and related equipment that relies upon solar radiation as an energy source for collection, inversion, storage, and distribution of solar energy for electricity generation, and that supplies electrical power independently of an electrical production and distribution network.
- (18) <u>Transit Passenger Facility.</u> Any premises for the loading and unloading of passengers by a public or private transit company including the temporary parking of transit vehicles between routes or during stop overs and excluding overnight parking, storage, and maintenance of transit vehicles. This definition shall not include bus stops along rights-of-way.
- (19) <u>Trucking Company.</u> An area and building where cargo is stored and where trucks, including tractors and trailer units, load and unload cargo on a regular basis. May include facilities for the temporary storage of loads prior to shipment.
- (20) <u>TV Broadcasting and Other Communication Services.</u> The offering of telecommunications for a fee directly to the public, or to such classes of users as to be effectively available directly to the public, regardless of the facilities used.
- (21) <u>Franchise Utilities.</u> A non-public utility requiring special facilities in residential areas or on public property such as heating, cooling, or communications not customarily provided by the municipality or public utilities.
- (22) <u>General Utility Installation.</u> Permanent facilities and structures operated by companies engaged in providing transportation and utility services including -- *but not limited to* -- railroad track rights-of-way, sewage pumping stations, telephone exchanges, transit station turnarounds, water reservoirs and water pumping stations.
- (23) <u>Utility/Transmission Lines.</u> Facilities which serve to distribute and transmit electrical power, gas and water, including but not limited to electrical transmission lines, gas transmission lines, telephone lines and metering stations, whether operated by the city or private utility company.
- (24) <u>Wireless Communication Tower</u>. Any structure that is designed and constructed primarily for the purpose of supporting one or more antennae that transmit information (*audio, video, data*) in the form of electromagnetic signals to one or more receivers without the use of a physical connection between the transmitting and receiving source. The term includes but is not limited to lattice towers, guyed towers, and monopole towers. The term does not include a clock tower, bell tower, steeple, light pole, power pole, water tower, or similar structure that incidentally supports antennae. Towers may be freestanding or



building-mounted, and may be concealed or unconcealed.

APPENDIX A | PLANNED DEVELOPMENT DISTRICTS

SECTION 01 | LIST OF APPROVED PLANNED DEVELOPMENT (PD) DISTRICTS



SECTION 01 | LIST OF APPROVED PLANNED DEVELOPMENT (PD) DISTRICTS

The following is a list of approved Planned Development (PD) Districts in the City of Rockwall.

PD NO.	ALIASES	SUPERSEDED ORDINANCES	REGULATING ORDINANCES	RESOLUTIONS	ADD. INFO.
PD-001	Ridge Road Shopping Center & Rockwall Commons	<u>72-02, 83-21, 02-49 & 12-03</u>	<u>16-06</u>		
PD-002	Lakeside Village & Turtle Cove Subdivisions		<u>72-02, 73-33, 80-19, 84-53, 85-</u> <u>16, 86-28 & 96-6</u>		View
PD-003	The Shores Subdivision		<u>72-02, 73-02, 77-19A, 80-33,</u> <u>84-59, 86-23, 86-39, 86-61, 89-</u> 04, 94-35, 96-23, & 11-44		
PD-004	Ridge Road South of the Commons		<u>72-3 & 01-26</u>		
PD-005	Caruth Lake Subdivision	<u>73-31, 87-23, 88-11, 96-25, &</u>	<u>19-38</u>		View
PD-006		00-28			View
PD-007	Harbor Retail/Hilton Hotel	73-47, 82-36 & 87-11	17-11		
PD-008	Chandler's Landing Subdivision		73-48, 84-04, 84-16, 84-19, 85- 43, 86-04, 86-64, 86-87, 87-45, 88-17, 88-51, 90-38, 91-43, 92- 39, 92-41, 92-43, 02-50, 05-30 & 14-15	<u>87-19 & 87-20</u>	View
PD-009	Hospital/Medical District		<u>73-49, 86-55, 87-30, 88-13, 88-</u> 20, 95-17, 01-43, 04-02, 11-31, <u>& 13-43</u>		
PD-010	Cambridge PD		<u>74-32, 96-03, 00-08, 04-25, 04-</u> 40, 12-13, & 13-39	<u>87-08, 88-01 &</u> 03-20	View
PD-011	Hillcrest Shores Subdivision		<u>73-52, 80-13, 93-11, 01-08 &</u> 04-37	00 20	View
PD-012	Amachris Place		80-14 & 06-46		
PD-013	Windmill Ridge Subdivision		<u>81-05, 84-43 & 94-41</u>		View
PD-014			82-02, 83-60 & 09-42		View
PD-015	Signal Ridge Condominiums		<u>82-14, 83-19 & 83-62</u>		
PD-016			<u>82-22</u>		
PD-017	Lyden Park Estates Subdivision		<u>82-26, 95-50 & 03-24</u>		
PD-018	Lago Vista Subdivision		<u>82-32, 85-23 & 94-18</u>		
PD-019			<u>82-37 & 87-37</u>		
PD-020	Orleans on the Lake Subdivision		<u>82-38, 84-34 & 87-38</u>		
PD-021	St. Mary's Place Subdivision		<u>83-11</u>		
PD-022	Portofino Condominiums		<u>83-18 & 84-52</u>		
PD-023	Waggoner Gardens		<u>85-15</u>		
PD-024			<u>86-17</u>		
PD-025			<u>86-59</u>		
PD-026	Collateral Consultants		<u>87-05</u>		
PD-027	Damascus Road/Heritage Christian		<u>87-31 & 04-43</u>		
PD-028			<u>87-61 & 89-01</u>		
PD-029	Lakeview Summit Subdivision		<u>87-66 & 96-02</u>		
PD-030	US Housing Authority		<u>88-55</u>		
PD-031	Collateral Consultants		<u>89-02</u>		
PD-032	The Harbor District	85-25, 85-26, 89-20, 02-55, 08- <u>11, 10-21, 11-43, 14-51, 16-13,</u> <u>16-48, & 17-64</u>	<u>17-22 (PD Development Plans:</u> <u>11-16, 16-28, 18-16, 19-21 &</u> <u>19-25)</u>	<u>10-40</u>	
PD-033			<u>90-09</u>		

CITY OF ROCKWALL | UNIFIED DEVELOPMENT CODE

PD NO. PD-034	ALIASES	SUPERSEDED ORDINANCES	REGULATING ORDINANCES 91-09	RESOLUTIONS	ADD. INFO. View
PD-035	Granite & Marble Consultants, Inc.		<u>91-29</u>		View
PD-036			<u>92-36</u>		<u></u>
PD-037	Dirkse Residential Office		92-44 & 99-44		
PD-038	900 Sids Road		<u>93-10</u>		
PD-039	Canyon Ridge Apartments		<u>93-45</u>		
PD-040	Benton Woods Subdivision		<u>94-07</u>		
PD-041	The Preserve Subdivision		<u>94-15 & 01-27</u>		
PD-042	Goliad Art Gallery and Studio		<u>95-14</u>		
PD-043	S&A Systems		<u>96-37</u>		
PD-044	TransAM Trucking		<u>97-28 & 09-03</u>		
PD-045	Lofland Farms Subdivision		<u>98-16</u>		
PD-046	Corner of FM-549 and SH-276		99-05 & 11-46		
PD-047		<u>99-17 & 07-04</u>	<u>19-24</u>		
PD-048	Bank of America	<u>33 11 d 01 04</u>	<u>99-21</u>		
PD-049	Neighborhood Walmart		<u>01-12</u>		
1 D-049	Neighborhood Wainfait	01-53, 02-46, 04-24, 04-39, 05-	<u>01-12</u>		
PD-050	North Goliad Street Retail Corridor	<u>03, 05-08, 05-18, 05-35, 07-29 &</u> <u>16-15</u>	<u>17-19</u>		
PD-051	The Oaks of Buffalo Way, Phase 2		<u>01-61</u>		
PD-052		<u>02-14</u>	<u>16-45</u>		
PD-053			<u>02-33 & 14-23</u>		
PD-054	Flagstone Estates Subdivision		<u>02-52 & 04-31</u>		
PD-055			<u>03-40</u>		
PD-056	American National Bank		<u>04-30</u>		
PD-057	Alliance Addition		<u>04-48</u>		
PD-058	Dalton Ranch Subdivision		<u>04-54</u>		
PD-059	Park Place Subdivision	<u>04-59 & 06-51</u>	<u>19-08</u>		
PD-060	Rockwall School of Music		<u>05-05</u>		
PD-061			<u>05-19</u>		
PD-062	Canup Property		<u>05-42</u>		
PD-063	Somerset Park Subdivision	<u>05-51</u>	<u>14-49</u>		
PD-064	Fontanna Ranch Subdivision, Phases 1 & 2		<u>05-58</u>		
PD-065	North Lakeshore Valley/Arkoma Development	<u>06-02, 08-02 & 10-28</u>	<u>17-03</u>		View
PD-066	Firenza		<u>06-20</u>		
PD-067	Fontanna Ranch Subdivision, Phase 3		<u>06-21</u>		
PD-068	Evergreen Senior Living/Fireside Village	<u>06-32</u>	<u>17-05</u>		
PD-069	Green Valley Residential/Office		<u>07-09</u>		
PD-070	Stone Creek Retail/Stone Creek Subdivision	<u>07-13</u>	<u>09-01, 09-44 & 11-35 (PD</u> Development Plans: 17-08)		
PD-071	John King Boulevard & SH-66		<u>07-19 & 08-45</u>		
PD-072	Watson Estates		<u>08-34</u>		
PD-073	REDC Technology Park		<u>09-09</u>		

CITY OF ROCKWALL | UNIFIED DEVELOPMENT CODE



PD NO.	ALIASES	SUPERSEDED ORDINANCES	REGULATING ORDINANCES	RESOLUTIONS	ADD. INFO.
PD-074	Breezy Hill Subdivision	<u>09-19, 12-26, 14-26 & 16-59</u>	<u>17-60</u>		
PD-075	Lake Rockwall Estates	<u>09-37</u>	<u>16-01</u>		
PD-076	Dowell Road Subdivision		<u>14-50</u>		
PD-077	Gideon, Phase I		<u>15-20</u>		
PD-078	Discovery Lakes		<u>15-24</u>		
PD-079	Saddle Star Estates South	<u>16-07</u>	<u>16-39</u>		
PD-080	Saddle Star Estates North		<u>16-08</u>		
PD-081	Ridgecrest Subdivision		<u>16-42</u>		
PD-082	Terracina Estates	<u>16-43</u>	<u>18-08</u>		
PD-083	SWBC Apartment Complex		<u>17-18</u>		
PD-084	Gideon, Phase II		<u>17-25</u>		
PD-085	Ladera Rockwall	<u>17-55</u>	<u>18-32</u>		
PD-086	Rockwall SIL; The Alders		<u>17-62</u>		
PD-087	Park Station Subdivision		<u>18-46</u>		
PD-088	Northgate Subdivision		<u>19-26</u>		

APPENDIX B | SPECIFIC USE PERMITS

SECTION 01 | LIST OF APPROVED SPECIFIC USE PERMITS (SUP'S)



SECTION 01 | LIST OF APPROVED SPECIFIC USE PERMITS (SUP'S)

The following is a list of approved Planned Development (PD) Districts in the City of Rockwall.

SUP NO.	CASE NO.	ORDINANCE NO.	PROJECT DESCRIPTION	ADDRESS
S-001	0.1021101	0.000000000	Municipal Airport	1701 Airport Road
S-002		MINUTES	Kindergarten & Day School	501 Austin Street
S-003	Z1973-001	MINUTES	Day Care Facility	915 N. Goliad Street
S-004		<u>74-32</u>	Recreational Areas w/in Cambridge Co. Property	810 Walnut Ridge Drive
S-005	PZ1976-001-01	<u>76-06</u>	Home Occupation Restaurant (Boots Burgers)	701 Austin Street
S-006	PZ1977-009-01	<u>77-19</u>	Auto-Laundry	705 Rusk Street
S-007	PZ1977-011-01	<u>78-10</u>	Mini Warehouse	N/A [Abstract]
S-008		<u>79-16</u>	Sewage Treatment Plant	N/A [Abstract]
S-009		<u>80-18</u>	Concrete Batching Plant	2010 Kristy Lane
S-010	PZ1982-003-01	<u>82-31</u>	Day Care Facility	302 E. Boydstun Street
S-011	PZ1982-011-01	<u>83-01</u>	Private Club (Bejars)	400 S. Goliad Street
S-012	PZ1983-011-02	MINUTES	Car Auction (Outside Storage)	1730 E. IH-30
S-013	Z2004-022	<u>04-45</u>	Baley Pool Cabana	5135 Bear Claw Lane
S-014	Z2004-023	<u>04-46</u>	Bon Appetite	804 N. Goliad Street
S-015	Z2004-030	<u>04-53</u>	J. Ford Detached Garage	12 Crestview Circle
S-016	Z2004-036	<u>04-60</u>	Duggan Horse Barn	2716 S. FM 549
S-017	Z2004-038	<u>04-61</u>	Accessory Building	2548 S. FM 549
S-018	Z2005-011	<u>05-15</u>	Ice Train (Sno Cone Stand)	907 S. Goliad Street
S-019	Z2005-012	<u>05-20</u>	Horizon Lube Center	2581 Horizon Road
S-020	Z2005-015	<u>05-23</u>	Accessory Building	2625 Rolling Meadows Drive
S-021	Z2005-017	<u>05-24</u>	Roberts Oil Change Facility	2325 S. Goliad Street
S-022	Z2005-020	<u>05-26</u>	Antique Collectable Sales for Shirley Black	502 N. Goliad Street
S-022	Z2006-024	<u>07-01</u>	Antique Collectable Sales for Shirley Black	502 N. Goliad Street
S-023	Z2005-024	<u>05-34</u>	T-Rock Digital Path Towers	1411 S. Goliad Street
S-024	Z2005-035	<u>05-55</u>	Panda Express @ Horizon Ridge	2420 Horizon Road
S-025	Z2005-041	<u>06-07</u>	Accessory Building	241 Willow Crest
S-026	Z2006-002	<u>06-11</u>	Ice Train (Sno Cone Stand)	907 S. Goliad Street
S-027	Z2006-003	<u>06-12</u>	Deck for Michael Brown in the Takeline	1160 Crestcove Drive
S-028	Z2006-006	<u>06-18</u>	Enterprise @ Rockwall Towne Centre	710 E. IH-30
S-029	Z2006-011	<u>06-28</u>	Dallas Towboys @ 291 National Drive	291 National Drive
S-030	Z2006-010	<u>06-30</u>	Deck for Brian Walker in Takeline	1170 Crestcove Drive
S-031	Z2006-014	<u>06-34</u>	Mirror Mirror Hair Studio	802 N. Goliad Street
S-032	Z2006-018	<u>06-41</u>	Detached Garage	2364 Saddlebrook Lane
S-033	Z2006-019	<u>06-48</u>	Carport	711 Stillwater Drive
S-034	Z2011-017	<u>11-37</u>	Life House Hair Salon	506 N. Goliad Street
S-034	Z2006-022	<u>06-52</u>	Sterling Tea	506 N. Goliad Street
S-035	Z2007-005	<u>07-11</u>	Ice Train (Sno Cone Stand)	907 S. Goliad Street
S-036	Z2007-013	<u>07-23</u>	7-Eleven @ Hillcrest Center	3250 Goliad Street
S-036	Z2010-015	<u>10-29</u>	7-Eleven @ Hillcrest Center	3250 Goliad Street
S-037	Z2007-015	<u>07-21</u>	Landing/Stairs for J. Roy in Takeline	1320 Coastal Drive



CITY OF ROCKWALL | UNIFIED DEVELOPMENT CODE

SUP NO.	CASE NO.	ORDINANCE NO.	PROJECT DESCRIPTION	ADDRESS
S-038	Z2007-016	<u>07-20</u>	Deck/Patio for J. Roy in Takeline	1320 Coastal Drive
S-039	Z2007-017	07-22	Landing/Stairs in the Takeline	1290 Costal Drive
S-040	Z2007-020	07-25	Stairway in the Takeline	1340 Costal Drive
S-041	Z2007-021	07-26	Honda Dealership	1030 E. IH-30
S-041	Z2010-007	10-12	Honda Dealership	1030 E. IH-30
S-042	Z2007-029	07-44	Archer Car Care	306 E. Washington Street
S-042	Z2011-014	11-34	Archer Car Care	306 E. Washington Street
S-043	Z2007-030	07-45	Animal Boarding and Kennel	711 W. Rusk Street
S-044	Z2007-032	07-47	Stairway in the Takeline	1200 Crestcove Drive
S-045	Z2007-035	<u>07-54</u>	Rockwall Marine	2325 SH 276
S-046	Z2007-033	<u>07-50</u>	Firestone Complete Auto Care	740 E. IH-30
S-047	Z2007-038	08-10	Accessory Building	2040 Broken Lace Lane
S-048	Z2008-002	08-14	Jacket Grafix for Misty Phillips	909 N Goliad Street
S-049	Z2008-005	08-22	Sonic Restaurant	3260 N. Goliad Street
S-050	Z2008-006	08-25	Sonic Restaurant	2155 SH 276
S-051	Z2007-022	08-29	Deck for Michael Brown in the Takeline	1160 Crestcove Drive
S-052	Z2008-009	08-31	Concrete Patio in Takeline (Jungels)	1200 Crestcove Drive
S-053	Z2008-011	08-33	Jeffus Wind Turbine	1903 FM 549
S-054	Z2008-008	08-36	Tennis Courts @ 530 Cullins Road	530 Cullins Road
S-055	Z2008-013	08-37	Vigor Way Hotel (Height > 36 Feet)	690 Vigor Way
S-056	Z2008-014	08-38	Walkabout RV Dealership	2260 E. IH-30
S-057	Z2008-015	08-39	Daycare (Preserve)	1292 E. Fork Drive
S-058	Z2008-016	08-40	Lakewood Garden Center and Alamo Waiver	1001 N. Goliad Street
S-059	Z2008-018	08-46	Accessory Building	507 Wildwood Lane
S-060	Z2008-020	<u>08-51</u>	Legacy Coach Inc. (RV Park-It)	1750 E. IH-30
S-061	Z2008-021	<u>08-55</u>	Accessory Building	2855 Rolling Meadows Drive
S-062	Z2008-024	<u>08-58</u>	Grazing Animal Land Area @ 2625 Rolling Meadows Drive	2625 Rolling Meadows Drive
S-063	Z2008-027	<u>08-59</u>	Horizon Village (NTB)	750 W. Ralph Hall Parkway
S-064	Z2008-026	<u>08-61</u>	Rayburn Country Electric (Wind Turbine)	960 Sids Road
S-065	Z2009-003	<u>09-18</u>	Ice Train (Sno Cone Stand)	901 S. Goliad Street
S-066	Z2009-009	<u>09-26</u>	Detached Garage w/ Separate Living Unit	3815 Pinebluff Lane
S-067	Z2009-014	<u>09-27</u>	Solar Panels @ 606 Shoreview Drive	606 Shoreview Drive
S-068	Z2009-013	<u>09-28</u>	Renda's Place	907 N. Goliad Street
S-069	Z2009-015	<u>09-34</u>	Heritage Christian Academy Portable Buildings	1408 S. Goliad Street
S-070	Z2009-021	<u>09-45</u>	Solar Panels @ 748 Black Oak Lane	748 Black Oak Lane
S-071	Z2010-002	<u>10-05</u>	Accessory Building	315 Rolling Meadows Drive
S-072	Z2010-004	<u>10-09</u>	7-Eleven @ Horizon Road and Tubbs Road	3520 Horizon Road
S-073	Z2010-009	<u>10-15</u>	The Consignment Shop	201 Alamo Road
S-074	Z2010-010	<u>10-16</u>	Kim Hoegger's Home	106 N. Goliad Street
S-075	Z2010-011	<u>10-22</u>	Solar Panels @ 4 Soapberry Lane	4 Soapberry Lane
S-076	Z2010-013	<u>10-26</u>	Rockwall Honda	1030 E. IH-30
S-077	Z2010-019	<u>10-34</u>	Rest Have Crematory & Call Center	2720 E. SH 66
S-078	Z2010-022	<u>11-01</u>	Bail Bonds Office	811 Yellow Jacket
S-079	Z2010-023	<u>11-02</u>	McDonalds (Stone Creek Retail)	3066 Goliad Street
S-080	Z2010-024	<u>11-04</u>	Retail Flower Shop (Rock Ridge Plaza)	1014 Ridge Road
S-081	Z2010-025	<u>11-05</u>	Christian Brothers	129 E. Ralph Hall Parkway
S-082	Z2011-001	<u>11-08</u>	Accessory Building	2585 Rolling Meadows Drive
S-083	Z2011-003	<u>11-09</u>	Emmaus Church	316 Goliad Street
S-084	Z2011-006	<u>11-15</u>	J.K.W. Winery, LLC	2083 Summer Lee Drive



SUP NO.	CASE NO.	ORDINANCE NO.	PROJECT DESCRIPTION	ADDRESS
S-085	Z2011-008	<u>11-26</u>	Sno Cone Stand	2002 Goliad Street
S-086	Z2011-017	<u>11-33</u>	Buffalo Ridge Storage	5543 FM 3097
S-087	Z2011-018	<u>11-38</u>	Congregate Care Facility	963 Yellow Jacket Lane
S-088	Z2011-021	<u>11-44</u>	Blasé Family Farm	1232 East Fork Road
S-089	Z2011-022	<u>11-45</u>	Hair Salon	4037 Goliad Street
S-090	Z2011-023	<u>11-46</u>	Rockwall Marine	2319 SH 276
S-091	Z2011-026	<u>12-04</u>	Takeline	1210 Crest Cove Drive
S-092	Z2012-002	<u>12-06</u>	Bella's House	206 E. Rusk Street
S-093	Z2012-003	<u>12-07</u>	J.W. Winery	301 N. San Jacinto
S-094	Z2012-005	<u>12-11</u>	Young Hyundai	1540 E. IH-30
S-095	Z2012-008	<u>12-15</u>	Hair Salon	906 N. Goliad Street
S-096	Z2012-009	<u>12-18</u>	Accessory Building	2490 Day Break Drive
S-097	Z2012-010	<u>12-19</u>	Learning Academy	502 N. Goliad Street
S-098	Z2012-011	<u>12-20</u>	FUMC Community Garden SUP	1200 E. Yellow Jacket Lane
S-099	Z2012-015	<u>12-29</u>	Seattle's Best Coffee	778 E. IH-30
S-100	Z2012-017	<u>12-30</u>	QuikTrip Gas Station	2012 S. Goliad Street
S-101	Z2012-018	13-01	507 N. Goliad Street	507 N. Goliad Street
S-102	Z2013-001	<u>13-02</u>	103 S. San Jacinto Street	103 S. San Jacinto Street
S-103	Z2013-009	<u>13-05</u>	Tuff Shed	1780 E. IH-30
S-104	Z2013-004	<u>13-09</u>	RaceTrac	2205 Ridge Road
S-105	Z2013-010	<u>13-10</u>	606 Shoreview Drive	606 Shoreview Drive
S-106	Z2013-012	<u>13-11</u>	Eastridge Church of Christ	588 Stodghill Road
S-107	Z2013-013	<u>13-13</u>	Hyundai	1530 S. Interstate Highway 30
S-108	Z2013-014	<u>13-14</u>	QuikTrip Gas Station (Sign Amendment)	2012 S. Goliad Street
S-109	Z2013-015	<u>13-15</u>	The Vault Self-Storage Expansion	1280 Ralph Hall Parkway
S-110	Z2013-017	<u>13-29</u>	Dunkin Donuts Drive-Through	3035 Ridge Road
S-111	Z2013-019	<u>13-36</u>	Fenton Nissan	1700 E. IH-30
S-112	Z2013-021	<u>13-38</u>	5866 FM-549	5866 FM-549
S-113	Z2013-025	<u>13-41</u>	The Vault Self-Storage (Truck Rental)	1280 Ralph Hall Parkway
S-114	Z2013-027	<u>13-44</u>	HCA Temporary Buildings	1408 S. Goliad Street
S-115	Z2013-028	<u>13-46</u>	Rockwall Fast Cash	1901 S. Goliad Street
S-116	Z2013-029	<u>13-47</u>	Groom Senior Living Center	182 Jeff Boyd Circle
S-117	Z2013-032	<u>14-01</u>	904 N. Goliad Street	904 N. Goliad Street
S-118	Z2013-033	<u>14-02</u>	1970 Copper Ridge Circle	1970 Copper Ridge Circle
S-119	Z2014-003	<u>14-10</u>	109 St. Mary's Street	109 St. Mary's Street
S-120	Z2014-014	<u>14-24</u>	Fenton Nissan (Additional Property)	1700 E. IH-30
S-121	Z2014-012	<u>14-25</u>	Platinum Self-Storage	4028 N. SH-205
S-122	Z2014-015	<u>14-27</u>	921 Alamo Road Accessory Building	921 Alamo Road
S-123	Z2014-018	<u>14-33</u>	Marigold Learning Academy	401 W. Washington Street
S-124	Z2014-019	<u>14-34</u>	American Trooper	803 & 805 N. Goliad Street
S-125	Z2014-020	<u>14-36</u>	109 Weston Court Carport	109 Weston Court
S-126	Z2014-024	<u>14-43</u>	Cavender's Boot Warehouse	1880 E. Interstate Highway 30
S-127	Z2014-026	<u>14-44</u>	406 N. Goliad Street	406 N. Goliad Street
S-128	Z2014-033	<u>14-53</u>	Christian Brothers (Outside Storage)	129 E. Ralph Hall Parkway
S-129	Z2014-037	<u>15-02</u>	Indoor Automobile Sales	1200 E. Washington Street
S-130	Z2014-038	<u>15-03</u>	503 N. Goliad Street	503 N. Goliad Street
S-131	Z2015-006	<u>15-05</u>	Hyundai of Rockwall	1530 E. IH-30
S-132	Z2015-001	<u>15-06</u>	Jackson Automotive	608 White Hills Drive
S-133	Z2015-002	<u>15-07</u>	Avis Rental Car	898 Steger Towne Drive



CITY OF ROCKWALL | UNIFIED DEVELOPMENT CODE

SUP NO.	CASE NO.	ORDINANCE NO.	PROJECT DESCRIPTION	ADDRESS
S-134	Z2014-040	<u>15-08</u>	Spring Hill Suites by Marriott	Pending
S-135	Z2015-007	<u>15-10</u>	GearHeads Hot Rod Garage (U-Haul)	3920 E. IH-30
S-136	Z2015-009	<u>15-12</u>	Blase Detached Garage	1220 East Fork Drive
S-137	Z2015-012	<u>15-14</u>	907 N. Goliad Street (General Retail Store)	907 N. Goliad Street
S-138	Z2015-017	<u>15-18</u>	Crush It Sports	1551 Airport Road
S-139	Z2015-020	15-21	Life Spring Church	John King Blvd
S-140	Z2015-021	15-22	Children's Lighthouse	3011 N. Goliad
S-141	Z2015-031	16-02	La Jolla Pointe Addition Car Wash	La Jolla Pointe Dr.
S-142	Z2015-032	16-05	Rockwall Gold and Silver	1901 S. Goliad St.
S-143	Z2015-033	16-06	513 Windsor Way	513 Windsor Way
S-144	Z2015-028	16-12	5133 FM549	5133 FM549
S-145	Z2015-037	16-14	First United Methodist Church	1200 E. Yellow Jacket Ln.
S-146	Z2015-039	16-16	Residence Hotel	White Hills Rd.
S-147	Z2016-002	16-20	453 Cullins Road	453 Cullins Road
S-148	Z2016-003	16-21	Service King	1780 E. IH30
S-149	Z2016-004	16-22	803 N. Goliad	803 N. Goliad
S-150	Z2016-006	16-26	303 Renfro	303 Renfro
S-151	Z2016-009	16-27	2225 Ridge Road	2225 Ridge Road
S-152	Z2016-008	16-29	735 Davis Drive	735 Davis
S-153	Z2016-012	<u>16-38</u>	Kroger Fuel Station	2901 Ridge Road
S-154	Z2016-020	16-44	509 Sunset Hill Drive	509 Sunset Hill Drive
S-155	Z2016-022	16-46	SPR Packaging	1480 Justin Road
S-156	Z2016-023	16-53	1970 Copper Ridge Circle	1970 Copper Ridge Circle
S-157	Z2016-029	<u>16-56</u>	5133 S FM549	5133 S FM549
S-158	Z2016-030	16-57	1910 Copper Ridge Circle	1910 Copper Ridge Circle
S-159	Z2016-035	<u>16-62</u>	Rockwall CCA	John King Blvd
S-160	Z2016-038	17-02	1950 Copper Ridge	1950 Copper Ridge
S-161	Z2016-045	17-07	TownePlace Suites	IH-30
S-162	Z2016-044	17-09	Sonny's Car Wash	Ridge Road
S-163	Z2016-033	17-12	Rockwall Hotel on Vigor Way	700 E. IH-30
S-164	Z2010-000	17-20	2260 E. IH-30	2260 E. IH-30
S-165	Z2017-006	<u>17-21</u>	506 N. Goliad Street	506 N. Goliad Street
S-166	Z2017-009	17-27	SUP for Car Dealership	1501 W. IH-30
S-167	Z2017-003	17-29	2180 Airport Road	2180 Airport Road
S-168	Z2017-013	17-30	901 N. Goliad	901 N. Goliad
S-169	Z2017-014	<u>17-31</u>	Starbucks	782 IH-30
				East of the intersection of La Jolla Point
S-170	Z2017-028	<u>17-38</u>	Hyatt Place	Dr. and Laguna Dr.
S-171	Z2017-029	<u>17-39</u>	Freddy's Frozen Custard	3611 N. Goliad Street
S-172	Z2017-030	<u>17-40</u>	Mint Julep	406 N. Goliad Street
S-173	Z2017-027	<u>17-43</u>	Hyatt House	East of the intersection of La Jolla Point Dr. and Laguna Dr.
S-174	Z2017-033	<u>17-45</u>	Rockwall School of Music	1830 Mims Road
S-175	Z2017-036	<u>17-52</u>	1310 Summer Lee	1310 Summer Lee
S-176	Z2017-038	<u>17-54</u>	302 Ranch Trail	302 Ranch Trail
S-177	Z2017-044	<u>17-57</u>	1785 IH-30	1785 IH-30
S-178	Z2017-048	<u>17-59</u>	259 Ranch Trail	259 Ranch Trail
S-179	Z2017-050	<u>17-61</u>	Divine Peace Church	203 S. Fannin Street
S-180	Z2017-053	<u>17-63</u>	2705 Rolling Meadows	2705 Rolling Meadows
S-181	Z2017-061	<u>18-06</u>	Rockwall School of Music	1830 Mims Road



SUP NO.	CASE NO.	ORDINANCE NO.	PROJECT DESCRIPTION	ADDRESS
S-182	Z2017-062	<u>18-07</u>	TRU Hotel by Hilton	Summer Lee
S-183	Z2017-064	<u>18-09</u>	4 Soapberry Lane	4 Soapberry Lane
S-184	Z2017-066	<u>18-11</u>	218 W. Quail Run Road	218 W. Quail Run Road
S-185	Z2018-002	<u>18-14</u>	950 Sids Road	950 Sids Road
S-186	Z2018-005	<u>18-18</u>	1800 Dalton Road	1800 Dalton Road
S-187	Z2018-008	<u>18-20</u>	Avid Hotel	East of the intersection of La Jolla Point Dr. and Laguna Dr.
S-188	Z2018-011	<u>18-21</u>	Starbucks	1945 N. Goliad Street
S-189	Z2018-012	<u>18-22</u>	Extension of SUP #131 (Ordinance No. 15-05)	1530 E. IH-30
S-190	Z2018-023	<u>18-29</u>	306 E. Rusk Street	306 E. Rusk Street
S-191	Z2018-024	<u>18-30</u>	SUP for Chick-Fil-A	1979 N. Goliad Street
S-192	Z2018-026	<u>18-31</u>	SUP for a Restaurant with a Drive-Through	621 White Hills Drive
S-193	Z2018-028	<u>18-33</u>	SUP for Rustic Warehouse	1411 S. Goliad Street
S-194	Z2018-029	<u>18-34</u>	SUP for Brewery	Goliad
S-195	Z2018-035	<u>18-41</u>	SUP for an Accessory Building	2914 S. FM-549
S-196	Z2018-039	<u>18-44</u>	SUP for a Carwash at 7-11	3520 Horizon Road
S-197	Z2018-040	<u>18-45</u>	Minor Auto Repair Shop	1902 & 2000 S. Goliad Street
S-198	Z2018-045	<u>18-49</u>	Communication Tower	995 W. Yellow Jacket
S-199	Z2018-043	<u>19-01</u>	SUP for Rockwall Honda	1030 E. IH-30
S-200	Z2018-046	<u>19-02</u>	SUP for Heritage Christian Academy	1408 S. Goliad Street
S-201	Z2018-048	<u>19-03</u>	Accessory Building	205 S. Clark Street
S-202	Z2018-052	<u>19-04</u>	SUP for Mini-Warehouse	Ranch Trail
S-203	Z2018-054	<u>19-05</u>	SUP for an Office Building	Turtle Cove
S-204	Z2018-049	<u>19-06</u>	SUP for Animal Shelter	1700 E. SH-66
S-205	Z2018-058	<u>19-10</u>	SUP for Craft Winery and Commercial Amusement (Outdoor)	203 County Line Road
S-206	Z2019-003	<u>19-16</u>	SUP for Private Sports Arena, Stadium, or Track	Rockwall High School
S-207	Z2019-006	<u>19-19</u>	SUP for SPR Packaging	Aluminum Plant Road
S-209	Z2019-007	<u>19-20</u>	SUP for 2015 Kristy Lane	2015 Kristy Lane
S-209	Z2019-009	<u>19-22</u>	SUP for Bonafied Bettie's Pies	505 N. Goliad
S-210	Z2019-010	<u>19-23</u>	SUP for Guest Quarters	Cain Addition
S-211	Z2019-015	<u>19-31</u>	SUP for Kwik Kar	2581 Horizon Road

APPENDIX C | LANDSCAPING GUIDELINES AND REQUIREMENTS

SECTION 01 | INTRODUCTION SECTION 02 | PURPOSE SECTION 03 | DISTRICT LANDSCAPING REQUIREMENTS SECTION 04 | TREE PLANTING GUIDELINES AND REQUIREMENTS SECTION 05 | EFFECTIVE DATE AND APPLICABILITY SECTION 06 | RECOMMENDED SHRUB VARIETIES SECTION 07 | RECOMMENDED GRASSES SECTION 08 | ALTERNATIVE PLANTING LIST



SECTION 01 | INTRODUCTION

These guidelines were drafted by the citizens and local experts for the purpose of outlining the requirements of <u>Article 08</u>, <u>Landscape and Fence</u> <u>Standards</u>, of the <u>Unified Development Code (UDC)</u>, and to provide guidelines for plantings that are appropriate within the City of Rockwall.

SECTION 02 | PURPOSE

The purpose of the following appendix is to provide a general reference guide for meeting the requirements of <u>Article 08</u>, <u>Landscape and Fence</u> <u>Standards</u>, of the <u>Unified Development Code (UDC)</u>. This appendix is not intended to be a comprehensive list of all plant materials that can be utilized for development within the City of Rockwall. The Director of Planning and Zoning or his/her designee can approve a landscape plan that includes tree, shrub, and grass varieties not indicated in this appendix upon a finding that the proposed planting is appropriate for the development.

SECTION 03 | TREE PLANTING GUIDELINES AND REQUIREMENTS

The following table and guidelines are a summary of the required tree planting requirements stipulated by <u>Article 08, Landscape and Fence Standards</u>, of the Unified Development Code (UDC).

TABLE 1: REQUIRED TREES BY DISTRICT

	OVERLAY DISTRICTS													
		IH-30	SH-205	SOV	SH-66	205-BY	N-205	E-66	FM-549	SH-276	DT	NON	XERI	REC
	AFGHAN PINE	Х	Х	Х	Х	Х	Х	Х	Х	Х		Х	Х	Х
	BALD CYPRESS	Х				Х			Х	Х	Х	Х		Х
	BURR OAK	Х	Х	Х	Х	Х	Х	Х	Х	Х	Х	Х	Х	Х
	CADDO MAPLE		Х	Х			Х	Х	Х			Х		Х
	CEDAR ELM	Х	Х	Х	Х	Х	Х	Х	Х	Х	Х	Х		Х
	CHINQUAPIN OAK										Х	Х	Х	Х
EES	EASTERN RED CEDAR	Х				Х				Х	Х	Х		Х
CANOPY TREES	HOMESTEAD ELM	Х				Х				Х	Х	Х		Х
(OP)	LACEBARK ELM	Х	Х	Х	Х	Х	Х	Х	Х	Х	Х	Х		Х
CAN	LEYLAND CYPRESS		Х	Х			Х	Х	Х			Х		Х
	LITTLE GEM MAGNOLIA	Х	Х	Х	Х	Х	Х	Х	Х	Х	Х	Х		Х
	LIVE OAK	Х	Х	Х	Х	Х	Х	Х	Х	Х	Х	Х		Х
	OCTOBER GLORY MAPLE	Х	Х	Х	Х	Х	Х	Х	Х	Х	Х	Х		Х
	PECAN										Х	Х		Х
	TEXAS ASH	Х			Х	Х			Х	Х		Х		Х
	TEXAS RED OAK	Х			Х	Х			Х	Х	Х	Х		Х
	DESERT WILLOW	Х	Х	Х	Х	Х	Х	Х	Х	Х	Х	Х	Х	Х
	DOWNY HAWTHORN										Х	Х		Х
S	EASTERN REDBUD	Х	Х	Х	Х	Х	Х	Х	Х	Х	Х	Х		Х
REE	EVES NECKLACE	Х	Х	Х	Х	Х	Х	Х	Х	Х	Х	Х	Х	Х
NTT	MEXICAN BUCKEYE	Х	Х	Х	Х	Х	Х	Х	Х	Х	Х	Х		Х
ACCENT TREES	POSSUMHAW HOLLY	Х	Х	Х	Х	Х	Х	Х	Х	Х	Х	Х	Х	Х
A	SHANTUNG MAPLE	Х	Х	Х	Х	Х	Х	Х	Х	Х	Х	Х		Х
	FLAME LEAF SUMAC	Х	Х	Х	Х	Х	Х	Х	Х	Х	Х	Х		Х
	YAUPON HOLLY	Х	Х	Х	Х	Х	Х	Х	Х	Х	Х	Х		Х

NOTES: NON: NON-OVERLAY DISTRICTS; XERI: XERISCAPE; REC: RECLAMATION/TREE PRESERVATION

PROHIBITED TREE LIST:

[1] CATALPA (CATALPA SP.); [2] HACKBERRY; [3] SUGARBERRY (CELTIS SP.); [4] HONEYLOCUST (GLEDITSIA TRIACANTHOS) ; [5] TULIP TREE (LIRIODENDRON TULIPIFERA); [6] CHINABERRY (MELIA AZEDARACH); [7] SYCAMORE (PLATANUS OCCIDENTALIS); [8] COTTONWOOD, POPLAR (POPULUS SP.); [9] WILLOWS (SALIX SP.); [10] AMERICAN ELM (ULMUS AMERICANA); [11] SIBERIAN ELM (ULMUS PUMILIA); [12] JERUSALEM THORN/PETUMA (PARKINSONIA ACULEATA); [13] BOIS D'ARC (MACLURA POMIFERA); [14] FLOWERING CRABAPPLE VARIETIES (MALUS SP.); [15] GINKO TREE (GINKO BILOBA); [16] PEACH/PLUM VARIETIES; [17] MULBERRY VARIETIES (MORUS SP.); [18] TEXAS MOUNTAIN LAUREL (SOPHORA SECUNDIFLORA) ; [19] LILAC CHASTE TREE (VITEX AGNUSCASTUS) ; [20] PINE TREE VARIETIES (PINUS SO.) ; [21] SILVER MAPLE (ACER SACCHARINUM) ; [22] BOX ELDER (ACER NEGUNDO) ; [23] MIMOSA (ALBIZIA JULIBRISSIN) ; [24] CATALPA (CATALPA SP.).

SECTION 04 | RECOMMENDED TREE VARIETIES (CANOPY AND ACCENT TREES)

The following information concerning the City's recommended trees was obtained from the Texas A&M Forest Service, Texas *Tree Planting Guide* and all illustrations were provided courtesy of Texas A&M Forest Service *Copyright by Robert O'Brien*.





<u>LATIN NAME</u>: PINUS ELDARICA <u>SECONDARY NAMES</u>: ELDARICA PINE, MONDEL PINE

- <u>CITY TREE CLASSIFICATION:</u> CANOPY TREE
- <u>MATURE HEIGHT</u>: 35' TO 50'
- LEAF TYPE: EVERGREEN
- GROWTH RATE: RAPID
- NATIVE: AFGHANISTAN AND CENTRAL ASIA
- SOIL NEEDS: REQUIRES WELL DRAINED, DRY SOILS
- TOLERANCES: SALTY SOIL, DROUGHT, ALKALINE SOILS [PH > 7.5]
- FEATURES: SOFT, GREEN NEEDLES FORM A DENSE CANOPY
- USES: SCREENING AND WINDBREAKS
- FIREWISE: NO
- <u>ISSUES</u>: THE PINE TIP MOTH CAN KILL NEW SHOOTS AND RUIN THE SHAPE OF THE TREE. THE TREE IS NOT TOLERANT OF WET SITES.
- <u>SIMILAR SPECIES</u>: ALEPPO PINE (PINUS HALAPENSIS)

BALD CYPRESS

LATIN NAME: TAXODIUM DISTICHUM SECONDARY NAMES: BALDCYPRESS

- <u>CITY TREE CLASSIFICATION</u>: CANOPY TREE
- MATURE HEIGHT: 50' TO 70'
- LEAF TYPE: DECIDUOUS
- GROWTH RATE: MODERATE
- <u>NATIVE</u>: TEXAS
- <u>SOIL NEEDS</u>: WILL GROW IN A VARIETY OF SOILS
- TOLERANCES: DROUGHT AND POORLY DRAINED SITES
- FEATURES: DECIDUOUS CONIFER WITH FEATHER-LIKE LEAVES, ROUND SEED BALLS, AND FIBROUS BARK
- USES: DETENTION AREAS AND POORLY DRAINED AREAS
- FIREWISE: YES
- ISSUES: WOODY 'KNEES' AND BAGWORMS
- SIMILAR SPECIES: MONTEZUMA BALCYPRESS (TAXODIUM MUCRONATUM)



BUR OAK

Copyright © Robert O'Brien

LATIN NAME: QUERCUS MACROCARPA SECONDARY NAMES: MOSSY CUP OAK

- <u>CITY TREE CLASSIFICATION</u>: CANOPY TREE
- MATURE HEIGHT: 40' TO 60'
- LEAF TYPE: DECIDUOUS
- <u>GROWTH RATE</u>: MODERATE TO RAPID
- NATIVE: TEXAS
- SOIL NEEDS: ADAPTABLE, PREFERS DEEPER SOIL
- TOLERANCES: SALTY SOIL, DROUGHT, ALKALINE SOILS [PH > 7.5]
- FEATURES: UNIQUE LEAF SHAPE, LARGEST ACORN OF ANY OAK
- USES: DROUGHT TOLERANT TREE
- FIREWISE: YES
- ISSUES: ACORNS AND LEAVES CAN CREATE SIGNIFICANT CLEAN-UP.
- SIMILAR SPECIES: WHITE OAK (QUERCUS ALBA)



CADDO MAPLE

<u>LATIN NAME</u>: ACER SACCHARUM 'CADDO' <u>SECONDARY NAMES</u>: ELDARICA PINE, MONDEL PINE

- <u>CITY TREE CLASSIFICATION</u>: CANOPY TREE
- MATURE HEIGHT: 50' TO 60'
- LEAF TYPE: DECIDUOUS
- GROWTH RATE: SLOW TO MEDIUM
- <u>NATIVE</u>: TEXAS
- SOIL NEEDS: ADAPTABLE
- TOLERANCES: ROCKY & ALKALINE SOILS AND DROUGHT TOLERANT
- FEATURES: MEDIUM TREE WITH A ROUNDED APPEARANCE, DARK GREEN FOLIAGE THAT CHANGES TO A GOLDEN COLOR IN THE FALL.
- FIREWISE: YES
- ISSUES: AVAILABILITY
- SIMILAR SPECIES: SUGAR MAPLE (A. SACCHARUM)



CEDAR ELM

<u>LATIN NAME</u>: ULMUS CRASSIFOLIA <u>SECONDARY NAMES</u>: TEXAS ELM

- <u>CITY TREE CLASSIFICATION</u>: CANOPY TREE
- MATURE HEIGHT: 70' TO 90'
- LEAF TYPE: DECIDUOUS
- GROWTH RATE: MODERATE
- <u>NATIVE</u>: TEXAS
- SOIL NEEDS: ALKALINE ADAPTABLE
- TOLERANCES: DROUGHT AND VERY HIGH HEAT
- FEATURES: LUSTROUS DARK GREEN LEAVES THAT ARE STIFF AND ROUGH TO THE TOUCH
- USES: LANDSCAPE TREE, PARKING LOT/STREET TREE
- FIREWISE: YES
- ISSUES: APHIDS, MINOR LEAF BEETLE & DUTCH ELM DISEASE
- SIMILAR SPECIES: WINGED ELM (ULMUS ALATA)



LATIN NAME: QUERCUS MUEHLENBERGII SECONDARY NAMES: CHINKAPIN OAK

- <u>CITY TREE CLASSIFICATION</u>: CANOPY TREE
- MATURE HEIGHT: 40' TO 50'
- LEAF TYPE: DECIDUOUS
- GROWTH RATE: SLOW TO MODERATE
- NATIVE: TEXAS
- SOIL NEEDS: ADAPTABLE, ALKALINE SOILS
- TOLERANCES: DROUGHT AND VERY HIGH HEAT
- FEATURES: YELLOW-GREEN LEAVES W/ SMALL ACORNS (~3/4" LONG)
- USES: SHADE TREE
- FIREWISE: YES
- SSUES: SENSITIVE ROOT SYSTEM; AS LITTLE AS ONE (1) INCH OF FILL DIRT CAN HURT THE TREE.
- <u>SIMILAR SPECIES</u>: SWAMP CHESTNUT OAK (QUERCUS MICHAUXII)



Copyright © Robert O'Brier



Copyright © Robert O'Brien



EASTERN RED CEDAR

LATIN NAME: JUNIPERUS VIRGINIANA VAR. VIRGINIANA SECONDARY NAMES: PENCIL CEDAR

- CITY TREE CLASSIFICATION: CANOPY TREE
- <u>MATURE HEIGHT</u>: 30' TO 50'
- LEAF TYPE: EVERGREEN
- GROWTH RATE: MEDIUM
- NATIVE: EASTERN NORTH AMERICA
- SOIL NEEDS: ACIDIC, ALKALINE, LOAMY, WELL-DRAINED AND CLAY
- TOLERANCES: DROUGHT, EROSION, DRY SOIL, SHALLOW ROCKY AREAS
- <u>FEATURES</u>: SCALE-LIKE EVERGREEN LEAVES COMPACTED TO FORM ROUNDED FOUR (4) SIDED BRANCLETS.
- <u>USES</u>: WINDBREAKS AND FENCE ROWS, SCREENING TREE
- FIREWISE: NO
- ISSUES: CEDAR APPLE RUST AND BAGWORMS.
- SIMILAR SPECIES: SOUTHERN REDCEDAR (JUNIPERUS VIRGINIANA VAR. SILICICOLA) AND ROCKY MOUNTAIN JUNIPER (J. SCOPULORUM)

HOMESTEAD ELM

LATIN NAME: ULMUS 'HOMESTEAD'

- CITY TREE CLASSIFICATION: CANOPY TREE
- MATURE HEIGHT: 50' TO 60'
- LEAF TYPE: DECIDUOUS
- GROWTH RATE: RAPID
- NATIVE: TEXAS
- SOIL NEEDS: ADAPTABLE
- TOLERANCES: DROUGHT AND VERY HIGH HEAT
- FEATURES: DARK GREEN LEAVES THAT TURN BLEACH YELLOW IN THE FALL AND GREENISH TINY MULTI FLOWERED PENDULOUS RACEMES IN SPRING.
- USES: SHADE TREE
- FIREWISE: YES
- <u>ISSUES</u>: RESISTANT TO DUTCH ELM DISEASE BUT SUSCEPTIBLE TO ELM LEAF BEATLE.
- <u>SIMILAR SPECIES</u>: N/A. THE HOMESTEAD ELM IS A HYBRID.



Copyright © Robert O'Brien

LACEBARK ELM

LATIN NAME: ULMUS PARVIFOLIA

- <u>CITY TREE CLASSIFICATION</u>: CANOPY TREE
- <u>MATURE HEIGHT</u>: 35' TO 50'
- LEAF TYPE: DECIDUOUS
- GROWTH RATE: RAPID
- NATIVE: CHINA, JAPAN AND KOREA
- SOIL NEEDS: ADAPTABLE, PREFERS WELL DRAINED SOILS
- TOLERANCES: DROUGHT, ALKALINE SOILS [PH > 7.5]
- FEATURES: VARIABLE FALL COLOR; INTERESTING BARK TEXTURE.
- FIREWISE: YES
- ISSUES: REQUIRES PRUNING TO DEVELOP A STRONG BRANCH STRUCTURE.
- <u>SIMILAR SPECIES</u>: SIBERIAN ELM (ULMUS PUMILA) AND JAPANESE ZELKOVA (ZELKOVA SERRATA)

CITY OF ROCKWALL | UNIFIED DEVELOPMENT CODE



LEYLAND CYPRESS

<u>LATIN NAME</u>: X CUPRESSOCYPARIS LEYLANDII <u>SECONDARY NAMES</u>: CYPRESS

- <u>CITY TREE CLASSIFICATION</u>: CANOPY TREE
- MATURE HEIGHT: 60' TO 70'
- LEAF TYPE: EVERGREEN
- GROWTH RATE: RAPID
- <u>NATIVE</u>: ENGLAND AND EUROPE
- <u>SOIL NEEDS</u>: ADAPTABLE
- TOLERANCES: DROUGHT AND POOR SOIL
- <u>FEATURES</u>: DECIDUOUS CONIFER WITH FEATHER-LIKE LEAVES, ROUND SEED BALLS, AND FIBROUS BARK
- USES: SCREENING, WINDBREAKS, AND NON-RESIDENTIAL LANDSCAPING
- FIREWISE: NO
- ISSUES: BAGWORMS AND SPIDER MITES
- <u>SIMILAR SPECIES</u>: MONTEZUMA BALDCYPRESS (TAXODIUM MUCRONATUM)

LITTLE GEM MAGNOLIA

LATIN NAME: MAGNOLIA GRANDIFLORA 'LITTLE GEM' SECONDARY NAMES: LARGE-FLOWERED MAGNOLIA

- <u>CITY TREE CLASSIFICATION</u>: CANOPY TREE
- MATURE HEIGHT: 15' TO 20'
- LEAF TYPE: EVERGREEN
- GROWTH RATE: MODERATE
- NATIVE: SOUTHEAST UNITED STATES
- SOIL NEEDS: WELL DRAINED SOIL
- TOLERANCES: MODERATE DROUGHT, SALT AND SOIL VARIATION
- <u>FEATURES</u>: LARGE LEATHERY, DARK GREEN AND GLOSSY LEAVES WITH CUP SHAPED, WHITE FLOWERS AND OVAL AGGREGATION OF SEED PODS 3"-4" LONG.
- USES: SHADE AND LANDSCAPE TREE
- FIREWISE: YES
- ISSUES: NO MAJOR PROBLEMS
- <u>SIMILAR SPECIES</u>: SWEETBAY MAGNOLIA (MAGNOLIA VIRGINIANA)





Copyright © Robert O'Brie

Copyright © Robert O'Brie

LIVE OAK

LATIN NAME: QUERCUS VIRGINIANA SECONDARY NAMES: COAST LIVE OAK, SOUTHERN LIVE OAK

- CITY TREE CLASSIFICATION: CANOPY TREE
- MATURE HEIGHT: 40' TO 50'
- LEAF TYPE: EVERGREEN/SEMI EVERGREEN
- GROWTH RATE: MODERATELY FAST
- <u>NATIVE</u>: TEXAS
- SOIL NEEDS: ADAPTABLE, ACIDIC, ALKALINE, CLAY, LOAMY AND WELL DRAINED TOLERANCES: DROUGHT AND VERY HIGH HEAT
- FEATURES: GREEN TO DARK GREEN LEAVES WITH SMALL ACORNS ABOUT 3/-INCH LONG AND BORNE SINGLY OR IN CLUSTERS UP TO FIVE.
- FIREWISE: YES
- ISSUES: LEAF BLISTER AND FUNGAL GALL
- SIMILAR SPECIES: TEXAS LIVE OAK (QUERCUS FUSIFORMIS)





OCTOBER GLORY MAPLE

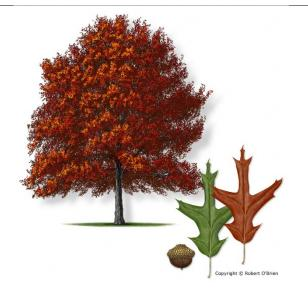
LATIN NAME: ACER RUBRUM 'OCTOBER GLORY'

- <u>CITY TREE CLASSIFICATION</u>: CANOPY TREE
- MATURE HEIGHT: 40' TO 50'
- <u>LEAF TYPE</u>: DECIDUOUS
- GROWTH RATE: MODERATE TO RAPID
- NATIVE: NORTH AMERICA
- SOIL NEEDS: ADAPTABLE; PREFERS SLIGHTLY ACIDIC SOIL
- TOLERANCES: MODERATE DROUGHT TOLERANCE
- FEATURES: SOFT, GREEN NEEDLES FORM A DENSE CANOPY
- USES: SHADE TREE
- FIREWISE: YES
- ISSUES: APHIDS AND LEAF SCORCH
- SIMILAR SPECIES: CHALK MAPLE (ACER LEUCODERME)

PECAN

LATIN NAME: CARYA ILLINOINENSIS SECONDARY NAMES: PECAN HICKORY

- <u>CITY TREE CLASSIFICATION: CANOPY TREE</u>
- MATURE HEIGHT: 50' TO 70'
- <u>LEAF TYPE</u>: DECIDUOUS
- GROWTH RATE: MODERATE
- NATIVE: TEXAS
- SOIL NEEDS: ADAPTABLE, PREFERS DEEP MOIST SOIL
- <u>TOLERANCES</u>: DROUGHT, SALTY SOIL, POORLY DRAINED SOIL, ALKALINE SOILS [PH>7.5]
- <u>FEATURES</u>: NUTS ARE IN IMPORTANT WILDLIFE FOOD; MATURE CROWN IS OPEN AND AIRY.
- USES: LANDSCAPE TREE
- FIREWISE: YES
- ISSUES: APHIDS, BRITTLE WOOD; SUSCEPTIBLE TO INSECTS
- <u>SIMILAR SPECIES</u>: WATER HICKORY (CARYA AQUATICA) & BLACK WALNUT (JUGLANS NIGRA)




RED OAK

LATIN NAME: QUERCUS FALCATA SECONDARY NAMES: SOUTHERN RED OAK

- <u>CITY TREE CLASSIFICATION</u>: CANOPY TREE
- MATURE HEIGHT: 30' TO 55'
- LEAF TYPE: DECIDUOUS
- GROWTH RATE: RAPID
- NATIVE: TEXAS
- SOIL NEEDS: AVOID PH>7.5; ANY TEXTURE; PREFERS GOOD DRAINAGE
- <u>TOLERANCES</u>: DROUGHT AND VERY HIGH HEAT
- FEATURES: YOUNG TREES HAVE 'CANDLEABRA' SHAPE; FALL COLOR IS ORGANGE TO DEEP RED
- <u>FIREWISE</u>: YES
- ISSUES: OAK WILT
- SIMILAR SPECIES: BLACK OAK (QUERCUS VELUTINA)



Copyright © Robert O'Brien



TEXAS ASH

<u>LATIN NAME</u>: FRAXINUS TEXENSIS <u>SECONDARY NAMES</u>: MOUNTAIN ASH

- <u>CITY TREE CLASSIFICATION</u>: CANOPY TREE
- MATURE HEIGHT: 35' TO 50'
- <u>LEAF TYPE</u>: DECIDUOUS
- GROWTH RATE: RAPID (BUT VARIABLE)
- <u>NATIVE</u>: EAST AND CENTRAL TEXAS
- SOIL NEEDS: ADAPTABLE
- <u>TOLERANCES</u>: DROUGHT AND VERY HIGH HEAT
- FEATURES: MEDIUM SIZED TREE WITH GREEN OR PURPLE FLOWERS AND
- SMALL WOODY WINGED SAMARA IN LONG PANICLES. FIREWISE: YES
- ISSUES: POOR DRAINAGE LEADS TO ROOT DISEASES
- SIMILAR SPECIES: CAROLINA ASH (FRAXINUS CAROLINIANA) AND GREGG ASH (F. GREGGII)

TEXAS RED OAK


LATIN NAME: QUERCUS BUCKLEYI SECONDARY NAMES: BUCKLEY OAK, TEXAS RED OAK, SPANISH OAK

- <u>CITY TREE CLASSIFICATION</u>: CANOPY TREE
- MATURE HEIGHT: 30' TO 55'
- LEAF TYPE: DECIDUOUS
- GROWTH RATE: RAPID
- <u>NATIVE</u>: CENTRAL TEXAS
- SOIL NEEDS: ALKALINE ADAPTABLE
- <u>TOLERANCES</u>: DROUGHT AND VERY HIGH HEAT
- <u>FEATURES</u>: MEDIUM TREE WITH REDDISH-BROWN CATKINS/ACORNS AND SLENDER, DARK GREEN LEAVES THAT TURN RED IN THE FALL.
- FIREWISE: YES
- <u>ISSUES</u>: OAK WILT
- SIMILAR SPECIES: SHUMARD OAK (QUERCUS SHUMARDII)

DESERT WILLIOW

<u>LATIN NAME</u>: CHILOPSIS LINEARIS <u>SECONDARY NAMES</u>: DESERT-WILLOW

- <u>CITY TREE CLASSIFICATION</u>: ACCENT TREE
- MATURE HEIGHT: 15' TO 20'
- LEAF TYPE: DECIDUOUS
- GROWTH RATE: MEDIUM
- <u>NATIVE</u>: WEST TEXAS
- SOIL NEEDS: ADAPTABLE, ACIDIC, LOAMY AND WELL DRAINED SOIL
- TOLERANCES: DROUGHT AND VERY HIGH HEAT
- FEATURES: MULTI-TRUNKED, WELL BRANCHED AND THICK GROWTH
- USES: PRIMARILY A LANDSCAPE TREE; XERISCAPING
- <u>FIREWISE</u>: YES
- ISSUES: SUSCEPTIBLE TO ALTERNERIA LEAF SPOT
- <u>SIMILAR SPECIES</u>: FLOWERING WILLOW, WILLOWLEAF CATALPA, DESERT CATALPA, FLOR DE MIMBRE, MIMBRE, BOW WILLOW






DOWNY HAWTHORN

LATIN NAME: CRATAEGUS MOLLIS

SECONDARY NAMES: A VARIETY OF COMMON NAMES OFTEN ENDING IN "HAW" – ARE USED FOR THE INDIVIDUAL HAWTHORN SPECIES

- <u>CITY TREE CLASSIFICATION</u>: ACCENT TREE
- <u>MATURE HEIGHT</u>: 20' TO 30'
- LEAF TYPE: DECIDUOUS
- GROWTH RATE: SLOW
- <u>NATIVE</u>: EASTERN AND CENTRAL UNITED STATES AND CANADA
- SOIL NEEDS: REQUIRES WELL DRAINED, DRY SOILS
- <u>TOLERANCES</u>: DRY SOIL AND DROUGHT
- FEATURES: SMALL TREE WITH CLUSTERS OF WHITE FLOWERS AND BRIGHT RED BERRY FRUIT.
- USES: LANDSCAPING
- <u>FIREWISE</u>: YES
- <u>ISSUES</u>: SUSCEPTIBLE TO SEVERAL LEAF DISEASES
- <u>SIMILAR SPECIES</u>: RIVER BIRCH (BETULA NIGRA) & GUM BULLY (SIDEROXYLON LANUGINOSUM)



EASTERN REDBUD

<u>LATIN NAME</u>: CERCIS CANADENSIS VAR. CANADENSIS SECONDARY NAMES: JUDAS-TREE

- <u>CITY TREE CLASSIFICATION</u>: ACCENT TREE
- MATURE HEIGHT: 20' TO 30'
- <u>LEAF TYPE</u>: DECIDUOUS
- GROWTH RATE: MEDIUM
- <u>NATIVE</u>: EAST TEXAS
- SOIL NEEDS: ALKALINE, ACIDIC, LOAMY, SANDY AND WELL DRAINED
- TOLERANCES: CLAY SOILS AND VERY HIGH HEAT
- <u>FEATURES</u>: SMALL TREE WITH PINK AND PURPLE, ROSE-PURPLE OR WHITE BLOOMS AND SMALL FLATTENED PODS WITH BROWN SEEDS.
- USES: WILDLIFE AND LANDSCAPING
- FIREWISE: YES
- ISSUES: LEAF SPOTS, DIEBACK/CANKER, AND VERTICILLIUM WILT
- SIMILAR SPECIES: REDBUD




EVE'S NECKLACE

LATIN NAME: SOPHORA AFFINIS SECONDARY NAMES: TEXAS SOPHORA, EVE'S-NECKLACEPOD

- CITY TREE CLASSIFICATION: ACCENT TREE
- MATURE HEIGHT: 15' TO 35'
- LEAF TYPE: DECIDUOUS
- GROWTH RATE: FAST (GENERALLY SLOWS AT 15')
- NATIVE: CENTRAL TEXAS
- SOIL NEEDS: ALKALINE ADAPTABLE
- TOLERANCES: VERY HIGH HEAT
- FEATURES: SMALL TREE WITH PALE TO ROSY PINK FLOWERS THAT BLOOM IN THE SPRING AND LONG BLACK SEGMENTED SEEDPODS.
- USES: LANDSCAPE TREE
- FIREWISE: YES
- ISSUES: NO PROBLEMS REPORTED
- SIMILAR SPECIES: BLACK LOCUST (ROBINIA PSEUDOACACIA)







MEXICAN BUCKEYE

LATIN NAME: UNGNADIA SPECIOSA

- CITY TREE CLASSIFICATION: ACCENTTREE
- MATURE HEIGHT: 15' TO 30'
- LEAF TYPE: DECIDUOUS
- GROWTH RATE: MODERATE
- <u>NATIVE</u>: TEXAS
- SOIL NEEDS: NEUTRAL ALKALINE
- TOLERANCES: DROUGHT, ALKALINE SOILS [PH > 7.5]
- FEATURES: PINK FLOWERS APPEAR WITH NEW LEAVES; BROWN FRUIT HUSKS REMAIN THROUGH WINTER.
- USES: LANDSCAPE OR SPECIMEN TREE
- FIREWISE: YES
- ISSUES: REQUIRES PRUNING TO DEVELOP ONE OR MORE TRUNKS.
- SIMILAR SPECIES: MONILLO, MONA, TEXAS BUCKEYE, SPANISH BUCKEYE, FALSE BUCKEYE, CANYON BUCKEYE

POSSUMHAW HOLLY

<u>LATIN NAME</u>: ILEX DECIDUA SECONDARY NAMES: POSSUMHAW (DECIDUOUS HOLLY)

- <u>CITY TREE CLASSIFICATION</u>: ACCENT TREE
- MATURE HEIGHT: 8' TO 10' (OCCASIONALLY 20')
- LEAF TYPE: DECIDUOUS
- GROWTH RATE: SLOW
- NATIVE: TEXAS
- <u>SOIL NEEDS</u>: ADAPTABLE
- TOLERANCES: DROUGHT, POORLY DRAINED SITES, ALKALINE SOILS [PH>7.5]
- <u>FEATURES</u>: ORANGE OR RED BERRIES ON GRAY BRANCHES.
- USES: LANDSCAPE TREE AND DETENTION TREE
- FIREWISE: YES
- ISSUES: THIN BARK SUSCEPTIBLE TO INJURY
- <u>SIMILAR SPECIES</u>: BEARBERRY, MEADOW HOLLY, PRAIRIE HOLLY, SWAMP HOLLY, WELK HOLLY, WINTERBERRY



LATIN NAME: ACER TRUNCATUM SECONDARY NAMES: SHANDONG MAPLE, PURPLEBLOW MAPLE

- <u>CITY TREE CLASSIFICATION</u>: ACCENT TREE
- MATURE HEIGHT: 25' TO 35'
- LEAF TYPE: DECIDUOUS
- GROWTH RATE: RAPID
- NATIVE: NORTHERN CHINA
- SOIL NEEDS: LOAM, SANDY AND CLAY (ADAPTABLE)
- TOLERANCES: MODERATE DROUGHT
- FEATURES: MEDIUM SIZED TREE WITH DARK GREEN, GLOSSY LEAVES THAT CHANGE TO YELLOW ORANGE/BRIGHT RED IN THE FALL.
- FIREWISE: NO

Copyright © Robert O'Brien

- ISSUES: LEAF SPOT AND LEAF SCORCH
- SIMILAR SPECIES: JAPANESE MAPLES



FLAMELEAF SUMAC

<u>LATIN NAME</u>: RHUS LANCEOLATA

SECONDARY NAMES: PRAIRIE SUMAC, PRAIRIE FLAMELEAF SUMAC

- <u>CITY TREE CLASSIFICATION</u>: ACCENT TREE
- MATURE HEIGHT: 40' TO 50'
- LEAF TYPE: DECIDUOUS
- GROWTH RATE: MODERATE
- NATIVE: TEXAS
- SOIL NEEDS: NEUTRAL ALKALINE
- TOLERANCES: DROUGHT, ALKALINE SOILS [PH > 7.5]
- FEATURES: COMPOUND LEAVES TURN BRIGHT RED IN FALL; WHITE FLOWER SPIKES BEAR RED CLUSTERS OF BERRIES.
- USES: LANDSCAPE TREE
- FIREWISE: YES
- ISSUES: REQURIES PRUNING TO DEVELOP ONE OR MORE TRUNKS.
- <u>SIMILAR SPECIES</u>: TEXAS SUMAC, LANCE-LEAVED SUMAC, LIMESTONE SUMAC AND PRAIRIE SHINING SUMAC



YAPON HOLLY

LATIN NAME: ILEX VOMITORIA SECONDARY NAMES: YAUPON, CASSINA

- CITY TREE CLASSIFICATION: ACCENT TREE
- MATURE HEIGHT: 10' TO 20'
- LEAF TYPE: EVERGREEN
- GROWTH RATE: SLOW
- NATIVE: SOUTHEAST UNITED STATES (TEXAS)
- SOIL NEEDS: WELL DRAINED, SANDY, LOAMY, CLAY AND LIMESTONE
- <u>TOLERANCES</u>: DROUGHT AND VERY HIGH HEAT
- <u>FEATURES</u>: SMALL TREE WITH INCONSPICUOUS LIGHT GREEN BLOOMS AND RED BERRY LIKE DRUPE.
- <u>USES</u>: LANDSCAPE TREE
- FIREWISE: YES
- ISSUES: APHIDS, MINOR LEAF BEETLE & DUTCH ELM DISEASE
- SIMILAR SPECIES: EVERGREEN CASSENA, EMETIC HOLLY, INDIAN BLACK DRINK

SECTION 05 | RECOMMENDED SHRUB VARIETIES

The following are the City of Rockwall's recommended shrub varieties.

	SHRUB	SCIENTIFIC NAME	SCR	XERI	
3	BARBERRY	BERBERIS THUMBERGII 'CRIMSON PYGMY'			
8	DWARF YAUPON HOLLY	ILEX VOMITORIA 'NANA'			
10	YUCCA	YUCCA SP.		Х	MS
(16)	JUNIPER	JUNIPERUS SP.			SMALL SHRUBS
17	JAPANESE BOXWOOD	BUXUS JAPONICA			SHRU
20	MEXICAN OREGANO	POLIOMENTHA LONGIFLORA			JBS
24	RED YUCCA	HESPERALOE PARVIFOLIA		Х	
25	ROCK ROSE	PAVONIA LASIOPETALA		Х	
1	AGARITA	MAHONIA TRIFOLIOLATA		Х	
2	BARBERRY	BERBERIS ATROPURPUREA 'ROSE GLOW'			
5	CENIZO (TEXAS SAGE)	LEUCOPHYLLUM SP.	Х	Х	M
$\overline{7}$	DWARF BURFORD HOLLY	ILEX CORNUTA 'BURFORDII NANA'	Х		EDIU
14	HOGPLUM	COLUBRINA TEXENSIS			IN SF
15	INDIAN HAWTHORN	RAPHIOLEPIS INDICA			MEDIUM SHRUBS
(19)	JAPANESE QUINCE	CHAENOMELES JAPONICA			ŝ
23	PEARL BUSH	EXOCHORDA GIRALDII WILSONII			
27	ROSEMARY	ROSMARINUS OFFICINALIS		Х	
28	VIRGINIA SWEETSPIRE	ITEA VIRGINICA			
4	BRIDAL WREATH SPIREA	SPIRAEA CANTONIENSIS	Х	Х	
6	CHINESE FRINGE	LOROPETALUM CHINENSE	Х		
9	ELAEGNUS	ELAEAGNUS X EBBINGEI	Х		
(1)	EVERGREEN SUMAC	RHUS VIRENS			ARGE SHRUBS
12	FORSYTHIA	FORSYTHIA INTERMEDIA 'SPECTABILIS'			ESH
13	GLOSSY ABELIA	ABELIA X GRADIFLORA			RUB
18	JAPANESE CLEYERA	CLEYERA TERNSTROEMIA GYMNANTHERA			S
21	NELLIE STEVENS HOLLY	ILEX 'NELLIE R. STEVENS'	Х		
22	OLEANDER	NERIUM OLEDANDER	Х		
26	ROSE OF SHARON	HIBISCUS SYRIACUS	Х		


NOTES: XERI: XERISCAPE; SCR: SCREENING



SECTION 06 | RECOMMENDED GRASSES

The following are the City of Rockwall's recommended grass varieties.

	GRASS	SCIENTIFIC NAME	XERI
1	BERMUDA GRASS	CYNODON DACTYLON	
2	BIG BLUESTEM	ANDROPOGON GERARDII	Х
3	BUFFALO GRASS	BUCHLOE DACTYLOIDES	Х
4	DEER MUHLY	MUHLENBERGIA RIGENS	
5	EASTERN GAMAGRASS	TRIPSACUM DACTYLOIDES	Х
6	FOUNTAIN GRASS	PENNISETUM ALOPERCUROIDES 'HAMELIN'	
7	FEATHER REED GRASS	CALAMAGROSTIS ACUTIFLORA 'KARL FOERSTER'	
8	INLAND SEAOATS	CHASMANTHIUM LATIFOLIUM	Х
9	JAPANSES BLOOD GRASS	IMPERATA CYLINDRICA 'RED BARON'	
10	LITTLE BLUESTEM	SCHIXACHYRIUM SCOPARIUM	Х
(1)	MAIDEN GRASS	ADAGIO, CABARET, GRACILLIMUS, MORINING LIGHT, VARIGATUS, ZEBRA GRASS	Х
(12)	MEXICAN FEATHER GRASS	STIPA TENUISSIMA 'PONY TAILS'	Х
(13)	MUHLY GRASS	MUEHELENBERGIA LINDHEIMERI	Х
14	PRAIRIE MIX	N/A	Х
(15)	PRAIRIE DROPSEED	SPOROBOLUS HETEROLEPSIS	
(16)	ST. AUGUSTINE GRASS	STENOTAPHRUM SECUNDATUM	Х
17	SWITCH GRASS	PANICUM VIRGATUM	Х
(18)	WEEPING LOVE GRASS	ERAGROSTIS CURVULA	Х



SECTION 07 | ALTERNATIVE PLANTING LIST

The following list shows all alternative plant types permitted by the City of Rockwall since the adoption of this Appendix C, Landscape Guidelines, of the Unified Development Code (UDC).

<u>Trees.</u>	<u>Shrubs.</u>	<u>Grasses.</u>

APPENDIX D | HISTORIC PRESERVATION GUIDELINES

SECTION 01 | INTRODUCTION SECTION 02 | HISTORIC PRESERVATION ADVISORY BOARD SECTION 03 | PURPOSE SECTION 04 | DEFINITIONS SPECIFIC TO HISTORIC PRESERVATION SECTION 05 | IMPLEMENTATION SECTION 06 | DEVELOPMENT STANDARDS SECTION 06 | DEVELOPMENT STANDARDS SECTION 07 | BUILDING STANDARDS SECTION 08 | MAINTENANCE AND REPAIRS SECTION 09 | RELOCATION CRITERIA SECTION 10 | DEMOLITION CRITERIA SECTION 11 | DEMOLITION BY NEGLECT





These guidelines have been compiled for the residents and property owners of City of Rockwall designated historic properties located within the Old Town Rockwall (OTR) Historic District, Planned Development District 50 (PD-50), and -- where appropriate -- the Downtown (DT) District. The preservation, rehabilitation and adaptive reuse of old buildings contribute to the community aesthetically and economically. Rehabilitation is often less expensive than demolition or new construction. This guide was created to aid property owners in rehabilitating and maintaining their property in order to assist the City of Rockwall and residents in the City's historic districts in their effort of preserving the past for the future.

SECTION 02 | HISTORIC PRESERVATION ADVISORY BOARD

The City of Rockwall Historic Preservation Advisory Board (HPAB) was created June 17, 1991 (*Section 2.20.C.2 of Ordinance No. 91-25 and Ordinance No. 92-25*), to serve as an advisory body to the City Council. The seven (7) members of the board are appointed for a term of two (2) years by the City Council. Functions of the advisory board include maintaining the Historic District register and reviewing applications for construction, alteration, removal, or demolition affecting proposed or designated Historic District properties, and approving or denying Certificates of Appropriateness (COA).

See <u>Section 05</u>, *Historic Preservation Advisory Board*, of Article 02, <u>Development Review Authority</u>.

SECTION 03 | PURPOSE

The City Council of the City of Rockwall, Texas, declared that as a matter of public policy the protection, enhancement and perpetuation of districts of historical and cultural importance and significance is necessary to promote the economic, cultural, educational and general welfare of the public. It is recognized that numerous areas, sites and structures within the City of Rockwall represent the distinguishing characteristics of a period style or method of construction that shaped the identity of generations of citizens, collectively and individually, and produced significant historic, architectural and cultural resources that constitute their heritage. Therefore, this policy is intended to:

- (A) Protect, identify and enhance distinctive historical and architectural characteristics and landmarks, which represent distinctive cultural, social, economic, political, and architectural history of Rockwall;
- (B) Foster civic pride in the accomplishments of the past;
- (C) Protect and enhance Rockwall's attractiveness to visitors and the support and stimulus to the economy thereby provided;
- (D) Ensure the harmonious, orderly and efficient growth and development of the city;
- (E) Promote economic prosperity and welfare of the community by encouraging the most appropriate use of such property within the city;
- (F) Stabilize and improve values of such properties;
- (G) Promote education of significance and importance of historical preservation including the exploration of tax incentives (*federal, state or local*) that may apply to individual property owners or properties within a Historic District as a whole; and

(H) Provide guidance to property owners restoring and/or rehabilitating historic significant properties with discretion and flexibility in an effort to maintain the historical integrity of the area with a corresponding understanding of the economic realities of these types of restorative efforts.

SECTION 04 | DEFINITIONS SPECIFIC TO HISTORIC PRESERVATION

- <u>Alteration</u>. Any act or process that changes one (1) or more of the exterior architectural features of a structure, including, but not limited to, the erection, construction, reconstruction, exterior remodeling, painting, or removal of any structure.
- (2) <u>Applicable Property/Applicable Structure</u>. The terms used for properties that meet the following criteria, and are subject to the provisions of the Historic District ordinance and these guidelines:
 - (a) Either be a designated historical landmark or be wholly or partially located within a designated Historic District; and
 - (b) Either be a contributing property as defined in <u>Section 06.03</u>, <u>Historic Overlay (HO) District</u>, of Article 05, <u>District</u> <u>Development Standards</u>, of this Unified Development Code (UDC) or be located within 200-feet of a contributing property.
- (3) <u>Board or Historic Preservation Advisory Board (HPAB)</u>. The Historic Preservation Advisory Board (HPAB) of the City of Rockwall, Texas, established in accordance with the Unified Development Code (UDC) of the City of Rockwall.
- (4) <u>Buffer Yard</u>. The landscape buffer that is generally required along the street frontage adjacent to a commercially developed property per the requirements of <u>Article 08</u>, <u>Landscape and Fence</u> <u>Standards</u>, of the Unified Development Code (UDC).
- (5) <u>Certificate of Appropriateness (COA)</u>. A signed and dated document evidencing the approval for work proposed by an owner or applicant.
- (6) <u>Contributing Structure</u>. A building, site, structure or object which adds to the historical architectural qualities, historical associations or archaeological value for which a property or district is significant because it was present during the period of significance. It also possesses historical integrity reflecting its character at that time or is capable of yielding important information about the period, or it independently meets the National Register criteria. The level by which a property is *Contributing (i.e. High-, Medium- and Low-Contributing Property*) was originally determined by a historic survey of the properties within the Historic (HO) Overlay District implemented by the City of Rockwall community development department through the spring and summer of 2000.
- (7) <u>Demolition</u>. An act or process (*notwithstanding acts of God, criminal activity, etc.*) which destroys a site or structure in its entirety, or which destroys a part of a site or structure and permanently impairs its structural, historic or architectural integrity.
- (8) <u>Design Guidelines</u>. The guidelines in this document are adopted by the Historic Preservation Advisory Board (HPAB) and City Council for property designated as a heritage resource or heritage resource district to protect, perpetuate and enhance the historical, cultural, architectural or archeological character of an object, site or structure.

APPENDIX D | HISTORIC PRESERVATION GUIDELINES

PAGE D-3

- (9) <u>District</u>. A designated area within the preservation district or elsewhere in the city subject to the requirements and standards of the Historic District contained in the Unified Development Code (UDC). An identifying name will precede the word *district*.
- (10) *<u>Fenestration</u>*. The arrangement, proportioning, and design of windows and doors in a structure.
- (11) <u>Hearing</u>. See Public Hearing.
- (12) <u>Historic Preservation</u>. The identification, evaluation, recordation, documentation, acquisition, protection, management, rehabilitation, restoration, stabilization, maintenance and reconstruction of historic structures or property, or any combination of the foregoing activities.
- (13) <u>Historic Preservation Officer (HPO)</u>. A staff person for the City of Rockwall whose duties encompass all historic preservation activities for the city as established in accordance with <u>Section 08</u>, <u>Historic Preservation Officer</u>, of Article 02, <u>Development Review</u> <u>Authority</u>, of the Unified Development Code (UDC) of the City of Rockwall.
- (14) <u>Historic Property</u>. The full range of properties identified in historic surveys and/or special studies which are significant in history, prehistory, architecture, engineering, archeology and culture, including properties significant to the whole nation or those significant at the state, regional or local level.
- (15) <u>Landmark</u>. A structure or property which is of value in preserving the historical, cultural, architectural or archeological heritage, or an outstanding example of design or a site closely related to an important personage, act or event in history.
- (16) <u>Minor In-Kind Repairs</u>. Small-scale repairs to correct minor problems or damage to the exterior. Minor in-kind repairs do not include a change in design, material or outward appearance, only in-kind replacement or repair. Examples of minor in-kind repair include, but are not limited to: touch up painting, replacement of a windowpane, caulking, securing loose boards, etc.
- (17) <u>Non-Contributing Structure</u>. A building, site, structure, or object which does not add to the historical architectural qualities, historical associations, or archaeological value for which a property or district is significant because it was not present during the period of significance. Due to alterations, disturbances, additions, or other changes it no longer possesses historic integrity reflecting its character at that time, is incapable of yielding important information about the period, or it does not independently meet the National Register criteria.
- (18) <u>Porte-Cochere</u>. A roofed extension of a building over a driveway that shelters passengers getting into and out of vehicles.
- (19) <u>Preservation District</u>. The area designated as having structures which may be suitable for inclusion in a Historic District or districts.
- (20) <u>Public Hearing</u>. An opportunity for public comment in accordance with the City of Rockwall's Unified Development Code (UDC) if to be held by the Historic Preservation Advisory Board (HPAB) or Planning and Zoning Commission, or applicable laws and procedures if to be held by the City Council.
- (21) <u>Reasonable Rate of Return</u>. A reasonable profit or capital appreciation which may accrue from the use or ownership of a structure or property as the result of an investment or labor.

- (22) <u>Rehabilitation</u>. The act or process of returning a structure or property to a state of utility through repair, remodeling or alteration that makes possible an efficient contemporary use while preserving those portions or features of the structure or property which are significant to its historical, cultural, architectural or archeological values.
- (23) <u>Resource</u>. A source or collection of objects, sites, structures, or property, which exemplifies the cultural, social, economic, political, archeological or architectural history of the nation, state or city.
- (24) <u>Restoration</u>. The act or process of accurately recovering the form and details of a structure or property and its setting as it appeared at a particular period of time by means of the removal of later work or by the replacement of missing earlier work.
- (25) <u>Routine Maintenance</u>. Any work to correct deterioration or decay of or damage to a structure or property, or any part thereof, and to restore it as nearly as practicable, to its condition, using the same materials or those materials available which are as close as possible to the original. The materials and manner the work is performed must comply with applicable codes and ordinances. Routine maintenance does not include a change in design, material or outward appearance, but does include in-kind replacement or repair. Examples of routine maintenance include, but are not limited to: repainting, replacement of roofing materials or other minor architectural features, etc.
- (26) <u>Secretary of the Interior's Standards for Rehabilitation</u>. <u>The</u> <u>Secretary of the Interior's Standards for Rehabilitation</u> and <u>Guidelines for Rehabilitating Historic Buildings</u> (*i.e.* codified in 36 *CFR* 67, or as re-codified in the future).
- (27) <u>Stabilization</u>. The act or process of applying measures designed to re-establish a weather resistant enclosure and the structural stability of an unsafe or deteriorated structure or property while maintaining the essential form as it presently exists.
- (28) <u>Structure</u>. Anything constructed or erected, the use of which requires permanent or temporary location in the ground, including, but without limiting the generality of the foregoing; buildings, fences, gazebos, advertising signs, billboards, backstops for sports courts or fields, radio or television antenna, including supporting towers, and swimming pools.

SECTION 05 | IMPLEMENTATION

These guidelines provide the general standards for acceptable physical characteristics of each building or structure and site, and any modifications thereto within the Old Town Rockwall (OTR) Historic District). The goal is to achieve maximum adherence to the guidelines with a minimum of delay or confusion to designated Historic District property owners.

The guidelines are designed to provide as much flexibility as possible while continuing to promote the objectives set forth in the Unified Development Code (UDC).

(A) A committee of the Old Town Rockwall (OTR) Historic District residents is available to serve in an advisory role for individual projects in the district. The Old Town Rockwall (OTR) Historic District committee is established as a standing committee of the Rockwall Historic Preservation Advisory Board (HPAB). The Old



Town Rockwall (OTR) Historic District committee will also be available to assist the board at their request.

- (B) The Contributing historic structures and Non-Contributing properties within the designated Historic District are listed in <u>Appendix A</u>, <u>Planned Development Districts</u>.
- (C) Historic properties 50-years of age or older are deemed to have acquired historical significance in their own right and are eligible to be included in the Old Town Rockwall (OTR) Historic District registry. Nomination applications may be obtained from the department of community development. Completed forms should be submitted to the Historic Preservation Advisory Board (HPAB) for Historic District designation approval. Forms delivered to the Historic Preservation Officer (HPO) will be forwarded to the board chairman.

SECTION 06 | DEVELOPMENT STANDARDS

- (A) The development standards in the City of Rockwall building codes shall apply to all *applicable properties* within the district as shown on the map in <u>Appendix B</u>, <u>Specific Use Permits</u>.
- (B) All City ordinances, building codes must be followed, including the landscape ordinance, the lighting and landscape ordinances for commercial development. In addition, these guidelines will serve as reference material to ensure the approval of a Certificate of Appropriateness (COA). In the event of a conflict or absent a specific directive in these guidelines, the provisions determined by the Historic Preservation Advisory Board (HPAB) to be historically beneficial shall control.

SECTION 07 | BUILDING STANDARDS

New additions to existing buildings or structures, including the construction of an additional freestanding building or structure on a lot, or new construction which utilizes existing party walls, should be accomplished as outlined in these guidelines if the definition of an *applicable property* is met.

For new construction on any vacant lot, the scale, mass, volume, period and style shall be compatible with other historic buildings or structures in the Historic District.

- (A) <u>Height</u>. All new buildings and additions shall be constructed to a height and number of stories which are consistent and compatible with existing neighboring historic buildings or structures on the same block face.
- (B) Building Setback and Orientation.
 - (1) All new additions, alterations, infill and new infill construction should recognize and maintain the established historic home site orientation, and side and front side setbacks within the block face, thereby being visually compatible and maintaining the established rhythm and setback spacing.
 - (2) Consideration will be given to the historic precedence for previous site configuration. Out buildings such as garages and storage buildings are historically set upon the lot line in this district, therefore this configuration is proper.
 - (3) New structures should be built to maintain an elevation with a "pier-and-beam" appearance.

- (4) A new commercial structure should not be oriented toward a residential block face. Residential block for new construction is defined as a block face having at least 50% residential use at the time the new structure is proposed.
- (C) <u>Building Facades and Materials</u>. In cases where the original exterior facade materials are unavailable, complementary exterior materials may be used.
 - (1) All exterior wood and masonry materials and their use should be compatible to the style and period of the building or structure.
 - (2) The existing building facade materials on a building should be respected and not be changed or concealed by the introduction of a different material.
 - (3) When the existing facade materials are not the original type, then materials may be replaced with, or returned to the original type.
 - (4) Exterior building columns should be of a style and materials typical of the period and style of the building.
 - (5) All new chimneys should be of a style, proportion and materials compatible with the period and style of the building. Any new construction or additions should not conceal or destroy existing chimneys.
 - (6) Materials, structural and decorative elements and the manner in which they are used, applied or joined together should be typical of the style and period of the existing structure. New additions, alterations and new construction should be visually compatible with neighboring historic buildings or structures.
 - (7) The overall relationship of the size, width, height and number of doors and windows on the exterior building facades should be typical of the style and period of the structure. These elements should be proportionally balanced, sized and located in a manner typical of the style and period of the structure and compatible with neighboring historic buildings or structures.
 - (8) Storm doors and storm windows are permitted so long as they do not damage or conceal significant features and are visually compatible in size, style and color with the structure. Finishes or should be consistent with the historical materials of the property.
 - (9) Metal and corrugated or slatted plastic awnings are not permitted except where these awnings are a historical feature of the property. The shape, size and color of awnings shall be compatible with the structure and not conceal or damage any significant architectural details.
- (D) Roofs.
 - (1) Roof shape, form and design should be typical of or consistent with the style and period of the architecture of buildings within the Historic District.
 - (2) The accepted roof overhang for a new structure should be typical of a structure of similar style and period. Replacement, addition or alteration to an existing roof should have the same overhang as the existing roof.

- (3) The eaves or soffit heights of a structure should be consistent with the heights of neighboring contributing structures or with those in the closest block face with buildings of a similar period and style and the same number of stories.
- (4) Roof materials/colors should be visually compatible and compliment the style and period of the structure. Where historically typical materials are no longer available, compatible alternatives will be allowed.
- (5) The degree and direction of roof slope and pitch should be consistent with the style and period of the historic structure.
- (6) Mechanical equipment placed on the roof should not to be visible from the street.
- (E) Front Yards.
 - (1) The front yard is defined as a yard across the full width of a lot extending from the front line of the main building to the front street line of the lot.
 - (2) Generally, the use of the front yard will be reserved for landscaping with the purpose of enhancing the structures on the lot with plant material.
 - (3) Any paving in the front yard should be consistent with the historic character of the property or nearby contributing properties. As a general rule, the following standards will be followed:
 - a. A paved walkway from the front lot line to the front or, on a corner lot, from the side lot line to a side entry of the structure. In all cases, the walkway should not be wider than the entry steps and in no instance should the walkway be wider than ten (10) feet.
 - A paved walkway is allowed from the driveway to the front and/or side entry walkway, with a maximum width of three (3) feet.
 - c. In no instance will the front yard of any lot be paved or graveled except for an appropriate driveway or walkways.
 - d. No residential front yard area will be designated as a vehicle parking area unless previously paved as such.
- (F) Side Yards.
 - (1) The side yard is defined as a yard between the building and the side line of the lot, extending from the front yard to the rear yard.
 - (2) Unless previously used for a driveway, the side yard shall is to be used for landscaping with the purpose of enhancing the structures with plant material.
 - (3) Parking of vehicles on the side yard will not be allowed, except on paved driveways as outlined in *Section (I)*.
- (G) <u>Rear Yards</u>.
 - (1) The rear yard is the area extending across the full width of the lot and measured between the rear lot line and rear line of the main building.

- (2) Garages, storage buildings and out buildings are allowed in the rear yard to the extent permitted by City of Rockwall Unified Development Code (UDC). These structures should reflect the character of the existing residence and be compatible in terms of scale, height, size, roof shape, materials and detailing.
- (3) Consideration should be given to the historic precedence for previous site configuration. Outbuildings such as garages and storage buildings are historically set upon the lot line in this Historic District. This configuration is proper for new additions, alterations, infill and new infill construction. The location of these buildings should be sensitive to the character, site and environment of any adjacent contributing structures, especially when the rear yard is on a corner lot visible from street public rights-of-way.
- (H) <u>Fences</u>. A fence in the front, side, or rear yards should meet all applicable city codes. Most fences require only a fence permit; however, a fence requiring a building permit will also be reviewed and approved by the board. Any fence that requires review must be architecturally compatible in height, materials, color, texture and design with the style and period of the main structure on the lot.
- (I) <u>Driveways</u>.
 - (1) The purpose of the driveway shall be to create a paved surface for the movement of vehicles to parking areas. The driveway is defined as the paved area within the property line extending from the back of the sidewalk or lot line to the garage, out building or porte-cochere.
 - (2) The driveway should not exceed a width of ten feet.
 - (3) The driveway may extend along the side of the residence or structure, through the porte-cochere (if applicable) to the to the rear yard.
 - (4) Front or side yard circular driveways will not be allowed, unless consistent with the historic character or features of the property or nearby contributing properties.
 - (5) On a corner lot, the driveway may extend from the side street to the garage if the garage is facing the side street. All other width and approach regulations will apply to driveways on corner lots.
 - (6) Ribbon driveways are allowed if the paved ribbons are at least one (1) foot wide, and no greater than two (2) feet wide.
 - (7) Any new driveway constructed through a front yard should be a minimum of ten (10) feet from an existing driveway on the adjacent lot, except in the instances of "shared" driveways.
 - (8) Parking should be on "improved" surfaces only, thereby maintaining the integrity of the front, side and rear yards of the property.
- (J) Paving Materials.
 - (1) Driveway and sidewalks should be paved with concrete, brick, cut stone, pavers, natural rock or asphalt.

- (2) All new sidewalks and driveways should be constructed to be compatible in texture, color, style and size with the main structure on the lot.
- (K) Parking Areas for Commercial Development.
 - <u>Design Standards</u>. Off-street parking should be provided behind the front facade of the main structure on the property. The number of spaces and design of the parking spaces shall conform to the off-street parking requirements as set forth in <u>Article 05</u>, <u>District Development Standards</u>, of the Unified <u>Development Code (UDC)</u>.
 - (2) <u>Screening</u>.
 - (a) All parking lots for more than five (5) vehicles and having frontage on a public street should be screened from the street by an evergreen hedge not lower than three (3) feet nor higher than four (4) feet tall. If a hedge is not desired, then an earthen berm, masonry wall, or combination thereof may be substituted, provided the stated heights are observed.
 - (b) A visibility triangle with a minimum base of four (4) feet shall be provided at entrances.
- (L) Lighting of Yards and Parking Areas.
 - These guidelines regulate the spillover of light and glare on operators of motor vehicles, pedestrians, and nearby property. The nuisance and hazard aspects of glare are regulated.
 - (2) No flickering or flashing lights shall be permitted.
 - (3) Light sources shall not be located in the buffer yard except on pedestrian walkways. No light shall spill across the property line of an adjacent residential property.
 - (4) Outdoor security lights should be placed so that no light spills across the adjacent property line.

(M) Paint and Color.

- (1) Brick, stone or other naturally or historically unpainted materials should not be painted unless the material has been painted before.
- (2) Florescent and metallic colors are not recommended on the exterior of any structure. Paint does not require a building permit and therefore is not subject to board review. Appropriate colors complimentary to the style and period of the structure and to neighboring historic structures are preferred; however, specific approval of paint colors is not required.
- (3) For new commercial construction and for additions requiring site plan approval, finishes and color may be a part of the review.
- (N) Signage.
 - An unlighted sign with the address or name of the occupant of the residence may be attached or detached and should not measure more than one (1) square foot.
 - (2) Signs should not obscure significant architectural features of a building or structure. The material, shape, color, design and

lettering style of all signs should be compatible with the style and period of the structure and the Historic District as a whole.

- (O) Signage for Commercial Properties.
 - (1) No signs other than those identifying the property where they are installed or identifying the business conducted therein should be permitted. All lighting elements such as wires, junction boxes, transformers, ballasts, switches and panel boxes should be concealed from view.
 - (2) In a building of more than two (2) floors, no sign is permitted above the second floor.
 - (3) Size should be in proportion to the architecture and scale of the building. Horizontal signs should not exceed ten (10) percent of the total front elevation of the building.
 - (4) Horizontal signs should be located in the area defined by the first-floor cornice and the vertical supports. A horizontal sign should not cover tops of first floor windows. Horizontal signs should not project more than 12-inches from the surface of the building.
 - a. Attached signs should be placed below the cornice line of the first floor no higher than the bottom of the second story windows, or not less than 11 feet above grade level. An awning or canopy should be subjected to the same requirements as an attached sign. An awning or canopy and an attached sign combined should not exceed the total area permitted for a wall sign.
 - b. Projecting signs should not extend higher than the bottom of the second story windows or not less than 11 feet above grade level. Projecting signs should not extend more than two (2) feet beyond the building surface.
 - (5) Lighted signs will receive approval from the City of Rockwall Historic Preservation Advisory Board (HPAB) on a case-bycase basis.
 - (6) Roof top signs are not permitted. Banners signs are permitted for 30-days and "special event" banners are allowed for two (2) weeks. The City of Rockwall sign ordinance requires permits for banners.
 - (7) Flashing, flickering or moving signs are not permitted.
 - (8) Temporary signs may be permitted for no longer than 30 days.
 - (9) Display window signs will not occupy more than 20% of the window area. This window area includes signs, which are placed within three (3) feet of the window and visible from the outside.
 - (10) Signs on a residential structure converted to commercial should be a single freestanding and/or "swinging" sign with one (1) or two (2) support standards. The maximum size is 16 square feet and it should not impede pedestrian or motor vehicle traffic. Monument signs should not be permitted. Detached signs will be approved the City of Rockwall Historic Preservation Advisory Board (HPAB) on a case-by-case basis.



SECTION 08 | MAINTENANCE AND REPAIRS

- (A) Nothing in these guidelines should be construed to prevent routine maintenance or repair of any exterior architectural feature of a property. Repairs should be made in accordance with these guidelines.
- (B) The Historic Preservation Officer (HPO) will answer inquiries as to what is "routine maintenance" where no certificate of appropriateness is required. Examples of routine maintenance include, but are not limited to, touch-up painting, spot replacement of shingles, or replacement of a pane of glass. If there is doubt that an activity is "routine maintenance," the Historic Preservation Officer (HPO) should be consulted.

SECTION 09 | RELOCATION CRITERIA

- (A) Structure relocated within the district should be rebuilt in compliance with these guidelines and retain and maintain the original architectural details, materials, design and character.
- (B) A structure may be relocated into the Historic District if it possesses architectural character similar to existing historic structures on the block face.
- (C) A structure may be moved from one site to another in the Historic District if:
 - (1) The integrity of location and setting of the building in its original location has been lost or is seriously threatened;
 - (2) The new location will be similar in setting and siting;
 - (3) The structure will be compatible with the buildings adjacent to the new location; and
 - (4) The relocation of the building will not result in a negative visual impact on the site and any surrounding historic structures in the area from which it will be removed.

SECTION 10 | DEMOLITION CRITERIA

Demolition of a structure which contributes historically or architecturally to the Historic District should be prohibited, except as provided below. Demolition of a structure would be allowed if:

- (A) The building has lost its architectural and historical integrity and importance, and its removal will not result in a negative, less appropriate visual effect on the Historic District; or
- (B) A structure does not contribute to the historical or architectural character and importance of the Historic District (*e.g. a Non-Contributing structure*), and its removal will result in a positive, appropriate visual effect on the Historic District; or
- (C) There is an imminent threat to the health, safety and welfare to the surrounding residents and/or property because of an +-unsafe condition that constitutes an emergency (see Section 10, Demolition By Neglect).

SECTION 11 | DEMOLITION BY NEGLECT

Although the property maintenance code should prevent this situation from occurring in the future, there may be some properties to which this section could apply.

- (A) <u>Definition</u>. Demolition-by-neglect is the absence of maintenance of any structure that results in the deterioration and threatens the preservation of the structure.
- (B) <u>Purpose</u>. The demolition-by-neglect procedure serves as a mechanism that allows the city staff and the Historic Preservation Advisory Board (HPAB) to work with property owners to encourage maintenance and stabilization of the structure and identify possible resources available before any enforcement is taken.
- (1) <u>Request for Investigation</u>. Any interested party may request that the Historic Preservation Officer (HPO) or appropriate city investigate whether a property is being *demolished by neglect*.
- (2) <u>Certification and Notice</u>. Following the investigation, a report will be made detailing the issues and a determination made whether to follow steps required to secure a Certificate of Appropriateness (COA) or to follow the procedure under the property maintenance code.



CITY OF ROCKWALL

PLANNING AND ZONING COMMISSION CASE MEMO

PLANNING AND ZONING DEPARTMENT 385 S. GOLIAD STREET • ROCKWALL, TX 75087 PHONE: (972) 771-7745 • EMAIL: PLANNING@ROCKWALL.COM

TO:	Planning and Zoning Commission
DATE:	January 14, 2020
APPLICANT:	Clay Cristy; ClayMoore Engineering, Inc.
CASE NUMBER:	SP2019-043; Site Plan for 407 Ranch Trail

SUMMARY

Discuss and consider a request by Clay Cristy of ClayMoore Engineering, Inc. on behalf of Brian Berry of Milestone Electric, Inc. for the approval of an amended site plan for a multi-tenant office complex on a 9.52-acre tract of land identified as Lot 18 and the south portion of Lot 19, Rainbow Acres Addition, City of Rockwall, Rockwall County, Texas, zoned Commercial (C) District, addressed as 407 Ranch Trail, and take any action necessary.

BACKGROUND

The subject property was annexed in 2004 [Ordinance No. 04-34] and zoned Commercial (C) District in 2013 [Case No. Z2013-020]. At that time, the property owner's intent for the rezoning was to develop the property as an animal boarding/kennel facility; however, a site plan was never submitted and the facility was never constructed. On January 18, 2019, the applicant submitted a request [Case No. SP2019-003] for the approval of a site plan for a multi-tenant office/warehouse complex on the subject property. At that time, the proposed development consisted of 11 metal office buildings on a seven (7)acre portion of the 9.52-acre tract of land. On January 29, 2019, the Architectural Review Board (ARB) reviewed the proposed building elevations and requested that the applicant provide additional articulation to the building facades, to utilize a combination building materials on the facades, to provide contrasting roof colors on each building, and to incorporate architectural elements (e.g. awnings) to provide some relief on the facades. In conjunction with the site plan, the applicant requested exceptions to the materials and masonry composition and to the building articulation standards. Specifically, the applicant proposed to utilize between 69-100% metal on the majority of the building facades. At that time, the Unified Development Code (UDC) identified metal as a secondary material and limited the use of metal to ten (10) percent of each building facade. The proposed buildings were between 70 to 75-feet in length and did not include a recesses or projections. According to the Unified Development Code (UDC), the maximum wall length without an architectural element was 66-feet in length. The applicant submitted revised building elevations showing the incorporation of a seven (7) foot high wainscot on all of the building facades that were visible from the street and incorporated a combination of brick and stone. The buildings that were internal to the complex utilized metal and were not visible from the street. The applicant provided contrasting roof and trim color and included contrasting metal awnings on the facades visible from the street. As a method of providing screening from the adjacent residential land uses to the north of the property, the applicant proposed utilizing landscape screening, which included a combination of canopy and accent trees and shrubs. On February 12, 2019, the Architectural Review Board (ARB) reviewed the revised building elevations and the requested exceptions and forwarded a recommendation of approval of the applicant's request. Subsequent to the Architectural Review Board (ARB) meeting, the Planning and Zoning Commission approved the applicant's request at the meeting on February 12, 2019.

In conjunction with the site plan, the applicant requested approval of an alternative tree mitigation plan. At that time, the applicant identified 285-caliper inches of protected trees that would require removal in order to develop the site. The applicant proposed planting 150 caliper-inches on site, which would leave

a balance of 135 caliper-inches (*i.e.* 48% of the total mitigation balance) that required mitigation. The remaining balance needing mitigation totaled \$27,000 (*i.e.* 135 caliper-inches @\$200.00 per caliper-inch); however, since the applicant proposed to plant at least one (1) tree on-site, the mitigation balance was reduced by one-half ($\frac{1}{2}$) for a total mitigation balance of \$13,500 that will need to be paid to the City's tree fund at the time of final plat. The City Council approved the alternative tree mitigation plan on February 19, 2019.

In May, 2019, the applicant submitted the site civil plans [E2019-015] to the City's Engineering Department for review. While reviewing the plans, staff noticed that the submitted plans did not match the approved site plan. Specifically, the engineering plans included an approximately 2.28-acre portion of land that was previously indicated as an existing pond and a two (2)-acre portion of land that was previously indicated as future development on the approved site plan. The newly included area showed that the existing pond had been filled, the detention pond had been relocated, certain drive aisles had been changed, and six (6) additional buildings had been added to the site. Staff informed the applicant that a revised site plan was needed and -- since additional buildings had been added to the plans -- the site plan needed to be reviewed and approved by the Architectural Review Board (ARB) and the Planning and Zoning Commission (*i.e. the site plan could not be approved administratively*). In response to this, the applicant submitted a request for approval of an amended site plan [Case No. SP2019-043] on November 15, 2019. During the plan review, staff identified outstanding items and requested all revisions to be resubmitted by December 3, 2019. While the revised plans were submitted by the deadline, there were still items that needed to be addressed. Due to this, the site plan application was considered to be incomplete and the request was denied without prejudice. Staff should note, this denial without prejudice which allowed the applicant to resubmit the request on the next submittal date (*i.e. December 20, 2019*).

<u>PURPOSE</u>

The applicant is requesting approval of an amended site plan for a multi-tenant office/warehouse complex on the subject property. The proposed facility will consist of 16 office buildings on a 9.52-acre tract of land. With the exception of the six (6) additional buildings and the inclusion of the additional acreage, the layout of the site and the design of the buildings remains largely unchanged. The proposed buildings will be each approximately 4,999 SF, utilize roll-up doors, and will incorporate a pitched roof design. The buildings will be constructed of metal and will incorporate a seven (7) foot tall masonry wainscot (*i.e. a combination of brick and stone*) on the facades that are visible from a public street. The building facades that will be internal to the site will be constructed of 100% metal. Each proposed building will integrate metal awnings on the façades that are visible from a public street and will provide contrasting roof and trim colors. The applicant is proposing to utilize landscape screening adjacent to the northern and eastern property lines to screen the property from the adjacent residential land uses. According to the applicant, the development will provide offices to multiple tenants such as plumbers, contractors, and other similar uses.

ADJACENT LAND USES AND ACCESS

The subject property is located at 407 Ranch Trail. The land uses adjacent to the subject property are as follows:

- <u>North</u>: Directly north of the subject property is County Line Road, which is identified as an *MC* (*minor collector, two* [2] *lane, undivided roadway*) on the City's Master Thoroughfare Plan. Beyond this is a single-family residential subdivision (*i.e. Lake Rockwall Estates*), zoned Planned Development District 75 (PD-75) for Single-Family 7 (SF-7) District land uses. Following this is a large tract of land that is zoned Agricultural (AG) District.
- <u>South</u>: Directly south of the subject property is an office complex containing several metal buildings. Beyond this is a vacant tract of land that has an approved Specific Use Permit (SUP) for a mini-warehouse and several businesses that utilize metal buildings. These areas are zoned Commercial (C) District. South of these uses is Horizon Road [FM-3097], which is identified as

a *TxDOT4D* (*Texas Department of Transportation, four [4] lane, divided roadway*) on the City's Master Thoroughfare Plan. This roadway delineates the city limits of Rockwall and the beginning of the Extraterritorial Jurisdiction (ETJ).

- *East*: Directly east of the subject property is a large vacant tract of land, which is zoned Agricultural (AG) District followed by a single-family residential subdivision (*i.e. the Oaks ay Buffalo Way*). This subdivision is zoned Single-Family Estate 1.5 (SFE-1.5) District. Beyond this are two (2) single-family homes and several vacant tracts of land that are zoned Agricultural (AG) and/or General Retail (GR) Districts. Following this is S. Goliad Street [SH-205], which is identified as a *TxDOT6D* (*Texas Department of Transportation, six [6] lane, divided roadway*) on the City's Master Thoroughfare Plan.
- <u>West</u>: Directly west of the subject property is Ranch Trail, which is identified as an *MC* (*minor collector, two* [2] *lane, undivided roadway*) on the City's Master Thoroughfare Plan. Beyond this are several businesses (*i.e. Sunbelt Equipment, Jerry Kisick Custom Homes, etc.*). Following this is a vacant tract of land and several businesses (*i.e. Horizon Auto Care, Dog Gone Pretty, Rockwall Customer Frame Shop*), which are zoned Commercial (C) District.

DENSITY AND DIMENSIONAL REQUIREMENTS

According to Section 1, *Land Use Schedule*, of Article IV, *Permissible Uses*, of the Unified Development Code (UDC), the proposed use (*i.e. a multi-tenant office complex*) is allowed by-right in a Commercial (C) District. Excluding the exceptions being requested, the submitted site plan, landscape plan, and photometric plan, generally conform to the technical requirements contained within the UDC for a property located within a Commercial (C) District. A summary of the density and dimensional requirements for the subject property are as follows:

Ordinance Provisions	Zoning District Standards	Conformance to the Standards
Minimum Lot Area	10,000 SF	327,554 SF; In Conformance
Minimum Lot Frontage	60-Feet	~367-465-Feet; In Conformance
Minimum Lot Depth	100-Feet	~455-838 SF; In Compliance
Minimum Front Yard Setback	15-Feet	15-Feet; In Compliance
Minimum Rear Yard Setback	10-Feet	10-Feet; In Compliance
Minimum Side Yard Setback	10-Feet	10-Feet; In Compliance
Maximum Building Height	60-Feet	22-Feet; In Compliance
Max Building/Lot Coverage	60%	37%; In Conformance
Minimum Number of Parking Spaces	299 Spaces	359 Spaces: In Conformance
Minimum Landscaping Percentage	15%	63%; In Conformance
Maximum Impervious Coverage	85-95%	37%; In Conformance

TREESCAPE PLAN

The applicant has submitted a treescape plan showing that 38.5 caliper-inches of primary protected trees and 596 caliper-inches of secondary protected trees will be required to be removed to develop the subject property. According to Section 5, *Tree Mitigation Requirements*, of Article IX, *Tree Preservation*, of the Unified Development Code (UDC), primary protected trees require mitigation calculated on an inch-forinch basis and secondary protected trees require mitigation of one-half ($\frac{1}{2}$) the total caliper inches being removed. Based on the submitted treescape plan, the total mitigation balance for both primary and secondary protected trees is 336.5 caliper-inches. Since the applicant is planting 150 caliper-inches within the proposed development, the remaining balance will be 186.5 caliper-inches (*i.e. 55% of the total mitigation*). The Unified Development Code (UDC) gives the City Council the ability to approve alternative tree mitigation agreements, pending a recommendation from the Planning and Zoning Commission. The Unified Development Code (UDC) allows up to 20% of the total tree mitigation balance (*i.e. 67.3 caliperinches or* \$13,460) to be paid to the City's tree fund. The Unified Development Code (UDC) gives the City Council the ability to review and approve alternative tree mitigation agreements, pending a recommendation from the Planning and Zoning Commission. In this case, since the applicant is proposing to exceed the 20% maximum allowable tree mitigation paid to the City's tree fund (*i.e.* proposing 55% of the total tree mitigation balance), an alternative tree mitigation plan will need to be approved. The remaining balance requiring mitigation is \$37,300 (*i.e.* 186.5 caliper-inches @\$200.00 per caliper-inch); however, since the applicant is proposing to plant at least one (1) tree on-site, the balance is reduced by one-half ($\frac{1}{2}$) for a total mitigation balance of \$18,650 that will need to be paid to the City's tree fund at time of final plat.

CONFORMANCE WITH THE CITY'S CODES

Subsection 4.05, *Commercial (C) District*, of Article V, *District Development Standards*, of the Unified Development Code (UDC), states that the Commercial (C) District is a district intended to provide commercial land uses such as retail, large shopping centers, and restaurants. Commercial (C) Districts are generally situated in close proximity to an arterial or major collector that is capable of carrying the traffic generated by the land uses in the district. In addition, these areas may require increased water, fire protection, and wastewater and drainage capacity. Since the Commercial (C) District is general in nature, development standards are less stringent as lower intensity districts such as Residential-Office (RO), Neighborhood Services (NS), and General Retail (GR) Districts. In this case, the applicant's proposal is adjacent to County Line Road -- *identified as a Minor Collector on the City's Master Thoroughfare Plan* --, and the office land use is not typically a high-volume water/wastewater user. With regard to the land use, an office complex is permitted by-right in a Commercial (C) District.

According to Subsection 5.02B *Screening from Residential Uses*, of Subsection 5.02, *Landscape Screening*, of Section 5, Landscape Standards, of Article VIII, *Landscape and Fence Standards*, of the Unified Development Code (UDC), a minimum of a ten (10)-foot wide landscape buffer shall be required along the entire length of any non-residential lot that abuts a public right-of-way or residentially zoned or used property that is located directly across a public street. All landscape buffers adjacent to a public right of way shall incorporate ground cover, a built-up berm (*i.e. a minimum height of 30-inches*), and shrubbery along the entire length of the frontage. A minimum of one (1) canopy tree and one (1) accent tree shall be incorporated into the landscape buffer per 50 linear-feet. In this case, the applicant is providing a landscape buffer that varies between ten (10)-feet to 25-feet and this appears to be in conformance with the landscape screening requirements stipulated within the Unified Development Code (UDC).

VARIANCES REQUESTED BY THE APPLICANT

Based on the information submitted by the applicant, staff has identified the following exceptions to the requirements of the Unified Development Code (UDC):

- (1) Building Articulation.
 - (a) Horizontal Articulation. Subsection 4.01, General Commercial District Standards, of Section 4, Commercial District, of Article V, District Development Standards, of the Unified Development Code (UDC) stipulates that the maximum wall length shall not exceed more than three (3) times the wall's height without a recess or projection of an architectural element. In this case the maximum wall length is approximately 66-feet; however, the proposed buildings have walls that are between 70 and 75-feet in length. Since this exceeds the maximum allowable length, a exception to the building articulation standards is required to be approved by the Planning and Zoning Commission pending a recommendation from the Architectural Review Board (ARB).
- (2) Non-Residential District Development Standards.
 - (a) *Parking.* Subsection 7.03, *Non-Residential District Development Standards*, of Section 7, *District Development Standards*, of Article V, *District Development Standards*, of the Unified

Development Code (UDC) stipulates that the minimum front setback is 15-feet for properties located within a Commercial (C) District and that no parking should be located between the front façade and the property line. In this case, the site plan shows one (1) row of parking situated in front of Building 4. Since this does not meet the requirements, a exception to parking standards is required to be approved by the Planning and Zoning Commission.

- (3) Storm Drainage Facilities.
 - (a) *Retaining Walls in Detention Easement.* Section 3, *Storm Drainage Facilities*, of the City's Engineering Standards of Design and Construction stipulates that no retaining walls be located within a detention easement. In this case, the applicant is proposing to incorporate retaining walls within the proposed detention easement. Since this does not meet the requirements stipulated in the Engineering Standards of and Construction, a variance to allow retaining walls in a detention easement is required to be approved by the Planning and Zoning Commission.

Section 9, Exceptions and Variances, of Article XI, Development Applications and Review Procedures, of the Unified Development Code (UDC), gives the Planning and Zoning Commission the ability to grant exceptions to the general standards should the request meet one (1) of the following; [1] where unique or extraordinary conditions exist or [2] where strict adherence to the technical requirements of the Unified Development Code (UDC) would create an undue hardship. When exceptions are being requested, the applicant shall provide two (2) compensatory measures that directly offset each requested exception. As a compensatory measure for the variance to the building articulation standards, the applicant is proposing to provide additional landscaping adjacent to County Line Road. As a second compensatory measure the applicant is proposing to incorporate a masonry wainscot (i.e. utilizing a combination of brick and stone) on the building facades that face the street. As a compensatory measure for the variance to the parking standards, the applicant is proposing to increase a portion of the landscape buffer to 25-feet (*i.e.* increased buffer will be adjacent to the parking spaces). As a second compensatory measure, the applicant is proposing to provide a berm and additional accent trees and shrubs to screen the parking area from Ranch Trail. As a compensatory measure for the variance to allow retaining walls in the detention pond, the applicant is proposing to provide a six (6) foot tall wrought-iron fence and a combination of canopy trees, accent trees, and shrubs adjacent to the eastern property line. Staff should note that the applicant is already required to provide three (3) tiered screening adjacent to the eastern property line, and that this cannot be counted as a compensatory measure.

CONFORMANCE WITH OURHOMETOWN VISION 2040 COMPREHENSIVE PLAN

The Future Land Use Plan adopted with the OurHometown Vision 2040 Comprehensive Plan indicates that the subject property is located in the <u>Southwest Residential District</u> and is situated within an area that is identified as a Transitional Area. According to the district, the Transitional Area is defined as, "...currently transitioning from interim land uses and building types to more permanent structures with conforming land uses. These areas should be given special consideration with regard to requests that further the establishment of uses and structures that will improve the property values of the adjacent properties..." In this case, the applicant is proposing a multi-tenant office facility that is composed of metal buildings. This use and the proposed metal buildings are similar to the existing buildings in the area, and the proposed improvements are similar to other buildings that have been approved along Ranch Trail since this area was annexed by the City in 2004.

ARCHITECTURAL REVIEW BOARD (ARB):

On December 10, 2019, the Architectural Review Board (ARB) reviewed the proposed building elevations and requested that the proposed wainscot be provided on three (3) sides of each of the buildings that face a public street. The applicant has provided staff with a revised plan that indicates which buildings will incorporate a wainscot on three (3) and appears to conform to the request by the Architectural Review Board (ARB).

On December 31, the Architectural Review Board (ARB) was unable to reach a quorum and as a result, the proposed building elevations could not be reviewed. The Architectural Review Board (ARB) will review the proposed building elevations and associated exceptions/variance and will forward a recommendation to the Planning and Zoning Commission at the January 14, 2020 meeting.

CONDITIONS OF APPROVAL

If the Planning and Zoning Commission chooses to recommend approval of the applicant's request, then staff would propose the following conditions of approval:

- (1) All comments provided by the Planning, Engineering, and Fire Department must be addressed prior to the submittal of a building permit;
- (2) Any construction resulting from the approval of this site plan shall conform to the requirements set forth by the Unified Development Code (UDC), the International Building Code (IBC), the Rockwall Municipal Code of Ordinances, city adopted engineering and fire codes and with all other applicable regulatory requirements administered and/or enforced by the state and federal government.

STAFF USE ONLY DEVELOPMENT APPLICATION PLANNING & ZONING CASE NO. City of Rockwall Planning and Zoning Department SIGNED BELOW. DIRECTOR OF PLANNING: 385 S. Goliad Street CITY ENGINEER: Rockwall, Texas 75087 Please check the appropriate box below to indicate the type of development request [SELECT ONLY ONE BOX]: **Zoning Application Fees: Platting Application Fees:**

[] SITE PLANS AND PLATS: By checking this box you acknowledge that due to the passage of HB3167 the City no longer has flexibility with regard to its approval process, and failure to address any of staff's comments by the date provided on the Development Calendar will result in the denial of your case.

2

OWNER/APPLICANT/AGENT INFORMATION [PLEASE PRINT/CHECK THE PRIMARY CONTACT/ORIGINAL SIGNATURES ARE REQUIRED]

Lots [Current]

[] Owner	Milestone Electric, Inc.	[] Applicant	ClayMoore Engineering
Contact Person	Brian Berry	Contact Person	Clay Cristy
Address	2300 Crist Road, Ste. 900	Address	1903 Central Dr. Ste. 406
City, State & Zip	Garland, Texas 75040	City, State & Zip	Bedford, Texas 76021
Phone	469.583.5976	Phone	817.281.0572
E-Mail	bbery@b5leasing.com	E-Mail	clay@claymooreeng.com

NOTARY VERIFICATION [REQUIRED]

[] Master Plat (\$100.00 + \$15.00 Acre) 1

[] Final Plat (\$300.00 + \$20.00 Acre)¹] Replat (\$300.00 + \$20.00 Acre)¹

] Amending or Minor Plat (\$150.00)

[] Site Plan (\$250.00 + \$20.00 Acre)¹

Site Plan Application Fees:

Address

Subdivision

General Location

Current Zoning

Proposed Zoning

Acreage

[] Plat Reinstatement Request (\$100.00)

PROPERTY INFORMATION [PLEASE PRINT]

] Preliminary Plat (\$200.00 + \$15.00 Acre)¹

[X] Amended Site Plan/Elevations/Landscaping Plan (\$100.00)

405 Ranch Trail

Rainbow Acres

C - Commercial

C - Commercial

9.52

ZONING, SITE PLAN AND PLATTING INFORMATION [PLEASE PRINT]

Before me, the undersigned authority, on this day personally appea this application to be true and certified the following:

red	BRIAN	BERRY	
	-		

[Owner] the undersigned, who stated the information on

ID No. 131418465

My Commission Expires

2022

23

"I hereby certify that I am the owner for the purpose of this application; all information submitted herein is true and correct; and the application fee of $\frac{5}{2}$ cover the cost of this application, has been paid to the City of Rockwall on this the 51k day of November , 20 12 . By signing this application fee of $\frac{5}{2}$ and $\frac{5}{2$. to , 20 19 . By signing this application, I agree that the City of Rockwall (i.e. "City") is authorized and permitted to provide information contained within this application to the public. The City is also authorized and permitted to reproduce any copyrighted information submitted in conjunction with this application, if such reproduction is associated or in response to a request J information." Robert Nathan Moore My Commission Expires Given under my hand and seal of office on this the day of 01/23/2022

Owner's Signature

Notary Public in and for the State of Texas

DEVELOPMENT APPLICATION . CITY OF ROCKWALL . 385 SOUTH GOLIAD STREET . ROCKWALL, TX 75087 . [P] (972) 771-7745 . [F] (972) 771-7727

NOTE: THE APPLICATION IS NOT CONSIDERED ACCEPTED BY THE CITY UNTIL THE PLANNING DIRECTOR AND CITY ENGINEER HAVE

] Zoning Change (\$200.00 + \$15.00 Acre) 1

Other Application Fees:

Notes:

Current Use

Proposed Use

[] Tree Removal (\$75.00)

[] Variance Request (\$100.00)

] Specific Use Permit (\$200.00 + \$15.00 Acre) 1

Lot

Undeveloped

Commercial

[] PD Development Plans (\$200.00 + \$15.00 Acre) 1

1: In determining the fee, please use the exact acreage when multiplying by the

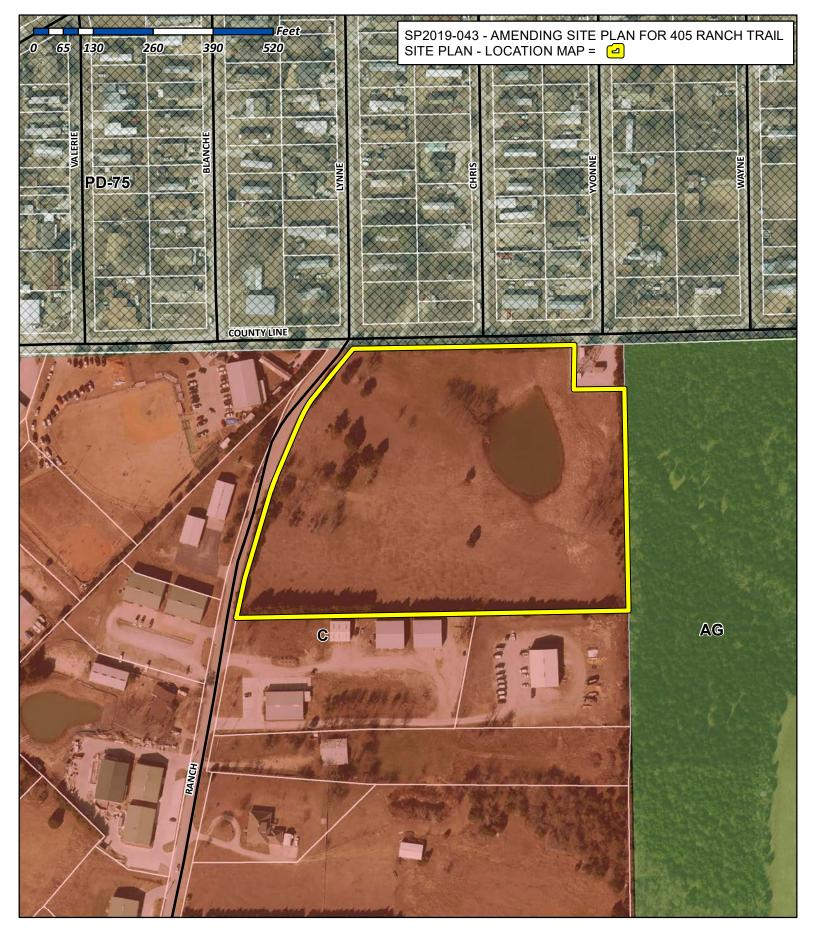
18/19

Lots [Proposed]

Block

1

per acre amount. For requests on less than one acre, round up to one (1) acre.





City of Rockwall Planning & Zoning Department 385 S. Goliad Street

Planning & Zoning Departme 385 S. Goliad Street Rockwall, Texas 75032 (P): (972) 771-7745 (W): www.rockwall.com The City of Rockwall GIS maps are continually under development and therefore subject to change without notice. While we endeavor to provide timely and accurate information, we make no guarantees. The City of Rockwall makes no warranty, express or implied, including warranties of merchantability and fitness for a particular purpose. Use of the information is the sole responsibility of the user.





December 13, 2019

Mr. Korey Brooks City of Rockwall 385 S. Goliad Street Rockwall, TX 75087 Phone: 972.772.6434

Re: Amended Site Plan - SP19-043 Ranch Trail Office Park - Variance Request Letter

Dear Mr. Brooks:

Ranch Trail Office Park have plans to develop a 9.52 acres site located at S. 405 Ranch Trail. The site is platted as Lot 18 & S PT of 19, Rainbow Acres.

VARIANCE REQUEST DETAILS:

The applicant is requesting approval to provide two (2) compensatory for each variance listed below.

Variance #1: Allow the Buildings 1 to 16 as variance to Articulation Standards.

Compensatory Measures;

- Added Stone/Wainscoting to the Façade facing the Right of Way.
- Additional landscaping along County Line Road have been provided for additional screening.

Variance #2: Allow Buildings 1 & 2 to have parking spaces between the building frontage and property lines.

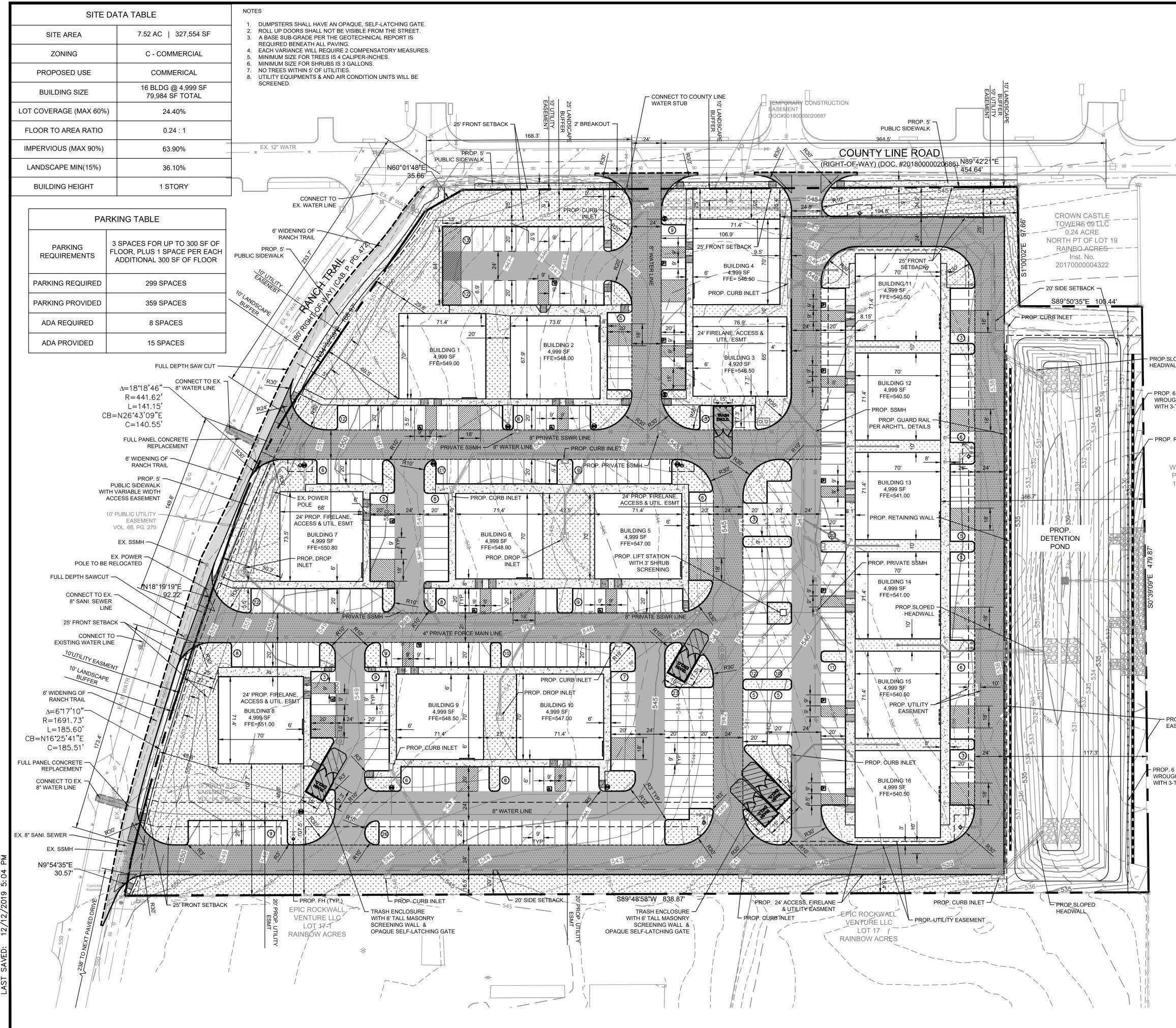
Compensatory Measures;

- Increased portion of Landscape Buffer to 25 feet.
- Increased driveway Visibility triangles to 20'x20'.

Thank you and please call if you have any comments or need additional information.

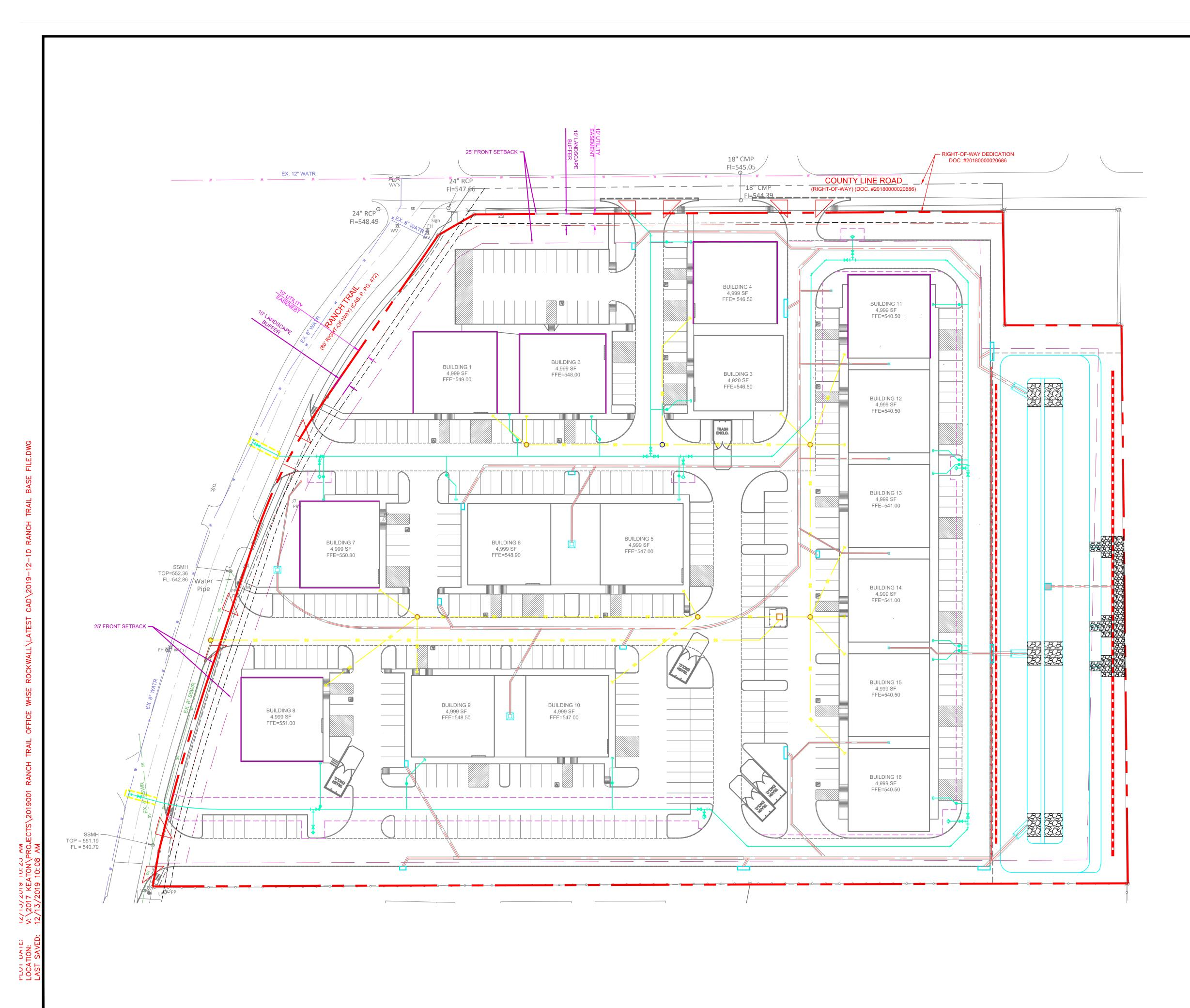
Sincerely,

Clay Cristy, PE

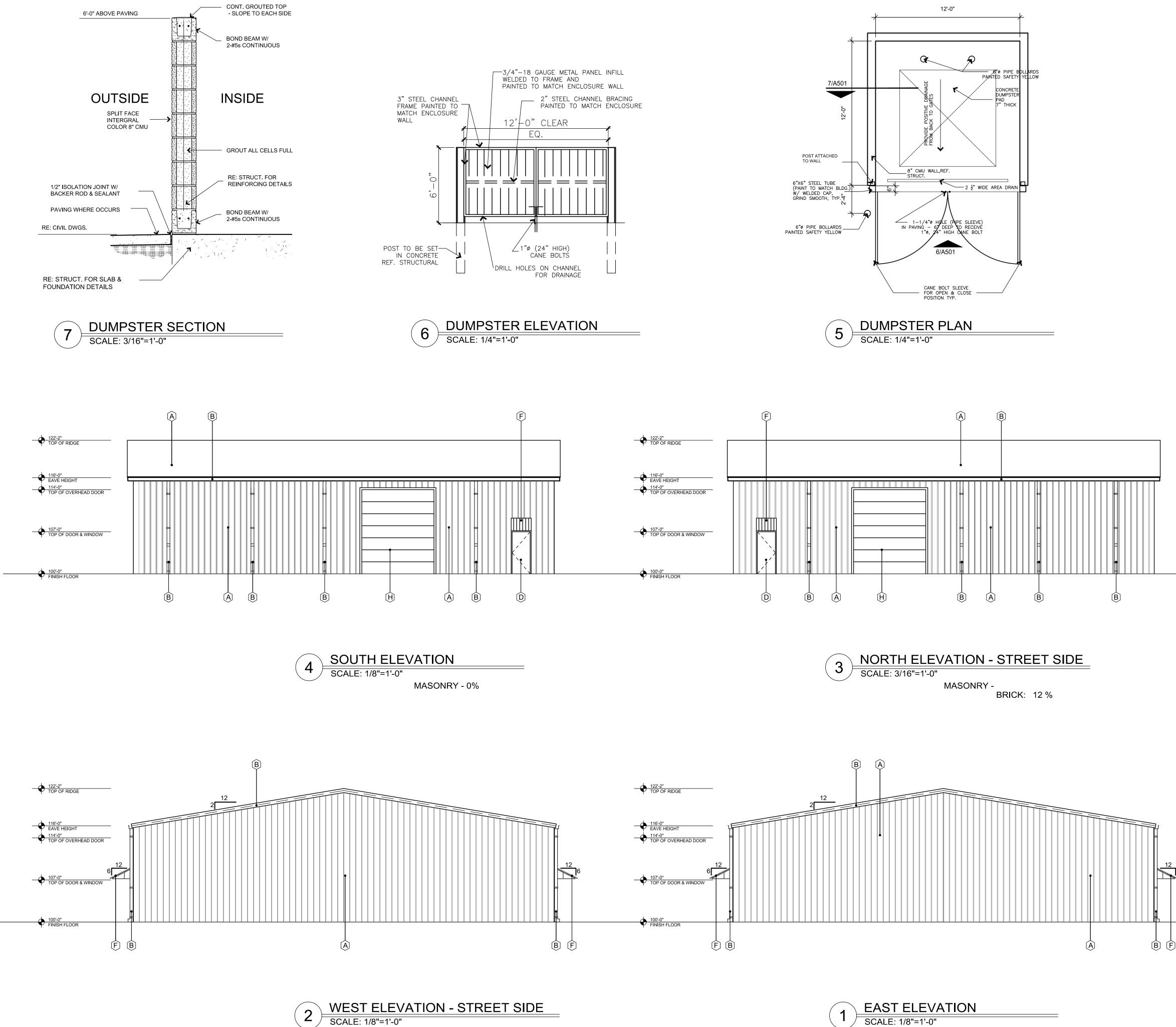


AMAC 80 Å S S C 10KKE /2019 0.IFCT MARK 12/13, Z: \PR TED BY: DATE: TION: PLOTT PLOT

	GRAPHIC SCALE 1 inch = 40 ft.	TEXAS REGISTRATION #14199 Image: State of the state of th
SLOPED /ALL 2. 6 FT. HIGH UGHT IRON FENCE 3-TIER SCREENING 2. RETAINING WALL WALLACE LAND PARTNERS LP 131.39 ACRES	N.T.S. CONSTRUCTION SCHEDULE STANDARD DUTY (5" CONCRETE) HEAVY DUTY (6" CONCRETE) DUMPSTER PAD (7" CONCRETE) DUMPSTER PAD (7" CONCRETE) PROPOSED SIDEWALK CONCRETE PROPOSED RANCH TRAIL EXTENSION (8" CONCRETE) PROPOSED CONCRETE CURB AND GUTTER PROPOSED FIRE LANE LANDSCAPE AREA FULL DEPTH SAWCUT	RANCH TRAIL OFFICE P 405 RANCH TRAIL ROCKWALL, TEXAS 75032
PROPOSED DRAINAGE EASEMENT	(4) PARKING COUNT 100 EXISTING CONTOUR 100 EXISTING CONTOUR 100 PROPOSED CONTOUR VARIANCES REQUEST: 1. 1. ALLOW THE BUILDINGS 1 TO 16 AS VARIANCE TO THE ARTICULATION STANDARDS. 2. ALLOW BUILDINGS 1 & 2 TO HAVE PARKING SPACES BETWEEN THE BUILDING FRONTAGE AND PROPERTY LINES. 3. ALLOW RETAINING WALLS WITHIN THE DETENTION POND AND/OR DRAINAGE EASEMENT.	No. DATE REVISION
. 6 FT. HIGH JGHT IRON FENCE 3-TIER SCREENING	4. ALLOW DRIVEWAY SPACING PROVIDED ALONG COUNTY LINE ROAD. RANCH TRAIL OFFICE PARK 405 RANCH TRAIL ROCKWALL, TX 75087 LEGAL DESCRIPTION AND OR ADDRESS: RAINBOW ACRES, LOT 18 & S PT OF 19, ACRES 9.52	SITE PLAN
	APPLICANT: CLAYMOORE ENGINEERING, INC. 1903 CENTRAL DRIVE, SUITE #406 BEDFORD, TX 76021 PH: 817.281.0572 <u>CASE NUMBER</u> SP2019-043	DESIGN: MKT DRAWN: MKT CHECKED: CLC DATE: 12/13/2019 SHEET SHEET SP-1 File No. 2019-001



	A	TEXAS REGISTRATION #14199
Inch = 40 II. LEGEND • TEXTNG SANTARY SEWER AND MANHOLE • ROPOSED SANTARY SEWER AND MANHOLE • ROPOSED UNDERGROUND LINE AND GLAN OUT • ROPOSED UNDERGROUND COMMUNICATION LINE • ROPOSED UNDERGROUND COMMUNICATION • OUT AND SERVICE CONNECTION • OUT AND SERVICE CONNECTION		#1 PHONE: 817.281.0572
		5 CHEEK SPARGER RD. SUITE #1
	LEGEND	5
	S	
	PROPOSED WATER LINE AND GATE VALVE	
		RK
ALLMANHOLES TO BE RAVEN LINED, OR APPROVED EQUAL, INCLUDING EXISTING MANHOLES THAT ARE BEING CONNECTED TO, CONTRACTOR 10 INSTALL SERVICE CONNECTION, MANHOLE, CLEANOUT, AND SERVICE CONNECTION.	GAS	503
DESIGN: MK CHECKED: CCU DATE: 1102.001 SHEET	SEWER LINE AT EVERY CHANGE IN DIRECTION, MANHOLE,	RANCH TRAIL 405 RAN ROCKWALL,
DESIGN: MK DRAWN: MK CHECKED: CL DATE: 1126/201 SHEET		
DESIGN: MK DRAWN: MK CHECKED: CL DATE: 1126/201 SHEET		
DESIGN: MK DRAWN: MK DRAWN: MK CHECKED: OL DATE: 11/26/201 SHEET		
DESIGN: MK DRAWN: MK CHECKED: CLI DATE: 11/26/201 SHEET		
DRAWN: MK CHECKED: CL DATE: 11/26/201 SHEET		
DRAWN: MK CHECKED: CL DATE: 11/26/201 SHEET		
DRAWN: MK CHECKED: CL DATE: 11/26/201 SHEET		
DRAWN: MK CHECKED: CL DATE: 11/26/201 SHEET		
DRAWN: MK CHECKED: CL DATE: 11/26/201 SHEET		
DRAWN: MK CHECKED: CL DATE: 11/26/201 SHEET		
CHECKED: CL DATE: 11/26/201 SHEET		
		CHECKED: CL0 DATE: 11/26/201
		SHEET



MASONRY -

BRICK: 14 %

MASONRY - 0%

SITE DATA TABLE		
SITE AREA	7.52 AC 327,554 SF	
ZONING	C - COMMERCIAL	
PROPOSED USE	COMMERICAL	
BUILDING SIZE	16 BLDG @ 4,999 SF 79,984 SF TOTAL	
LOT COVERAGE (MAX 60%)	24.40%	
FLOOR TO AREA RATIO	0.24 : 1	
IMPERVIOUS (MAX 90%)	63.90%	
LANDSCAPE MIN(15%)	36.10%	
BUILDING HEIGHT	1 STORY	

PA	PARKING TABLE		
PARKING REQUIREMENTS	3 SPACES FOR UP TO 300 SF OF FLOOR, PLUS 1 SPACE PER EACH ADDITIONAL 300 SF OF FLOOR		
PARKING REQUIRED	299 SPACES		
PARKING PROVIDED	359 SPACES		
ADA REQUIRED	8 SPACES		
ADA PROVIDED	15 SPACES		

EXTERIOR FINISH SCHEDULE

A PREFINISHED METAL WALL PANELS; COLOR: STONE

- B ROOF, PREFINISHED GUTTER, DOWNSPOUTS, AND TRIM; COLOR: BURNISH SLATE
- C ALUM. STOREFRONT SYSTEM COLOR: MED. BRONZE NOT USED
- D EXTERIOR HOLLOW METAL DOOR & FRAME. PAINT; COLOR: MATCH A
- E STONE VENEER COLOR: BLANCO, SIZE, 8"-12" WITH 4" PRECAST CAP
- F PREFINISHED METAL AWNING BY METAL BUILDING CO. COLOR: BURNISH SLATE
- G BRICK VENEER COLOR: ACME, OXFORD PLACE
- H OVERHEAD DOOR -12x14 COLOR: MATCH A

RANCH TRAIL

ROCKWALL, TX 75087 LEGAL DESCRIPTION AND OR ADDRESS:

RAINBOW ACRES, LOT 18 & S PT OF 19, 9.76 ACRES

OWNER

JT Alliance, Inc. 16 Meadowlake Drive Heath, TX 75032

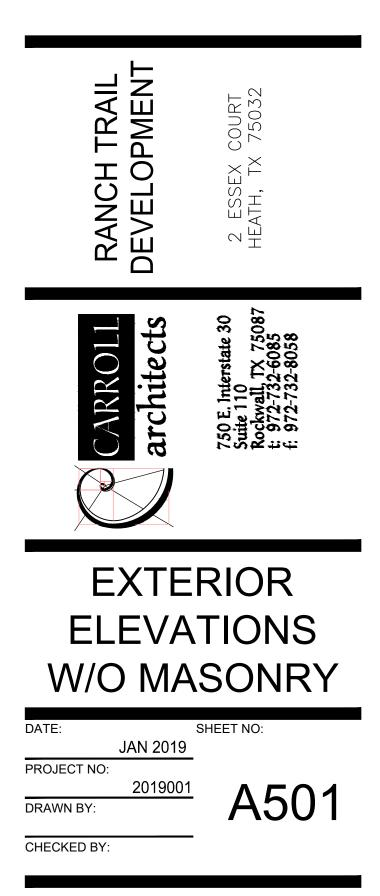
APPLICANT Carroll Architects, INC

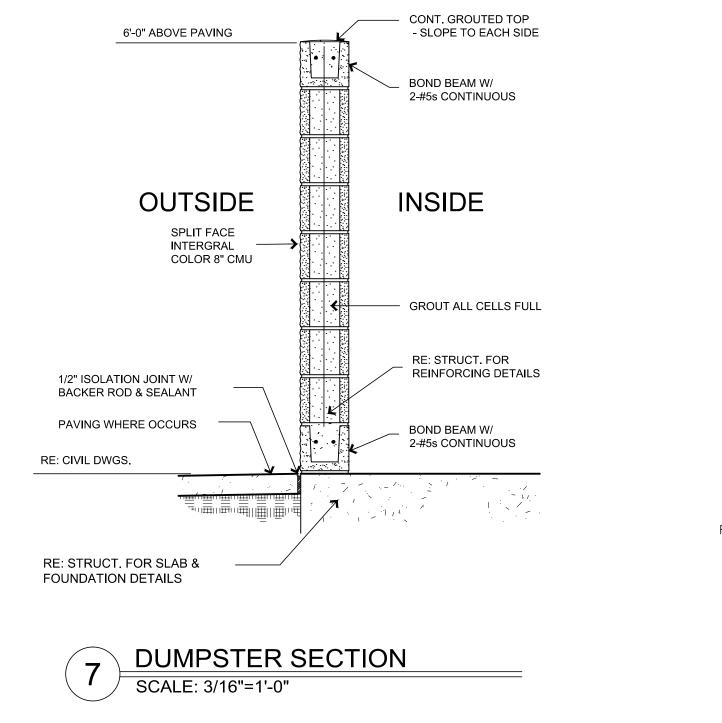
750 E. Interstate 30 #110 Rockwall, TX 75087 Ph: 972-732-6085

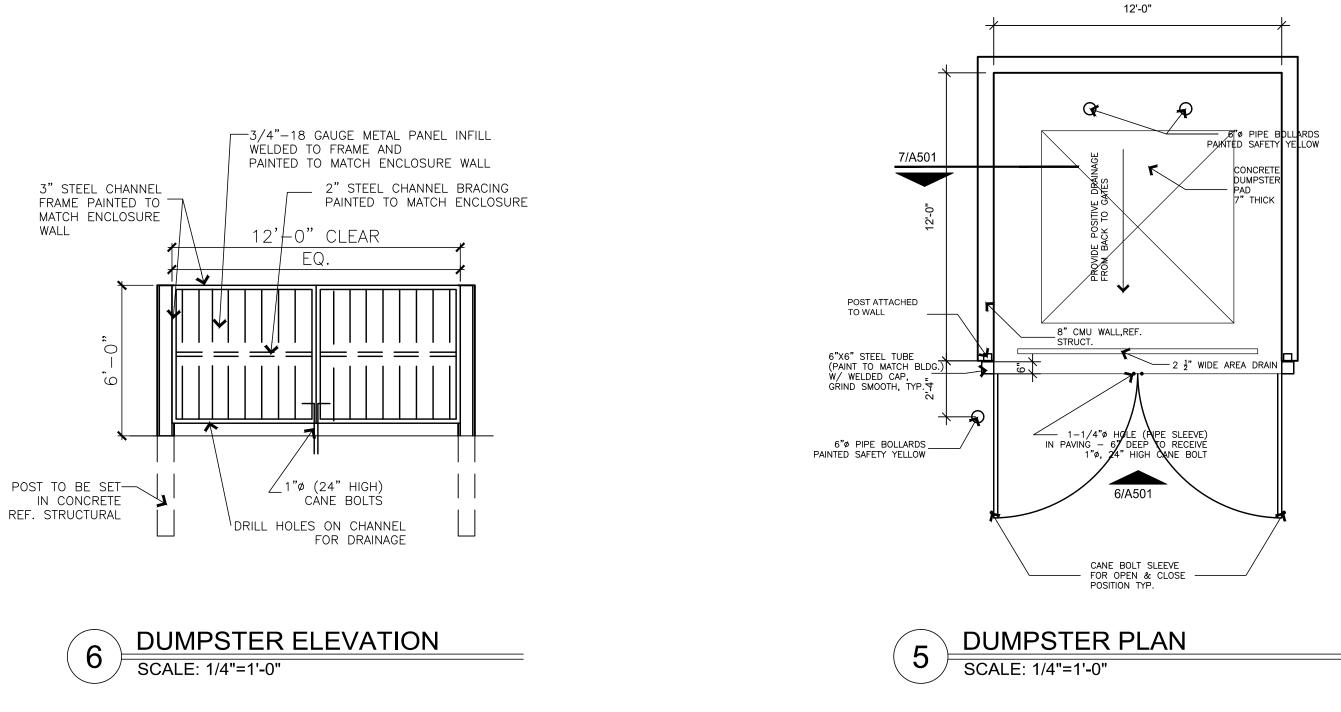
Email: jc@carrollarch.com CASE NUMBER

SP2019-003

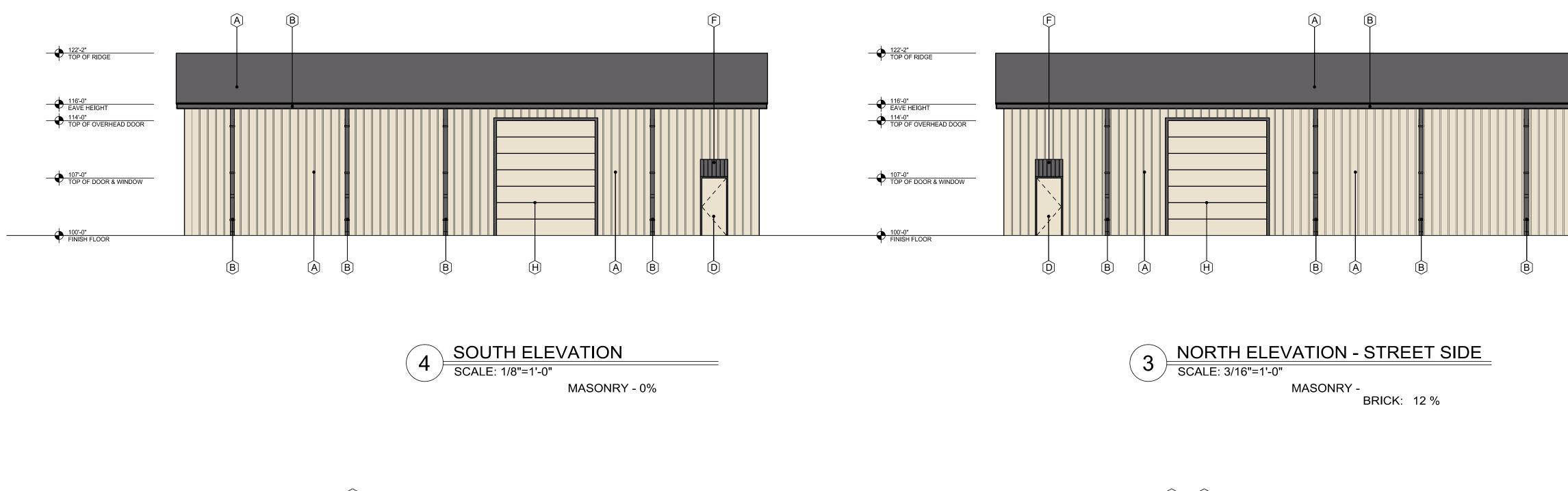




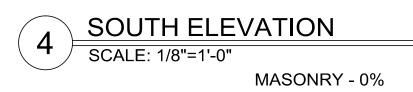


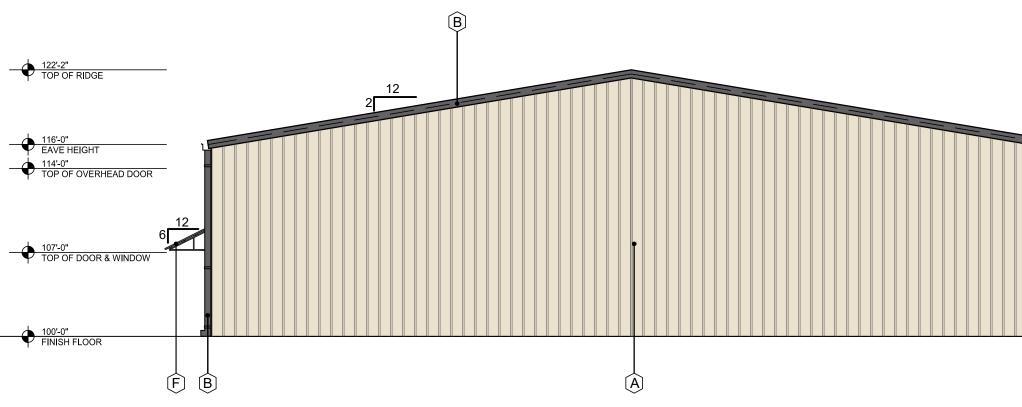




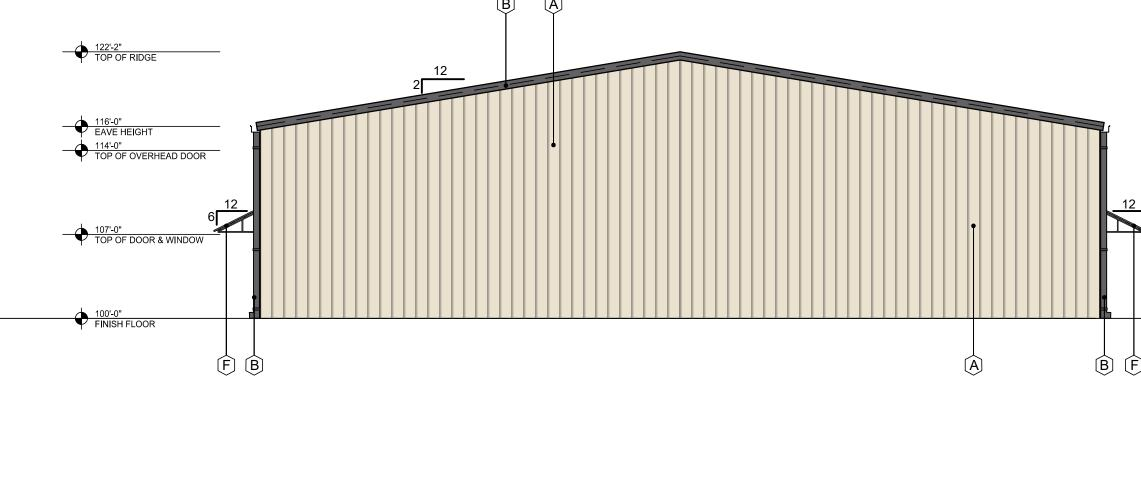


F









1

EAST ELEVATION SCALE: 1/8"=1'-0" MASONRY - 0%

SITE DATA TABLE

SITE AREA	7.52 AC 327,554 SF
ZONING	C - COMMERCIAL
PROPOSED USE	COMMERICAL
BUILDING SIZE	16 BLDG @ 4,999 SF 79,984 SF TOTAL
LOT COVERAGE (MAX 60%)	24.40%
FLOOR TO AREA RATIO	0.24 : 1
IMPERVIOUS (MAX 90%)	63.90%
LANDSCAPE MIN(15%)	36.10%
BUILDING HEIGHT	1 STORY

PARKING TABLE	
PARKING REQUIREMENTS	3 SPACES FOR UP TO 300 SF OF FLOOR, PLUS 1 SPACE PER EACH ADDITIONAL 300 SF OF FLOOR
PARKING REQUIRED	299 SPACES
PARKING PROVIDED	359 SPACES
ADA REQUIRED	8 SPACES
ADA PROVIDED	15 SPACES

EXTERIOR FINISH SCHEDULE

- A PREFINISHED METAL WALL PANELS; COLOR: STONE
- B ROOF, PREFINISHED GUTTER, DOWNSPOUTS,
- AND TRIM; COLOR: BURNISH SLATE
- C ALUM. STOREFRONT SYSTEM COLOR: MED. BRONZE NOT USED
- D EXTERIOR HOLLOW METAL DOOR & FRAME. PAINT; COLOR: MATCH A
- E STONE VENEER COLOR: BLANCO, SIZE, 8"-12" WITH 4" PRECAST CAP
- F PREFINISHED METAL AWNING BY METAL BUILDING CO. COLOR: BURNISH SLATE
- G BRICK VENEER COLOR: ACME, OXFORD PLACE
- OVERHEAD DOOR -12x14 COLOR: MATCH A

RANCH TRAIL

ROCKWALL, TX 75087 LEGAL DESCRIPTION AND OR ADDRESS:

RAINBOW ACRES, LOT 18 & S PT OF 19, 9.76 ACRES

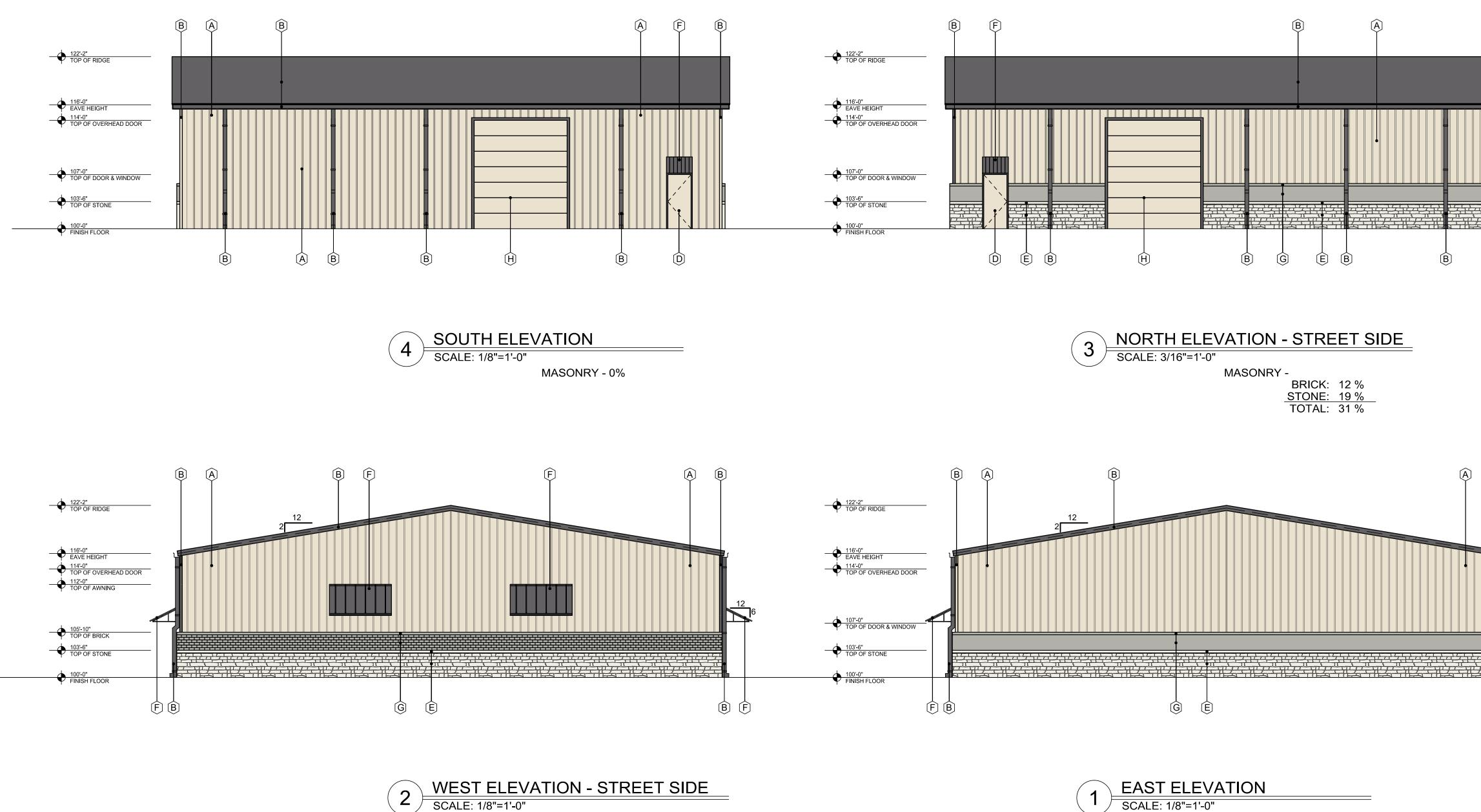
	9.70 ACKES
	OWNER
	JT Alliance, Inc.
6	16 Meadowlake Drive
•	Heath, TX 75032
	APPLICANT
	Carroll Architects, INC
_	750 E. Interstate 30 #110
	Rockwall, TX 75087
	Ph: 972-732-6085 Email: jc@carrollarch.com
	CASE NUMBER
	SP2019-003

ISSUE: OWNER REVIEW: 01-18-2018	CITY SUBMIT: 12-13-2019		
			COPYRIGHT NOTICE: These drawings and specifications are copyrighted and subject to copyright protection as an "architectural work" under sec. 102 of the copyright act, 17 u.S.C. As amended January 2003. The protection includes, without limitation, the overall form, arrangement and composition of spoces, and elements of the design. Under such protection, unauthorized use of these drawings and specifications may result in cessation of construction, building seizure, and/or monetary liability.

PARK 5032 ш **ROCKWALL, TX 75**







WEST ELEVATION - STREET SIDE SCALE: 1/8"=1'-0" 〔2〕 MASONRY -

BRICK: 14 % STONE: 21 % TOTAL: 35 %

MASONRY - 0%

SITE AREA	7.52 AC 327,554 SF		
ZONING	C - COMMERCIAL		
PROPOSED USE	COMMERICAL		
BUILDING SIZE	16 BLDG @ 4,999 SF 79,984 SF TOTAL		
LOT COVERAGE (MAX 60%)	24.40%		
FLOOR TO AREA RATIO	0.24 : 1		
IMPERVIOUS (MAX 90%)	63.90%		
LANDSCAPE MIN(15%)	36.10%		
BUILDING HEIGHT	1 STORY		

PARKING TABLE					
PARKING REQUIREMENTS	3 SPACES FOR UP TO 300 SF OF FLOOR, PLUS 1 SPACE PER EACH ADDITIONAL 300 SF OF FLOOR				
PARKING REQUIRED	299 SPACES				
PARKING PROVIDED	359 SPACES				
ADA REQUIRED	8 SPACES				
ADA PROVIDED	15 SPACES				



- A PREFINISHED METAL WALL PANELS; COLOR: STONE
- B ROOF, PREFINISHED GUTTER, DOWNSPOUTS, AND TRIM; COLOR: BURNISH SLATE
- C ALUM. STOREFRONT SYSTEM COLOR: MED. BRONZE NOT USED
- D EXTERIOR HOLLOW METAL DOOR & FRAME. PAINT; COLOR: MATCH A
- E STONE VENEER COLOR: BLANCO, SIZE, 8"-12" WITH 4" PRECAST CAP

(F)

(B)

12

BF

- F PREFINISHED METAL AWNING BY METAL BUILDING CO. COLOR: BURNISH SLATE
- G BRICK VENEER COLOR: ACME, OXFORD PLACE
- OVERHEAD DOOR -12x14 COLOR: MATCH A

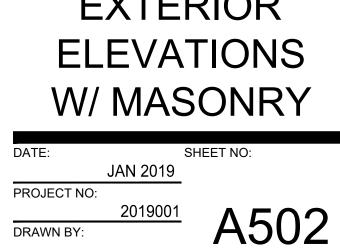
RANCH TRAIL ROCKWALL, TX 75087 LEGAL DESCRIPTION AND OR ADDRESS: **RAINBOW ACRES,** LOT 18 & S PT OF 19, 9.76 ACRES OWNER JT Alliance, Inc. 16 Meadowlake Drive Heath, TX 75032 APPLICANT oll Architacta INC

- I C	Jarroll Architects, INC		
- 7	750 E. Interstate 30 #	110	
F	Rockwall, TX 75087		
F	Ph: 972-732-6085	Email: jc@carrollarch.com	
		CASE NUMBER	
		SP2019-003	

ISSUE: OWNER REVIEW: 01-18-2018	CITY SUBMIT: 12-13-2019							
			COPYRIGHT NOTICE:	These drawings and specifications are copyrighted and subject to copyright protection as an "architectural work" under	sec. 102 of the copyright act, 17 u.S.C. As amended January 2003. The protection	includes, without limitation, the overall form, arrangement and composition of spoces, and elements of the desian.	Under such protection, unauthorized use of these drawings and specifications may	result in cessation of construction, building seizure, and/or monetary liability.

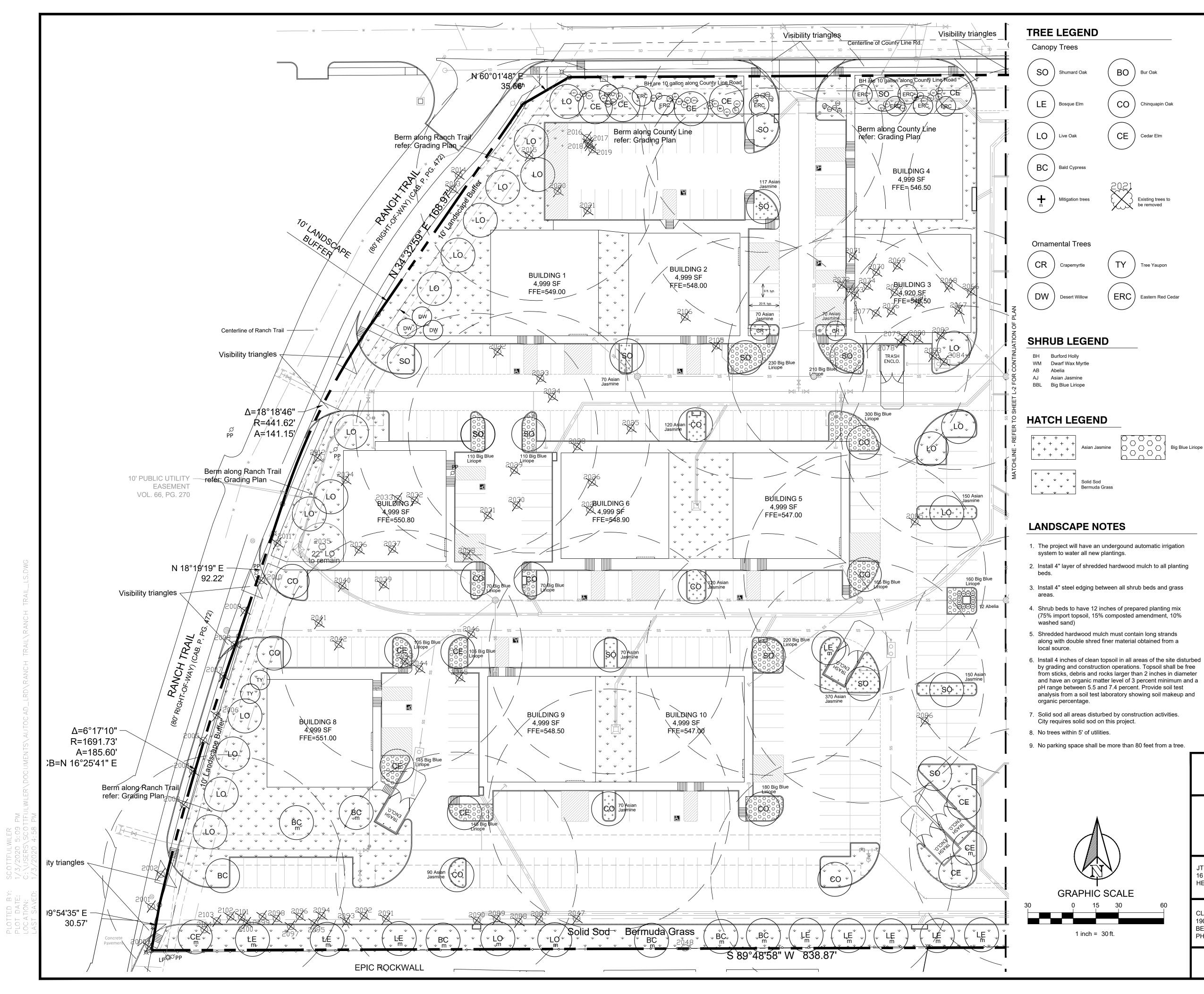
PARK N S 50 OFFICE RANCH TRAIL OF 405 RANCH ROCKWALL, 7





DRAWN BY:

CHECKED BY:





Chinquapin Oak


Cedar Elm











TEXAS REGISTRATION #14199

DDR

АΥ

-

0

 \mathbf{C}

AN

File No.

503

CKWAI

RO

 \sim

ERING

ENGINE

SITE DATA TABLE					
SITE AREA	7.52 AC 327,554 SF				
ZONING	C - COMMERCIAL				
PROPOSED USE	COMMERICAL				
BUILDING SIZE	16 BLDG @ 4,999 SF 79,984 SF TOTAL				
LOT COVERAGE (MAX 60%)	24.40%				
FLOOR TO AREA RATIO	0.24 : 1				
IMPERVIOUS (MAX 90%)	63.90%				
LANDSCAPE MIN(15%)	36.10%				
BUILDING HEIGHT	1 STORY				

PARKING TABLE					
PARKING REQUIREMENTS	3 SPACES FOR UP TO 300 SF OF FLOOR, PLUS 1 SPACE PER EACH ADDITIONAL 300 SF OF FLOOR				
PARKING REQUIRED	299 SPACES				
PARKING PROVIDED	359 SPACES				
ADA REQUIRED	8 SPACES				
ADA PROVIDED	15 SPACES				

SPECIAL NOTE

All R.O.W. to be sodded.

T.C.O.

No trees are to be planted within 5 feet of any utility line.

75 - 80% of all disturbed areasmust have a 1" stand of grass,

not weeds or winter rye, prior to City acceptance or C.O. /



 $O \subset C$

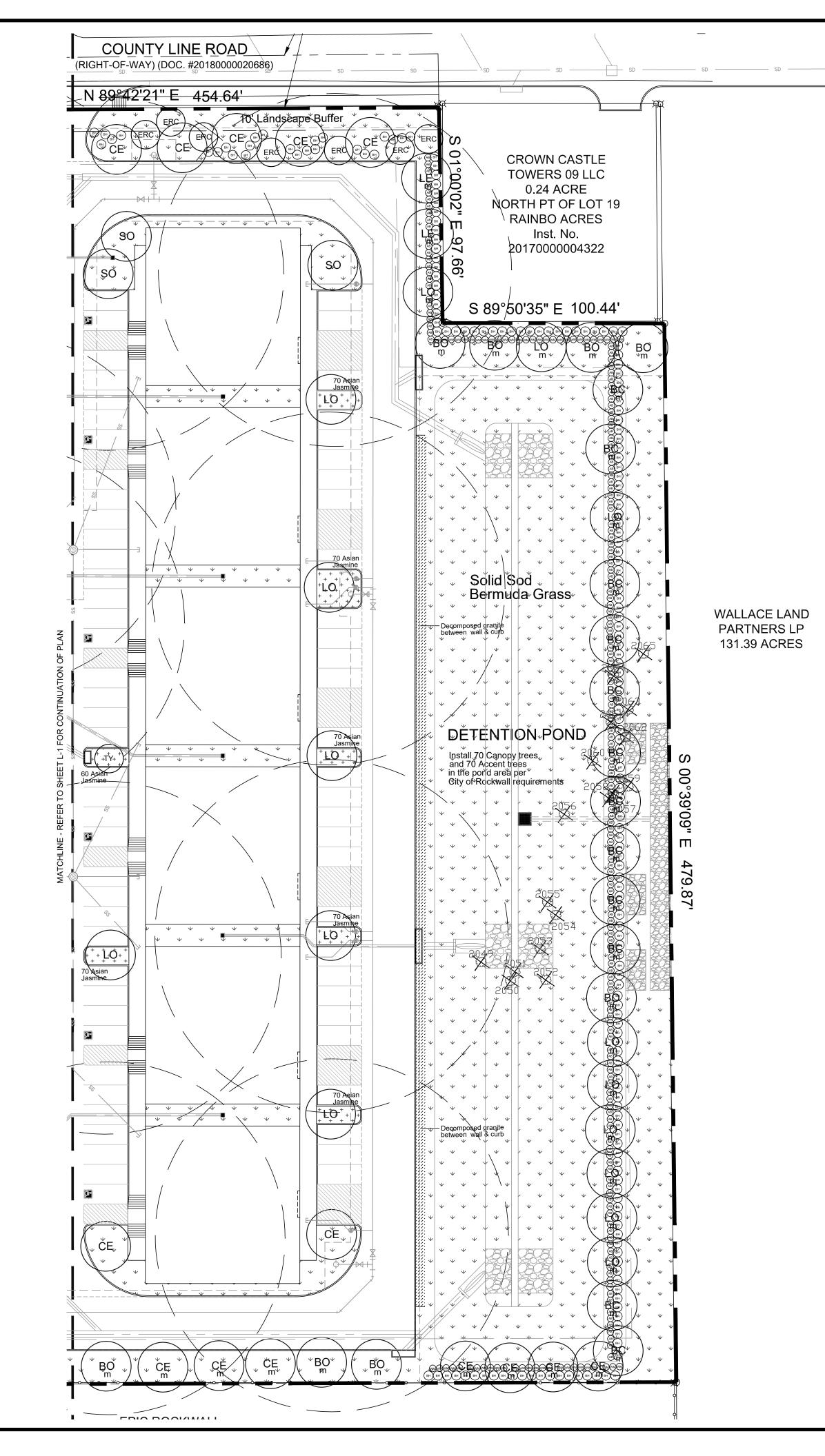
Big Blue Liriope

from sticks, debris and rocks larger than 2 inches in diameter and have an organic matter level of 3 percent minimum and a

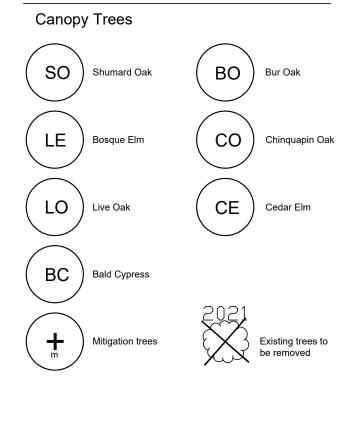
showing soil makeup ar	nd		
struction activities. ct.			
n 80 feet from a tree.			
	RANCH TRAIL OFFICE PARK 405 RANCH TRAIL ROCKWALL, TX 75087		ANDOLAFEI
	LEGAL DESCRIPTION AND OR ADDRESS:		
	RAINBOW ACRES, LOT 18 & S PT OF 19, ACRES 9.52		TAUND
_	<u>OWNER:</u> JT ALLIANCE, INC. 16 MEADOWLAKE DRIVE HEATH, TX 75032		
60	APPLICANT:	DESIGN: DRAWN:	CLC LRR
	CLAYMOORE ENGINEERING, INC.	CHECKED:	CLC
	1903 CENTRAL DRIVE, SUITE #406 BEDFORD, TX 76021	DATE:	01/03/2020
	PH: 817.281.0572	SHE	ET
	CASE NUMBER	— L-	1
	-		

SP2019-043





TREE LEGEND

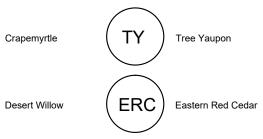


Ornamental Trees

Crapemyrtle

CR

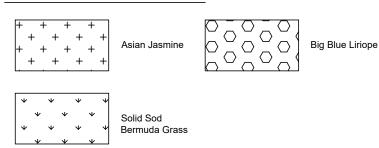
DW



SHRUB LEGEND

- BH Burford Holly WM Dwarf Wax Myrtle
- AB Abelia
- AJ Asian Jasmine BBL Big Blue Liriope

HATCH LEGEND



LANDSCAPE NOTES

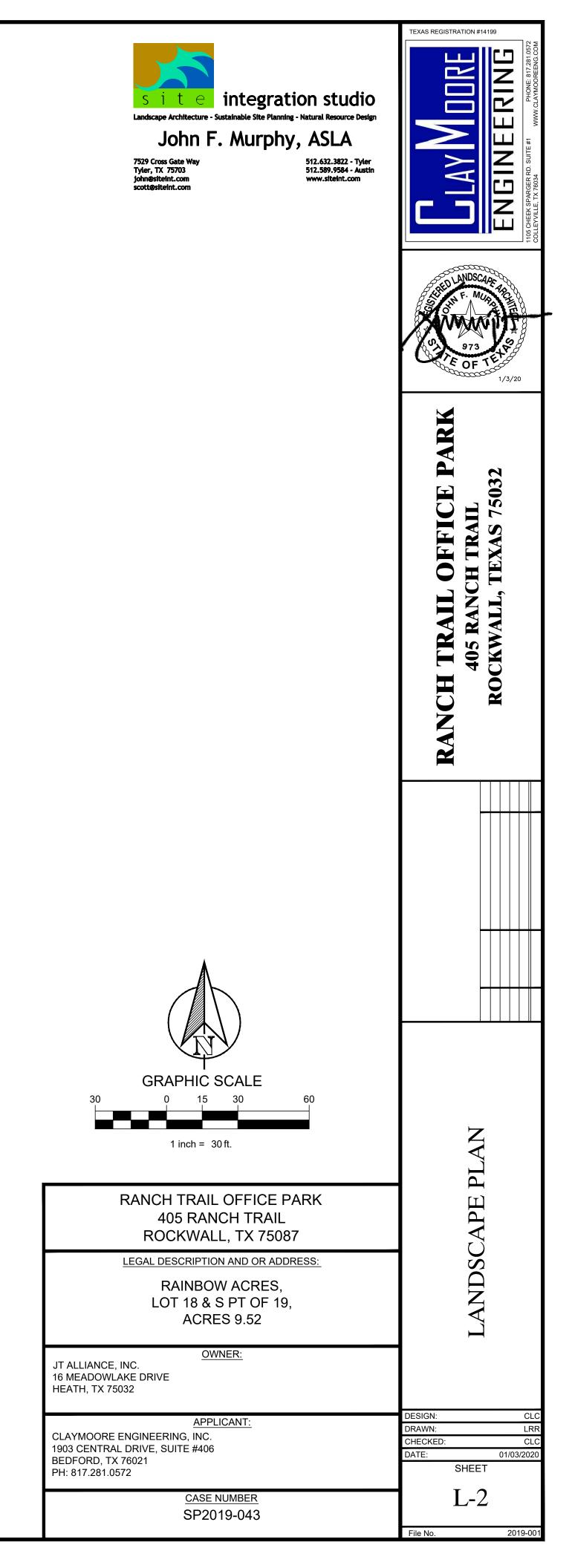
- 1. The project will have an undergound automatic irrigation system to water all new plantings.
- 2. Install 4" layer of shredded hardwood mulch to all planting beds
- 3. Install 4" steel edging between all shrub beds and grass areas.
- 4. Shrub beds to have 12 inches of prepared planting mix (75% import topsoil, 15% composted amendment, 10% washed sand)
- 5. Shredded hardwood mulch must contain long strands along with double shred finer material obtained from a local source.
- 6. Install 4 inches of clean topsoil in all areas of the site disturbed by grading and construction operations. Topsoil shall be free from sticks, debris and rocks larger than 2 inches in diameter and have an organic matter level of 3 percent minimum and a pH range between 5.5 and 7.4 percent. Provide soil test analysis from a soil test laboratory showing soil makeup and organic percentage.
- 7. Solid sod all areas disturbed by construction activities. City requires solid sod on this project.
- 8. No trees within 5' of utilities.
- 9. No parking space shall be more than 80 feet from a tree.

SPECIAL NOTE

No trees are to be planted within 5 feet of any utility line.

All R.O.W. to be sodded.


75 - 80% of all disturbed areasmust have a 1" stand of grass, not weeds or winter rye, prior to City acceptance or C.O. / T.C.O.

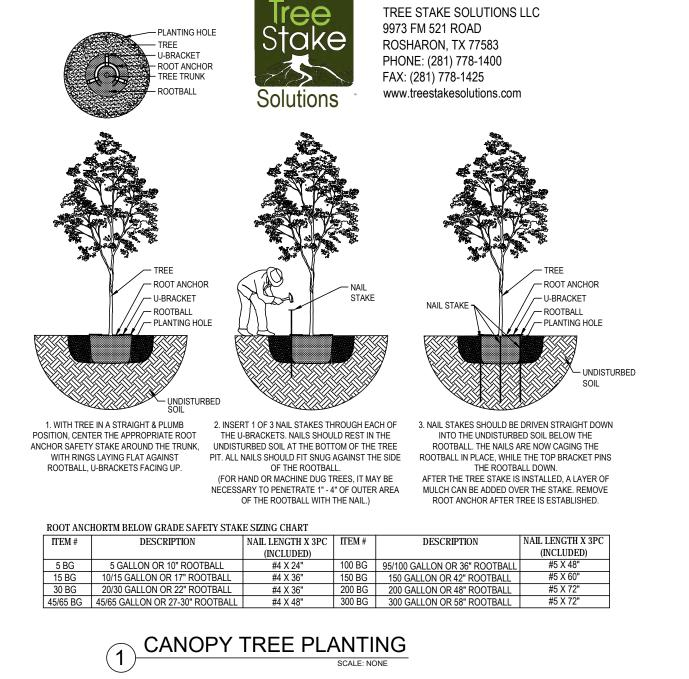


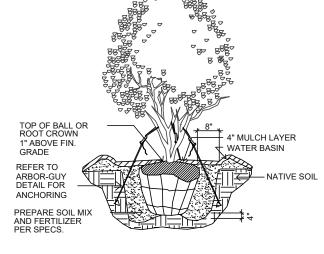
PLANT LIST

ANOP	Y TREE	S		
11	LE	Lacebark Elm	Ulmus parviflora	4" cal. B&B 14' ht. 7' spread
29	LO	Live Oak	Quercus virginiana	4" cal. B&B 14' ht. 7' spread
12	CO	Chinquapin Oak	Quercus muhlenbergia	4" cal. B&B 14' ht. 7' spread
27	CE	Cedar Elm	Ulmus crassifolia	4" cal. B&B 14' ht. 7' spread
18	BC	Bald Cypress	Taxodium distichum	4" cal. B&B 14' ht. 7' spread
17	SO	Shumard Oak	Quercus shumardii	4" cal. B&B 14' ht. 7' spread
8	BO	Bur Oak	Quercus macrocarpa	4" cal. B&B 14' ht. 7' spread
RNAM	ENTAL	TREES		
2	ΤY	Tree Yaupon	llex vomitoria	30 gal. 8' ht. multi-trunk female
2	CR	Crapemyrtle	Lagerstroemia indica 'Tuscarora'	30 gal. 8' ht. 3 trunk 2 1/2" cal. min.
3	DW	Desert Willow	Chilopsis linearis 'Timeless Beauty'	30 gal. 6' ht. 2 1/2" cal. min.
16	ERC	Eastern Red Cedar	Juniperus virginiana	30 gal. 6' ht. 2 1/2" cal. min.
HRUB	S & GR	OUNDCOVERS		
59	BH	Burford Holly	llex cornuta burfordii	10 gal. as shown
128	BH	Burford Holly	llex cornuta burfordii	5 gal. 48" oc
63	WM	Dwarf Wax Myrtle	Myrica pusilla	5 gal. 36" oc
177	AB	Abelia	Abelia grandiflora	5 gal. 36" oc
2,017	AJ	Asian Jasmine	Trachelospermum asiaticum	1 gal. 18" oc
	BBL	Big Blue Liriope	Liriope muscari 'Big Blue'	1 gal. 18" oc

See note on L-2 for additional tree planting in Detention Pond







2 MULTI-TRUNK PLANTING SCALE: NONE

Street Ranc Cour

Parkin Parki 1 t

City of Rockwall, Texas LANDSCAPE CALCULATIONS

Total Lot Area	327,554 SF	Required	Provided
Landscape Area 15%		49,133 SF	118,246 SF (36.10%)
Street Buffer Trees	1 Shade tree 3" cal. per 50 LF of frontage	Required	Provided
	per 50 Er of frontage		
Ranch Trail	618.51 LF	13	13
County Line Road	454.64 LF	10	11
Parking Lot Landsca	ре	Required	Provided
Parking Spaces 1 tree per 10 space	374 s	38	47
Tree Mitigation			

Primary tree inches removed - 38.5" Secondary tree inches removed - 586" / 2 = 293"

	38.5"
	+ 293"
Total mitigation required =	331.5"

New proposed inches = 468"

Diseased trees, ROW trees, preserved trees, and secondary trees under 11" not included in mitigation total

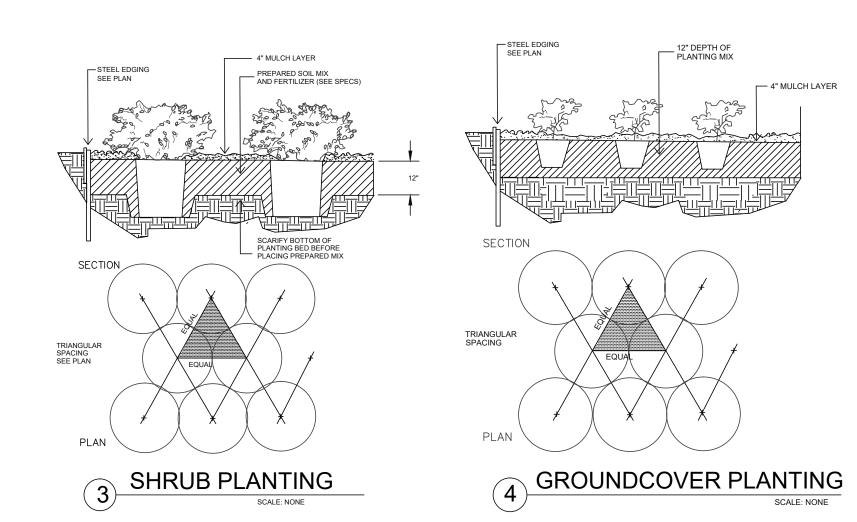
EXISTING TREE LIST

I	NL	C: L	T
	Number	Size 8" 8"	Type
ROW	2000		Hackberry
ROW	2001	13"	Cedar
ROW	2002	7" 10" 10"	Cedar
ROW	2003	16"	Cedar
ROW	2004	17"	Cedar
ROW	2005	15"	Cedar
ROW	2006	12"	Cedar
ROW	2007	16"	Cedar
ROW	2008	26"	Cedar
ROW	2009	10" 13" 18"	Cedar
ROW	2010	10"	Cedar
	2011	8"	Oak
	2012	12"	Hackberry
ROW	2013	10"	Cedar
ROW	2014	14" 20"	Cedar
	2015	15" 14"	Cedar-Hackberry
	2016	10"	Hackberry
	2017	10"	Hackberry
	2017	10"	Hackberry
	2019	10"	Hackberry
	2020	7" 10"	Hackberry
	2020	13"	Cedar
·	2021	22"	Cedar
	2022	12" 16"	Cedar
		12 10	
	2024		Cedar
	2025	15"	Cedar
	2026	12"	Hackberry
D	2027	12"	Hackberry
	2028	11"	Cedar
_	2029	22"	Hackberry
D	2030	27"	Cedar
	2031	8"	Hackberry
D	2032	10"	Hackberry
D	2033	16"	Hackberry
	2034	8"	Hackberry
*	2035	22"	Live Oak
D	2036	23"	Mulberry
D	2037	17"	Mulberry
D	2038	32"	Mulberry
D	2039	17"	Mulberry
D	2040	15"	Mulberry
	2041	18"	Oak
	2042	8"	Cedar
	2043	14"	Mulberry
	2044	12"	Hackberry
	2045	8" 10" 10"	Hackberry
	2046	10"	Hackberry
	2047	16"	Cedar
*	2048	12"	Cedar
	2049	10"	Hackberry
	2050	10"	Hackberry
	2050	10" 10"	Hackberry
	2051	10 10	Hackberry
	2052	8"	Hackberry
	2000	5	наскостту
		EASED TREE	-

Number	Size
2054	8"
2054	10" 17"
	7" 9"
2056	
2057	11"
2058	8"
2059	8"
2060	8"
2061	7"
2062	8"
2063	8"
2064	10"
2065	8"
2066	16"
2067	8" 8" 10"
2068	16"
2069	8" 8"
2005	15"
2070	10" 12"
	10 12
2072	
2073	7" 9"
2074	13"
2075	13"
2076	11"
2077	11"
2078	9"
2079	9"
2080	12"
2081	9"
2082	13"
2083	8"
2084	13"
2085	11"
2086	13"
2087	10"
2088	10"
2089	10"
2090	10"
2091	8"
2092	12"
2093	8" 12"
2094	8"
2095	10"
2096	10"
2097	10"
2098	10
	12
2099	8"
2100	-
2101	10"
2102	10"
	8"
2103	4 - "
2103 2104	15"
2103 2104 2105	10"
2103 2104	

D = DISEASED TREE ROW = TREE IN RIGHT OF WAY

***** = PRESERVED TREE



Type Hackberry Hackberry Ash Hackberry Hackberry Hackberry Hackberry Hackberry Hackberry Hackberry Hackberry Hackberry Hackberry Hackberry Hackberry Hackberry Hackberry Hackberry	<text><section-header><section-header><section-header><text><text><text></text></text></text></section-header></section-header></section-header></text>	<page-header></page-header>
Hackberry Hackberry Hackberry Hackberry Hackberry Hackberry Hackberry Hackberry Hackberry Hackberry Hackberry Cedar Cedar Cedar Cedar Cedar Cedar Cedar		RANCH TRAIL OFFICE PARK 405 RANCH TRAIL ROCKWALL, TEXAS 75032
Cedar Cedar Cedar Cedar Cedar Cedar Cedar Cedar Cedar Cedar Cedar Hackberry Hackberry		
	RANCH TRAIL OFFICE PARK 405 RANCH TRAIL ROCKWALL, TX 75087 LEGAL DESCRIPTION AND OR ADDRESS: RAINBOW ACRES, LOT 18 & S PT OF 19, ACRES 9.52 DWNER: JT ALLIANCE, INC. 16 MEADOWLAKE DRIVE HEATH, TX 75032	LANDSCAPE DETAILS
	APPLICANT: CLAYMOORE ENGINEERING, INC. 1903 CENTRAL DRIVE, SUITE #406 BEDFORD, TX 76021 PH: 817.281.0572 <u>CASE NUMBER</u> SP2019-043	DESIGN: CLC DRAWN: LRR CHECKED: CLC DATE: 01/03/2020 SHEET L-3





Model WWH

しこく

LIFT STATIONS

ParkUSA[®]'s PumpTrooper[®], submersible pump lift station, is a reliable and cost-effective solution to prevent flooding by receiving and moving stormwater and/or sanitary wastewater to designated locations. Generally, a lift station is used to temporally transfer liquid that cannot flow by gravity on its own. This centrifugal pump system is powered by a close-coupled electric motor. The pumps operate quietly and are cooled by the moving liquid to maximize their lifespan.

Most pump stations are designed for multiple pump installations. The duplex system is the most common where the two pumps alternate in operation to equalize the wear of the pumps and to keep the wet well from solids build-up. The multiple pump system offers continued operation in the case of a pump failure, removal for servicing, and also provides extra capacity in times of extraordinary loading.

FEATURES

- Precast concrete or fiberglass models available
- Various pump types available
- Pedestrian or traffic rated
- Remote maintenance alarm available
- Interior liners available
- Meets all building codes







OEM Brands:

PLAGE ADS Myers

Edition 2018 FLY-LS-PT





HOW IT WORKS

Sanitary wastewater or storm water enters the wet-well basin through the inlet pipe. An electric liquid level control system monitors the water level and engages the pump(s) at predetermined levels. The pumps then transfer the liquid up and out of the wet-well basin into the sanitary or storm sewer system.

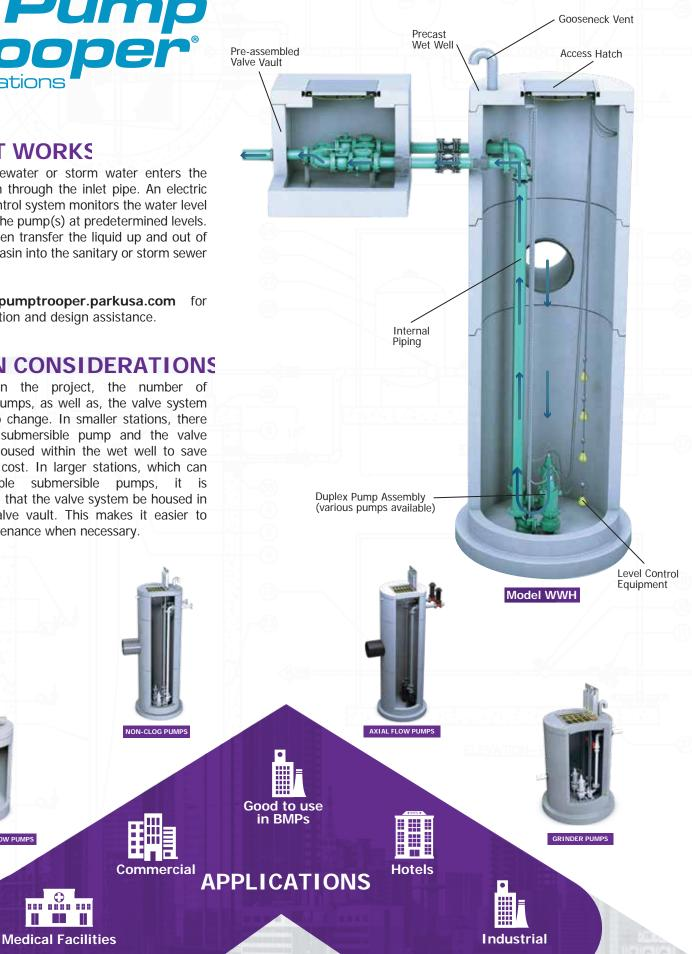
Visit www.pumptrooper.parkusa.com for more information and design assistance.

DESIGN CONSIDERATIONS

Depending on the project, the number of submersible pumps, as well as, the valve system are subject to change. In smaller stations, there can be one submersible pump and the valve assembly is housed within the wet well to save infrastructure cost. In larger stations, which can house multiple submersible pumps, it is recommended that the valve system be housed in a separate valve vault. This makes it easier to conduct maintenance when necessary.

VERTICAL TURBINE FLOW PUMPS

....





CITY OF ROCKWALL

PLANNING AND ZONING COMMISSION CASE MEMO

PLANNING AND ZONING DEPARTMENT 385 S. GOLIAD STREET • ROCKWALL, TX 75087 PHONE: (972) 771-7745 • EMAIL: PLANNING@ROCKWALL.COM

TO:	Planning and Zoning Commission
DATE:	January 14, 2020
APPLICANT:	Steven Reyes; Ramsay and Reyes Architecture, LLC
CASE NUMBER:	SP2019-044; Site Plan for 409 W. Washington Street

SUMMARY

Discuss and consider a request by Steven Reyes of Ramsay & Reyes, LLC on behalf of Jimmy McClintock of LMGC, LLC for the approval of a site plan for an office building on a 0.739-acre tract of land identified as a portion of Lot 14 of the Lowe & Allen Addition [0.4590-acres] and Lot 2-R, Block A, Washington Place Addition [0.28-acres], City of Rockwall, Rockwall County, Texas, zoned Downtown (DT) District, situated within the SH-66 Overlay (SH-66 OV) District, addressed as 409 W. Washington Street, and take any action necessary.

BACKGROUND

The subject property was annexed prior to 1959, is zoned Downtown (DT) District, is situated within the SH-66 Overlay (SH-66 OV) District, and is considered to be a part of one of the original areas of the City of Rockwall. On May 26, 2017, a building permit was issued [*BLD2017-1600*] for to allow the demolition of a single-family home on the subject property. Subsequently, in 2018, a building permit was issued [*BLD2018-0900*] to allow the demolition of a carport, a garage, and a barn on the subject property. Since that time, the property has remained vacant.

PURPOSE

The applicant has submitted a request for approval of a site plan for an office building on the subject property. The proposed office building will be approximately 16,502 SF, will be clad with brick, and will utilize a flat roof system, which is typical of the existing buildings within the Downtown (DT) District. The proposed building is designed to give the appearance of two (2) attached buildings with one (1) building being two (2) stories in height and the other building being three (3) stories in height.

ADJACENT LAND USES AND ACCESS

The subject property is located at 409 W. Washington Street. The land uses adjacent to the subject property are as follows:

- <u>North</u>: Directly north of the property is W. Washington Street, which is identified as a *P3U* (*principle arterial, three [3]-lane, undivided roadway*) on the City's Master Thoroughfare Plan. Following this, there is a vacant tract of land and W. Rusk Street, which is identified as a *P3U* (*principle arterial, three [3]-lane, undivided roadway*) on the City's Master Thoroughfare Plan. Beyond this, there are several single-family homes. These areas are zoned Downtown (DT) and Single-Family 7 (SF-7) District.
- <u>South</u>: Directly south of the subject property, there is a cemetery that is owned by the City of Rockwall. Following this, there are two (2) single-family residential subdivisions (*i.e. Stonebridge Meadows, Phases 4, 3, & 2; and Ridgeview Subdivisions*) and a condominium complex (*i.e.*

Bent Tree Condominiums). These areas are zoned Cemetery (CEM), Single-Family 7 (SF-7) and Multi-Family 14 (MF-14) Districts.

- *East*: Directly east of the subject property, there is a vacant tract of land, a real estate office (*i.e. Gold Key Realty*), and a daycare facility (*i.e. Marigold Learning Academy*). Following this, there several vacant tracts of land, a city-owed parking lot, and N. Goliad Street, which is identified as a *P3U* (*principle arterial, three [3]-lane, undivided roadway*) on the City's Master Thoroughfare Plan.
- <u>West</u>: Directly west of the subject property, there is a single-family home and a City-owned cemetery. Following this, there is a daycare facility (*i.e. Children's Park Day Care*), a vacant tract of land, an office building, and a veterinary hospital (*i.e. Avery Veterinary Clinic*). Beyond this, there is a retail store with gasoline sales (*i.e. Shell*), a single-family residential subdivision (*i.e. Stonebridge Meadows, Phases 4 & 5*) and S. Lakeshore Drive, which is identified as a minor collector on the City's Master Thoroughfare Plan. These areas are zoned Downtown (DT), Cemetery (CEM), General Retail (GR), Single-Family 7 (SF-7), and Single-Family 10 (SF-10) Districts.

DENSITY AND DIMENSIONAL REQUIREMENTS

According to Section 1, *Land Use Schedule*, of Article IV, *Permissible Uses*, of the Unified Development Code (UDC) the proposed office building is permitted by-right in the Downtown (DT) District. With the exception of the minor waivers being requested, the submitted site plan, landscape plan, treescape plan, photometric plan, and building elevations generally conform to the technical requirements contained within the UDC for a property located within the Downtown (DT) District. A summary of the density and dimensional requirements for the subject property are as follows:

Ordinance Provisions	Zoning District Standards	Conformance to the Standards
Building Height	Min. 2 Stories Max. 4 Stories	X=2 Stories and 3 Stories; In Conformance
Minimum Front Yard Setback	24-Feet	X=24-Feet; In Conformance
Pedestrian Walkway Width	10-Feet	X=10-Feet; In Conformance
Minimum Masonry Requirement	100%	X=100%; In Conformance
Minimum Number of Parking Spaces	55 Spaces	X=55 Spaces; In Conformance

TREESCAPE PLAN

The applicant has indicated that there are no protected trees requiring mitigation on the subject property.

CONFORMANCE WITH THE CITY'S CODES

The proposed office building conforms to the requirements stipulated in Subsection 4.07, *Downtown (DT) District*, of Section 4, *Commercial Districts*, of Article V, *District Development Standards*, of the Unified Development Code (UDC) as follows:

- (1) <u>Function/Land Use.</u> Retail, personal service, residential, and office uses shall be allowed throughout the district. In this case, the proposed use is an office building and conforms to this requirement.
- (2) <u>Block Face.</u> Building walls should be continuous along block faces to create a strong edge to the street an contribute to creating and attractive and active pedestrian environment. In this case, the building utilizes a design that gives the appearance of two (2) buildings with a continuous block face. The building will also utilize contrasting brick patterns/colors to give the appearance of two (2) attached buildings.

- (3) <u>Building Form.</u> Buildings shall be designed and constructed in a tri-partite architecture to that they have a distinct base, middle, and top. The proposed building elevations appear to conform to this requirement.
- (4) <u>External Façade Materials.</u> Ground floor exterior walls, excluding windows and doors, shall be constructed of 100% brick, natural or cast stone. The applicant is proposing to utilize 100% brick.
- (5) <u>Color.</u> The dominant color of all buildings shall be muted shades of warm grey, red, green, beige, or brown. Black, gold, and stark white shall not be used except as an accent color. The submitted building elevations indicate that the brick will be brown.
- (6) <u>Non-residential at Grade.</u> The ground floor entry must be located at the approximate elevation of the adjacent sidewalk. All of the proposed entryways conform to this requirement.

VARIANCES/EXCEPTIONS REQUESTED BY THE APPLICANT

Based on the information submitted by the applicant, staff has identified the following exception to the requirements of the Unified Development Code (UDC):

- (1) Building Standards
 - (a) Architectural Features. According to Subsection 4.07, Downtown (DT) District, of Section 4, Commercial Districts, of Article V, District Development Standards, of the Unified Development Code (UDC), each building and separate lease space at grade along the street edge shall have a functioning primary entry from the sidewalk. Such entries must be inset from the front building plane by at least five (5)-feet. Secondary entries may be set back as little as three (3)-feet. Functioning entries must be located no greater than 30-feet apart. The applicant is providing two (2) primary entries adjacent to W. Washington street; however, the entryways are not recessed five (5) feet behind the building plane. Alternatively, the applicant has provided a stoop with a canopy at the entryway located closest to the eastern property line and a canopy at the entryway closest to the western properly line. Additionally, the distance between the two (2) entries is greater than 30-feet (i.e. approximately 60-feet). Since this does not meet the requirements stipulated in the Unified Development Code (UDC), approval of a minor waiver is required. The Unified Development Code gives staff the ability to approve minor waivers administratively; however, staff felt it necessary to allow the Architectural Review Board (ARB) and the Planning and Zoning Commission to review the request and determine if approval of a minor waiver is necessitated.

CONFORMANCE WITH OURHOMETOWN VISION 2040 COMPREHENSIVE PLAN

The Future Land Use Plan adopted with the OurHometown Vision 2040 Comprehensive Plan, indicates that the subject property is located within the Downtown District and is designated for *Downtown (DT)* land uses. The Downtown District is considered to be the cultural heart of the community and embodies the small-town atmosphere that is characteristic of the City of Rockwall. Being the original town area, this district is significantly developed and contains the City's oldest residential and commercial buildings. It is expected that the Downtown District will continue to prosper through investments in appropriate infill development and adaptive reuse of existing structures. New development in this area should be held to a higher level of scrutiny than other areas of the City to ensure that the district retains its small-town character. The Downtown (DT) land use designation should include a combination of land uses that are complementary to the existing development pattern and are intended to add the attractive, pedestrianoriented environment of Rockwall's historic downtown. In addition, this area is the historic core of the City and should continue to be a symbol of community life in Rockwall. Primary land uses include office, retail restaurant, and residential land uses while secondary land uses include institutional and civic land uses. In this case, the proposed office building is considered to be a primary use within the Downtown District and appears to be in conformance with the policies and goals contained in the Comprehensive Plan.

ARCHITECTURAL REVIEW BOARD (ARB):

On November 26, 2019, the Architectural Review Board (ARB) reviewed the proposed building elevations and requested that the applicant provide additional windows for balance, to provide primary entryways adjacent to W. Washington Street, to increase the smaller building to two (2) stories, to raise the parapet on the rear of the building, and to provide an updated rendering. The applicant has provided revised plans that appear to generally conform to these requests.

On December 30, the Architectural Review Board (ARB) was unable to make a quorum, and as a result, the proposed building elevations have not been reviewed. The Architectural Review Board (ARB) will review the proposed building elevations and forward a recommendation to the Planning and Zoning Commission at the meeting on January 14, 2020.

CONDITIONS OF APPROVAL

If the Planning and Zoning Commission choose to approve the applicant's request to, then staff would propose the following conditions of approval:

- (1) All comments provided by the Planning, Engineering, and Fire Department must be addressed prior to the submittal of a building permit;
- (2) Any construction resulting from the approval of this site plan shall conform to the requirements set forth by the Unified Development Code (UDC), the International Building Code (IBC), the Rockwall Municipal Code of Ordinances, city adopted engineering and fire codes and with all other applicable regulatory requirements administered and/or enforced by the state and federal government.

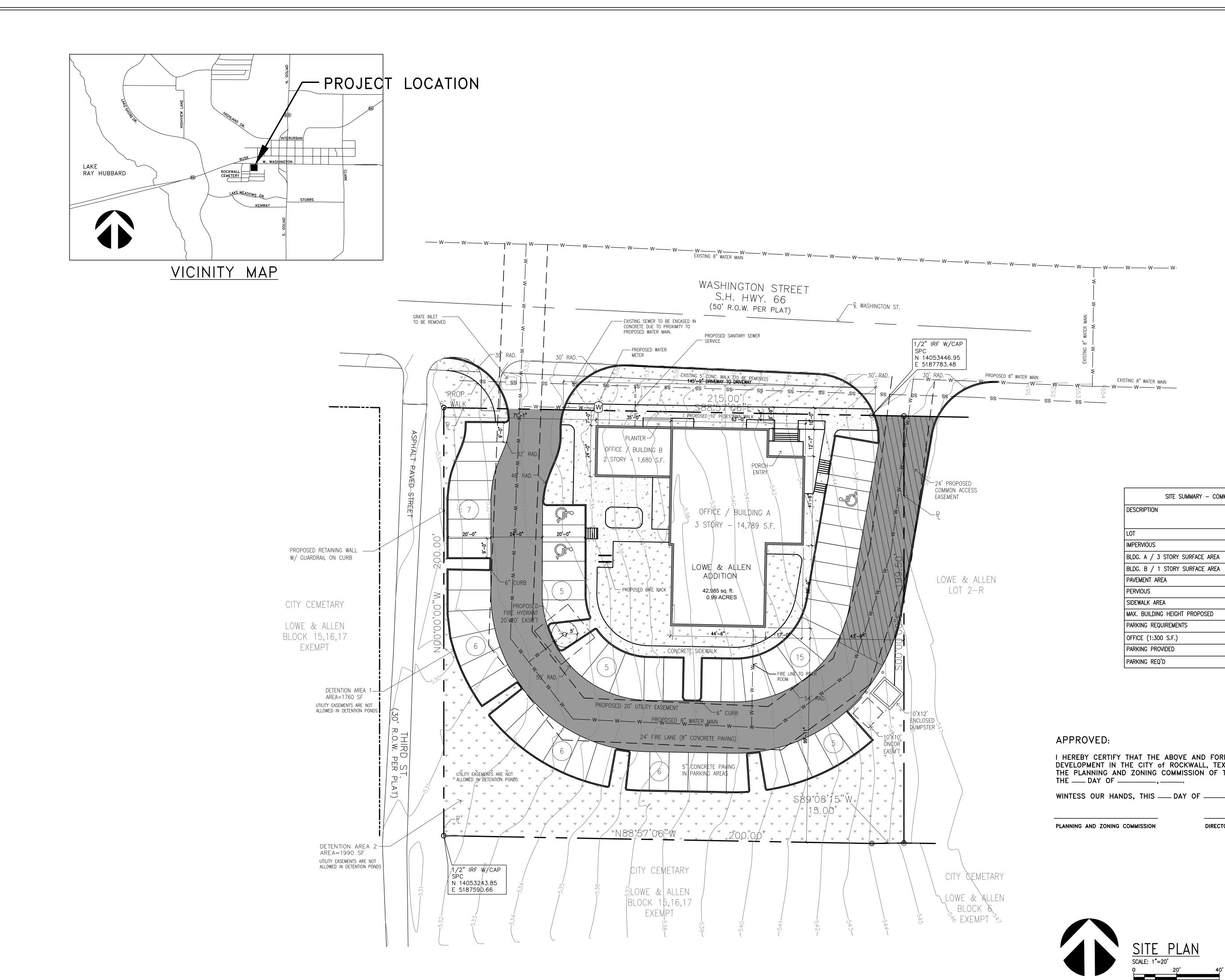




City of Rockwall

Planning & Zoning Department 385 S. Goliad Street Rockwall, Texas 75032 (P): (972) 771-7745 (W): www.rockwall.com The City of Rockwall GIS maps are continually under development and therefore subject to change without notice. While we endeavor to provide timely and accurate information, we make no guarantees. The City of Rockwall makes no warranty, express or implied, including warranties of merchantability and fitness for a particular purpose. Use of the information is the sole responsibility of the user.





SITE SUMMARY - COMMERCIAL ZONING				
DESCRIPTION		LOT PERCENTAGE		
LOT	42,985 S.F.	100 %		
IMPERVIOUS	31,453 S.F.	73.1%		
BLDG. A / 3 STORY SURFACE AREA	4,929 S.F.	11.4%		
BLDG. B / 1 STORY SURFACE AREA	840	1.9%		
PAVEMENT AREA	21,049 S.F.	48.9 %		
PERVIOUS	11,532 S.F.	26.8 %		
SIDEWALK AREA	4,635 S.F.	10.7 %		
MAX. BUILDING HEIGHT PROPOSED	40 FT 6 IN			
PARKING REQUIREMENTS				
OFFICE (1:300 S.F.)	16,469 S.F.			
PARKING PROVIDED	55			
PARKING REQ'D	55			

I HEREBY CERTIFY THAT THE ABOVE AND FOREGOING SITE PLAN FOR A DEVELOPMENT IN THE CITY of ROCKWALL, TEXAS, WAS APPROVED BY THE PLANNING AND ZONING COMMISSION OF THE CITY of ROCKWALL ON

WINTESS OUR HANDS, THIS ____ DAY OF _____, ____.

DIRECTOR OF PLANNING AND ZONING

OWNER/DEVELOPER: LMGC, LLC JIMMY McCLINTOCK (972)983-2222 3021 RIDGE RD. ROCKWALL, TEXAS 75087

ARCHITECT/PLANNER: RAMSAY & REYES, LLC ROSS RAMSAY (214)536-5306 2235 RIDGE RD. STE 201 ROCKWALL, TEXAS 75087

		The second and the second seco	10 1 1 1 1 1 1 1 1 1 1 1 1 1 1 1 1 1 1	of the second
	RAMSAY & REYES, LLC	ARCHITECTURE - MANAGEMENT	2235 RIDGE RD. STE. 200	ROCKWALL, TEXAS 75087
	DATE	and a star a		
REVISIONS	DESCRIPTIONS/ISSUE			
PROJECT NAME AND ADDRESS:			409 W. WASHINGTON	Rockwall, Texas 75087
DRA Che Dati Sca She	LE Et no. Wing n	iY (
	S	1		

SP2019-044

PLANT SCH	IEDUL	E SITE SCREENING			
TREES	CODE	BOTANICAL / COMMON NAME	CONT	<u>QTY</u>	
	Ao	Acer rubrum `October Glory` / October Glory Red Maple 4" cal.	B & B	4	16"
	CI	Chilopsis linearis `Lucretia Hamilton` / Desert Willow 3" cal.	B & B	5	15"
	Ср	Cornus florida `Cherokee Princess` / White Dogwood 3" cal.	B & B	2	6"
ζ, ζ	Mdd	Magnolia grandiflora `D.D. Blanchard` / Dwarf Magnolia 3" cal.	45 gal	2	6"
	Pe	Pinus eldarica / Afghan Pine 6" cal.	B & B	2	12"
	Qm	Quercus macrocarpa / Burr Oak 6" cal.	B & B	2	12"
	Qv	Quercus virginiana / Southern Live Oak 6" cal.	B & B	2	12"
	Ss	Sophora secundiflora / Texas Mountain Laurel 2" cal.	20" Box	3	6"
	UI	Ulmus parvifolia / Chinese Lacebark Elm 3" cal.	B & B	4	12"
a company and the second se	Vc	Vitex agnus-castus / Chaste Tree 3" cal.	B & B	10	30"
SHRUBS	CODE	BOTANICAL / COMMON NAME	SIZE	QTY	127"
	Нр	Hesperaloe parviflora / Red Yucca	3 gal	8	
(+)	Lm	Lantana montevidensis `New Gold` / Gold Lantana	3 gal	3	
\bigcirc	Lg	Leucophyllum frutescens `Green Cloud` TM / Texas Ranger	5 gal	12	
	Ls	Ligustrum sinense `Sunshine` / Sunshine Ligustrum	5 gal	30	
	Lp	Loropetalum chinense `Purple Diamond` / Fringe Flower	3 gal	21	
	Msc	Mahonia `Soft Caress` / Soft Caress Mahonia	3 gal	7	
\bigoplus	Ма	Miscanthus sinensis `Adagio` / Dwarf Maiden Grass	3 gal	6	
(+) +,	Ptv	Pittosporum tobira `Variegata` / Variegated Mock Orange	5 gal	15	
\odot	Ptw	Pittosporum tobira `Wheeler`s Dwarf` / Dwarf Pittosporum	3 gal	5	
	Rop	Rosmarinus officinalis `Prostratus` / Trailing Rosemary	3 gal	7	
	Sg	Salvia greggii `Pink` / Pink Autumn Sage	3 gal	6	

Yucca pendula / Soft Leaf Yucca

Agave ovatifolia `Frosty Blue` / Whale`s Tongue Agave

Cynodon dactylon `419 Hybrid` / Bermuda Grass

CODE BOTANICAL / COMMON NAME

5 gal 2

SIZE

5 gal

sod

<u>QTY</u>

2,245 sf

- 3

<u>CONT</u> <u>QTY</u>

...

畿

CACTI

Yp

Af

Ch

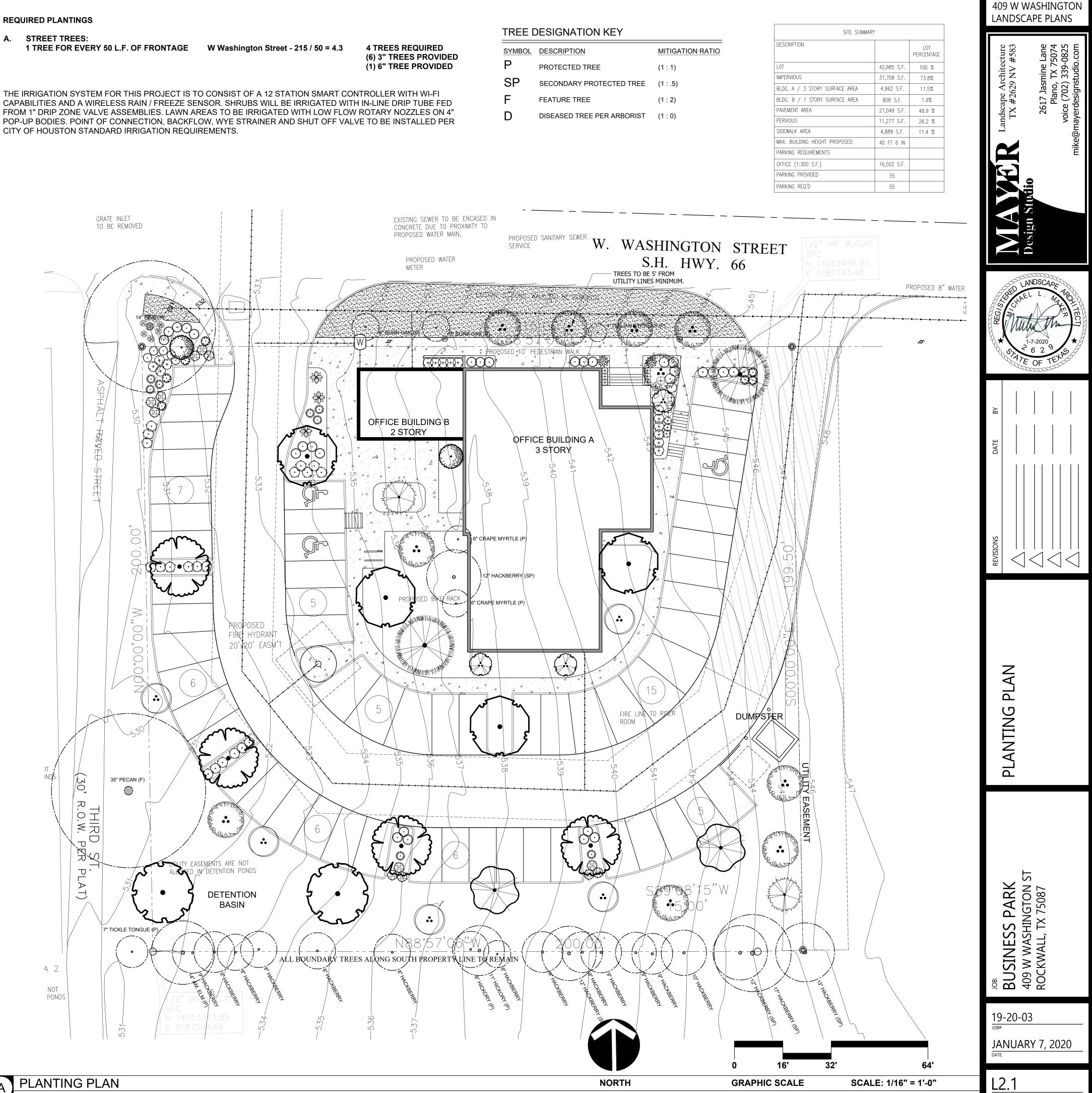
GROUND COVERS CODE BOTANICAL / COMMON NAME

REQUIRED PLANTINGS

A. STREET TREES:

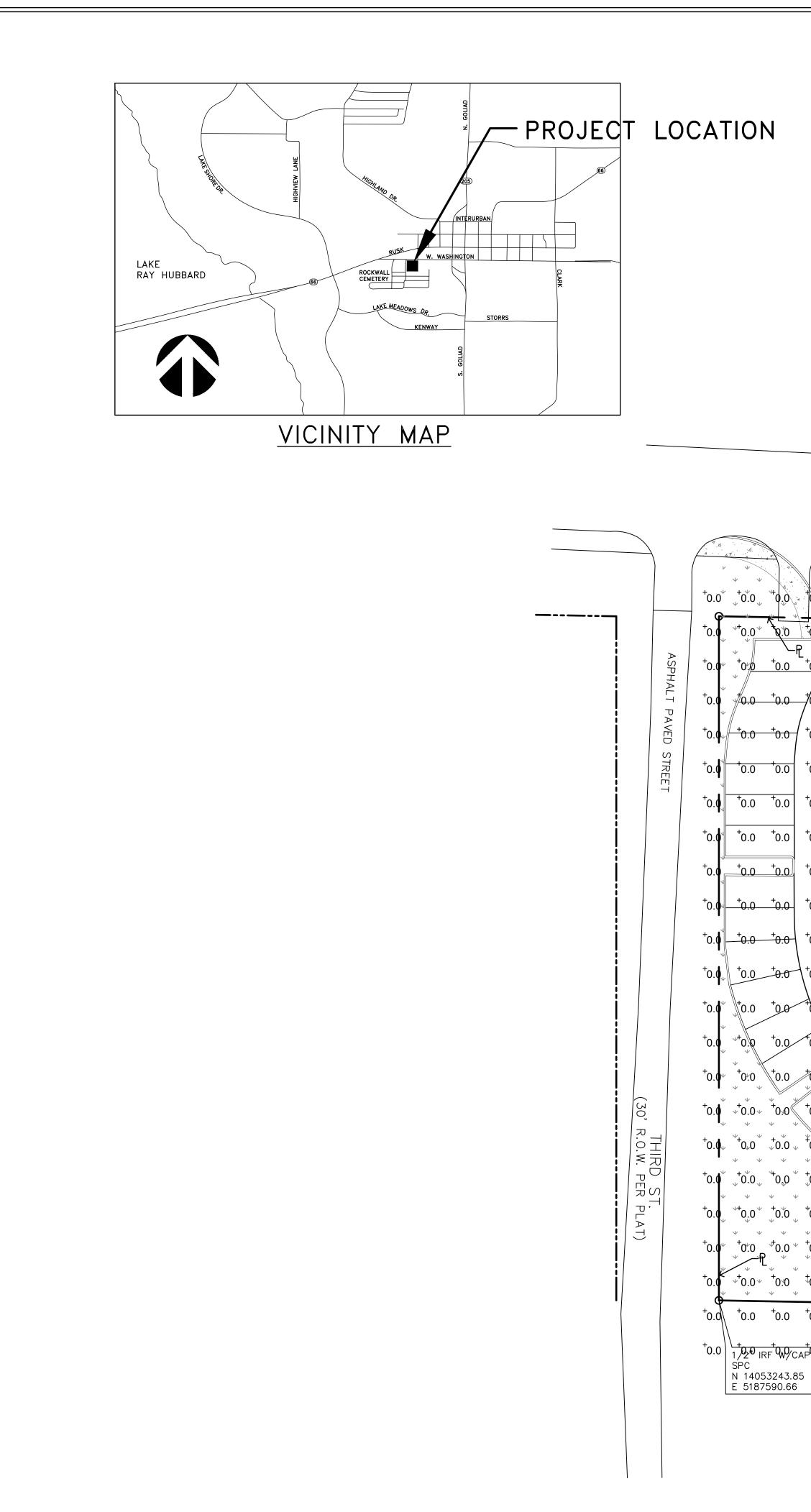
•		
SYMBOL	DESCRIPTION	MITIGATION RATIO
Ρ	PROTECTED TREE	(1 : 1)
SP	SECONDARY PROTECTED TREE	(1 : .5)
F	FEATURE TREE	(1:2)
D	DISEASED TREE PER ARBORIST	(1:0)

CAPABILITIES AND A WIRELESS RAIN / FREEZE SENSOR, SHRUBS WILL BE IRRIGATED WITH IN-LINE DRIP TUBE FED FROM 1" DRIP ZONE VALVE ASSEMBLIES. LAWN AREAS TO BE IRRIGATED WITH LOW FLOW ROTARY NOZZLES ON 4" POP-UP BODIES. POINT OF CONNECTION, BACKFLOW, WYE STRAINER AND SHUT OFF VALVE TO BE INSTALLED PER CITY OF HOUSTON STANDARD IRRIGATION REQUIREMENTS.

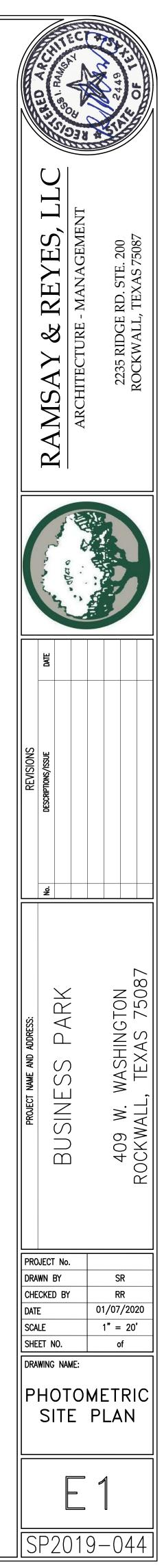


ON	KEY

SITE SUMMARY				
DESCRIPTION		LOT PERCENTAGE		
LOT	42,985 S.F.	100 %		
IMPERVIOUS	31,708 S.F.	73.8%		
BLDG. A / 3 STORY SURFACE AREA	4,962 S.F.	11.5%		
BLDG. B / 1 STORY SURFACE AREA	808 S.F.	1.9%		
PAVEMENT AREA	21,049 S.F.	48.9 %		
PERVIOUS	11,277 S.F.	26.2 %		
SIDEWALK AREA	4,889 S.F.	11.4 %		
MAX. BUILDING HEIGHT PROPOSED	40 FT 6 IN			
PARKING REQUIREMENTS				
OFFICE (1:300 S.F.)	16,502 S.F.			
PARKING PROVIDED	55			
PARKING REQ'D	55			



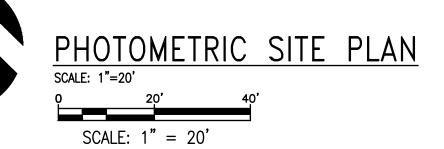
	_								S.H	. H\	NY	STRE 66 plat)				2 WASHIN	gton st				
	+0.0	+0.0	+0,0 , +0	,0 ,0 ,0 ,0 ,0 ,0 ,0 ,0 ,0 ,0 ,0 ,0 ,0 ,	× × × × × × × +0,0 ×	* * * * *0.0*	* * * * * * * * * * * * * * * * * * *	.0.0 +	0.0	* * * 0.0 *	× , +0.0 ×	**************************************	√ √ √ √ ↓ √ 0.0⁄	[√] √ ↓ √ [≠] 0.0	× × ×	₩0.0	+0.0	SP N	2" IRF W/0 C 14053446. 5187783.4	95	
	+0.0	+0.0			+0.0			0.0					0.0		√ √ ↓ 0-0- √		+0.0	(0.0	-+0.0		
-₩ <u>0.</u> 0	⁺ 0.0	⁺ 0.0										+0.0	0.0	* • • • • •	* • • • •	+0.0	⁺ 0.0	⁺ 0.0	+0.0		
0.0	+0.0		*0.0 *								Ľ		°C		-+ <u>0.0</u>	- + 0.0	⁺ 0.0	⁺ 0.0	0.0		
+0.0 +0.0			¥ 74.2	30.9	+0.1										⁺ 0.1	+0.0	+0.0 +0.0	+0.0 +0.0	0.0 ⁺ 0.0		
) 0.0 - +0.0		0.1 [™] 0.1				4 +0.4							4	44 0.2	+0.1	0.0	0.0 ⁺ 0.0	0.0√ ,⁺0.0	0.0 ₽_ ⁺0.0		
) [†] 0.0		9.2		.54 4 3.0		0.5	×]							+0.3		 	⁺ 0.1	+0,0	⁺ 0.0		
0.0	⁺ 0.1	0.2	¹⁰ 0.6 2		4.2	⁺ 0.4	[‡]).2	_OWE			1 1 1 1 1 1 1 1 1 1	÷0.9	+0.9	+0.6	-t0.3	⁺ 0.1	⁺ 0.1	+ 0 .0	⁺ 0.0		
u ⁺ 0.0	⁺ 0.1	0.2	+0.4 0	.8 *+1*.2	* + 0.7 v	+0.3	[*] D.1	42,9	DITIO 985 sc 99 ACF	q. ft.	^	[*] ⁺ 2.0 [*]	⁴ ² .8	+1.2	+0.4	⁺ 0.2	⁺ 0.1	0.0	⁺ 0.0		
+ +0.0	⁺ 0.1	⁺ 0.1	0.2 0	.3 +0.4	+0.3	†0.2					7 14	[†] 2.6	+ 3.1	+1.0	+0.8	⁺ 0.1	⁺ 0.1	+0.0	⁺ 0.0		
+0.0		+0.		.1 1 ¹ 2 0 1	a for a	+*0.1*			~ ~ ~	C C	B	722	+1.3	+0.7	† 0.2	⁺ 0.1	⁺ 0.1	+0.0	⁺ 0.0		
+0.0	⁺ 0.0		0.1 ⁺ 0	/ . I	3					+ ⁴ 0.1	KIL	$f \rightarrow f$	+0.5	+0.3	^{^+} 0.2	⁺ 0.1	+0.0	⁺ 0.0	⁺ 0.0		
0.0 ⁴ 0.0	*		[†] 0.0 ∕_0	\sim /							\	— ⁺ 0.2 \	+0.2		⁺ 0.1	⁺ 0.1	\sim	[†] 0.0	⁺ 0.0		
0.0 * *			*0.0 *0								<u>+0.1</u>	+0.0		⁺ 0.1		⁷ 8.6	+0.0	0.0 ↓ ↓ ↓ 0.0	⁺ 0.0		
0, ⁺ 0.0 , ⁺ 0, ⁺ 0.0		$\langle \rangle$	[†] 0.0 [†] 0	.0 ⁺ 0.0 Q ⁺ 0.0									+0.0		*0.0 *0.0	+0.0 + +0.0 +	0.0 ↓ ↓ ↓ ↓ 0.0 ↓	<i>,</i>	⁺ 0.0 ⁺ 0.0		
. ↓	, ⁺ 0.0		±0.0 ±0							0.0 ⁺ 0.0		+0\0	+0.0	+0.0	+0.0	0.0 +0.0	¥	, 0.0 , 0.0	⁺ 0.0		
✓✓	* ⁺ 0.0	* *		• • • • • • • • • • • • • • • • • • •						+0.0	*0.0	+0.0			+0.0	\checkmark	↓ ↓	+0.0	+0.0		
\checkmark	ψ ψ	↓ ↓		.0 ⁺ ⁺ 0.0	$\downarrow \qquad \checkmark$	+0.0	\checkmark	∇ ∇		J	⁺ 0.Ö	⁺ ⁺ 0.0	\checkmark	\vee \vee	\checkmark	$\psi \psi$	\checkmark	, +0.0	⁺ 0.0		
		 L		±0 ↓ ↓ 0.0 ↓	 													+0.0	⁺ 0.0		
• • • • • • • • • • • • • • • • • • •	+0.0	+0.0	[*] [†] 0.0 [†] 0	.0 +0.0	+0.0	+ + 0.0	+0.0 ⁺	<u>* *</u> 0.0	• • •	* * • • 0.0	<u>*</u> 0.0	<u>*</u> 0.0		⁺ 0.0	↓ ↓ 0.0	`_ا' + + 0.9	+	0.0	 0.0		
+ CAP ^{0.0} 5.85 56	⁺ 0.0	+0.0	⁺ 0.0 ⁺ 0	.0 ⁺ 0.0	⁺ 0.0	⁺ 0.0	⁺ 0.0 ⁺	0.0 +	0.0	⁺ 0.0	⁺ 0.0	⁺ 0.0	⁺ 0.0	⁺ 0.0	⁺ 0.0	⁺ 0.0	⁺ 0.0	⁺ 0.0	⁺ 0.0		

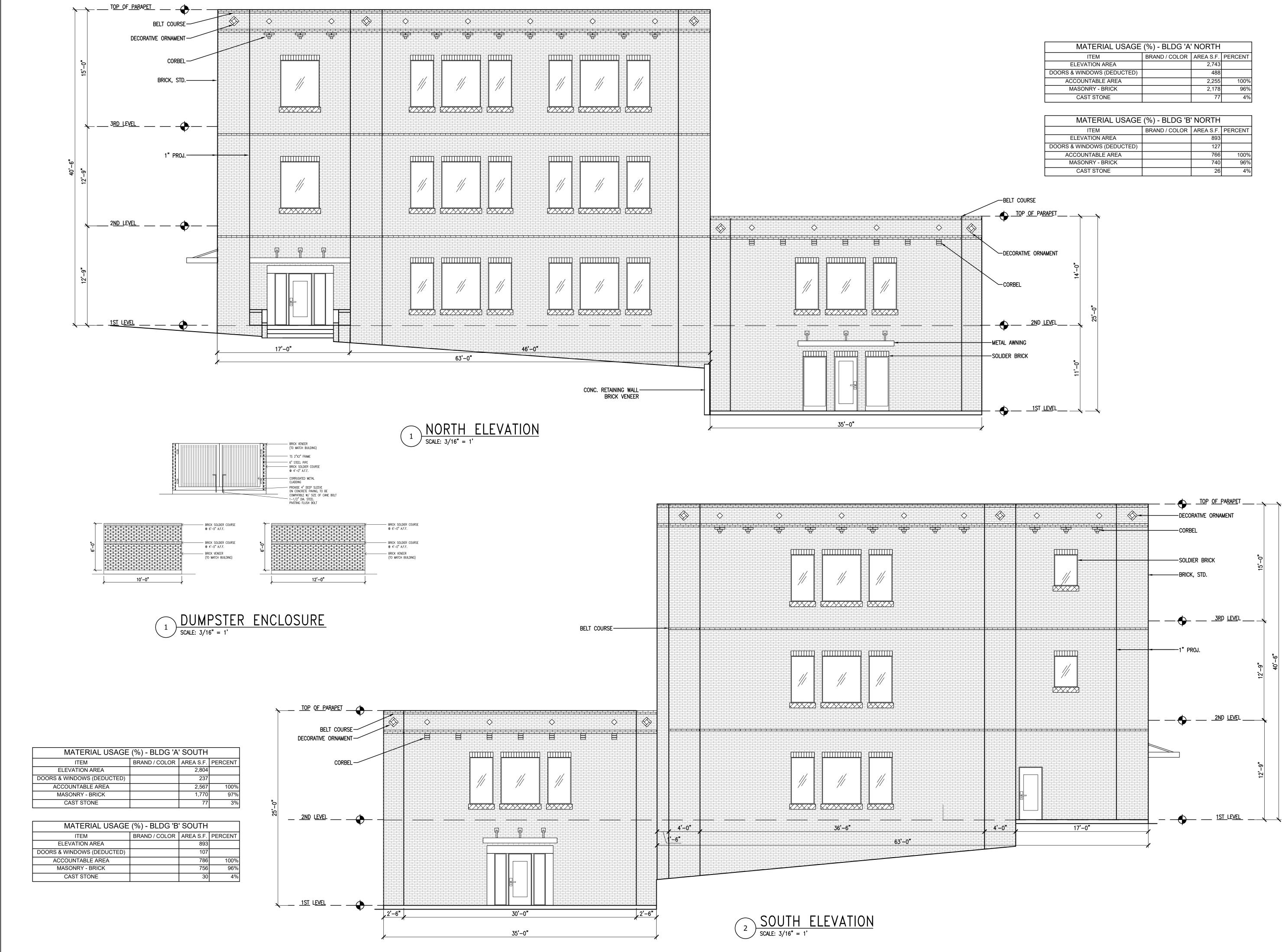


SITE SUMMARY - COMMERCIAL ZONING						
DESCRIPTION		LOT PERCENTAGE				
LOT	42,985 S.F.	100 %				
IMPERVIOUS	31,453 S.F.	73.1%				
BLDG. A / 3 STORY SURFACE AREA	4,929 S.F.	11.4%				
BLDG. B / 1 STORY SURFACE AREA	840	1.9%				
PAVEMENT AREA	21,049 S.F.	48.9 %				
PERVIOUS	11,532 S.F.	26.8 %				
SIDEWALK AREA	4,635 S.F.	10.7 %				
MAX. BUILDING HEIGHT PROPOSED	40 FT 6 IN					
PARKING REQUIREMENTS						
OFFICE (1:300 S.F.)	16,469 S.F.					
PARKING PROVIDED	55					
PARKING REQ'D	55					

OWNER/DEVELOPER: LMGC, LLC JIMMY McCLINTOCK (972)983-2222 3021 RIDGE RD. ROCKWALL, TEXAS 75087

ARCHITECT/PLANNER: RAMSAY & REYES, LLC ROSS RAMSAY (214)536-5306 2235 RIDGE RD. STE 201 ROCKWALL, TEXAS 75087





MATERIAL USAGE (%) - BLDG 'A' NORTH						
ITEM	BRAND / COLOR	AREA S.F.	PERCENT			
ELEVATION AREA		2,743				
DOORS & WINDOWS (DEDUCTED)		488				
ACCOUNTABLE AREA		2,255	100%			
MASONRY - BRICK		2,178	96%			
CAST STONE		77	4%			

MATERIAL USAGE (%) - BLDG 'B' NORTH						
ITEM	BRAND / COLOR	AREA S.F.	PERCENT			
ELEVATION AREA		893				
DOORS & WINDOWS (DEDUCTED)		127				
ACCOUNTABLE AREA		766	100%			
MASONRY - BRICK		740	96%			
CAST STONE		26	4%			



MATERIAL USAGE	E (%) - BLDG 'A	'WEST	
ITEM	BRAND / COLOR	AREA S.F.	PERCENT
ELEVATION AREA		4,176	
DOORS & WINDOWS (DEDUCTED)		853	
ACCOUNTABLE AREA		3,323	100%
MASONRY		3,219	97%
CAST STONE		104	3%
MATERIAL USAGE	: (%) - BLDG 'E	B' WEST	
ITEM	BRAND / COLOR	AREA S.F.	PERCENT
ELEVATION AREA		604	

ITEM	BRAND / COLOR	AREA S.F.	PERCENT
ELEVATION AREA		604	
DOORS & WINDOWS (DEDUCTED)		136	
ACCOUNTABLE AREA		468	100%
MASONRY		460	99%
CAST STONE		8	1%

			4 -0		
		BELT COURSE	1	1	
		DECORATIVE ORNAMENT			
		SOLDIER BRICK			Ē
		BRICK, STD			
					3
		BELT COURSE			
		1" PROJ.			
		BELT COURSE			Ż
٢		<u>TOP_OF_PARAPET</u>			
			\otimes		
		DECORATIVE ORNAMENT			
	14'-0"	CORBEL			
	14				
2					
5					2
27	X	<u>2ND LEVEL</u>			
24	*	<u>2ND LEVEL</u>			
C7		<u>2ND LEVEL</u>			
3	~	<u>2ND LEVEL</u>			
27	11'-0"	<u>2ND LEVEL</u>			
3	11'-0"				
27	11'-0"	_ 2ND LEVEL			
V	11'-0"	<u>2ND LEVEL</u>			
C 7	11'-0"		2'-6"		

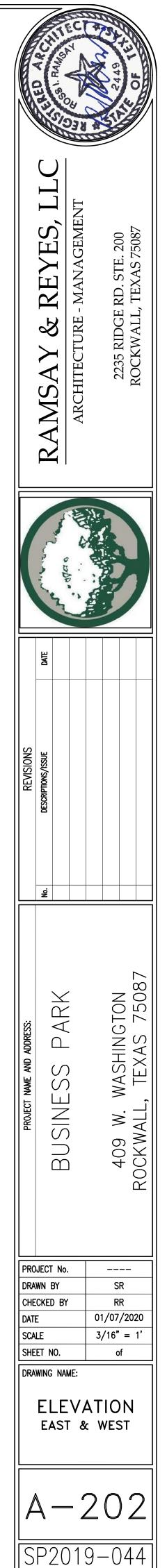
MATERIAL USAGE (%) - BLDG 'A' EAST

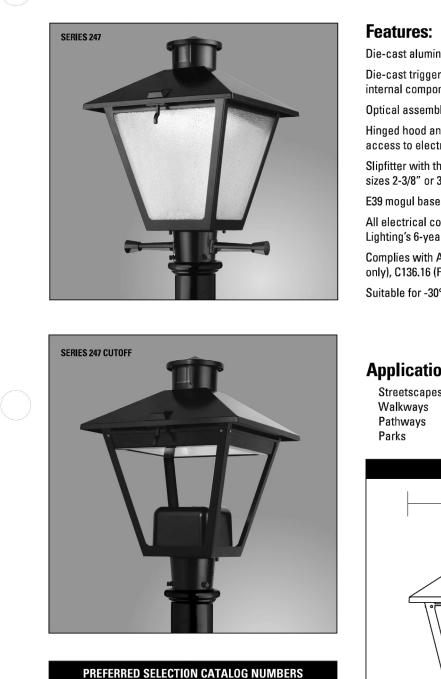
IIEM	BRAND / COLOR	AREA S.F.	PERCENT
ELEVATION AREA		3,810	
DOORS & WINDOWS (DEDUCTED)		660	
ACCOUNTABLE AREA		3,150	100%
MASONRY		3,080	97%
CAST STONE		70	3%

BRAND / COLOR AREA S.E. PERCENT



WEST ELEVATION SCALE: 3/16" = 1'





Consistent with LEED[®] goals & Green Globes™criteria for light pollution reduction

PRODUCT OVERVIEW

479

NIGHTTIME[™] FRIENDLY

PREFERRED SELECTION CATALOG NUMBERS <u>Series 247</u> 247 10S RN 120 R3 AY 247 15S RN 120 R3 AY 247 10S RN 120 R5 AY 247 15S RN 120 R5 AY Series 247 Cutoff 247 10S RN 120 R2 FC TL 247 10M XN MT1 R2 FC TL

Decorative

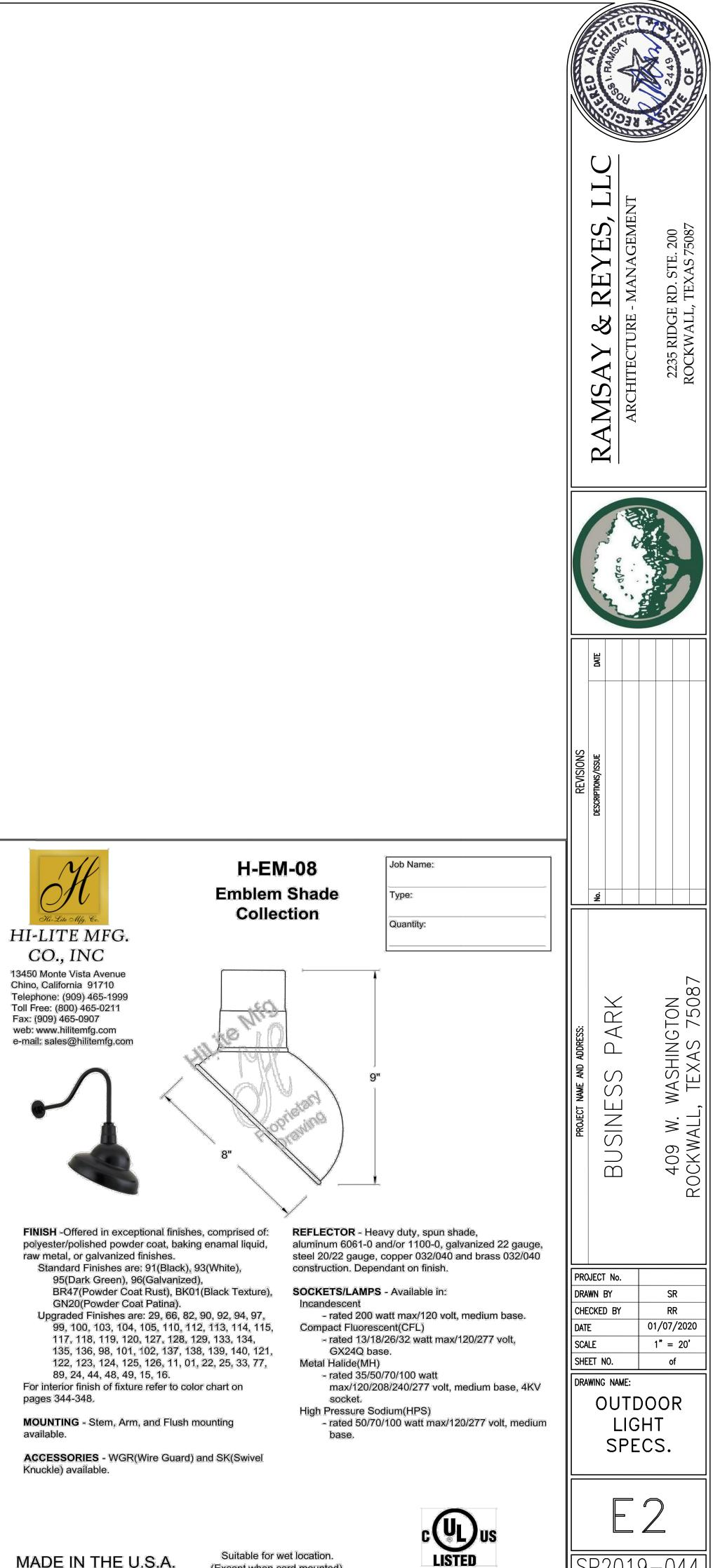
Die-cast aluminum housing and hood for long-life performance Die-cast trigger latch (TL) option available for easy access to internal components Optical assembly designed for maximum performance Hinged hood and captive screw provision afford quick, easy access to electrical and optical area for relamping or servicing Slipfitter with three set screws allows secure installation to pole sizes 2-3/8" or 3" O.D. E39 mogul base socket standard All electrical components warranted by American Electric Lighting's 6-year guarantee Complies with ANSI: C136.2, C136.10, C136.15, C136.31 (regular only), C136.16 (FC only) Suitable for -30°C MH & / -40°C HPS Applications: Streetscapes Walkways Pathways DIMENSIONS 16.8″ ⁻ (427mm) ⁻⁻ $\widehat{\Box}$ 23.6″ (600mm) Effective Projected Area (EPA) The EPA for the American Revolution Series 247 is 1.6 sq. ft. Approx. Wt. = 36 lbs. American Electric Lighting DL-247-A



American Revolution

Series 247 and 247 Cutoff 50-150W HPS, 100-175W MH

ANTIQUE Street Lamps	RESONANCE TM BOLLARD 1.0 HID TLRCB10
	 Construction: The luminaire is die cast and permanent mold aluminum. The roof has an internal hinge, hidden from view. Roof aballast lids are sealed with silicone gaskets. All exposed hardware is weather resistant. FINISH: The luminaire has a powder coat finish utilizing a premium TGIC polyester powder. The finish is a three-stage process that consists of drying, owder application and curing. Before coating, the parts are treated with a five-stage pretreatment process, consisting of a later application and curing. Before coating, rinse and sealant: Definition: Definition:
Max EPA: I.8 sq feet Max Height: 3' 8'' (III.8 cm) Max Width: I' I'' (33 cm) Max Weight: 35 lbs (I5.8 kg)	Sample Catalog number: TLRCB10 100M MED GCF R3 240 SF DWH Series Lamp Type Lens Distribution Voltage Options Finish
Max Height: 3' 8" (111.8 cm) Max Width: 1' 1" (33 cm) Max Weight: 35 lbs (15.8 kg)	TLRCB10 100M MED GCF R3 240 SF DWH Series Lamp Type Lens Distribution Voltage Options Finish
Max Height: 3' 8" (111.8 cm) Max Width: 1' 1" (33 cm) Max Weight: 35 lbs (15.8 kg)	TLRCB10 100M MED GCF R3 240 SF DWH Series Lamp Type Lens Distribution Voltage Options Finish
Max Height: 3' 8" (111.8 cm) Max Width: 1' 1" (33 cm) Max Weight: 35 lbs (15.8 kg) Ordering Guide: Series Lamp Type	TLRCB10 100M MED GCF R3 240 SF DWH Series Lamp Type Lens Distribution Voltage Options Finish Image: Series Lamp Type Lens Distribution Voltage Options Finish Image: Series Lamp Type Lens Distribution Voltage Options Finish
Max Height: 3' 8" (111.8 cm) Max Width: 1' 1" (33 cm) Max Weight: 35 lbs (15.8 kg) Ordering Guide:	TLRCB10 100M MED GCF R3 240 SF DWH Series Lamp Type Lens Distribution Voltage Options Finish Emergy INDEFENDENCE Energy INDEFENDENCE Energy INDEFENDENCE Energy INDEFENDENCE Energy INDEFENDENCE Energy INDEFENDENCE Energy INDEFENDENCE Lens Distribution Voltage Options Finish Lens Distribution Voltage Options GCF R2 TYPE 2 120 SF SINGLE FUSE R3 TYPE 3 2083 DF Double Fuse R4² TYPE 4 240 HF House Side Shield R5 TYPE 5 277 (TYPE 2 & 3 ONLY)
Max Height: 3' 8" (111.8 cm) Max Width: 1' 1" (33 cm) Max Weight: 35 lbs (15.8 kg) Drdering Guide:	TLRCB10 100M MED GCF R3 240 SF DWH Series Lamp Type Lens Distribution Voltage Options Finish Emergy INDEFENDENCE Energy INDEFENDENCE Energy INDEFENDENCE Energy INDEFENDENCE Energy INDEFENDENCE Energy INDEFENDENCE Energy INDEFENDENCE Lens Distribution Voltage Options Finish Lens Distribution Voltage Options GCF R2 TYPE 2 120 SF SINGLE FUSE R3 TYPE 3 2083 DF Double Fuse R4² TYPE 4 240 HF House Side Shield R5 TYPE 5 277 (TYPE 2 & 3 ONLY)



MADE IN THE U.S.A.

Suitable for wet location. (Except when cord mounted)

SP2019-044



CITY OF ROCKWALL

PLANNING AND ZONING COMMISSION CASE MEMO

PLANNING AND ZONING DEPARTMENT 385 S. GOLIAD STREET • ROCKWALL, TX 75087 PHONE: (972) 771-7745 • EMAIL: PLANNING@ROCKWALL.COM

TO:	Planning and Zoning Commission
DATE:	January 14, 2020
APPLICANT:	Jeff Carroll; Carroll Architects, Inc.
CASE NUMBER:	SP2019-046; Site Plan for 810 N. Goliad Street

SUMMARY

Discuss and consider a request by Jeff Carroll of Carroll Architects, Inc. on behalf of the owner Frank Fite, II for the approval of a site plan for an office building on a 0.4590-acre parcel of land identified as Lot A, Block 124, B. F. Boydston Addition, City of Rockwall, Rockwall, Texas, zoned Planned Development District 50 (PD-50) for Residential-Office (RO) District land uses, situated within the North Goliad Corridor Overlay (NGC OV) District, addressed as 810 N. Goliad Street, and take any action necessary.

BACKGROUND

The subject property is located within the B. F. Boydston Addition and was incorporated into the City of Rockwall in the early 1900's. According to the City's Historic zoning maps, the subject property was zoned Single Family 3 (SF-3) District from at least January 3, 1972 to November 5, 2001 when Planned Development District 50 (PD-50) was established by the City Council [Case No. PZ2001-080; Ordinance No. 01-53]. Planned Development District 50 (PD-50) allows all land uses permitted within a Residential-Office (RO) District with special provisions. On May 8, 2009, a demolition permit was issued [DEM2009-0005] to allow the demolition of a single-family home on the subject property and the property has remained vacant since that time. On December 6, 2019, the applicant submitted a request [Case No. H2019-019] for the approval of a Certificate of Appropriateness (COA) to allow the construction of an office building on the subject property. On December 19, 2019, the Historical Preservation Advisory Board (HPAB) approved the request [Case No. H2019-0019] for a Certificate of Appropriateness (COA) with the condition that the applicant incorporate additional architectural elements (*i.e. pyramidal columns*) that are characteristic of the Craftsman architectural style. The proposed office building is oriented so that the side of the building faces the street (i.e. faces the front/western property line) and the front of the building faces the side property line (*i.e. faces southern property line*). As a result, the Historic Preservation Advisory Board (HPAB) requested that the applicant incorporate a porch on the west facade. On December 6, 2019, the applicant provided staff with a revised site plan, landscape plan and building elevation that appeared to conform to the conditions of approval provided by staff and the Historic Preservation Advisory Board (HPAB).

PURPOSE

The applicant is requesting approval of a site plan for a 4,998 SF office building on the subject property.

ADJACENT LAND USES AND ACCESS

The subject property is located at 810 N. Goliad Street. The land uses adjacent to the subject property are as follows:

<u>North</u>: Directly north of the subject property is a 0.4380-acre vacant tract of land addressed as 812 N. Goliad Street. North of this property is Heath Street, which is identified as a R2 (*residential*,

two [2] lane, undivided roadway) on the Master Thoroughfare Plan contained in the Comprehensive Plan. Beyond this is one (1) Medium Contributing Property (i.e. ServiceFirst Mortgage) and two (2) Non-Contributing Properties (i.e. My Sister's Closet and TCB Construction Offices). Beyond these properties are two (2) Landmarked Properties (i.e. the Austin-Stacey Home and the Reese Home). All of the property in this area is zoned Planned Development District 50 (PD-50).

- <u>South</u>: Directly south of the subject property are two (2) single-family homes (*i.e. Lot 9 of the Barnes Addition and Lot B, Block 124 B. F. Boydston Addition*). South of this is a vacant tract of land (*i.e. Lot 8 of the Barnes Addition*) followed by a Hair Salon (*i.e. Mirror-Mirror Hair Studio*). All of these properties are zoned Planned Development District 50 (PD-50).
- <u>East</u>: Directly east of the subject property is an ~6.50-acre tract of land (*i.e. Lots C & E, Block 124, B. F. Boydston Addition*) that is currently occupied with above ground water storage tanks owned by the City of Rockwall. East of this is a 3.46-acre vacant parcel of land followed by N. Fannin Street, which is identified as a *Minor Collector* on the City's Master Thoroughfare Plan. All of these properties are zoned Single Family 7 (SF-7) District.
- West: Directly west of the subject property is N. Goliad Street (*i.e.* SH-205), which is identified as a M4U-M (modified major collector, four [4] lane, undivided roadway) on the City's Master Thoroughfare Plan contained in the Comprehensive Plan. Beyond this is a residential property (*i.e.* Lot 2, Block A, Amick Addition) zoned Planned Development District 50 (PD-50) and the continuation of Heath Street. West of this area is another residential property (*i.e.* Lot 1, Block A, Amick Addition) followed by N. Alamo Street, which is identified as a Minor Collector on the City's Master Thoroughfare Plan. This property is zoned Single Family 7 (SF-7) District.

DENSITY AND DIMENSIONAL REQUIREMENTS

The proposed office building will be two (2) stories in height, will be 4,987 SF, and will be constructed utilizing a Craftsman architectural style. The applicant is proposing to incorporate a combination of brick and cementitious lap siding (*i.e. Hardie Board or similar cementitious material*) on the building facades. The proposed office building will be situated perpendicular to N. Goliad Street [SH-205] (*i.e. the side of the building will face N. Goliad Street [SH-205]*); however, the applicant is incorporating a porch to give the appearance that the front of the building is facing the street. The submitted site plan, landscape plan, and building elevations generally conform to the technical requirements contained within the UDC for a property located within Planned Development District 50 (PD-50) and situated within the North Goliad Corridor Overlay (NGC OV) District. A summary of the density and dimensional requirements for the subject property are as follows:

Ordinance Provisions	Zoning District Standards	Conformance to the Standards
Minimum Lot Area	6,000-SF	X=17,424-SF; In Conformance
Minimum Lot Frontage	60-Feet	X~89-Feet; In Conformance
Minimum Lot Depth	100-Feet	X=195-Feet; In Conformance
Minimum Front Yard Setback	25-Feet	X=25-Feet; In Conformance
Minimum Rear Yard Setback	30-Feet	X=30=Feet; In Conformance
Minimum Side Yard Setback	10-Feet	X=10-Feet; In Conformance
Maximum Building Height	36-Feet	X=34-Feet; In Conformance
Max Building/Lot Coverage	40%	X=21.1%; In Conformance
Minimum Number of Parking Spaces	10-Spaces	X=17; In Conformance
Minimum Landscaping Percentage	30%	X=30%; In Conformance
Maximum Impervious Coverage	75-80%	X=78%; In Conformance

TREESCAPE PLAN

The applicant has indicated that there are no protected trees requiring mitigation on the subject property.

CONFORMANCE WITH THE CITY'S CODES

According to Section 6, *Certificates of Appropriateness (COA)*, of Article IX, *Development Applications and Review Procedures*, of the Unified Development Code (UDC), the Historic Preservation Advisory Board (HPAB) is responsible for reviewing all building permits for exterior alteration, restoration, reconstruction, <u>new construction</u>, moving or demolition of a property within a historic district. In this case, since the Historic Preservation Advisory Board (HPAB) approved a request for a Certificate of Appropriateness (COA) on December 19, 2019, the applicant is in conformance with this requirement.

According to Section 6.04, North Goliad Corridor Overlay (NGC OV) District, of Article V, District Development Standards, of the Unified Development Code (UDC), all development within the NGC OV is required to resemble one (1) of the following styles: [1] Bungalow, [2] Cottage, [3] Craftsman, [4] Folk Victorian, or [5] Queen Anne. In this case, the building elevations submitted by the applicant are drawn to conform to the Craftsman style, which is described as being, "an extension of the early bungalow [style], the craftsman design included a low-pitched gabled roof with a wide, unenclosed eave overhang ... Roof rafters are usually exposed and decorative beams or braces are commonly added under gables ... Porches are either full or partial-width, with a roof often supported by tapered square columns ... The most distinctive features of this are the junctions where the roof joins the wall, where the most ornamentation occurs."

According Subsection 5.02B, Screening from Residential, of Section 5, Landscape Standards, of Article VIII, Landscape and Fence Standards, of the Unified Development Code (UDC), any <u>non-residential</u> or multi-family land use or parking area that has a side or rear contiguous to any residentially zoned or used property shall be screened with a masonry fence a minimum of six (6)-feet in height and canopy trees planted on 20-foot centers. As an alternative, the Planning and Zoning Commission may approve an alternative screening method that includes a wrought-iron fence and three (3) tiered screening (*i.e.* [1] small to mid-sized shrubs, large shrubs or accent trees, and canopy trees or [2] evergreen trees and canopy trees) along the entire length of the adjacency. In this case, adjacent to the eastern property line there is a City-owned tract of land that is zoned Single-Family 7 (SF-7) District. The applicant is proposing to provide a combination of shade trees and shrubs adjacent to the eastern property line; however, the applicant is not providing a wrought-iron fence. The applicant has stated that there is an existing chain-link fence on the adjacent property and providing an additional fence is not necessary. With the exception of the wrought-iron fence, the applicant's request generally conforms to the non-residential screening requirements stipulated in the Unified Development Code (UDC). With that being said, approval of this request is a discretionary decision for the Planning and Zoning Commission.

CONFORMANCE WITH OURHOMETOWN VISION 2040 COMPREHENSIVE PLAN

The Future Land Use Plan adopted with the OurHometown Vision 2040 Comprehensive Plan, indicates that the subject property is located within the Downtown District and is designated for <u>Live/Work</u> land uses. The Downtown District is considered to be the cultural heart of the community and embodies the small-town atmosphere that is characteristic of the City of Rockwall. The North Goliad Corridor lies within the Downtown District and is a unique live/work corridor that offers residential units, offices, event venues, and boutiques. The intent of the North Goliad Corridor is to protect and preserve the historic architecture and significance within the district while also ensuring that infill development does not negatively impact the surrounding properties or the district as a whole. In this case, the applicant is proposing to construct an office building, which is permitted in the Downtown District. This land use combined with the incorporation of a Craftsman architectural style are both representative of the North Goliad Corridor and the applicant's request appears to be in conformance with the goals and policies stipulated in the OurHometown Vision 2040 Comprehensive Plan.

HISTORIC PRESERVATION ADVISORY BOARD (HPAB):

On December 19, 2019, the Historic Preservation Advisory Board (HPAB) approved a request [*Case No. H2019-018*] for a Certificate of Appropriateness (COA) to allow an office building within Planned Development District 50 (PD-50). This approval included a condition that the applicant provide additional Craftsman architectural elements (*i.e. pyramidal columns*) and to provide a porch at the western building façade to give the appearance that the building fronts onto N. Goliad Street. The applicant has provided staff with revised building elevations that appear to reflect the requested changes. The Architectural Review Board (ARB) will review these changes to confirm conformance to the Historic Preservation Advisory Board's (HPAB's) conditions of approval at the meeting on January 14, 2020.

ARCHITECTURAL REVIEW BOARD (ARB):

On December 30, 2019, the Architectural Review Board (ARB) was unable to make a quorum and, as a result, the proposed building elevations have not been reviewed. The Architectural Review Board (ARB) will review the proposed building elevations and forward a recommendation to the Planning and Zoning Commission at the meeting on January 14, 2020.

CONDITIONS OF APPROVAL

If the Planning and Zoning Commission chooses approve the applicant's request, then staff would propose the following conditions of approval:

- (1) All comments provided by the Planning, Engineering, and Fire Department must be addressed prior to the submittal of a building permit;
- (2) Any construction resulting from the approval of this site plan shall conform to the requirements set forth by the Unified Development Code (UDC), the International Building Code (IBC), the Rockwall Municipal Code of Ordinances, city adopted engineering and fire codes and with all other applicable regulatory requirements administered and/or enforced by the state and federal government.





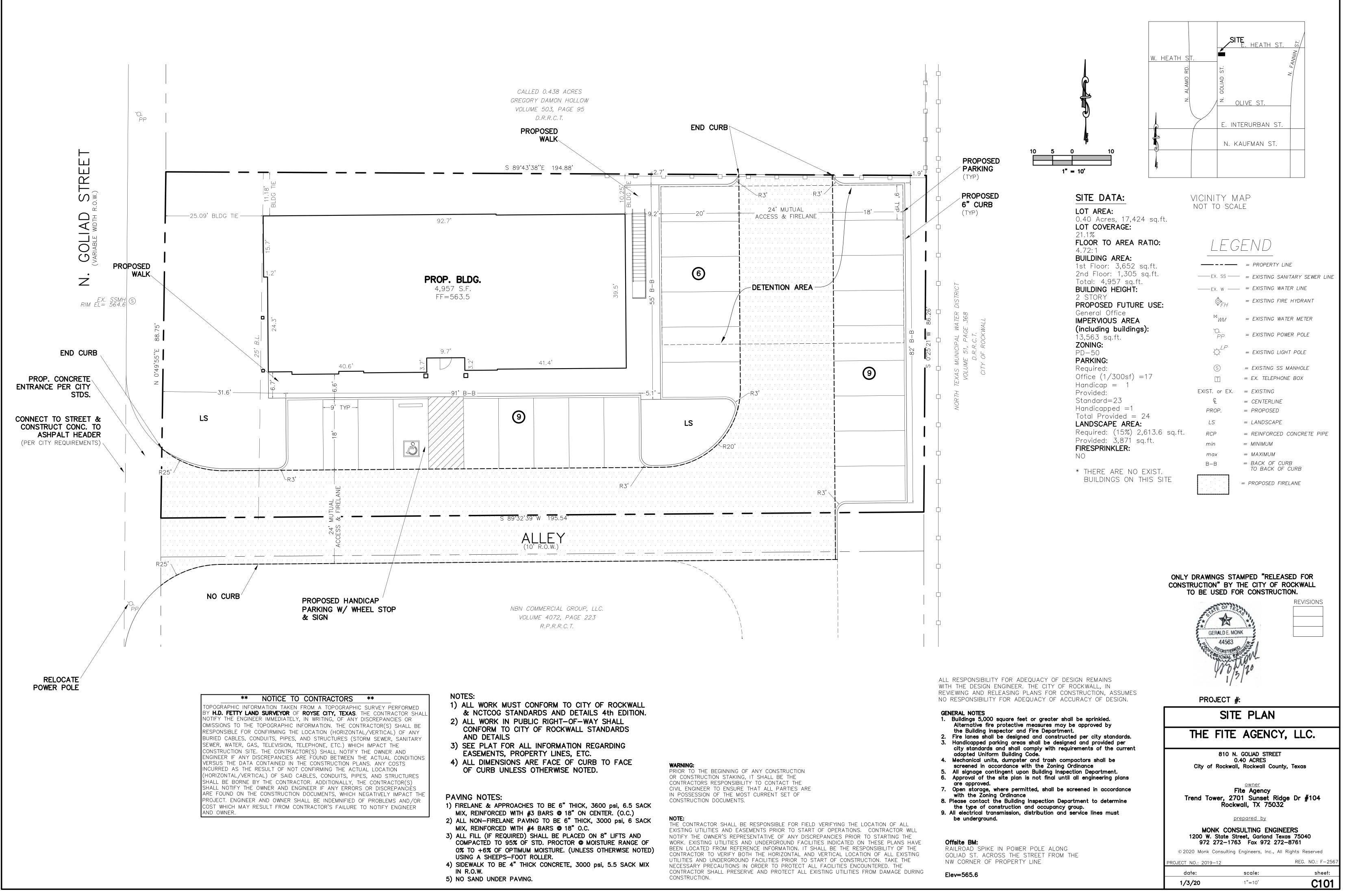
City of Rockwall

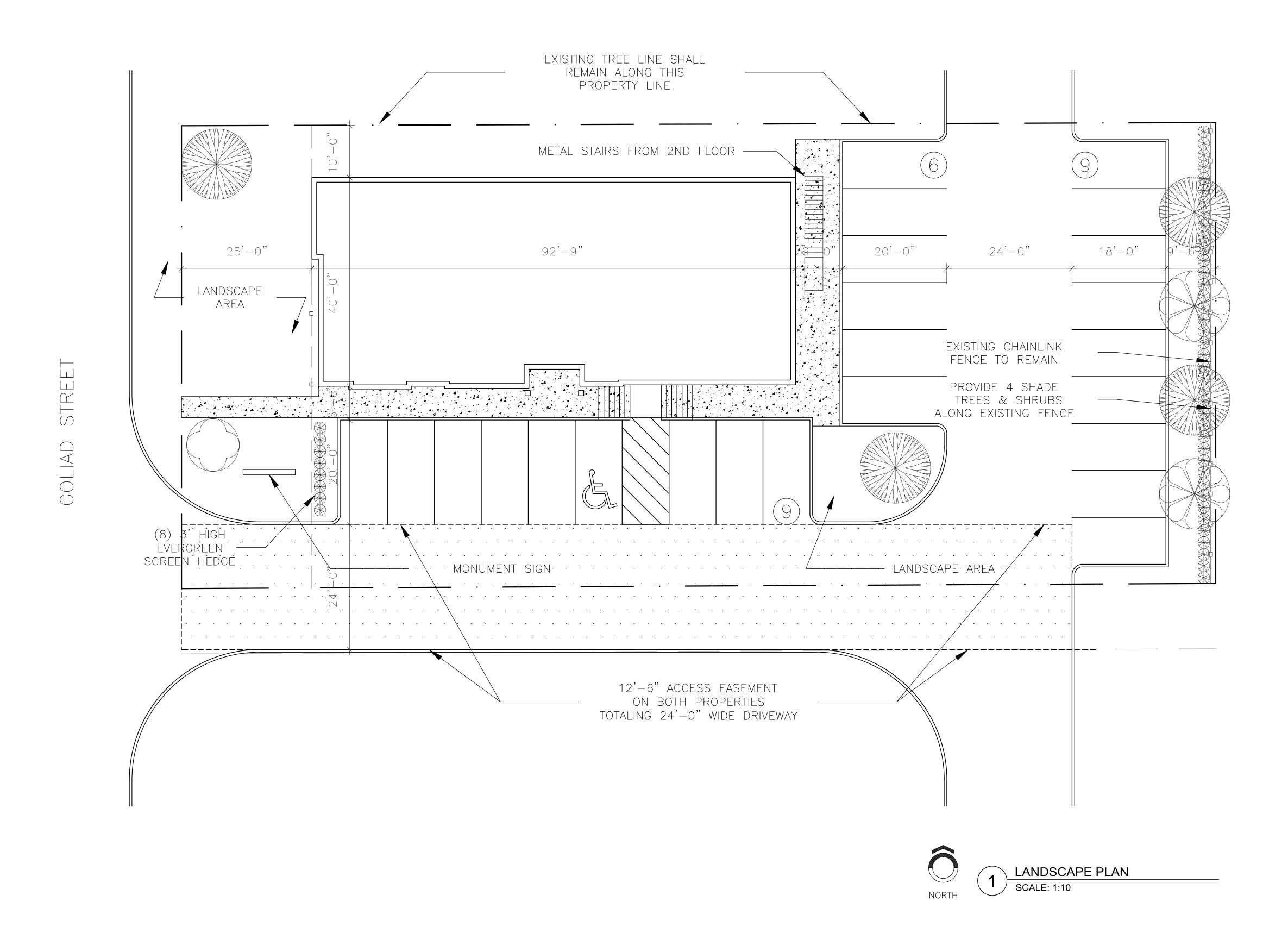
Planning & Zoning Department 385 S. Goliad Street Rockwall, Texas 75032 (P): (972) 771-7745 (W): www.rockwall.com The City of Rockwall GIS maps are continually under development and therefore subject to change without notice. While we endeavor to provide timely and accurate information, we make no guarantees. The City of Rockwall makes no warranty, express or implied, including warranties of merchantability and fitness for a particular purpose. Use of the information is the sole responsibility of the user.



	DEVELOPMENT APPLICA City of Rockwall Planning and Zoning Department 385 S. Goliad Street Rockwall, Texas 75087	nt	STAFF USE ONLY PLANNING & ZON J CASE NO. SP 2019 - 046 NOTE: THE APPLICATION IS NOT CONSIDERED ACCEPTED BY THE CITY UNTIL THE PLANNING DIRECTOR AND CITY ENGINEER HAVE SIGNED BELOW. DIRECTOR OF PLANNING: CITY ENGINEER:
Platting Application [] Master Plat (\$ [] Preliminary Plat (\$300.0 [] Final Plat (\$300.0 [] Replat (\$300.0 [] Amending or I [] Plat Reinstated Site Plan Applicat [] Site Plan (\$250	ion Fees: $(100.00 + $15.00 \text{ Acre})^{1}$ $(200.00 + $15.00 \text{ Acre})^{1}$ $(0.00 + $20.00 \text{ Acre})^{1}$ $(0.00 + $20.00 \text{ Acre})^{1}$ $(0.00 + $20.00 \text{ Acre})^{1}$ $(0.00 + $20.00 \text{ Acre})^{1}$ Minor Plat (\$150.00) ment Request (\$100.00)	Zoning A []Zonin []Speci []PD De Other Ap []Tree I Notes: ¹ : In deterr	est (Resolution No. 05-22) [SELECT ONLY ONE BOX]: pplication Fees: g Change (\$200.00 + \$15.00 Acre) ¹ fic Use Permit (\$200.00 + \$15.00 Acre) ¹ evelopment Plans (\$200.00 + \$15.00 Acre) ¹ plication Fees: Removal (\$75.00) mining the fee, please use the exact acreage when multiplying by re amount. For requests on less than one acre, only the "base aired.
Address Subdivision General Location	ice could ? Heath a	.Tr	Lot Block
ZONING, SITE PL	AN AND PLATTING INFORMATION [PLEAS	SE PRINT]	
Current Zoning	PD - 50	Current	Jse N/A
Proposed Zoning	PD - 50	Proposed (
Acreage	0.40 AC. Lots [Current]	(1) WE	Lots [Proposed]
[] Required for Pla	its: By checking the box at the left you agree to waive ocal Government Code.	the statutory ti	me limit for plat approval in association with a sin
[W] Owner	ANT/AGENT INFORMATION [PLEASE PRINT/C	HECK THE PRIMA	RY CONTACT/ORIGINAL SIGNATURES ARE REQUIRED]
tix) onner	FRINK FIFE II	[X] Applica	Arroll Architects, IAC.
	FRANK FITE I	Contact Perso	on Jeff Carroll
Address	2701 Sunset Ridge	Addre	ss 750 E. Interstate 30
	# 104		# 110
City, State & Zip	ROCKWAUL, TX 75032	City, State & Z	10 ROCKWALL, TY 75087
Phone		Phor	
E-Mail	\frown \downarrow	E-Ma	
NOTARY VERIFIC Before me, the undersign information on this applic	ATION [REQUIRED] ed authority, on this day personally appeared ation to be true and certified the following:	lul	[Owner/Applicant Name] the undersigned, who stated the
"I hereby certify that I am the application fee of \$, 20 By signing the the public. The City is als	the owner, or duly authorized agent of the owner, for the , to cover the cost of this application, has be	cen pula to the ch	plication; all information submitted herein is true and correct; and y of Rockwall on this the day of rrmitted to provide information contained within this application to nitted in conjunction with this application, if such reproduction is
Given under my hand and	seal of office on this the day of	, 20	
Owner's	s/Applicant's Signature		
Notary Public in an	d for the State of Texas		
	TAPPLICATION = CITY OF ROCKWALL = 335 SOUTH GOLIAD	STREET & DOCIME	My Commission Expires

erit el Rockwall « 333 SOUTH GOLIAD STREET » ROCKWALL, TX 75087 « [P] (972) 771-7745 « [F] (972) 771-7727



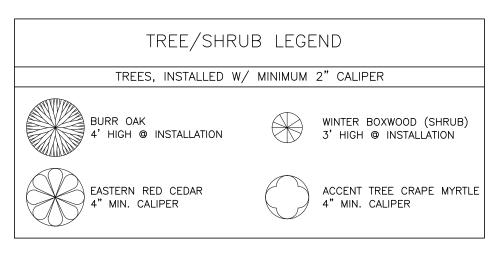


SITE DAT,	A TABLE
SITE AREA	0.40 ACRES (17,424 S.F.)
ZONING	PD-50
PROPOSED USE	OFFICE
PROPOSED BUILDING AREA	4,987 TOTAL S.F.
LOT COVERAGE	21.1%
FLOOR TO AREA RATIO	0.474 : 1
BUILDING HEIGHT MAX.	35'-0"

PARKING TABLE						
OFFICE PARKING	1/300 SF = 17					
PARKING REQUIRED	17 SPACES (1 ADA)					
PARKING PROVIDED	24 SPACES (1 ADA)					

LANDSCAPE TABULATION						
GROSS AREA	0.40 ACRES (17,424 S.F.)					
REQUIRED LANDSCAPE AREA- 15% OF 17,424 S.F.	2,614 S.F.					
PROVIDED LANDSCAPE AREA- 22% OF 17,424 S.F.	3,871 S.F.					
IMPERVIOUS COVERAGE- 78% OF 17,424 S.F.	13,553 S.F.					
NOTES:						

Irrigation shall be provided to all landscaped areas.
 Tree mitigation for this project for existing trees on this property.
 All perimeter parking are within 50'-0" of a shade tree.



<u>GENERAL NOTES:</u>

- VERIFY ALL UTILITIES BEFORE CONSTRUCTION.
 FOR PRICING PURPOSES ALL LIGHT POLE BASES SHALL BE A MINIMUM IF 24" DIAMETER, 8'-0" DEEP, W/ 1/2" STEEL, VERIFY
- W/ STRUCTURAL ENGINEER.3. EA. SUB-CONTRACTOR SHALL COORDINATE AND CALL FOR ALL INSPECTIONS W/ TESTING LAB, OWNER WILL PAY FOR TESTING LABS.
- ALL BUILDING ENTRANCES AND EXITS SHALL BE HANDICAP
 ACCESSIBLE, SIDEWALK AND RAMP SLOPES SHALL NOT EXCEED THE MAXIMUM REQUIRED SLOPE NOT REQUIRING HANDRAILS, SEE TAS NOTES & DETAILS.
- 5. LANDSCAPE SUBCONTRACTORS SHALL PROVIDE STABILIZATION OF ALL DISTURBED AREAS.
- 6. LANDSCAPE SUBCONTRACTORS SHALL PROVIDE AN IRRIGATION SYSTEM AND PLANS THAT MEET ALL CITY REQUIREMENTS.
- REQUIRED LANDSCAPE AREAS SHALL BE IRRIGATED BY AN AUTOMATIC UNDERGROUND IRRIGATION SYSTEM; PROVIDED HOWEVER, THAT A HOSE BIB SYSTEM MAY BE USED FOR IRRIGATION WHEN A LANDSCAPE AREA IS LESS THAN 1,000 SQUARE FEET IN SIZE AND WHEN ALL PORTIONS OF THE AREA ARE WITHIN 50-FEET OF A HOSE ATTACHMENT. SYSTEM SHALL HAVE FREEZE GUARD AND RAINSTAT.
- 8. ALL AREAS NOT SHOWN AS SPECIFIC PLANT MATERIAL SHALL BE HYDROMULCHED BERMUDA, EXCEPT FOR UNDISTURBED SITE AREA.
- 9. OWNER MAY SUBSTITUTE TYPES OF TREES. THE OWNER SHALL SELECT TYPES FROM CITY APPROVED TREE LIST ORDINANCE.
- CONTRACTOR SHALL SUPPLY SLEEVES AS NEEDED FOR IRRIGATION.
 CONTRACTOR TO VERIFY LOCATION OF IRRIGATION CONTROL W/ OWNER.

THE FITE AGENCY
LEGAL DESCRIPTION AND OR ADDRESS:
THE FITE AGENCY, LLC. DOCUMENT #20180000022302 O.P.R.R.C.T.
OWNER
The Fite Agency 2701 Sunset Ridge Ste.104 Rockwall, TX 75087
APPLICANT Carroll Architects, INC. 750 E. Interstate 30 #110 Rockwall, TX 75087 P: 972-732-6085 E: jc@carrollarch.com ATTN: Jeff Carroll
CITY OF ROCKWALL CASE NUMBER: SP-2019-046

OWNER REVIEW:	12-27-2019	01-07-2020							
ISSUE: OWNE	CITY COMMENTS:	CITY REVISIONS:							
				COPYRIGHT NOTICE:	These drawings and specifications are copyrighted and subject to copyright	protection as an arcimectural work under see. 102 of the copyright act, 17 u.S.C. As amended January 2003. The profection	includes, without limitation, the overall form, arrangement and composition of	Under such protection, unaufhorized use of these drawings and specifications may	result in cessation of construction, building seizure, and/or monetary liability.

 PROPOSED OFFICE BUILDING FOR

 THE FITE AGENCY

 810 Goliad St.

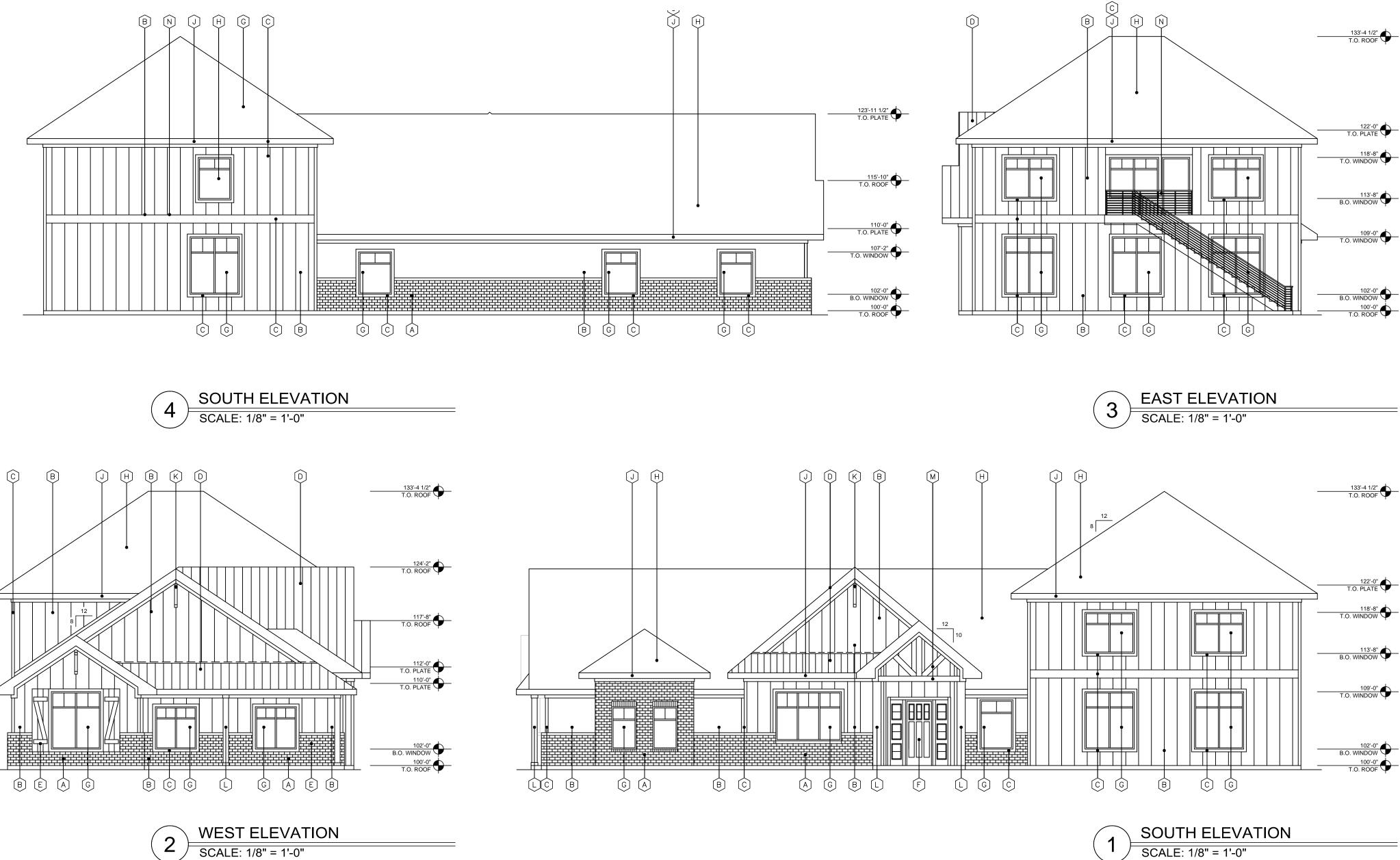
 Rockwall, Texas 75087

THE FITE AGENCY 2701 Sunset Ridge, ste. 104 ste. 104 Rockwall. TX. 75087



LANDSCAPE PLAN

DATE:	1	SHEET NO:	
	JUL 2019		
PROJECT NO:			
	2018055		4
DRAWN BY:			_
CHECKED BY:			
DRAWN BY:		L	_1



OWNER REVIEW:	12-27-2019	01-03-2020							
ISSUE: OWNE	CITY COMMENTS:	CITY REVISIONS:							
				COPYRIGHT NOTICE:	These drawings and specifications are copyrighted and subject to copyright	protection as an architectural work under sec. 102 of the copyright act, 17 u.S.C. As amended January 2003. The protection	includes, without limitation, the overall form, arrangement and composition of sorces and elements of the design.	Under such protection, unauthorized use of these drawings and specifications may	resur in cessation or construction, building seizure, and/or monetary liability.

AGENCY 75087 St. Texas Goliad A OFFICE ш Rockwall, 810 THE FI

EXTERIOR	FINISH	SCHEDULE:

A BRICK, MFG-ACME, MODULAR SIZE, COLOR – OXFORD PLACE B HARDIE BOARD SIDING, COLOR: ARCTIC WHITE

C HARDIE BOARD, FASCIA & TRIM COLOR – KHAKI BROWN

D STANDING SEAM MTL. ROOF SYSTEM, BERRIDGE OR E.Q., COLOR - CHARCOAL GRAY

(E) wood shutters, color – stain walnut

F ENTRY DOORS AS SELECTED BY OWNER

G WINDOW, 1" INSULATED, LOW 'E' 30% TINTED GRAY, FRAME COLOR - BLACK

COMPOSITION ASPHALT ROOF, TYP., (2701bs), COLOR – BLACK

PREFINISHED ALUMINUM GUTTER & DOWNSPOUT, COLOR – MATCH TRIM COLOR

GABLE END, 8" DECOR. WOOD TRIM COLOR: KHAKI

L 12X12 OR 8X8 WOOD POST, COLOR - STAIN WALNUT

 $\left[M \right]$ 2X wood trim @ decor. Columns

N STEEL TUBE RAILING SYSTEM, COLOR – BLACK

122'-0" T.O. PLATE 118'-8" T.O. WINDOW

113'-8" B.O. WINDOW 109'-0" T.O. WINDOW


102'-0" B.O. WINDOW 100'-0" T.O. ROOF

THE FITE AGENCY LEGAL DESCRIPTION AND OR ADDRESS: THE FITE AGENCY, LLC. DOCUMENT #20180000022302 O.P.R.R.C.T. <u>OWNER</u> The Fite Agency 2701 Sunset Ridge Ste.104 Rockwall, TX 75087

Carroll Architects, INC. 750 E. Interstate 30 #110 Rockwall, TX 75087 P: 972-732-6085 E: jc@carrollarch.com ATTN: Jeff Carroll

CITY OF ROCKWALL CASE NUMBER: SP-2019-046

<u>APPLICANT</u>



THE FITE AGENCY

Sunset Ridge ste. 104 wall, TX. 7508

Ľ

2701

EXTERIOR ELEVATIONS

DATE:	SF	IEET NO:
	JUL 2019	
PROJECT NO:		
	2018055	
DRAWN BY:		A501
CHECKED BY:		



CITY OF ROCKWALL

PLANNING AND ZONING COMMISSION CASE MEMO

PLANNING AND ZONING DEPARTMENT 385 S. GOLIAD STREET • ROCKWALL, TX 75087 PHONE: (972) 771-7745 • EMAIL: PLANNING@ROCKWALL.COM

TO:	Planning and Zoning Commission
DATE:	January 14, 2020
APPLICANT:	Jeff Carroll; Carroll Architects, Inc.
CASE NUMBER:	SP2019-047; Site Plan for Lot 1-M, Bodin Industrial Tract

SUMMARY

Discuss and consider a request by Jeff Carroll of Carroll Architects, Inc. on behalf of the owner Brad Bacon of Bacon Property, LLC for the approval of a site plan for an office/warehouse building on a 3.57-acre parcel of land identified as Lot 1-M of the Bodin Industrial Tract, City of Rockwall, Rockwall County, Texas, zoned Light Industrial (LI) District, situated within the IH-30 Overlay (IH-30 OV) District, addressed as 2055 Kristy Lane, and take any action necessary.

BACKGROUND

The subject property was annexed on May 5, 1980 by *Ordinance No. 80-09*. Additionally, the subject property was zoned from an Agricultural (AG) District to a Light Industrial (LI) District on August 4, 1980 by *Ordinance No. 80-18* (*PZ1980-008-01*).

PURPOSE

On December 13, 2019, the applicant -- *Jeff Carroll of Carroll Architects, Inc.* -- submitted an application requesting approval of a site plan for the purpose of constructing a ~20,823 SF, single-story office/warehouse facility. The proposed site plan also indicates a ~11,590 SF facility as a future expansion on the site. The expansion will require submittal and approval of an amended site plan.

ADJACENT LAND USES AND ACCESS

The subject property is located within the cul-de-sac of Kristy Lane and is addressed as 2055 Kristy Lane. The land uses adjacent to the subject property are as follows:

- <u>North</u>: Directly north of the subject property are two (2) businesses (*i.e. Rockwall Credit Services & Multi-Metal & MFG Co., Inc.*) on a 4.738-acre tract of land that fronts IH-30. Both of these properties are zoned Light Industrial (LI) District. Beyond these properties is IH-30.
- <u>South</u>: Directly south of the subject property are two (2) separate properties each with businesses (*i.e. Hawn Holdings LC*) addressed as 2040 & 2050 Kristy Lane, and zoned Light Industrial (LI) District. Beyond these properties is a four (4) acre vacant tract of land located within the Bodin Industrial Tract.
- *East*: Directly east of the subject property are three (3) properties: Cooper Canyon Homes, LLC and Collin G Properties (vacant tract) zoned Light Industrial (LI) District, and Rockwall Credit Services zoned Planned Development District 31 (PD-31).

<u>West</u>: Directly west of the subject property are two (2) businesses (*i.e. Hemisphere Brewing & Xcel Metal Finishing*) on 3.215-acres of land. Both of these properties are zoned Light Industrial (LI) District and located within the Bodin Industrial Tract.

DENSITY AND DIMENSIONAL REQUIREMENTS

According to Section 1, *Land Use Schedule*, of Article IV, *Permissible Uses*, of the Unified Development Code (UDC), office/warehouse facilities are permitted *by-right* land uses in a Light Industrial (LI) District. The subject property proposes two (2) points of ingress and egress at the cul-de-sac of Kristy Lane. Other than the variances and exceptions being requested, the submitted site plan, landscape plan, treescape plan, photometric plan, and building elevations generally conform to the technical requirements contained within the UDC for a property located within the IH-30 Overlay (IH-30 OV) District and a Light Industrial (LI) District. A summary of the density and dimensional requirements for the subject property are as follows:

Ordinance Provisions	Zoning District Standards	Conformance to the Standards
Minimum Lot Area	12,500 SF	x>3.57-acres; In Conformance
Minimum Lot frontage	100-Feet	x> 178-feet; In Conformance
Minimum Lot Depth	125-Feet	x>490-feet; In Conformance
Minimum Front Yard Setback	25-Feet	x>25-feet; In Conformance
Minimum Rear Yard Setback	0-Feet + ½ H	x>93-feet; In Conformance
Minimum Side Yard Setback	0-Feet + ½ H	x>65-feet; In Conformance
Maximum Building Height	60-Feet	x=33.0-feet; In Conformance
Max Building/Lot Coverage	60%	x=13.4%; In Conformance
Minimum Masonry Requirement	90%	x>90%; Variance Required for Metal Construction
Minimum Number of Parking Spaces	1:300 = 42 & 1:1000=9	x=123; In Conformance
Minimum Stone Requirement	20% Each Facade	x=0%; Three (3) Sides - Variance Required
Minimum Landscaping Percentage	15%	x=30.49%; In Conformance
Maximum Impervious Coverage	90-95%	x<70%; In Conformance

CONFORMANCE WITH THE CITY'S CODES

Subsection 5.02, *Light Industrial (LI) District*, of Article V, *District Development Standards*, of the Unified Development Code (UDC), states that the "*Light Industrial (LI) District* is a zoning district intended to create a limited industrial zone that provides for modern types of industrial land uses." The proposed office/warehouse facility is a permitted land use in the Light Industrial (LI) District. Additionally, all operations will be indoors with no outside storage of materials unless properly screened or buffered. The code goes on to say that "locations for these types of industrial land uses are typically a minimum of two (2) acres and average of five (5) to ten (10) acres." The subject property generally meets this guideline with 3.57-acres; however, this type of development should also incorporate open space and significant amounts of land dedicated to landscaping. With this being said, the applicant has indicated to staff that the operation will have approximately 50 vehicles used for business purposes that will be parked overnight at the rear of the property. The UDC defines service vehicles being stored on a lot overnight or for more than 24 hours as outside storage.

Subsection 5.02, *Landscape Screening*, of Article VIII, *Landscape and Fence Standards*, of the Unified Development Code (UDC), states that "...outside storage areas shall be screened from all public streets, open space, adjacent properties ...in accordance with the requirements of Subsection 1.05, *Screening Standards*, of Article V, *District Development Standards*." As an alternative, the Planning and Zoning Commission may approve an alternative screening method that incorporates one (1) of the following options:

- (1) <u>Alternative #1</u>. A wrought iron fence and three (3) tiered screening (i.e. small to mid-sized shrubs, large shrubs or accent trees, and canopy trees) along the entire length of the adjacency. The canopy trees shall be placed on 20-foot centers.
- (2) <u>Alternative #2</u>. A wrought iron fence with a mix of two (2) rows of staggered mature evergreen trees and one (1) row of deciduous canopy trees (a minimum six [6] caliper inches) along the entire length of the adjacency. All trees will be planted on 20-foot centers.

In this case, the applicant is requesting <u>Alternative #1</u> that incorporates the three (3) tiered screening system along the entire northern property boundary (*i.e. rear*); however, the applicant is providing a chain-link fence with vinyl coating for the subject property and is requesting the use of a chain-link fence rather than a wrought-iron fence along the rear property boundary. Staff should note that while the proposed chain-link fence is not permitted in conjunction with the screening request, vinyl coated chain-link fences are permitted within the Light Industrial (LI) District. The applicant has provided a letter requesting an exception for the use of a chain-link fence rather than a wrought iron fence. With this being said, the proposed landscape screening is a discretionary approval for the Planning and Zoning Commission upon a determination that the provided screening will achieve the intent of the screening ordinance. This has been included as a condition of approval in this case memo.

VARIANCES/EXCEPTIONS REQUESTED BY THE APPLICANT

Based on the information submitted by the applicant, staff has identified the following exceptions and variances to the requirements of the IH-30 Overlay (SOV) District and the Unified Development Code (UDC):

- (1) Building Materials.
 - (a) Primary Materials. According to Section 6.02.C.1.a, General Overlay District Standards, of Article V, District Development Standards, of the UDC, requires each exterior wall of a building's façade shall consist of a minimum of 90% Primary Materials and/or a maximum of 10% Secondary Materials -- excluding doors and windows. In this case, the applicant is constructing a metal building and does not meet this standard on three (3) sides of the structure (*i.e. north,* east, & west facades). Staff should note that this is not an uncommon request with larger industrial buildings; however, the building is located within the IH-30 OV.
 - (b) Stone. According to Section 6.02.C.1.a.1, General Overlay District Standards, of Article V, District Development Standards, of the UDC, a minimum of 20% natural or quarried stone is required on all building façades. In this case, the applicant is providing stone on the front façade (*i.e. south elevation*), but does not meet this standard on three (3) sides of the structure (*i.e. north, east, & west facades*). With this being a metal building, this is not an uncommon request for this type of construction.
 - (c) Secondary Materials. According to Section 6.02.C.1.b, General Overlay District Standards, of Article V, District Development Standards, of the UDC, are any material that is not a Primary Material and that does not exceed more than ten (10) percent of the building's façade. Secondary Materials are further identified as aluminum composite materials (*i.e. ACM panels*), metal panels, acrylic products (*i.e. EIFS products*) cast stone, cultured stone or other materials identified by the Director of Planning and Zoning or his/her designee. In this case, the applicant is providing a 23.5% exterior wood panel system at the primary entrance to the facility (*i.e. south facing façade*).
- (2) Building Articulation.

- (a) Secondary Building Façades. According to Section 5.01.C.2, General Industrial District Standards, of Article V, District Development Standards, of the UDC, secondary facades require projections associated with entryways and architectural elements. Specifically, the secondary architectural/entryway elements are required to extend a minimum of 15% above the top of the wall and a minimum of 15% from the walls surface. In this case, the proposed building does not incorporate vertical projections nor does the building design meet the horizontal projection standards of the secondary façades (*i.e. north, east, & west*).
- (b) Four (4) Sided Architecture. According to Section 6.02.C.1.a, General Overlay District Standards, of Article V, District Development Standards, of the UDC, the code states that all buildings shall be architecturally finished on all four (4) sides utilizing the same materials, detailing, articulation and features. In this case, the applicant is constructing a metal building and does not meet this standard on three (3) sides of the structure (*i.e. north, east, & west facades*).
- (3) Landscape Screening Fence.
 - (a) Screening Fence. According to Subsection 5.02, Landscape Screening, of Article VIII, of the Unified Development Code (UDC), states that "...outside storage areas shall be screened from all public streets, open space, and adjacent properties...or outside storage area in accordance with the requirements of Subsection 1.05, Screening Standards, of Article V, District Development Standards. As an alternative, the Planning and Zoning Commission may approve an alternative screening method as noted in staff's report.

According to Section 9, *Exceptions and Variances*, of Article XI, *Development Applications and Review Procedures*, of the Unified Development Code (UDC), and unless otherwise specified by the UDC, "(a)n applicant may request the Planning and Zoning Commission grant an exception to the provisions contained in the Unified Development Code (UDC)" or "a variance to any provision contained in <u>Section 6.02, General Overlay District Standards</u>, where unique or extraordinary conditions exist or where strict adherence to the technical requirements of this section would create an undue hardship." In cases where variances or exceptions are being requested, the applicant shall provide compensatory measures that directly offset the requested exception or variance. In this case, the applicant has provided letters explaining the exceptions and variances being requested and the proposed compensatory measures for the requested exceptions and variances; however, staff should note that some of the compensatory measures listed by the applicant are already required by the Unified Development Code (UDC), and therefore could not be considered compensatory measures. The compensatory measures listed by the applicant that are not already required by the Unified Development Code (UDC) are summarized as follows:

- (a) 15% more landscaping in the front area. This represents a 100% increase over the requirement.
- (b) The incorporation of a raised berm, shrubs, and five (5) additional trees in the front of the subject property.

Staff should also note the number of compensatory measures listed by the applicant does not meet the exact requirements of the ordinance; however, the Planning and Zoning Commission is tasked with determining if the compensatory measures properly off-set the requested variances. This is a discretionary decision for the Planning and Zoning Commission that require approval by a super majority vote (*i.e. a three-fourths vote of those members present*), with a minimum of four (4) votes in the affirmative required for approval. In the event that the exception is denied, the applicant has the ability to appeal the Planning and Zoning Commission's decision to the City Council by filing a written request with the Planning and Zoning Department.

CONFORMANCE WITH OURHOMETOWN VISION 2040 COMPREHENSIVE PLAN

The Future Land Use Plan adopted with the OURHometown Vision 2040 Comprehensive Plan (Comp Plan) indicates that the subject property is located within the IH-30 Corridor District which is "... the primary retail corridor for the City of Rockwall. Currently the corridor is approximately 55% developed, with the remaining 45% being vacant or raw land. The Corridor acts as the western gateway for both the City and County of Rockwall, and has land uses that include retail, personal services, medical, and industrial." Additionally, the Special Commercial Corridor (SC) designation "... is intended to provide an area for commercial/retail...activity centers that are intended to support and serve the entire region." (Ch. 1; Land Use Plan) In this case, the applicant's request does not conform to the development referred to in the Comprehensive Plan; however, the development is going into an existing industrial park that is already zoned for the proposed land use. According to the Comprehensive Plan, "(t)he Commercial/Industrial land use category typically is characterized by smaller business and industrial land uses that are focused around assembly, manufacturing and fabrication. This designation may also accommodate land uses that require outside storage. These areas are also appropriate for small business and business incubator arrangements. Land uses under this designation should be heavily screened by landscaping and should be separated from other land uses using large buffers and roadways." While the adjacent properties are zoned Light Industrial (LI) District, they were annexed at the same time as the subject property and these properties were developed prior to the adoption of the IH-30 Overlay (IH-30 OV) District, and may have outside storage that does not meet today's standards. With this being said, the applicant is proposing to install a three (3) tiered landscape screening system at the rear of the property for the purpose of screening the outside storage of the service vehicles to accomplish the screening required by the Comprehensive Plan and Unified Development Code (UDC).

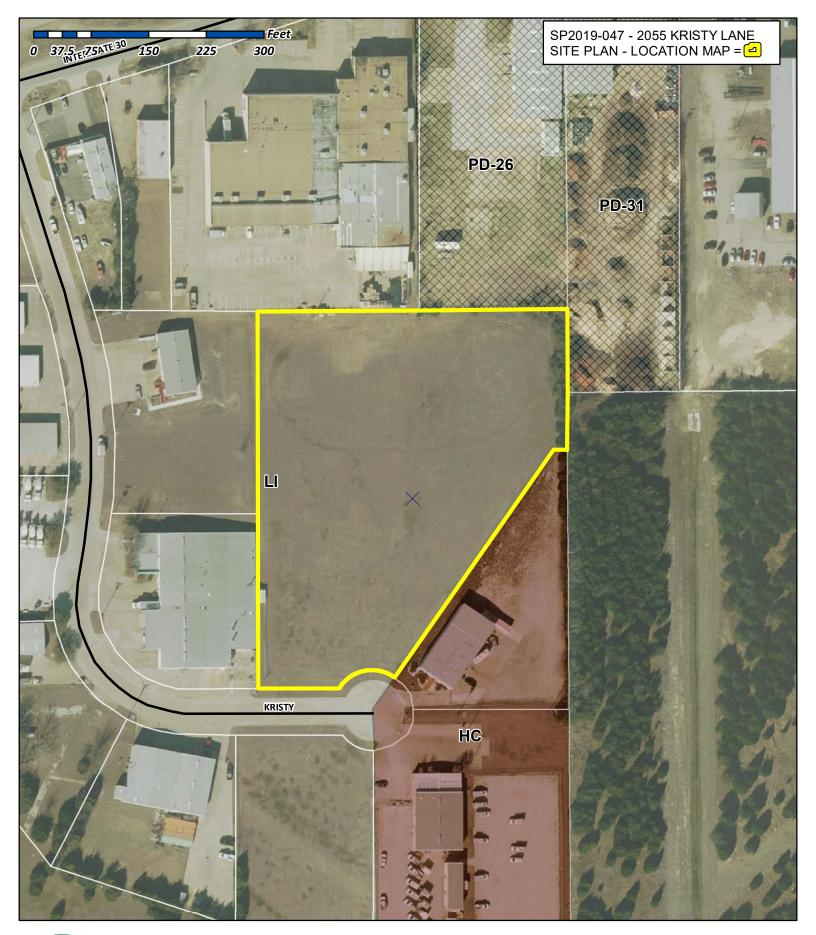
ARCHITECTURAL REVIEW BOARD (ARB)

On December 30, 2019, the Architectural Review Board (ARB) did not meet due to lack of a quorum; therefore, the ARB will provide the Planning and Zoning Commission with recommendations at the *January 14, 2020* Planning and Zoning Commission meeting.

CONDITIONS OF APPROVAL

If the Planning and Zoning Commission chooses to approve the applicant's request, then staff would propose the following conditions of approval:

- (1) All staff comments provided by the Planning, Engineering and Fire Department must be addressed prior to the submittal of a building permit;
- (2) Approval by the Planning and Zoning Commission of all exceptions and variances requested as outlined in staff's report;
- (3) Approval by staff of a revised landscape plan meeting the requirements for screening of the outside storage and the truck dock areas; and,
- (4) Any construction resulting from the approval of this site plan shall conform to the requirements set forth by the Unified Development Code (UDC), the International Building Code (IBC), the Rockwall Municipal Code of Ordinances, city adopted engineering and fire codes and with all other applicable regulatory requirements administered and/or enforced by the state and federal government.





City of Rockwall Planning & Zoning Department 385 S. Goliad Street

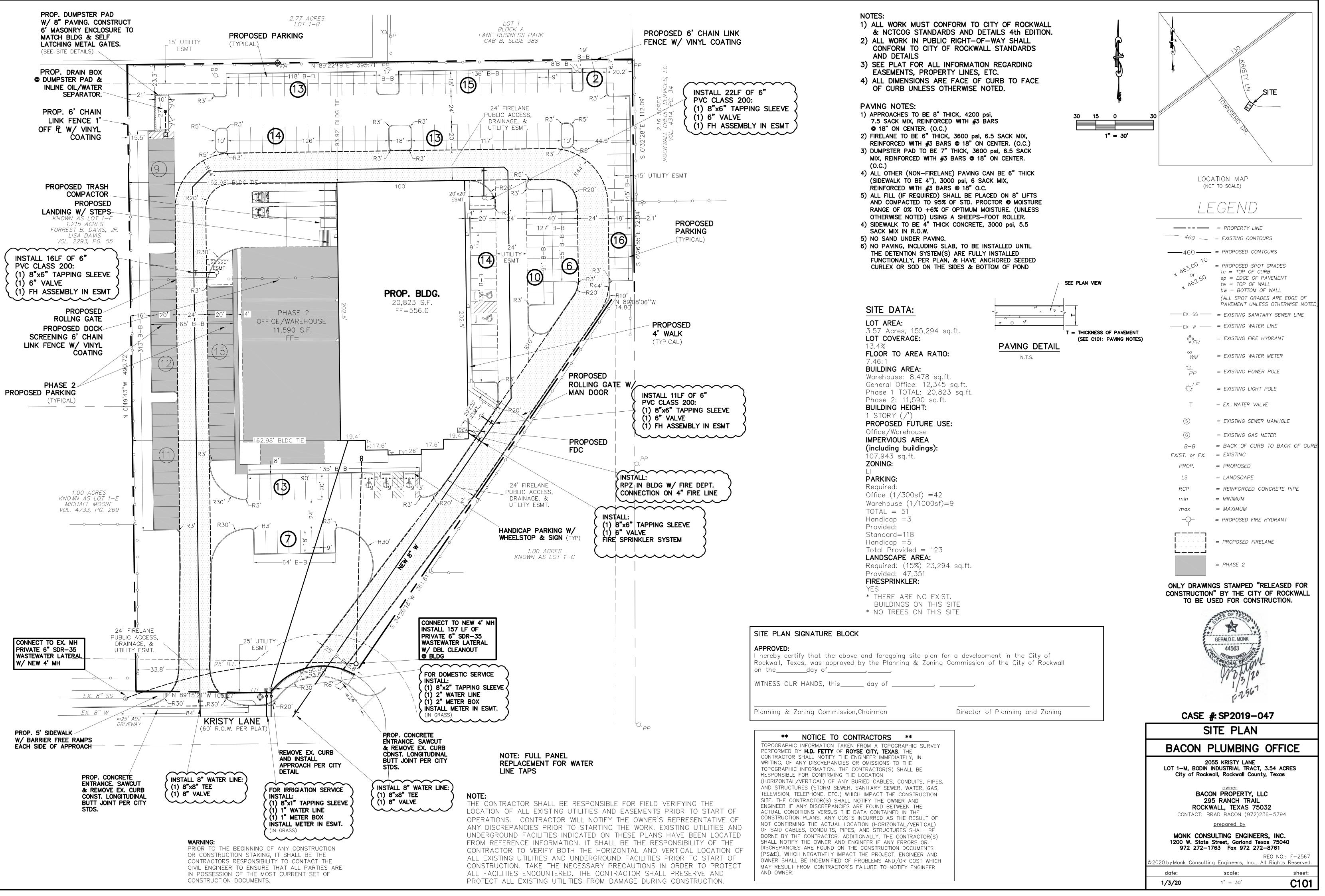
Planning & Zoning Departme 385 S. Goliad Street Rockwall, Texas 75032 (P): (972) 771-7745 (W): www.rockwall.com The City of Rockwall GIS maps are continually under development and therefore subject to change without notice. While we endeavor to provide timely and accurate information, we make no guarantees. The City of Rockwall makes no warranty, express or implied, including warranties of merchantability and fitness for a particular purpose. Use of the information is the sole responsibility of the user.

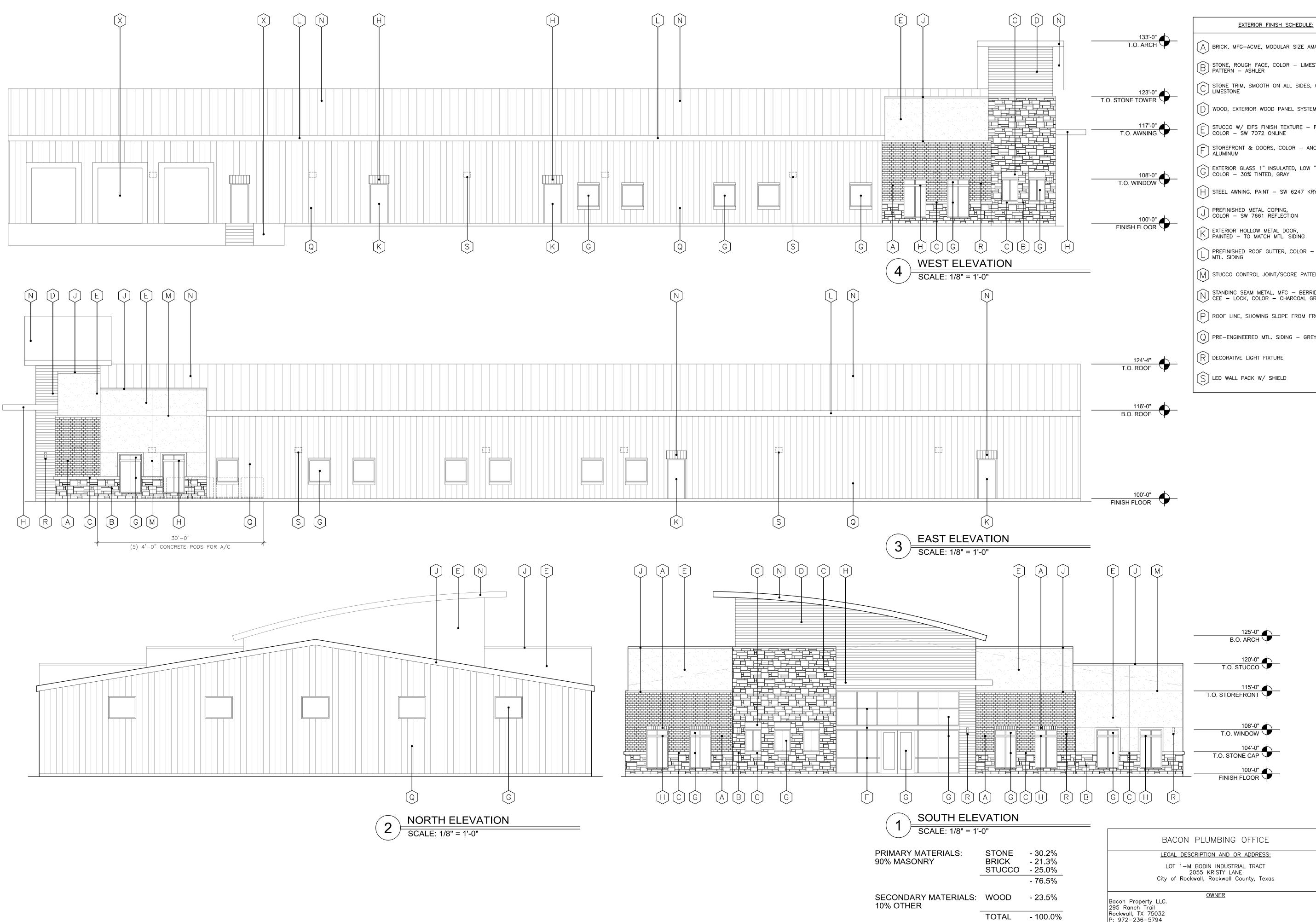


	DEVELOPM IT APP City of Rockwall Planning and Zoning Depa 385 S. Goliad Street Rockwall, Texas 75087	artment	ION PL <u>NC</u> CT SIC DII CT	NTE: THE APPLICATION Y UNTIL THE PLANNIN SNED BELOW. RECTOR OF PLANNING Y ENGINEER:	IS NOT CONSIL IG DIRECTOR A	P2019-047 DERED ACCEPTED BY THE ND CITY ENGINEER HAVE
Please check the a	ppropriate box below to indicate the type	e of develop	ment request	(Resolution No. 0	5-22) [SELE	CT ONLY ONE BOX]:
Platting Application Fees: [] Master Plat (\$100.00 + \$15.00 Acre) ¹ [] Preliminary Plat (\$200.00 + \$15.00 Acre) ¹ [] Final Plat (\$300.00 + \$20.00 Acre) ¹ [] Replat (\$300.00 + \$20.00 Acre) ¹ [] Amending or Minor Plat (\$150.00) [] Plat Reinstatement Request (\$100.00) Site Plan Application Fees: [] Site Plan (\$250.00 + \$20.00 Acre) ¹ [] Amended Site Plan/Elevations/Landscaping Plan (\$100.00)			 Zoning Application Fees: Zoning Change (\$200.00 + \$15.00 Acre)¹ Specific Use Permit (\$200.00 + \$15.00 Acre)¹ PD Development Plans (\$200.00 + \$15.00 Acre)¹ Other Application Fees: Tree Removal (\$75.00) Notes: In determining the fee, please use the exact acreage when multiplying by the per acre amount. For requests on less than one acre, only the "base fee" is required. 			
PROPERTY INFO	DRMATION [PLEASE PRINT]					
Address	2055 KRIGTY LA	1.				
Subdivision	BodIN INDUSTRIAL -	TRACT	r -	Lot	1	Block
General Location	I-30 : Kristy L	N.				
ZONING, SITE P	LAN AND PLATTING INFORMATIC	ON [PLEASE PI	RINT]			
Current Zoning	LI		Current Us	e N/A		
Proposed Zoning	SAME		Proposed Us	e OFFILE	/ WARE	EHOUSE
Acreage	3.57 tc. Lots [0	Current]	ONE	CONCERNENT OF THE OWNER OWNER OF THE OWNER	[Proposed]	
[] Required for P 212.009 of the	lats: By checking the box at the left you agree Local Government Code.	e to waive the	e statutory time	e limit for plat appro	oval in accord	ance with Section
OWNER/APPLIC	CANT/AGENT INFORMATION [PLEAS	SE PRINT/CHEC	CK THE PRIMARY	CONTACT/ORIGINAL	SIGNATURES	ARE REQUIRED]
[] Owner	BACON PROPERTY, LLC		[X] Applicant			HI TECTS, INC.
Contact Person	BRAD BACON	C	Contact Person			
Address	295 RANCHTRAIL		Address	150.00		TATE 30
	0			6te: 11		
City, State & Zip Phone	ROCKWALL TY 750;	32 Ci	ity, State & Zip		K-SIM CONTRACTOR STORES	75087
	214.280.2296 BCALO 2405 1210		Phone E Mail	110 10		
	Bradeeveryonelovesba	CON, CON	C-IVIAII	Juli	+110UA	rc4.com
Before me, the undersig	CATION [REQUIRED] med authority, on this day personally appeared ication to be true and certified the following:	EFF G	APROLL	[Owner/Applicant	Name] the u	ndersigned, who stated the
the application fee of \$, 20 By signing the public. The City is associated or in response	m the owner, or duly authorized agent of the own , to cover the cost of this application this application I agree that the City of Rockwall (i.e. also authorized and permitted to reproduce any of e to a request for public information."	ation, has been e. "City") is aut	n paid to the City thorized and peri	of Rockwall on this the nitted to provide infor	e day of mation contain	of

Given under my hand and seal of office on this the _	day of, 20	
Owner's/Applicant's Signature		
Notary Public in and for the State of Texas		My Commission Expires


DEVELOPMENT APPLICATION . CITY OF ROCKWALL . 385 SOUTH GOLIAD STREET . ROCKWALL, TX 75087 . [P] (972) 771-7745 . [F] (972) 771-7727





N J		EXTERIOR FINISH SCHEDULE:
-	133'-0" T.O. ARCH	A BRICK, MFG-ACME, MODULAR SIZE AMARETTO
		B STONE, ROUGH FACE, COLOR – LIMESTONE PATTERN – ASHLER
	123'-0" T.O. STONE TOWER	\bigodot stone trim, smooth on all sides, color – Limestone
	1.0. STONE TOWER 4	D wood, exterior wood panel system
	117'-0" T.O. AWNING	E STUCCO W/ EIFS FINISH TEXTURE - FINE, COLOR - SW 7072 ONLINE
		F STOREFRONT & DOORS, COLOR - ANODIZED
-	108'-0" T.O. WINDOW	G EXTERIOR GLASS 1" INSULATED, LOW "E", COLOR – 30% TINTED, GRAY
		H STEEL AWNING, PAINT - SW 6247 KRYPTON
_	100'-0"	PREFINISHED METAL COPING, COLOR – SW 7661 REFLECTION
	FINISH FLOOR	K EXTERIOR HOLLOW METAL DOOR, PAINTED – TO MATCH MTL. SIDING
H		PREFINISHED ROOF GUTTER, COLOR – TO MATCH MTL. SIDING
		M STUCCO CONTROL JOINT/SCORE PATTERN
		N STANDING SEAM METAL, MFG – BERRIDGE; CEE – LOCK, COLOR – CHARCOAL GREY
		P ROOF LINE, SHOWING SLOPE FROM FRONT TO BACK
		Q PRE-ENGINEERED MTL. SIDING - GREY
	124'-4" T.O. ROOF	R DECORATIVE LIGHT FIXTURE
		S LED WALL PACK W/ SHIELD
	B.O. ROOF	

BACON PLUMBING OFFICE		
LEGAL DESCRIPTION AND OR ADDRESS:		
LOT 1—M BODIN INDUSTRIAL TRACT 2055 KRISTY LANE City of Rockwall, Rockwall County, Texas		
OWNER		
Bacon Property LLC. 295 Ranch Trail Rockwall, TX 75032 P: 972-236-5794		
<u>APPLICANT</u> Carroll Architects, INC. 750 E. Interstate 30 #110 Rockwall, TX 75087 P: 972-732-6085 E: jc@carrollarch.com		
CITY OF ROCKWALL CASE NUMBER SP-2019-047		
57-2019-047		



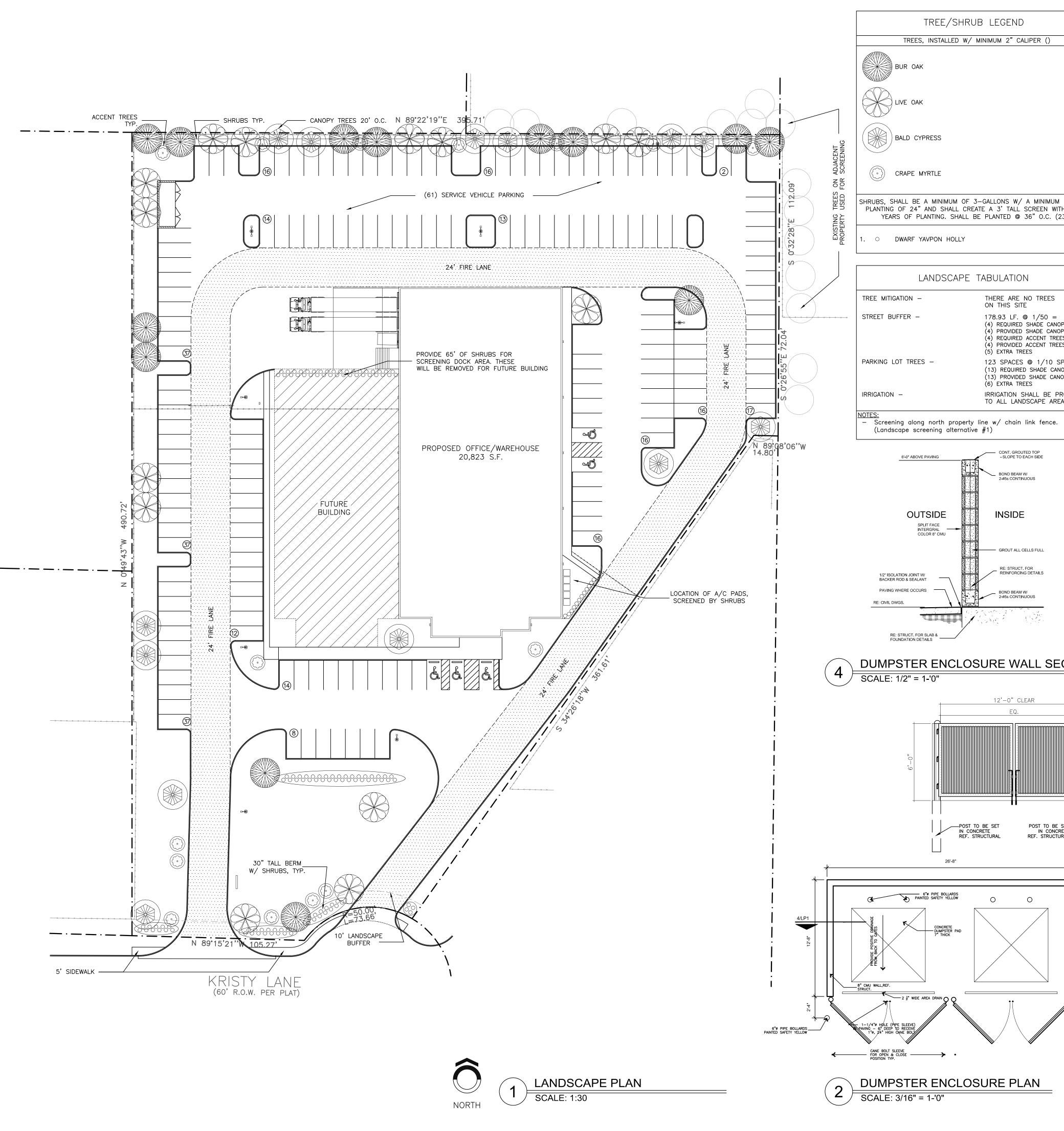
EXTERIOR ELEVATIONS

DATE:	:	SHEET NO:
	JUN 2019	
PROJECT NO:		
	2019037	
DRAWN BY:		A501
CHECKED BY:		

JMBING \overline{O} OFFI exas ane Ш Rockwall, **A** ם Kristy CON 0 R CORP(

S





]	
	SITE DAT.	A TABLE
	SITE AREA	3.57 ACRES (155,294 S.F.)
	ZONING	L1-INDUSTRIAL
	PROPOSED USE	OFFICE/WAREHOUSE
	PROPOSED BUILDING AREA	20,823 S.F.
	LOT COVERAGE	13.4%
	FLOOR TO AREA RATIO	0.134 : 1
	BUILDING HEIGHT MAX.	60'-0"
M HEIGHT @	PARKING	TABLE
ITHIN TWO (230)	OFFICE PARKING	1/300 SF = 42
· · ·	WAREHOUSE PARKING	1/1000 SF = 9
	PARKING REQUIRED	51 SPACES (3 ADA)
	PARKING PROVIDED	123 SPACES (5 ADA)
	LANDSCAPE	TABULATION
: IOPY TREES	GROSS AREA	3.57 ACRES (155,294 S.F.)
IOPY TREES EES	REQUIRED LANDSCAPE AREA- 15% OF 155,294 S.F.	23,294 S.F.
EES SPACES =	PROVIDED LANDSCAPE AREA- 30.5% OF 155,294 S.F.	47,351 S.F.
NOPY TREES	IMPERVIOUS COVERAGE- 69.5% OF 155,294 S.F.	107,943 S.F.
PROVIDED EAS.	<u>NOTES:</u> — Irrigation shall be provided to a — There is no tree mitigation for	all landscaped areas.
	existing trees on this property. — All perimeter parking are within	
	 INSPECTIONS W/ TESTING LAB, ALL BUILDING ENTRANCES AND ACCESSIBLE, SIDEWALK AND RA MAXIMUM REQUIRED SLOPE NO NOTES & DETAILS. LANDSCAPE SUBCONTRACTORS DISTURBED AREAS. LANDSCAPE SUBCONTRACTORS SYSTEM AND PLANS THAT MEE REQUIRED LANDSCAPE AREAS S AUTOMATIC UNDERGROUND IRRI THAT A HOSE BIB SYSTEM MAY LANDSCAPE AREA IS LESS THA WHEN ALL PORTIONS OF THE A HOSE ATTACHMENT. SYSTEM SH RAINSTAT. ALL AREAS NOT SHOWN AS SF HYDROMULCHED BERMUDA, EXC 9. OWNER MAY SUBSTITUTE TYPES SELECT TYPES FROM CITY APP 10. CONTRACTOR SHALL SUPPLY S 11. CONTRACTOR TO VERIFY LOCAT OWNER. 	AMP SLOPES SHALL NOT EXCEED THE T REQUIRING HANDRAILS, SEE TAS SHALL PROVIDE STABILIZATION OF ALL SHALL PROVIDE AN IRRIGATION T ALL CITY REQUIREMENTS. SHALL BE IRRIGATED BY AN IGATION SYSTEM; PROVIDED HOWEVER, Y BE USED FOR IRRIGATION WHEN A N 1,000 SQUARE FEET IN SIZE AND AREA ARE WITHIN 50-FEET OF A HALL HAVE FREEZE GUARD AND PECIFIC PLANT MATERIAL SHALL BE CEPT FOR UNDISTURBED SITE AREA. S OF TREES. THE OWNER SHALL ROVED TREE LIST ORDINANCE. LEEVES AS NEEDED FOR IRRIGATION.
	RALLY COLORED 8" SPLIT FACE CMU (SEALED BOTH SI	
	ME-A-PELL 200 SERIES 660- MFR: CHEMPROBE OR I DP WATER-REPELLENT SEALER - MFR.: W.R. GRACE & ALERS SHALL BE INSTALLED PER MANUFACTURES SPECI	CO.) ALL
	POST TO BE S IN CONCRE	
Ť		LOSURE ELEVATION
	SCALE: 3/16" = 1-'0"	

BACON PLUMBING OFFICE LEGAL DESCRIPTION AND OR ADDRESS: LOT 1-M BODIN INDUSTRIAL TRACT 2055 KRISTY LANE City of Rockwall, Rockwall County, Texas OWNER Bacon Property LLC. 295 Ranch Trail Rockwall, TX 75032 P: 972-236-5794 APPLICANT Carroll Architects, INC. 750 E. Interstate 30 #110 Rockwall, TX 75087 P: 972-732-6085 E: jc@carrollarch.com <u>CITY OF ROCKWALL CASE NUMBER</u> SP-2019-047

•

ISUE: OWNER REVIEW: 09-13-2019 OWNER REVIEW: 09-13-2019 DESUBMISSION: 01-07-2020 RESUBMISSION: 01-07-2020 These drawings and specifications are copyrighted and subject of copyright protection as an "architectural work" under the copyright of the copyright protection as an "architectural work" under set and elements of the design. The compation of protection, uncuthorized use of these drawings and specifications more present on construction. Under such protection. Under such protection. The copyright of the design. The copy

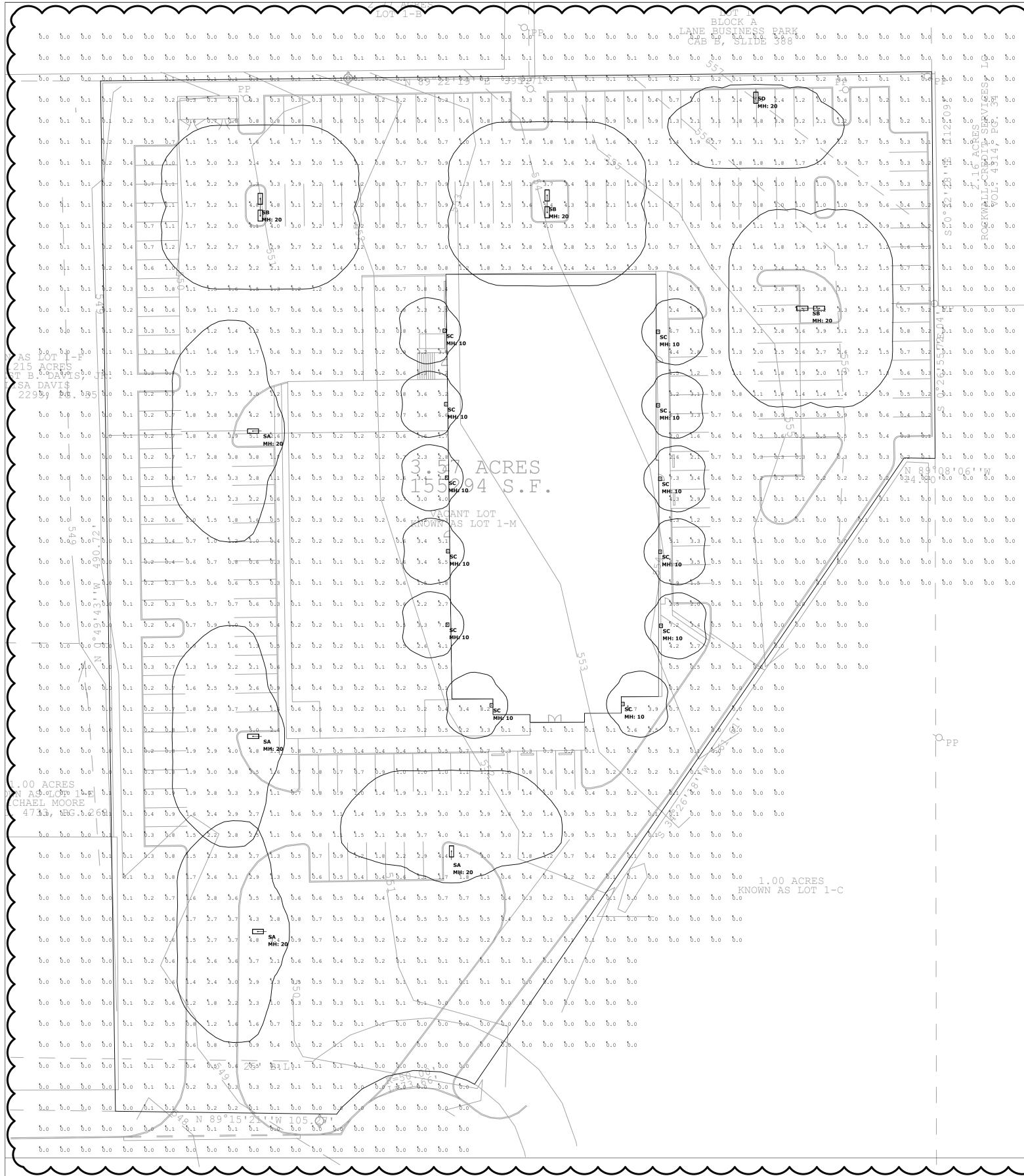
> UMBING \mathbf{O} LL LL S σ Ο ane × Ð Rockwall, Kristy Z O Ŷ O \bigcirc A M COB

S

CARROIL architects 350 E. Interstate 30 Suite 110 Rockwall, TX 75087 t: 972-732-6085 f: 972-732-8058

LANDSCAPE PLAN

DATE: SHEET NO: JUN 2019 PROJECT NO: 2019037 DRAWN BY: LP1 CHECKED BY:



ELECTRICAL LIGHTING AND POWER NOTES

- ALL WORK SHALL MEET CURRENTLY ADOPTED IBC, IECC AND NEC CODE REQUIREMENTS AS WELL AS ANY CITY ADOPTED AMENDMENTS. LOADING AND BREAKER LAYOUT SHOWN IS BASED ON BEST AVAILABLE DATA. SPECIALTY, MEDICAL OR IT EQUIPMENT AND APPLIANCES, ETC MAY
- NEED SEPARATE CIRCUITS. INSTALLING ELECTRICIAN TO VERIFY ACTUAL EQUIPMENT WATTAGES AND SUPPLY CORRECT EQUIPMENT AS NEEDED.
- 3. ALL RECEPTACLES SHALL BE GFCI PROTECTED IF REQUIRED BY NEC OR AHJ. ALL EXTERIOR RECEPTACLES TO BE GFCI PROTECTED WITH WEATHERPROOF IN-USE COVERS.
- ALL RECEPTACLES IN AREAS GENERALLY OCCUPIED BY CHILDREN INCLUDING CLASSROOMS, PATIENT EXAM ROOMS, WAITING ROOMS,
- RESTROOMS, HALLWAYS AND GYMS TO BE TAMPER-RESISTANT.
- ELECTRICAL CONTRACTOR TO PROVIDE JUNCTION BOX FOR BUILDING SIGNAGE AND PHOTOCELL WITH TIME CLOCK NEXT TO BREAKER PANEL. ALL LIGHTING AND CONTROLS SHALL CONFORM TO CURRENT IECC SECTION C405.2
- EMERGENCY ELECTRICAL SYSTEM AS LOCATED ON THIS PLAN SHALL PROVIDE POWER FOR A DURATION OF NOT LESS THAN 90 MINUTES AND AN INITIAL ILLUMINATION OF AN AVERAGE 1 FOOTCANDLE. EMERGENCY POWER SYSTEM TO BE IN COMPLIANCE WITH IBC SECTION 1006.
- ALUMINUM CONDUCTORS GREATER THAN 2/0 (APPROX 200 AMPS) CAN BE USED FOR THE INDIVIDUAL SERVICE.
- 10. OWNER MAY CHANGE EQUIPMENT MANUFACTURER BUT SHALL KEEP MINIMUM SPECIFICATIONS, UNLESS NOTED OTHERWISE.
- 11. CONTRACTOR TO CONTACT UNDERSIGNED ENGINEER WITH ANY DESIGN PLAN CHANGES.

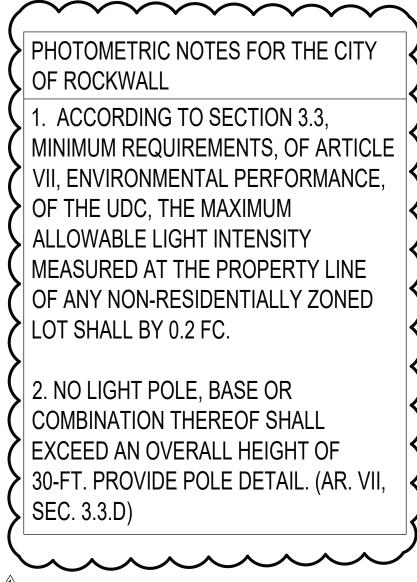
MEP GENERAL NOTES

$\begin{array}{c ccccccccccccccccccccccccccccccccccc$	EXTERIOR LIGHT FIXTURE SCHEDULE	
	MARK EXTERIOR FIXTURE DESCRIPTION	MOU
		HE
	SA LIGHT POLE FIXTURE LITHONIA_DSX1-LED-P6-40K-T3M-M UNTING]-[OPTIONS]-[FINISH]-DM19	
	SB LIGHT POLE FIXTURE LITHONIA_DSX1-LED-P6-40K-T3M-M UNTING]-[OPTIONS]-[FINISH]-DM28	
	SC LED WALL LIGHT LITHONIA_KAXW LED-P1-40K-R4-MVOLT-[OPTIONS]-	[FINISH]
		-
b.6 $b.4$ $b.2$ $b.7$ $b.0$ $b.0$	SD LIGHT POLE FIXTURE LITHONIA_DSX1-LED-P6-40K-T2M-IN HS-[MOUNTING]-[OPTIONS]-[FINISH	
9 <u>0.5</u> b 2 0.1 0.0 9.0 0.0		פאפו ואוס-ני
- 5.6 5.3 5.1 5.0 5.0 5.0		I
1.5 0.7 0.2 0.1 0.0 0.0 0.0	SEE EXTER	RIOR LIGHTING COMCHEC
2.3 1.6 0.7 0.2 0.1 0.0 0.0 0.0	NOTES:	
1.6 b.7 b.2 b.E b.0 b.0 b.0	1. SOLID HATCH ON SYMBOL OR 'EM' LABEL INDICATES EMERGENCY LIGHTING SY	
	 NL' LABEL INDICATES UNSWITCHED NIGHTLIGHT FIXTURE; 'MH' MOUNTING HEIG STD-STANDARD; OS-OCCUPANT SENSOR; DIM-DIMMING. CONTRACTOR TO ENSULATE ENTROPY OF A TO ENTROPY OF A TO	
2.3 1.6 0.8 0.2 0.1 0.0 0.0 0.0	4. ALL FIXTURES SPECIFIED AT 120V-1PH.	
2.2 1.5 0.7 0.2 5.1 0.0 0.0 0.0	* OWNER, TENANT OR ARCHITECT MAY CHANGE EQUIPMENT MANUFACTURER OR SPECIFICATIONS.	USE EXISTING EQUIPME
7 1 0.6 0.3	* CONTACT MARK SCHMULEN FOR MORE INFORMATION ABOUT UNITS SPECIFIED: * CONTACT MARK SCHMULEN WITH ALA FOR MORE INFORMATION ABOUT UNITS S	
b.9 <u>b.5 b.2</u> 0.1 b.0 b.0 b.0		
b.8 b.6 <u>b.4 b.2</u> 0.1 b.0 b.0 b.0		
b.5 b.4 b.3 b.1 b.0 b.0 b.0		
b.3 b.3 b.3 b. <u>2 b.1</u> b.1 b.0 b.0 b.0		
b.2 b.2 bz bz b14 b340 vb.0 b.0 b.0		
b.1 0.1 b.1 b.p b.0 b.0 b.0 b.0		
x b .1 b .1 b .0 b .0 b .0 b .0 b .0 c	PARKING AREA	
5.0 5.0 5.0 5.0 5.0 5.0 5.0 5.0	Illuminance (Fc)	
	Average = 1.50	
	Maximum = 7.3	
δ.ο	Maximum = 7.3 $Minimum = 0.1$	
ō.o 🧹	Avg/Min Ratio = 15.00	
	Max/Min Ratio = 13.00 Max/Min Ratio = 73.00	
δ.ο δ.ο	Max/ Mill Ralio - 73.00	
D _{PP}		
P _{PP}		
		\sim
	PHOTOMETRIC NOTES FOR THE C	
	OF ROCKWALL 1. ACCORDING TO SECTION 3.3,	}
	OF ROCKWALL 1. ACCORDING TO SECTION 3.3, MINIMUM REQUIREMENTS, OF ART	
	OF ROCKWALL 1. ACCORDING TO SECTION 3.3, MINIMUM REQUIREMENTS, OF ART VII, ENVIRONMENTAL PERFORMAN	
	OF ROCKWALL 1. ACCORDING TO SECTION 3.3, MINIMUM REQUIREMENTS, OF ART VII, ENVIRONMENTAL PERFORMAN OF THE UDC, THE MAXIMUM	
	OF ROCKWALL 1. ACCORDING TO SECTION 3.3, MINIMUM REQUIREMENTS, OF ART VII, ENVIRONMENTAL PERFORMAN OF THE UDC, THE MAXIMUM ALLOWABLE LIGHT INTENSITY	TICLE ICE,
	OF ROCKWALL 1. ACCORDING TO SECTION 3.3, MINIMUM REQUIREMENTS, OF ART VII, ENVIRONMENTAL PERFORMAN OF THE UDC, THE MAXIMUM	TICLE ICE,
	OF ROCKWALL 1. ACCORDING TO SECTION 3.3, MINIMUM REQUIREMENTS, OF ART VII, ENVIRONMENTAL PERFORMAN OF THE UDC, THE MAXIMUM ALLOWABLE LIGHT INTENSITY	ICLE ICE,
р _{РР} 	OF ROCKWALL 1. ACCORDING TO SECTION 3.3, MINIMUM REQUIREMENTS, OF ART VII, ENVIRONMENTAL PERFORMAN OF THE UDC, THE MAXIMUM ALLOWABLE LIGHT INTENSITY MEASURED AT THE PROPERTY LIN	ICLE ICE,
р _{РР} 	OF ROCKWALL 1. ACCORDING TO SECTION 3.3, MINIMUM REQUIREMENTS, OF ART VII, ENVIRONMENTAL PERFORMAN OF THE UDC, THE MAXIMUM ALLOWABLE LIGHT INTENSITY MEASURED AT THE PROPERTY LIN OF ANY NON-RESIDENTIALLY ZON	ICLE ICE,
	OF ROCKWALL 1. ACCORDING TO SECTION 3.3, MINIMUM REQUIREMENTS, OF ART VII, ENVIRONMENTAL PERFORMAN OF THE UDC, THE MAXIMUM ALLOWABLE LIGHT INTENSITY MEASURED AT THE PROPERTY LIN OF ANY NON-RESIDENTIALLY ZON LOT SHALL BY 0.2 FC.	ICLE ICE,
	OF ROCKWALL 1. ACCORDING TO SECTION 3.3, MINIMUM REQUIREMENTS, OF ART VII, ENVIRONMENTAL PERFORMAN OF THE UDC, THE MAXIMUM ALLOWABLE LIGHT INTENSITY MEASURED AT THE PROPERTY LIN OF ANY NON-RESIDENTIALLY ZON	ICLE ICE,
	 OF ROCKWALL 1. ACCORDING TO SECTION 3.3, MINIMUM REQUIREMENTS, OF ART VII, ENVIRONMENTAL PERFORMAN OF THE UDC, THE MAXIMUM ALLOWABLE LIGHT INTENSITY MEASURED AT THE PROPERTY LIN OF ANY NON-RESIDENTIALLY ZON LOT SHALL BY 0.2 FC. 2. NO LIGHT POLE, BASE OR COMBINATION THEREOF SHALL 	ICLE ICE,
PP <	 OF ROCKWALL 1. ACCORDING TO SECTION 3.3, MINIMUM REQUIREMENTS, OF ART VII, ENVIRONMENTAL PERFORMAN OF THE UDC, THE MAXIMUM ALLOWABLE LIGHT INTENSITY MEASURED AT THE PROPERTY LIN OF ANY NON-RESIDENTIALLY ZON LOT SHALL BY 0.2 FC. 2. NO LIGHT POLE, BASE OR COMBINATION THEREOF SHALL EXCEED AN OVERALL HEIGHT OF 	ICLE ICE, IE ED
	 OF ROCKWALL 1. ACCORDING TO SECTION 3.3, MINIMUM REQUIREMENTS, OF ART VII, ENVIRONMENTAL PERFORMAN OF THE UDC, THE MAXIMUM ALLOWABLE LIGHT INTENSITY MEASURED AT THE PROPERTY LIN OF ANY NON-RESIDENTIALLY ZON LOT SHALL BY 0.2 FC. 2. NO LIGHT POLE, BASE OR COMBINATION THEREOF SHALL 	ICLE ICE, IE ED

EXTERIOR LIGHT FIXTURE SCHEDULE					
MARK	EXTERIOR FIXTURE	DESCRIPTION	MOUNTING HEIGHT	QTY.	WATTS
SA	LIGHT POLE FIXTURE	LITHONIA_DSX1-LED-P6-40K-T3M-MVOLT-[MO UNTING]-[OPTIONS]-[FINISH]-DM19AS	22	4	163
SB	LIGHT POLE FIXTURE	LITHONIA_DSX1-LED-P6-40K-T3M-MVOLT-[MO UNTING]-[OPTIONS]-[FINISH]-DM28AS	22	3	268
SC	LED WALL LIGHT	LITHONIA_KAXW LED-P1-40K-R4-MVOLT-[OPTIONS]-[FINISH]	10	12	29
SD	LIGHT POLE FIXTURE	LITHONIA_DSX1-LED-P6-40K-T2M-MVOLT HS-[MOUNTING]-[OPTIONS]-[FINISH]-DM19AS	10	1	163
				TOTAL EX	FERIOR WATTAG
SEE EXTERIOR LIGHTING COMCHECK FOR ALLOWABLE EXTERIOR WATT			TERIOR WATTAG		

HATCH ON SYMBOL OR 'EM' LABEL INDICATES EMERGENCY LIGHTING SYSTEM FIXTURE AND REQUIRES EMERGENCY BALLAST EL INDICATES UNSWITCHED NIGHTLIGHT FIXTURE: 'MH' MOUNTING HEIGHT: 'AFF' ABOVE FINISH FLOOR: 'AG' ABOVE GRADE ANDARD: OS-OCCUPANT SENSOR: DIM-DIMMING. CONTRACTOR TO ENSURE COMPATIBLE BALLAST IS PROVIDED TO MATCH SWITCHING AS SHOWN ON PLANS TURES SPECIFIED AT 120V-1PH

, TENANT OR ARCHITECT MAY CHANGE EQUIPMENT MANUFACTURER OR USE EXISTING EQUIPMENT AS APPLICABLE, BUT SHALL KEEP MINIMUM UNIT ATIONS T MARK SCHMULEN FOR MORE INFORMATION ABOUT UNITS SPECIFIED: 972-974-7381.



ALL CONSTRUCTION TO CONFORM TO INTERNATIONAL, STATE AND LOCAL CODES AND ORDINANCES CURRENTLY ADOPTED BY THE AUTHORITY HAVING JURISDICTION (AHJ). CONTRACTORS TO CONFIRM ALL SPECIFICATIONS HEREIN WITH ACTUAL EQUIPMENT IN FIELD PRIOR TO PURCHASE AND INSTALLATION.

REVIEW PLAN SHEET "MEP0 - MEP NOTES" PRIOR TO BIDDING, PERMITTING, AND CONSTRUCTION.

THE INTENT OF THE DRAWINGS HEREIN IS TO REPRESENT A COMPLETE WORKING SYSTEM. ALL BIDDERS SHALL BE RESPONSIBLE FOR PROVIDING AND INSTALLING ALL COMPONENTS NECESSARY TO PROVIDE A COMPLETE WORKING SYSTEM WHETHER SHOWN OR NOT SHOWN ON THE DRAWINGS.

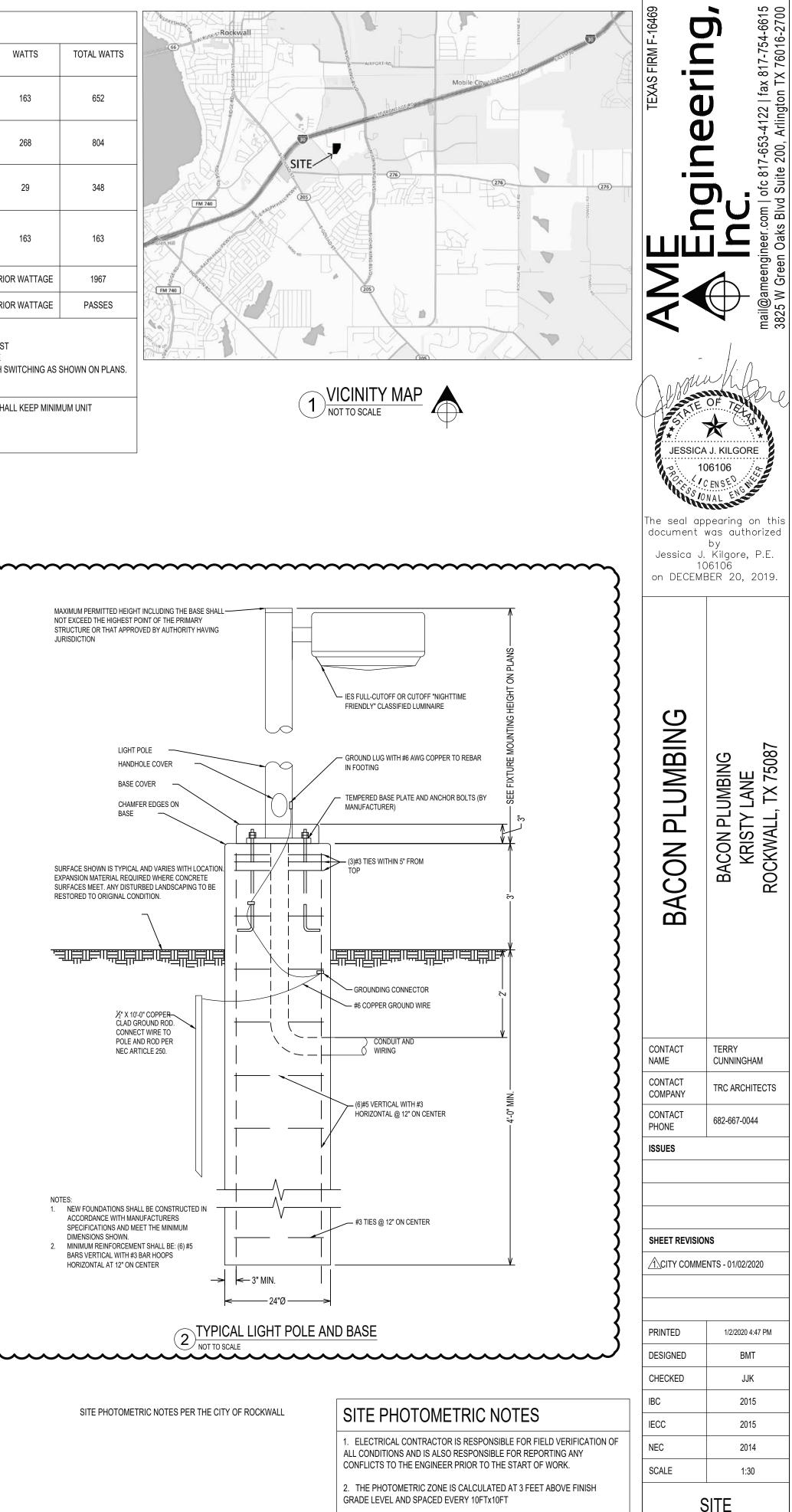
SEE CIVIL AND ARCHITECTURAL PLANS FOR EXACT LOCATIONS AND DIMENSIONS OF ALL FIXTURES AND STRUCTURES.

SEE ARCHITECTURAL FINISH OUT SCHEDULES FOR SPECIFIC MODELS, COLORS AND DESIGN NOT DEFINED HEREIN. WITH OWNER APPROVAL, CONTRACTOR MAY CHANGE SPECIFIED EQUIPMENT BUT SHALL KEEP MINIMUM UNIT SPECIFICATIONS.

CONTRACTOR TO CONTACT AME ENGINEERING, INC. AT 817-653-4122 PRIOR TO ANY SIGNIFICANT DESIGN REVISIONS.

DETAILS LABELED "TYPICAL" ON THE DRAWINGS SHALL APPLY TO ALL SITUATION OCCURRING ON THE PROJECT THAT ARE OR SIMILAR TO THOSE SPECIFICALLY DETAILED. THE APPLICABILITY OF THE DETAIL TO ITS LOCATION ON THE DRAWINGS CAN BE DETERMINED BY THE TITLE OF DETAIL. SUCH DETAILS SHALL APPLY WHETHER OR NOT THEY ARE

REFERENCED AT EACH LOCATION. QUESTIONS REGARDING APPLICABILITY OF TYPICAL DETAILS SHALL BE DETERMINED BY THE ENGINEER OF RECORD.



. THIS PLAN REPRESENTS A SOFTWARE SIMULATED PHOTOMETRIC STUDY OF THE EXTERIOR SITE LIGHTING. IT WAS CREATED UNDER THE ENGINEER'S SUPERVISION: HOWEVER. THE ENGINEER DOES NOT WARRANT THE ACCURACY OF THE SOFTWARE OR LIGHT FIXTURE DATA. VISUAL LIGHTING SOFTWARE WAS USED TO GENERATE THIS DOCUMENT ALONG WITH THE IES DATA FILES PROVIDED BY THE LIGHT FIXTURE MANUFACTURER. THE SIMULATION DOES NOT TAKE INTO EFFECT A CHANGE IN GRADE ELEVATION OR CONTRIBUTION FROM OTHER (NEW/EXISTING) LIGHT SOURCES IN ADJACENT PROPERTIES.

PROJECT

E1.′ 1505

PHOTOMETRIC

LIGHTING PLAN



750 Interstate 30 Suite 110 Rockwall,TX 75087 t: 972-732-6085 f: 972-732-8058

January 7, 2020

Mr. Ryan Miller City of Rockwall Director of Planning City Hall 385 S. Goliad Rockwall, TX 75087

Re: SP2019-047 Variance Requested – **Building, 4-Sided Architecture** Bacon Office/ Warehouse Development Rockwall, TX.

Mr. Miller,

This letter serves as a Request for Variance to the Subsection 6. 02(C)(b), Art. V of the UDC, for **Building, 4-Sided Architecture**.

I believe our project is one of the last undeveloped light industrial lots in this commercial industrial park. There are existing buildings, fences and trees surrounding our lot which considerably block visibility into this site. The only noticeable visibility is directly from Kristy Street. These surrounding existing buildings are constructed with various types of metal building standards.

There is a portion of our property in the back that overlaps in the city's IH-30 Overlay District. As shown on the aerial, there are existing lots with existing buildings that sit on the IH-30 frontage road and are in front of our property, between us and the freeway (again blocking the view), and we do not have any direct access to the IH-30 frontage road.

Building, 4-Sided Architecture Variance. We are requesting a variance to provide architectural design on the front (South Elevation) of our new proposed building only. The sides and rear of our building will have metal siding panel walls for the warehousing portion. The Building design would not be visible by the public on these three sides.

For this variance request we are also proposing to provide more landscaping, shrubs and trees than required for this property and screening the building more.

- 1) We are showing future building expansion on the west side of the new building where articulation and building materials are not conducive to this expansion.
- 2) The east and north side of the proposed building will never be seen by the public view.

- 3) There will be a 6'-0" tall vinyl coated chain link fence surrounding the property for security and securing the overnight vehicles in the parking areas.
- 4) We have provided 15% more landscaping totaling 30% on our property which is 100% more than required by zoning code. This extra 15% is in the front area.
- 5) We are proposing to add a raised berm, shrubs and 5 additional trees in this front landscape area.
- 6) We are proposing to add additional canopy trees along the north and west property line to provide additional screening of the loading dock area and overnight vehicles per landscape screening Alternative #1.

Thank you for your consideration and reviewing our request. We can adjust the actual location of these trees per your recommendations.

Sincerely,

Jeffrey Carroll Carroll Architects, Inc. President / CEO



750 Interstate 30 Suite 110 Rockwall,TX 75087 t: 972-732-6085 f: 972-732-8058

January 7, 2020

Mr. Ryan Miller City of Rockwall Director of Planning City Hall 385 S. Goliad Rockwall, TX 75087

Re: SP2019-047 Variance Requested - **Building Articulation**. Bacon Office/ Warehouse Development Rockwall, TX.

Mr. Miller,

This letter serves as a Request for Variance to the Subsection 5. 01(C), Art. V of the UDC, and IH-30 Overlay District, for **Building Articulation**.

I believe our project is one of the last undeveloped light industrial lots in this commercial industrial park. There are existing buildings, fences and trees surrounding our lot which considerably block visibility into this site. The only noticeable visibility is directly from Kristy Street. These surrounding existing buildings are constructed with various types of metal building standards.

There is a portion of our property in the back that overlaps in the city's IH-30 Overlay District. As shown on the aerial, there are existing lots with existing buildings that sit on the IH-30 frontage road and are in front of our property, between us and the freeway (again blocking the view), and we do not have any direct access to the IH-30 frontage road.

Building Articulation Variance. We are requesting a variance to only provide Building Articulation to the front (South Elevation) of our new proposed building which everyone can see from the street. The sides and rear of our building will have no undulating walls for the warehousing portion. We are also proposing to bring the building materials from the front onto the sides 20'.

For this variance request we are also proposing to provide more landscaping, shrubs and trees than required for this property and screening the building more.

- 1) We are showing future building expansion on the west side of the new building where articulation and building materials are not conducive to this expansion.
- 2) The east and north side of the proposed building will never be seen by the public view.

- 3) There will be a 6'-0" tall vinyl coated chain link fence surrounding the property for security and securing the overnight vehicles in the parking areas.
- 4) We have provided 15% more landscaping totaling 30% on our property which is 100% more than required by zoning code. This extra 15% is in the front area.
- 5) We are proposing to add a raised berm, shrubs and 5 additional trees in this front landscape area.
- 6) We are proposing to add additional canopy trees along the north and west property line to provide additional screening of the loading dock area and overnight vehicles.

Thank you for your consideration and reviewing our request. We can adjust the actual location of these trees per your recommendations.

Sincerely,

Jeffrey Carroll Carroll Architects, Inc. President / CEO



750 Interstate 30 Suite 110 Rockwall,TX 75087 t: 972-732-6085 f: 972-732-8058

January 7, 2020

Mr. Ryan Miller City of Rockwall Director of Planning City Hall 385 S. Goliad Rockwall, TX 75087

Re: SP2019-047 Variance Requested - **Building Primary Materials**. Bacon Office/ Warehouse Development Rockwall, TX.

Mr. Miller,

This letter serves as a Request for Variance to the Subsection 6. 02(C)(1)(a), Art. V of the UDC, for **Building Primary Materials**.

I believe our project is one of the last undeveloped light industrial lots in this commercial industrial park. There are existing buildings, fences and trees surrounding our lot which considerably block visibility into this site. The only noticeable visibility is directly from Kristy Street. These surrounding existing buildings are constructed with various types of metal building standards.

There is a portion of our property in the back that overlaps in the city's IH-30 Overlay District. As shown on the aerial, there are existing lots with existing buildings that sit on the IH-30 frontage road and are in front of our property, between us and the freeway (again blocking the view), and we do not have any direct access to the IH-30 frontage road.

Building Primary Materials Variance. We are requesting a variance to reduce the Building Primary Materials from the required 90% masonry, to 76.5% masonry and adding a wood product of 23.5% on the main tower element at the front (South Elevation) of our new proposed building. Everyone can see this side from Kristy street. The variance shall also include deleting the sides and rear of this masonry requirement. The sides and rear of our building will have metal siding panel walls for the warehousing portion. We are also bringing the building materials from the front onto the sides 20'.

For this variance request we are also proposing to provide more landscaping, shrubs and trees than required for this property and screening the building more.

- 1) We are showing future building expansion on the west side of the new building where articulation and building materials are not conducive to this expansion.
- 2) The east and north side of the proposed building will never be seen by the public view.
- 3) There will be a 6'-0" tall vinyl coated chain link fence surrounding the property for security and securing the overnight vehicles in the parking areas.
- 4) We have provided 15% more landscaping totaling 30% on our property which is 100% more than required by zoning code. This extra 15% is in the front area.
- 5) We are proposing to add a raised berm, shrubs and 5 additional trees in this front landscape area.
- 6) We are proposing to add additional canopy trees along the north and west property line to provide additional screening of the loading dock area and overnight vehicles per landscape screening Alternative #1.

Thank you for your consideration and reviewing our request. We can adjust the actual location of these trees per your recommendations.

Sincerely,

Jeffrey Carroll Carroll Architects, Inc. President / CEO



750 Interstate 30 Suite 110 Rockwall,TX 75087 t: 972-732-6085 f: 972-732-8058

January 7, 2020

Mr. Ryan Miller City of Rockwall Director of Planning City Hall 385 S. Goliad Rockwall, TX 75087

Re: SP2019-047 Variance Requested - **Building Primary Materials - Stone**. Bacon Office/ Warehouse Development Rockwall, TX.

Mr. Miller,

This letter serves as a Request for Variance to the Subsection 6. 02(C)(1)(a)(1), Art. V of the UDC, for **Building Primary Materials - Stone**.

I believe our project is one of the last undeveloped light industrial lots in this commercial industrial park. There are existing buildings, fences and trees surrounding our lot which considerably block visibility into this site. The only noticeable visibility is directly from Kristy Street. These surrounding existing buildings are constructed with various types of metal building standards.

There is a portion of our property in the back that overlaps in the city's IH-30 Overlay District. As shown on the aerial, there are existing lots with existing buildings that sit on the IH-30 frontage road and are in front of our property, between us and the freeway (again blocking the view), and we do not have any direct access to the IH-30 frontage road.

Building Primary Materials – Stone Variance. We are requesting a variance to reduce the Building Primary Material - Stone masonry on the three sides not viewed by the public. We are providing 30.2% Stone masonry at the front (South Elevation) of our new proposed building. Everyone can see this side from Kristy street. The variance shall also include deleting the sides and rear of this Stone masonry requirement. The sides and rear of our building will have metal siding panel walls for the warehousing portion. We are also bringing the building materials from the front onto the sides 20'.

For this variance request we are also proposing to provide more landscaping, shrubs and trees than required for this property and screening the building more.

- 1) We are showing future building expansion on the west side of the new building where articulation and building materials are not conducive to this expansion.
- 2) The east and north side of the proposed building will never be seen by the public view.
- 3) There will be a 6'-0" tall vinyl coated chain link fence surrounding the property for security and securing the overnight vehicles in the parking areas.
- 4) We have provided 15% more landscaping totaling 30% on our property which is 100% more than required by zoning code. This extra 15% is in the front area.
- 5) We are proposing to add a raised berm, shrubs and 5 additional trees in this front landscape area.
- 6) We are proposing to add additional canopy trees along the north and west property line to provide additional screening of the loading dock area and overnight vehicles per landscape screening Alternative #1.

Thank you for your consideration and reviewing our request. We can adjust the actual location of these trees per your recommendations.

Sincerely,

Jeffrey Carroll Carroll Architects, Inc. President / CEO



750 Interstate 30 Suite 110 Rockwall,TX 75087 t: 972-732-6085 f: 972-732-8058

January 7, 2020

Mr. Ryan Miller City of Rockwall Director of Planning City Hall 385 S. Goliad Rockwall, TX 75087

Re: SP2019-047 Variance Requested - **Building Secondary Materials** Bacon Office/ Warehouse Development Rockwall, TX.

Mr. Miller,

This letter serves as a Request for Variance to the Subsection 6. 02(C)(b), Art. V of the UDC, for **Building Secondary Materials**.

I believe our project is one of the last undeveloped light industrial lots in this commercial industrial park. There are existing buildings, fences and trees surrounding our lot which considerably block visibility into this site. The only noticeable visibility is directly from Kristy Street. These surrounding existing buildings are constructed with various types of metal building standards.

There is a portion of our property in the back that overlaps in the city's IH-30 Overlay District. As shown on the aerial, there are existing lots with existing buildings that sit on the IH-30 frontage road and are in front of our property, between us and the freeway (again blocking the view), and we do not have any direct access to the IH-30 frontage road.

Building Secondary Materials Variance. We are requesting a variance to increase the Building Secondary Material. We are providing 23.5% accent wood product at the front (South Elevation) of our new proposed building. This product is on the main entry tower that everyone can see from Kristy street. The variance shall also include deleting the sides and rear of this Secondary material requirement. The sides and rear of our building will have metal siding panel walls for the warehousing portion. We are also bringing the building materials from the front onto the sides 20'.

For this variance request we are also proposing to provide more landscaping, shrubs and trees than required for this property and screening the building more.

- 1) We are showing future building expansion on the west side of the new building where articulation and building materials are not conducive to this expansion.
- 2) The east and north side of the proposed building will never be seen by the public view.
- 3) There will be a 6'-0" tall vinyl coated chain link fence surrounding the property for security and securing the overnight vehicles in the parking areas.
- 4) We have provided 15% more landscaping totaling 30% on our property which is 100% more than required by zoning code. This extra 15% is in the front area.
- 5) We are proposing to add a raised berm, shrubs and 5 additional trees in this front landscape area.
- 6) We are proposing to add additional canopy trees along the north and west property line to provide additional screening of the loading dock area and overnight vehicles per landscape screening Alternative #1.

Thank you for your consideration and reviewing our request. We can adjust the actual location of these trees per your recommendations.

Sincerely,

Jeffrey Carroll Carroll Architects, Inc. President / CEO



750 Interstate 30 Suite 110 Rockwall,TX 75087 t: 972-732-6085 f: 972-732-8058

January 7, 2020

Mr. Ryan Miller City of Rockwall Director of Planning City Hall 385 S. Goliad Rockwall, TX 75087

Re: SP2019-047 Variance Requested – Landscape Screening - Fence Bacon Office/ Warehouse Development Rockwall, TX.

Mr. Miller,

This letter serves as a Request for Variance to the Section 5, Art. VIII of the UDC, for Landscape Screening-Fence.

I believe our project is one of the last undeveloped light industrial lots in this commercial industrial park. There are existing buildings, fences and trees surrounding our lot which considerably block visibility into this site. The only noticeable visibility is directly from Kristy Street. These surrounding existing buildings are constructed with various types of metal building standards.

There is a portion of our property in the back that overlaps in the city's IH-30 Overlay District. As shown on the aerial, there are existing lots with existing buildings that sit on the IH-30 frontage road and are in front of our property, between us and the freeway (again blocking the view), and we do not have any direct access to the IH-30 frontage road.

Landscape Screening – Fence Variance. We are requesting a variance to provide a 6'-0" tall Chain-link with vinyl coating fence along the north property line for the Landscape Screening Alternative #1 in lieu of the wrought Iron Fence. We are using this Chain-link fence everywhere else on the property for security purposes.

For this variance request we are also proposing to provide more landscaping, shrubs and trees than required for this property and screening the building more.

- 1) The east and north side of the proposed building will never be seen by the public view.
- 2) There will be a 6'-0" tall vinyl coated chain link fence surrounding the property for security and securing the overnight vehicles in the parking areas.

- 3) We have provided 15% more landscaping totaling 30% on our property which is 100% more than required by zoning code. This extra 15% is in the front area.
- 4) We are proposing to add a raised berm, shrubs and 5 additional trees in this front landscape area.
- 5) We are proposing to add additional canopy trees along the north and west property line to provide additional screening of the loading dock area and overnight vehicles per landscape screening Alternative #1.

Thank you for your consideration and reviewing our request. We can adjust the actual location of these trees per your recommendations.

Sincerely,

Jeffrey Carroll Carroll Architects, Inc. President / CEO



CITY OF ROCKWALL

PLANNING AND ZONING COMMISSION CASE MEMO

PLANNING AND ZONING DEPARTMENT 385 S. GOLIAD STREET • ROCKWALL, TX 75087 PHONE: (972) 771-7745 • EMAIL: PLANNING@ROCKWALL.COM

TO:	Planning and Zoning Commission
DATE:	January 14, 2020
APPLICANT:	Ross Ramsay; <i>Ramsay & Reyes, LLC</i>
CASE NUMBER:	SP2019-050; Site Plan for Lot 17 & 17-1, Rainbow Acres Addition

SUMMARY

Discuss and consider a request by Ross Ramsay of Ramsay & Reyes, LLC on behalf of John McKinney of Epic Rockwall Ventures for the approval of a site plan for an industrial building in an existing multi-tenant industrial park on a 9.52-acre tract of land identified as Lots 17 & 17-1, Rainbow Acres Addition, City of Rockwall, Rockwall County, Texas, zoned Commercial (C) District, addressed as 295, 315, 339, 327 & 331 Ranch Trail, and take any action necessary.

BACKGROUND

The subject property was annexed on May 17, 2004 by *Ordinance No. 04-34.* On September 7, 2004, the City Council approved a zoning change [*i.e. Case No. Z2004-027*] from Agricultural (AG) District to Commercial (C) District. Prior to annexation, the property was platted in October of 1962. Currently, there are four (4) exiting metal buildings that were under construction prior to annexation on the subject property in 2004.

<u>PURPOSE</u>

On December 13, 2019, the applicant -- *Ross Ramsay of Ramsay & Reyes, LLC* -- submitted an application requesting approval of a site plan for the purpose of constructing a ~4,900 SF, two (2)-story metal office building.

ADJACENT LAND USES AND ACCESS

The subject property is located on Ranch Trail, just north of 315 Ranch Trail and on the same lot. The land uses adjacent to the subject property are as follows:

- <u>North</u>: Directly north of the subject property is a 9.76-acre vacant tract of land that is currently under site plan review [*Case No. SP2019-043*], and is zoned Commercial (C) District. Beyond this is vacant tract of land adjacent to County Line Road. County Line Road is identified as a *Minor Collector* on the City's Master Thoroughfare Plan.
- <u>South</u>: Directly south of the subject property is a 7.489-acre parcel of vacant land. Recently a Specific Use Permit (SUP) was approved allowing a mini-warehouse facility on this property [*Case No. Z2018-052*]. Beyond this are several commercial structures that are also within the Rainbow Acres Addition. Beyond this FM-3097, which is identified as a M4D (*major collector, four [4] lane, divided roadway*) on the City's Master Thoroughfare Plan. These areas are zoned Commercial (C) District.
- <u>East</u>: Directly east of the subject property is a 131.39-acre tract of vacant land (*i.e. Tract 43-01 of the W. W. Ford Survey, Abstract No. 80 -- commonly referred to as the Wallace Tract*). This property is zoned Agricultural (AG) District.

<u>West</u>: Directly west of the subject property is Ranch Trail, which is identified as a *Minor Collector* on the City's Master Thoroughfare Plan. Beyond this are several commercial structures, that are zoned Commercial (C) District.

DENSITY AND DIMENSIONAL REQUIREMENTS

According to Section 1.1, *Land Use and Buildings,* of Article IV, *Permissible Uses,* of the Unified Development Code (UDC), an office building is permitted by-right in a Commercial (C) District and no additional approvals are necessary with regard to the proposed land use. With the exclusion of the exceptions being requested the submitted site plan, landscape plan, photometric plan, and building elevations generally conform to the technical requirements contained within the UDC for a property located within a Commercial (C) District. A summary of the density and dimensional requirements for the subject property are as follows:

Ordinance Provisions	Zoning District Standards	Conformance to the Standards
Minimum Lot Area	10,000 SF	x=9.52-acres; In Conformance
Minimum Lot Frontage	60-Feet	x>259-Feet-In Conformance
Minimum Lot Depth	100-Feet	x>838-Feet; In Conformance
Minimum Front Yard Setback	15-Feet	x=15-Feet; In Conformance
Minimum Rear Yard Setback	10-Feet	x=10-Feet; In Conformance
Minimum Side Yard Setback	10-Feet	x=10-Feet; In Conformance
Maximum Building Height	60-Feet	x=31'10"; In Conformance
Max Building/Lot Coverage	60%	x=9.3%; In Conformance
Minimum Number of Parking Spaces	Required Parking = 57	x=92 Spaces; In Conformance
Minimum Landscaping Percentage	15%	x=4.34-acres; In Conformance
Maximum Impervious Coverage	85-90%	x=39.9%; In Conformance

CONFORMANCE WITH THE CITY'S CODES

According to Subsection 4.05, *Commercial (C) District*, of Section 4, *Commercial Districts*, Article V, *District Development Standards*, of the Unified Development Code (UDC), the Commercial (C) District is a district "...intended to provide commercial land uses such as retail, large shopping centers, and restaurants. Commercial (C) Districts are generally situated in close proximity to an arterial or major collector that is capable of carrying the traffic generated by the land uses in the district..." In addition, these areas "...may require increased water, fire protection, and wastewater and drainage capacity. Since the Commercial (C) District is general in nature, development standards are less stringent as lower intensity districts such as Residential-Office (RO), Neighborhood Services (NS), and General Retail (GR) Districts..." In this case, the applicant's request appears to conform to the requirements of the Unified Development Code (UDC). Specifically, the subject property is adjacent to Ranch Trail Road --- *identified as a Minor Collector on the City's Master Thoroughfare Plan* --, and the proposed land use (*i.e. office*) is not typically a high-volume water/wastewater user. With regard to the land use, an office building is permitted by-right in a Commercial (C) District.

EXCEPTIONS REQUESTED BY THE APPLICANT

Based on the information submitted by the applicant, staff has identified the following exceptions to the requirements of the Unified Development Code (UDC):

- (1) Building Articulation.
 - (a) *Primary Building Façades. According to* Section 4.01.C.1, *General Commercial District Standards,* of Article V, *District Development Standards,* of the UDC, primary facades require projections associated with entryways, architectural elements and wall lengths. Specifically, primary architectural/entryway elements are required to extend a minimum of 25% above the

top of the wall and a minimum of 25% from the walls surface. In addition, no wall should exceed a length of three (3) time the walls height without an architectural/entryway element. In this case, the proposed building does incorporate vertical projections, but does not meet the horizontal projection standards for primary façades.

(b) Secondary Building Façades. According to Section 4.01.C.2, General Commercial District Standards, of Article V, District Development Standards, of the UDC, secondary facades require projections associated with entryways and architectural elements. Specifically, the secondary architectural/entryway elements are required to extend a minimum of 15% above the top of the wall and a minimum of 15% from the walls surface. In this case, the proposed building does incorporate vertical projections, but does not meet the horizontal projection standards for secondary façades.

According to Section 9, *Exceptions and Variances*, of Article XI, *Development Applications and Review Procedures*, of the Unified Development Code (UDC), and unless otherwise specified by the UDC, "(a)n applicant may request the Planning and Zoning Commission grant an exception to the provisions contained in the Unified Development Code (UDC), where unique or extraordinary conditions exist or where strict adherence to the technical requirements of the...(UDC) would create an undue hardship. In cases where an exception or exceptions is/are being requested, the applicant shall provide compensatory measures that directly offset the requested exception." In this case, the applicant has provided a letter explaining the exceptions and offering compensatory measures for the requested variances by including a wainscot on three (3) of the building facades and increased landscaping. The Planning and Zoning Commission is tasked with determining if the compensatory measures properly off-set the requested variance. This is a discretionary decision for the Planning and Zoning Commission and will require a super majority vote (*i.e. a three-fourths vote of those members present*) with a minimum of four (4) votes in the affirmative for approval. In the event that the exception is denied, the applicant has the ability to appeal the Planning and Zoning Commission's decision to the City Council by filing a written request with the Planning and Zoning Department.

CONFORMANCE WITH OURHOMETOWN VISION 2040 COMPREHENSIVE PLAN

The Future Land Use Plan adopted with the OURHometown Vision 2040 Comprehensive Plan indicates that the subject property is located in the <u>Southwest Residential District</u> and is situated within an area that is identified as a *Transitional Area*. According to the district, the *Transitional Area* is defined as, "...currently transitioning from interim land uses and building types to more permanent structures with conforming land uses. These areas should be given special consideration with regard to requests that further the establishment of uses and structures that will improve the property values of the adjacent properties..." In this case, this use and the proposed metal building are similar to the existing buildings in the area, and the proposed improvements are similar to other buildings that have been approved along Ranch Trail since this area was annexed by the City in 2004. Determining if this request meets the goals of the Comprehensive Plan along with the special exceptions requested and the compensatory measures offered by the applicant are all discretionary decisions for the City Council.

According to the policies contained under Goal #4, *Commercial Building Design*, of Chapter 09, *Non-Residential*, of the OURHometown Vision 2040 Comprehensive Plan, commercial buildings should: [1] incorporate a minimum of 20% stone of all facades of the building that face a street, public open space, trail or park; [2] be architecturally finished on all four (4) sides with the same materials, detailing, and features; and [3] should be designed to a residential scale when adjacent to residential (*or residentially designated areas*). Understanding that the area in question is currently in a transitioning state, staff has recommended to the applicant that the incorporation of the stone wainscot on all four (4) sides of the building would better bring this request into conformance with the Comprehensive Plan.

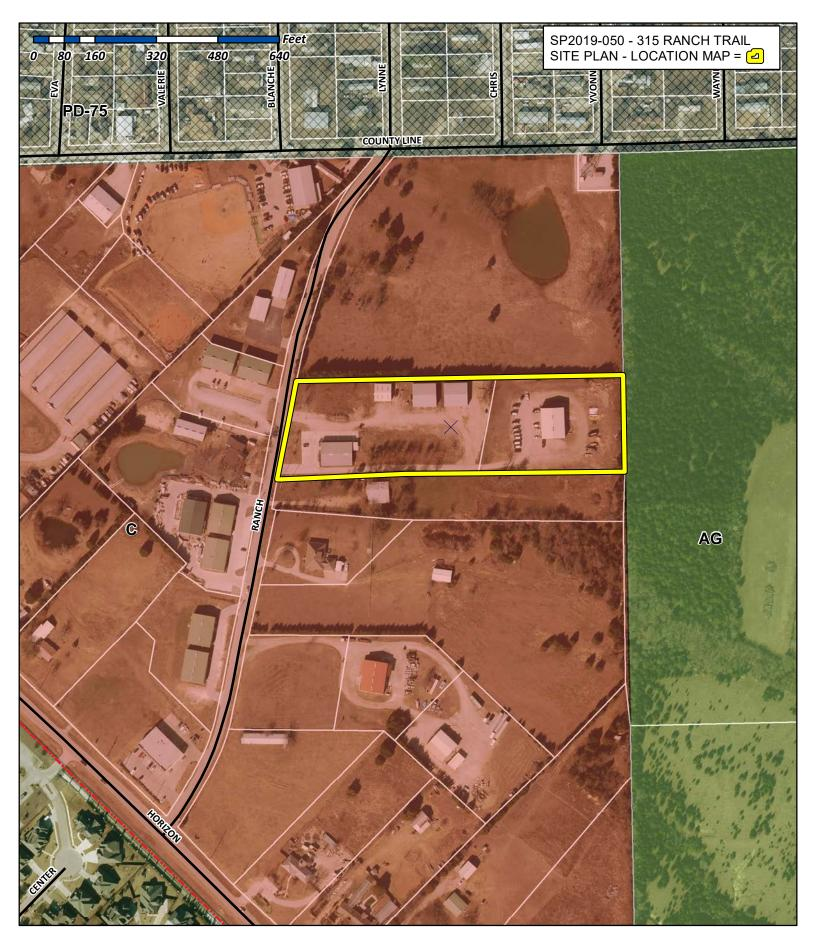
ARCHITECTURAL REVIEW BOARD (ARB)

On December 30, 2019, the Architectural Review Board (ARB) did not meet due to lack of a quorum; therefore, the ARB will provide the Planning and Zoning Commission with recommendations at the *January 14, 2020* Planning and Zoning Commission meeting.

CONDITIONS OF APPROVAL

If the Planning and Zoning Commission chooses to approve the applicant's request, then staff would propose the following conditions of approval:

- (1) All staff comments provided by the Planning, Engineering and Fire Department must be addressed prior to the submittal of a building permit;
- (2) Approval by the Planning and Zoning Commission of all exceptions requested as outlined in this case memo;
- (3) Any construction resulting from the approval of this site plan shall conform to the requirements set forth by the Unified Development Code (UDC), the International Building Code (IBC), the Rockwall Municipal Code of Ordinances, city adopted engineering and fire codes and with all other applicable regulatory requirements administered and/or enforced by the state and federal government.





City of Rockwall Planning & Zoning Department 385 S. Goliad Street

Planning & Zoning Departme 385 S. Goliad Street Rockwall, Texas 75032 (P): (972) 771-7745 (W): www.rockwall.com The City of Rockwall GIS maps are continually under development and therefore subject to change without notice. While we endeavor to provide timely and accurate information, we make no guarantees. The City of Rockwall makes no warranty, express or implied, including warranties of merchantability and fitness for a particular purpose. Use of the information is the sole responsibility of the user.



(Phil	6
1 dec 1	
I T	

DEVELOPMENT APPLICATION

City of Rockwall **Planning and Zoning Department** 385 S. Goliad Street -1--- II T

STAFF USE ONLY PLANNING & ZONING CASE NO. SP2019-050.

NOTE: THE APPLICATION IS NOT CONSIDERED ACCEPTED BY THE CITY UNTIL THE PLANNING DIRECTOR AND CITY ENGINEER HAVE SIGNED BELOW.

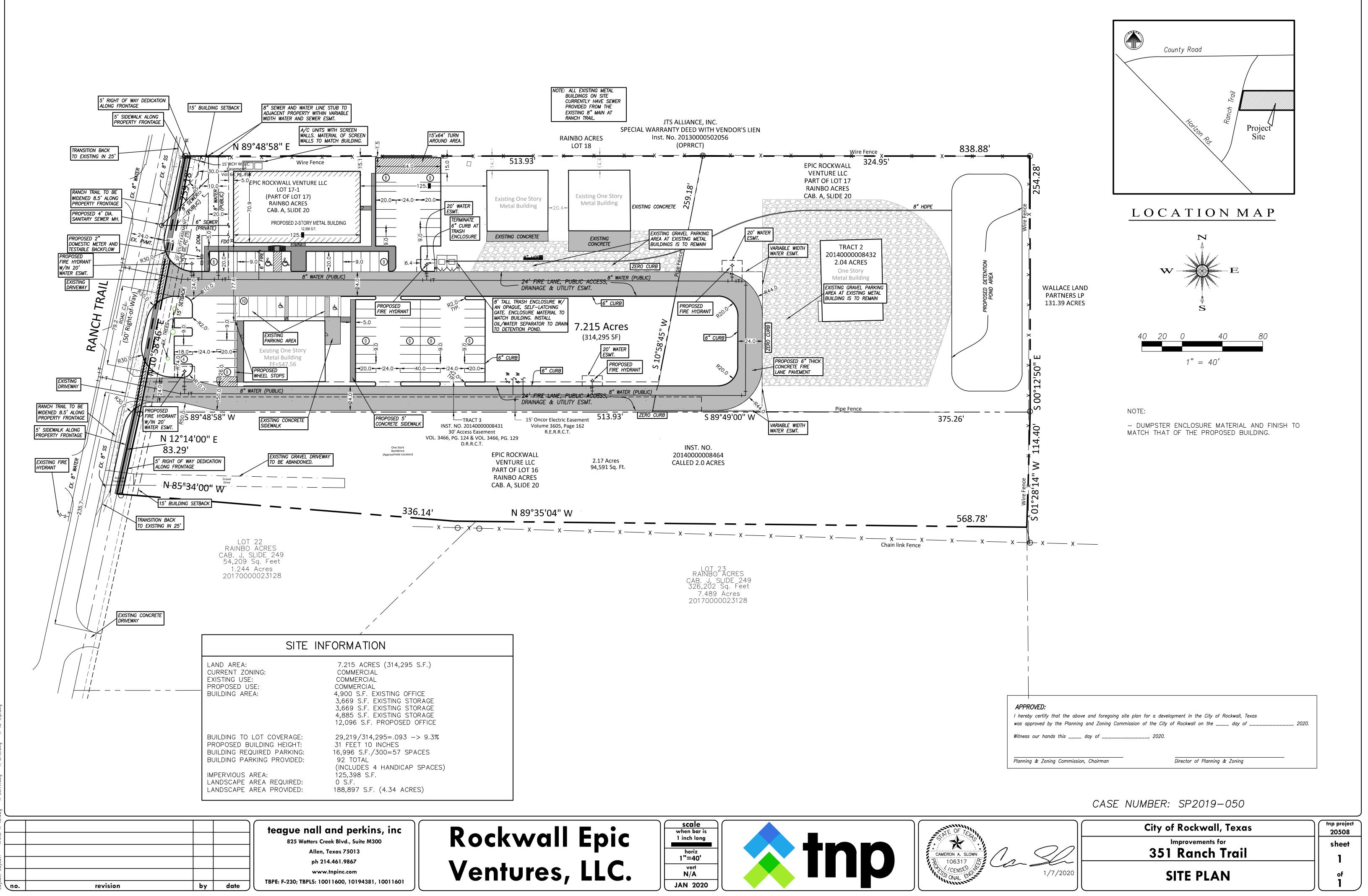
DIRECTOR OF PLANNING:

Platting Application Fees: [] Master Plat (\$100.00 + \$15.00 Acre) 1 [] Preliminary Plat (\$200.00 + \$15.00 Acre) 1 [] Final Plat (\$300.00 + \$20.00 Acre) 1 [] Replat (\$300.00 + \$20.00 Acre) 1 [] Amending or Minor Plat (\$150.00) [] Plat Reinstatement Request (\$100.00) Site Plan Application Fees: [] Site Plan (\$250.00 + \$20.00 Acre) 1 [] Amended Site Plan/Elevations/Landscaping Plan (\$100.00)	Velopment request [SELECT ONLY ONE BOX]: Zoning Application Fees: [] Zoning Change (\$200.00 + \$15.00 Acre) 1 [] Specific Use Permit (\$200.00 + \$15.00 Acre) 1 [] PD Development Plans (\$200.00 + \$15.00 Acre) 1 Other Application Fees: [] Tree Removal (\$75.00) [] Variance Request (\$100.00) Notes: *: In determining the fee, please use the exact acreage when multiplying by to per acre amount. For requests on less than one acre, round up to one (1) acre
ROPERTY INFORMATION [PLEASE PRINT]	
ROPERTY INFORMATION [PLEASE PRINT] Address Ranch Trail	Rochwall Tx 75027
Address Ranch Trail Subdivision Reinborn Acres	Rochwall Jx 75032 Lot 17 Block
Address Ranch Trail	Rachwall Jx 75032 Lot 17 Block
Address Ranch Trail Subdivision Rainborn Acres General Location	
Address Ranch Trail Subdivision Rainborn Acres General Location DNING, SITE PLAN AND PLATTING INFORMATION [PLEA	ASE PRINT]
Address Ranch Trail Subdivision Rainborn Acres General Location	ASE PRINT]

OWNER/APPLICANT/AGENT INFORMATION [PLEASE PRINT/CHECK THE PRIMARY CONTACT/ORIGINAL SIGNATURES ARE REQUIRED]

[] Owner		Venturps	[] Applicant	Ramsan & Renes LLC
Contact Person	Mike Dalli		Contact Person	ROSS Kamson
Address	315 Remoh Trail		Address	2235 Ridze Road
City, State & Zip	Rockwall Ty 75	032	City, State & Zip	Rockwan Tx 75087
Phone	469-774-2611		Phone	469-792) 8889
E-Mail	mdaul Esnapr	nga.com	E-Mail	17 ramson e yeho, com
Before me, the undersig	CATION [REQUIRED] gned authority, on this day personally a ue and certified the following:	1. 1	2 Man	[Owner] the undersigned, who stated the information on
that the City of Rockwa	plication, has been paid to the City of F all (i.e. "City") is authorized and permi	cockwall on this the <u>11</u>	$\frac{\pi}{2}$ day of \underline{Dece}	true and correct; and the application fee of $\frac{390.00}{100}$, to $\frac{390.00}{100}$, 20 12. By signing this application, I agree this application to the public. The City is also authorized and reproduction is associated or in response to a request for public
	nd seal of office on this the <u>16</u> 44 Owner's Signature	-07	<u>ber</u> , 20 <u>19</u> .	ELIZABETH A. MORGAN NOTARY PUBLIC - STATE OF TEXAS ID # 1 0 7 8 4 0 4 - 7 COMM. EXP. 02-28-2021
Notary Public in	and for the State of Texas Elia	beth A 'y	nogu	My Commission Expires 0 2-25-20 2
DEVELOPA	THIT ADDUICATION			

ELOPMENT APPLICATION « CITY OF ROCKWALL « 385 SOUTH GOLIAD STREET « ROCKWALL, TX 75087 « [P] (972) 771-7745 « [F] (972) 771-7727









MATERIAL US	SAGE (%) - WE	ST	
ITEM	BRAND / COLOR	AREA S.F.	PERCENT
ELEVATION AREA		1,041	
DOORS & WINDOWS (DEDUCTED)		95	
ACCOUNTABLE AREA		946	100%
NATURAL STONE		283	30%
INSULATED METAL PANELS		663	70%

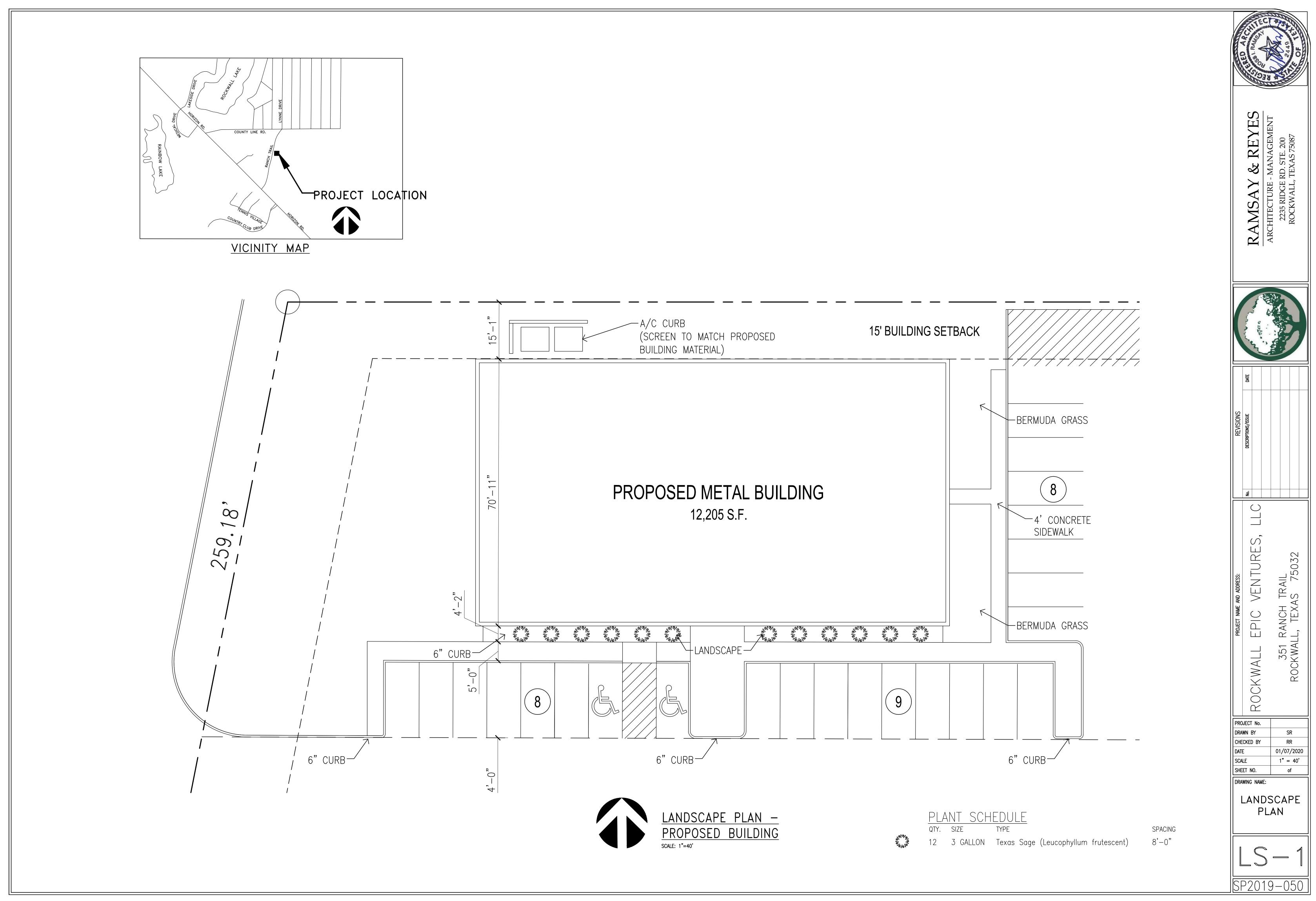
SAGE (%) - EA	ST	
BRAND / COLOR	AREA S.F.	PERCENT
	1,041	
	85	
	956	100%
	243	26%
	713	74%
	, ,	85 956 243

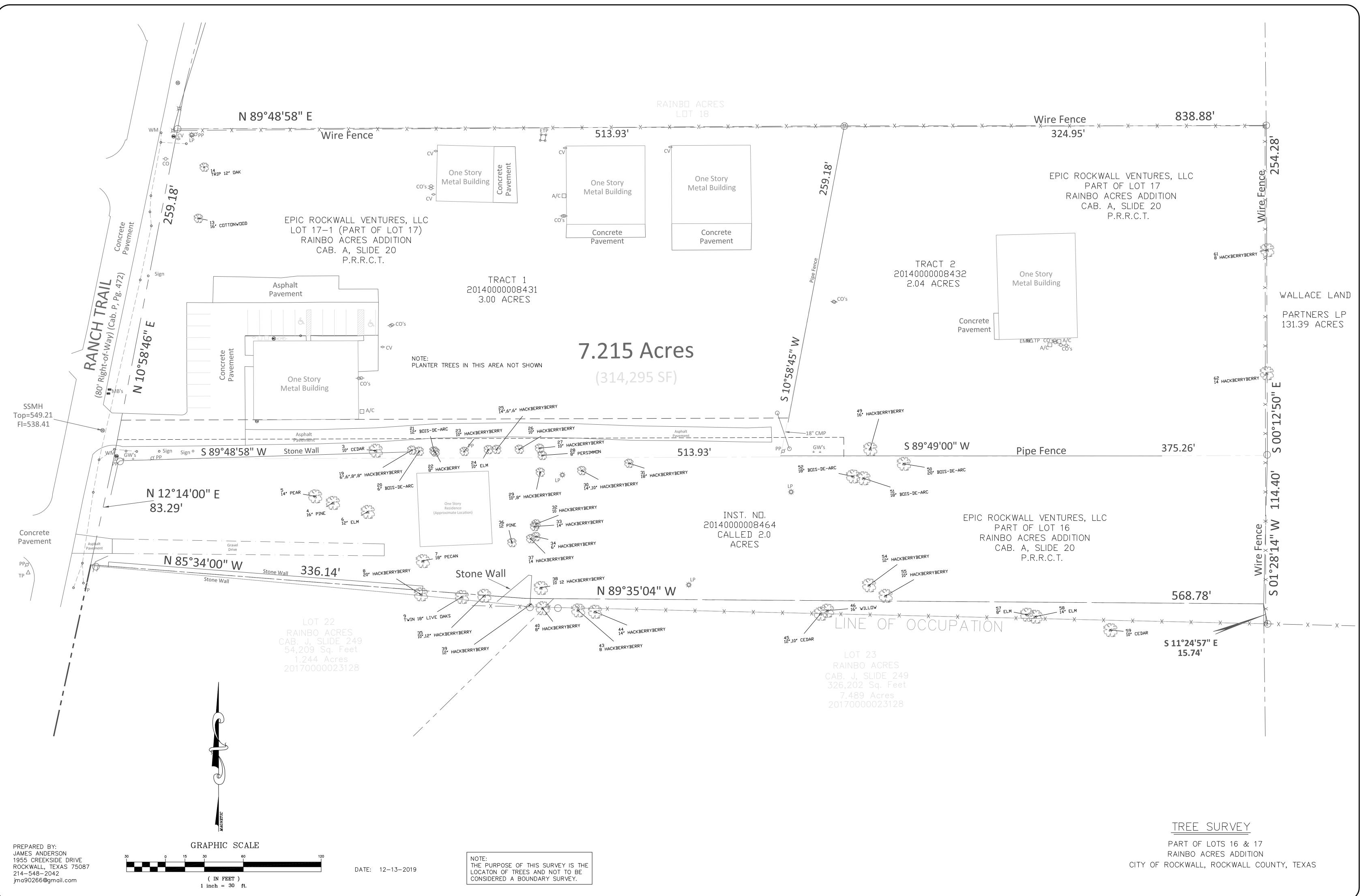
PROJECT NAME AND ADDRESS:		OCKWALL EPIC VENIURES, LLC		351 RANCH TRAIL 2235 RIDGE RD. STE. 200	ROCKWALL, TEXAS 75032 ROCKWALL, TEXAS 75087
DRA Che Dati Sca She	(JJECT WN E CCKEL E LE ET N WING	No. BY D BY 10. NAM		F 1/07 /8"=	

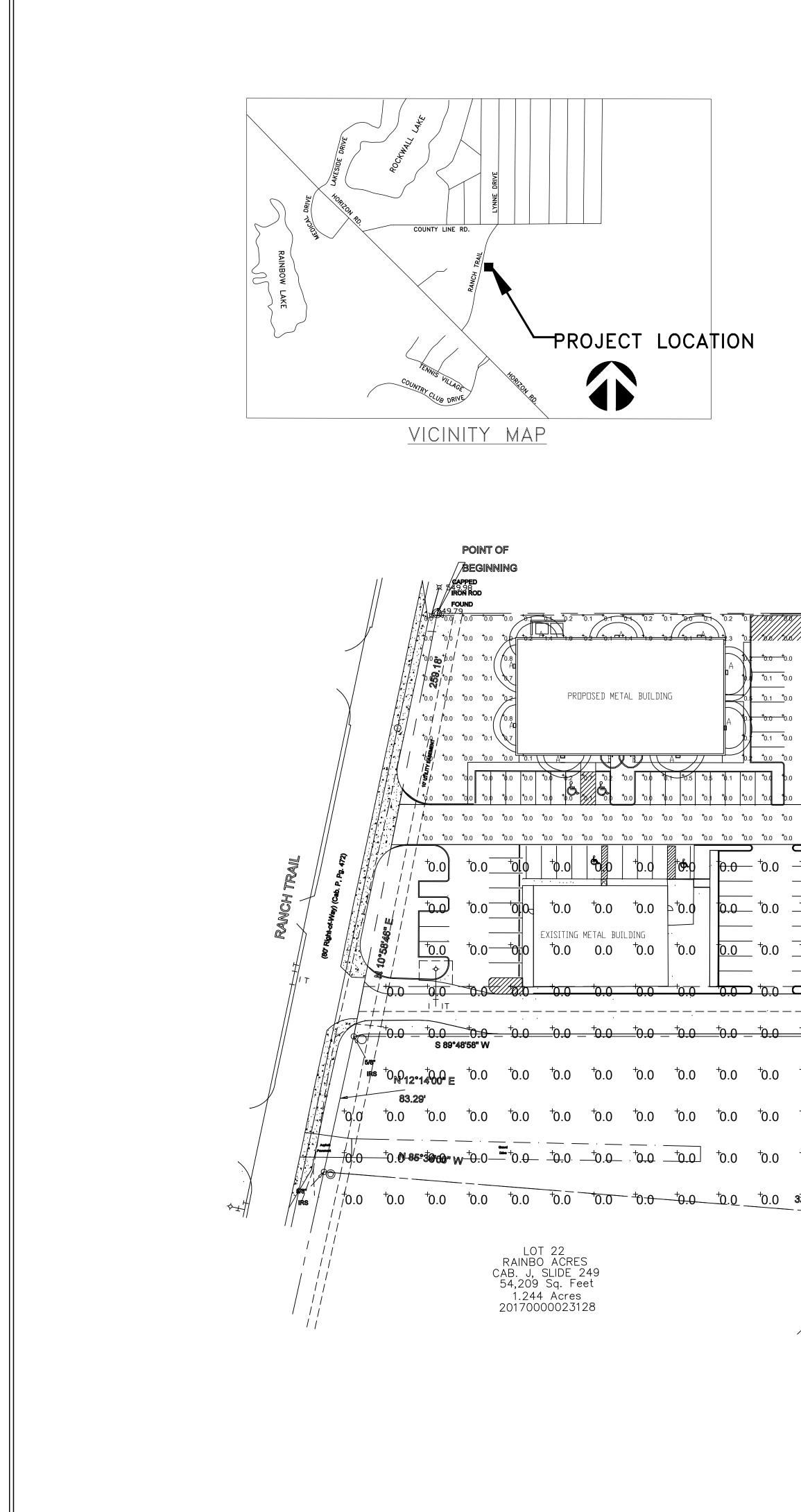
MATERIAL US	AGE (%) - SO	UTH	
ITEM	BRAND / COLOR	AREA S.F.	PERCENT
ELEVATION AREA		1,779	
DOORS & WINDOWS (DEDUCTED)		249	
ACCOUNTABLE AREA		1,530	100%
NATURAL STONE		423	28%
INSULATED METAL PANELS		1,107	72%

MATERIAL US	AGE (%) - NOF	RTH	
ITEM	BRAND / COLOR	AREA S.F.	PERCENT
ELEVATION AREA		1,779	
DOORS & WINDOWS (DEDUCTED)		170	
ACCOUNTABLE AREA		1,003	100%
INSULATED METAL PANELS		1,003	100%









												-					v	/ire Fence				838.88'			CAPPED
		<u>+</u> 0.0	⁺ 0.0	⁺ &19.93	; ⁺ 0.0		⁺ 0.0	⁺ 0.0	 0.0	- +0.0-	⁺ 0.0	CAPPED IRON ROD	+0.0	- +0.0-	0.0	<u>_</u> 0.0	+0.0	/ire Fence 	⁺ 0.0	⁺ 0.0	⁺ 0.0	<u>+</u> 0.0 -	⁺ 0.0	1 0208	FOUND
*0.0 * 0.0	- + 0.0	⁺ 0.0	⁺0.0	⁺ 0.0	⁺ 0.0	⁺ 0.0	⁺ 0.0	⁺ 0.0	⁺ 0.0	⁺ 0.0	†0.0	FOUND	⁺ 0.0	⁺ 0.0	⁺ 0.0	⁺ 0.0	⁺ 0.0	⁺ 0.0	⁺ 0.0	⁺ 0.0	⁺ 0.0	⁺ 0.0	⁺ 0.0	⁺ 0.0	0.0
+0.0 +0.0 	0.0	⁺ 0.0	⁺0.0	EX. BL 0.0	LDG ⁺ 0.0	⁺ 0.0	EX. ⁺ 0.0	BLDG [†] 0.0	⁺ 0.0	⁺ 0.0	0.0 ⁺⁺	⁺ 0.0	⁺ 0.0	⁺ 0.0	⁺ 0.0	⁺ 0.0	⁺ 0.0	⁺ 0.0	⁺ 0.0	⁺ 0.0	⁺ 0.0	⁺ 0.0	⁺ 0.0	⁺ 0.0	0.0 ⁴
+0.0 + 0.0 +0.0 + <u>0.0</u>		⁺ 0.0	+0.0	+0.0	+0.0	⁺ 0.0	0.0	0.0	0.0	⁺ 0.0 ∖	⁺ 0.0	⁺ 0.0	⁺ 0.0	⁺ 0.0	⁺ 0.0	⁺ 0.0	⁺ 0.0	⁺ 0.0	⁺ 0.0	⁺ 0.0	[†] 0.0	⁺0.0	⁺ 0.0	Wire Ferc	∥ ⁺ 0.0
+0.0 +0.0 +0.0 +0.0			/†0.0	⁺ 0.0	 ⁺0.0	 [†] 0.0	⁺ 0.0	⁺ 0.0	 ⁺ 0.0	\ 10.0	1 0.0	⁺ 0.0	⁺ 0.0	⁺ 0.0	⁺ 0.0	⁺0.0	⁺ 0.0	⁺ 0.0	⁺ 0.0	⁺ 0.0	+0.0	⁺ 0.0	⁺ 0.0	⁺ 0.0	 ⁺ 0.0
*0.0 * 0.0	<u>/</u>	<u></u> /									<u>لار</u>						One Sto Metal Buildir	ry Ng							
+0.0 +0.0		0.0 ⁺	⁺ 0.0	⁺ 0.0	⁺ 0.0	0.0	⁺ 0.0	⁺ 0.0	⁺ 0.0	[†] 0.0	/ ⁺ 0.0	⁺ 0.0	^0.0 ⁺	⁺ 0.0	⁺ 0.0	⁺ 0.0	⁺ 0.0	⁺ 0.0	[†] 0.0	⁺ 0.0	⁺ 0.0	⁺ 0.0	⁺ 0.0	⁺ 0.0	0.0
_1 0.0	0.0	⁺ 0.0−	1 0.0	⁺ 0.0	⁺ 0.0	⁺ 0.0	⁺ 0.0	⁺ 0.0	⁺ 0.0	0.0	⁺ 0.0	⁺ 0.0	⁺ 0.0	⁺ 0.0	⁺ 0.0	⁺0.0	⁺ 0.0	⁺ 0.0	⁺ 0.0	⁺ 0.0	⁺0.0	⁺ 0.0	⁺ 0.0	⁺ 0.0	[†] 0.0
+0.0	⁺ 0.0	⁺ 0.0	0.0	⁺ 0.0	⁺ 0.0	⁺ 0.0	⁺ 0.0	⁺ 0.0	⁺ 0.0	+0.0	⁺ 0.0	⁺ 0.0	⁺ 0.0	⁺ 0.0	⁺ 0.0	⁺ 0.0	⁺ 0.0	⁺ 0.0	⁺ 0.0	⁺ 0.0	⁺ 0.ø	⁺ 0.0	⁺ 0.0	⁺ 0.0	[∥] [†] 0.0
⁺ 0.0	± <u>0.0</u>	⁺ 0.0	0	⁺ 0.0	⁺ 0.0	⁺ 0.0	⁺ 0.0	⁺ 0.0	⁺ 0.0	0.0	⁺ 0.0	⁺ 0.0	⁺ 0.0	⁺0.0	⁺ 0.0	⁺ 0.0	⁺ 0.0	⁺ 0.0	⁺ 0.0	⁺ 0.0	†0.0	⁺ 0.0	⁺ 0.0	⁺ 0.0	 ⁺ 0.0
		- + <u>0.0</u>	 0.0	<u>-+0.0</u>	- <u>+0.0</u> -	+ <u>0.0</u>	<u> </u>	<u>++0.0</u>	+ <u>0.0</u> -		⁺ 0.0	<u>+0.0</u>	⁺ 0.0		+ 0.0	+ 0.0	⁺ 0.0	⁺ 0.0	- ⁺ 0.0	⁺ 0.0	/ ₊ 0.0	⁺ 0.0	⁺ 0.0	⁺ 0.0	ш 1 9.0
									- — — — ⁺ n n			- ⊥ ⁺ <u>∩ ∩</u>		/ 00	⁺∩ ∩	⁺ ∩ ∩	⁺ Pipe(Fjence	, ⁺ ∩ ∩	⁺ 0 0	⁺ ∩ ∩	[†] 0.0_	_ ⁺ 0.0	±0.0_	_ ⁺ 0.0_	0.8
	_ 			0.0 _	_ 	0,, o		<u></u> 513.93'	_ •.•		_ _	S 89°49'0⊥									375.26	•			Ĩ
⁺ 0.0	⁺ 0.0	⁺ 0.0	⁺ 0.0	⁺ 0.0	⁺ 0.0	⁻ 0.0	⁺ 0.0	⁺ 0.0	⁺ 0.0	⁺ 0.0	⁺ 0.0	⁺ 0.0	⁺ 0.0	⁺ 0.0	⁺ 0.0	⁺ 0.0	⁺ 0.0	⁺ 0.0	⁺ 0.0	⁺ 0.0	⁺ 0.0	⁺ 0.0	⁺ 0.0	⁺ 0.0	⁺ 0.0
⁺ 0.0	⁺ 0.0	⁺ 0.0	⁺ 0.0	⁺ 0.0	⁺ 0.0	⁺ 0.0	+0.02.17 94,56	/ Acree () _ () 01 Sq. Ft.	⁺ 0.0	⁺ 0.0	⁺ 0.0	⁺ 0.0	⁺ 0.0	⁺ 0.0	⁺ 0.0	⁺ 0.0	⁺ 0.0	⁺ 0.0	⁺ 0.0	⁺ 0.0	⁺ 0.0	⁺ 0.0	⁺ 0.0	⁺ 0.0	0.0 ⁺
⁺ 0.0	⁺ 0.0	⁺ 0.0	⁺ 0.0	⁺ 0.0	⁺ 0.0	⁺ 0.0	⁺ 0.0	⁺ 0.0	⁺ 0.0	⁺ 0.0	⁺ 0.0	⁺ 0.0	⁺ 0.0	⁺ 0.0	⁺ 0.0	⁺ 0.0	⁺ 0.0	⁺ 0.0	⁺ 0.0	⁺ 0.0	⁺ 0.0	⁺ 0.0	⁺ 0.0	⁺ 0.0	0.0≹
336.04'	⁺ 0.0	⁺ 0.0	⁺ 0.0	⁺ 0.0	⁺ 0.0	⁺ 0.0	⁺ 0.0	⁺ 0.0	⁺ 0.0	⁺ 0.0	⁺ 0.0	⁺ 0.0	⁺ 0.0	⁺ 0.0	⁺ 0.0	⁺ 0.0	⁺ 0.0	⁺ 0.0	⁺ 0.0	⁺ 0.0	⁺ 0.0	⁺ 0.0 568.78'	⁺ 0.0	19 •0.0	0.0
			0.0	+0.0				 			⁺ 0.0	 ⁺0. 0	 ⁺0.0—	 0. 0 -	⁺ 0.0		 +0.0	⁺ 0.0	⁺ 0.0_	⁺ 0.0			⁺ 0.0	⁺ 0.0	ග 5/8" IRS 0.0
	/																		Chain link Fend	*				 530.17	9 \ \
/	/										R/ CAE 326	LOT 23 AINBO A 2. J, SLI 5,202 So	CRES DE 249 g. Feet)											Capped Iron Roc Found

PROLECT WARE AND ADDRESS. REVISIONS REVISIONS PROLECT WARE AND ADDRESS. No. REVISIONS No. No. USCONNANCYSSIE NO. No. USCONVALL EPIC VENTURES, LLC No. USCONVALL EPIC VENTURES, LLC No. USCONVALL EPIC VENTURES, NO. No. USCONVALL EXANCER RD. STR. 200 ROCKWALL, TEXAS 75087		COSI RANCE	BUL AN	BE KNOW	Central Contraction	
REVISIONS HEAL LENC VENTURES, LLC BROMER MIL EPIC VENTURES, LLC BRESCAPPIONS/ISSUE REVISIONS R			URE - MANAGEMENT	DGE RD. STE. 200	ALL, TEXAS 75087	
HET I EXAS: HET I DAME AND ADDRESS: HET NO. CHECK MALL EPIC VENTURES, LLC ALL ALL ALL ALL ALL ALL ALL		R	ARCHITECT	2235 RI	ROCKW	
BRAWING NUKE SU BRAWN BY CHECKED BY CHECKED BY BRAWN BY CHECKED BY BRAWN BY CHECKED BY BRAWN BY CHECKED B		DATE				
PROJECT NO. DRAWIN BY CHECKED BY CHECKED BY ROCKMALL LEXAS SCALE DATE DATE DRAWING NAME: DRAWING NAME:	REVISIONS	DESCRIPTIONS/ISSUE				
DRAWN BY SR CHECKED BY RR DATE 011/1017/4/20920 SCALE 1/8"=1'-0" SHEET NO. of DRAWING NAME:	PROJECT NAME AND ADDRESS:			351 RANCH TRAIL	ROCKWALL, TEXAS 75032	
	DRA CHE DATI SCA SHE DRA	WN BY CKED BY E LE ET NO. WING NAM		011/10 1/8"	RR 17/4/2092 = 1'-(of)"
		SITE				

PHOTOMETRIC

SITE PLAN

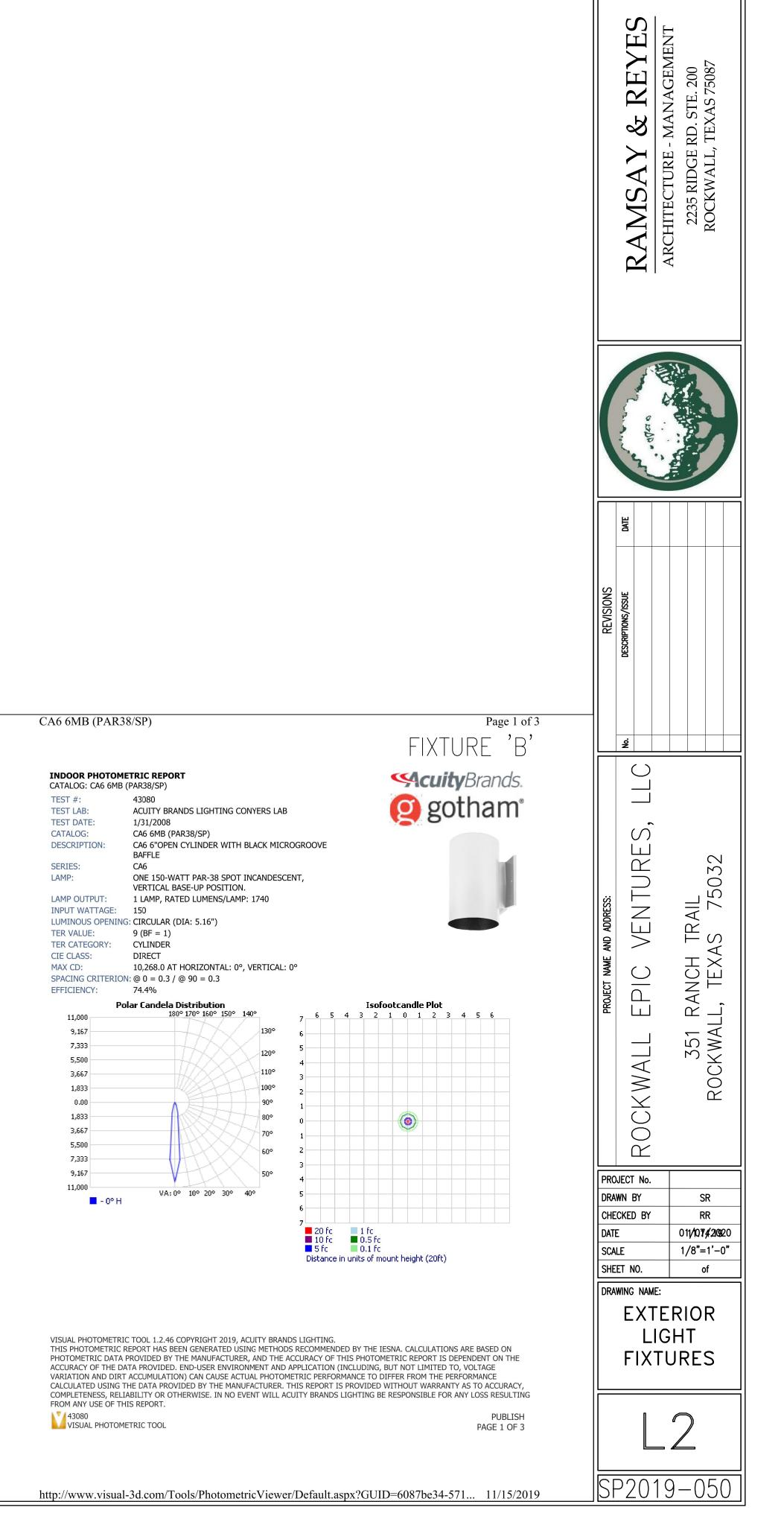
SCALE: 1" = 40'

80

40 20 0 40

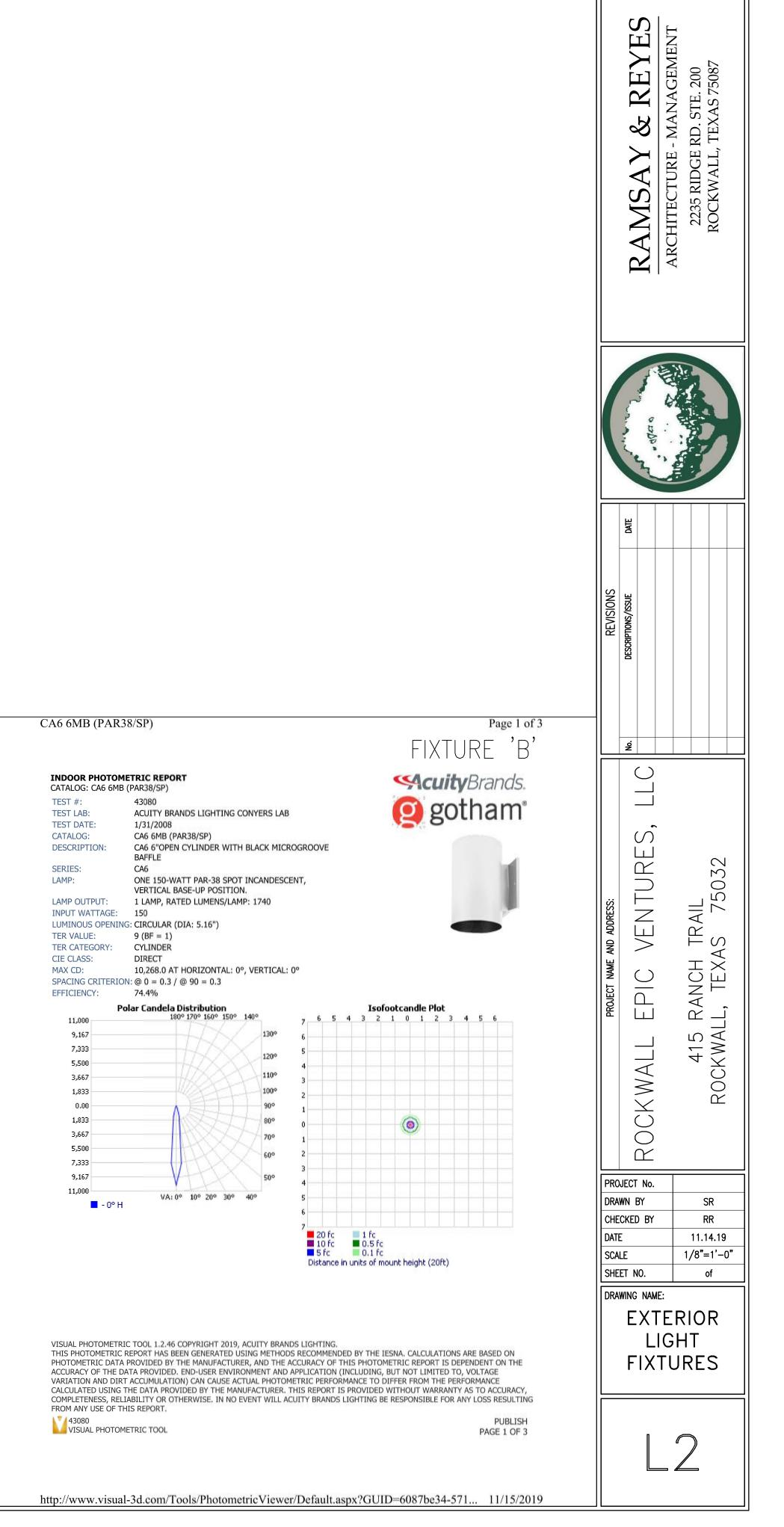


	Э		NIGHTIM	E CONTRACTOR			5 A	Intro	ductio	the page to see all Interactive of ON a compact a		
Specificatio	ns	With Battery						lumina CFL lu	aire ide Iminair	eal for replacin es. Photocell	ig small inc and batter	andescent a y pack opti
Star Width:	ndard 5"	Pack(EL) 5-7/8"						balcor	nies, g	D great for in parage or wa	arehouse e	entrances, a
Height: ⁵⁻	-1/8"	6-1/8"								olications. Wh d junction bc		-
Depth: 2-	-3/4"	4-1/4"						access has yo		r conduit entr	y/through	wiring, LIL l
Weight: ^{1.}	5 lbs	3 lbs						nas yo		ered:		
Ordering I	nfori	mation								EXAMPLE: L	IL LED 40	K MVOLT V
LIL LED												
Series	Color	Temperature	Voltage		Controls	5			Mountin	g	Finish	
LIL LED	30K 40K	3000 K 4000 K	MVOLT	120 / 277V ¹	(blank) PE EL		putton photoce pack ²	2 ^{1,2}	(blank) BB	None Back box accessory for conduit wiring ³	DDBTXD WH	Textured dark bronze White
		Accessori Ordered and shipped separa						Γ driver oper)V and 277V (50/60Hz).		
LIL LED BB DDBTXD Lil Led BB WH		box for conduit entry appl box for conduit entry appl			9WXH		lumina	nal accessory ire or separa ency battery	tely. Shippe	entry wiring. Can be or ed separately. BB option ersion.	dered with the is not available wit	h
pack options to pr up to 100W incand or warehouse entr. lighting in outdoor CONSTRUCTION Aluminum housing polycarbonate lens environments! OPTICS Light engines are a reports for specific ELECTRICAL LED technology pr	L LED colovide a glescent or ances, and environm with whit is creates is available in fixture provides lo	mbines a sleek, compa reat solution for wall m r 32W CFL luminaires in d security applications nents. te or textured dark bro uniform light distribution in 3000K and 4000K CC	ount applica i installation It can also b nze paint for on, and it is l Ts. See Ligh	itions. LIL LED is s above doors, b be used for decor r lasting durability JV resistant - grea ting Facts label a at 25°C). Electro	ideal for repl alconies, gar ative and ge y. The at for outdoo nd photome	acing age neral or	Easily the ba This lu input. LISTIN UL List to 40° Tested Desigr DLC q confirr Eligibl WARR 5-year www.a	ck box with minaire is n IGS ed to U.S. a C maximun in accorda hLights Con ualified. Ple n which ven a to be sub ANTY limited war cultybrands	two 1/2 ⁱⁱ	Title 20 and Title 24 on Title	ry hubs. wn. Neutral wire i pack versions are 30 standards. ict. Not all version oducts List at ww compliance. located at: is_and_condition	is required for three Rated for -40° C rr e rated to 0° C min ns of this product r w.designlights.org s.aspx.
			2	-			All valu	ues are desi	ign or typi	nay differ as a result c cal values, measured ange without notice.		





	0	RENDAR		Type Hit the Tab key or mouse over the page to see all interactive elements. Introduction						
Width: Height: ⁵	MS With Batte ndard Pack(EL) 5" 5-7/8 -1/8" 6-1/8 -3/4" 4-1/4) 3" 2"		luminaire in CFL lumin make LIL balconies, security ap to a recess accessory	s a compact ar deal for replacing aires. Photocell a _ED great for in garage or war oplications. Whe sed junction box for conduit entry	g small inc and batter stallations rehouse e ether dire <, or using	andescent y pack opti s above do entrances, ectly mount g the back			
-	.5 lbs 3 lb	35		has you co	vered!					
Ordering	Information				EXAMPLE: LI	L LED 40	K MVOLT '			
LIL LED Series	Color Temperature	Voltage	Controls	Moun	ting	Finish				
LIL LED	30K 3000 K 40K 4000 K	MVOLT 120 / 277V ¹	(blank) None PE MVOLT button pl EL Battery pack ²	(blan		DDBTXD WH	Textured dark bronze White			
LIL LED BB DDBTXD Lil Led bb Wh			2. F 3. C	IVOLT driver operates on E and EL cannot be order Optional accessory for con	duit entry wiring. Can be orde pped separately. BB option is	ered with the s not available wit	h			
			17	NSTALLATION asily mounts to recesse	d junction boxes or for sur 2" threaded conduit entry		and conduit entry is required for thre			



RAMSAY & REYES L.L.C.

PROJECT MANAGEMENT · ARCHITECTS · PLANNERS

RE: REQUEST FOR VARIANCE 351 Ranch Trail Rockwall, Texas 75032

To the City of Rockwall, Planning and Zoning Commission

Our intention is to develop this property to visually enhance Ranch Trail, and to not undermine what is written in the code. The building presented in this case compliments, if not exceeds the articulation of all the existing buildings along Ranch Trail. It is with our best interest to continue with the current design of the building and proceed with the site plan application, pending other conflicts. In a compensatory effort for the request, we will wainscot three visible elevations with natural stone and provide landscaping at the front of the proposed building.

Best Regards, Ross Ramsay Texas Architect #2449



2235 RIDGE ROAD ROCKWALL, TEXAS 75087



PLANNING AND ZONING DEPARTMENT 385 S. GOLIAD STREET • ROCKWALL, TX 75087 PHONE: (972) 771-7745 • EMAIL: PLANNING@ROCKWALL.COM

TO:	Planning and Zoning Commission
DATE:	January 14, 2020
APPLICANT:	Rachel Gruber; Perkins and Will
CASE NUMBER:	SP2019-051; Site Plan for Lot 23, Block A, Presbyterian Hospital of Rockwall Addition

SUMMARY

Discuss and consider a request by Rachel Gruber of Perkins and Will on behalf of Jason Linscott of Texas Health Hospital Rockwall for the approval of an amended site plan for a hospital (*Presbyterian Hospital*) on a 18.871-acre parcel of land identified as Lot 23, Block A, Presbyterian Hospital of Rockwall Addition, City of Rockwall, Rockwall County, Texas, zoned Planned Development District 9 (PD-9) for General Retail (GR) District land uses, addressed as 3150 Horizon Road, and take any action necessary.

BACKGROUND

The subject property was annexed on October 17, 1973 by Ordinance No. 73-44. On November 12, 1973, the City Council approved a zoning change [i.e. Ordinance No. 73-49] from Agricultural (AG) District to Planned Development District 9 (PD-9) for single-family, multiple-family, and shopping center uses. Contained in this ordinance was a Preliminary Master Plan for the area. On June 16, 1986, the City Council approved an amendment to the Preliminary Plan for PD-9 via Ordinance No. 86-55 by repealing Ordinance No. 73-49, and establishing zoning for single-family, office-warehouse, and general retail land uses. This is the current regulating ordinance for the subject property. It should be noted that on June 5, 1995, the City Council approved an amendment to Ordinance No. 86-55 [i.e. Ordinance No. 95-17] for the purpose of establishing minimum standards for construction materials. The subject property was platted as Lots 1-14, Block A, Presbyterian Hospital Addition and filed in October of 2010. Since this time, the Presbyterian Hospital Addition has been replatted several times. The applicant has stated to staff that they intend to replat the addition as one (1) lot being ~23.09acres upon site plan approval, which will include Lots 6, 8, 9, 12, and 23. On June 17, 2017, the Planning and Zoning Commission approved an amended site plan [i.e. Case No. SP2017-017] for the purpose of constructing a 5,600 SF expansion on the existing hospital for the emergency department patient walk-in entrance and vestibule.

PURPOSE

On December 13, 2019, the applicant -- *Rachel Gruber of Perkins and Will* -- submitted an application requesting approval of an amended site plan for the purpose of expanding the existing Presbyterian Hospital complex. The six (6) areas of expansion for the hospital total ~84,002 SF and are labeled as Phase 2 on the proposed site plan. These are single floor expansions, with the exception of the bed tower -- *currently two (2)-story facility* -- which will add two (2) more stories with an overall building height of 65-ft. This expansion will increase the total number of beds to 270 beds. Additionally, the expansion will include a ~6,928 SF Central Utility Plant (CUP) that will be located on the southeastern portion of the lot, adjacent to Tubbs Road and Summer Lee Drive. The applicant intends to match the materials found on the existing hospital facility for all proposed structures.

ADJACENT LAND USES AND ACCESS

The subject property is addressed at 3150 Horizon Road. The land uses adjacent to the subject property are as follows:

- <u>North:</u> Directly north of the subject property is a continuation of Planned Development District 9 (PD-9) with medical office uses. Beyond this is Horizon Road, which is identified as a TXDOT4D (*i.e. principle arterial, four [4] lane, divided roadway*) on the City's Master Thoroughfare Plan. Beyond this is Planned Development 13 (PD-13) for Single-Family 7 (SF-7) District land uses and several businesses zoned Commercial (C) District.
- <u>South:</u> Directly south of the subject property is the continuation of Planned Development District 9 (PD-9) for General Retail (GR) District and Single-Family 10 (SF-10) District land uses. This area includes the Fox Chase subdivision, the City of Rockwall sewage plant, and a 7-Eleven at the intersection of Tubbs Road and Horizon Road.
- *East*: Directly east of the subject property is Horizon Road, which is identified as a TXDOT4D (*i.e. principle arterial, four [4] lane, divided roadway*) on the City's Master Thoroughfare Plan. Beyond this is Planned Development 13 (PD-13) for Single-Family 7 (SF-7) District land uses.
- <u>*West.*</u> Directly south of the subject property is the continuation of Planned Development District 9 (PD-9) for General Retail (GR) District and Single-Family 10 (SF-10) District land uses. This area includes the Fox Chase subdivision, the City of Rockwall sewage plant, and a 7-Eleven at the intersection of Tubbs Road and Horizon Road.

DENSITY AND DIMENSIONAL REQUIREMENTS

According to Section 1, *Land Use Schedule*, of Article IV, *Permissible Uses*, of the Unified Development Code (UDC), the proposed use (*i.e. hospital*) is a permitted *by-right* land use in a General Retail (GR) District. The subject property has multiple points of ingress and egress, with the main entrance located along Horizon Road. The applicant is providing an additional 308 parking spaces for the expansion of the site, bringing the total parking count to 1,285 parking spaces. This meets or exceeds the standards of the UDC. With this being said, the submitted site plan, landscape plan, treescape plan, photometric plan, and building elevations generally conform to the technical requirements contained within Planned Development District 9 (PD-9) and the Unified Development Code (UDC). A summary of the density and dimensional requirements for the subject property are as follows:

Ordinance Provisions	Zoning District Standards	Conformance to the Standards
Minimum Lot Area	6,000 Sq. Ft.	x=23-Acres; In Conformance
Minimum Lot frontage	60-Feet	x>60-Feet; In Conformance
Minimum Lot Depth	100-Feet	x>100-Feet; In Conformance
Minimum Front Yard Setback	15-Feet	x>15-Feet; In Conformance
Minimum Rear Yard Setback	10-Feet	x>10-Feet; In Conformance
Minimum Side Yard Setback	10-Feet	x>10-Feet; In Conformance
Maximum Building Height	120-Ft w/o SUP	x=65-Feet; SUP Pending
Max Building/Lot Coverage	40%	x<40%; In Conformance
Minimum Masonry Requirement (PD-9)	90%	x>90%; In Conformance
Floor Area Ratio	2:1	x<2:1; In Conformance
Minimum Number of Parking Spaces	1,165	1,285 Provided; In Conformance
Minimum Landscaping Percentage	15%	x>24.7%; In Conformance
Maximum Impervious Coverage	85 to 90%	<85%; In Conformance

TREESCAPE PLAN

The treescape plan provided by the applicant indicates a total of 712-caliper inches to be removed from the site and the provision of 280-caliper inches with the proposed development. This will leave a mitigation balance due of 432-caliper inches. The applicant is requesting relief for the 432-inches of mitigation. According to Section 5.7, of Article IX, *Tree Preservation*, of the Unified Development Code (UDC), the City Council -- *upon recommendation from the Planning and Zoning Commission* -- may consider an alternative tree mitigation settlement agreement where, due to hardship, the applicant is unable to meet the requirements of this article or where it is determined that adherence to the tree mitigation requirements will create a hardship for an applicant. If the applicant's request is denied they will have to satisfy the tree mitigation balance by either: [1] paying \$43,200 into the tree fund, [2] planting 432 caliper inches on site, or [3] providing 432 caliper inches to the Parks and Recreation Department. This has been added as a condition of approval.

CONFORMANCE WITH THE CITY'S CODES

The underlying zoning for Planned Development District 9 (PD-9) is General Retail (GR) District. Subsection 4.04, *General Retail (GR) District*, of Article V, *District Development Standards*, of the Unified Development Code (UDC), states that this district is intended to provide limited retail and service uses for nearby residential neighborhoods and are not intended to be a major commercial/retail district. General Retail (GR) Districts should be adequately buffered from residential land uses. General Retail (GR) Districts are generally situated in close proximity to an arterial or major collector that is capable of carrying the traffic generated by the land uses in the district. Since the General Retail (GR) District is located close to residential areas, the development standards are more stringent and similar to the Residential-Office (RO) and Neighborhood Services (NS) Districts. In this case, the applicant's proposal is adjacent to Horizon Road -- *a principle arterial identified as a TXDOT 4D on the City's Master Thoroughfare Plan.* The hospital land use is not typically considered an intensive commercial land use, but may be a higher-volume water/wastewater user on average for this district. With regard to the land use, a hospital is permitted *by-right* in a General Retail (GR) District.

The addition of the Central Utility Plant (CUP) at the southeastern portion of the lot is within 400-feet of the Fox Chase residential neighborhood adjacent to Summer Lee Drive. According to Section 6.1(C), of *Article VI, Parking and Loading*, of the *Unified Development Code* (UDC), (I)oading docks that are within 400 feet of a residential district shall be equipped with noise attenuation devices and screened from view of adjacent residential lots. Although the loading dock is not designed for use by a large vehicle (*i.e. eighteen-wheeler, etc.*), there will be vehicular traffic at the loading area of this facility. Staff should point out that the loading area does face west, and not towards the residential subdivision.

CONFORMANCE WITH OURHOMETOWN VISION 2040 COMPREHENSIVE PLAN

The Future Land Use Plan adopted with the OURHometown Vision 2040 Comprehensive Plan (*Comp Plan*) indicates that the subject property is located within the <u>Medical District</u> which is "...a highly specialized district that is characterized by the medical and professional offices, which line Horizon Road [FM-3097], Rockwall Parkway, and Tubbs Road. At the center of this district is Presbyterian Hospital of Rockwall, a ~100,000 SF full service hospital facility. Along the southern boundary of the district is a long-term rehabilitation center followed by an assisted living facility. Extending north from W. Ralph Hall Parkway are several retail and personal service businesses that transition the district from medical and professional offices to commercial/retail land uses, which are more characteristic of the land uses along Ridge Road [FM-740]."

In addition, the Comprehensive Plan states "(a)ll non-residential buildings should be designed so that negative visual impacts of the development are minimized" [*Goal 3, Visual Impacts*]. Policy 3 indicates that "…loading dock areas should be screened with berms, landscaping, and wrought iron fences…to ensure that these areas are properly screened at the time of development." In this case, the applicant is proposing a Central Utility Plant (CUP) that faces Tubbs Road, which is identified as a M4D (*i.e. major*

collector, four [4] lane, divided roadway) on the City's Master Thoroughfare Plan. Although the building serves a general purpose for the hospital, the design of the CUP is not indicative of the surrounding medical facilities. The east elevation facing Tubbs Road has a metal stairway leading to a platform with a metal railing. This design is generally found at the rear of buildings. Staff has requested the applicant to consider reorienting the building or to provide aesthetic elements that would alleviate the possible negative visual impact. The applicant has made changes by including burnished block pedestals with decorative light fixtures, an architectural handrail, and storefront glass at the entrance. Additionally, the applicant is providing additional landscaping around the facility, as well as providing additional landscaping along Summer Lee Drive to better screen the CUP from Tubbs Road and the Fox Chase residential neighborhood. However, the amended elevations of the CUP do not appear to meet the intent of the Comprehensive Plan and the Architectural Review Board (ARB) will review them for conformity to the surrounding area at their meeting on January 14, 2020.

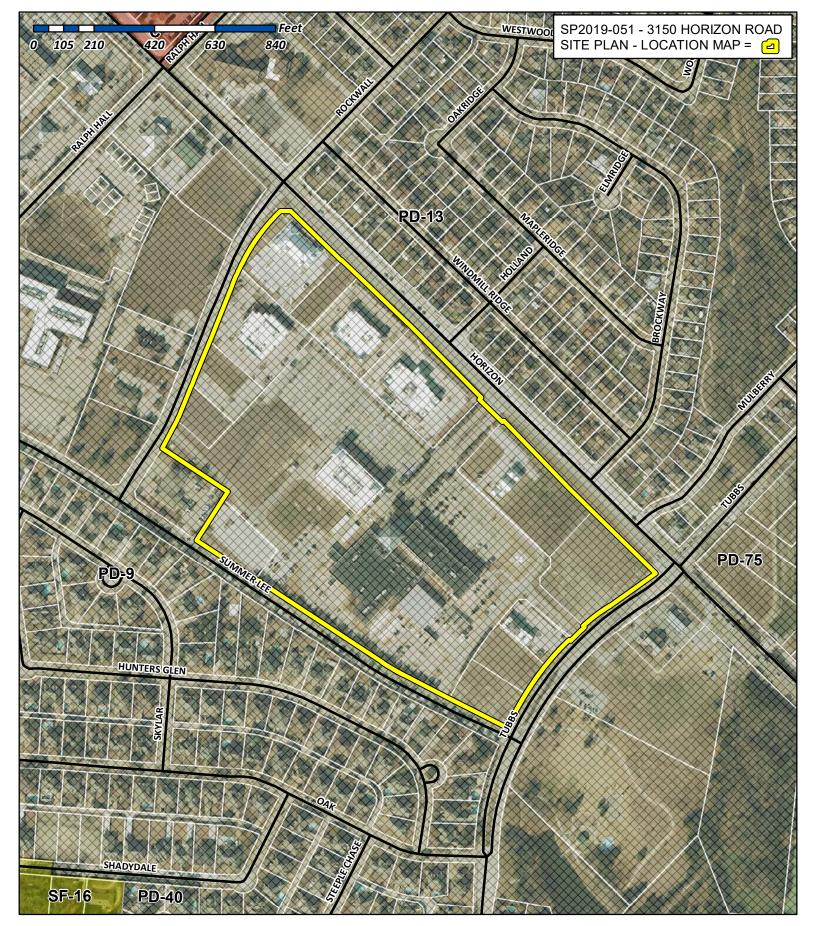
ARCHITECTURAL REVIEW BOARD (ARB)

On December 30, 2019, the Architectural Review Board (ARB) did not meet due to lack of a quorum; therefore, the ARB will provide the Planning and Zoning Commission with recommendations at the *January 14, 2020* Planning and Zoning Commission meeting.

CONDITIONS OF APPROVAL

If the Planning and Zoning Commission chooses to approve the applicant's request, then staff would propose the following conditions of approval:

- (1) All staff comments provided by the Planning, Engineering and Fire Department must be addressed prior to the submittal of a building permit;
- (2) The tree mitigation balance will need to be satisfied prior to the issuance of a building permit; and,
- (3) Any construction resulting from the approval of this site plan shall conform to the requirements set forth by the Unified Development Code (UDC), the International Building Code (IBC), the Rockwall Municipal Code of Ordinances, city adopted engineering and fire codes and with all other applicable regulatory requirements administered and/or enforced by the state and federal government.



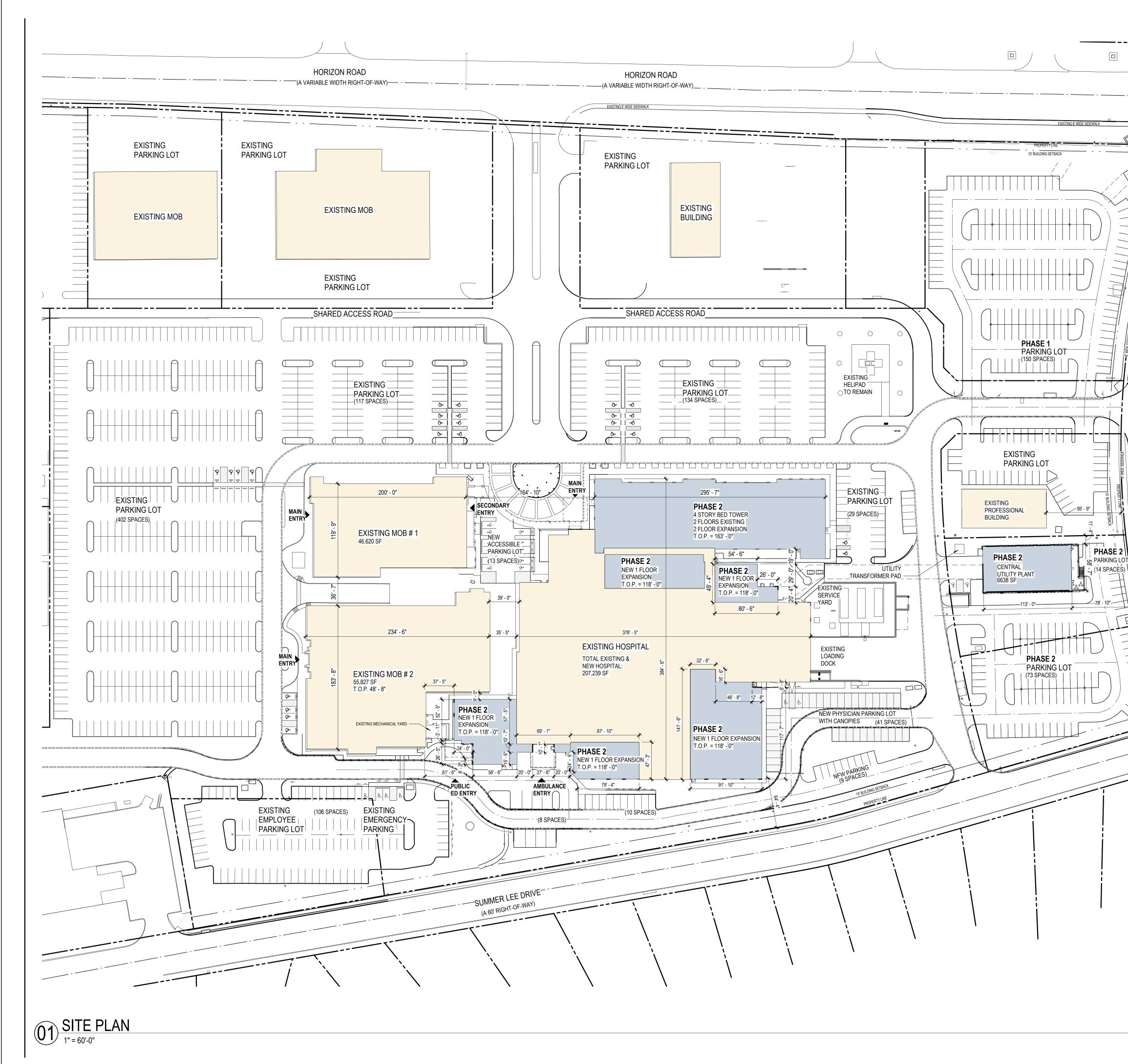


City of Rockwall Planning & Zoning Department 385 S. Goliad Street

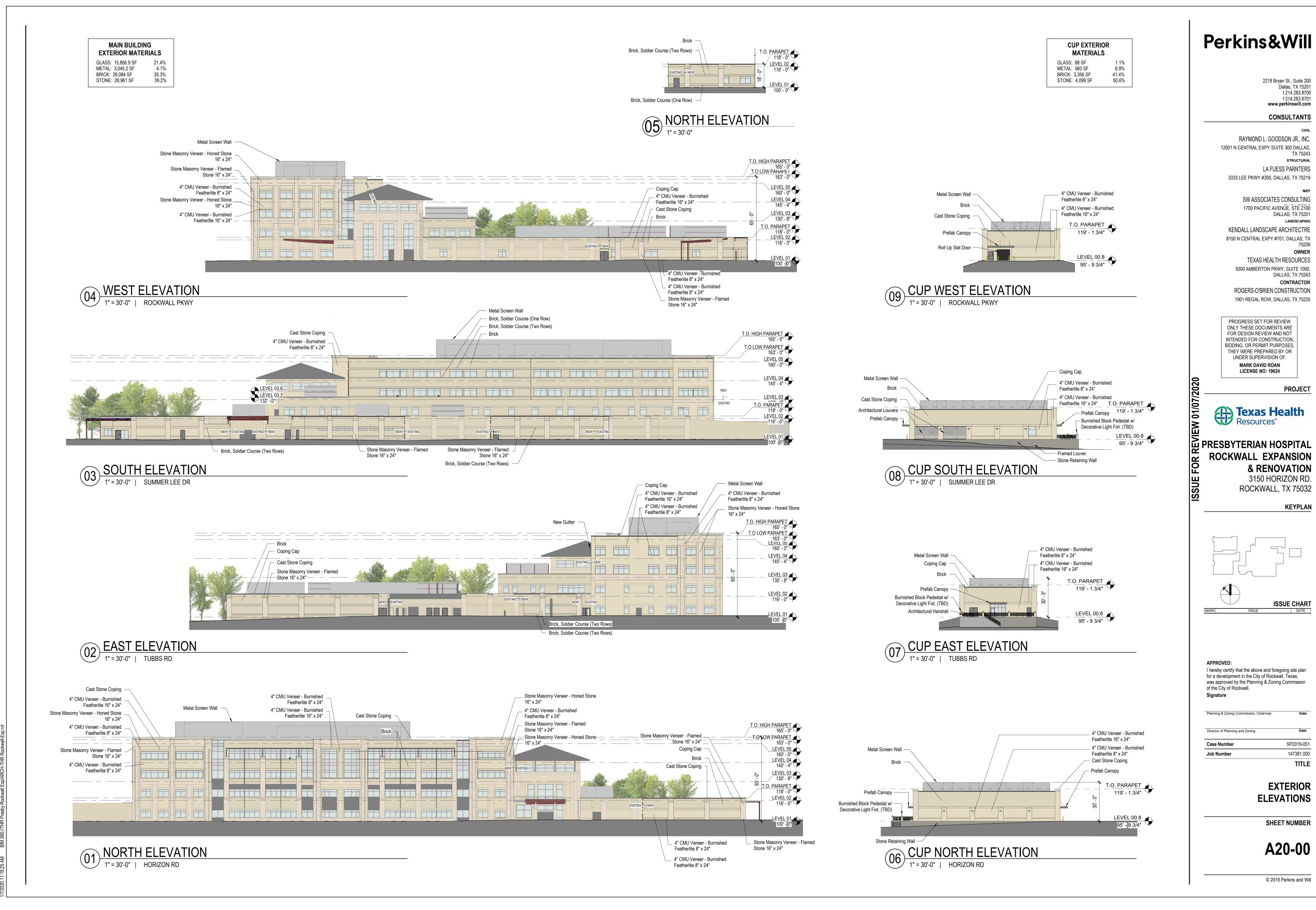
Planning & Zoning Departm 385 S. Goliad Street Rockwall, Texas 75032 (P): (972) 771-7745 (W): www.rockwall.com The City of Rockwall GIS maps are continually under development and therefore subject to change without notice. While we endeavor to provide timely and accurate information, we make no guarantees. The City of Rockwall makes no warranty, express or implied, including warranties of merchantability and fitness for a particular purpose. Use of the information is the sole responsibility of the user.



	DEVELOPMEN City of Rockwall Planning and Zonir 385 S. Goliad Street Rockwall, Texas 7508	ng Departmer		IOTE: THE APPLICA	NG CASE NO. SP TION IS NOT CONSID NNING DIRECTOR AN NING:	ERED ACCEP	TED BY THE
Please check the ap	opropriate box below to indica	te the type of deve	lopment reque	st [SELECT ONL	Y ONE BOX]:		
Preliminary Pl Final Plat (\$300.0 Replat (\$300.0 Amending or l Plat Reinstate Site Plan Applicat	100.00 + \$15.00 Acre) ¹ at (\$200.00 + \$15.00 Acre) ¹ 0.00 + \$20.00 Acre) ¹ 00 + \$20.00 Acre) ¹ Minor Plat (\$150.00) ment Request (\$100.00)	n (\$100.00)	Zoning Specifi PD Dev Other App Tree R Varian Notes: I: In determ	c Use Permit (\$2 velopment Plans <i>lication Fees:</i> emoval (\$75.00) ce Request (\$100 ning the fee, please	0 + \$15.00 Acre) ¹ 00.00 + \$15.00 Acr (\$200.00 + \$15.00 0.00) e use the exact acreag on less than one acre,	Acre) ¹ e when multi	
PROPERTY INFO	RMATION [PLEASE PRINT]						
Address	3150 Horizon Road, F	Rockwall, TX 7	5032				
Subdivision	4703 Presbyterian Ho	ospital of Rock	wall	Lot	23	Block	A
General Location							
ZONING SITE P	LAN AND PLATTING INFO						
Current Zoning			Current l	lse F1			
Proposed Zoning			Proposed L				
÷	23.0864	Lots [Current]					
SITE PLANS AND	PLATS: By checking this box you ac	knowledge that due to	the passage of <u>Hi</u>	3 <u>3167</u> the City no	Lots [Proposed]	with regard	to its approva
process, and faile	ire to address any of staff's comment.	s by the date provided o	on the Developmen	t Calendar will res	ılt in the denial of yo	ur case.	
	CANT/AGENT INFORMAT Texas Health Hospital					ARE REQUIRE	D]
Contact Person	Jason Linscott	Rockwall	Applica		and Will		
Address	3150 Horizon Road		Contact Perso	raonor			
Address	STSU HUHZUH KUAU		Addre		yan Street		
City, State & Zip	Rockwall, TX 75032		City State 8.7	Suite 20			
	469-698-1354		City, State & Z Phoi		TX 75201		
	jason.linscott@phrtexa	as com	E-Mi		ruber@perki	inewill	am
NOTARY VERIFI Before me, the undersig	CATION [REQUIRED] gned authority, on this day personally ue and certified the following:	lacon Li			e undersigned, who		
cover the cost of this ap that the City of Rockwa	m the owner for the purpose of this a plication, has been paid to the City of Ill (i.e. "City") is authorized and perm any copyrighted information submitte	Rockwall on this the itted to provide inform	ation contained w	ember ithin this application	_,20 <u>19</u> . By sig on to the public. Th sassociated or in res	ning this app e City is also ponse to a re +STY L _T GA	lication, I agree authorized and quest for public RZA
Given under my hand ai	nd seal of office on this the <u>13th</u>	day of	, 20 <u>19</u> .	NUN STREET	Comm.	ublic, State Expires 11- ly ID 1263	()9-2023
Notary Public in	and for the State of Texas	25		M	Commission Expire	s)11°	2123
						111	1100



	SITE PLAN INFORMATION	Perkins&Will
	SITE TO BE REPLATTED INTO ONE LOT INCLUDING LOTS 6, 8, 9, 12, AND 23. TOTAL APPROXIMATE SITE AREA: 1,005,644 SF OR 23.09 ACRES TOTAL SITE AREA AND EXACT LOT DIMENSIONS PENDING PER NEW PLAT	2218 Bryan St., Suite 200 Dallas, TX 75201 t 214.283.8700 f 214.283.8701 www.perkinswill.com CONSULTANTS crvi∟ RAYMOND L. GOODSON JR., INC.
8 MDE SQE		12001 N CENTRAL EXPY SUITE 300 DALLAS, TX 75243 structural LA FUESS PARNTERS
$ \geq 1 $	PARKING SPACES REQUIRED	3333 LEE PKWY #300, DALLAS, TX 75219
8 WDE SIDEWLK	TEXAS HEALTH AND HUMAN SERVICES COMMISSION1 SPACE PER BED270 BEDS= 270 SPACES1 SPACE PER DAY SHIFT EMPLOYEE380 EMPLOYEES= 380 SPACES4 SPACES PER OUTPT. SURG. PROC.4 ROOMS= 16 SPACES1 SPACE PER 200 SF - MOB 140000 SF = 200 SPACES1 SPACE PER 200 SF - MOB 240000 SF = 200 SPACESSUBTOTAL1066 SPACES REQUIREDCITY OF ROCKWALLEXISTING DIAGNOSTIC CENTER4 + 61 = 65 SPACES12,382 SQ. FT.4 SPACES FOR FIRST 200 SQ. FT.1 SPACE FOR EVERY 200 SQ. FT.1095 SPACES REQUIRED200 SQ. FT.1095 SPACES REQUIREDREQUIRED ACCESSIBLE SPACES FORCUISTING ACCESSIBLE SPACES FORCUIRED ACCESSIBLE SPACES FOR	MEP SW ASSOCIATES CONSULTING 1700 PACIFIC AVENUE, STE 2100 DALLAS, TX 75201 LANDSCAPING KENDALL LANDSCAPE ARCHITECTRE 8150 N CENTRAL EXPY #701, DALLAS, TX 75206 OWNER TEXAS HEALTH RESOURCES 9300 AMBERTON PKWY, SUITE 1000, DALLAS, TX 75243 CONTRACTOR ROGERS-O'BRIEN CONSTRUCTION
	EXISTING CONSTRUCTION, NEW ADDITION, AND RENOVATIONS TO MAJOR FUNCTION AREAS 10% FOR OUTPATIENT 13 SPACES	1901 REGAL ROW, DALLAS, TX 75235
Γ Γ	20 + 1 FOR EVERY 100 OVER 1000 21 SPACES TOTAL 34 SPACES REQUIRED	PROGRESS SET FOR REVIEW ONLY THESE DOCUMENTS ARE FOR DESIGN REVIEW AND NOT
TUBBS ROAD	PARKING SPACES PROVIDED	INTENDED FOR CONSTRUCTION, BIDDING, OR PERMIT PURPOSES. THEY WERE PREPARED BY OR
TUBBS	EXISTING SPACES STANDARD ACCESSIBLE AMBULANCE TO REMAIN SPACES SPACES SPACES SPACES	UNDER SUPERVISION OF: MARK DAVID ROAN LICENSE NO: 19624
(AN)	951 SPACES 26 SPACES	070 PROJECT
	ADDITIONS & RENOVATIONS +3 SPACES +8 SPACES #6 NEW PARKING LOT +3 SPACES +8 SPACES #5 NEW PHYSICIAN PARKING +43 SPACES +2 SPACES #4 NEW LOT +76 SPACES +2 SPACES #3 NEW LOT +11 SPACES +2 SPACES #2 NEW LOT +150 SPACES +3 SPACES #1 NEW ACCESSIBLE LOT +13 SPACES TOTAL PARKING SPACES PROVIDED 308 NEW + 977 EXISTING = 1285 SPACES NOTES: 1. THE EXISTING MARKED ACCESSIBLE SPACES TO REMAIN MAY NOT MEET CURRENT GUIDELINES FOR ACCESSIBILITY. THE SCOPE OF THIS PROJECT DOES NOT INCLUDE UPDATING OF THE EXISTING SPACES.	PROJECT PROJECT PROJECT PRESEVICES PRE
	SITE PLAN LEGEND	
	NEW CONSTRUCTION PROPERTY LINE EASEMENT, BUILDING SETBACK & R.O.W. NEW FIRE LANE EXISTING FIRE LANE	APPROVED: I hereby certify that the above and foregoing site plan for a development in the City of Rockwall, Texas, was approved by the Planning & Zoning Commission of the City of Rockwall. Signature Planning & Zoning Commission, Chairman Date Director of Planning and Zoning Date Case Number SP2019-051 Job Number 147381.000
	SITE PLAN	SITE PLAN
	NOTES BY NUMBER	SHEET NUMBER
	ST8 AREAWAY	A01-00
	S18 AREAWAY ST9 RETAINING WALL AND CONCRETE STEPS - REF. STRUCT. ST11 EXISTING ACCESS PARKING	

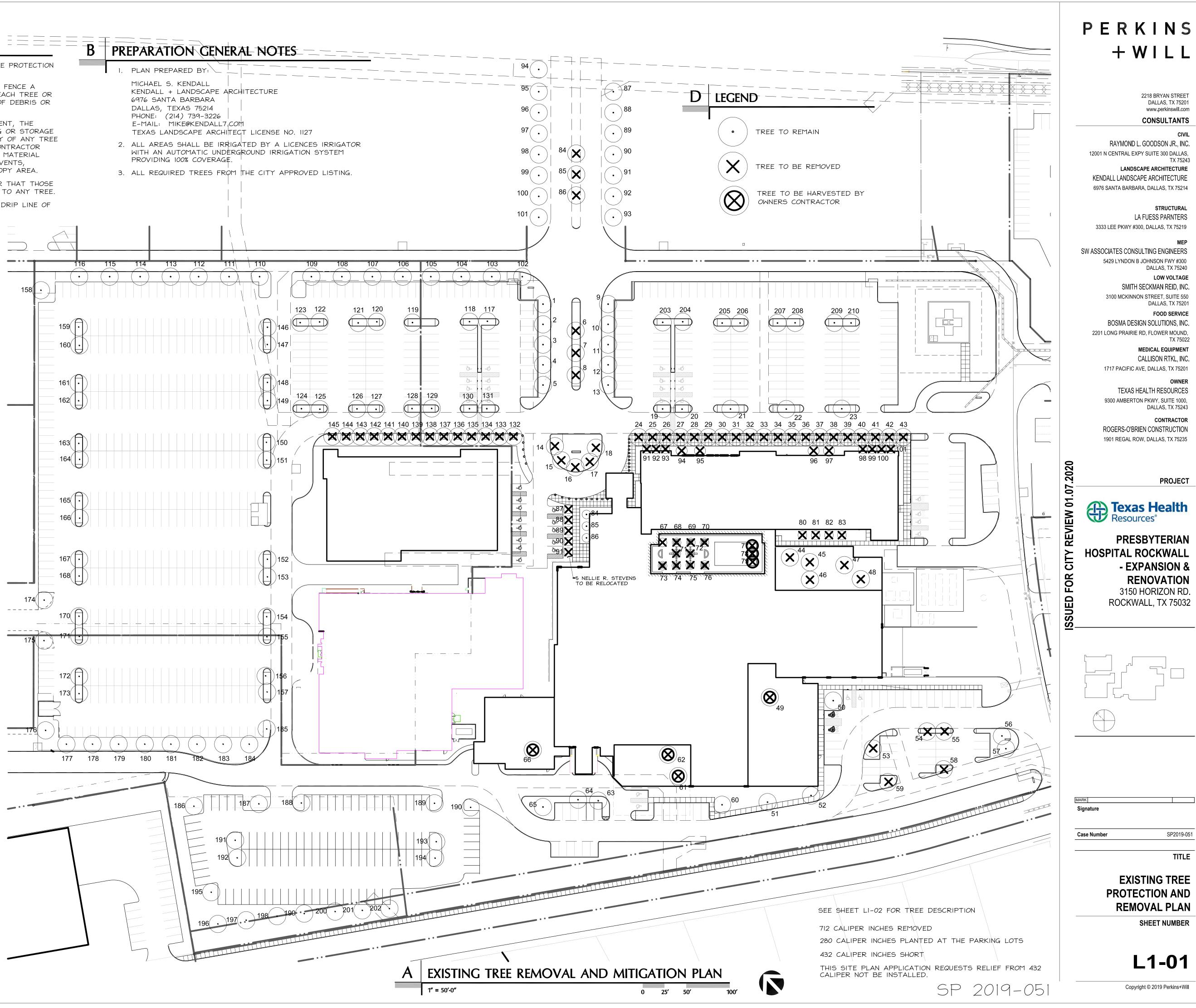


TREE PRESERVATION NOTES

_ ___ __ __ __

CONTRACTOR SHALL ADHERE TO THE FOLLOWING TREE PROTECTION MEASURES:

- I. THE CONTRACTOR SHALL ERECT A PLASTIC MESH FENCE A MINIMUM OF FOUR (4') FEET IN HEIGHT AROUND EACH TREE OR GROUP OF TREES TO PREVENT THE PLACEMENT OF DEBRIS OR FILL WITHIN THE DRIP LINE.
- 2. DURING THE CONSTRUCTION PHASE OF DEVELOPMENT, THE CONTRACTOR SHALL PROHIBIT CLEANING, PARKING OR STORAGE OF EQUIPMENT OR MATERIALS UNDER THE CANOPY OF ANY TREE OR GROUP OF TREES BEING PRESERVED. THE CONTRACTOR SHALL NOT ALLOW THE DISPOSAL OF ANY WASTE MATERIAL SUCH AS, BUT NOT LIMITED TO, PAINT, OIL, SOLVENTS, ASPHALT, CONCRETE, MORTAR, ETC. IN THE CANOPY AREA.
- 3. NO ATTACHMENTS OR WIRES OF ANY KIND, OTHER THAT THOSE OF A PROTECTIVE NATURE, SHALL BE ATTACHED TO ANY TREE.
- 4. NO FILL OR EXCAVATION MAY OCCUR WITHIN THE DRIP LINE OF A TREE TO BE PRESERVED.



CIVIL

TX 75243

MEP

TX 75022

OWNER

SP2019-051

TITLE

A	EXISTING TREE REMOVA	AL AND PROTECTIO
	EXISTING TREE REMOVA I. LIVE OAK 12" CALIPER 3. LIVE OAK 12" CALIPER 4. LIVE OAK 12" CALIPER 5. LIVE OAK 12" CALIPER 6. PISTACHIO 10" CALIPER 7. PISTACHIO 10" CALIPER 8. PISTACHIO 10" CALIPER 11. LIVE OAK 12" CALIPER 12. LIVE OAK 12" CALIPER 13. LIVE OAK 12" CALIPER 14. LIVE OAK 12" CALIPER 15. LIVE OAK 12" CALIPER 14. LIVE OAK 12" CALIPER 15. LIVE OAK 12" CALIPER 16. LIVE OAK 12" CALIPER 17. LIVE OAK 23" CALIPER 18. LIVE OAK 23" CALIPER 19. RED OAK 14" CALIPER 20. RED OAK 14" CALIPER 21. RED OAK 14" CALIPER 22. RED OAK 14" CALIPER 23. RED OAK 14" CALIPER 24. BALD CYPRESS 14" CALIPER 25. BALD CYPRESS 14" CALIPER 26. BALD CYPRESS 14" CALIPER 27. BALD CYPRESS 14" CALIPER 28. BALD CYPRESS 14" CALIPER 29. BALD CYPRESS 14" CALIPER 20. BALD CYPRESS 14" CALIPER 20. BALD CYPRESS 14" CALIPER 20. BALD CYPRESS 14" CALIPER 20. BALD CYPRESS 14" CALIPER 23. BALD CYPRESS 14" CALIPER 24. BALD CYPRESS 14" CALIPER 25. BALD CYPRESS 14" CALIPER 26. BALD CYPRESS 14" CALIPER 27. BALD CYPRESS 14" CALIPER 28. BALD CYPRESS 14" CALIPER 29. BALD CYPRESS 14" CALIPER 29. BALD CYPRESS 14" CALIPER 20. BALD CYPRESS 14" CALIPER 20. BALD CYPRESS 14" CALIPER 21. BALD CYPRESS 14" CALIPER 23. BALD CYPRESS 14" CALIPER 24. BALD CYPRESS 14" CALIPER 25. BALD CYPRESS 14" CALIPER 26. BALD CYPRESS 14" CALIPER 27. BALD CYPRESS 14" CALIPER 28. BALD CYPRESS 14" CALIPER 29. BALD CYPRESS 14" CALIPER 20. BALD CYPRESS 14" CALIPER 20. BALD CYPRESS 14" CALIPER 21. BALD CYPRESS 14" CALIPER 22. BALD CYPRESS 14" CALIPER 23. BALD CYPRESS 14" CALIPER 24. RED OAK 10" CALIPER 25. SANTOOTH OAK 10" CALIPER 26. RED OAK 10" CALIPER 27. IVE OAK 10" CALIPER 26. RED OAK 10" CALIPER 27. PISTACHIO 50" CALIPER 27. PISTACHIO 50" CALIPER 28. RED OAK 12" CALIPER 29. SANTOOTH OAK 50" CALIPER 29. PISTACHIO 50" CALIPER 29. PISTACHIO 50" CALIPER 29. PISTACHIO 50" CALIPER 2	AL AND PROTECTION AL AND PROTECT TO REMAIN AND PROTECT TO REMOVE TO REMAIN AND PROTECT TO REMAIN AND
	79. MAGNOLIA7" CALIPER80. MAGNOLIA7" CALIPER81. MAGNOLIA7" CALIPER82. MAGNOLIA7" CALIPER83. MAGNOLIA7" CALIPER84. PISTACHIO10" CALIPER85. PISTACHIO6" CALIPER86. PISTACHIO8" CALIPER87. LIVE OAK12" CALIPER89. LIVE OAK12" CALIPER91. LIVE OAK12" CALIPER92. LIVE OAK12" CALIPER93. LIVE OAK12" CALIPER94. LIVE OAK12" CALIPER95. LIVE OAK12" CALIPER96. LIVE OAK12" CALIPER97. LIVE OAK12" CALIPER98. LIVE OAK12" CALIPER98. LIVE OAK12" CALIPER98. LIVE OAK12" CALIPER	TO BE REMOVED TO REMAIN AND PROTECT TO REMAIN AND PROTECT TO REMAIN AND PROTECT TO REMAIN AND PROTECT

ION LEGEND

100. LIVE GAK 12' CALPER TO REMAIN AND PROTECT 101. LIVE GAK 12' CALPER TO REMAIN AND PROTECT 102. LIVE GAK 12' CALPER TO REMAIN AND PROTECT 103. LIVE GAK 12' CALPER TO REMAIN AND PROTECT 104. LIVE GAK 12' CALPER TO REMAIN AND PROTECT 105. LIVE GAK 12' CALPER TO REMAIN AND PROTECT 105. LIVE GAK 12' CALPER TO REMAIN AND PROTECT 105. LIVE GAK 12' CALPER TO REMAIN AND PROTECT 104. LIVE GAK 12' CALPER TO REMAIN AND PROTECT 105. LIVE GAK 12' CALPER TO REMAIN AND PROTECT 106. LIVE GAK 12' CALPER TO REMAIN AND PROTECT 107. DRAKE ELM 8' CALPER TO REMAIN AND PROTECT 108. LIVE GAK 12' CALPER TO REMAIN AND PROTECT 109. DRAKE ELM 8' CALPER TO REMAIN AND PROTECT 109. DRAKE ELM 8' CALPER TO REMAIN AND PROTECT 109. DRAKE ELM 8' CALPER TO REMAIN AND PROTECT <td< th=""><th></th><th>TO DEMAND AND DOOTECT</th></td<>		TO DEMAND AND DOOTECT
 I.U.F. DAK. IP' CALIPER TO REMAIN AND PROTECT I.D. DRAKE ELM IP' CALIPER TO REMAIN AND PROTECT DRAKE ELM IP' CALIPER TO REMAIN AND PROTECT	101. LIVE OAK 12" CALIPER	TO REMAIN AND PROTECT
IOS. LIVE OAK [2" CALIPER TO REPAIN AND PROTECT IOS. LIVE OAK [2" CALIPER TO REPAIN AND PROTECT IOS. LIVE OAK [2" CALIPER TO REPAIN AND PROTECT IOS. LIVE OAK [2" CALIPER TO REPAIN AND PROTECT IOS. LIVE OAK [2" CALIPER TO REPAIN AND PROTECT II. LIVE OAK [2" CALIPER TO REPAIN AND PROTECT II. LIVE OAK [2" CALIPER TO REPAIN AND PROTECT IS. LIVE OAK [2" CALIPER TO REPAIN AND PROTECT IS. LIVE OAK [2" CALIPER TO REPAIN AND PROTECT IS. LIVE OAK [2" CALIPER TO REPAIN AND PROTECT IS. DEVE OAK [2" CALIPER TO REPAIN AND PROTECT IS. DEVE OAK [2" CALIPER TO REPAIN AND PROTECT IS. DEAKE ELM [3" CALIPER TO REPAIN AND PROTECT IS. DEAKE ELM [3" CALIPER TO REPAIN AND PROTECT IS. DRAKE ELM [3" CALIPER TO REPAIN AND PROTECT IS. DRAKE ELM [3" CALIPER TO REPAIN AND PROTECT IS. DRAKE ELM [3" CALIPER TO REPAIN AND PROTECT IS. DRAKE ELM [3" CALIPER TO REPAIN AND PROTECT IS. DRAKE ELM [3" CALIPER TO REPAIN AND PROTECT IS. DRAKE ELM [3" CALIPER TO REPAIN AND PROTECT IS. DRAKE ELM [3" CALIPER TO REPAIN AND PROTECT	103. LIVE OAK 12" CALIPER	TO REMAIN AND PROTECT
107. LIVE OAK 12' CALIPER TO REMAIN AND PROTECT 108. LIVE OAK 12' CALIPER TO REMAIN AND PROTECT 110. LIVE OAK 12' CALIPER TO REMAIN AND PROTECT 111. LIVE OAK 12' CALIPER TO REMAIN AND PROTECT 113. LIVE OAK 12' CALIPER TO REMAIN AND PROTECT 114. LIVE OAK 12' CALIPER TO REMAIN AND PROTECT 115. LIVE OAK 12' CALIPER TO REMAIN AND PROTECT 116. LIVE OAK 12' CALIPER TO REMAIN AND PROTECT 117. DRAKE ELM 8' CALIPER TO REMAIN AND PROTECT 120. DRAKE ELM 8' CALIPER TO REMAIN AND PROTECT 121. DRAKE ELM 8' CALIPER TO REMAIN AND PROTECT 122. DRAKE ELM 8' CALIPER TO REMAIN AND PROTECT 123. DRAKE ELM 8' CALIPER TO REMAIN AND PROTECT 124. DRAKE ELM 8' CALIPER TO REMAIN AND PROTECT 125. DRAKE ELM 8' CALIPER TO REMAIN AND PROTECT 126. DRAKE ELM 8' CALIPER TO REMAIN AND PROTECT 127. DRAKE ELM 8' CALIPER TO REMAIN AND PROTECT 128. DRALD CYPRES57' CALIPER TO REMAIN AND PROTECT 129. DRAKE	105. LIVE OAK 12" CALIPER	TO REMAIN AND PROTECT
100, LUYE OAK 12" CALIPER TO REMAIN AND PROTECT 110, LUYE OAK 12" CALIPER TO REMAIN AND PROTECT 111, LUYE OAK 12" CALIPER TO REMAIN AND PROTECT 111, LUYE OAK 12" CALIPER TO REMAIN AND PROTECT 116, LUYE CAK 12" CALIPER TO REMAIN AND PROTECT 116, LUYE CAK 12" CALIPER TO REMAIN AND PROTECT 117, DRACE ELM 9" CALIPER TO REMAIN AND PROTECT 110, DRACE ELM 9" CALIPER TO REMAIN AND PROTECT 120, DRACE ELM 9" CALIPER TO REMAIN AND PROTECT 121, DRACE ELM 9" CALIPER TO REMAIN AND PROTECT 122, DRACE ELM 9" CALIPER TO REMAIN AND PROTECT 123, DRACE ELM 9" CALIPER TO REMAIN AND PROTECT 124, DRACE ELM 9" CALIPER TO REMAIN AND PROTECT 125, DRACE ELM 9" CALIPER TO REMAIN AND PROTECT 124, DRACE ELM 9" CALIPER TO REMAIN AND PROTECT 125, DRACE ELM 9" CALIPER TO REMAIN AND PROTECT 126, DRALD CYPRESSOT CALIPER TO REMAIN AND PROTECT 126, DRALD CYP	107. LIVE OAK 12" CALIPER	TO REMAIN AND PROTECT
III. LIVE OAK 12' CALIPER TO REMAIN AND PROTECT IIS. LIVE OAK 12' CALIPER TO REMAIN AND PROTECT IIS. LIVE OAK 12' CALIPER TO REMAIN AND PROTECT IIS. LIVE OAK 12' CALIPER TO REMAIN AND PROTECT IIS. DRAKE ELM 8' CALIPER TO REMAIN AND PROTECT IIB. DRAKE ELM 8' CALIPER TO REMAIN AND PROTECT IID. DRAKE ELM 8' CALIPER TO REMAIN AND PROTECT IID. DRAKE ELM 8' CALIPER TO REMAIN AND PROTECT IID. DRAKE ELM 8' CALIPER TO REMAIN AND PROTECT IID. DRAKE ELM 8' CALIPER TO REMAIN AND PROTECT IID. DRAKE ELM 8' CALIPER TO REMAIN AND PROTECT IID. DRAKE ELM 8' CALIPER TO REMAIN AND PROTECT IID. DRAKE ELM 8' CALIPER TO REMAIN AND PROTECT IID. DRAKE CHM <t< td=""><td>109. LIVE OAK 12" CALIPER</td><td>TO REMAIN AND PROTECT</td></t<>	109. LIVE OAK 12" CALIPER	TO REMAIN AND PROTECT
ID. LIVE OAK [2" CALIPER TO REMAIN AND PROTECT IIL. LIVE OAK [2" CALIPER TO REMAIN AND PROTECT IIL. LIVE OAK [2" CALIPER TO REMAIN AND PROTECT IID. DRAKE ELM [4" CALIPER TO REMAIN AND PROTECT IID. DRAKE ELM [4" CALIPER TO REMAIN AND PROTECT IID. DRAKE ELM [4" CALIPER TO REMAIN AND PROTECT IID. DRAKE ELM [4" CALIPER TO REMAIN AND PROTECT IID. DRAKE ELM [4" CALIPER TO REMAIN AND PROTECT IID. DRAKE ELM [4" CALIPER TO REMAIN AND PROTECT IID. DRAKE ELM [4" CALIPER TO REMAIN AND PROTECT IID. DRAKE ELM [4" CALIPER TO REMAIN AND PROTECT IID. DRAKE ELM [4" CALIPER TO REMAIN AND PROTECT IID. DRAKE ELM [4" CALIPER TO REMAIN AND PROTECT IID. DRAKE ELM [4" CALIPER TO REMAIN AND PROTECT IID. DRAKE ELM [4" CALIPER TO REMAIN AND PROTECT IID. DRAKE ELM [4" CALIPER TO REMAIN AND PROTECT IID. DRAKE ELM [4" CALIPER TO REMAIN AND PROTECT IID. DRAKE ELM [4" CALIPER TO REMAIN AND PROTECT	III. LIVE OAK 12" CALIPER	TO REMAIN AND PROTECT
HS, LIVE OAK 12' CALIPER TO REMAIN AND PROTECT HS, LIVE OAK 12' CALIPER TO REMAIN AND PROTECT HS, DRAKE ELM 8' CALIPER TO REMAIN AND PROTECT 12), DRAKE ELM 8' CALIPER TO REMAIN AND PROTECT 12), DRAKE ELM 8' CALIPER TO REMAIN AND PROTECT 12), DRAKE ELM 8' CALIPER TO REMAIN AND PROTECT 12), DRAKE ELM 8' CALIPER TO REMAIN AND PROTECT 12), DRAKE ELM 8' CALIPER TO REMAIN AND PROTECT 12), DRAKE ELM 8' CALIPER TO REMAIN AND PROTECT 12), DRAKE ELM 8' CALIPER TO REMAIN AND PROTECT 13), DRAKE ELM 8' CALIPER TO REMAIN AND PROTECT 13), DRAKE ELM 8' CALIPER TO BE REMOVED 13), BALD CYPRESS7' CALIPER TO BE REMOVED 14), BALD CYPRESS7' CALIPER TO BE REMOVED 15), BALD CYPRESS7' CALIPER TO BE REMOVED 14)	113. LIVE OAK 12" CALIPER	
117. DRAKE ELM 8' CALIPER TO REMAIN AND PROTECT 118. DRAKE ELM 8' CALIPER TO REMAIN AND PROTECT 120. DRAKE ELM 8' CALIPER TO REMAIN AND PROTECT 121. DRAKE ELM 8' CALIPER TO REMAIN AND PROTECT 122. DRAKE ELM 8' CALIPER TO REMAIN AND PROTECT 124. DRAKE ELM 8' CALIPER TO REMAIN AND PROTECT 126. DRAKE ELM 8' CALIPER TO REMAIN AND PROTECT 127. DRAKE ELM 8' CALIPER TO REMAIN AND PROTECT 128. DRAKE ELM 8' CALIPER TO REMAIN AND PROTECT 129. DRAKE ELM 8' CALIPER TO REMAIN AND PROTECT 130. DRAKE ELM 8' CALIPER TO REMAIN AND PROTECT 130. DRAKE ELM 8' CALIPER TO REMAIN AND PROTECT 132. BALD CYPRESS7' CALIPER TO BE REMOVED 133. BALD CYPRESS7' CALIPER TO BE REMOVED 134. BALD CYPRESS7' CALIPER TO BE REMOVED 135. BALD CYPRESS7' CALIPER TO BE REMOVED 136. BALD CYPRESS7' CALIPER TO BE REMOVED 137. BALD CYPRESS7' CALIPER TO BE REMOVED 138. BALD CYPRESS7' CALIPER TO BE REMOVED 139. BALD CYPRESS7' CALIPER		
IHD, DRAKE ELM 8" CALIPER TO REMAIN AND PROTECT 120. DRAKE ELM 8" CALIPER TO REMAIN AND PROTECT 121. DRAKE ELM 8" CALIPER TO REMAIN AND PROTECT 122. DRAKE ELM 8" CALIPER TO REMAIN AND PROTECT 124. DRAKE ELM 8" CALIPER TO REMAIN AND PROTECT 125. DRAKE ELM 8" CALIPER TO REMAIN AND PROTECT 126. DRAKE ELM 8" CALIPER TO REMAIN AND PROTECT 127. DRAKE ELM 8" CALIPER TO REMAIN AND PROTECT 130. DRAKE ELM 8" CALIPER TO REMAIN AND PROTECT 131. DRAKE ELM 8" CALIPER TO REMAIN AND PROTECT 132. BALD CYPRESST" CALIPER TO REMAIN AND PROTECT 133. BALD CYPRESST" CALIPER TO BE REMOVED 134. BALD CYPRESST" CALIPER TO BE REMOVED 135. BALD CYPRESST" CALIPER TO BE REMOVED 136. BALD CYPRESST" CALIPER TO BE REMOVED 137. BALD CYPRESST" CALIPER TO BE REMOVED 138. BALD CYPRESST" CALIPER TO BE REMOVED 141. BALD CYPRESST" CALIPER	117. DRAKE ELM 8" CALIPER	
 12). DRAKE ELM 8^I CALIPER TO REMAIN AND PROTECT 12). DRAKE ELM 8^I CALIPER TO REMAIN AND PROTECT 12). DRAKE ELM 8^I CALIPER TO REMAIN AND PROTECT 12). DRAKE ELM 8^I CALIPER TO REMAIN AND PROTECT 12). DRAKE ELM 8^I CALIPER TO REMAIN AND PROTECT 12). DRAKE ELM 8^I CALIPER TO REMAIN AND PROTECT 13). DRAKE ELM 8^I CALIPER TO REMAIN AND PROTECT 13). DRAKE ELM 8^I CALIPER TO REMAIN AND PROTECT 13). DRAKE ELM 8^I CALIPER TO REMAIN AND PROTECT 13). DRAKE ELM 8^I CALIPER TO REMAIN AND PROTECT 13). DRAKE ELM 8^I CALIPER TO REMAIN AND PROTECT 13). DRAKE ELM 8^I CALIPER TO BE REMOVED 13). DRAKE ELM 8^I CALIPER TO BE REMOVED 13). DRAKE CYPRESS7^I CALIPER TO BE REMOVED 13). DRAKE DYPRESS7^I CALIPER TO BE REMOVED 13). DRAKE DYPRESS7^I CALIPER TO BE REMOVED 14). DALD CYPRESS7^I CALIPER TO BE REMOVED 15). DALD CYPRESS7^I CALIPER TO BE REMOVED 14). DALD CYPRESS7^I CALIPER TO REMAIN AND PROTECT 14). DALD CYPRESS7^I CALIPER TO REMAIN AND PROTECT 15). CEDAR ELM 4^I CALIPER TO REMAIN AND PROTECT 16). CEDAR ELM 4^I CALIPER TO REMAIN AND PROTECT 16). CEDAR ELM 4^I CALIPER TO REMAIN AND PROTECT 16). CEDAR ELM 4^I CALIPER TO REMAIN AND PROTECT 16). CEDAR ELM 4^I CALIPER TO REMAIN AND PROTECT 16). CEDAR ELM 4^I CALIPER TO REMAIN AND PROTECT 16). CEDAR ELM 4^I CALIPER TO REMAIN AND PROTECT 16). CEDAR ELM 4^I CALIPER TO REMAIN AND PROTECT 16). CEDAR ELM 4^I CALIPER TO REMAIN AND PROTECT 16). CEDAR ELM 4^I CALIPER TO REMAIN AND PROTECT 16. CEDAR ELM 4^I CALIPER TO REMAIN AND PROTECT 16. CEDAR ELM 4^I CALIPER TO REMAIN		
123. DRAKE ELM & CALIPER TO REMAIN AND PROTECT 124. DRAKE ELM & CALIPER TO REMAIN AND PROTECT 126. DRAKE ELM & CALIPER TO REMAIN AND PROTECT 127. DRAKE ELM & CALIPER TO REMAIN AND PROTECT 128. DRAKE ELM & CALIPER TO REMAIN AND PROTECT 129. DRAKE ELM & CALIPER TO REMAIN AND PROTECT 130. DRAKE ELM & CALIPER TO REMAIN AND PROTECT 131. DRAKE ELM & CALIPER TO REMAIN AND PROTECT 132. BALD CYRRES57 CALIPER TO BE REMOVED 133. BALD CYRRES57 CALIPER TO BE REMOVED 134. BALD CYRRES57 CALIPER TO BE REMOVED 135. BALD CYRRES57 CALIPER TO BE REMOVED 136. BALD CYRRES57 CALIPER TO BE REMOVED 137. BALD CYRRES57 CALIPER TO BE REMOVED 138. BALD CYRRES57 CALIPER TO BE REMOVED 139. BALD CYRRES57 CALIPER TO BE REMOVED 139. BALD CYRRES57 CALIPER TO BE REMOVED 139. BALD CYRRES57 CALIPER TO BE REMOVED 140. BALD CYRRES57 CALIPER TO BE REMOVED 141. BALD CYRRES57 CALIPER TO BE REMOVED 142. BALD CYRRES57 CALIPER TO BE REMOVED 143. BALD CYRRES57 CALIPER TO BE REMOVED 144. BALD CYRRES57 CALIPER TO BE REMOVED 145. BALD CYRRES57 CALIPER TO BE REMOVED 146. CEDAR ELM 44 CALIPER TO REMAIN AND PROTECT 147. CEDAR ELM 44 CALIPER TO REMAIN AND PROTECT 146. CEDAR ELM 44 CALIPER TO REMAIN AND PROTECT 147. CEDAR ELM 44 CALIPER TO REMAIN AND PROTECT 148. CEDAR ELM 44 CALIPER TO REMAIN AND PROTECT 150. CEDAR ELM 44 CALIPER TO REMAIN AND PROTECT 154. CEDAR ELM 44 CALIPER TO REMAIN AND PROTECT 154. CEDAR ELM 44 CALIPER TO REMAIN AND PROTECT 155. CEDAR ELM 44 CALIPER TO REMAIN AND PROTECT 154. CEDAR ELM 44 CALIPER TO REMAIN AND PROTECT 155. CEDAR ELM 44 CALIPER TO REMAIN AND PROTECT 156. CEDAR		
 124. DRAKE ELM 8¹ CALIPER TO REMAIN AND PROTECT 125. DRAKE ELM 8¹ CALIPER TO REMAIN AND PROTECT 126. DRAKE ELM 8¹ CALIPER TO REMAIN AND PROTECT 127. DRAKE ELM 8¹ CALIPER TO REMAIN AND PROTECT 130. DRAKE ELM 8¹ CALIPER TO REMAIN AND PROTECT 131. DRAKE ELM 8¹ CALIPER TO REMAIN AND PROTECT 132. DRAKE ELM 8¹ CALIPER TO BE REMOVED 133. BALD CYRRESS7¹ CALIPER TO BE REMOVED 134. BALD CYRRESS7¹ CALIPER TO BE REMOVED 135. BALD CYRRESS7¹ CALIPER TO BE REMOVED 136. BALD CYRRESS7¹ CALIPER TO BE REMOVED 137. BALD CYRRESS7¹ CALIPER TO BE REMOVED 138. BALD CYRRESS7¹ CALIPER TO BE REMOVED 139. BALD CYRRESS7¹ CALIPER TO BE REMOVED 141. BALD CYRRESS7¹ CALIPER TO BE REMOVED 142. BALD CYRRESS7¹ CALIPER TO BE REMOVED 144. BALD CYRRESS7¹ CALIPER TO BE REMOVED 145. BALD CYRRESS7¹ CALIPER TO BE REMOVED 146. CEDAR ELM 4¹ CALIPER TO BE REMOVED 147. CEDAR ELM 4¹ CALIPER TO BE REMOVED 148. BALD CYRRESS7¹ CALIPER TO BE REMOVED 149. BALD CYRRESS7¹ CALIPER TO BE REMOVED 144. BALD CYRRESS7¹ CALIPER TO BE REMOVED 145. BALD CYRRESS7¹ CALIPER TO REMAIN AND PROTECT 146. CEDAR ELM 4¹ CALIPER TO REMAIN AND PROTECT 147. CEDAR ELM 4¹ CALIPER TO REMAIN AND PROTECT 148. CEDAR ELM 4¹ CALIPER TO REMAIN AND PROTECT 150. CEDAR ELM 4¹ CALIPER TO REMAIN AND PROTECT 151. CEDAR ELM 4¹ CALIPER TO REMAIN AND PROTECT 152. CEDAR ELM 4¹ CALIPER TO REMAIN AND PROTECT 154. CEDAR ELM 4¹ CALIPER TO REMAIN AND PROTECT 155. CEDAR ELM 4¹ CALIPER TO REMAIN AND PROTECT 156. CEDAR ELM 4¹ CALIPER TO REMAIN AND PROTECT 157. CEDAR ELM 4¹ CALIPER TO REMAIN AND PROTECT 156. CEDAR ELM 4¹ CALIPER TO REMAIN AND PROTECT 156. CEDAR ELM 4¹ CALIPER TO REMAIN AND PROTECT 156. CEDAR ELM 4¹		
127. DRAKE ELM 8 ⁶ CALIPER TO REMAIN AND PROTECT 128. DRAKE ELM 8 ⁶ CALIPER TO REMAIN AND PROTECT 130. DRAKE ELM 8 ⁶ CALIPER TO REMAIN AND PROTECT 131. DRAKE ELM 8 ⁶ CALIPER TO REMAIN AND PROTECT 132. BALD CYPRESS7 ⁷ CALIPER TO BE REMOVED 134. BALD CYPRESS7 ⁷ CALIPER TO BE REMOVED 135. BALD CYPRESS7 ⁷ CALIPER TO BE REMOVED 136. BALD CYPRESS7 ⁷ CALIPER TO BE REMOVED 137. BALD CYPRESS7 ⁷ CALIPER TO BE REMOVED 138. BALD CYPRESS7 ⁷ CALIPER TO BE REMOVED 139. BALD CYPRESS7 ⁷ CALIPER TO BE REMOVED 139. BALD CYPRESS7 ⁷ CALIPER TO BE REMOVED 140. BALD CYPRESS7 ⁷ CALIPER TO BE REMOVED 141. BALD CYPRESS7 ⁷ CALIPER TO BE REMOVED 142. BALD CYPRESS7 ⁷ CALIPER TO BE REMOVED 143. BALD CYPRESS7 ⁷ CALIPER TO BE REMOVED 144. CEDAR ELM 4 ⁴ CALIPER TO REMAIN AND PROTECT 146. CEDAR ELM 4 ⁴ CALIPER TO REMAIN AND PROTECT 150. CEDAR ELM 4 ⁴ CALIPER TO REMAIN AND PROTECT 151. CEDAR ELM 4 ⁴ CALIPER TO REMAIN AND PROTECT 152. CEDAR ELM 4 ⁴ CALIPER TO REMAIN AND PROTECT 153. CEDAR ELM 4 ⁴ CALIPER TO REMAIN AND PROTECT 154. CEDAR ELM 4 ⁴ CALIPER TO REMAIN AND PROTECT 155. CEDAR ELM 4 ⁴ CALIPER TO REMAIN AND PROTECT 156. CEDAR ELM 4 ⁴ CALIPER TO REMAIN AND PROTECT 156. CEDAR ELM 4 ⁴ CALIPER TO REMAIN AND PROTECT 156. CEDAR ELM 4 ⁴ CALIPER TO REMAIN AND PROTECT 156. CEDAR ELM 4 ⁴ CALIPER TO REMAIN AND PROTECT 156. CEDAR ELM 4 ⁴ CALIPER TO REMAIN AND PROTECT 156. CEDAR ELM 4 ⁴ CALIPER TO REMAIN AND PROTECT 156. CEDAR ELM 4 ⁴ CALIPER TO REMAIN AND PROTECT 156. CEDAR ELM 4 ⁴ CALIPER TO REMAIN AND PROTECT 156. CEDAR ELM 4 ⁴ CALIPER TO REMAIN AND PROTECT 156. CEDAR ELM 4 ⁴ CALIPER TO REMAIN AND PROTECT 156. CEDAR ELM 4 ⁴ CALIPER TO REMAIN AND PROTECT 156. CEDAR ELM 4 ⁴ CALIPER TO REMAIN AND PROTECT 156. CEDAR ELM 4 ⁴ CALIPER TO REMAIN AND PROTECT 157. CEDAR ELM 4 ⁴ CALIPER TO REMAIN AND PROTECT		
129. DRAKE ELM 8' CALIPER TO REMAIN AND PROTECT 130. DRAKE ELM 8' CALIPER TO RETAIN AND PROTECT 132. BALD CYPRESS7' CALIPER TO BE REMOVED 134. BALD CYPRESS7' CALIPER TO BE REMOVED 135. BALD CYPRESS7' CALIPER TO BE REMOVED 136. BALD CYPRESS7' CALIPER TO BE REMOVED 137. BALD CYPRESS7' CALIPER TO BE REMOVED 140. BALD CYPRESS7' CALIPER TO BE REMOVED 141. BALD CYPRESS7' CALIPER TO BE REMOVED 142. BALD CYPRESS7' CALIPER TO BE REMOVED 143. BALD CYPRESS7' CALIPER TO BE REMOVED 144. BALD CYPRESS7' CALIPER TO BE REMOVED 145. BALD CYPRESS7' CALIPER TO BE REMOVED 146. CADER ELM 4' CALIPER TO REMAIN AND PROTECT 147. <t< td=""><td></td><td></td></t<>		
 BO, DRAKE ELM 8¹ CALIPER TO REMAIN AND PROTECT BALD CYRESS57¹ CALIPER TO BE REMOVED BALD CYRESS57¹ CALIPER TO REMAIN AND PROTECT BALD CYRESS57¹ CALIPER TO REMAIN AND PROTECT BALD CYRESS57¹ CALIPER TO REMAIN AND PROTECT CEDAR ELM 4¹ CALIPER TO REMAIN AND PROTECT CEDAR ELM 4		
 BALD CYRESST" CALIPER TO BE REMOVED BALD CYRESST" CALIPER TO REMAIN AND PROTECT CEDAR ELM CALIPER TO REMAIN AND PROTECT GEDAR ELM CALIPER TO REMAIN AND PROTECT GEDAR ELM CALIPER TO REMAIN AND PROTECT CEDAR ELM CALIPER TO		
135.BALD CYPEESST"CALIPERTOTOEREMOVED136.BALD CYPRESST"CALIPERTOBE REMOVED137.BALD CYPRESST"CALIPERTOBE REMOVED140.BALD CYPRESST"CALIPERTOBE REMOVED141.BALD CYPRESST"CALIPERTOBE REMOVED142.BALD CYPRESST"CALIPERTOBE REMOVED143.BALD CYPRESST"CALIPERTOBE REMOVED144.BALD CYPRESST"CALIPERTOBE REMOVED145.BALD CYPRESST"CALIPERTOREMOVED146.CEDAR ELM4"CALIPERTOREMAIN AND PROTECT147.CEDAR ELM4"CALIPERTOREMAIN AND PROTECT150.CEDAR ELM4"CALIPERTOREMAIN AND PROTECT151.CEDAR ELM4"CALIPERTOREMAIN AND PROTECT152.CEDAR ELM4"CALIPERTOREMAIN AND PROTECT154.CEDAR ELM4"CALIPERTOREMAIN AND PROTECT155.CEDAR ELM4"CALIPERTOREMAIN AND PROTECT156.CEDAR ELM4"CALIPER<		
136.BALD CYPRESST"CALIPERTO BE REMOVED137.BALD CYPRESST"CALIPERTO BE REMOVED134.BALD CYPRESST"CALIPERTO BE REMOVED141.BALD CYPRESST"CALIPERTO BE REMOVED142.BALD CYPRESST"CALIPERTO BE REMOVED143.BALD CYPRESST"CALIPERTO BE REMOVED144.BALD CYPRESST"CALIPERTO BE REMOVED145.BALD CYPRESST"CALIPERTO BE REMOVED146.CEDAR ELM4"CALIPERTO REMAIN AND PROTECT147.CEDAR ELM4"CALIPERTO REMAIN AND PROTECT148.CEDAR ELM4"CALIPERTO REMAIN AND PROTECT150.CEDAR ELM4"CALIPERTO REMAIN AND PROTECT151.CEDAR ELM4"CALIPERTO REMAIN AND PROTECT152.CEDAR ELM4"CALIPERTO REMAIN AND PROTECT154.CEDAR ELM4"CALIPERTO REMAIN AND PROTECT155.CEDAR ELM4"CALIPERTO REMAIN AND PROTECT156.CEDAR ELM4"CALIPERTO REMAIN AND PROTECT156. <td>134. BALD CYPRESS7" CALIPER</td> <td>TO BE REMOVED</td>	134. BALD CYPRESS7" CALIPER	TO BE REMOVED
136. BALD CYREESS7" CALIPER TO BE REMOVED 139. BALD CYREESS7" CALIPER TO BE REMOVED 141. BALD CYREESS7" CALIPER TO BE REMOVED 142. BALD CYREESS7" CALIPER TO BE REMOVED 143. BALD CYREESS7" CALIPER TO BE REMOVED 144. BALD CYREESS7" CALIPER TO BE REMOVED 145. BALD CYREESS7" CALIPER TO BE REMOVED 146. CEDAR ELM 4" CALIPER TO REMAIN AND PROTECT 147. CEDAR ELM 4" CALIPER TO REMAIN AND PROTECT 150. CEDAR ELM 4" CALIPER TO REMAIN AND PROTECT 151. CEDAR ELM 4" CALIPER TO REMAIN AND PROTECT 152. CEDAR ELM 4" CALIPER TO REMAIN AND PROTECT 153. CEDAR ELM 4" CALIPER TO REMAIN AND PROTECT 154. CEDAR ELM 4" CALIPER TO REMAIN AND PROTECT 155. CEDAR ELM 4" CALIPER TO REMAIN AND PROTECT 156. CEDAR ELM 4" CALIPER TO REMAIN AND PROTECT 156. CEDAR ELM 4" CALIPER TO REMAIN AND PROTECT 156. CEDAR ELM 4" CALIPER TO REMAIN AND PROTECT 156. CEDAR ELM 4" CALIPER TO REMAIN AND PROTECT 156. CEDAR ELM 4" C	136. BALD CYPRESS7" CALIPER	TO BE REMOVED
 IAO, BALD CYPRES57" GALIPER TO BE REMOVED IAI, BALD CYPRES57" GALIPER TO REMAIN AND PROTECT IAF, CEDAR ELM CALIPER CEDAR ELM CALIPER CREMAIN AND PROTECT CEDAR ELM CALIP	138. BALD CYPRESS7" CALIPER	
142.BALD CYPRES57"CALIPERTOBE REMOVED143.BALD CYPRES57"CALIPERTOBE REMOVED144.BALD CYPRES57"CALIPERTOBE REMOVED145.CEDAR ELM4"CALIPERTOREMAIN AND PROTECT146.CEDAR ELM4"CALIPERTOREMAIN AND PROTECT147.CEDAR ELM4"CALIPERTOREMAIN AND PROTECT150.CEDAR ELM4"CALIPERTOREMAIN AND PROTECT151.CEDAR ELM4"CALIPERTOREMAIN AND PROTECT152.CEDAR ELM4"CALIPERTOREMAIN AND PROTECT153.CEDAR ELM4"CALIPERTOREMAIN AND PROTECT154.CEDAR ELM4"CALIPERTOREMAIN AND PROTECT155.CEDAR ELM4"CALIPERTOREMAIN AND PROTECT156.CEDAR ELM4"CALIPERTOREMAIN A	140. BALD CYPRESS7" CALIPER	TO BE REMOVED
IA4.BALD CYPRES57"CALIPERTOBE REMOVEDIA5.BALD CYPRES57"CALIPERTOREMAIN AND PROTECTIA7.CEDAR ELM4"CALIPERTOREMAIN AND PROTECTIA7.CEDAR ELM4"CALIPERTOREMAIN AND PROTECTIA6.CEDAR ELM4"CALIPERTOREMAIN AND PROTECTI50.CEDAR ELM4"CALIPERTOREMAIN AND PROTECTI51.CEDAR ELM4"CALIPERTOREMAIN AND PROTECTI52.CEDAR ELM4"CALIPERTOREMAIN AND PROTECTI53.CEDAR ELM4"CALIPERTOREMAIN AND PROTECTI56.CEDAR ELM4"CALIPERTOREMAIN AND PROTECTI56.CEDAR ELM4"CALIPERTOREMAIN AND PROTECTI56.CEDAR ELM4"CALIPERTOREMAIN AND PROTECTI56.CEDAR ELM4"CALIPERTOREMAIN AND PROTECTI60.CEDAR ELM4"CALIPERTOREMAIN AND PROTECTI61.CEDAR ELM4"CALIPERTOREMAIN AND PROTECTI62.CEDAR ELM4"CALIPERTOREMAIN AND PROTECTI64.CEDAR ELM4"CALIPERTOREMAIN AND PROTECTI65.CEDAR ELM4"CALIPERTOREMAIN AND PROTECTI66.CEDAR ELM4"CALIPERTOREMAIN AND PROTECTI66.CEDAR ELM4"CALIPER<	142. BALD CYPRESS7" CALIPER	TO BE REMOVED
I47. CEDAR ELM4" CALIPERTOREMAIN ANDPROTECTI48. CEDAR ELM4" CALIPERTOREMAIN ANDPROTECTI50. CEDAR ELM4" CALIPERTOREMAIN ANDPROTECTI51. CEDAR ELM4" CALIPERTOREMAIN ANDPROTECTI52. CEDAR ELM4" CALIPERTOREMAIN ANDPROTECTI53. CEDAR ELM4" CALIPERTOREMAIN ANDPROTECTI54. CEDAR ELM4" CALIPERTOREMAIN ANDPROTECTI55. CEDAR ELM4" CALIPERTOREMAIN ANDPROTECTI56. CEDAR ELM4" CALIPERTOREMAIN ANDPROTECTI57. CEDAR ELM4" CALIPERTOREMAIN ANDPROTECTI56. CEDAR ELM4" CALIPERTOREMAIN ANDPROTECTI60. CEDAR ELM4" CALIPERTOREMAIN ANDPROTECTI62. CEDAR ELM4" CALIPERTOREMAIN ANDPROTECTI63. CEDAR ELM4" CALIPERTOREMAIN ANDPROTECTI64. CEDAR ELM4" CALIPERTOREMAIN ANDPROTECTI65. CEDAR ELM4" CALIPERTOREMAIN ANDPROTECTI66. CEDAR ELM4" CALIPERTOREMAIN ANDPROTECTI66. CEDAR ELM4" CALIPERTOREMAIN ANDPROTECTI70. CEDAR ELM4" CALIPERTOREMAIN ANDPROTECTI71. CEDAR ELM4" CALIPERTOREMAIN ANDPROTECTI72. CEDAR ELM4" CALIPERTOREMAIN ANDPROTECT<	144. BALD CYPRESS7" CALIPER	TO BE REMOVED
144. CEDAR ELM4" CALIPERTO REMAIN AND PROTECT150. CEDAR ELM4" CALIPERTO REMAIN AND PROTECT151. CEDAR ELM4" CALIPERTO REMAIN AND PROTECT152. CEDAR ELM4" CALIPERTO REMAIN AND PROTECT154. CEDAR ELM4" CALIPERTO REMAIN AND PROTECT155. CEDAR ELM4" CALIPERTO REMAIN AND PROTECT156. CEDAR ELM4" CALIPERTO REMAIN AND PROTECT157. CEDAR ELM4" CALIPERTO REMAIN AND PROTECT158. LIVE OAK6" CALIPERTO REMAIN AND PROTECT160. CEDAR ELM4" CALIPERTO REMAIN AND PROTECT161. CEDAR ELM4" CALIPERTO REMAIN AND PROTECT162. CEDAR ELM4" CALIPERTO REMAIN AND PROTECT163. CEDAR ELM4" CALIPERTO REMAIN AND PROTECT164. CEDAR ELM4" CALIPERTO REMAIN AND PROTECT165. CEDAR ELM4" CALIPERTO REMAIN AND PROTECT166. CEDAR ELM4" CALIPERTO REMAIN AND PROTECT166. CEDAR ELM4" CALIPERTO REMAIN AND PROTECT166. CEDAR ELM4" CALIPERTO REMAIN AND PROTECT167. CEDAR ELM4" CALIPERTO REMAIN AND PROTECT170. CEDAR ELM4" CALIPERTO REMAIN AND PROTECT171. CEDAR ELM4" CALIPERTO REMAIN AND PROTECT172. CEDAR ELM4" CALIPERTO REMAIN AND PROTECT173. CEDAR ELM4" CALIPERTO REMAIN AND PROTECT174. LIVE OAK6" CALIPERTO REMAIN AND PROTECT175. LIVE OAK6" CALIPERTO REMAIN AND PROTECT176. LIV		
ISI. CEDAR ELM4" CALIPERTO REMAIN AND PROTECTIS2. CEDAR ELM4" CALIPERTO REMAIN AND PROTECTIS3. CEDAR ELM4" CALIPERTO REMAIN AND PROTECTIS4. CEDAR ELM4" CALIPERTO REMAIN AND PROTECTIS5. CEDAR ELM4" CALIPERTO REMAIN AND PROTECTIS6. LIVE OAK6" CALIPERTO REMAIN AND PROTECTIS7. CEDAR ELM4" CALIPERTO REMAIN AND PROTECTIS6. LIVE OAK6" CALIPERTO REMAIN AND PROTECTIG0. CEDAR ELM4" CALIPERTO REMAIN AND PROTECTIG2. CEDAR ELM4" CALIPERTO REMAIN AND PROTECTIG3. CEDAR ELM4" CALIPERTO REMAIN AND PROTECTIG4. CEDAR ELM4" CALIPERTO REMAIN AND PROTECTIG5. CEDAR ELM4" CALIPERTO REMAIN AND PROTECTIG6. CEDAR ELM4" CALIPERTO REMAIN AND PROTECTIG7. CEDAR ELM4" CALIPERTO REMAIN AND PROTECTIG6. CEDAR ELM4" CALIPERTO REMAIN AND PROTECTIG7. CEDAR ELM4" CALIPERTO REMAIN AND PROTECTIG6. CE		
IS3. CEDAR ELM4" CALIPERTO REMAIN AND PROTECTIS4. CEDAR ELM4" CALIPERTO REMAIN AND PROTECTIS5. CEDAR ELM4" CALIPERTO REMAIN AND PROTECTIS6. LIVE OAK6" CALIPERTO REMAIN AND PROTECTIS6. LIVE OAK6" CALIPERTO REMAIN AND PROTECTIS6. LIVE OAK4" CALIPERTO REMAIN AND PROTECTIG0. CEDAR ELM4" CALIPERTO REMAIN AND PROTECTIG2. CEDAR ELM4" CALIPERTO REMAIN AND PROTECTIG3. CEDAR ELM4" CALIPERTO REMAIN AND PROTECTIG4. CEDAR ELM4" CALIPERTO REMAIN AND PROTECTIG5. CEDAR ELM4" CALIPERTO REMAIN AND PROTECTIG6. CEDAR ELM4" CALIPERTO REMAIN AND PROTECTIG7. CEDAR ELM4" CALIPERTO REMAIN AND PROTECTIT0. CEDAR ELM4" CALIPERTO REMAIN AND PROTECTIT1. CEDAR ELM4" CALIPERTO REMAIN AND PROTECTIT2. CEDAR ELM4" CALIPERTO REMAIN AND PROTECTIT3. CEDAR ELM4" CALIPERTO REMAIN AND PROTECTIT4. LIVE OAK6" CALIPERTO REMAIN AND PROTECTIT5. LIVE OAK6" CALIPERTO REMAIN AND PROTECTIT6. LIVE OAK		
I55. CEDAR ELM4"CALIPERTOREMAIN ANDPROTECTI56. CEDAR ELM4"CALIPERTOREMAIN ANDPROTECTI57. CEDAR ELM4"CALIPERTOREMAIN ANDPROTECTI59. CEDAR ELM4"CALIPERTOREMAIN ANDPROTECTI60. CEDAR ELM4"CALIPERTOREMAIN ANDPROTECTI61. CEDAR ELM4"CALIPERTOREMAIN ANDPROTECTI62. CEDAR ELM4"CALIPERTOREMAIN ANDPROTECTI64. CEDAR ELM4"CALIPERTOREMAIN ANDPROTECTI65. CEDAR ELM4"CALIPERTOREMAIN ANDPROTECTI66. CEDAR ELM4"CALIPERTOREMAIN ANDPROTECTI66. CEDAR ELM4"CALIPERTOREMAIN ANDPROTECTI70. CEDAR ELM4"CALIPERTOREMAIN ANDPROTECTI71. CEDAR ELM4"CALIPERTOREMAIN ANDPROTECTI72. CEDAR ELM4"CALIPERTOREMAIN ANDPROTECTI72. CEDAR ELM4"CALIPERTOREMAIN ANDPROTECTI72. CEDAR ELM4"CALIPERTOREMAIN ANDPROTECTI73. CEDAR ELM4"CALIPERTOREMAIN ANDPROTECTI74. LIVE OAK6"CALIPERTOREMAIN ANDPROTECTI75. LIVE OAK6"CALIPERTOREMAIN ANDPROTECTI76. LIVE OAK6"CALI		
157. CEDAR ELM4" CALIPERTO REMAIN AND PROTECT158. CEDAR ELM4" CALIPERTO REMAIN AND PROTECT160. CEDAR ELM4" CALIPERTO REMAIN AND PROTECT161. CEDAR ELM4" CALIPERTO REMAIN AND PROTECT162. CEDAR ELM4" CALIPERTO REMAIN AND PROTECT163. CEDAR ELM4" CALIPERTO REMAIN AND PROTECT164. CEDAR ELM4" CALIPERTO REMAIN AND PROTECT165. CEDAR ELM4" CALIPERTO REMAIN AND PROTECT166. CEDAR ELM4" CALIPERTO REMAIN AND PROTECT167. CEDAR ELM4" CALIPERTO REMAIN AND PROTECT168. CEDAR ELM4" CALIPERTO REMAIN AND PROTECT170. CEDAR ELM4" CALIPERTO REMAIN AND PROTECT171. CEDAR ELM4" CALIPERTO REMAIN AND PROTECT172. CEDAR ELM4" CALIPERTO REMAIN AND PROTECT173. CEDAR ELM4" CALIPERTO REMAIN AND PROTECT174. LIVE OAK6" CALIPERTO REMAIN AND PROTECT175. LIVE OAK6" CALIPERTO REMAIN AND PROTECT176. LIVE OAK6" CALIPERTO REMAIN AND PROTECT177. LIVE OAK6" CALIPERTO REMAIN AND PROTECT178. LIVE OAK6" CALIPERTO REMAIN AND PROTECT179. LIVE OAK6" CALIPERTO REMAIN AND PROTECT170. LIVE OAK6" CALIPERTO REMAIN AND PROTECT171. LIVE OAK6" CALIPERTO REMAIN AND PROTECT173. LIVE OAK6" CALIPERTO REMAIN AND PROTECT174. LIVE OAK6" CALIPERTO REMAIN AND PROTECT175. LIVE OAK </td <td></td> <td></td>		
159. CEDAR ELM4" CALIPERTO REMAIN AND PROTECT160. CEDAR ELM4" CALIPERTO REMAIN AND PROTECT161. CEDAR ELM4" CALIPERTO REMAIN AND PROTECT162. CEDAR ELM4" CALIPERTO REMAIN AND PROTECT163. CEDAR ELM4" CALIPERTO REMAIN AND PROTECT164. CEDAR ELM4" CALIPERTO REMAIN AND PROTECT165. CEDAR ELM4" CALIPERTO REMAIN AND PROTECT166. CEDAR ELM4" CALIPERTO REMAIN AND PROTECT166. CEDAR ELM4" CALIPERTO REMAIN AND PROTECT167. CEDAR ELM4" CALIPERTO REMAIN AND PROTECT170. CEDAR ELM4" CALIPERTO REMAIN AND PROTECT171. CEDAR ELM4" CALIPERTO REMAIN AND PROTECT172. CEDAR ELM4" CALIPERTO REMAIN AND PROTECT173. CEDAR ELM4" CALIPERTO REMAIN AND PROTECT174. LIVE OAK6" CALIPERTO REMAIN AND PROTECT175. LIVE OAK6" CALIPERTO REMAIN AND PROTECT176. LIVE OAK6" CALIPERTO REMAIN AND PROTECT177. LIVE OAK6" CALIPERTO REMAIN AND PROTECT178. LIVE OAK6" CALIPERTO REMAIN AND PROTECT179. LIVE OAK6" CALIPERTO REMAIN AND PROTECT180. LIVE OAK6" CALIPERTO REMAIN AND PROTECT181. LIVE OAK6" CALIPERTO REMAIN AND PROTECT183. LIVE OAK6" CALIPERTO REMAIN AND PROTECT184. LIVE OAK6" CALIPERTO REMAIN AND PROTECT185. LIVE OAK6" CALIPERTO REMAIN AND PROTECT186. LIVE OAK <td>157. CEDAR ELM 4" CALIPER</td> <td>TO REMAIN AND PROTECT</td>	157. CEDAR ELM 4" CALIPER	TO REMAIN AND PROTECT
IGI.CEDARELM4"CALIPERTOREMAINANDPROTECTIG2.CEDARELM4"CALIPERTOREMAINANDPROTECTIG4.CEDARELM4"CALIPERTOREMAINANDPROTECTIG5.CEDARELM4"CALIPERTOREMAINANDPROTECTIG6.CEDARELM4"CALIPERTOREMAINANDPROTECTIG6.CEDARELM4"CALIPERTOREMAINANDPROTECTIG7.CEDARELM4"CALIPERTOREMAINANDPROTECTIG8.CEDARELM4"CALIPERTOREMAINANDPROTECTI70.CEDARELM4"CALIPERTOREMAINANDPROTECTI71.CEDARELM4"CALIPERTOREMAINANDPROTECTI72.CEDARELM4"CALIPERTOREMAINANDPROTECTI73.CEDARELM4"CALIPERTOREMAINANDPROTECTI74.LIVEOAK6"CALIPERTOREMAINANDPROTECTI75.LIVEOAK6"CALIPERTOREMAINANDPROTECTI76.LIVEOAK6"CALIPERTOREMAINANDPROTECTI77.LIVEOAK6"CALIPERTOREMAINAND <td>159. CEDAR ELM 4" CALIPER</td> <td></td>	159. CEDAR ELM 4" CALIPER	
I63. CEDAR ELM4" CALIPERTO REMAIN AND PROTECTI64. CEDAR ELM4" CALIPERTO REMAIN AND PROTECTI65. CEDAR ELM4" CALIPERTO REMAIN AND PROTECTI66. CEDAR ELM4" CALIPERTO REMAIN AND PROTECTI67. CEDAR ELM4" CALIPERTO REMAIN AND PROTECTI68. CEDAR ELM4" CALIPERTO REMAIN AND PROTECTI69. CEDAR ELM4" CALIPERTO REMAIN AND PROTECTI70. CEDAR ELM4" CALIPERTO REMAIN AND PROTECTI71. CEDAR ELM4" CALIPERTO REMAIN AND PROTECTI72. CEDAR ELM4" CALIPERTO REMAIN AND PROTECTI73. CEDAR ELM4" CALIPERTO REMAIN AND PROTECTI74. LIVE OAK6" CALIPERTO REMAIN AND PROTECTI75. LIVE OAK6" CALIPERTO REMAIN AND PROTECTI76. LIVE OAK6" CALIPERTO REMAIN AND PROTECTI77. LIVE OAK6" CALIPERTO REMAIN AND PROTECTI80. LIVE OAK6" CALIPERTO REMAIN AND PROTECT181. LIVE OAK6" CALIPERTO REMAIN AND PROTECT183. LIVE OAK6" CALIPERTO REMAIN AND PROTECT184. LIVE OAK6" CALIPERTO REMAIN AND PROTECT185. LIVE OAK6" CALIPERTO REMAIN AND PROTECT186. LIVE OAK6" CALIPERTO REMAIN AND PROTECT187. LIVE OAK6" CALIPERTO REMAIN AND PROTECT186. LIVE OAK6" CALIPERTO REMAIN AND PROTECT187. LIVE OAK6" CALIPERTO REMAIN AND PROTECT186. LIVE OAK6" CALIPERTO REMAIN AND PROTECT187. LIVE OAK<	161. CEDAR ELM 4" CALIPER	TO REMAIN AND PROTECT
165. CEDAR ELM4"CALIPERTOREMAIN ANDPROTECT166. CEDAR ELM4"CALIPERTOREMAIN ANDPROTECT167. CEDAR ELM4"CALIPERTOREMAIN ANDPROTECT169. CEDAR ELM4"CALIPERTOREMAIN ANDPROTECT170. CEDAR ELM4"CALIPERTOREMAIN ANDPROTECT171. CEDAR ELM4"CALIPERTOREMAIN ANDPROTECT172. CEDAR ELM4"CALIPERTOREMAIN ANDPROTECT173. CEDAR ELM4"CALIPERTOREMAIN ANDPROTECT174. LIVE OAK6"CALIPERTOREMAIN ANDPROTECT175. LIVE OAK6"CALIPERTOREMAIN ANDPROTECT176. LIVE OAK6"CALIPERTOREMAIN ANDPROTECT176. LIVE OAK6"CALIPERTOREMAIN ANDPROTECT177. LIVE OAK6"CALIPERTOREMAIN ANDPROTECT180. LIVE OAK6"CALIPERTOREMAIN ANDPROTECT181. LIVE OAK6"CALIPERTOREMAIN ANDPROTECT182. LIVE OAK6"CALIPERTOREMAIN ANDPROTECT184. LIVE OAK6"CALIPERTOREMAIN ANDPROTECT185. LIVE OAK6"CALIPERTOREMAIN ANDPROTECT186. LIVE OAK6"CALIPERTOREMAIN ANDPROTECT186. LIVE OAK6"CALIPER<	163. CEDAR ELM 4" CALIPER	TO REMAIN AND PROTECT
I67. CEDAR ELM4" CALIPERTO REMAIN AND PROTECTI68. CEDAR ELM4" CALIPERTO REMAIN AND PROTECTI69. CEDAR ELM4" CALIPERTO REMAIN AND PROTECTI70. CEDAR ELM4" CALIPERTO REMAIN AND PROTECTI71. CEDAR ELM4" CALIPERTO REMAIN AND PROTECTI72. CEDAR ELM4" CALIPERTO REMAIN AND PROTECTI73. CEDAR ELM4" CALIPERTO REMAIN AND PROTECTI74. LIVE OAK6" CALIPERTO REMAIN AND PROTECTI75. LIVE OAK6" CALIPERTO REMAIN AND PROTECTI76. LIVE OAK6" CALIPERTO REMAIN AND PROTECTI77. LIVE OAK6" CALIPERTO REMAIN AND PROTECTI80. LIVE OAK6" CALIPERTO REMAIN AND PROTECTI81. LIVE OAK6" CALIPERTO REMAIN AND PROTECTI82. LIVE OAK6" CALIPERTO REMAIN AND PROTECTI83. LIVE OAK6" CALIPERTO REMAIN AND PROTECTI84. LIVE OAK6" CALIPERTO REMAIN AND PROTECTI85. LIVE OAK6" CALIPERTO REMAIN AND PROTECTI86. LIVE OAK6" CALIPERTO REMAIN AND PROTECTI87. LIVE OAK6" CALIPERTO REMAIN AND PROTECTI88. LIVE OAK6" CALIPERTO REMAIN AND PROTECTI89. LIVE OAK6" CALIPERTO REMAIN AND PROTECTI89. LIVE OAK6" CALIPERTO REMAIN AND PROTECTI89. LIVE OAK6" CALIPERTO REMAIN AND PROTECTI90. LIVE OAK6" CALIPERTO REMAIN AND PROTECTI91. CEDAR ELM6" CALIPERTO REMAIN AND PROTECTI92. CEDAR ELM <td< td=""><td>165. CEDAR ELM 4" CALIPER</td><td>TO REMAIN AND PROTECT</td></td<>	165. CEDAR ELM 4" CALIPER	TO REMAIN AND PROTECT
I69. CEDAR ELM4" CALIPERTOREMAIN ANDPROTECT170. CEDAR ELM4" CALIPERTOREMAIN ANDPROTECT171. CEDAR ELM4" CALIPERTOREMAIN ANDPROTECT172. CEDAR ELM4" CALIPERTOREMAIN ANDPROTECT173. CEDAR ELM4" CALIPERTOREMAIN ANDPROTECT174. LIVE OAK6" CALIPERTOREMAIN ANDPROTECT175. LIVE OAK6" CALIPERTOREMAIN ANDPROTECT176. LIVE OAK6" CALIPERTOREMAIN ANDPROTECT177. LIVE OAK6" CALIPERTOREMAIN ANDPROTECT178. LIVE OAK6" CALIPERTOREMAIN ANDPROTECT180. LIVE OAK6" CALIPERTOREMAIN ANDPROTECT181. LIVE OAK6" CALIPERTOREMAIN ANDPROTECT182. LIVE OAK6" CALIPERTOREMAIN ANDPROTECT184. LIVE OAK6" CALIPERTOREMAIN ANDPROTECT185. LIVE OAK6" CALIPERTOREMAIN ANDPROTECT186. LIVE OAK6" CALIPERTOREMAIN ANDPROTECT187. LIVE OAK6" CALIPERTOREMAIN ANDPROTECT188. LIVE OAK6" CALIPERTOREMAIN ANDPROTECT189. LIVE OAK6" CALIPERTOREMAIN ANDPROTECT190. LIVE OAK6" CALIPERTOREMAIN ANDPROTECT191. CEDAR ELM6" CALIPERTOREMAIN ANDPROTECT192. CED	167. CEDAR ELM 4" CALIPER	TO REMAIN AND PROTECT
171.CEDARELM4"CALIPERTOREMAINANDPROTECT172.CEDARELM4"CALIPERTOREMAINANDPROTECT173.LIVE OAK6"CALIPERTOREMAINANDPROTECT174.LIVE OAK6"CALIPERTOREMAINANDPROTECT175.LIVE OAK6"CALIPERTOREMAINANDPROTECT176.LIVE OAK6"CALIPERTOREMAINANDPROTECT176.LIVE OAK6"CALIPERTOREMAINANDPROTECT176.LIVE OAK6"CALIPERTOREMAINANDPROTECT177.LIVE OAK6"CALIPERTOREMAINANDPROTECT178.LIVE OAK6"CALIPERTOREMAINANDPROTECT180.LIVE OAK6"CALIPERTOREMAINANDPROTECT181.LIVE OAK6"CALIPERTOREMAINANDPROTECT183.LIVE OAK6"CALIPERTOREMAINANDPROTECT184.LIVE OAK6"CALIPERTOREMAINANDPROTECT185.LIVE OAK6"CALIPERTOREMAINANDPROTECT186.LIVE OAK6"CALIPERTOREMAINANDPROTECT187.LIVE OAK6"CALIPERTOREMAINAND<	169. CEDAR ELM 4" CALIPER	TO REMAIN AND PROTECT
173. CEDAR ELM4" CALIPERTOREMAINANDPROTECT174. LIVE OAK6" CALIPERTOREMAINANDPROTECT175. LIVE OAK6" CALIPERTOREMAINANDPROTECT176. LIVE OAK6" CALIPERTOREMAINANDPROTECT177. LIVE OAK6" CALIPERTOREMAINANDPROTECT178. LIVE OAK6" CALIPERTOREMAINANDPROTECT180. LIVE OAK6" CALIPERTOREMAINANDPROTECT181. LIVE OAK6" CALIPERTOREMAINANDPROTECT182. LIVE OAK6" CALIPERTOREMAINANDPROTECT183. LIVE OAK6" CALIPERTOREMAINANDPROTECT184. LIVE OAK6" CALIPERTOREMAINANDPROTECT185. LIVE OAK6" CALIPERTOREMAINANDPROTECT186. LIVE OAK6" CALIPERTOREMAINANDPROTECT187. LIVE OAK6" CALIPERTOREMAINANDPROTECT188. LIVE OAK6" CALIPERTOREMAINANDPROTECT190. LIVE OAK6" CALIPERTOREMAINANDPROTECT191. CEDAR ELM6" CALIPERTOREMAINANDPROTECT192. CEDAR ELM6" CALIPERTOREMAINANDPROTECT193. CEDAR ELM6" CALIPERTOREMAINANDPROTECT194. CEDAR6" CALIPERTOR	171. CEDAR ELM 4" CALIPER	TO REMAIN AND PROTECT
175.LIVE OAK6"CALIPERTOREMAINANDPROTECT176.LIVE OAK6"CALIPERTOREMAINANDPROTECT177.LIVE OAK6"CALIPERTOREMAINANDPROTECT178.LIVE OAK6"CALIPERTOREMAINANDPROTECT180.LIVE OAK6"CALIPERTOREMAINANDPROTECT181.LIVE OAK6"CALIPERTOREMAINANDPROTECT182.LIVE OAK6"CALIPERTOREMAINANDPROTECT183.LIVE OAK6"CALIPERTOREMAINANDPROTECT184.LIVE OAK6"CALIPERTOREMAINANDPROTECT185.LIVE OAK6"CALIPERTOREMAINANDPROTECT186.LIVE OAK6"CALIPERTOREMAINANDPROTECT187.LIVE OAK6"CALIPERTOREMAINANDPROTECT186.LIVE OAK6"CALIPERTOREMAINANDPROTECT189.LIVE OAK6"CALIPERTOREMAINANDPROTECT190.LIVE OAK6"CALIPERTOREMAINANDPROTECT191.CEDARELM6"CALIPERTOREMAINANDPROTECT192.CEDARELM6"CALIPERTOREMAINAND<	173. CEDAR ELM 4" CALIPER	TO REMAIN AND PROTECT
177.LIVE OAK6"CALIPERTOREMAINANDPROTECT178.LIVE OAK6"CALIPERTOREMAINANDPROTECT180.LIVE OAK6"CALIPERTOREMAINANDPROTECT181.LIVE OAK6"CALIPERTOREMAINANDPROTECT182.LIVE OAK6"CALIPERTOREMAINANDPROTECT183.LIVE OAK6"CALIPERTOREMAINANDPROTECT184.LIVE OAK6"CALIPERTOREMAINANDPROTECT185.LIVE OAK6"CALIPERTOREMAINANDPROTECT186.LIVE OAK6"CALIPERTOREMAINANDPROTECT187.LIVE OAK6"CALIPERTOREMAINANDPROTECT189.LIVE OAK6"CALIPERTOREMAINANDPROTECT190.LIVE OAK6"CALIPERTOREMAINANDPROTECT191.CEDARELM6"CALIPERTOREMAINANDPROTECT192.CEDARELM6"CALIPERTOREMAINANDPROTECT193.CEDARELM6"CALIPERTOREMAINANDPROTECT194.CEDARELM6"CALIPERTOREMAINANDPROTECT195.LIVEOAK6"CALIPERTO <t< td=""><td>175. LIVE OAK 6" CALIPER</td><td>TO REMAIN AND PROTECT</td></t<>	175. LIVE OAK 6" CALIPER	TO REMAIN AND PROTECT
179.LIVE OAK6"CALIPERTOREMAINANDPROTECT180.LIVE OAK6"CALIPERTOREMAINANDPROTECT181.LIVE OAK6"CALIPERTOREMAINANDPROTECT182.LIVE OAK6"CALIPERTOREMAINANDPROTECT183.LIVE OAK6"CALIPERTOREMAINANDPROTECT184.LIVE OAK6"CALIPERTOREMAINANDPROTECT185.LIVE OAK6"CALIPERTOREMAINANDPROTECT186.LIVE OAK6"CALIPERTOREMAINANDPROTECT187.LIVE OAK6"CALIPERTOREMAINANDPROTECT189.LIVE OAK6"CALIPERTOREMAINANDPROTECT190.LIVE OAK6"CALIPERTOREMAINANDPROTECT191.CEDAR ELM6"CALIPERTOREMAINANDPROTECT192.CEDAR ELM6"CALIPERTOREMAINANDPROTECT193.CEDARELM6"CALIPERTOREMAINANDPROTECT194.CEDARELM6"CALIPERTOREMAINANDPROTECT195.LIVE OAK6"CALIPERTOREMAINANDPROTECT196.RED OAK6"CALIPERTOREMAINAND	177. LIVE OAK 6" CALIPER	TO REMAIN AND PROTECT
181.LIVE OAK6"CALIPERTOREMAINANDPROTECT182.LIVE OAK6"CALIPERTOREMAINANDPROTECT184.LIVE OAK6"CALIPERTOREMAINANDPROTECT185.LIVE OAK6"CALIPERTOREMAINANDPROTECT186.LIVE OAK6"CALIPERTOREMAINANDPROTECT187.LIVE OAK6"CALIPERTOREMAINANDPROTECT188.LIVE OAK6"CALIPERTOREMAINANDPROTECT189.LIVE OAK6"CALIPERTOREMAINANDPROTECT190.LIVE OAK6"CALIPERTOREMAINANDPROTECT191.CEDARELM6"CALIPERTOREMAINANDPROTECT192.CEDARELM6"CALIPERTOREMAINANDPROTECT193.CEDARELM6"CALIPERTOREMAINANDPROTECT194.CEDARELM6"CALIPERTOREMAINANDPROTECT195.LIVE OAK6"CALIPERTOREMAINANDPROTECT196.RED OAK6"CALIPERTOREMAINANDPROTECT197.RED OAK6"CALIPERTOREMAINANDPROTECT198.RED OAK6"CALIPERTOREMAIN <td>179. LIVE OAK 6" CALIPER</td> <td>TO REMAIN AND PROTECT</td>	179. LIVE OAK 6" CALIPER	TO REMAIN AND PROTECT
183. LIVE OAK6" CALIPERTO REMAIN AND PROTECT184. LIVE OAK6" CALIPERTO REMAIN AND PROTECT185. LIVE OAK6" CALIPERTO REMAIN AND PROTECT186. LIVE OAK6" CALIPERTO REMAIN AND PROTECT187. LIVE OAK6" CALIPERTO REMAIN AND PROTECT188. LIVE OAK6" CALIPERTO REMAIN AND PROTECT189. LIVE OAK6" CALIPERTO REMAIN AND PROTECT190. LIVE OAK6" CALIPERTO REMAIN AND PROTECT191. CEDAR ELM6" CALIPERTO REMAIN AND PROTECT192. CEDAR ELM6" CALIPERTO REMAIN AND PROTECT193. CEDAR ELM6" CALIPERTO REMAIN AND PROTECT194. CEDAR ELM6" CALIPERTO REMAIN AND PROTECT195. LIVE OAK6" CALIPERTO REMAIN AND PROTECT196. RED OAK6" CALIPERTO REMAIN AND PROTECT197. RED OAK6" CALIPERTO REMAIN AND PROTECT198. RED OAK6" CALIPERTO REMAIN AND PROTECT199. RED OAK6" CALIPERTO REMAIN AND PROTECT199. RED OAK6" CALIPERTO REMAIN AND PROTECT200. RED OAK6" CALIPERTO REMAIN AND PROTECT201. RED OAK6" CALIPERTO REMAIN AND PROTECT202. RED OAK6" CALIPERTO REMAIN AND PROTECT203. DRAKE ELM8" CALIPERTO REMAIN AND PROTECT204. DRAKE ELM8" CALIPERTO REMAIN AND PROTECT205. DRAKE ELM8" CALIPERTO REMAIN AND PROTECT206. DRAKE ELM8" CALIPERTO REMAIN AND PROTECT207. DRAKE ELM8" CALI	181. LIVE OAK 6" CALIPER	TO REMAIN AND PROTECT
185. LIVE OAK6" CALIPERTO REMAIN AND PROTECT186. LIVE OAK6" CALIPERTO REMAIN AND PROTECT187. LIVE OAK6" CALIPERTO REMAIN AND PROTECT188. LIVE OAK6" CALIPERTO REMAIN AND PROTECT189. LIVE OAK6" CALIPERTO REMAIN AND PROTECT190. LIVE OAK6" CALIPERTO REMAIN AND PROTECT191. CEDAR ELM6" CALIPERTO REMAIN AND PROTECT192. CEDAR ELM6" CALIPERTO REMAIN AND PROTECT193. CEDAR ELM6" CALIPERTO REMAIN AND PROTECT194. CEDAR ELM6" CALIPERTO REMAIN AND PROTECT195. LIVE OAK6" CALIPERTO REMAIN AND PROTECT196. RED OAK6" CALIPERTO REMAIN AND PROTECT197. RED OAK6" CALIPERTO REMAIN AND PROTECT198. RED OAK6" CALIPERTO REMAIN AND PROTECT199. RED OAK6" CALIPERTO REMAIN AND PROTECT200. RED OAK6" CALIPERTO REMAIN AND PROTECT201. RED OAK6" CALIPERTO REMAIN AND PROTECT202. RED OAK6" CALIPERTO REMAIN AND PROTECT203. DRAKE ELM8" CALIPERTO REMAIN AND PROTECT204. DRAKE ELM8" CALIPERTO REMAIN AND PROTECT205. DRAKE ELM8" CALIPERTO REMAIN AND PROTECT206. DRAKE ELM8" CALIPERTO REMAIN AND PROTECT207. DRAKE ELM8" CALIPERTO REMAIN AND PROTECT208. DRAKE ELM8" CALIPERTO REMAIN AND PROTECT209. DRAKE ELM8" CALIPERTO REMAIN AND PROTECT209. DRAKE ELM8"	183. LIVE OAK 6" CALIPER	TO REMAIN AND PROTECT
187. LIVE OAK6" CALIPERTO REMAIN AND PROTECT188. LIVE OAK6" CALIPERTO REMAIN AND PROTECT189. LIVE OAK6" CALIPERTO REMAIN AND PROTECT190. LIVE OAK6" CALIPERTO REMAIN AND PROTECT191. CEDAR ELM6" CALIPERTO REMAIN AND PROTECT192. CEDAR ELM6" CALIPERTO REMAIN AND PROTECT193. CEDAR ELM6" CALIPERTO REMAIN AND PROTECT194. CEDAR ELM6" CALIPERTO REMAIN AND PROTECT195. LIVE OAK6" CALIPERTO REMAIN AND PROTECT196. RED OAK6" CALIPERTO REMAIN AND PROTECT197. RED OAK6" CALIPERTO REMAIN AND PROTECT198. RED OAK6" CALIPERTO REMAIN AND PROTECT199. RED OAK6" CALIPERTO REMAIN AND PROTECT200. RED OAK6" CALIPERTO REMAIN AND PROTECT201. RED OAK6" CALIPERTO REMAIN AND PROTECT202. RED OAK6" CALIPERTO REMAIN AND PROTECT203. DRAKE ELM8" CALIPERTO REMAIN AND PROTECT204. DRAKE ELM8" CALIPERTO REMAIN AND PROTECT205. DRAKE ELM8" CALIPERTO REMAIN AND PROTECT206. DRAKE ELM8" CALIPERTO REMAIN AND PROTECT207. DRAKE ELM8" CALIPERTO REMAIN AND PROTECT208. DRAKE ELM8" CALIPERTO REMAIN AND PROTECT209. DRAKE ELM8" CALIPERTO REMAIN AND PROTECT209. DRAKE ELM8" CALIPERTO REMAIN AND PROTECT	185. LIVE OAK 6" CALIPER	TO REMAIN AND PROTECT
189. LIVE OAK6" CALIPERTO REMAIN AND PROTECT190. LIVE OAK6" CALIPERTO REMAIN AND PROTECT191. CEDAR ELM6" CALIPERTO REMAIN AND PROTECT192. CEDAR ELM6" CALIPERTO REMAIN AND PROTECT193. CEDAR ELM6" CALIPERTO REMAIN AND PROTECT194. CEDAR ELM6" CALIPERTO REMAIN AND PROTECT195. LIVE OAK6" CALIPERTO REMAIN AND PROTECT196. RED OAK6" CALIPERTO REMAIN AND PROTECT197. RED OAK6" CALIPERTO REMAIN AND PROTECT198. RED OAK6" CALIPERTO REMAIN AND PROTECT199. RED OAK6" CALIPERTO REMAIN AND PROTECT200. RED OAK6" CALIPERTO REMAIN AND PROTECT201. RED OAK6" CALIPERTO REMAIN AND PROTECT202. RED OAK6" CALIPERTO REMAIN AND PROTECT203. DRAKE ELM8" CALIPERTO REMAIN AND PROTECT204. DRAKE ELM8" CALIPERTO REMAIN AND PROTECT205. DRAKE ELM8" CALIPERTO REMAIN AND PROTECT206. DRAKE ELM8" CALIPERTO REMAIN AND PROTECT207. DRAKE ELM8" CALIPERTO REMAIN AND PROTECT208. DRAKE ELM8" CALIPERTO REMAIN AND PROTECT209. DRAKE ELM8" CALIPERTO REMAIN AND PROTECT	187. LIVE OAK 6" CALIPER	TO REMAIN AND PROTECT
191. CEDAR ELM6" CALIPERTO REMAIN AND PROTECT192. CEDAR ELM6" CALIPERTO REMAIN AND PROTECT193. CEDAR ELM6" CALIPERTO REMAIN AND PROTECT194. CEDAR ELM6" CALIPERTO REMAIN AND PROTECT195. LIVE OAK6" CALIPERTO REMAIN AND PROTECT196. RED OAK6" CALIPERTO REMAIN AND PROTECT197. RED OAK6" CALIPERTO REMAIN AND PROTECT198. RED OAK6" CALIPERTO REMAIN AND PROTECT199. RED OAK6" CALIPERTO REMAIN AND PROTECT200. RED OAK6" CALIPERTO REMAIN AND PROTECT201. RED OAK6" CALIPERTO REMAIN AND PROTECT202. RED OAK6" CALIPERTO REMAIN AND PROTECT203. DRAKE ELM8" CALIPERTO REMAIN AND PROTECT204. DRAKE ELM8" CALIPERTO REMAIN AND PROTECT205. DRAKE ELM8" CALIPERTO REMAIN AND PROTECT206. DRAKE ELM8" CALIPERTO REMAIN AND PROTECT207. DRAKE ELM8" CALIPERTO REMAIN AND PROTECT208. DRAKE ELM8" CALIPERTO REMAIN AND PROTECT209. DRAKE ELM8" CALIPERTO REMAIN AND PROTECT	189. LIVE OAK 6" CALIPER	TO REMAIN AND PROTECT
193. CEDAR ELM6" CALIPERTO REMAIN AND PROTECT194. CEDAR ELM6" CALIPERTO REMAIN AND PROTECT195. LIVE OAK6" CALIPERTO REMAIN AND PROTECT196. RED OAK6" CALIPERTO REMAIN AND PROTECT197. RED OAK6" CALIPERTO REMAIN AND PROTECT198. RED OAK6" CALIPERTO REMAIN AND PROTECT199. RED OAK6" CALIPERTO REMAIN AND PROTECT200. RED OAK6" CALIPERTO REMAIN AND PROTECT201. RED OAK6" CALIPERTO REMAIN AND PROTECT202. RED OAK6" CALIPERTO REMAIN AND PROTECT203. DRAKE ELM8" CALIPERTO REMAIN AND PROTECT204. DRAKE ELM8" CALIPERTO REMAIN AND PROTECT205. DRAKE ELM8" CALIPERTO REMAIN AND PROTECT206. DRAKE ELM8" CALIPERTO REMAIN AND PROTECT207. DRAKE ELM8" CALIPERTO REMAIN AND PROTECT208. DRAKE ELM8" CALIPERTO REMAIN AND PROTECT209. DRAKE ELM8" CALIPERTO REMAIN AND PROTECT209. DRAKE ELM8" CALIPERTO REMAIN AND PROTECT209. DRAKE ELM8" CALIPERTO REMAIN AND PROTECT	191. CEDAR ELM 6" CALIPER	TO REMAIN AND PROTECT
195. LIVE OAK6" CALIPERTO REMAIN AND PROTECT196. RED OAK6" CALIPERTO REMAIN AND PROTECT197. RED OAK6" CALIPERTO REMAIN AND PROTECT198. RED OAK6" CALIPERTO REMAIN AND PROTECT199. RED OAK6" CALIPERTO REMAIN AND PROTECT200. RED OAK6" CALIPERTO REMAIN AND PROTECT201. RED OAK6" CALIPERTO REMAIN AND PROTECT202. RED OAK6" CALIPERTO REMAIN AND PROTECT203. DRAKE ELM8" CALIPERTO REMAIN AND PROTECT204. DRAKE ELM8" CALIPERTO REMAIN AND PROTECT205. DRAKE ELM8" CALIPERTO REMAIN AND PROTECT206. DRAKE ELM8" CALIPERTO REMAIN AND PROTECT207. DRAKE ELM8" CALIPERTO REMAIN AND PROTECT208. DRAKE ELM8" CALIPERTO REMAIN AND PROTECT209. DRAKE ELM8" CALIPERTO REMAIN AND PROTECT	193. CEDAR ELM 6" CALIPER	TO REMAIN AND PROTECT
197. RED OAK6" CALIPERTO REMAIN AND PROTECT198. RED OAK6" CALIPERTO REMAIN AND PROTECT199. RED OAK6" CALIPERTO REMAIN AND PROTECT200. RED OAK6" CALIPERTO REMAIN AND PROTECT201. RED OAK6" CALIPERTO REMAIN AND PROTECT202. RED OAK6" CALIPERTO REMAIN AND PROTECT203. DRAKE ELM8" CALIPERTO REMAIN AND PROTECT204. DRAKE ELM8" CALIPERTO REMAIN AND PROTECT205. DRAKE ELM8" CALIPERTO REMAIN AND PROTECT206. DRAKE ELM8" CALIPERTO REMAIN AND PROTECT207. DRAKE ELM8" CALIPERTO REMAIN AND PROTECT208. DRAKE ELM8" CALIPERTO REMAIN AND PROTECT209. DRAKE ELM8" CALIPERTO REMAIN AND PROTECT	195. LIVE OAK 6" CALIPER	TO REMAIN AND PROTECT
199. RED OAK6" CALIPERTO REMAIN AND PROTECT200. RED OAK6" CALIPERTO REMAIN AND PROTECT201. RED OAK6" CALIPERTO REMAIN AND PROTECT202. RED OAK6" CALIPERTO REMAIN AND PROTECT203. DRAKE ELM8" CALIPERTO REMAIN AND PROTECT204. DRAKE ELM8" CALIPERTO REMAIN AND PROTECT205. DRAKE ELM8" CALIPERTO REMAIN AND PROTECT206. DRAKE ELM8" CALIPERTO REMAIN AND PROTECT207. DRAKE ELM8" CALIPERTO REMAIN AND PROTECT208. DRAKE ELM8" CALIPERTO REMAIN AND PROTECT209. DRAKE ELM8" CALIPERTO REMAIN AND PROTECT	197. RED OAK 6" CALIPER	TO REMAIN AND PROTECT
201. RED OAK6" CALIPERTO REMAIN AND PROTECT202. RED OAK6" CALIPERTO REMAIN AND PROTECT203. DRAKE ELM8" CALIPERTO REMAIN AND PROTECT204. DRAKE ELM8" CALIPERTO REMAIN AND PROTECT205. DRAKE ELM8" CALIPERTO REMAIN AND PROTECT206. DRAKE ELM8" CALIPERTO REMAIN AND PROTECT207. DRAKE ELM8" CALIPERTO REMAIN AND PROTECT208. DRAKE ELM8" CALIPERTO REMAIN AND PROTECT209. DRAKE ELM8" CALIPERTO REMAIN AND PROTECT209. DRAKE ELM8" CALIPERTO REMAIN AND PROTECT	199. RED OAK 6" CALIPER	TO REMAIN AND PROTECT
203. DRAKE ELM8" CALIPERTO REMAIN AND PROTECT204. DRAKE ELM8" CALIPERTO REMAIN AND PROTECT205. DRAKE ELM8" CALIPERTO REMAIN AND PROTECT206. DRAKE ELM8" CALIPERTO REMAIN AND PROTECT207. DRAKE ELM8" CALIPERTO REMAIN AND PROTECT208. DRAKE ELM8" CALIPERTO REMAIN AND PROTECT209. DRAKE ELM8" CALIPERTO REMAIN AND PROTECT209. DRAKE ELM8" CALIPERTO REMAIN AND PROTECT	201. RED OAK 6" CALIPER	TO REMAIN AND PROTECT
205. DRAKE ELM8" CALIPERTO REMAIN AND PROTECT206. DRAKE ELM8" CALIPERTO REMAIN AND PROTECT207. DRAKE ELM8" CALIPERTO REMAIN AND PROTECT208. DRAKE ELM8" CALIPERTO REMAIN AND PROTECT209. DRAKE ELM8" CALIPERTO REMAIN AND PROTECT	203. DRAKE ELM 8" CALIPER	TO REMAIN AND PROTECT
208. DRAKE ELM 8" CALIPER TO REMAIN AND PROTECT 209. DRAKE ELM 8" CALIPER TO REMAIN AND PROTECT	206. DRAKE ELM 8" CALIPER	TO REMAIN AND PROTECT
	208. DRAKE ELM 8" CALIPER	TO REMAIN AND PROTECT

PERKINS + WILL

2218 BRYAN STREET DALLAS, TX 75201 www.perkinswill.com

CONSULTANTS

CIVIL RAYMOND L. GOODSON JR., INC. 12001 N CENTRAL EXPY SUITE 300 DALLAS,

TX 75243 LANDSCAPE ARCHITECTURE KENDALL LANDSCAPE ARCHITECTURE 6976 SANTA BARBARA, DALLAS, TX 75214

> STRUCTURAL LA FUESS PARNTERS

3333 LEE PKWY #300, DALLAS, TX 75219

MEP SW ASSOCIATES CONSULTING ENGINEERS 5429 LYNDON B JOHNSON FWY #300 DALLAS, TX 75240

LOW VOLTAGE SMITH SECKMAN REID, INC. 3100 MCKINNON STREET, SUITE 550 DALLAS, TX 75201 FOOD SERVICE BOSMA DESIGN SOLUTIONS, INC.

2201 LONG PRAIRIE RD, FLOWER MOUND, TX 75022 MEDICAL EQUIPMENT

CALLISON RTKL, INC. 1717 PACIFIC AVE, DALLAS, TX 75201

OWNER TEXAS HEALTH RESOURCES 9300 AMBERTON PKWY, SUITE 1000, DALLAS, TX 75243

CONTRACTOR ROGERS-O'BRIEN CONSTRUCTION 1901 REGAL ROW, DALLAS, TX 75235

PROJECT

Texas Health Resources[®]

.07.2020

0

EVIEW

2

>

U U

MARK Signature

Case Number

PRESBYTERIAN HOSPITAL ROCKWALL - EXPANSION & RENOVATION 3150 HORIZON RD. ROCKWALL, TX 75032

FOR ISSUED

TREE REMOVAL IS PHASE ONE OF THE HOSPITAL PROJECT. MITIGATION CAN BE DELAYED TO PHASE 2 OF THE HOSPITAL PROJECT.

SP 2019-051

712 CALIPER INCHES REMOVED

280 CALIPER INCHES PLANTED AT THE PARKING LOTS 432 CALIPER INCHES SHORT

THIS SITE PLAN APPLICATION REQUESTS RELIEF FROM 432 CALIPER NOT BE INSTALLED.

LISTING

EXISTING TREE

SHEET NUMBER

SP2019-051

TITLE

L1-02

Copyright © 2019 Perkins+Will

PARKING LOT PLANT LI	-				
		E SPECIFIED HEIGHT AND SPREAD WILL NOT BE ACCEPTED.			I. PLA
		RIFYING QUANTITIES. PLAN REFERENCES GOVERN.			MIC KEN
BOTANIC NAME	COMMON NAME	SIZE	DESCRIPTION	QUANTITY	697
LARGE TREES					DAL PHC
TAXODIUM ASCENDUMS	POND CYPRESS	100 GALLON CONTAINER, 4"-4 1/2" CALIPER, 9' - 10' HEIGHT, 5'-6' SPREAD	SINGLE STRAIGHT LEADER.	5	E-N
TAXODIUM DISTICHUM	BALD CYPRESS	100 GALLON CONTAINER, 4"-4 1/2" CALIPER, 9' - 10' HEIGHT, 5'-6' SPREAD	SINGLE STRAIGHT LEADER.	3	TEX
QUERCUS VIRGINIANA	LIVE OAK	100 GALLON CONTAINER, 4"-4 1/2" CALIPER, 9' - 10' HEIGHT, 5'-6' SPREAD	SINGLE STRAIGHT LEADER.	6	2. ALL
QUERCUS MACROPHYLUM	BUR OAK	100 GALLON CONTAINER, 4"-4 1/2" CALIPER, 9' - 10' HEIGHT, 5'-6' SPREAD	SINGLE STRAIGHT LEADER.	3	MITH
ULMUS CRASSIFOLIA	CEDAR ELM	100 GALLON CONTAINER, 4"-4 1/2" CALIPER, 9' - 10' HEIGHT, 5'-6' SPREAD	SINGLE STRAIGHT LEADER.	33	PRC OF
ORNAMENTAL TREES					3. ALL
VITEX AGNUS-CASTUS	VITEX	65 GALLON CONTAINER, 4"-4 1/2" CALIPER, 7' - 8' HEIGHT, 5'-7' SPREAD	MULTI-TRUNK - 3 CANES MAXIMUM	I	
JUNIPER VIRGINIANA	EASTERN RED CEDAR	65 GALLON CONTAINER, 4"-4 1/2" CALIPER, 7' - 8' HEIGHT, 5'-7' SPREAD	MULTI-TRUNK - 3 CANES MAXIMUM	10	I.
ILEX VOMITORIA	TREE YAUPON	65 GALLON CONTAINER, 4"-4 1/2" CALIPER, 7' - 8' HEIGHT, 5'-7' SPREAD	MULTI-TRUNK - 3 CANES MAXIMUM	10	C tre
MAGNOLIA GRANDIFLORA	LITTLE GEM MAGNOLIA	65 GALLON CONTAINER, 4"-4 1/2" CALIPER, 7' - 8' HEIGHT, 5'-7' SPREAD	MULTI-TRUNK - 3 CANES MAXIMUM	2	
SHRUBS					CON ⁻ MEA
ILEX VOMITORIA NANA	DWARF YAUPON HOLLY	3 GALLON	24" ON CENTER	54	1
ILEX CRENATA BURFORDII NANA	DWARF BURFORD HOLLY	3 GALLON	24" ON CENTER	151	1
GROUNDCOVER					C F
EUONYMUS FORTUNEI 'COLORATA'	PURPLE WINTERCREEPER	1 GALLON	18" ON CENTER	213	
LIRIOPE MUSCARI 'GIANT'	GIANT LIRIOPE	I GALLON	15" ON CENTER	273	2. I (
LAWN					(
CYNDON	SOLID SOD BERMUDA				C
					S

- E
 - 1. 10' LANDSCAPE BUFFER
 - 2. SCREENING OF OFF-STREET LOADING AREAS NOT APPLICABLE
 - 3. RESIDENTIAL ADJACENCY
 - 4. BUFFER LANDSCAPING TUBBS

SUMMER LEE DRIVE

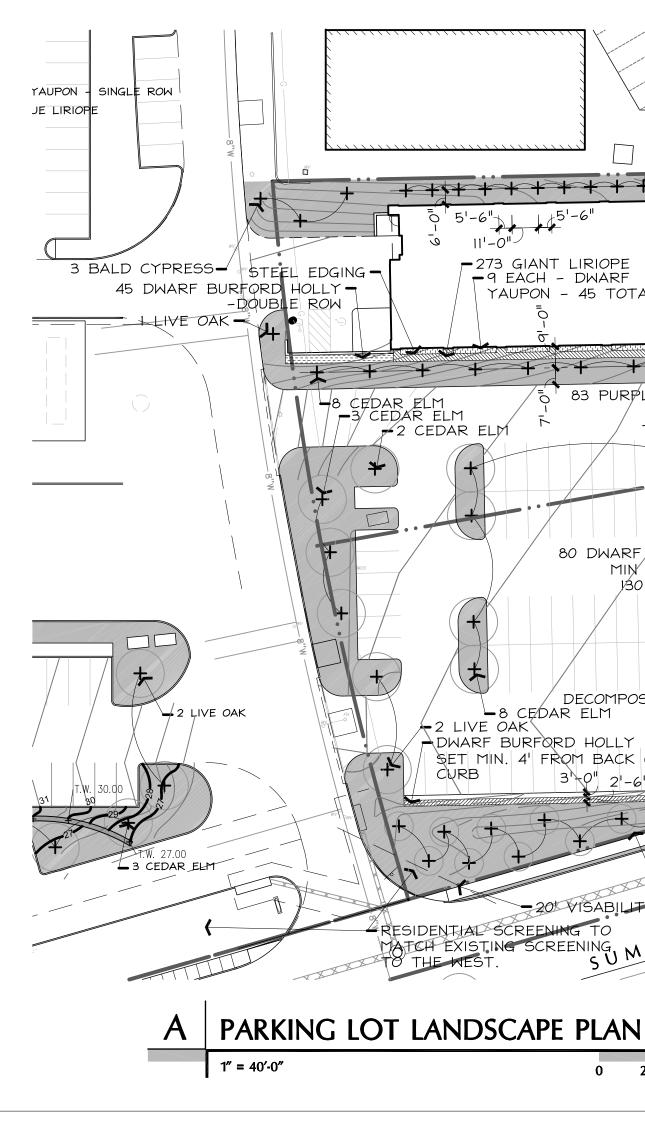
- 5. PARKING LOT LANDSCAPING
- 6. OPEN SPACE OFFICE ZONING REQUIRES

LANDSCAPE ORDINANCE - ROCKWALL, TEXAS - SOUTH PARKING

PROVIDED AT ROCKWALL PARKWAY

MATCHING EXISTING SCREENING ALONG THE BALANCE OF THE PROJECT.

TREE PER 50	LINEAR FEET			
	165	/50	3	TREES REQUIRED
			8	TREES PROVIDED
	240	/50	5	TREES REQUIRED
			13	TREES PROVIDED
NG	33,600	*.05	1,680	REQUIRED SQUARE FEET
			7,700	PROVIDED SQUARE FEET
20%	47,500	*.20	9,500	REQUIRED SQUARE FEET
			11,500	PROVIDED SQUARE FEET



RATION GENERAL NOTES

PREPARED BY:

AEL S. KENDALL ALL + LANDSCAPE ARCHITECTURE SANTA BARBARA AS, TEXAS 75214

IE: (214) 739-3226 AIL: MIKE@KENDALL7.COM

AS LANDSCAPE ARCHITECT LICENSE NO. 1127

AREAS SHALL BE IRRIGATED BY A LICENCES IRRIGATOR AN AUTOMATIC UNDERGROUND IRRIGATION SYSTEM IDING 100% COVERAGE. IRRIGATION SHALL MEET REQUIREMENTS HE UDC

REQUIRED TREES FROM THE CITY APPROVED LISTING.

PRESERVATION NOTES

RACTOR SHALL ADHERE TO THE FOLLOWING TREE PROTECTION URES:

HE CONTRACTOR SHALL ERECT A PLASTIC MESH FENCE A IINIMUM OF FOUR (4') FEET IN HEIGHT AROUND EACH TREE OR ROUP OF TREES TO PREVENT THE PLACEMENT OF DEBRIS OR ILL WITHIN THE DRIP LINE.

URING THE CONSTRUCTION PHASE OF DEVELOPMENT, THE ONTRACTOR SHALL PROHIBIT CLEANING, PARKING OR STORAGE F EQUIPMENT OR MATERIALS UNDER THE CANOPY OF ANY TREE OR GROUP OF TREES BEING PRESERVED. THE CONTRACTOR HALL NOT ALLOW THE DISPOSAL OF ANY WASTE MATERIAL SUCH AS, BUT NOT LIMITED TO, PAINT, OIL, SOLVENTS, ASPHALT, CONCRETE, MORTAR, ETC. IN THE CANOPY AREA.

3. NO ATTACHMENTS OR WIRES OF ANY KIND, OTHER THAT THOSE OF A PROTECTIVE NATURE, SHALL BE ATTACHED TO ANY TREE. 4. NO FILL OR EXCAVATION MAY OCCUR WITHIN THE DRIP LINE OF A TREE TO BE PRESERVED.

PERKINS +WILL

2218 BRYAN STREET DALLAS, TX 75201 www.perkinswill.com

CONSULTANTS

CIVIL RAYMOND L. GOODSON JR., INC. 12001 N CENTRAL EXPY SUITE 300 DALLAS,

TX 75243 LANDSCAPE ARCHITECTURE KENDALL LANDSCAPE ARCHITECTURE 6976 SANTA BARBARA, DALLAS, TX 75214

3333 LEE PKWY #300, DALLAS, TX 75219

STRUCTURAL LA FUESS PARNTERS

MEP

SW ASSOCIATES CONSULTING ENGINEERS 5429 LYNDON B JOHNSON FWY #300 DALLAS, TX 75240

LOW VOLTAGE SMITH SECKMAN REID, INC. 3100 MCKINNON STREET, SUITE 550 DALLAS, TX 75201 FOOD SERVICE BOSMA DESIGN SOLUTIONS, INC.

2201 LONG PRAIRIE RD, FLOWER MOUND, TX 75022 MEDICAL EQUIPMENT

> CALLISON RTKL, INC. 1717 PACIFIC AVE, DALLAS, TX 75201

> OWNER TEXAS HEALTH RESOURCES 9300 AMBERTON PKWY, SUITE 1000, DALLAS, TX 75243

CONTRACTOR ROGERS-O'BRIEN CONSTRUCTION 1901 REGAL ROW, DALLAS, TX 75235

PROJECT

Texas Health Resources[®]

20

20

0

01

МШ

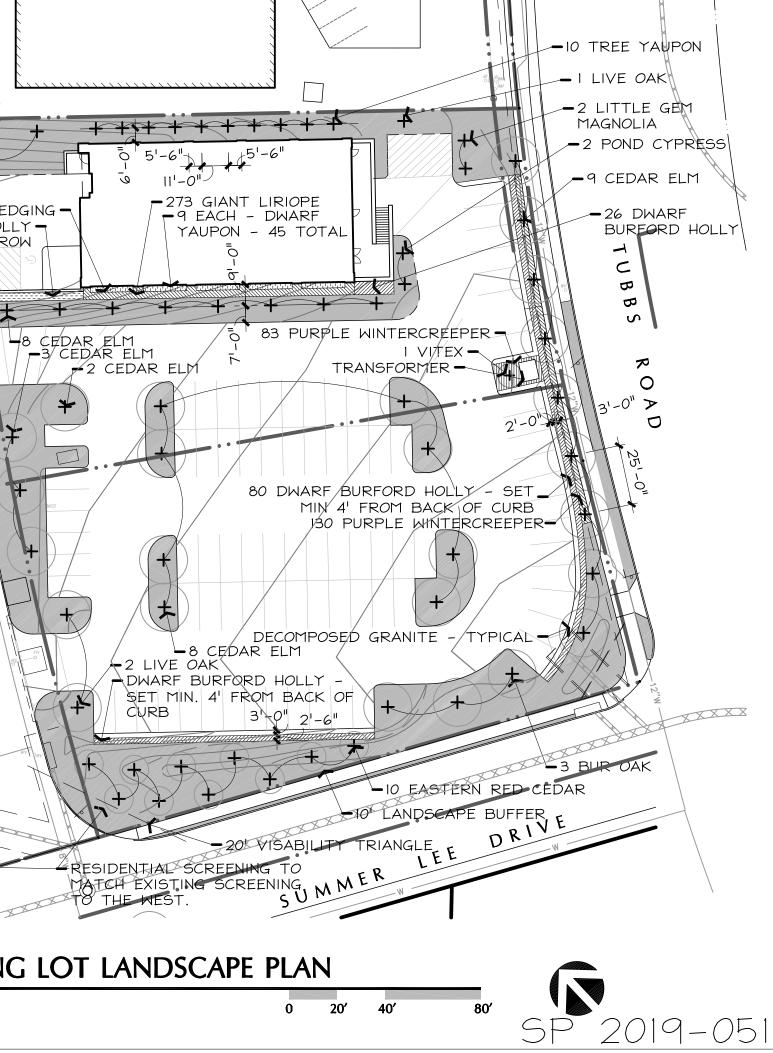
RE

 $\overline{\mathbf{O}}$

FOR

ISSU

PRESBYTERIAN **HOSPITAL ROCKWALL** - EXPANSION & RENOVATION 3150 HORIZON RD. ROCKWALL, TX 75032



ISSUE CHART



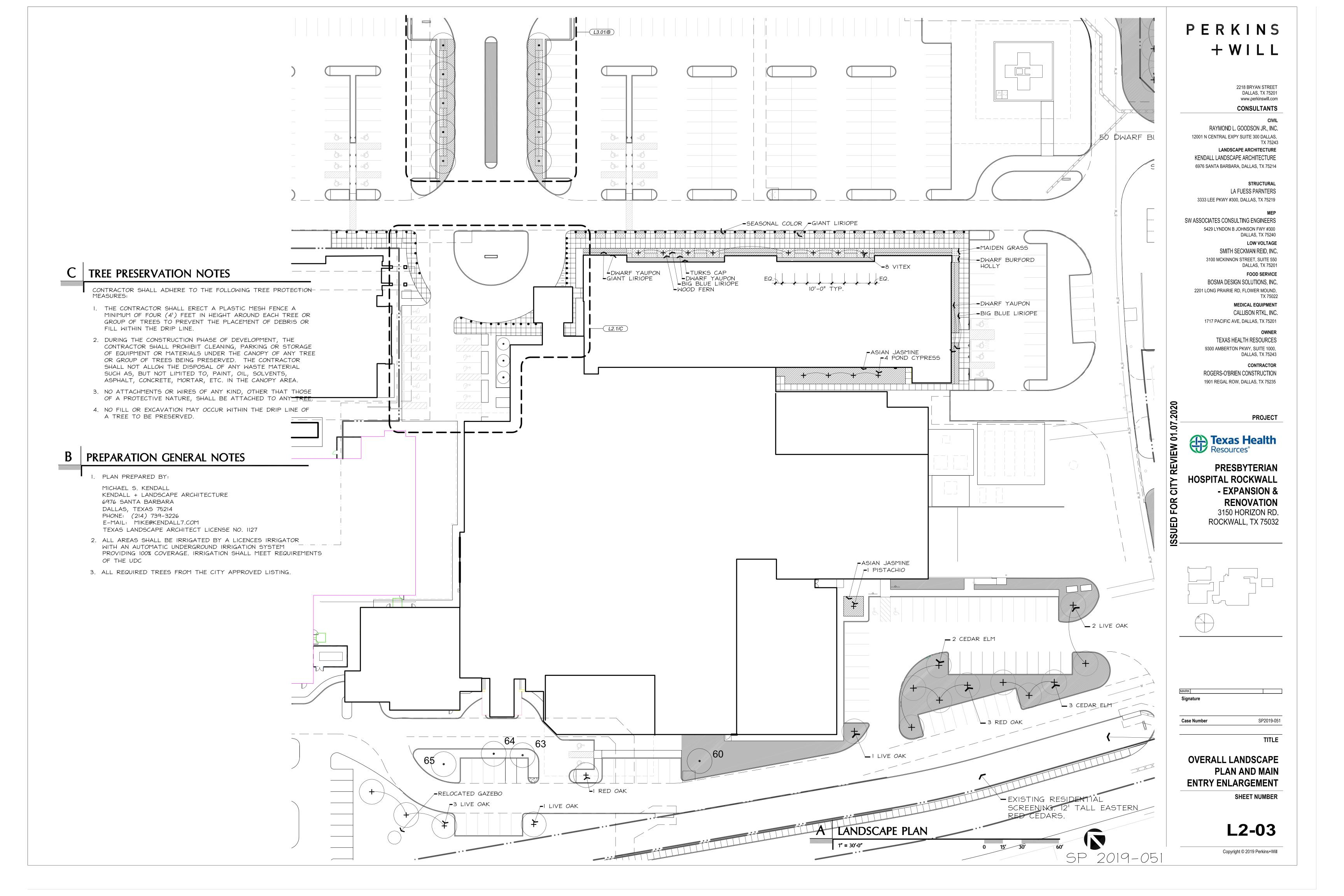
DATE ISSUE MARK JOB NUMBER 147381.000 DRG DRAWN CHECKED MSK APPROVED MSK TITLE

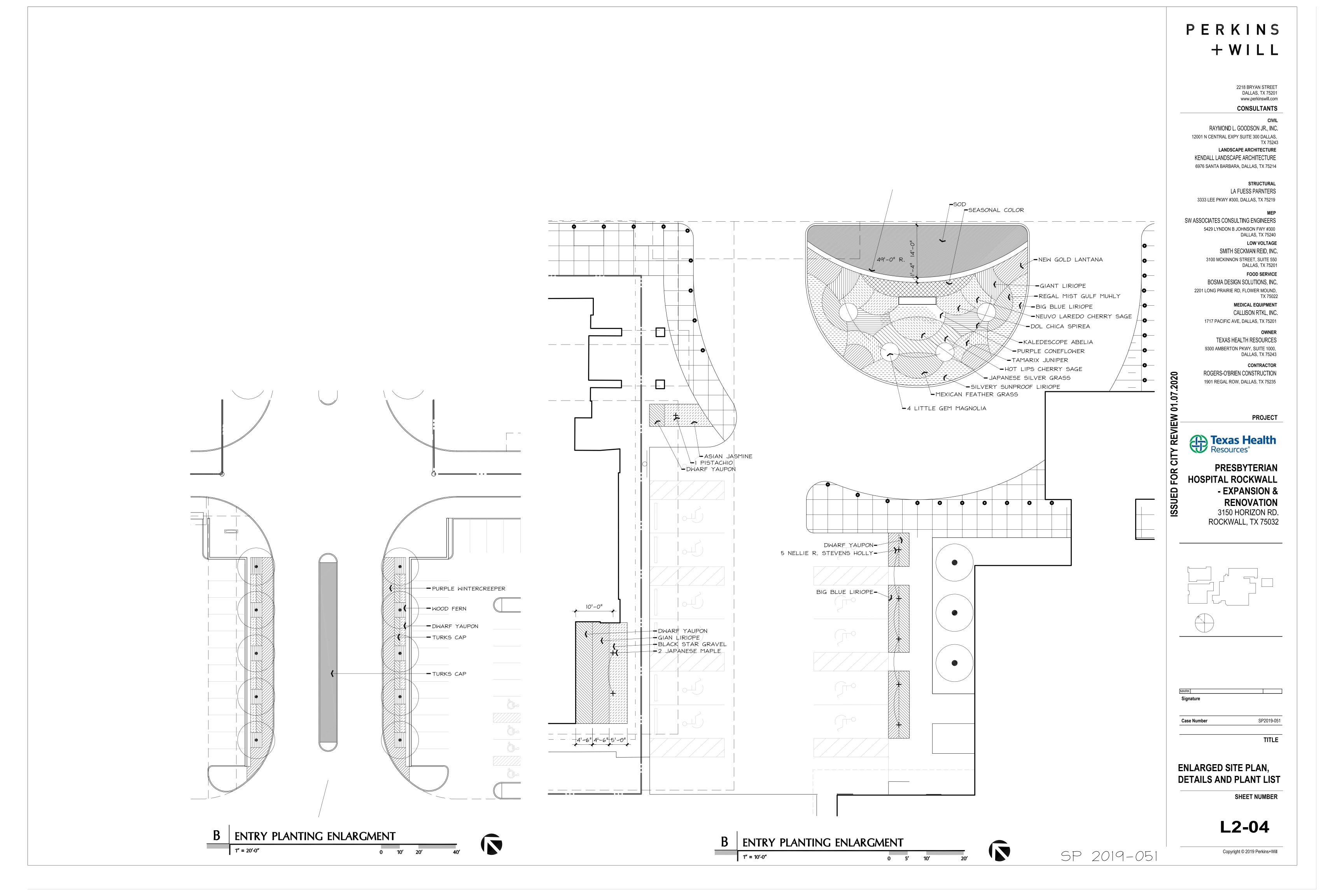
> **PARKING LOT** LANDSCAPE PLAN AND DETAILS

> > SHEET NUMBER

L2-02

Copyright © 2019 Perkins+Will





ALL SIZES SHOWN ARE MINIMUM. SMALI	LER CONTAINERS MEETING THE SP	PECIFIED HEIGHT AND SPREAD WILL NOT BE ACCEPTED.
BOTANIC NAME	COMMON NAME	SIZE
 LARGE TREES		
PISTACHIO CHINENSIS	PISTACHIO	65 GALLON CONTAINER, 4"-4 1/2" CALIPER, 8' - 9' HEIGHT, 4'-5' SPREAD
QUERCUS SHUMARDII	SHUMARD RED OAK	100 GALLON CONTAINER, 4"-4 1/2" CALIPER, 9' - 10' HEIGHT, 5'-6' SPREAD
QUERCUS VIRGINIANA	SOUTHERN LIVE OAK	100 GALLON CONTAINER, 4"-4 1/2" CALIPER, 9' - 10' HEIGHT, 5'-6' SPREAD
ULMUS CRASSIFOLIA	CEDAR ELM	4" - 4 1/2" CALIPER, 8' - 10' HEIGHT, 4'-5' SPREAD
ORNAMENTAL TREES		
ILEX CORNUTA 'NELLIE R. STEVENS'	NELLIE R. STEVENS HOLLY	65 GALLON CONTAINER, 4"-4 1/2" CALIPER, 7' - 8' HEIGHT, 5'-7' SPREAD
ACER JAPONICA	JAPANESE MAPLE	65 GALLON CONTAINER, 3"-3 1/2" CALIPER, 7' - 8' HEIGHT, 5'-7' SPREAD
MAGNOLIA GRANDIFLORA 'LITTLE GEM'	LITTLE GEM MAGNOLIA	100 GALLON CONTAINER, 4"-4 1/2" CALIPER, 7' - 8' HEIGHT, 5'-7' SPREAD
SOPHORA SECUNDIFOLIA	TEXAS MOUNTAIN LAUREL	65 GALLON CONTAINER, 3"-3 1/2" CALIPER, 7' - 8' HEIGHT, 5'-7' SPREAD
VITEX ANGUS-CASTUS	VITEX	65 GALLON CONTAINER, 3"-3 1/2" CALIPER, 7' - 8' HEIGHT, 5'-7' SPREAD
TAXODIUM ASCENDUM	POND CYPRESS	65 GALLON CONTAINER, 3"-3 1/2" CALIPER, 7' - 8' HEIGHT, 5'-7' SPREAD
SHRUBS		
ABELIA GRANDIFLORA	KALIDESCOPE ABELIA	3 GALLON
ILEX BURFORDII 'NANA'	DWARF BURFORD HOLLY	3 GALLON
ILEX VOMITORIA 'NANA'	DWARF YAUPON HOLLY	3 GALLON
SALVIA GREGGI 'HOTLIPS'	HOTLIPS CHERRY SAGE	I GALLON
SALVIA GREGGI 'NEUVO LAREDO'	NEUVO LAREDO CHERRY SAGE	I GALLON
JUNIPERUS TAMARIFOLIA	TAMARIX JUNIPER	3 GALLON
SPIREA 'DOL CHICA'	DOL CHICA SPIREA	I GALLON
GROUNDCOVER		
EUONYMUS FORTUNEI 'COLORATUS'	PURPLE WINTERCREEPER	I GALLON
LIRIOPE MUSCARI 'BIG BLUE'	BIG BLUE LIRIOPE	4" POT
LIRIOPE MUSCARI 'GIANT'	GIANT LIRIOPE	I GALLON
LIRIOPE MUSCARI 'SILVERY SUNPROOF'	SILVERY SUNPROOF LIRIOPE	4" POT
TRACHELSPERMUM ASIATICUM	ASIAN JASMINE	I GALLON
PERENNIALS		
LANTANA X 'NEW GOLD'	NEW GOLD LANTANA	I GALLON
MISCANTHUS SINENSIS 'X'	JAPANESE SILVER GRASS	I GALLON
DRYOPTERIS SPP	WOOD FERN	I GALLON
HESPERALOE PARVIFOLIA	RED YUCCA	I GALLON
	MEXICAN FEATHER GRASS	I GALLON
MUHLENBERGIA CAPILLARIS 'REGAL MIS		I GALLON
ECHINACEA	PURPLE CONEFLOWER	I GALLON
ANNUALS		
SPRING - PANSIES 'BEACON FIELD' OR	'MAXIM BLUE' OR 'IMPERIAL SILVE	ER PRINCESS' - 4" POT, 8" ON CENTER.
SUMMER - NEW GOLD LANTANA - I GA	LLON, 18" ON CENTER	
FALL - CHRYSANTHEMUM 'SEMINOLE' -	4" POT, 8" ON CENTER.	
LAWN		
CYNDON SPP.	BERMUDA GRASS - SOLID SOD A	AND SEEDING - SEE LEGEND

PLANT LISTING

Α

PERKINS + WILL

2218 BRYAN STREET DALLAS, TX 75201 www.perkinswill.com

CONSULTANTS

CIVIL RAYMOND L. GOODSON JR., INC. 12001 N CENTRAL EXPY SUITE 300 DALLAS, TX 75243

LANDSCAPE ARCHITECTURE KENDALL LANDSCAPE ARCHITECTURE 6976 SANTA BARBARA, DALLAS, TX 75214

STRUCTURAL

LA FUESS PARNTERS 3333 LEE PKWY #300, DALLAS, TX 75219

MEP

SW ASSOCIATES CONSULTING ENGINEERS 5429 LYNDON B JOHNSON FWY #300 DALLAS, TX 75240 LOW VOLTAGE

SMITH SECKMAN REID, INC. 3100 MCKINNON STREET, SUITE 550 DALLAS, TX 75201 FOOD SERVICE BOSMA DESIGN SOLUTIONS, INC.

2201 LONG PRAIRIE RD, FLOWER MOUND, TX 75022 MEDICAL EQUIPMENT

CALLISON RTKL, INC. 1717 PACIFIC AVE, DALLAS, TX 75201

OWNER TEXAS HEALTH RESOURCES 9300 AMBERTON PKWY, SUITE 1000, DALLAS, TX 75243

CONTRACTOR ROGERS-O'BRIEN CONSTRUCTION 1901 REGAL ROW, DALLAS, TX 75235

2020

01.07

CITY REVIEW

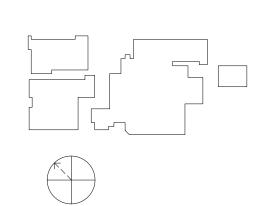
FOR

ISSUED

PROJECT

Texas Health Resources[®]

PRESBYTERIAN HOSPITAL ROCKWALL - EXPANSION & **RENOVATION** 3150 HORIZON RD. ROCKWALL, TX 75032



Signature

MARK

Case Number

SP2019-051

TITLE

PLANT LIST

SHEET NUMBER

L2-05

Copyright © 2019 Perkins+Will

SP 2019-051

DESCRIPTION

18" ON CENTER

18" ON CENTER


SINGLE STRAIGHT LEADER ٩D SINGLE STRAIGHT LEADER. AD SINGLE STRAIGHT LEADER. BALLED AND BURLAPPED, SINGLE STRAIGHT LEADER. MULTI-TRUNK - 3 CANES MAXIMUM MULTI-TRUNK - 3 CANES MAXIMUM ٩D MULTI-TRUNK - 3 CANES MAXIMUM AD . 30" *O*N CENTER 24" ON CENTER 24" ON CENTER 24" ON CENTER 24" ON CENTER 24 ON CENTER 18" ON CENTER 18" ON CENTER 8" ON CENTER 15" ON CENTER 8" ON CENTER 15 ON CENTER 24" ON CENTER 18" ON CENTER 15" ON CENTER 18" ON CENTER 15" ON CENTER

TREE PRESERVATION NOTES

_ ___ __ __ __

CONTRACTOR SHALL ADHERE TO THE FOLLOWING TREE PROTECTION MEASURES:

- I. THE CONTRACTOR SHALL ERECT A PLASTIC MESH FENCE A MINIMUM OF FOUR (4') FEET IN HEIGHT AROUND EACH TREE OR GROUP OF TREES TO PREVENT THE PLACEMENT OF DEBRIS OR FILL WITHIN THE DRIP LINE.
- 2. DURING THE CONSTRUCTION PHASE OF DEVELOPMENT, THE CONTRACTOR SHALL PROHIBIT CLEANING, PARKING OR STORAGE OF EQUIPMENT OR MATERIALS UNDER THE CANOPY OF ANY TREE OR GROUP OF TREES BEING PRESERVED. THE CONTRACTOR SHALL NOT ALLOW THE DISPOSAL OF ANY WASTE MATERIAL SUCH AS, BUT NOT LIMITED TO, PAINT, OIL, SOLVENTS, ASPHALT, CONCRETE, MORTAR, ETC. IN THE CANOPY AREA.
- 3. NO ATTACHMENTS OR WIRES OF ANY KIND, OTHER THAT THOSE OF A PROTECTIVE NATURE, SHALL BE ATTACHED TO ANY TREE.
- 4. NO FILL OR EXCAVATION MAY OCCUR WITHIN THE DRIP LINE OF A TREE TO BE PRESERVED.



CIVIL

TX 75243

MEP

TX 75022

OWNER

SP2019-051

TITLE

A	EXISTING TREE REMOVA	AL AND PROTECTIO
	EXISTING TREE REMOVA I. LIVE OAK 12" CALIPER 3. LIVE OAK 12" CALIPER 4. LIVE OAK 12" CALIPER 5. LIVE OAK 12" CALIPER 6. PISTACHIO 10" CALIPER 7. PISTACHIO 10" CALIPER 8. PISTACHIO 10" CALIPER 11. LIVE OAK 12" CALIPER 12. LIVE OAK 12" CALIPER 13. LIVE OAK 12" CALIPER 14. LIVE OAK 12" CALIPER 15. LIVE OAK 12" CALIPER 14. LIVE OAK 12" CALIPER 15. LIVE OAK 12" CALIPER 16. LIVE OAK 12" CALIPER 17. LIVE OAK 23" CALIPER 18. LIVE OAK 23" CALIPER 19. RED OAK 14" CALIPER 20. RED OAK 14" CALIPER 21. RED OAK 14" CALIPER 22. RED OAK 14" CALIPER 23. RED OAK 14" CALIPER 24. BALD CYPRESS 14" CALIPER 25. BALD CYPRESS 14" CALIPER 26. BALD CYPRESS 14" CALIPER 27. BALD CYPRESS 14" CALIPER 28. BALD CYPRESS 14" CALIPER 29. BALD CYPRESS 14" CALIPER 20. BALD CYPRESS 14" CALIPER 20. BALD CYPRESS 14" CALIPER 20. BALD CYPRESS 14" CALIPER 20. BALD CYPRESS 14" CALIPER 23. BALD CYPRESS 14" CALIPER 24. BALD CYPRESS 14" CALIPER 25. BALD CYPRESS 14" CALIPER 26. BALD CYPRESS 14" CALIPER 27. BALD CYPRESS 14" CALIPER 28. BALD CYPRESS 14" CALIPER 29. BALD CYPRESS 14" CALIPER 29. BALD CYPRESS 14" CALIPER 20. BALD CYPRESS 14" CALIPER 20. BALD CYPRESS 14" CALIPER 21. BALD CYPRESS 14" CALIPER 23. BALD CYPRESS 14" CALIPER 24. BALD CYPRESS 14" CALIPER 25. BALD CYPRESS 14" CALIPER 26. BALD CYPRESS 14" CALIPER 27. BALD CYPRESS 14" CALIPER 28. BALD CYPRESS 14" CALIPER 29. BALD CYPRESS 14" CALIPER 20. BALD CYPRESS 14" CALIPER 20. BALD CYPRESS 14" CALIPER 21. BALD CYPRESS 14" CALIPER 22. BALD CYPRESS 14" CALIPER 23. BALD CYPRESS 14" CALIPER 24. RED OAK 10" CALIPER 25. SANTOOTH OAK 10" CALIPER 26. RED OAK 10" CALIPER 27. IVE OAK 10" CALIPER 26. RED OAK 10" CALIPER 27. PISTACHIO 50" CALIPER 27. PISTACHIO 50" CALIPER 28. RED OAK 12" CALIPER 29. SANTOOTH OAK 50" CALIPER 29. PISTACHIO 50" CALIPER 29. PISTACHIO 50" CALIPER 29. PISTACHIO 50" CALIPER 2	AL AND PROTECTION AL AND PROTECT TO REMAIN AND PROTECT TO REMOVE TO REMAIN AND PROTECT TO REMAIN AND
	79. MAGNOLIA7" CALIPER80. MAGNOLIA7" CALIPER81. MAGNOLIA7" CALIPER82. MAGNOLIA7" CALIPER83. MAGNOLIA7" CALIPER84. PISTACHIO10" CALIPER85. PISTACHIO6" CALIPER86. PISTACHIO8" CALIPER87. LIVE OAK12" CALIPER89. LIVE OAK12" CALIPER91. LIVE OAK12" CALIPER92. LIVE OAK12" CALIPER93. LIVE OAK12" CALIPER94. LIVE OAK12" CALIPER95. LIVE OAK12" CALIPER96. LIVE OAK12" CALIPER97. LIVE OAK12" CALIPER98. LIVE OAK12" CALIPER98. LIVE OAK12" CALIPER98. LIVE OAK12" CALIPER	TO BE REMOVED TO REMAIN AND PROTECT TO REMAIN AND PROTECT TO REMAIN AND PROTECT TO REMAIN AND PROTECT

ION LEGEND

100. LIVE GAK 12' CALPER TO REMAIN AND PROTECT 101. LIVE GAK 12' CALPER TO REMAIN AND PROTECT 102. LIVE GAK 12' CALPER TO REMAIN AND PROTECT 103. LIVE GAK 12' CALPER TO REMAIN AND PROTECT 104. LIVE GAK 12' CALPER TO REMAIN AND PROTECT 105. LIVE GAK 12' CALPER TO REMAIN AND PROTECT 105. LIVE GAK 12' CALPER TO REMAIN AND PROTECT 105. LIVE GAK 12' CALPER TO REMAIN AND PROTECT 104. LIVE GAK 12' CALPER TO REMAIN AND PROTECT 105. LIVE GAK 12' CALPER TO REMAIN AND PROTECT 106. LIVE GAK 12' CALPER TO REMAIN AND PROTECT 107. DRAKE ELM 8' CALPER TO REMAIN AND PROTECT 108. LIVE GAK 12' CALPER TO REMAIN AND PROTECT 109. DRAKE ELM 8' CALPER TO REMAIN AND PROTECT 109. DRAKE ELM 8' CALPER TO REMAIN AND PROTECT 109. DRAKE ELM 8' CALPER TO REMAIN AND PROTECT <td< th=""><th></th><th>TO DEMAND AND DOOTECT</th></td<>		TO DEMAND AND DOOTECT
 I.U.F. DAK. IP' CALIPER TO REMAIN AND PROTECT I.D. DRAKE ELM IP' CALIPER TO REMAIN AND PROTECT DRAKE ELM IP' CALIPER TO REMAIN AND PROTECT	101. LIVE OAK 12" CALIPER	TO REMAIN AND PROTECT
IOS. LIVE OAK [2" CALIPER TO REPAIN AND PROTECT IOS. LIVE OAK [2" CALIPER TO REPAIN AND PROTECT IOS. LIVE OAK [2" CALIPER TO REPAIN AND PROTECT IOS. LIVE OAK [2" CALIPER TO REPAIN AND PROTECT IOS. LIVE OAK [2" CALIPER TO REPAIN AND PROTECT II. LIVE OAK [2" CALIPER TO REPAIN AND PROTECT II. LIVE OAK [2" CALIPER TO REPAIN AND PROTECT IS. LIVE OAK [2" CALIPER TO REPAIN AND PROTECT IS. LIVE OAK [2" CALIPER TO REPAIN AND PROTECT IS. LIVE OAK [2" CALIPER TO REPAIN AND PROTECT IS. DEVE OAK [2" CALIPER TO REPAIN AND PROTECT IS. DEVE OAK [2" CALIPER TO REPAIN AND PROTECT IS. DEAKE ELM [3" CALIPER TO REPAIN AND PROTECT IS. DEAKE ELM [3" CALIPER TO REPAIN AND PROTECT IS. DRAKE ELM [3" CALIPER TO REPAIN AND PROTECT IS. DRAKE ELM [3" CALIPER TO REPAIN AND PROTECT IS. DRAKE ELM [3" CALIPER TO REPAIN AND PROTECT IS. DRAKE ELM [3" CALIPER TO REPAIN AND PROTECT IS. DRAKE ELM [3" CALIPER TO REPAIN AND PROTECT IS. DRAKE ELM [3" CALIPER TO REPAIN AND PROTECT IS. DRAKE ELM [3" CALIPER TO REPAIN AND PROTECT	103. LIVE OAK 12" CALIPER	TO REMAIN AND PROTECT
107. LIVE OAK 12' CALIPER TO REMAIN AND PROTECT 108. LIVE OAK 12' CALIPER TO REMAIN AND PROTECT 110. LIVE OAK 12' CALIPER TO REMAIN AND PROTECT 111. LIVE OAK 12' CALIPER TO REMAIN AND PROTECT 113. LIVE OAK 12' CALIPER TO REMAIN AND PROTECT 114. LIVE OAK 12' CALIPER TO REMAIN AND PROTECT 115. LIVE OAK 12' CALIPER TO REMAIN AND PROTECT 116. LIVE OAK 12' CALIPER TO REMAIN AND PROTECT 117. DRAKE ELM 8' CALIPER TO REMAIN AND PROTECT 120. DRAKE ELM 8' CALIPER TO REMAIN AND PROTECT 121. DRAKE ELM 8' CALIPER TO REMAIN AND PROTECT 122. DRAKE ELM 8' CALIPER TO REMAIN AND PROTECT 123. DRAKE ELM 8' CALIPER TO REMAIN AND PROTECT 124. DRAKE ELM 8' CALIPER TO REMAIN AND PROTECT 125. DRAKE ELM 8' CALIPER TO REMAIN AND PROTECT 126. DRAKE ELM 8' CALIPER TO REMAIN AND PROTECT 127. DRAKE ELM 8' CALIPER TO REMAIN AND PROTECT 128. DRALD CYPRES57' CALIPER TO REMAIN AND PROTECT 129. DRAKE	105. LIVE OAK 12" CALIPER	TO REMAIN AND PROTECT
100, LUYE OAK 12" CALIPER TO REMAIN AND PROTECT 110, LUYE OAK 12" CALIPER TO REMAIN AND PROTECT 111, LUYE OAK 12" CALIPER TO REMAIN AND PROTECT 111, LUYE OAK 12" CALIPER TO REMAIN AND PROTECT 116, LUYE CAK 12" CALIPER TO REMAIN AND PROTECT 116, LUYE CAK 12" CALIPER TO REMAIN AND PROTECT 117, DRACE ELM 9" CALIPER TO REMAIN AND PROTECT 110, DRACE ELM 9" CALIPER TO REMAIN AND PROTECT 120, DRACE ELM 9" CALIPER TO REMAIN AND PROTECT 121, DRACE ELM 9" CALIPER TO REMAIN AND PROTECT 122, DRACE ELM 9" CALIPER TO REMAIN AND PROTECT 123, DRACE ELM 9" CALIPER TO REMAIN AND PROTECT 124, DRACE ELM 9" CALIPER TO REMAIN AND PROTECT 125, DRACE ELM 9" CALIPER TO REMAIN AND PROTECT 126, DRALE ELM 9" CALIPER TO REMAIN AND PROTECT 129, DRACE ELM 9" CALIPER TO REMAIN AND PROTECT 120, DRACE ELM 9" CALIPER TO REMAIN AND PROTECT 120, DRACE ELM <td>107. LIVE OAK 12" CALIPER</td> <td>TO REMAIN AND PROTECT</td>	107. LIVE OAK 12" CALIPER	TO REMAIN AND PROTECT
III. LIVE OAK 12' CALIPER TO REMAIN AND PROTECT IIS. LIVE OAK 12' CALIPER TO REMAIN AND PROTECT IIS. LIVE OAK 12' CALIPER TO REMAIN AND PROTECT IIS. LIVE OAK 12' CALIPER TO REMAIN AND PROTECT IIS. DRAKE ELM 8' CALIPER TO REMAIN AND PROTECT IIB. DRAKE ELM 8' CALIPER TO REMAIN AND PROTECT IID. DRAKE ELM 8' CALIPER TO REMAIN AND PROTECT IID. DRAKE ELM 8' CALIPER TO REMAIN AND PROTECT IID. DRAKE ELM 8' CALIPER TO REMAIN AND PROTECT IID. DRAKE ELM 8' CALIPER TO REMAIN AND PROTECT IID. DRAKE ELM 8' CALIPER TO REMAIN AND PROTECT IID. DRAKE ELM 8' CALIPER TO REMAIN AND PROTECT IID. DRAKE ELM 8' CALIPER TO REMAIN AND PROTECT IID. DRAKE CHM <t< td=""><td>109. LIVE OAK 12" CALIPER</td><td>TO REMAIN AND PROTECT</td></t<>	109. LIVE OAK 12" CALIPER	TO REMAIN AND PROTECT
ID. LIVE OAK [2" CALIPER TO REMAIN AND PROTECT IIL. LIVE OAK [2" CALIPER TO REMAIN AND PROTECT IIL. LIVE OAK [2" CALIPER TO REMAIN AND PROTECT IID. DRAKE ELM [4" CALIPER TO REMAIN AND PROTECT IID. DRAKE ELM [4" CALIPER TO REMAIN AND PROTECT IID. DRAKE ELM [4" CALIPER TO REMAIN AND PROTECT IID. DRAKE ELM [4" CALIPER TO REMAIN AND PROTECT IID. DRAKE ELM [4" CALIPER TO REMAIN AND PROTECT IID. DRAKE ELM [4" CALIPER TO REMAIN AND PROTECT IID. DRAKE ELM [4" CALIPER TO REMAIN AND PROTECT IID. DRAKE ELM [4" CALIPER TO REMAIN AND PROTECT IID. DRAKE ELM [4" CALIPER TO REMAIN AND PROTECT IID. DRAKE ELM [4" CALIPER TO REMAIN AND PROTECT IID. DRAKE ELM [4" CALIPER TO REMAIN AND PROTECT IID. DRAKE ELM [4" CALIPER TO REMAIN AND PROTECT IID. DRAKE ELM [4" CALIPER TO REMAIN AND PROTECT IID. DRAKE ELM [4" CALIPER TO REMAIN AND PROTECT IID. DRAKE ELM [4" CALIPER TO REMAIN AND PROTECT	III. LIVE OAK 12" CALIPER	TO REMAIN AND PROTECT
HS, LIVE OAK 12' CALIPER TO REMAIN AND PROTECT HS, LIVE OAK 12' CALIPER TO REMAIN AND PROTECT HS, DRAKE ELM 8' CALIPER TO REMAIN AND PROTECT 12), DRAKE ELM 8' CALIPER TO REMAIN AND PROTECT 12), DRAKE ELM 8' CALIPER TO REMAIN AND PROTECT 12), DRAKE ELM 8' CALIPER TO REMAIN AND PROTECT 12), DRAKE ELM 8' CALIPER TO REMAIN AND PROTECT 12), DRAKE ELM 8' CALIPER TO REMAIN AND PROTECT 12, DRAKE ELM 8' CALIPER TO REMAIN AND PROTECT 12, DRAKE ELM 8' CALIPER TO REMAIN AND PROTECT 13), DRAKE ELM 8' CALIPER TO REMAIN AND PROTECT 13), DRAKE ELM 8' CALIPER TO BE REMOVED 13), BALD CYPRESS7' CALIPER TO BE REMOVED 14), BALD CYPRESS7' CALIPER TO BE REMOVED 15), BALD CYPRESS7' CALIPER TO BE REMOVED 14),	113. LIVE OAK 12" CALIPER	
117. DRAKE ELM 8' CALIPER TO REMAIN AND PROTECT 118. DRAKE ELM 8' CALIPER TO REMAIN AND PROTECT 120. DRAKE ELM 8' CALIPER TO REMAIN AND PROTECT 121. DRAKE ELM 8' CALIPER TO REMAIN AND PROTECT 122. DRAKE ELM 8' CALIPER TO REMAIN AND PROTECT 124. DRAKE ELM 8' CALIPER TO REMAIN AND PROTECT 126. DRAKE ELM 8' CALIPER TO REMAIN AND PROTECT 127. DRAKE ELM 8' CALIPER TO REMAIN AND PROTECT 128. DRAKE ELM 8' CALIPER TO REMAIN AND PROTECT 129. DRAKE ELM 8' CALIPER TO REMAIN AND PROTECT 130. DRAKE ELM 8' CALIPER TO REMAIN AND PROTECT 130. DRAKE ELM 8' CALIPER TO REMAIN AND PROTECT 132. BALD CYPRESS7' CALIPER TO BE REMOVED 133. BALD CYPRESS7' CALIPER TO BE REMOVED 134. BALD CYPRESS7' CALIPER TO BE REMOVED 135. BALD CYPRESS7' CALIPER TO BE REMOVED 136. BALD CYPRESS7' CALIPER TO BE REMOVED 137. BALD CYPRESS7' CALIPER TO BE REMOVED 138. BALD CYPRESS7' CALIPER TO BE REMOVED 139. BALD CYPRESS7' CALIPER		
IHD, DRAKE ELM 8" CALIPER TO REMAIN AND PROTECT 120. DRAKE ELM 8" CALIPER TO REMAIN AND PROTECT 121. DRAKE ELM 8" CALIPER TO REMAIN AND PROTECT 122. DRAKE ELM 8" CALIPER TO REMAIN AND PROTECT 124. DRAKE ELM 8" CALIPER TO REMAIN AND PROTECT 125. DRAKE ELM 8" CALIPER TO REMAIN AND PROTECT 126. DRAKE ELM 8" CALIPER TO REMAIN AND PROTECT 127. DRAKE ELM 8" CALIPER TO REMAIN AND PROTECT 130. DRAKE ELM 8" CALIPER TO REMAIN AND PROTECT 131. DRAKE ELM 8" CALIPER TO REMAIN AND PROTECT 132. BALD CYPRESST" CALIPER TO REMAIN AND PROTECT 133. BALD CYPRESST" CALIPER TO BE REMOVED 134. BALD CYPRESST" CALIPER TO BE REMOVED 135. BALD CYPRESST" CALIPER TO BE REMOVED 136. BALD CYPRESST" CALIPER TO BE REMOVED 137. BALD CYPRESST" CALIPER TO BE REMOVED 138. BALD CYPRESST" CALIPER TO BE REMOVED 141. BALD CYPRESST" CALIPER	117. DRAKE ELM 8" CALIPER	
 12). DRAKE ELM 8^I CALIPER TO REMAIN AND PROTECT 12). DRAKE ELM 8^I CALIPER TO REMAIN AND PROTECT 12). DRAKE ELM 8^I CALIPER TO REMAIN AND PROTECT 12). DRAKE ELM 8^I CALIPER TO REMAIN AND PROTECT 12). DRAKE ELM 8^I CALIPER TO REMAIN AND PROTECT 12). DRAKE ELM 8^I CALIPER TO REMAIN AND PROTECT 13). DRAKE ELM 8^I CALIPER TO REMAIN AND PROTECT 13). DRAKE ELM 8^I CALIPER TO REMAIN AND PROTECT 13). DRAKE ELM 8^I CALIPER TO REMAIN AND PROTECT 13). DRAKE ELM 8^I CALIPER TO REMAIN AND PROTECT 13). DRAKE ELM 8^I CALIPER TO REMAIN AND PROTECT 13). DRAKE ELM 8^I CALIPER TO BE REMOVED 13). DRAKE ELM 8^I CALIPER TO BE REMOVED 13). DRAKE DYTRESS7^I CALIPER TO BE REMOVED 13). DRAKE DYTRESS7^I CALIPER TO BE REMOVED 13). DRAKE DYTRESS7^I CALIPER TO BE REMOVED 14). DALD CYTRESS7^I CALIPER TO BE REMOVED 15). DALD CYTRESS7^I CALIPER TO BE REMOVED 14). DALD CYTRESS7^I CALIPER TO REMAIN AND PROTECT 15). CEDAR ELM 4^I CALIPER TO REMAIN AND PROTECT 16). CEDAR ELM 4^I CALIPER TO REMAIN AND PROTECT 16). CEDAR ELM 4^I CALIPER TO REMAIN AND PROTECT 16). CEDAR ELM 4^I CALIPER TO REMAIN AND PROTECT 16). CEDAR ELM 4^I CALIPER TO REMAIN AND PROTECT 16). CEDAR ELM 4^I CALIPER TO REMAIN AND PROTECT 16. CEDAR ELM 4^I CALIPER TO REMAIN AND PROTECT 16. CEDAR ELM 4^I CALIPER TO REMAIN AND PROTECT 16. CEDAR ELM 4^I CALIPER TO REMAIN AND PROTECT 16. CEDAR ELM 4^I CALIPER TO REMA		
123. DRAKE ELM & CALIPER TO REMAIN AND PROTECT 124. DRAKE ELM & CALIPER TO REMAIN AND PROTECT 126. DRAKE ELM & CALIPER TO REMAIN AND PROTECT 127. DRAKE ELM & CALIPER TO REMAIN AND PROTECT 128. DRAKE ELM & CALIPER TO REMAIN AND PROTECT 129. DRAKE ELM & CALIPER TO REMAIN AND PROTECT 130. DRAKE ELM & CALIPER TO REMAIN AND PROTECT 131. DRAKE ELM & CALIPER TO REMAIN AND PROTECT 132. BALD CYRRES57 CALIPER TO BE REMOVED 133. BALD CYRRES57 CALIPER TO BE REMOVED 134. BALD CYRRES57 CALIPER TO BE REMOVED 135. BALD CYRRES57 CALIPER TO BE REMOVED 136. BALD CYRRES57 CALIPER TO BE REMOVED 137. BALD CYRRES57 CALIPER TO BE REMOVED 138. BALD CYRRES57 CALIPER TO BE REMOVED 139. BALD CYRRES57 CALIPER TO BE REMOVED 139. BALD CYRRES57 CALIPER TO BE REMOVED 139. BALD CYRRES57 CALIPER TO BE REMOVED 140. BALD CYRRES57 CALIPER TO BE REMOVED 141. BALD CYRRES57 CALIPER TO BE REMOVED 142. BALD CYRRES57 CALIPER TO BE REMOVED 143. BALD CYRRES57 CALIPER TO BE REMOVED 144. BALD CYRRES57 CALIPER TO BE REMOVED 145. BALD CYRRES57 CALIPER TO BE REMOVED 146. CEDAR ELM 44 CALIPER TO REMAIN AND PROTECT 147. CEDAR ELM 44 CALIPER TO REMAIN AND PROTECT 146. CEDAR ELM 44 CALIPER TO REMAIN AND PROTECT 147. CEDAR ELM 44 CALIPER TO REMAIN AND PROTECT 148. CEDAR ELM 44 CALIPER TO REMAIN AND PROTECT 150. CEDAR ELM 44 CALIPER TO REMAIN AND PROTECT 154. CEDAR ELM 44 CALIPER TO REMAIN AND PROTECT 154. CEDAR ELM 44 CALIPER TO REMAIN AND PROTECT 155. CEDAR ELM 44 CALIPER TO REMAIN AND PROTECT 154. CEDAR ELM 44 CALIPER TO REMAIN AND PROTECT 155. CEDAR ELM 44 CALIPER TO REMAIN AND PROTECT 156. CEDAR		
 124. DRAKE ELM 8¹ CALIPER TO REMAIN AND PROTECT 125. DRAKE ELM 8¹ CALIPER TO REMAIN AND PROTECT 126. DRAKE ELM 8¹ CALIPER TO REMAIN AND PROTECT 127. DRAKE ELM 8¹ CALIPER TO REMAIN AND PROTECT 130. DRAKE ELM 8¹ CALIPER TO REMAIN AND PROTECT 131. DRAKE ELM 8¹ CALIPER TO REMAIN AND PROTECT 132. DRAKE ELM 8¹ CALIPER TO BE REMOVED 133. BALD CYRRESS7¹ CALIPER TO BE REMOVED 134. BALD CYRRESS7¹ CALIPER TO BE REMOVED 135. BALD CYRRESS7¹ CALIPER TO BE REMOVED 136. BALD CYRRESS7¹ CALIPER TO BE REMOVED 137. BALD CYRRESS7¹ CALIPER TO BE REMOVED 138. BALD CYRRESS7¹ CALIPER TO BE REMOVED 139. BALD CYRRESS7¹ CALIPER TO BE REMOVED 141. BALD CYRRESS7¹ CALIPER TO BE REMOVED 142. BALD CYRRESS7¹ CALIPER TO BE REMOVED 144. BALD CYRRESS7¹ CALIPER TO BE REMOVED 145. BALD CYRRESS7¹ CALIPER TO BE REMOVED 146. CEDAR ELM 4¹ CALIPER TO BE REMOVED 147. CEDAR ELM 4¹ CALIPER TO BE REMOVED 148. BALD CYRRESS7¹ CALIPER TO BE REMOVED 149. BALD CYRRESS7¹ CALIPER TO BE REMOVED 144. BALD CYRRESS7¹ CALIPER TO BE REMOVED 145. BALD CYRRESS7¹ CALIPER TO REMAIN AND PROTECT 146. CEDAR ELM 4¹ CALIPER TO REMAIN AND PROTECT 147. CEDAR ELM 4¹ CALIPER TO REMAIN AND PROTECT 148. CEDAR ELM 4¹ CALIPER TO REMAIN AND PROTECT 150. CEDAR ELM 4¹ CALIPER TO REMAIN AND PROTECT 151. CEDAR ELM 4¹ CALIPER TO REMAIN AND PROTECT 152. CEDAR ELM 4¹ CALIPER TO REMAIN AND PROTECT 154. CEDAR ELM 4¹ CALIPER TO REMAIN AND PROTECT 155. CEDAR ELM 4¹ CALIPER TO REMAIN AND PROTECT 156. CEDAR ELM 4¹ CALIPER TO REMAIN AND PROTECT 157. CEDAR ELM 4¹ CALIPER TO REMAIN AND PROTECT 156. CEDAR ELM 4¹ CALIPER TO REMAIN AND PROTECT 156. CEDAR ELM 4¹ CALIPER TO REMAIN AND PROTECT 156. CEDAR ELM 4¹		
127. DRAKE ELM 8 ⁶ CALIPER TO REMAIN AND PROTECT 128. DRAKE ELM 8 ⁶ CALIPER TO REMAIN AND PROTECT 130. DRAKE ELM 8 ⁶ CALIPER TO REMAIN AND PROTECT 131. DRAKE ELM 8 ⁶ CALIPER TO REMAIN AND PROTECT 132. BALD CYPRESS7 ⁷ CALIPER TO BE REMOVED 134. BALD CYPRESS7 ⁷ CALIPER TO BE REMOVED 135. BALD CYPRESS7 ⁷ CALIPER TO BE REMOVED 136. BALD CYPRESS7 ⁷ CALIPER TO BE REMOVED 137. BALD CYPRESS7 ⁷ CALIPER TO BE REMOVED 138. BALD CYPRESS7 ⁷ CALIPER TO BE REMOVED 139. BALD CYPRESS7 ⁷ CALIPER TO BE REMOVED 139. BALD CYPRESS7 ⁷ CALIPER TO BE REMOVED 140. BALD CYPRESS7 ⁷ CALIPER TO BE REMOVED 141. BALD CYPRESS7 ⁷ CALIPER TO BE REMOVED 142. BALD CYPRESS7 ⁷ CALIPER TO BE REMOVED 143. BALD CYPRESS7 ⁷ CALIPER TO BE REMOVED 144. CEDAR ELM 4 ⁴ CALIPER TO REMAIN AND PROTECT 146. CEDAR ELM 4 ⁴ CALIPER TO REMAIN AND PROTECT 150. CEDAR ELM 4 ⁴ CALIPER TO REMAIN AND PROTECT 151. CEDAR ELM 4 ⁴ CALIPER TO REMAIN AND PROTECT 152. CEDAR ELM 4 ⁴ CALIPER TO REMAIN AND PROTECT 153. CEDAR ELM 4 ⁴ CALIPER TO REMAIN AND PROTECT 154. CEDAR ELM 4 ⁴ CALIPER TO REMAIN AND PROTECT 155. CEDAR ELM 4 ⁴ CALIPER TO REMAIN AND PROTECT 156. CEDAR ELM 4 ⁴ CALIPER TO REMAIN AND PROTECT 156. CEDAR ELM 4 ⁴ CALIPER TO REMAIN AND PROTECT 156. CEDAR ELM 4 ⁴ CALIPER TO REMAIN AND PROTECT 156. CEDAR ELM 4 ⁴ CALIPER TO REMAIN AND PROTECT 156. CEDAR ELM 4 ⁴ CALIPER TO REMAIN AND PROTECT 156. CEDAR ELM 4 ⁴ CALIPER TO REMAIN AND PROTECT 156. CEDAR ELM 4 ⁴ CALIPER TO REMAIN AND PROTECT 156. CEDAR ELM 4 ⁴ CALIPER TO REMAIN AND PROTECT 156. CEDAR ELM 4 ⁴ CALIPER TO REMAIN AND PROTECT 156. CEDAR ELM 4 ⁴ CALIPER TO REMAIN AND PROTECT 156. CEDAR ELM 4 ⁴ CALIPER TO REMAIN AND PROTECT 156. CEDAR ELM 4 ⁴ CALIPER TO REMAIN AND PROTECT 156. CEDAR ELM 4 ⁴ CALIPER TO REMAIN AND PROTECT 157. CEDAR ELM 4 ⁴ CALIPER TO REMAIN AND PROTECT		
129. DRAKE ELM 8' CALIPER TO REMAIN AND PROTECT 130. DRAKE ELM 8' CALIPER TO REMAIN AND PROTECT 132. BALD CYPRESS7' CALIPER TO BE REMOVED 134. BALD CYPRESS7' CALIPER TO BE REMOVED 135. BALD CYPRESS7' CALIPER TO BE REMOVED 136. BALD CYPRESS7' CALIPER TO BE REMOVED 137. BALD CYPRESS7' CALIPER TO BE REMOVED 140. BALD CYPRESS7' CALIPER TO BE REMOVED 141. BALD CYPRESS7' CALIPER TO BE REMOVED 142. BALD CYPRESS7' CALIPER TO BE REMOVED 143. BALD CYPRESS7' CALIPER TO BE REMOVED 144. BALD CYPRESS7' CALIPER TO BE REMOVED 145. BALD CYPRESS7' CALIPER TO BE REMOVED 146. CADER ELM 4' CALIPER TO REMAIN AND PROTECT 147. <t< td=""><td></td><td></td></t<>		
 BO, DRAKE ELM 8¹ CALIPER TO REMAIN AND PROTECT BALD CYRESS57¹ CALIPER TO BE REMOVED BALD CYRESS57¹ CALIPER TO RE REMOVED BALD CYRESS57¹ CALIPER TO REMAIN AND PROTECT BALD CYRESS57¹ CALIPER TO REMAIN AND PROTECT CEDAR ELM 4¹ CALI		
 BALD CYRESST" CALIPER TO BE REMOVED BALD CYRESST" CALIPER TO REMAIN AND PROTECT CEDAR ELM CALIPER TO REMAIN AND PROTECT GEDAR ELM CALIPER TO REMAIN AND PROTECT GEDAR ELM CALIPER TO REMAIN AND PROTECT CEDAR ELM CALIPER TO		
135.BALD CYPEESST"CALIPERTOTOEREMOVED136.BALD CYPRESST"CALIPERTOBE REMOVED137.BALD CYPRESST"CALIPERTOBE REMOVED140.BALD CYPRESST"CALIPERTOBE REMOVED141.BALD CYPRESST"CALIPERTOBE REMOVED142.BALD CYPRESST"CALIPERTOBE REMOVED143.BALD CYPRESST"CALIPERTOBE REMOVED144.BALD CYPRESST"CALIPERTOBE REMOVED145.BALD CYPRESST"CALIPERTOREMOVED146.CEDAR ELM4"CALIPERTOREMAIN AND PROTECT147.CEDAR ELM4"CALIPERTOREMAIN AND PROTECT150.CEDAR ELM4"CALIPERTOREMAIN AND PROTECT151.CEDAR ELM4"CALIPERTOREMAIN AND PROTECT152.CEDAR ELM4"CALIPERTOREMAIN AND PROTECT154.CEDAR ELM4"CALIPERTOREMAIN AND PROTECT155.CEDAR ELM4"CALIPERTOREMAIN AND PROTECT156.CEDAR ELM4"CALIPER<		
136.BALD CYPRESST"CALIPERTO BE REMOVED137.BALD CYPRESST"CALIPERTO BE REMOVED134.BALD CYPRESST"CALIPERTO BE REMOVED141.BALD CYPRESST"CALIPERTO BE REMOVED142.BALD CYPRESST"CALIPERTO BE REMOVED143.BALD CYPRESST"CALIPERTO BE REMOVED144.BALD CYPRESST"CALIPERTO BE REMOVED145.BALD CYPRESST"CALIPERTO BE REMOVED146.CEDAR ELM4"CALIPERTO REMAIN AND PROTECT147.CEDAR ELM4"CALIPERTO REMAIN AND PROTECT148.CEDAR ELM4"CALIPERTO REMAIN AND PROTECT150.CEDAR ELM4"CALIPERTO REMAIN AND PROTECT151.CEDAR ELM4"CALIPERTO REMAIN AND PROTECT152.CEDAR ELM4"CALIPERTO REMAIN AND PROTECT154.CEDAR ELM4"CALIPERTO REMAIN AND PROTECT155.CEDAR ELM4"CALIPERTO REMAIN AND PROTECT156.CEDAR ELM4"CALIPERTO REMAIN AND PROTECT156. <td>134. BALD CYPRESS7" CALIPER</td> <td>TO BE REMOVED</td>	134. BALD CYPRESS7" CALIPER	TO BE REMOVED
136. BALD CYREESS7" CALIPER TO BE REMOVED 139. BALD CYREESS7" CALIPER TO BE REMOVED 141. BALD CYREESS7" CALIPER TO BE REMOVED 142. BALD CYREESS7" CALIPER TO BE REMOVED 143. BALD CYREESS7" CALIPER TO BE REMOVED 144. BALD CYREESS7" CALIPER TO BE REMOVED 145. BALD CYREESS7" CALIPER TO BE REMOVED 146. CEDAR ELM 4" CALIPER TO REMAIN AND PROTECT 147. CEDAR ELM 4" CALIPER TO REMAIN AND PROTECT 150. CEDAR ELM 4" CALIPER TO REMAIN AND PROTECT 151. CEDAR ELM 4" CALIPER TO REMAIN AND PROTECT 152. CEDAR ELM 4" CALIPER TO REMAIN AND PROTECT 153. CEDAR ELM 4" CALIPER TO REMAIN AND PROTECT 154. CEDAR ELM 4" CALIPER TO REMAIN AND PROTECT 155. CEDAR ELM 4" CALIPER TO REMAIN AND PROTECT 156. CEDAR ELM 4" CALIPER TO REMAIN AND PROTECT 156. CEDAR ELM 4" CALIPER TO REMAIN AND PROTECT 156. CEDAR ELM 4" CALIPER TO REMAIN AND PROTECT 156. CEDAR ELM 4" CALIPER TO REMAIN AND PROTECT 156. CEDAR ELM 4" C	136. BALD CYPRESS7" CALIPER	TO BE REMOVED
 IAO, BALD CYPRES57" GALIPER TO BE REMOVED IAI, BALD CYPRES57" GALIPER TO REMAIN AND PROTECT IAF, CEDAR ELM CALIPER CEDAR ELM CALIPER CREMAIN AND PROTECT CEDAR ELM CALIP	138. BALD CYPRESS7" CALIPER	
142.BALD CYPRES57"CALIPERTOBE REMOVED143.BALD CYPRES57"CALIPERTOBE REMOVED144.BALD CYPRES57"CALIPERTOBE REMOVED145.CEDAR ELM4"CALIPERTOREMAIN AND PROTECT146.CEDAR ELM4"CALIPERTOREMAIN AND PROTECT147.CEDAR ELM4"CALIPERTOREMAIN AND PROTECT150.CEDAR ELM4"CALIPERTOREMAIN AND PROTECT151.CEDAR ELM4"CALIPERTOREMAIN AND PROTECT152.CEDAR ELM4"CALIPERTOREMAIN AND PROTECT153.CEDAR ELM4"CALIPERTOREMAIN AND PROTECT154.CEDAR ELM4"CALIPERTOREMAIN AND PROTECT155.CEDAR ELM4"CALIPERTOREMAIN AND PROTECT156.CEDAR ELM4"CALIPERTOREMAIN A	140. BALD CYPRESS7" CALIPER	TO BE REMOVED
IA4.BALD CYPRES57"CALIPERTOBE REMOVEDIA5.BALD CYPRES57"CALIPERTOREMAIN AND PROTECTIA7.CEDAR ELM4"CALIPERTOREMAIN AND PROTECTIA7.CEDAR ELM4"CALIPERTOREMAIN AND PROTECTIA6.CEDAR ELM4"CALIPERTOREMAIN AND PROTECTI50.CEDAR ELM4"CALIPERTOREMAIN AND PROTECTI51.CEDAR ELM4"CALIPERTOREMAIN AND PROTECTI52.CEDAR ELM4"CALIPERTOREMAIN AND PROTECTI53.CEDAR ELM4"CALIPERTOREMAIN AND PROTECTI56.CEDAR ELM4"CALIPERTOREMAIN AND PROTECTI56.CEDAR ELM4"CALIPERTOREMAIN AND PROTECTI56.CEDAR ELM4"CALIPERTOREMAIN AND PROTECTI56.CEDAR ELM4"CALIPERTOREMAIN AND PROTECTI60.CEDAR ELM4"CALIPERTOREMAIN AND PROTECTI61.CEDAR ELM4"CALIPERTOREMAIN AND PROTECTI62.CEDAR ELM4"CALIPERTOREMAIN AND PROTECTI64.CEDAR ELM4"CALIPERTOREMAIN AND PROTECTI65.CEDAR ELM4"CALIPERTOREMAIN AND PROTECTI66.CEDAR ELM4"CALIPERTOREMAIN AND PROTECTI66.CEDAR ELM4"CALIPER<	142. BALD CYPRESS7" CALIPER	TO BE REMOVED
I47. CEDAR ELM4" CALIPERTOREMAIN ANDPROTECTI48. CEDAR ELM4" CALIPERTOREMAIN ANDPROTECTI50. CEDAR ELM4" CALIPERTOREMAIN ANDPROTECTI51. CEDAR ELM4" CALIPERTOREMAIN ANDPROTECTI52. CEDAR ELM4" CALIPERTOREMAIN ANDPROTECTI53. CEDAR ELM4" CALIPERTOREMAIN ANDPROTECTI54. CEDAR ELM4" CALIPERTOREMAIN ANDPROTECTI55. CEDAR ELM4" CALIPERTOREMAIN ANDPROTECTI56. CEDAR ELM4" CALIPERTOREMAIN ANDPROTECTI57. CEDAR ELM4" CALIPERTOREMAIN ANDPROTECTI56. CEDAR ELM4" CALIPERTOREMAIN ANDPROTECTI60. CEDAR ELM4" CALIPERTOREMAIN ANDPROTECTI62. CEDAR ELM4" CALIPERTOREMAIN ANDPROTECTI63. CEDAR ELM4" CALIPERTOREMAIN ANDPROTECTI64. CEDAR ELM4" CALIPERTOREMAIN ANDPROTECTI65. CEDAR ELM4" CALIPERTOREMAIN ANDPROTECTI66. CEDAR ELM4" CALIPERTOREMAIN ANDPROTECTI66. CEDAR ELM4" CALIPERTOREMAIN ANDPROTECTI70. CEDAR ELM4" CALIPERTOREMAIN ANDPROTECTI71. CEDAR ELM4" CALIPERTOREMAIN ANDPROTECTI72. CEDAR ELM4" CALIPERTOREMAIN ANDPROTECT<	144. BALD CYPRESS7" CALIPER	TO BE REMOVED
144. CEDAR ELM4" CALIPERTO REMAIN AND PROTECT150. CEDAR ELM4" CALIPERTO REMAIN AND PROTECT151. CEDAR ELM4" CALIPERTO REMAIN AND PROTECT152. CEDAR ELM4" CALIPERTO REMAIN AND PROTECT154. CEDAR ELM4" CALIPERTO REMAIN AND PROTECT155. CEDAR ELM4" CALIPERTO REMAIN AND PROTECT156. CEDAR ELM4" CALIPERTO REMAIN AND PROTECT157. CEDAR ELM4" CALIPERTO REMAIN AND PROTECT158. LIVE OAK6" CALIPERTO REMAIN AND PROTECT160. CEDAR ELM4" CALIPERTO REMAIN AND PROTECT161. CEDAR ELM4" CALIPERTO REMAIN AND PROTECT162. CEDAR ELM4" CALIPERTO REMAIN AND PROTECT163. CEDAR ELM4" CALIPERTO REMAIN AND PROTECT164. CEDAR ELM4" CALIPERTO REMAIN AND PROTECT165. CEDAR ELM4" CALIPERTO REMAIN AND PROTECT166. CEDAR ELM4" CALIPERTO REMAIN AND PROTECT166. CEDAR ELM4" CALIPERTO REMAIN AND PROTECT166. CEDAR ELM4" CALIPERTO REMAIN AND PROTECT167. CEDAR ELM4" CALIPERTO REMAIN AND PROTECT170. CEDAR ELM4" CALIPERTO REMAIN AND PROTECT171. CEDAR ELM4" CALIPERTO REMAIN AND PROTECT172. CEDAR ELM4" CALIPERTO REMAIN AND PROTECT173. CEDAR ELM4" CALIPERTO REMAIN AND PROTECT174. LIVE OAK6" CALIPERTO REMAIN AND PROTECT175. LIVE OAK6" CALIPERTO REMAIN AND PROTECT176. LIV		
ISI. CEDAR ELM4" CALIPERTO REMAIN AND PROTECTIS2. CEDAR ELM4" CALIPERTO REMAIN AND PROTECTIS3. CEDAR ELM4" CALIPERTO REMAIN AND PROTECTIS4. CEDAR ELM4" CALIPERTO REMAIN AND PROTECTIS5. CEDAR ELM4" CALIPERTO REMAIN AND PROTECTIS6. LIVE OAK6" CALIPERTO REMAIN AND PROTECTIS7. CEDAR ELM4" CALIPERTO REMAIN AND PROTECTIS6. LIVE OAK6" CALIPERTO REMAIN AND PROTECTIG0. CEDAR ELM4" CALIPERTO REMAIN AND PROTECTIG2. CEDAR ELM4" CALIPERTO REMAIN AND PROTECTIG3. CEDAR ELM4" CALIPERTO REMAIN AND PROTECTIG4. CEDAR ELM4" CALIPERTO REMAIN AND PROTECTIG5. CEDAR ELM4" CALIPERTO REMAIN AND PROTECTIG6. CEDAR ELM4" CALIPERTO REMAIN AND PROTECTIG7. CEDAR ELM4" CALIPERTO REMAIN AND PROTECTIG6. CEDAR ELM4" CALIPERTO REMAIN AND PROTECTIG7. CEDAR ELM4" CALIPERTO REMAIN AND PROTECTIG6. CE		
IS3. CEDAR ELM4" CALIPERTO REMAIN AND PROTECTIS4. CEDAR ELM4" CALIPERTO REMAIN AND PROTECTIS5. CEDAR ELM4" CALIPERTO REMAIN AND PROTECTIS6. LIVE OAK6" CALIPERTO REMAIN AND PROTECTIS6. LIVE OAK6" CALIPERTO REMAIN AND PROTECTIS6. LIVE OAK4" CALIPERTO REMAIN AND PROTECTIG0. CEDAR ELM4" CALIPERTO REMAIN AND PROTECTIG2. CEDAR ELM4" CALIPERTO REMAIN AND PROTECTIG3. CEDAR ELM4" CALIPERTO REMAIN AND PROTECTIG4. CEDAR ELM4" CALIPERTO REMAIN AND PROTECTIG5. CEDAR ELM4" CALIPERTO REMAIN AND PROTECTIG6. CEDAR ELM4" CALIPERTO REMAIN AND PROTECTIG7. CEDAR ELM4" CALIPERTO REMAIN AND PROTECTIT0. CEDAR ELM4" CALIPERTO REMAIN AND PROTECTIT1. CEDAR ELM4" CALIPERTO REMAIN AND PROTECTIT2. CEDAR ELM4" CALIPERTO REMAIN AND PROTECTIT3. CEDAR ELM4" CALIPERTO REMAIN AND PROTECTIT4. LIVE OAK6" CALIPERTO REMAIN AND PROTECTIT5. LIVE OAK6" CALIPERTO REMAIN AND PROTECTIT6. LIVE OAK		
I55. CEDAR ELM4"CALIPERTOREMAIN ANDPROTECTI56. CEDAR ELM4"CALIPERTOREMAIN ANDPROTECTI57. CEDAR ELM4"CALIPERTOREMAIN ANDPROTECTI59. CEDAR ELM4"CALIPERTOREMAIN ANDPROTECTI60. CEDAR ELM4"CALIPERTOREMAIN ANDPROTECTI61. CEDAR ELM4"CALIPERTOREMAIN ANDPROTECTI62. CEDAR ELM4"CALIPERTOREMAIN ANDPROTECTI64. CEDAR ELM4"CALIPERTOREMAIN ANDPROTECTI65. CEDAR ELM4"CALIPERTOREMAIN ANDPROTECTI66. CEDAR ELM4"CALIPERTOREMAIN ANDPROTECTI66. CEDAR ELM4"CALIPERTOREMAIN ANDPROTECTI70. CEDAR ELM4"CALIPERTOREMAIN ANDPROTECTI71. CEDAR ELM4"CALIPERTOREMAIN ANDPROTECTI72. CEDAR ELM4"CALIPERTOREMAIN ANDPROTECTI72. CEDAR ELM4"CALIPERTOREMAIN ANDPROTECTI72. CEDAR ELM4"CALIPERTOREMAIN ANDPROTECTI73. CEDAR ELM4"CALIPERTOREMAIN ANDPROTECTI74. LIVE OAK6"CALIPERTOREMAIN ANDPROTECTI75. LIVE OAK6"CALIPERTOREMAIN ANDPROTECTI76. LIVE OAK6"CALI		
157. CEDAR ELM4" CALIPERTO REMAIN AND PROTECT158. CEDAR ELM4" CALIPERTO REMAIN AND PROTECT160. CEDAR ELM4" CALIPERTO REMAIN AND PROTECT161. CEDAR ELM4" CALIPERTO REMAIN AND PROTECT162. CEDAR ELM4" CALIPERTO REMAIN AND PROTECT163. CEDAR ELM4" CALIPERTO REMAIN AND PROTECT164. CEDAR ELM4" CALIPERTO REMAIN AND PROTECT165. CEDAR ELM4" CALIPERTO REMAIN AND PROTECT166. CEDAR ELM4" CALIPERTO REMAIN AND PROTECT167. CEDAR ELM4" CALIPERTO REMAIN AND PROTECT168. CEDAR ELM4" CALIPERTO REMAIN AND PROTECT170. CEDAR ELM4" CALIPERTO REMAIN AND PROTECT171. CEDAR ELM4" CALIPERTO REMAIN AND PROTECT172. CEDAR ELM4" CALIPERTO REMAIN AND PROTECT173. CEDAR ELM4" CALIPERTO REMAIN AND PROTECT174. LIVE OAK6" CALIPERTO REMAIN AND PROTECT175. LIVE OAK6" CALIPERTO REMAIN AND PROTECT176. LIVE OAK6" CALIPERTO REMAIN AND PROTECT177. LIVE OAK6" CALIPERTO REMAIN AND PROTECT178. LIVE OAK6" CALIPERTO REMAIN AND PROTECT179. LIVE OAK6" CALIPERTO REMAIN AND PROTECT170. LIVE OAK6" CALIPERTO REMAIN AND PROTECT171. LIVE OAK6" CALIPERTO REMAIN AND PROTECT173. LIVE OAK6" CALIPERTO REMAIN AND PROTECT174. LIVE OAK6" CALIPERTO REMAIN AND PROTECT175. LIVE OAK </td <td></td> <td></td>		
159. CEDAR ELM4" CALIPERTO REMAIN AND PROTECT160. CEDAR ELM4" CALIPERTO REMAIN AND PROTECT161. CEDAR ELM4" CALIPERTO REMAIN AND PROTECT162. CEDAR ELM4" CALIPERTO REMAIN AND PROTECT163. CEDAR ELM4" CALIPERTO REMAIN AND PROTECT164. CEDAR ELM4" CALIPERTO REMAIN AND PROTECT165. CEDAR ELM4" CALIPERTO REMAIN AND PROTECT166. CEDAR ELM4" CALIPERTO REMAIN AND PROTECT166. CEDAR ELM4" CALIPERTO REMAIN AND PROTECT167. CEDAR ELM4" CALIPERTO REMAIN AND PROTECT170. CEDAR ELM4" CALIPERTO REMAIN AND PROTECT171. CEDAR ELM4" CALIPERTO REMAIN AND PROTECT172. CEDAR ELM4" CALIPERTO REMAIN AND PROTECT173. CEDAR ELM4" CALIPERTO REMAIN AND PROTECT174. LIVE OAK6" CALIPERTO REMAIN AND PROTECT175. LIVE OAK6" CALIPERTO REMAIN AND PROTECT176. LIVE OAK6" CALIPERTO REMAIN AND PROTECT177. LIVE OAK6" CALIPERTO REMAIN AND PROTECT178. LIVE OAK6" CALIPERTO REMAIN AND PROTECT179. LIVE OAK6" CALIPERTO REMAIN AND PROTECT180. LIVE OAK6" CALIPERTO REMAIN AND PROTECT181. LIVE OAK6" CALIPERTO REMAIN AND PROTECT183. LIVE OAK6" CALIPERTO REMAIN AND PROTECT184. LIVE OAK6" CALIPERTO REMAIN AND PROTECT185. LIVE OAK6" CALIPERTO REMAIN AND PROTECT186. LIVE OAK <td>157. CEDAR ELM 4" CALIPER</td> <td>TO REMAIN AND PROTECT</td>	157. CEDAR ELM 4" CALIPER	TO REMAIN AND PROTECT
IGI.CEDARELM4"CALIPERTOREMAINANDPROTECTIG2.CEDARELM4"CALIPERTOREMAINANDPROTECTIG4.CEDARELM4"CALIPERTOREMAINANDPROTECTIG5.CEDARELM4"CALIPERTOREMAINANDPROTECTIG6.CEDARELM4"CALIPERTOREMAINANDPROTECTIG6.CEDARELM4"CALIPERTOREMAINANDPROTECTIG7.CEDARELM4"CALIPERTOREMAINANDPROTECTIG8.CEDARELM4"CALIPERTOREMAINANDPROTECTI70.CEDARELM4"CALIPERTOREMAINANDPROTECTI71.CEDARELM4"CALIPERTOREMAINANDPROTECTI72.CEDARELM4"CALIPERTOREMAINANDPROTECTI73.CEDARELM4"CALIPERTOREMAINANDPROTECTI74.LIVEOAK6"CALIPERTOREMAINANDPROTECTI75.LIVEOAK6"CALIPERTOREMAINANDPROTECTI76.LIVEOAK6"CALIPERTOREMAINANDPROTECTI77.LIVEOAK6"CALIPERTOREMAINAND <td>159. CEDAR ELM 4" CALIPER</td> <td></td>	159. CEDAR ELM 4" CALIPER	
I63. CEDAR ELM4" CALIPERTO REMAIN AND PROTECTI64. CEDAR ELM4" CALIPERTO REMAIN AND PROTECTI65. CEDAR ELM4" CALIPERTO REMAIN AND PROTECTI66. CEDAR ELM4" CALIPERTO REMAIN AND PROTECTI67. CEDAR ELM4" CALIPERTO REMAIN AND PROTECTI68. CEDAR ELM4" CALIPERTO REMAIN AND PROTECTI69. CEDAR ELM4" CALIPERTO REMAIN AND PROTECTI70. CEDAR ELM4" CALIPERTO REMAIN AND PROTECTI71. CEDAR ELM4" CALIPERTO REMAIN AND PROTECTI72. CEDAR ELM4" CALIPERTO REMAIN AND PROTECTI73. CEDAR ELM4" CALIPERTO REMAIN AND PROTECTI74. LIVE OAK6" CALIPERTO REMAIN AND PROTECTI75. LIVE OAK6" CALIPERTO REMAIN AND PROTECTI76. LIVE OAK6" CALIPERTO REMAIN AND PROTECTI77. LIVE OAK6" CALIPERTO REMAIN AND PROTECTI80. LIVE OAK6" CALIPERTO REMAIN AND PROTECT181. LIVE OAK6" CALIPERTO REMAIN AND PROTECT183. LIVE OAK6" CALIPERTO REMAIN AND PROTECT184. LIVE OAK6" CALIPERTO REMAIN AND PROTECT185. LIVE OAK6" CALIPERTO REMAIN AND PROTECT186. LIVE OAK6" CALIPERTO REMAIN AND PROTECT187. LIVE OAK6" CALIPERTO REMAIN AND PROTECT186. LIVE OAK6" CALIPERTO REMAIN AND PROTECT187. LIVE OAK6" CALIPERTO REMAIN AND PROTECT186. LIVE OAK6" CALIPERTO REMAIN AND PROTECT187. LIVE OAK<	161. CEDAR ELM 4" CALIPER	TO REMAIN AND PROTECT
165. CEDAR ELM4"CALIPERTOREMAIN ANDPROTECT166. CEDAR ELM4"CALIPERTOREMAIN ANDPROTECT167. CEDAR ELM4"CALIPERTOREMAIN ANDPROTECT169. CEDAR ELM4"CALIPERTOREMAIN ANDPROTECT170. CEDAR ELM4"CALIPERTOREMAIN ANDPROTECT171. CEDAR ELM4"CALIPERTOREMAIN ANDPROTECT172. CEDAR ELM4"CALIPERTOREMAIN ANDPROTECT173. CEDAR ELM4"CALIPERTOREMAIN ANDPROTECT174. LIVE OAK6"CALIPERTOREMAIN ANDPROTECT175. LIVE OAK6"CALIPERTOREMAIN ANDPROTECT176. LIVE OAK6"CALIPERTOREMAIN ANDPROTECT176. LIVE OAK6"CALIPERTOREMAIN ANDPROTECT176. LIVE OAK6"CALIPERTOREMAIN ANDPROTECT177. LIVE OAK6"CALIPERTOREMAIN ANDPROTECT180. LIVE OAK6"CALIPERTOREMAIN ANDPROTECT181. LIVE OAK6"CALIPERTOREMAIN ANDPROTECT184. LIVE OAK6"CALIPERTOREMAIN ANDPROTECT185. LIVE OAK6"CALIPERTOREMAIN ANDPROTECT186. LIVE OAK6"CALIPERTOREMAIN ANDPROTECT186. LIVE OAK6"CALIPER<	163. CEDAR ELM 4" CALIPER	TO REMAIN AND PROTECT
I67. CEDAR ELM4" CALIPERTO REMAIN AND PROTECTI68. CEDAR ELM4" CALIPERTO REMAIN AND PROTECTI69. CEDAR ELM4" CALIPERTO REMAIN AND PROTECTI70. CEDAR ELM4" CALIPERTO REMAIN AND PROTECTI71. CEDAR ELM4" CALIPERTO REMAIN AND PROTECTI72. CEDAR ELM4" CALIPERTO REMAIN AND PROTECTI73. CEDAR ELM4" CALIPERTO REMAIN AND PROTECTI74. LIVE OAK6" CALIPERTO REMAIN AND PROTECTI75. LIVE OAK6" CALIPERTO REMAIN AND PROTECTI76. LIVE OAK6" CALIPERTO REMAIN AND PROTECTI77. LIVE OAK6" CALIPERTO REMAIN AND PROTECTI80. LIVE OAK6" CALIPERTO REMAIN AND PROTECTI81. LIVE OAK6" CALIPERTO REMAIN AND PROTECTI82. LIVE OAK6" CALIPERTO REMAIN AND PROTECTI83. LIVE OAK6" CALIPERTO REMAIN AND PROTECTI84. LIVE OAK6" CALIPERTO REMAIN AND PROTECTI85. LIVE OAK6" CALIPERTO REMAIN AND PROTECTI86. LIVE OAK6" CALIPERTO REMAIN AND PROTECTI87. LIVE OAK6" CALIPERTO REMAIN AND PROTECTI88. LIVE OAK6" CALIPERTO REMAIN AND PROTECTI89. LIVE OAK6" CALIPERTO REMAIN AND PROTECTI89. LIVE OAK6" CALIPERTO REMAIN AND PROTECTI89. LIVE OAK6" CALIPERTO REMAIN AND PROTECTI90. LIVE OAK6" CALIPERTO REMAIN AND PROTECTI91. CEDAR ELM6" CALIPERTO REMAIN AND PROTECTI92. CEDAR ELM <td< td=""><td>165. CEDAR ELM 4" CALIPER</td><td>TO REMAIN AND PROTECT</td></td<>	165. CEDAR ELM 4" CALIPER	TO REMAIN AND PROTECT
I69. CEDAR ELM4" CALIPERTOREMAIN ANDPROTECT170. CEDAR ELM4" CALIPERTOREMAIN ANDPROTECT171. CEDAR ELM4" CALIPERTOREMAIN ANDPROTECT172. CEDAR ELM4" CALIPERTOREMAIN ANDPROTECT173. CEDAR ELM4" CALIPERTOREMAIN ANDPROTECT174. LIVE OAK6" CALIPERTOREMAIN ANDPROTECT175. LIVE OAK6" CALIPERTOREMAIN ANDPROTECT176. LIVE OAK6" CALIPERTOREMAIN ANDPROTECT177. LIVE OAK6" CALIPERTOREMAIN ANDPROTECT178. LIVE OAK6" CALIPERTOREMAIN ANDPROTECT180. LIVE OAK6" CALIPERTOREMAIN ANDPROTECT181. LIVE OAK6" CALIPERTOREMAIN ANDPROTECT182. LIVE OAK6" CALIPERTOREMAIN ANDPROTECT184. LIVE OAK6" CALIPERTOREMAIN ANDPROTECT185. LIVE OAK6" CALIPERTOREMAIN ANDPROTECT186. LIVE OAK6" CALIPERTOREMAIN ANDPROTECT187. LIVE OAK6" CALIPERTOREMAIN ANDPROTECT188. LIVE OAK6" CALIPERTOREMAIN ANDPROTECT189. LIVE OAK6" CALIPERTOREMAIN ANDPROTECT190. LIVE OAK6" CALIPERTOREMAIN ANDPROTECT191. CEDAR ELM6" CALIPERTOREMAIN ANDPROTECT192. CED	167. CEDAR ELM 4" CALIPER	TO REMAIN AND PROTECT
171.CEDARELM4"CALIPERTOREMAINANDPROTECT172.CEDARELM4"CALIPERTOREMAINANDPROTECT173.LIVE OAK6"CALIPERTOREMAINANDPROTECT174.LIVE OAK6"CALIPERTOREMAINANDPROTECT175.LIVE OAK6"CALIPERTOREMAINANDPROTECT176.LIVE OAK6"CALIPERTOREMAINANDPROTECT176.LIVE OAK6"CALIPERTOREMAINANDPROTECT176.LIVE OAK6"CALIPERTOREMAINANDPROTECT177.LIVE OAK6"CALIPERTOREMAINANDPROTECT178.LIVE OAK6"CALIPERTOREMAINANDPROTECT180.LIVE OAK6"CALIPERTOREMAINANDPROTECT181.LIVE OAK6"CALIPERTOREMAINANDPROTECT183.LIVE OAK6"CALIPERTOREMAINANDPROTECT184.LIVE OAK6"CALIPERTOREMAINANDPROTECT185.LIVE OAK6"CALIPERTOREMAINANDPROTECT186.LIVE OAK6"CALIPERTOREMAINANDPROTECT187.LIVE OAK6"CALIPERTOREMAINAND<	169. CEDAR ELM 4" CALIPER	TO REMAIN AND PROTECT
173. CEDAR ELM4" CALIPERTOREMAINANDPROTECT174. LIVE OAK6" CALIPERTOREMAINANDPROTECT175. LIVE OAK6" CALIPERTOREMAINANDPROTECT176. LIVE OAK6" CALIPERTOREMAINANDPROTECT177. LIVE OAK6" CALIPERTOREMAINANDPROTECT178. LIVE OAK6" CALIPERTOREMAINANDPROTECT180. LIVE OAK6" CALIPERTOREMAINANDPROTECT181. LIVE OAK6" CALIPERTOREMAINANDPROTECT182. LIVE OAK6" CALIPERTOREMAINANDPROTECT183. LIVE OAK6" CALIPERTOREMAINANDPROTECT184. LIVE OAK6" CALIPERTOREMAINANDPROTECT185. LIVE OAK6" CALIPERTOREMAINANDPROTECT186. LIVE OAK6" CALIPERTOREMAINANDPROTECT187. LIVE OAK6" CALIPERTOREMAINANDPROTECT188. LIVE OAK6" CALIPERTOREMAINANDPROTECT190. LIVE OAK6" CALIPERTOREMAINANDPROTECT191. CEDAR ELM6" CALIPERTOREMAINANDPROTECT192. CEDAR ELM6" CALIPERTOREMAINANDPROTECT193. CEDAR ELM6" CALIPERTOREMAINANDPROTECT194. CEDAR6" CALIPERTOR	171. CEDAR ELM 4" CALIPER	TO REMAIN AND PROTECT
175.LIVE OAK6"CALIPERTOREMAINANDPROTECT176.LIVE OAK6"CALIPERTOREMAINANDPROTECT177.LIVE OAK6"CALIPERTOREMAINANDPROTECT178.LIVE OAK6"CALIPERTOREMAINANDPROTECT180.LIVE OAK6"CALIPERTOREMAINANDPROTECT181.LIVE OAK6"CALIPERTOREMAINANDPROTECT182.LIVE OAK6"CALIPERTOREMAINANDPROTECT183.LIVE OAK6"CALIPERTOREMAINANDPROTECT184.LIVE OAK6"CALIPERTOREMAINANDPROTECT185.LIVE OAK6"CALIPERTOREMAINANDPROTECT186.LIVE OAK6"CALIPERTOREMAINANDPROTECT187.LIVE OAK6"CALIPERTOREMAINANDPROTECT186.LIVE OAK6"CALIPERTOREMAINANDPROTECT189.LIVE OAK6"CALIPERTOREMAINANDPROTECT190.LIVE OAK6"CALIPERTOREMAINANDPROTECT191.CEDARELM6"CALIPERTOREMAINANDPROTECT192.CEDARELM6"CALIPERTOREMAINAND<	173. CEDAR ELM 4" CALIPER	TO REMAIN AND PROTECT
177.LIVE OAK6"CALIPERTOREMAINANDPROTECT178.LIVE OAK6"CALIPERTOREMAINANDPROTECT180.LIVE OAK6"CALIPERTOREMAINANDPROTECT181.LIVE OAK6"CALIPERTOREMAINANDPROTECT182.LIVE OAK6"CALIPERTOREMAINANDPROTECT183.LIVE OAK6"CALIPERTOREMAINANDPROTECT184.LIVE OAK6"CALIPERTOREMAINANDPROTECT185.LIVE OAK6"CALIPERTOREMAINANDPROTECT186.LIVE OAK6"CALIPERTOREMAINANDPROTECT187.LIVE OAK6"CALIPERTOREMAINANDPROTECT189.LIVE OAK6"CALIPERTOREMAINANDPROTECT190.LIVE OAK6"CALIPERTOREMAINANDPROTECT191.CEDARELM6"CALIPERTOREMAINANDPROTECT192.CEDARELM6"CALIPERTOREMAINANDPROTECT193.CEDARELM6"CALIPERTOREMAINANDPROTECT194.CEDARELM6"CALIPERTOREMAINANDPROTECT195.LIVEOAK6"CALIPERTO <t< td=""><td>175. LIVE OAK 6" CALIPER</td><td>TO REMAIN AND PROTECT</td></t<>	175. LIVE OAK 6" CALIPER	TO REMAIN AND PROTECT
179.LIVE OAK6"CALIPERTOREMAINANDPROTECT180.LIVE OAK6"CALIPERTOREMAINANDPROTECT181.LIVE OAK6"CALIPERTOREMAINANDPROTECT182.LIVE OAK6"CALIPERTOREMAINANDPROTECT183.LIVE OAK6"CALIPERTOREMAINANDPROTECT184.LIVE OAK6"CALIPERTOREMAINANDPROTECT185.LIVE OAK6"CALIPERTOREMAINANDPROTECT186.LIVE OAK6"CALIPERTOREMAINANDPROTECT187.LIVE OAK6"CALIPERTOREMAINANDPROTECT189.LIVE OAK6"CALIPERTOREMAINANDPROTECT190.LIVE OAK6"CALIPERTOREMAINANDPROTECT191.CEDAR ELM6"CALIPERTOREMAINANDPROTECT192.CEDAR ELM6"CALIPERTOREMAINANDPROTECT193.CEDARELM6"CALIPERTOREMAINANDPROTECT194.CEDARELM6"CALIPERTOREMAINANDPROTECT195.LIVE OAK6"CALIPERTOREMAINANDPROTECT196.RED OAK6"CALIPERTOREMAINAND	177. LIVE OAK 6" CALIPER	TO REMAIN AND PROTECT
181.LIVE OAK6"CALIPERTOREMAINANDPROTECT182.LIVE OAK6"CALIPERTOREMAINANDPROTECT184.LIVE OAK6"CALIPERTOREMAINANDPROTECT185.LIVE OAK6"CALIPERTOREMAINANDPROTECT186.LIVE OAK6"CALIPERTOREMAINANDPROTECT187.LIVE OAK6"CALIPERTOREMAINANDPROTECT188.LIVE OAK6"CALIPERTOREMAINANDPROTECT189.LIVE OAK6"CALIPERTOREMAINANDPROTECT190.LIVE OAK6"CALIPERTOREMAINANDPROTECT191.CEDARELM6"CALIPERTOREMAINANDPROTECT192.CEDARELM6"CALIPERTOREMAINANDPROTECT193.CEDARELM6"CALIPERTOREMAINANDPROTECT194.CEDARELM6"CALIPERTOREMAINANDPROTECT195.LIVE OAK6"CALIPERTOREMAINANDPROTECT196.RED OAK6"CALIPERTOREMAINANDPROTECT197.RED OAK6"CALIPERTOREMAINANDPROTECT198.RED OAK6"CALIPERTOREMAIN <td>179. LIVE OAK 6" CALIPER</td> <td>TO REMAIN AND PROTECT</td>	179. LIVE OAK 6" CALIPER	TO REMAIN AND PROTECT
183. LIVE OAK6" CALIPERTO REMAIN AND PROTECT184. LIVE OAK6" CALIPERTO REMAIN AND PROTECT185. LIVE OAK6" CALIPERTO REMAIN AND PROTECT186. LIVE OAK6" CALIPERTO REMAIN AND PROTECT187. LIVE OAK6" CALIPERTO REMAIN AND PROTECT188. LIVE OAK6" CALIPERTO REMAIN AND PROTECT189. LIVE OAK6" CALIPERTO REMAIN AND PROTECT190. LIVE OAK6" CALIPERTO REMAIN AND PROTECT191. CEDAR ELM6" CALIPERTO REMAIN AND PROTECT192. CEDAR ELM6" CALIPERTO REMAIN AND PROTECT193. CEDAR ELM6" CALIPERTO REMAIN AND PROTECT194. CEDAR ELM6" CALIPERTO REMAIN AND PROTECT195. LIVE OAK6" CALIPERTO REMAIN AND PROTECT196. RED OAK6" CALIPERTO REMAIN AND PROTECT197. RED OAK6" CALIPERTO REMAIN AND PROTECT198. RED OAK6" CALIPERTO REMAIN AND PROTECT199. RED OAK6" CALIPERTO REMAIN AND PROTECT199. RED OAK6" CALIPERTO REMAIN AND PROTECT200. RED OAK6" CALIPERTO REMAIN AND PROTECT201. RED OAK6" CALIPERTO REMAIN AND PROTECT202. RED OAK6" CALIPERTO REMAIN AND PROTECT203. DRAKE ELM8" CALIPERTO REMAIN AND PROTECT204. DRAKE ELM8" CALIPERTO REMAIN AND PROTECT205. DRAKE ELM8" CALIPERTO REMAIN AND PROTECT206. DRAKE ELM8" CALIPERTO REMAIN AND PROTECT207. DRAKE ELM8" CALI	181. LIVE OAK 6" CALIPER	TO REMAIN AND PROTECT
185. LIVE OAK6" CALIPERTO REMAIN AND PROTECT186. LIVE OAK6" CALIPERTO REMAIN AND PROTECT187. LIVE OAK6" CALIPERTO REMAIN AND PROTECT188. LIVE OAK6" CALIPERTO REMAIN AND PROTECT189. LIVE OAK6" CALIPERTO REMAIN AND PROTECT190. LIVE OAK6" CALIPERTO REMAIN AND PROTECT191. CEDAR ELM6" CALIPERTO REMAIN AND PROTECT192. CEDAR ELM6" CALIPERTO REMAIN AND PROTECT193. CEDAR ELM6" CALIPERTO REMAIN AND PROTECT194. CEDAR ELM6" CALIPERTO REMAIN AND PROTECT195. LIVE OAK6" CALIPERTO REMAIN AND PROTECT196. RED OAK6" CALIPERTO REMAIN AND PROTECT197. RED OAK6" CALIPERTO REMAIN AND PROTECT198. RED OAK6" CALIPERTO REMAIN AND PROTECT199. RED OAK6" CALIPERTO REMAIN AND PROTECT200. RED OAK6" CALIPERTO REMAIN AND PROTECT201. RED OAK6" CALIPERTO REMAIN AND PROTECT202. RED OAK6" CALIPERTO REMAIN AND PROTECT203. DRAKE ELM8" CALIPERTO REMAIN AND PROTECT204. DRAKE ELM8" CALIPERTO REMAIN AND PROTECT205. DRAKE ELM8" CALIPERTO REMAIN AND PROTECT206. DRAKE ELM8" CALIPERTO REMAIN AND PROTECT207. DRAKE ELM8" CALIPERTO REMAIN AND PROTECT208. DRAKE ELM8" CALIPERTO REMAIN AND PROTECT209. DRAKE ELM8" CALIPERTO REMAIN AND PROTECT209. DRAKE ELM8"	183. LIVE OAK 6" CALIPER	TO REMAIN AND PROTECT
187. LIVE OAK6" CALIPERTO REMAIN AND PROTECT188. LIVE OAK6" CALIPERTO REMAIN AND PROTECT189. LIVE OAK6" CALIPERTO REMAIN AND PROTECT190. LIVE OAK6" CALIPERTO REMAIN AND PROTECT191. CEDAR ELM6" CALIPERTO REMAIN AND PROTECT192. CEDAR ELM6" CALIPERTO REMAIN AND PROTECT193. CEDAR ELM6" CALIPERTO REMAIN AND PROTECT194. CEDAR ELM6" CALIPERTO REMAIN AND PROTECT195. LIVE OAK6" CALIPERTO REMAIN AND PROTECT196. RED OAK6" CALIPERTO REMAIN AND PROTECT197. RED OAK6" CALIPERTO REMAIN AND PROTECT198. RED OAK6" CALIPERTO REMAIN AND PROTECT199. RED OAK6" CALIPERTO REMAIN AND PROTECT200. RED OAK6" CALIPERTO REMAIN AND PROTECT201. RED OAK6" CALIPERTO REMAIN AND PROTECT202. RED OAK6" CALIPERTO REMAIN AND PROTECT203. DRAKE ELM8" CALIPERTO REMAIN AND PROTECT204. DRAKE ELM8" CALIPERTO REMAIN AND PROTECT205. DRAKE ELM8" CALIPERTO REMAIN AND PROTECT206. DRAKE ELM8" CALIPERTO REMAIN AND PROTECT207. DRAKE ELM8" CALIPERTO REMAIN AND PROTECT208. DRAKE ELM8" CALIPERTO REMAIN AND PROTECT209. DRAKE ELM8" CALIPERTO REMAIN AND PROTECT209. DRAKE ELM8" CALIPERTO REMAIN AND PROTECT	185. LIVE OAK 6" CALIPER	TO REMAIN AND PROTECT
189. LIVE OAK6" CALIPERTO REMAIN AND PROTECT190. LIVE OAK6" CALIPERTO REMAIN AND PROTECT191. CEDAR ELM6" CALIPERTO REMAIN AND PROTECT192. CEDAR ELM6" CALIPERTO REMAIN AND PROTECT193. CEDAR ELM6" CALIPERTO REMAIN AND PROTECT194. CEDAR ELM6" CALIPERTO REMAIN AND PROTECT195. LIVE OAK6" CALIPERTO REMAIN AND PROTECT196. RED OAK6" CALIPERTO REMAIN AND PROTECT197. RED OAK6" CALIPERTO REMAIN AND PROTECT198. RED OAK6" CALIPERTO REMAIN AND PROTECT199. RED OAK6" CALIPERTO REMAIN AND PROTECT200. RED OAK6" CALIPERTO REMAIN AND PROTECT201. RED OAK6" CALIPERTO REMAIN AND PROTECT202. RED OAK6" CALIPERTO REMAIN AND PROTECT203. DRAKE ELM8" CALIPERTO REMAIN AND PROTECT204. DRAKE ELM8" CALIPERTO REMAIN AND PROTECT205. DRAKE ELM8" CALIPERTO REMAIN AND PROTECT206. DRAKE ELM8" CALIPERTO REMAIN AND PROTECT207. DRAKE ELM8" CALIPERTO REMAIN AND PROTECT208. DRAKE ELM8" CALIPERTO REMAIN AND PROTECT209. DRAKE ELM8" CALIPERTO REMAIN AND PROTECT	187. LIVE OAK 6" CALIPER	TO REMAIN AND PROTECT
191. CEDAR ELM6" CALIPERTO REMAIN AND PROTECT192. CEDAR ELM6" CALIPERTO REMAIN AND PROTECT193. CEDAR ELM6" CALIPERTO REMAIN AND PROTECT194. CEDAR ELM6" CALIPERTO REMAIN AND PROTECT195. LIVE OAK6" CALIPERTO REMAIN AND PROTECT196. RED OAK6" CALIPERTO REMAIN AND PROTECT197. RED OAK6" CALIPERTO REMAIN AND PROTECT198. RED OAK6" CALIPERTO REMAIN AND PROTECT199. RED OAK6" CALIPERTO REMAIN AND PROTECT200. RED OAK6" CALIPERTO REMAIN AND PROTECT201. RED OAK6" CALIPERTO REMAIN AND PROTECT202. RED OAK6" CALIPERTO REMAIN AND PROTECT203. DRAKE ELM8" CALIPERTO REMAIN AND PROTECT204. DRAKE ELM8" CALIPERTO REMAIN AND PROTECT205. DRAKE ELM8" CALIPERTO REMAIN AND PROTECT206. DRAKE ELM8" CALIPERTO REMAIN AND PROTECT207. DRAKE ELM8" CALIPERTO REMAIN AND PROTECT208. DRAKE ELM8" CALIPERTO REMAIN AND PROTECT209. DRAKE ELM8" CALIPERTO REMAIN AND PROTECT	189. LIVE OAK 6" CALIPER	TO REMAIN AND PROTECT
193. CEDAR ELM6" CALIPERTO REMAIN AND PROTECT194. CEDAR ELM6" CALIPERTO REMAIN AND PROTECT195. LIVE OAK6" CALIPERTO REMAIN AND PROTECT196. RED OAK6" CALIPERTO REMAIN AND PROTECT197. RED OAK6" CALIPERTO REMAIN AND PROTECT198. RED OAK6" CALIPERTO REMAIN AND PROTECT199. RED OAK6" CALIPERTO REMAIN AND PROTECT200. RED OAK6" CALIPERTO REMAIN AND PROTECT201. RED OAK6" CALIPERTO REMAIN AND PROTECT202. RED OAK6" CALIPERTO REMAIN AND PROTECT203. DRAKE ELM8" CALIPERTO REMAIN AND PROTECT204. DRAKE ELM8" CALIPERTO REMAIN AND PROTECT205. DRAKE ELM8" CALIPERTO REMAIN AND PROTECT206. DRAKE ELM8" CALIPERTO REMAIN AND PROTECT207. DRAKE ELM8" CALIPERTO REMAIN AND PROTECT208. DRAKE ELM8" CALIPERTO REMAIN AND PROTECT209. DRAKE ELM8" CALIPERTO REMAIN AND PROTECT209. DRAKE ELM8" CALIPERTO REMAIN AND PROTECT209. DRAKE ELM8" CALIPERTO REMAIN AND PROTECT	191. CEDAR ELM 6" CALIPER	TO REMAIN AND PROTECT
195. LIVE OAK6" CALIPERTO REMAIN AND PROTECT196. RED OAK6" CALIPERTO REMAIN AND PROTECT197. RED OAK6" CALIPERTO REMAIN AND PROTECT198. RED OAK6" CALIPERTO REMAIN AND PROTECT199. RED OAK6" CALIPERTO REMAIN AND PROTECT200. RED OAK6" CALIPERTO REMAIN AND PROTECT201. RED OAK6" CALIPERTO REMAIN AND PROTECT202. RED OAK6" CALIPERTO REMAIN AND PROTECT203. DRAKE ELM8" CALIPERTO REMAIN AND PROTECT204. DRAKE ELM8" CALIPERTO REMAIN AND PROTECT205. DRAKE ELM8" CALIPERTO REMAIN AND PROTECT206. DRAKE ELM8" CALIPERTO REMAIN AND PROTECT207. DRAKE ELM8" CALIPERTO REMAIN AND PROTECT208. DRAKE ELM8" CALIPERTO REMAIN AND PROTECT209. DRAKE ELM8" CALIPERTO REMAIN AND PROTECT	193. CEDAR ELM 6" CALIPER	TO REMAIN AND PROTECT
197. RED OAK6" CALIPERTO REMAIN AND PROTECT198. RED OAK6" CALIPERTO REMAIN AND PROTECT199. RED OAK6" CALIPERTO REMAIN AND PROTECT200. RED OAK6" CALIPERTO REMAIN AND PROTECT201. RED OAK6" CALIPERTO REMAIN AND PROTECT202. RED OAK6" CALIPERTO REMAIN AND PROTECT203. DRAKE ELM8" CALIPERTO REMAIN AND PROTECT204. DRAKE ELM8" CALIPERTO REMAIN AND PROTECT205. DRAKE ELM8" CALIPERTO REMAIN AND PROTECT206. DRAKE ELM8" CALIPERTO REMAIN AND PROTECT207. DRAKE ELM8" CALIPERTO REMAIN AND PROTECT208. DRAKE ELM8" CALIPERTO REMAIN AND PROTECT209. DRAKE ELM8" CALIPERTO REMAIN AND PROTECT	195. LIVE OAK 6" CALIPER	TO REMAIN AND PROTECT
199. RED OAK6" CALIPERTO REMAIN AND PROTECT200. RED OAK6" CALIPERTO REMAIN AND PROTECT201. RED OAK6" CALIPERTO REMAIN AND PROTECT202. RED OAK6" CALIPERTO REMAIN AND PROTECT203. DRAKE ELM8" CALIPERTO REMAIN AND PROTECT204. DRAKE ELM8" CALIPERTO REMAIN AND PROTECT205. DRAKE ELM8" CALIPERTO REMAIN AND PROTECT206. DRAKE ELM8" CALIPERTO REMAIN AND PROTECT207. DRAKE ELM8" CALIPERTO REMAIN AND PROTECT208. DRAKE ELM8" CALIPERTO REMAIN AND PROTECT209. DRAKE ELM8" CALIPERTO REMAIN AND PROTECT	197. RED OAK 6" CALIPER	TO REMAIN AND PROTECT
201. RED OAK6" CALIPERTO REMAIN AND PROTECT202. RED OAK6" CALIPERTO REMAIN AND PROTECT203. DRAKE ELM8" CALIPERTO REMAIN AND PROTECT204. DRAKE ELM8" CALIPERTO REMAIN AND PROTECT205. DRAKE ELM8" CALIPERTO REMAIN AND PROTECT206. DRAKE ELM8" CALIPERTO REMAIN AND PROTECT207. DRAKE ELM8" CALIPERTO REMAIN AND PROTECT208. DRAKE ELM8" CALIPERTO REMAIN AND PROTECT209. DRAKE ELM8" CALIPERTO REMAIN AND PROTECT209. DRAKE ELM8" CALIPERTO REMAIN AND PROTECT	199. RED OAK 6" CALIPER	TO REMAIN AND PROTECT
203. DRAKE ELM8" CALIPERTO REMAIN AND PROTECT204. DRAKE ELM8" CALIPERTO REMAIN AND PROTECT205. DRAKE ELM8" CALIPERTO REMAIN AND PROTECT206. DRAKE ELM8" CALIPERTO REMAIN AND PROTECT207. DRAKE ELM8" CALIPERTO REMAIN AND PROTECT208. DRAKE ELM8" CALIPERTO REMAIN AND PROTECT209. DRAKE ELM8" CALIPERTO REMAIN AND PROTECT209. DRAKE ELM8" CALIPERTO REMAIN AND PROTECT	201. RED OAK 6" CALIPER	TO REMAIN AND PROTECT
205. DRAKE ELM8" CALIPERTO REMAIN AND PROTECT206. DRAKE ELM8" CALIPERTO REMAIN AND PROTECT207. DRAKE ELM8" CALIPERTO REMAIN AND PROTECT208. DRAKE ELM8" CALIPERTO REMAIN AND PROTECT209. DRAKE ELM8" CALIPERTO REMAIN AND PROTECT	203. DRAKE ELM 8" CALIPER	TO REMAIN AND PROTECT
208. DRAKE ELM 8" CALIPER TO REMAIN AND PROTECT 209. DRAKE ELM 8" CALIPER TO REMAIN AND PROTECT	206. DRAKE ELM 8" CALIPER	TO REMAIN AND PROTECT
	208. DRAKE ELM 8" CALIPER	TO REMAIN AND PROTECT

PERKINS + WILL

2218 BRYAN STREET DALLAS, TX 75201 www.perkinswill.com

CONSULTANTS

CIVIL RAYMOND L. GOODSON JR., INC. 12001 N CENTRAL EXPY SUITE 300 DALLAS,

TX 75243 LANDSCAPE ARCHITECTURE KENDALL LANDSCAPE ARCHITECTURE 6976 SANTA BARBARA, DALLAS, TX 75214

> STRUCTURAL LA FUESS PARNTERS

3333 LEE PKWY #300, DALLAS, TX 75219

MEP SW ASSOCIATES CONSULTING ENGINEERS 5429 LYNDON B JOHNSON FWY #300 DALLAS, TX 75240

LOW VOLTAGE SMITH SECKMAN REID, INC. 3100 MCKINNON STREET, SUITE 550 DALLAS, TX 75201 FOOD SERVICE BOSMA DESIGN SOLUTIONS, INC.

2201 LONG PRAIRIE RD, FLOWER MOUND, TX 75022 MEDICAL EQUIPMENT

CALLISON RTKL, INC. 1717 PACIFIC AVE, DALLAS, TX 75201

OWNER TEXAS HEALTH RESOURCES 9300 AMBERTON PKWY, SUITE 1000, DALLAS, TX 75243

CONTRACTOR ROGERS-O'BRIEN CONSTRUCTION 1901 REGAL ROW, DALLAS, TX 75235

PROJECT

Texas Health Resources[®]

.07.2020

0

EVIEW

2

>

U U

MARK Signature

Case Number

PRESBYTERIAN HOSPITAL ROCKWALL - EXPANSION & RENOVATION 3150 HORIZON RD. ROCKWALL, TX 75032

FOR ISSUED

TREE REMOVAL IS PHASE ONE OF THE HOSPITAL PROJECT. MITIGATION CAN BE DELAYED TO PHASE 2 OF THE HOSPITAL PROJECT.

SP 2019-051

712 CALIPER INCHES REMOVED

280 CALIPER INCHES PLANTED AT THE PARKING LOTS 432 CALIPER INCHES SHORT

THIS SITE PLAN APPLICATION REQUESTS RELIEF FROM 432 CALIPER NOT BE INSTALLED.

LISTING

EXISTING TREE

SHEET NUMBER

SP2019-051

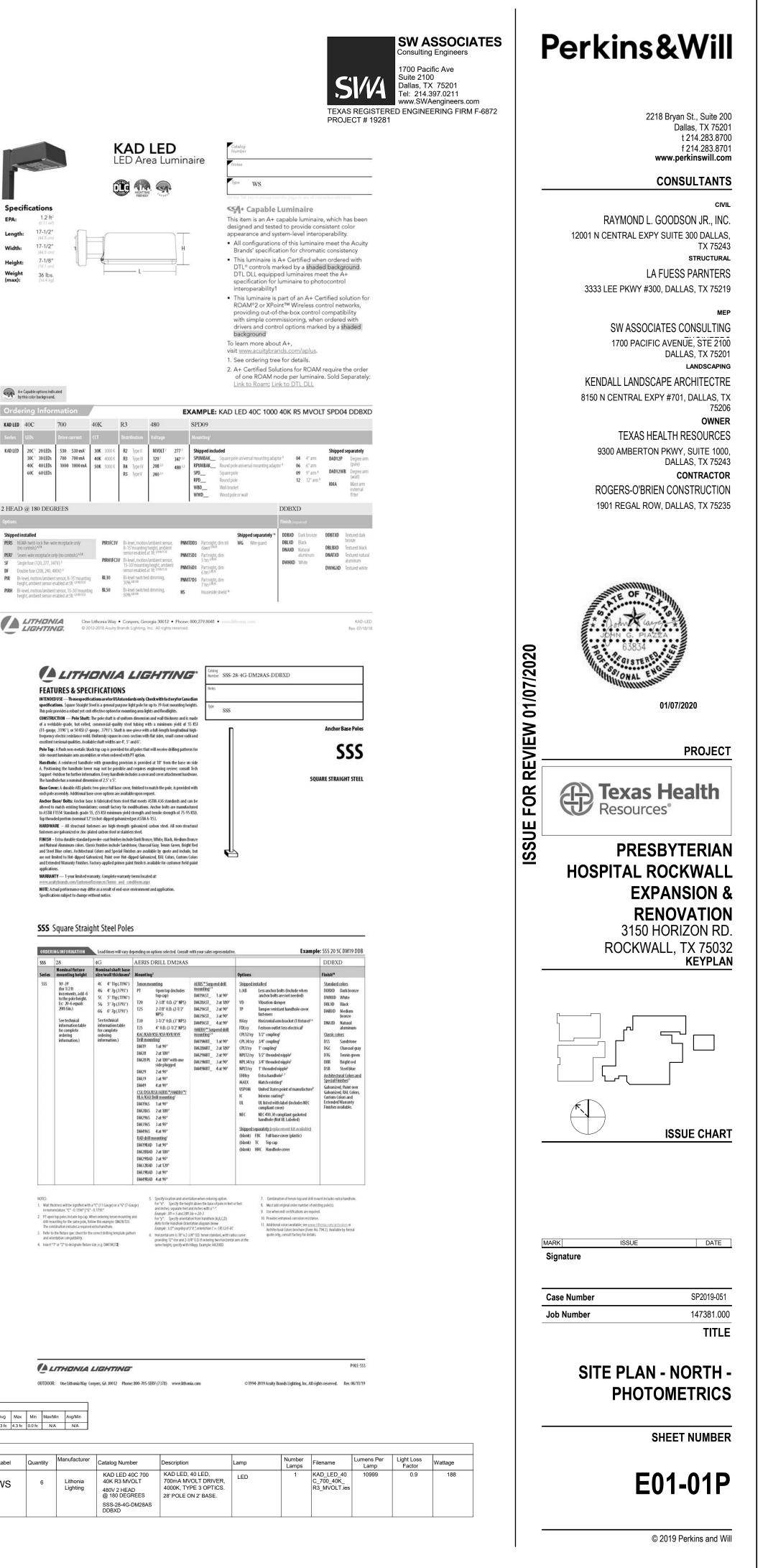
TITLE

L1-02

Copyright © 2019 Perkins+Will

020 11:49:41 AM BIM 360://THR Presby Rockwall Exp/ELEC-THR Rockwall-Exp.rvt

	OFH		GPM ATMOS	TSV	
$\begin{array}{c ccccccccccccccccccccccccccccccccccc$	$\begin{array}{cccccccccccccccccccccccccccccccccccc$	$\begin{array}{cccccccccccccccccccccccccccccccccccc$	0.2 <u>+0.2</u> <u>+0.2</u> <u>+0.2</u> <u>+0.2</u> <u>+0.2</u> <u>+0.2</u> +0.3 <u>+0.3</u> <u>+0.3</u> <u>+0.3</u> <u>+0.3</u> <u>+0.3</u> <u>+0.3</u>	+0.3 +0.3 +0.3 +0.2 +0.2 +0.2 +0.2 +0.2 +0.2 +0.2 +0.2	$\begin{array}{c ccccccccccccccccccccccccccccccccccc$
$\begin{array}{c ccccccccccccccccccccccccccccccccccc$	1.3 + 0.3 + 0.3 + 0.3 + 0.3 + 0.3 + 0.3 + 0.4 + 0.4 + 0.4 + 0.4	$0.4 ^{+}0.5 ^{+}0.5 ^{+}0.5 ^{+}0.5 ^{+}0.5 ^{+}0.5 ^{+}0.5 ^{+}0.4 ^{+}0.4$	+0.4 +0.4 +0.4 +0.3 +0.3 +0.3 +0.3	+0.3 +0.3 +0.3 +0.3 +0.3 +0.2 +0.2 +0.2 +0.2	1.1 +0.1 +0.1 +0.1 +0.1 +0.0 +0.0 +0.0 +
· · · 0.1 · 0.2 · 0.2 · 0.2 · 0.3 · 0.3 · 0.3 · 0.3 · 0.3 ·	1.4 +0.4 +0.4 +0.4 +0.4 +0.4 +0.5 +0.4	0.5 +0.5 +0.6 +0.6 +0.6 +0.6 +0.6 +0.6 +0.6 +0.5 +0.5	+0.5 +0.4 +0.4 +0.4 +0.4 +0.4 +0.4 +0.4	+0.4 +0.4 +0.3 +0.3 +0.3 +0.3 +0.3 +0.2 +0.2 +0.2	.2 +0.1 +0.1 +0.1 +0.1 +0.0 +0.0 +0.0 /
. +0.2 +0.2 +0.3 +0.3 +0.3 +0.4 +0.4 +0.4 +0.4 +0.4	.4 + 0.4 + 0.4 + 0.4 + 0.4 + 0.5 + 0.5 + 0.5 + 0.5 + 0.5 + 0.5	0.6 ⁺ 0.6 ⁺ 0.6 ⁺ 0.6 ⁺ 0.7 ⁺ 0.7 ⁺ 0.7 ⁺ 0.6 ⁺ 0.6 ⁺ 0.6 ⁺ 0.6	*0.5 *0.5 *0.5 *0.5 *0.4 *0.4 *0.4 *0.4	+0.4 +0.4 +0.4 +0.3 +0.3 +0.3 +0.2 +0	1.2 +0.2 +0.1 +0.1 +0.1 +0.0 +0.0 +0.0 -0.0
+0.2 +0.2 +0.2 +0.3 +0.3 +0.4 +0.4 +0.4 +	.5 ⁺ 0.5 ⁺ 0.5 ⁺ 0.5 ⁺ 0.5 ⁺ 0.5 ⁺ 0.6 ⁺ 0.6 ⁺ 0.6 ⁺ 0.6 ⁺ 0.6	0.6 ⁺ 0.7 ⁺ 0.7 ⁺ 0.7 ⁺ 0.7 ⁺ 0.8 ⁺ 0.7 ⁺ 0.7 ⁺ 0.7 ⁺ 0.7	+0.6 +0.6 +0.5 +0.5 +0.5 +0.5 +0.5	+0.5 +0.5 +0.4 +0.4 +0.4 +0.3 +0.3 +0.2 +0	1.2 +0.2 +0.1 +0.1 +0.1 +0.1 +0.1 +0.0 +0.0
	0.5 + 0.5 + 0.6 + 0.5 + 0.6 + 0.6 + 0.7 + 0.7 + 0.7 + 0.7	0.7 + 0.8	+0.7 +0.7 +0.6 +0.6 +0.5 +0.6 ====================================	+0.5 $+0.5$ $+0.5$ $+0.5$ $+0.4$ $+0.4$ $+0.3$ $+0.3$ $+0.4$	2.2 +0.2 +0.1 +0.1 +0.1 +0.1 +0.1 +0.1 +0.0 +0.0
2 ⁺ 0.2 ⁺ 0.3 ⁺ 0.3 ⁺ 0.4 ⁺ 0.4 ⁺ 0.5 ⁺ 0.5 ⁺ 0.6 ⁺ 2 ⁺ 0.2 ⁺ 0.3 ⁺ 0.4 ⁺ 0.4 ⁺ 0.5 ⁺ 0.5 ⁺ 0.6 ⁺ 0.7 ⁺	.7 +0.7 +0.7 +0.7 +0.8 +0.8 +0.9 +0.9 +0.9 +0.9 +1	$\begin{array}{c ccccccccccccccccccccccccccccccccccc$	+0.9 +0.9 +0.9 +0.8 +0.8 +0.7 +0.7	+0.7 +0.7 +0.7 +0.6 +0.5 +0.5 +0.4 +0.4 +0.4	.3 +0.2 +0.1 +0.1 +0.1 +0.1 +0.0
2 ⁺ 0.2 ⁺ 0.3 ⁺ 0.4 ⁺ 0.5 ⁺ 0.5 ⁺ 0.6 ⁺ 0.6 ⁺ 0.8 ⁺	0.8 +0.8 +0.8 +0.9 +0.9 +1.0 +1.1 +1.0 +1.0 +1.0 +1	I.1 ⁺ 1.1 ⁺ 1.2 ⁺ 1.3 ⁺ 1.2 ⁺ 1.2 ⁺ 1.2 ⁺ 1.3 ⁺ 1.2 ⁺ 1.1 ⁺ 1.1	+1.0 +1.0 +1.1 +1.0 +0.9 +0.9 *0.9	+0.8 +0.8 +0.7 +0.6 +0.6 +0.5 +0.5 +0.4 +0	.3 +0.2 +0.2 +0.1 +0.1 +0.1 +0.1 +0.1
2 ⁺ q .2 ⁺0.3 ⁺0.4 ⁺0.5 ⁺ 0.6 ⁺ 0.7 ⁺ 0.7 ⁺ 0.8 ⁺		1.2 +1.3 +1.4 +1.4 +1.4 +1.4 +1.4 +1.4 +1.4 +1.3 +1.3 +1.2	+1.2 +1.2 +1.3 +1.1 +1.1 +1.0 +0.9	+0.9 +0.9 +0.8 +0.7 +0.6 +0.8 +0.4 +0	.3 +0.2 +0.2 +0.1 +0.1 +0.1 + _{0.0}
2 ⁺ C.2 ⁺ 0.3 ⁺ 0.4 ⁺ 0.5 ⁺ 0.6 ⁺ 0.8 ⁺ 0.8 ⁺ 0.9 ⁺	.1 *1.1 *1.1 *1.1 *1.2 *1.3 *1.4 *1.3 *1.3 *1	1.4 ⁺ 1.4 ⁺ 1.5 ⁺ 1.6 ⁺ 1.6 ⁺ 1.6 ⁺ 1.6 ⁺ 1.6 ⁺ 1.5 ⁺ 1.4 ⁺ 1.4	⁺ 1.3 ⁺ 1.3 ⁺ 1.4 ⁺ 1.3 ⁺ 1.2 ⁺ 1.1 ⁺ 1.1	+1.1 +1.0 +0.9 +0.8 +0.7 +0.6 +0.5 +0.4 +0	<u>s</u>
2 ⁺ 0.3 ⁺ 0.3 ⁺ 0.4 ⁺ 0.6 ⁺ 0.7 ⁺ 0.8 ⁺ 0.9 ⁺ 1.1 ⁺	$\begin{array}{cccccccccccccccccccccccccccccccccccc$	1.7 +1.6 +1.7 +1.7 +1.7 +1.7 +1.7 +1.7 +1.6 +1.7 I.9 +1.8 +1.9 +1.8 +1.9 +1.8 +1.9 +1.8 +1.9		+1.2 +1.2 +1.1 +0.9 +0.8 +0.7 +0.5 +0.4 +0	
		1.9 ⁺ 2.0 ⁺ 2.0 ⁺ 1.9 ⁺ 1.9 ⁺ 1.9 ⁺ 1.9 ⁺ 1.9 ⁺ 1.9 ⁺ 1.9 ⁺ 1.9 ⁺ 1.9			
		2.1 +2.1 +2.1 +2.0 +2.0 +2.0 +2.0 +2.0 +2.1 +2.1 +2.0			
		2.2 +2.3 +2.2 +2.1 +2.1 +2.1 +2.1 +2.1 +2.1 +2.2 +2.3 +2.2			
	MH·30'	2.4 +2.5 +2.3 +2.2 +2.2 +2.2 +2.2 +2.2 +2.3 +2.5 +2.4	MH·30'		
		2.5 +2.6 +2.4 +2.3 +2.3 +2.3 +2.3 +2.3 +2.4 +2.5 +2.5 2.5 +2.6 +2.5 +2.4 +2.4 +2.4 +2.4 +2.4 +2.5 +2.6 +2.5			
		2.6 ⁺ 2.7 ⁺ 2.7 ⁺ 2.6 ⁺ 2.6 ⁺ 2.5 ⁺ 2.6 ⁺ 2.6 ⁺ 2.6 ⁺ 2.6 ⁺ 2.6 ⁺ 2.6			
2 ⁺ 0.4 ⁺ 0.5 ⁺ 0.7 ⁺ 0.8 ⁺ 1.0 ⁺ 1.3 ⁺ 1.5 ⁺ 1.7 ⁺	.9 ⁺ 2.1 ⁺ 2.2 ⁺ 2.4 ⁺ 2.5 ⁺ 2.8 ⁺ 3.1 ⁺ 2.8 ⁺ 2.7 ⁺ 2	2.7 +2.7 +2.8 +2.8 +2.7 +2.7 +2.8 +2.7 +2.7	+2.7 +2.8 +3.2 +2.8 +2.5 +2.4 +2.2	+2.1 +1.9 +1.7 +1.5 +1.2 +1.0 +0.8 +0.6 +0	<u>.5</u> +0.4 +0.2 +0.2 +0.1
2 ⁺ 0.4 ⁺ 0.5 ⁺ 0.7 ⁺ 0.9 ⁺ 1.1 ⁺ 1.3 ⁺ 1.6 ⁺ 1.8 ⁺	.0 ⁺ 2.1 ⁺ 2.4 ⁺ 2.5 ⁺ 2.5 ⁺ 2.7 ⁺ 3.0 ⁺ 2.7 ⁺ 2.6 ⁺ 3	3.0 ⁺ 2.8 ⁺ 2.9 ⁺ 2.8 ⁺ 2.9	⁺ 2.6 ⁺ 2.7 ⁺ 3.0 ⁺ 2.6 ⁺ 2.5 ⁺ 2.5 ⁺ 2.3	+2.1 +2.0 +1.8 +1.6 +1.3 +1.1 +0.9 +0.7 +0	5 +0.4 +0.2 +0.2 +0.1
		3.1 ⁺ 2.9 ⁺ 2.9 ⁺ 2.9 ⁺ 3.0 ⁺ 3.0 ⁺ 3.0 ⁺ 2.9 ⁺ 2.9 ⁺ 2.8 ⁺ 3.1			
		$\begin{array}{cccccccccccccccccccccccccccccccccccc$			
		2.9 3.0 2.9 2			$\begin{array}{c ccccccccccccccccccccccccccccccccccc$
	.0 ⁺ 2.3 ⁺ 2.4 ⁺ 2.6 ⁺ 3.0 ⁺ 3.9 ⁺ 4.3 ⁺ 3.6 ⁺ 3.2 ⁺ 3	3.0 ⁺ 3.1 ⁺ 2.9 ⁺ 2.8 ⁺ 2.8 ⁺ 2.7 ⁺ 2.8 ⁺ 2.8 ⁺ 2.9 ⁺ 3.0 ⁺ 2.9	+3.2 +3.6 +4.3 +3.8 +3.0 +2.6 +2.4		
2 ⁺ 0 .5 ⁺0.6 ⁺0.8 ⁺0 .9 ⁺ 1.1 ⁺ 1.3 ⁺ 1.5 ⁺ 1.8 ⁺	.9 ⁺ 2.3 ⁺ 2.4 ⁺ 2.7 ⁺ 3 1	3.0 +3.1 +2.9 +2.8 +2.7 +2.7 +2.8 +2.8 +2.9 +3.1 +3.0	WS WS 00 +3.2 +3.7 □10110 +3.7 +3.1 +2.6 +2.4 MH:30' // // // // // //	2.3 +1.9 +1.7 +1.4 +1.2 +1.0 +0.9 +0.7 +0	.6 ⁺ 0.4 ⁺ 02 ⁺ 0.1
		3.0 ⁺ 3.1 ⁺ 2.9 ⁺ 2.8 ⁺ 2.8 ⁺ 2.8 ⁺ 2.8 ⁺ 2.8 ⁺ 2.8 ⁺ 2.9 ⁺ 3.1 ⁺ 2.9			
		2.9 +3.0 +3.0 +2.9 +2.8 +2.8 +2.8 +2.8 +2.9 +3.0 +2.9 2.9 +3.0 +3.0 +2.9 +3.0 +2.9 +3.0 +2.9			
	$\begin{array}{cccccccccccccccccccccccccccccccccccc$	2.9 +2.9 +3.0 +2.9	*2.8 *2.9 *3.3 *2.9 *2.6 *2.6 *2.3	+2.2 +2/0 +1.8 +1.6 +1.3 +1.1 +0.9 +0.7 +0	
2 +0.4 +0.5 +0.7 +0.9 +1.2 +1.4 +1.7 +1.9	1 ⁺ 2.2 ⁺ 2.6 ⁺ 2.6 ⁺ 2.6 ⁺ 2.8 ⁺ 3.0 ⁺ 2.8 ⁺ 3.	3.1 ⁺ 2.9 ⁺ 3.0 ⁺ 2.9 ⁺ 3.0 ⁺ 3.0 ⁺ 3.0 ⁺ 3.0 ⁺ 2.9 ⁺ 2.9 ⁺ 2.9 ⁺ 3.0	⁺ 2.7 ⁺ 2.7 ⁺ 3.0 ⁺ 2.6 ⁺ 2.5 ⁺ 2.7 ⁺ 2.4	+2.2 +2.0 +1.8 +1.6 +1.3 +1.1 +0.8 +0.6 +0	1.5 +0.2 +0.1
2 ⁺ 0.4 ⁺ 0.5 ⁺ 0.7 ⁺ 0.9 ⁺ 1.1 ⁺ 1.4 ⁺ 1.7 ⁺ 1.8 ⁺	+2.2 +2.5 +2.5 +2.6 +2.8 +2.9 +2.8 +2.8 +2.8 +2.8	2.9 +2.8 +2.9 +2.9 +2.9 +2.9 +2.9 +2.9 +2.9 +2.8 +2.8 +3.0	⁺ 2.7 ⁺ 2.7 ⁺ 3.0 ⁺ 2.6 ⁺ 2.4 ⁺ 2.5 ⁺ 2.3	+2.2 +2.0 +1.8 +1.5 +1.3 +1.0 +0.8 +0.6 +0	1.5 +02 +0.1
+0.2 +0.5 +0.7 +0.9 +1.1 +1.3 +1.6 +1.8 +		2.6 +2.7 +2.8 +2.8 +2.8 +2.8 +2.8 +2.7 +2.8		+2.1 +1.9 +1.7 +1.4 +1.2 +1.0 +0.8 +0.6 +0	
		2.6 +2.7 +2.6			
		2.5 2.7 2.3 2.3 2.4 2.4 2.4 2.4 2.5 2.5 2.6 2.6 2.5 +2.5 +2.3 +2.3 +2.3 +2.3 +2.3 +2.5 +2.6 +2.6			
0.1 0.1		2.4 ⁺ 2.5 ⁺ 2.2 ⁺ 2.2 ⁺ 2.2 ⁺ 2.2 ⁺ 2.2 ⁺ 2.2 ⁺ 2.4 ⁺ 2.4 ⁺ 2.5			
7	.5 +1.9 +1.9 +2.1 +2.5 +3.8 +3.2 +2.6 +2.8 +2	2.2 +2.3 +2.1 +2.1 +2.1 +2.1 +2.1 +2.1 +2.1 +2.1	+2.5 +3.1 +3.5 +2.8 +2.2 +1.9 +1.9	1.6 +1.4 + 1.3 +1.1 +0.9 +0.7 +0.6 +0.5 +0	2 +0.2
		2.1 +2.2 +2.0 +2.0 +2.0 +2.0 +2.0 +2.1 +2.1 +2.1 +2.0 +2.0 +2.0 +2.0 +2.0 +2.1 +2.1			
	.4 ⁺ 1.6 ⁺ 1.6 ⁺ 1.8 ⁺ 1.9 ⁺ 2.3 ⁺ 2.3 ⁺ 2.0 ⁺ 2.b ⁺ 1 ,4 ⁺ 1.4 ⁺ 1.6 ⁺ 1.6 ⁺ 1.7 ⁺ 1.9 ⁺ 1.9 ⁺ 1.8 ⁺ 1.8 ⁺ 1.8 ⁺ 1			$\begin{array}{cccccccccccccccccccccccccccccccccccc$	
		1.7 $^{+}1.6$ $^{+}1.7$ $^{+}1.7$ $^{+}1.8$ $^{+}1.8$ $^{+}1.7$ $^{+}1.7$ $^{+}1.7$ $^{+}1.7$ $^{+}1.7$ $^{+}1.7$			
⁺ 0.1 ⁺ 0.2 ⁺ 0 2 ⁺ 0.7 ⁺ 0.8 ⁺ 0.9 ⁺ 1.0 ⁺	.1 +1.1 +1.2 +1.1 +1.2 +1.3 +1.4 +1.3 +1.3 +1	1.4 ⁺ 1.4 ⁺ 1.5 ⁺ 1.6 ⁺ 1.6 ⁺ 1.6 ⁺ 1.6 ⁺ 1.6 ⁺ 1.5 ⁺ 1.5 ⁺ 1.4	+1.3 +1.3 +1.4 +1.3 +1.2 +1.2 +1.1	+1.1 +1.0 +0.9 +0.8 +0.7 +0.6 +0.5 +0.2 +0	.2 0.1
⁺ 0.1 ⁺ 0.1 ⁺ 0 2 ⁺ 0.6 ⁺ 0.7 ⁺ 0.8 ⁺ 0.9 ⁺	1.9 ⁺ 0.9 ⁺ 1.0 ⁺ 1.0 ⁺ 1.1 ⁺ 1.2 ⁺ 1.	1.2 ⁺ 1.3 ⁺ 1.4 ⁺ 1.3 ⁺ 1.3 ⁺ 1.2	+1.2 +1.2 +1.3 +1.1 +1.0 +1.0 +0.9	+0.9 +0 .9 +0.8 +0.7 +0.7 +0.6 +0.5 +0.2 +0.2	.2
		1.1 +1.2 +1.3 +1.2 +1.2 +1.3 +1.3 +1.2 +1.1 +1.1 1.0 +1.0 +1.4 +1.4 +1.4 +1.4 +1.4 +1.4 +1.4		+0.8 $+0.8$ $+0.7$ $+0.6$ $+0.6$ $+0.5$ $+0.4$ $+0.2$ $+0.5$	
	$\begin{array}{c ccccccccccccccccccccccccccccccccccc$	1.0 +1.0 +1.1 +1.1 +1.1 +1.1 +1.1 +1.1 +1.0 +1.0 0.9 +0.9 +0.9 +1.0 +1.0 +1.0 +1.0 +0.8		+0.7 $+0.7$ $+0.6$ $+0.6$ $+0.5$ $+0.5$ $+0.4$	
+0.1 $+0.1$ $+0.1$ $+0.1$ $+0.2$.2 +0.2 +0.2 +0.2 +0.2 +0.2 +0.2 +0.2 +0.2 +0.2 +0.2 +0.2	0.2 ⁺ 0.2		+0.2 +0.2 +0.2 +0.2 +0.2 +0.2 +0.2 +0.2	
+0.1 +0.1 +0.1 +0.2 +0.2 +0.2 +0.2	0.2 +0 2 +0.1 +0 1 +0.1 +0.2 +0.2 +0.2 +0.2 +0.2 +0.2	0.2 +0.1 +0.1 +0.1 +0.2 +0.2 +0.2 +0.2 +0.2 +0.2 +0.1 +0.1 +0.1	⁺ 0.1 ⁺ 0.2 ⁺ 0.2 ⁺ 0.2 ⁺ 0.2 ⁺ 0.2 ⁺ 0.1	⁺ 0.1 ⁺ 0.1 ⁺ 0.2 ⁺ 0.2 ⁺ 0.2 ⁺ 0.2 ⁺ 0.2	
				0 ^{wv}	



Specifications		KAD LED LED Area Lumin	naire	Cotalog Number Notes Ippe WS		OLWX1 LED LED Wall Luminaire		1 to distanción ción cos
EPA: 12 f Length: 17.1/2 /#45 or Width: 17.1/2 Height: 7.1/8 0 Weight 0.6 lb 0.6 lb Weight 0.6 lb 0.6 lb Weight 0.6 lb 0.6 lb		L	4	 This item is an A+ capable luminaire, which h designed and tested to provide consistent co appearance and system-level interoperability. All configurations of this luminaire meet th Brands' specification for chromatic consistent CDTL® controls marked by a shaded backgrr DTL DLL equipped luminaires meet the A+ specification for luminaire to photocontrol interoperability1 This luminaire is part of an A+ Certified sol ROAM[®]2 or XPoint[™] Wireless control negative providing out-of-the-box control compatibility1 To learn more about A+, 	blor e Acuity Specifications ency Width: 7-1/2 d with Width: 7-1/2 d with B [*] Height: 8 [*] (D) mi Depth: 3 [*] (d with B [*] Depth: 3 [*] (d with B [*] (D) mi (d with B [*] (d		designed to rep saving over 87% mounting it to a through wiring, as a flood light- covered.	versatile and energy efficient, I place up to 250W metal halide 6 in energy costs. Whether you a recessed junction box, condi as an up light, as a down light – the OLWX1 has all application EXAMPLE: OLWX1 LED 201
Ar Gaable options in by this color backgrou Ordering Info	~		EXAMPLE: K	 visit <u>www.acuitybrands.com/aplus.</u> See ordering tree for details. A + Certified Solutions for ROAM require th of one ROAM node per luminaire. Sold Se <u>Link to Roam; Link to DTL DLL</u> AD LED 40C 1000 40K R5 MVOLT SPD04 	Pparately: 20w 20w 400 20w	s 40K 400K Blank) s 50K 5000K 120		Finish (Dank) Dark beau (Dank) Dark beau
KAD LED 40C Series LEDs KAD LED 20C ¹ 20 LED ¹ 30C ¹ 30 LED ¹ 40C 40 LED 60C 60 LED ¹	700 700 mA 40K 400 1000 1000 mA 50K 500	00.6 R3 Type II 120.1 347.4	a RPUMBAK Ro SPD Sq RPD Ro	Shipped s Shipped s Shipped s see pole universal mounting adapter ⁸ O4 4 ⁿ arm DAD12/P Ord pole universal mounting adapter ⁸ O6 6 ⁿ arm DAD12/WB ord pole 12 12 ⁿ arm KMA	Degree arm (poc) Degree arm (wal) Mediann Pertendee use		 MNOIT driver operate so say like: Specify 120V when ordering with pl INSTALLATION 	intonel (PE option)
height, ambient senso PIRH Bi-level, motion/ambi	when the optical is only PIRT only find controls () 4/28	HTFGV Bi-level, motion/amtibers sensor, 15-30 mounting height, ambient sensor enabled at the suscerus 0 Bi-level switched dimining, 3006 ^{111/2} PI	WWD_ WK MITDD3 Partricht, dim dener 1996 MIT5D3 Partricht, dim Sans zum MIT5D3 Partricht, dim 6 htts:X85 Partricht, dim 6 htts:X85 Partricht, dim 9 htts:X85	EII WG Wrt guard DBAD Rarad DBAD RARAD RARAD BARAD BAR	Iter low matternance LEDE for replanague to 250% assibilities connect the OUXCH EDE to itera an examination connect the OUXCH EDE to itera an examination of the output of the ou	ngy efti dent flood light. h ac building perimetens, loading averas, driveways inte polyester powder paint for durability lottegral ugh conductive and convective cooling. LEDs	slipitter and yoke mounting opt windd gaard Luminiare may be US Linted to US. and Canadians ambient. Tietted in socordance w Consortum® (DLC) qualified yer Please sheck the DLC Qualified version are qualified. WARBAUTY S year limited warranty. Complet soon and plantade and Canton Nota: Actual performance may a	ences uncess reems_and_conditions app. differ as a result of end-user environment and a alues, measured under laboratory conditions at
	VIA One Lithonia V	Way • Conyers, Georgia 30012 • Pho cutry Brands Lighting, Inc. Al rights reserve		, annutlithemission	KAD-LED Rek 07/18/18	OUTDOOR Che Lithoria Way • Conyers, Georg @2014.2019 Acuty Brands Lighting, Inc		v (7378) • www.lithonus.com OCV Rev.
FEATUR	ES & SPECIFICATIO	A LINGHTINNA NS	Notes	SS-28-4G-DM28AS-DDBXD	SSS Square Straight Steel ORDERINGINFORMATION Lead times with SSS 28 4G Nominal fixture Nominal fixture Nominal fixture Series mounting height Nominal State	II vary depending on options selected. Consult with your sales n AERIS DRILL DM28AS Thate	presentative.	Example: SSS 20 SC DM DDBXD
CONSTRUCTIO of a weddatie (11-guage, 11- frequency elect excellent toxics) Pole Top: A flu side-mount lum Handhole: A A Positioning 1 Support-Outdo The handhole has Base Cover: A each pole accen Anchor Base/ altered to matc to ASTM FISSE Top threaded p- HARD WARE - Eacteness aceg FINISH - Extra and Netel Rise FINISH - Extra and Netel Rise	N — Pole Shaft: The pole shaft is of grade, hot-tolled, commercial-gas 6/ 6/1 so 05 KIC - pouge, 17373. Is in ic reistance weld. Uniformly square as up oughties, Available shaft widths as sh non-metalic black top cap is pour of up of the system of the system of the enforced handhies with grounding he handhole lower may not be por a for further information. Every hand as a nominal dimension 0.25 x 55. dmable ABS photic two piece full ba bby. Additional base cover options as Bolts: Andron base is fabricated in the existing foundations; corount fact Sundarky gade 55, 555 KI minimi writen (nominal 127) is hot-dipped gi .All structural facteners are high-s hanized or arise piected carbon steel durable standard powder-coat finish minum colors. Availet curl (olors and 55 per Sin Commission).	rided for all poles that will receive drilling patter servi with PT option. g provision is provided at 18° from the base of oblie and requires: engineering review; consu thole includes a cover and cover attachment har ase cover, finished to match the pole, is provide re available uppon reguest. am steel that meets ASIM A36 standards and or for modifications. Anchois bats are manufa am yield strength and tendie strength of 75-9 abranized per ASIM A-153.	made SS KSI diiand diiand rns for rns for rns for d with can be chined S KSI). Bronze hf Red hf Red hf Red hf Red		555 107-197 46 47 Thg (66 Base Poles 555 55 55 555 55 55 56 57 bg (56 57 bg (56 55 55 55 56 57 bg (56 57 bg (56 57 bg (56 55 55 55 56 57 bg (56 57 bg (56 57 bg (56 57 bg (56 55 55 55 55 56 57 bg (56 57 bg (56 57 bg (56 55 55 55 55 56 57 bg (56 57 bg (56 57 bg (56 55 55 55 56 57 bg (56 57 bg (56 57 bg (56 57 bg (56 55 55 55 56 57 bg (56 57 bg (56 57 bg (56 57 bg (56 55 55 56 56 57 bg (56 57 bg (56 57 bg (56 57 bg (56 66 75 56 57 bg (56 66 75 56 57 bg (56 57 bg (56 57 bg (56 57 bg (56 67 57 57 57 57 bg (56 57 bg (56 57 bg (56 67 57 57	TPS") PT Opencing (notades) memittip) ¹⁴ 1196°) 169 cap) 0M19651_ 0M19651_ 1979°) T20 2-3.8° 0.0.0.2° MP51 0M28451_ 1979° T25 2-7.8° 0.0.0.2° MP51 0M29651_ 1979° T30 3-1/2° 0.0.1° MP51 0M39651_ 130 3-1/2° 0.0.1° MP51 0M49651_ 0M49651_ 135 4° 0.0.1° J2° MP51 0M49651_ 0M49651_	1.4.90° L/AB Less andh 2.4.180° VD Vibuation 2.4.90° IP Enamer to 3.8.90° HKy Horizont end duit IP(V) Festones end duit CPL2/xy Festones 2.4.180° CPL2/xy V2 coup 2.4.180° CPL2/xy V2 coup 2.4.180° NPL2/xy V2 tross 2.4.180° NPL2/xy V2 tross 2.4.180° NPL2/xy V4 tross 2.4.180° NPL2/xy V4 tross 2.4.180° NPL2/xy V4 tross 2.4.80° NPL2/xy V4 tross 0.50° NPL3/xy Utitics for 0.50° NPL4/xy M4 tross 0.50° NPL V2 coup 0.50° NPL V2 coup <	esistant handhole over DALD ALD ALD ALD ALD ALD ALD ALD ALD AL
and Extended V applications. WARRANTY — www.acultybra NOTE: Actual p	fananty Finishes. Factory-applied pr - 1-year limited warranty. Complete nds.com/CustomerResources/Terms	rimer paint finish is available for customer field warranty terms located at:	Conn 2	_		DM4965 4 44 90° R4D.2011/meanfing' DM196AD 1 at 90° DM286AD 2 at 90° DM286AD 2 at 90° DM328AD 2 at 120° DM386AD 3 at 90° DM496AD 4 at 90°	(blank) FRC Full (blank) TC Top (blank) HHC Hane	base cover (plastic) cap
					 NOTES What this increase will be signified with a 1°C (11 Gauge) or is innonexcitature 5°C • 0.1396 ° [1°C • 0.1397 ° [1°C •	and intrel: sippatie test and indrels simp ² . The samples: The samples that sample	ofpoie in feet or feet 8. Must 9. Use v 9. Use v (A,B,C,D) 10. Provi ML 11. Addit = CPL12/5-8C Archi dard, with radius curve bit of horizontal arm at the 9.000	sklastion die tenno-top and delli munit includes eutra hand tadi originali orden number of existing pole(s). Neumann mit erhöhtschasse as elergiarie delse ethnames omosion neistanne. Instand olors analisatie, es en wurd includes on litectural (Giora trochture (Form No. 794.3), Available by for e only, consult factory for details.
						NG*		
OUTDOOR				See four	notes neut page. POLE-SSS	Phone: 800-705-5ERV (7378) www.lithonia.com	© 1994-2019 Accil	ty Brands Lighting, Inc. All rights reserved. Rev.
edule							Number	
ymbol	Label	4 Litt	honia Jhting	Catalog Number KAD LED 40C 700 40K R3 MVOLT SSS-28-4G-DM28AS DDBXD	Description KAD LED, 40 LED, 700mA MVOLT DRIVER, 4000K, TYPE 3 OPTICS. 28' POLE ON 2' BASE. 480V 2 HEAD @ 180 DEGREES	Lamp	Number Lamps 1	Filename KAD_LED_40 C_700_40K_ R3_MVOLT.ies
							1	

01 SITE PLAN - SOUTH - PHOTOMETRICS

ens Per ₋amp	Light Loss Factor	Wattage
0999	0.9	188
1260	0.9	14

		+0.1
Light Loss Factor	Wattage	
0.9	188	
0.9	14	

+0.0 +	0.0	+0.1	+0.2	⁺ 0.5	⁺ 1.4	⁺ 0.7	+0.1	⁺ 0.5	+2.7	+3.2	⁺ 0.6	+0.1	⁺ 0.0	+0.0	+0.0	⁺ 0.1	⁺ 0.5	⁺ 2.9	+ 4.0 _{W1 @ 7}	⁺ 0.8	+0.1	+0.0	+0.0	+2.5	+0.8	+0.3	-
+0.0 +	0.0 GPM A	+ 0.1	⁺ 0.2	⁺ 0.8	⁺ 2.9					N1 @ 7'													JW1 @		+1.1	+0.4	+
	0			+0.7																				+2.8	⁺ 1.2	⁺ 0.5	+
+0.0 +	0.1	+0.1	+0.3	+0.8	+2.5]W1 (^{@+9'} 4.2	1.4	⁺ 0.6	+
+	0.1	⁺ 0.1	+0.2	+0.7	⁺ 2.1																			+2.3	⁺ 1.2	⁺ 0.6	-
+	0.1	⁺ 0.1	+0.2	+0.5	⁺ 1.1	+																		+2.2	⁺ 1.2	+0.7	4
	0.1	⁺ 0.1	+0.2	+0.6	⁺ 1.8	-]VV1	@ 4 .5	+ 1.7	+0.9	+
+	0.1	+0.1	+0.3	+0.7	2.4																			⁺ 3.1	+ 1.6	+1.0	1
, B	01	+0.1	⁺ 0.3	⁺ 0.6	⁺ 1.5	+																		+2.9	+ 1.8	⁺ 1.1	
+	0.1	+0.1	⁺ 0.2	+0.6	+2.0	+											W1 @ 9'			'W1 @ 9'			- <u>∎w</u> 	/1 [†] @.9 /	+ 2.3	⁺ 1.3	+
	0.1	+0.1	+0.3	+0.7	+2.6	+ 7.8	[•] W1@9' ⁺ 5.1	⁺ 2.6	+3.7		⁺ 3.1	⁺ 3.3	⁺ 6.1		⁺ 2.9	⁺ 4.5		⁺ 3.2	⁺ 4.1	⁺ 5.1	⁺ 3.1		+6.3			⁺ 1.4	4
		⁺ 0.1	+0.2	⁺ 0.5	⁺ 1.3	⁺ 2.6	⁺ 2.1	⁺ 1.8	+2.0	⁺ 2.5	⁺ 2.1	⁺ 2.2	⁺ 2.8	⁺ 2.6	⁺ 2.3	⁺ 2.5	⁺ 2.6	⁺ 2.3	⁺ 2.5	+2.6	+2.2	+2.2	⁺ 2.5	⁺ 2.1	⁺ 1.8	+1.5	4
		+0.1	+0.2	+0.3	+0.6	⁺ 1.0	⁺ 1.1	⁺ 1.3	+1.4	⁺ 1.5	⁺ 1.6	⁺ 1.6	⁺ 1.9	+2.0	⁺ 2.0	⁺ 1.9	⁺ 2.0	+2.0	⁺ 2.1	⁺ 2.1	+2.0	⁺ 1.8	⁺ 1.7	⁺ 1.5	⁺ 1.7	⁺ 1.6	+
- X		+0.1	⁺ 0.1	+0.2	+0.3	⁺ 0.6	+0.9	⁺ 1.2	+1.3	⁺ 1.4	⁺ 1.6	⁺ 1.7	⁺ 1.8	⁺ 1.9	⁺ 1.9	+2.0	+2.0	⁺ 2.1	+2.2	+2.2	+2.0	+1.8	+1.8	+1.6	+ 1.8	+1.7	+
		0.1	+0.1	+0.2	+0.2	+0.4	⁺ 0.8	⁺ 1.2	+1.4	⁺ 1.6	⁺ 1.7	⁺ 2.0	⁺ 2.0	⁺ 2.1	⁺ 2.2	⁺ 2.3	⁺ 2.1	⁺ 2.2	+2.3	⁺ 2.3	⁺ 2.1	⁺ 1.9	⁺ 1.8	⁺ 1.8	⁺ 2.1	⁺ 2.1	-
		+0.1	+0.1	+0.1	+0.2	+0.4	+0.8	⁺ 1.2	+1.5	⁺ 1.7	+1.9	+2.0	⁺ 2.3	2.6	⁺ 2.6	+2.2	⁺ 2.3	+2.4	+2.4	+2.4	⁺ 2.2	⁺ 2.1	1.9	+2.0	+2.6	+2.6	7
		+01	⁺ 0.1	+0.1	⁺ 0.2	+0.4	+0.8	⁺ 1.2	+1.5	⁺ 1.8	+2.1	⁺ 2.1	⁺ 2.6	3.1	+29	⁺ 2.4	⁺ 2.5	+2.5	⁺ 2.5	⁺ 2.5	+2.4	+2.2	2.1	+2.1	⁺ 3.1	⁺ 3.2	4
4		⁺ 0.	⁺ 0.1	+0.1			+0.8											+2.6	+2.7	+2.7	⁺ 2.5	⁺ 2.3	2.3	+2.4		⁺ 3.6 <u>⊓ws@30</u>	
		⁺ 0.1	+0.1	⁺ 0.1	0.2	⁺ 0.5	⁺ 0.9	⁺ 1.3	+1.7	⁺ 2.0	2.3	⁺ 2.5	+2.6	3.9	+2.9	⁺ 2.7	⁺ 2.8	⁺ 2.8	+2.9	⁺ 2.8	⁺ 2.7	⁺ 2.5	2.4	+2.4	+3.7	⁺ 3.7	-
		⁺ 0.1	⁺ 0.1	+0.1	+0.2	+0.4	+0.9	⁺ 1.4	+1.7	⁺ 2.0	+2.3	⁺ 2.5	⁺ 3.1	+3.9	⁺ 3.5	⁺ 2.7	⁺ 2.8	+2.8	+2.9	⁺ 2.9	⁺ 2.8	⁺ 2.5	+2.4	+2.5	⁺ 3.6	⁺ 3.7	-
		+0.1	⁺ 0.1	+0.1	+ <mark>0.2</mark>	0.4	+1.0	⁺ 1.5	+1.8	⁺ 2.1	+2.4	+2.4	2.9	⁺ 3.7	⁺ 3.3	⁺ 2.7	⁺ 2.9	+2.9	⁺ 3.0	⁺ 3.0	⁺ 2.9	⁺ 2.7	⁺ 2.5	⁺ 2.4	⁺ 3.3	⁺ 3.4	
		1	+0.1	+0.1	+0.2	+0.5	⁺ 1.0	⁺ 1.6	⁺ 1.9	⁺ 2.1	⁺ 2.4	⁺ 2.6	⁺ 2.8	⁺ 3.3	⁺ 3.1	⁺ 2.8	⁺ 2.8	⁺ 3.0	⁺ 3.3	⁺ 3.3	⁺ 3.0	⁺ 2.7	⁺ 2.5	⁺ 2.5	⁺ 3.1	⁺ 3.1	-
			+0.1	+ GPM AT	+ моз	+0.5	+1.1	⁺ 1.7	+2.0	⁺ 2.1	⁺ 2.4	⁺ 2.8	⁺ 2.7	⁺ 3.1	⁺ 2.9	⁺ 3.0	⁺ 2.9	⁺ 3.0	+3.4	⁺ 3.5	⁺ 3.2	⁺ 2.8	⁺ 2.8	+2.6	+2.8	+2.9	-
			+0.1	+0.1	+0.2	⁺ 0.5	+1.1	⁺ 1.6	+2.0	+2.2	⁺ 2.4	+2.6	⁺ 2.9	⁺ 3.1	⁺ 3.0	⁺ 3.1	⁺ 2.9	⁺ 3.0	⁺ 3.3	⁺ 3.5	⁺ 3.3	⁺ 2.8	⁺ 2.7	⁺ 2.8	⁺ 2.9	⁺ 3.0	4
	/		+0.1	+0.1							/															⁺ 3.3	
	° **		+0.1	0.1									⁺ 3.0								+2.9		+2.7			⁺ 3.5	
	0		+0.1	+01				-					⁺ 3.1								⁺ 2.8		+2.6		П.	⁺ 3.7	30
			0.1	0.1									2.8				2.7				+2.7		+2.5			⁺ 3.7	
		1	+0.1-		\																					⁺ 3.4	
			1 N	⁺ 0.1									2.5													+2.9	
				0.1																						⁺ 2.4	
	-		wv	\uparrow°	+0.2																					⁺ 2.0	
				0.1																						⁺ 1.7	
				0.1	+0.2 +0.1	1	0.6 ⁺ 0.5		0.9 +0.7																	+ 1.5 + 1.3	
			\	\\K	+0.1																					1.3 +1.1	
				Ч	0.1		⁺ 0.4																			1.1 +0.8	
				w ^O	0.1	0.2 +0.2							0.8 ⁺ 0.7													0.8	
				Ow		0.2	þ						0.7 ⁺ 0.6										0.0	0.0		- U.Z	
			\			0.2	+05						+ 0.5							0.5	- Contractor	-	0.1			- n '	F
ht Loss ⁻ actor	Watta	age					+ 0.1	/	\				+0.3			0.4	+0.1						NW	ER	LE	ED	•
0.9		188				Ŵ			+0.2					+0.2					_			50	11				
										-Q-																	

 $\frac{2}{60}$ condition wall + 0.2 + 0.2 + 0.0 + 0.1 + 0.2

0.0

© 2019	Dorking	and	\A/;II
⊎ Z019	Perkins	anu	VVIII

SHEET NUMBER

E01-02P

2218 Bryan St., Suite 200

www.perkinswill.com

CONSULTANTS

LA FUESS PARNTERS

DALLAS, TX 75201 LANDSCAPING

DALLAS, TX 75243

01/07/2020

EXPANSION &

ISSUE CHART

DATE

SP2019-051

147381.000 TITLE

ISSUE

PROJECT

CONTRACTOR

CIVIL


TX 75243

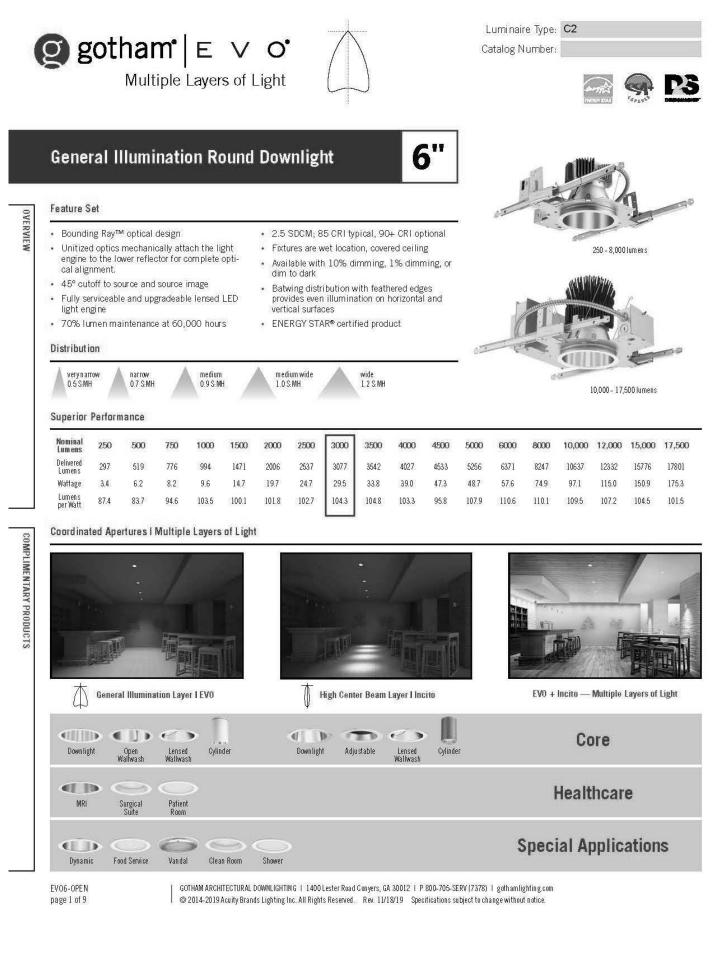
MEF

75206 OWNER

STRUCTURAL

Dallas, TX 75201 t 214.283.8700 f 214.283.8701





INTARY PRODUCTS	General Illumination Layer I EV0 Image: Conter Beam Layer I Incito	EVO + Incito — Multiple Layers of Light		
	Downlight Open Lensed Cylinder Downlight Adjustable Lensed Wallwash Wallwash	Core		
	MRI Surgical Patient Suite Room	Healthcare		
	Dynamic Food Service Vandal Clean Room Shower	Special Applications		
	EV06-OPEN GOTHAM ARCHITECTURAL DOWNLIGHTING I 1400 Lester Road Convers, GA 30012 I P 806-705-SERV @ 2014-2019 Acuity Brands Lighting Inc. All Rights Reserved. Rev. 11/18/19 Specifications subjection Image: Second Converse			
ORDERING INFOR	A + Capable options indicated by this color background. Design25hip Quick Ship Program: Options in green text quilify for Design25hip Options in dire entry to this. Refer to Design25hip Options on onder entry to this. Refer order Quantity: 100 units; 50 for Chicago Plenum. EXAMPLE: EVO6 35/150 AR MWD LSS MVOLT EZ1	Luminaire Type:		RECEPT
MATION	Series Color Temperature Nominal Lumen Values Reflector & Flange Color EV06 27/ 2700 K 02 250 lumens 40 4000 lumens 30/ 3000 K 05 500 lumens 45 4500 lumens PR Pewter 40/ 4000 K 10 1000 lumens 60 6000 lumens GR Gold 50/ 5000 K 15 1500 lumens 80 8000 lumens BR Gld 20 2000 lumens 100 1000 lumens 80 8000 lumens WR1 White 20 2000 lumens 100 10000 lumens 1000 lumens BR1 Black 20 2000 lumens 150 1500 lumens 150 15000 lumens 30 3000 lumens 150 1500 lumens 175 17500 lumens	Trim Style Distribution (blank) Self-flanged VND Very Narrow (0.5 s/mh) FL Flangeless ND Narrow (0.7 s/mh) MO Medium (0.9 s/mh) MWD Medium Wide (1.0 s/mh) bial WD Wide (1.2 s/mh)		
	Finish Voltage Driver4 LSS Semi-specular MV0LT 6Z1 0-10V driver dims to 10% LD Matte-diffuse 120 6Z1 0-10V driver dims to 1% LS Specular 277 EZ10 eIdoLED 0-10V ECOdrive. Linear dimming to 10% min. EZ EZ1 eIdoLED 0-10V ECOdrive. Linear dimming to 11% min. EZB eIdoLED 0-10V SOLOdrive. Logarithmic dimming to <1%.	ECOS2 ⁵ Lutron [®] Hi-Lume [®] 2-wire forward-phase driver. Min- imum dimming level 1%, 120V only. Minimum 1000 lumens/Maximum 4000 lumens. ECOD ⁵ Lutron Ecosystem digital Hi-Lume 1% soft-on, fade to black. Max: 4000LM.	+ 15.0 + 16.1 + 13.3 + 16.1 + 13.9 + 18.5 + 9.9 + 2.2 + 2.0 + 17.9 + 14.6 + 2.3 + 10.0 * 4 * 3.8 + 1.5 + 1.8 + 1.0 * 4 * 3.8 + 1.5 + 1.8 + 1.0 * 4 * 3.8 + 1.5 + 1.4 9 * 2.0 * 3.8 + 1.5 + 1.9 * 1.8 + 1.0 * 1.8 + 1.9 * 1.8 + 1.9 * 1.8 + 1.9 * 1.8 + 1.9 * 1.8 + 1.9 * 1.8 + 1.9 * 1.8 + 1.9 * 1.8 + 1.9 * 1.9 * 1.9 * 1.9 * 1.9 * 1.9 * 1.9	
	Control Interface Options NLT ⁶ nLight® dimming pack controls SF Single fuse. Specify 120V or 277V. NLTER2 ^{3,0} nLight® dimming pack controls emergency circuit TRW ¹ White painted flange NLTAIR2 ³² nLight® AIR enabled EL Emergency battery pack, 10W, with integral test switch NLTAIRER2 ^{3,0} nLight® AIR enabled emergency ELR Emergency battery pack, 10W, with self-diagnostics, with EXA1 XPoint Wireless, eldoLED driver. Logarithmic dimming to dark ELRSD Emergency battery pack, 10W, with self-diagnostics, rer EXAB XPoint Wireless, eldoLED driver. Logarithmic dimming to dark ElowCPR Emergency battery pack, 10W Constant Power, CA Title 2	th remote test switch tegral test switch mote test switch 20 compliant with 20 compl	$\begin{array}{c c c c c c c c c c c c c c c c c c c $	
	remole test switch	brands. Refer to RRL for complete nomenclature	* 18. 6 29.1.9 * 24.7 * 27.8 * 27.4 * 25.6 26.2 * 28.3 * 27.6 * 25.5 * 26.1 * 28.0 * 26.8 * 23.6 20.7 C2 @ 15.5' * 16.0 * 18.5 * 21.1 * 24.0 * 23.7 * 21.9 * 21.7 * 22.4 * 24.5 * 23.8 * 22.0 * 21.7 * 22.4 * 24.2 * 23.1 * 20.0 * 117.6 * 18.7 * 15.5 * 17.7 * 19.6 * 19.5 * 18.4 * 18.1 * 18.8 * 20.0 * 19.6 * 18.5 * 18.1 * 18.7 * 19.8 * 19.0 * 16.9 * 14.8	1ED058
	ACCESSORIES – order as separate catalog numbers (shipped separately) SCA6 Sloped ceiling adapter. Degree of slope must be specified (5D, 10D, 15D, 20D, 25D, 30D). Ex: SCA6 10D. Refer CTA4-8 YKHL Ceiling thickness adapter for 10,000LM and above (extends mounting frame to accommodate ceiling thickness of the state of t	ess up to 5"). Adds4" to fixture height.		
	2. Not available with emergency battery pack options. feed. 3. Supplied with factory installed step down transformer. 10. Fixture begins at 80% light level 4. Refer to <u>TECH-240</u> for compatible dimmers. EZ10 and EZ1 drivers. 5. Not available with nLight® and XPoint options. 11. 12,000LM max with EL or nLight 6. Specify voltage. For use with different reflector finish only (i.e. AR, PR, WTR, GR options). Not applicable with WR (white reflector) or FL (flangeless) option. 12. Only available DOCLM - 15,000 13. Not available DALI or DMX driver 13. Not available DALI or DMX driver		Statistics Description Symbol Avg Max Min Max/Min Avg/Min Calc Zone #1 + 24.0 fc 33.2 fc 3.8 fc 8.7:1 6.3:1 SITE PLAN - CANOPY - PHOTOMETRICS	9 <u></u>
	S. For use with different reflector finish only (i.e. AR, PR, WTR, GR op- tions). Not applicable with BR (black reflector) or FL (flangeless) option. EV06-OPEN GOTHAM ARCHITECTURAL DOWNLIGHTING 1400 Lester Road Convers, GA 30012 P 800-705-SERV (© 2014-2019 Acuity Brands Lighting Inc. All Rights Reserved. Rev. 11/18/19 Specifications subject		1/8" = 1'-0"	



SI/A

PROJECT # 19281

TEXAS REGISTERED ENGINEERING FIRM F-6872

Perkins&Will

2218 Bryan St., Suite 200 Dallas, TX 75201 t 214.283.8700 f 214.283.8701 www.perkinswill.com

CONSULTANTS

CIVIL RAYMOND L. GOODSON JR., INC.

12001 N CENTRAL EXPY SUITE 300 DALLAS, TX 75243 STRUCTURAL LA FUESS PARNTERS 3333 LEE PKWY #300, DALLAS, TX 75219

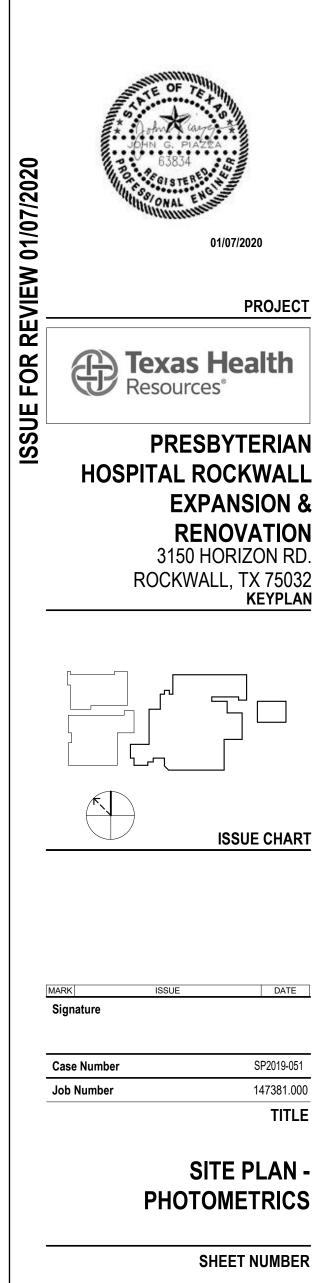
> MEP SW ASSOCIATES CONSULTING 1700 PACIFIC AVENUE, STE 2100 DALLAS, TX 75201

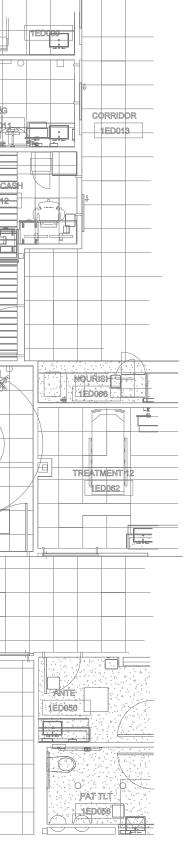
LANDSCAPING KENDALL LANDSCAPE ARCHITECTRE 8150 N CENTRAL EXPY #701, DALLAS, TX 75206 OWNER

> TEXAS HEALTH RESOURCES 9300 AMBERTON PKWY, SUITE 1000,

DALLAS, TX 75243 CONTRACTOR ROGERS-O'BRIEN CONSTRUCTION

1901 REGAL ROW, DALLAS, TX 75235





E01-03P

© 2019 Perkins and Will



CITY OF ROCKWALL

PLANNING AND ZONING COMMISSION CASE MEMO

PLANNING AND ZONING DEPARTMENT 385 S. GOLIAD STREET • ROCKWALL, TX 75087 PHONE: (972) 771-7745 • EMAIL: PLANNING@ROCKWALL.COM

Planning and Zoning Commission
January 14, 2020
David Hughes; Integrity Group, LLC
SP2019-052; PD Site Plan for Lot 1, Block A, Ladera Rockwall Addition

SUMMARY

Discuss and consider a request by David Hughes of Integrity Group, LLC on behalf of John Delin of RW Ladera, LLC for the approval of a site plan for an amenities center for the Ladera of Rockwall Subdivision being a 37.80-acre parcel of land identified as Lot 1, Block A, Ladera Rockwall Addition, City of Rockwall, Rockwall County, Texas, zoned Planned Development District 85 (PD-85) for Single-Family 7 (SF-7) District land uses, situated within the SH-205 By-Pass Overlay (SH-205 BY-OV) District, generally located at the northeast corner of the intersection of SH-66 and John King Boulevard, and take any action necessary.

BACKGROUND

The majority of Planned Development District 85 (PD-85) was annexed into the City of Rockwall and zoned Agricultural (AG) District on March 16, 1998 by Case No. A1998-001 (Ordinance No. 98-10). The remainder of the Planned Development District was annexed on March 2, 1960 by Case No. A1960-001 (Ordinance No. 60-01). In 2007-2008, the City of Rockwall acquired a portion of this property for the future right-of-way for John King Boulevard. This divided the property into two (2) tracts of land, a 9.894-acre tract of land on the west side of John King Boulevard (i.e. Tract 1) and a 28.011acre tract of land on the east side of John King Boulevard (i.e. Tract 2, which is a portion of the subject property). On October 16, 2017, the City Council approved Planned Development District 85 (PD-85) [Ordinance No. 17-55] establishing limited General Retail (GR) District land uses on Tract 1, and Single-Family 7 (SF-7) District land uses for a single-family, age-restricted community on Tract 2. On August 6, 2018, the City Council approved an amendment to Planned Development District 85 (PD-85) [i.e. Ordinance No. 18-32] amending the concept plan and incorporating an additional 9.762-acres in the existing 37.932-acre single-family, age restricted development (i.e. the subject property). This amendment created a 47.694-acre Planned Development District (i.e. PD-85), and allowed an additional 38 single-family residential units, which increased the total number of units permitted on the subject property to 122 single-family units.

PURPOSE

On December 12, 2019, the applicant David Hughes of Integrity Group, LLC submitted an application requesting the approval of a PD site plan (*i.e. site plan, landscape and hardscape plan*) for the tract of land on the east side of John King Boulevard (*i.e. Tract 2*) for the purpose of developing an agerestricted master planned community consisting of 122 single-family homes that will be developed in a condominium regime (*i.e. the single-family homes will be individually owned but will be situated on a single lot owned and maintained by the homeowner's association*). The submitted site plan also includes building elevations and a site layout for the amenities center.

ADJACENT LAND USES AND ACCESS

The subject property is located on the east side of John King Boulevard, north of SH-66. A more detailed description of the adjacent land uses is as follows:

- <u>North</u>: Directly north of the subject property is a vacant, 15.935-acre parcel of land zoned Agricultural (AG) District. Beyond this is FM-1141, which is identified as a M4D (*minor collector, four [4] lane, divided roadway*) on the City's *Master Thoroughfare Plan*. North of this thoroughfare is a single-family subdivision, which is situated outside the City's limits.
- <u>South</u>: Directly south of the subject property is Williams Street (*i.e. current alignment of SH-66*), which is identified as a *Minor Collector* on the City's *Master Thoroughfare Plan*. Beyond this thoroughfare is a portion of a 28.8836-acre tract of land, which is vacant and zoned Planned Development District 71 (PD-71) for limited Commercial (C) District land uses.
- <u>East</u>: Directly east of the subject property is the remainder of the 65.274-acre tract of land (*i.e. less the 9.789-acres of land that was incorporated into Planned Development District 85 [PD-85]*) that is a portion of a larger 148.825-acre tract of land that is zoned Agricultural (AG) District. Situated on the property is an accessory building. Beyond this are various tracts of land zoned Agricultural (AG) District.
- <u>West</u>: Directly west of the subject property is John King Boulevard, which is identified as a P6D (*principal arterial, six [6] lane, divided roadway*) on the City's *Master Thoroughfare Plan*. Beyond this is the 9.894-acre tract of land (*i.e. Tract 1*) that makes up the remainder of Planned Development District 85 (PD-85).

DENSITY AND DIMENSIONAL REQUIREMENTS

The Ladera Rockwall Addition is a master planned community that will be composed of 122 singlefamily residential homes that are age-restricted. The senior living community will consist of singlefamily homes setup in a condominium regime (i.e. the single-family homes were individually owned but were situated on a single lot owned and maintained by the homeowner's association). The 122 singlefamily lots will have minimum artificial lot sizes of: [1] 42' x 77', [2] 44.5' x 80', [3] 54' x 60' (or a minimum of 1,600 SF) and [4] 64' x 50' (or a minimum of 2,100 SF), and the development will have a gross residential density of 3.2 units per acre. The plan shows the addition of a five (5) foot trail system along the north side of SH-66 within in 20-foot landscape buffer and a ten (10) foot trail along the east side John King Boulevard (i.e. on the western boundary of the subject property) within a 50-foot landscape buffer. The trail system along John King Boulevard will include a trail enhancement situated at the entrance to the development. The addition of a pickle ball court, pool area, cabanas, fire pit, arbors, putting green, and primary and secondary activity centers are included with the site plan for the proposed development. The submitted site plan, landscape plan, and hardscape plan generally conform to the technical requirements contained within Planned Development District 85 (PD-85) and the Unified Development Code (UDC) for a property located within a PD-85. A summary of the density and dimensional requirements for the subject property are as follows:

Minimum Lot Width	1,500'
Minimum Lot Depth	490'
Minimum Lot Area	28.0-Acres
Minimum Setback Adjacent to John King Boulevard	86'
Minimum Setback Adjacent to SH-66	20'
Minimum Setback Adjacent to the Eastern & Northern Property Lines	10'

Minimum Setback from a Private Street ⁽¹⁾⁽²⁾⁽³⁾	15'
Minimum Side Yard Distance Between Units	6'
Minimum Side Yard Setback from a Private Street ⁽¹⁾⁽²⁾	10'
Minimum Rear Yard Distance Between Units	20'
Maximum Height	35'

General Notes:

This setback shall be measured from the back of curb.

Variances of up to five (5) feet may be granted by the Director of Planning and Zoning on a case-by-case basis for artificial lots on curve-linear streets.

3. The minimum length of a driveway shall be 20-feet as measured from the edge of the approach to the garage door

Unit Type	Unit Dimensions	Minimum Unit Size (SF)	Dwelling Units (#)	Dwelling Units
1	44.5' x 80'	1,600 SF	20	15.48%
2&3	42' x 77'	1,600 SF	31	59.52%
4	54' x 60'	1,600 SF	41	16.67%
5	64' x 50'	2,100 SF	6	08.33%
		Total Units:	122	

Table 2.1 Housing Unit Breakdown

TREESCAPE PLAN

On July 1, 2019, the City Council unanimously approved an Alternative Tree Mitigation Settlement Agreement in the amount of \$50,000.00 to be paid into the City's Tree Fund regarding 699.5 caliper inches being removed from the subject property and for the installation of an off-site sanitary sewer line for the development. The applicant, John Delin of R. W. Ladera, LLC, requested the Alternative Tree Mitigation Settlement Agreement in conjunction with the Ladera of Rockwall Addition for the purpose of offsetting a portion of the required tree mitigation. This balance will be required to be settled prior to the issuance of any houses on the property. This tree mitigation will need to be settled prior to the issuance of building permits.

CONFORMANCE WITH THE CITY'S CODES

Planned Development District 85 (PD-85) establishes density and dimensional requirements that regulate this development for the Single-Family 7 (SF-7) District land uses. Based on the site plan, which depicts the landscape, hardscape, and amenities plan the applicant is in conformance with PD-85 (i.e. Ordinance No. 18-32).

PARKS AND RECREATIONS BOARD RECOMMENDATION

On April 2, 2019, the Parks and Recreation Board approved a recommendation to accept the final plat as presented. It should be noted that the Parks and Recreation Board assessed park fees for Park District No. 8 for the 122 single-family residential lots in the amount of \$125,660.00 [i.e. cash in lieu of land fees = \$51,854.00 & pro-rata equipment fees = \$63,806.00]. In addition, the Parks and Recreation Board recommended the applicant provide a ten (10) foot concrete trail along the east side of John King Boulevard, and a five (5) foot concrete sidewalk along the north side of SH-66.

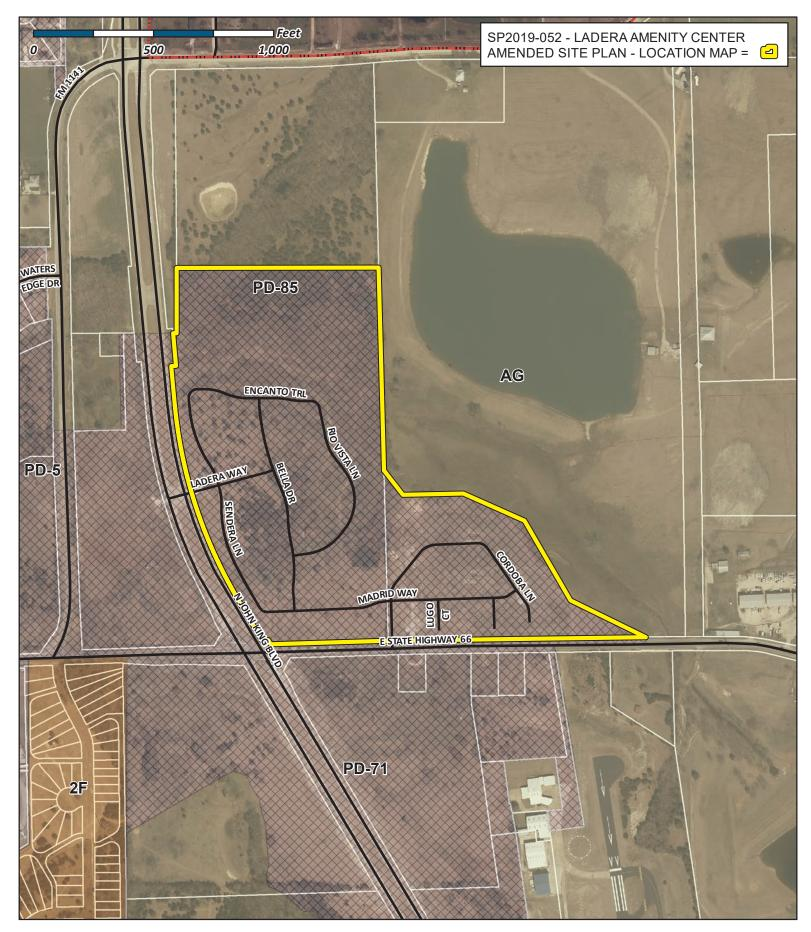
ARCHITECTURAL REVIEW BOARD (ARB)

On December 30, 2019, the Architectural Review Board (ARB) did not meet due to lack of a quorum; therefore, the ARB will provide the Planning and Zoning Commission with recommendations at the January 14, 2020 Planning and Zoning Commission meeting.

CONDITIONS OF APPROVAL

If the Planning and Zoning Commission chooses to approve the site plan for the *Ladera Rockwall Addition*, then staff would propose the following conditions of approval:

- (1) The applicant shall be responsible for maintaining compliance with the conditions contained within the *Planned Development No. 85 (PD-85)District* ordinance (*i.e. Ordinance No. 18-32*);
- (2) The development shall be required to adhere to the recommendations made at the April 2, 2019 Parks and Recreations Board meeting as noted in staff's report; and,
- (3) Any construction resulting from the approval of this site plan shall conform to the requirements set forth by the Unified Development Code (UDC), the International Building Code (IBC), the Rockwall Municipal Code of Ordinances, city adopted engineering and fire codes and with all other applicable regulatory requirements administered and/or enforced by the state and federal government.





City of Rockwall Planning & Zoning Department 385 S. Goliad Street Rockwall, Texas 75032

(P): (972) 771-7745

(W): www.rockwall.com

The City of Rockwall GIS maps are continually under development and therefore subject to change without notice. While we endeavor to provide timely and accurate information, we make no guarantees. The City of Rockwall makes no warranty, express or implied, including warranties of merchantability and fitness for a particular purpose. Use of the information is the sole responsibility of the user.





DEVELOPMENT APPLICATION

Please check the appropriate box below to indicate the type of development request [SELECT ONLY ONE BOX]:

City of Rockwall Planning and Zoning Department 385 S. Goliad Street Rockwall, Texas 75087

- STAFF USE ONLY PLANNING & ZONING CASE NO.

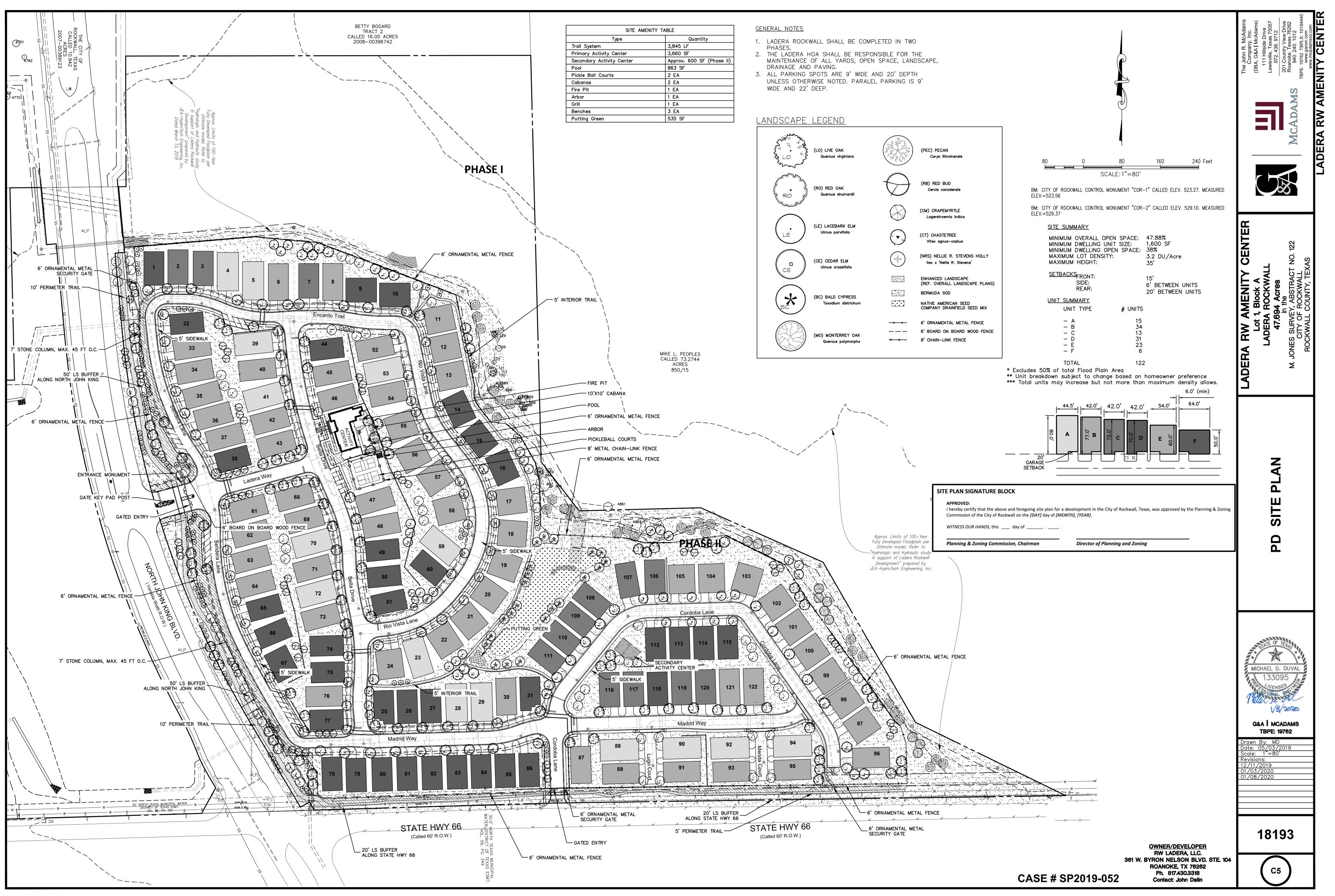
<u>NOTE:</u> THE APPLICATION IS NOT CONSIDERED ACCEPTED BY THE CITY UNTIL THE PLANNING DIRECTOR AND CITY ENGINEER HAVE SIGNED BELOW.

DIRECTOR OF PLANNING:

CITY ENGINEER:

s: Engli

 [] Preliminary Pl [] Final Plat (\$300.1 [] Replat (\$300.1 [] Amending or [] Plat Reinstate Site Plan Applicati [] Site Plan (\$250 	5100.00 + \$15.00 Acre) ¹ lat (\$200.00 + \$15.00 Acre) ¹)0.00 + \$20.00 Acre) ¹ 00 + \$20.00 Acre) ¹ Minor Plat (\$150.00) ment Request (\$100.00)		<pre>Zoning Application Fees: [] Zoning Change (\$200.00 + \$15.00 Acre) ¹ [] Specific Use Permit (\$200.00 + \$15.00 Acre) ¹ [] PD Development Plans (\$200.00 + \$15.00 Acre) ¹ Other Application Fees: [] Tree Removal (\$75.00) [] Variance Request (\$100.00) Notes: ¹: In determining the fee, please use the exact acreage when multiplying by the per acre amount. For requests on less than one acre, round up to one (1) acre.</pre>					
PROPERTY INFO	ORMATION [PLEASE PRINT]							
Address	900 N. John King Blud	١.	Rockwall, TK 75087					
Subdivision	Ladera Rockwall Phas 1		Lot 1 Block A					
General Location	Corner of John King Blud		2 Highway 66					
	LAN AND PLATTING INFORMATION [PLEAS	SE PF	RINT]					
Current Zoning	Plan Development		Current Use SF - 7					
Proposed Zoning	1		Proposed Use					
Acreage	37,80 Lots [Current]		D Lots [Proposed] 122					
[] <u>SITE PLANS AND</u> process, and failu	PLATS: By checking this box you acknowledge that due to the to address any of staff's comments by the date provided on	the ; n the	passage of <u>HB3167</u> the City no longer has flexibility with regard to its approval					
			K THE PRIMARY CONTACT/ORIGINAL SIGNATURES ARE REQUIRED]					
[] Owner	RW Ladera, LLC		MApplicant Integrity Group, LLC					
Contact Person			Contact Person David Hughes					
Address	361 W. Byron Nelson Blid.		Address 361 W. Burron Nelsom Rud					
	Ste 204 '		Address 361 W. Byron Nelson Blud. Ste 204					
City, State & Zip	Roanoke, Th 76262	Ci	ty, State & Zip Roanoke, TR 76262					
Phone	817-932-0330		Phone 214-897-1883					
E-Mail	John @ integrity groups.com	0	E-Mail davidh eintegritygroups.ur					
NOTARY VERIFIC Before me, the undersig	NOTARY VERIFICATION [REQUIRED] Before me, the undersigned authority, on this day personally appeared John Delin [Owner] the undersigned, who stated the information on this application to be true and certified the following:							
"I hereby certify that I am the owner for the purpose of this application; all information submitted herein is true and correct; and the application fee of \qquad , to cover the cost of this application, has been paid to the City of Rockwall on this the 224 day of December , 20 12 . By signing this application, I agree that the City of Rockwall (i.e. "City") is authorized and permitted to provide information contained within this application to the public. The City is also authorized and permitted to reproduce any copyrighted information submitted in conjunction with this application, if such reproduction is associated or in tesponse to a tequest for public information."								
Given under my hand an	d seal of office on this the 12th day of Decem k	<u>e</u>						
	Owner's Signature	M	AUATAN MA Notary ID 130569133					
Notary Public in a	Notary Public in and for the State of Texas My Commission Expires 03/07-120							



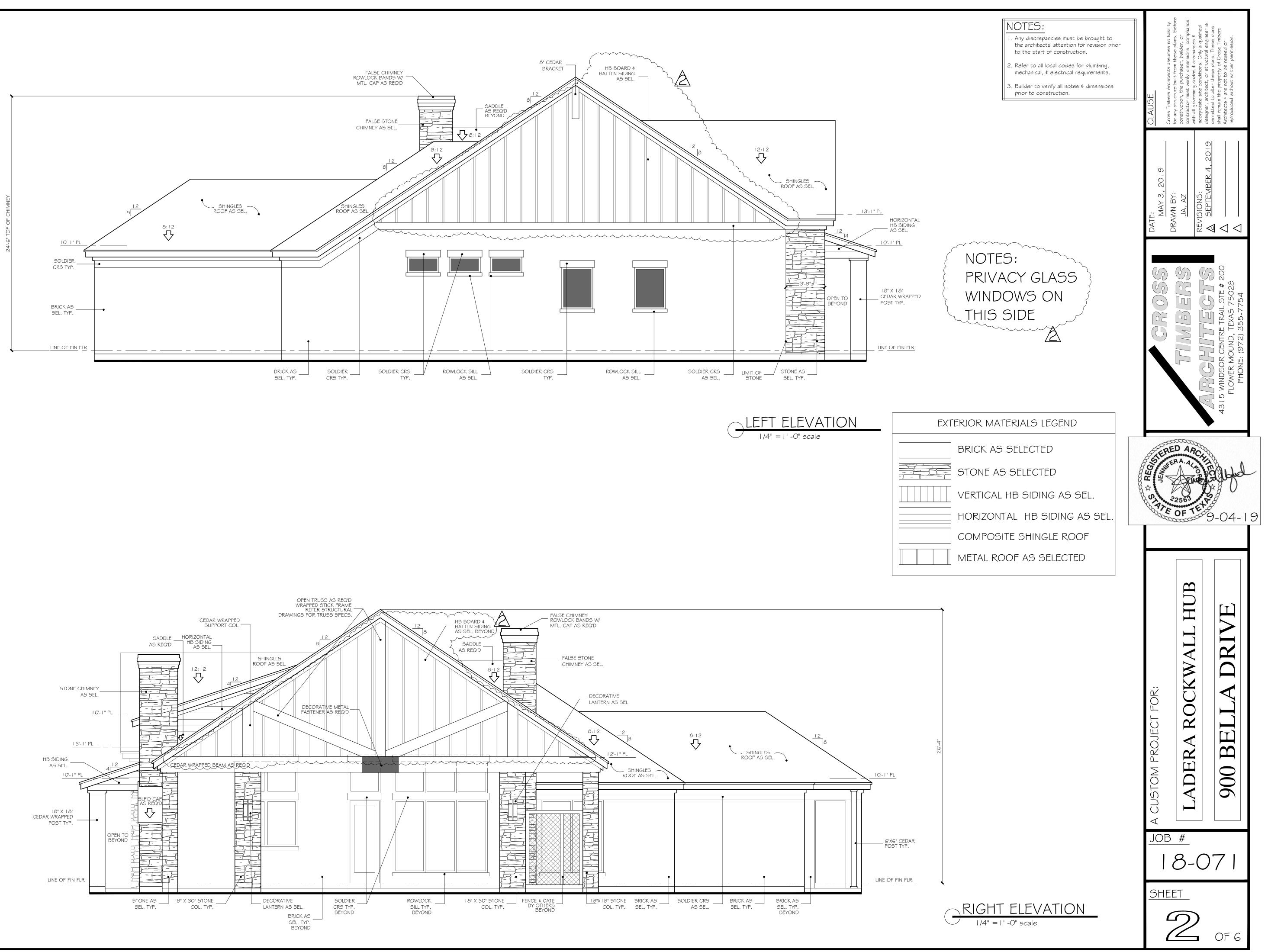
Z: \2018\18193\Drawings\FP & Const Plans\SHEETS\18193 SITE I: 1/8\2020 8:22 AM, by Cox, Verity, Soved: 1/8\2020 8:21 AM,

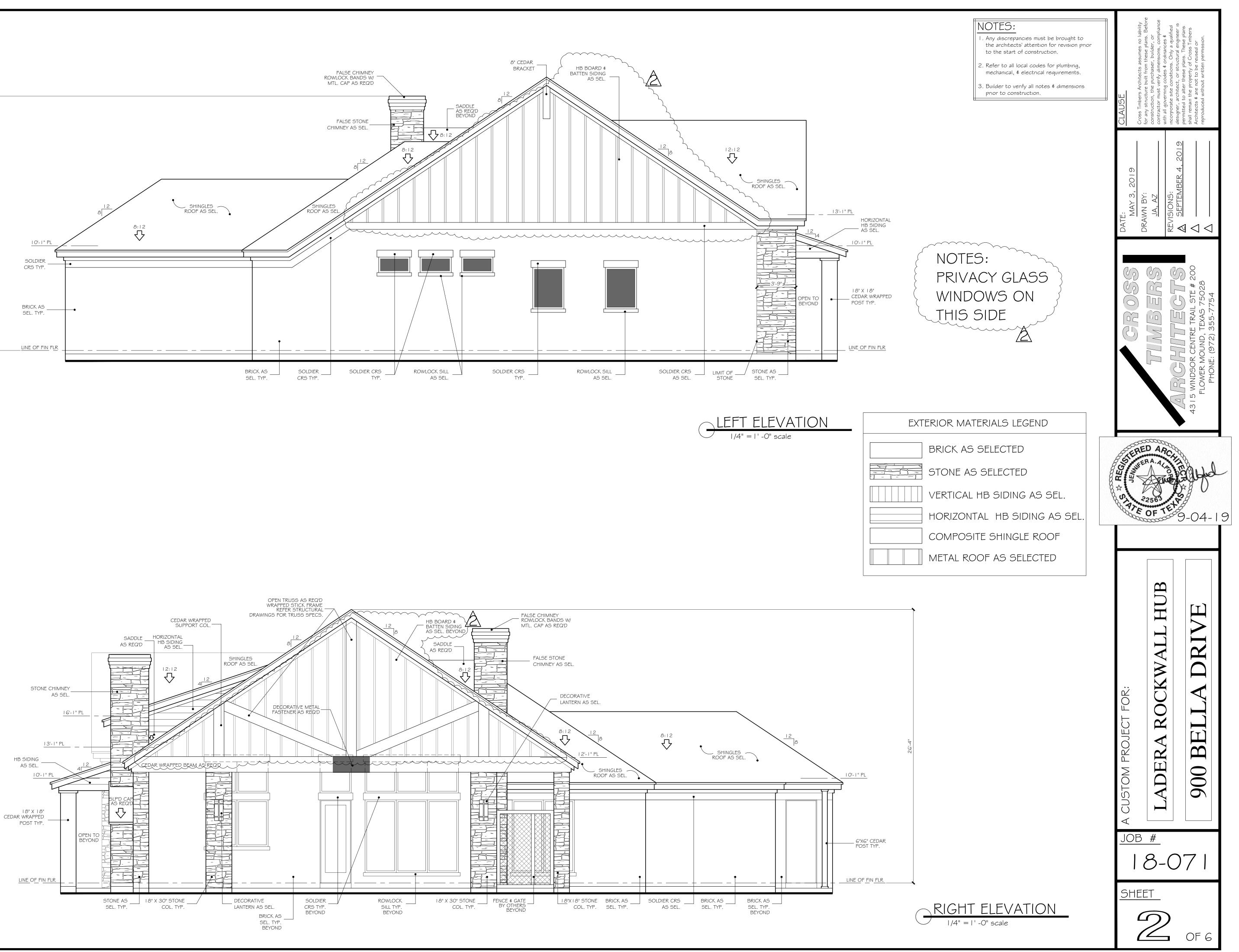




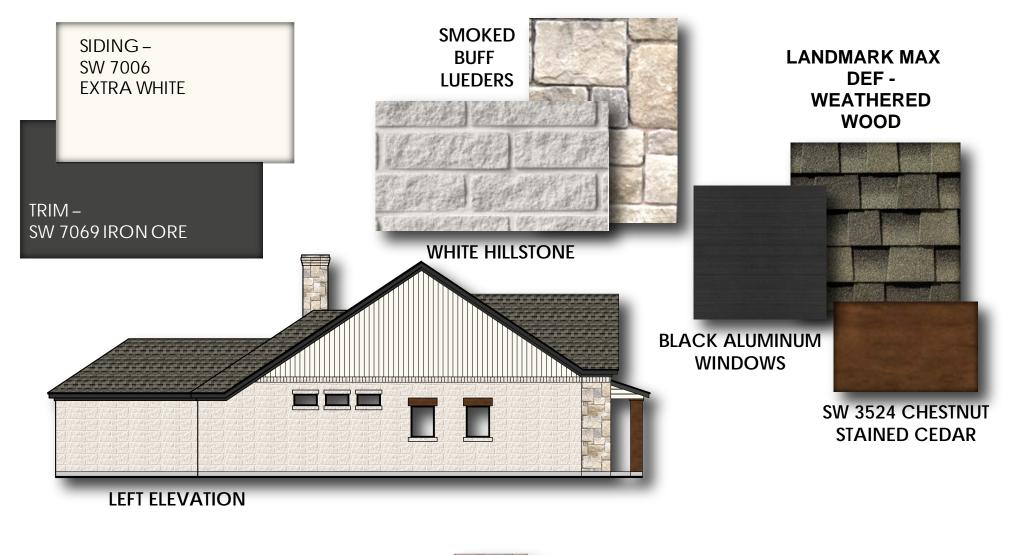


CASE # SP2019-052



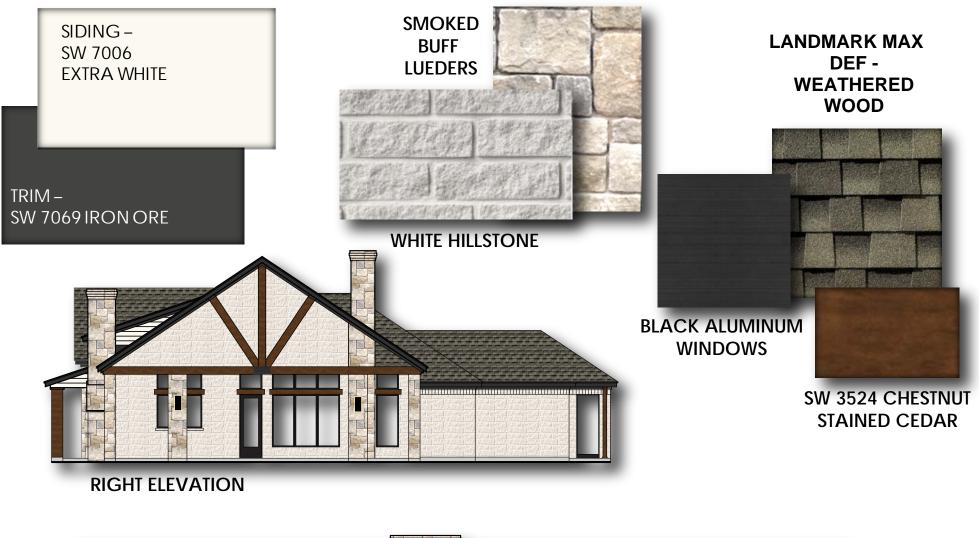


CASE # SP2019-052





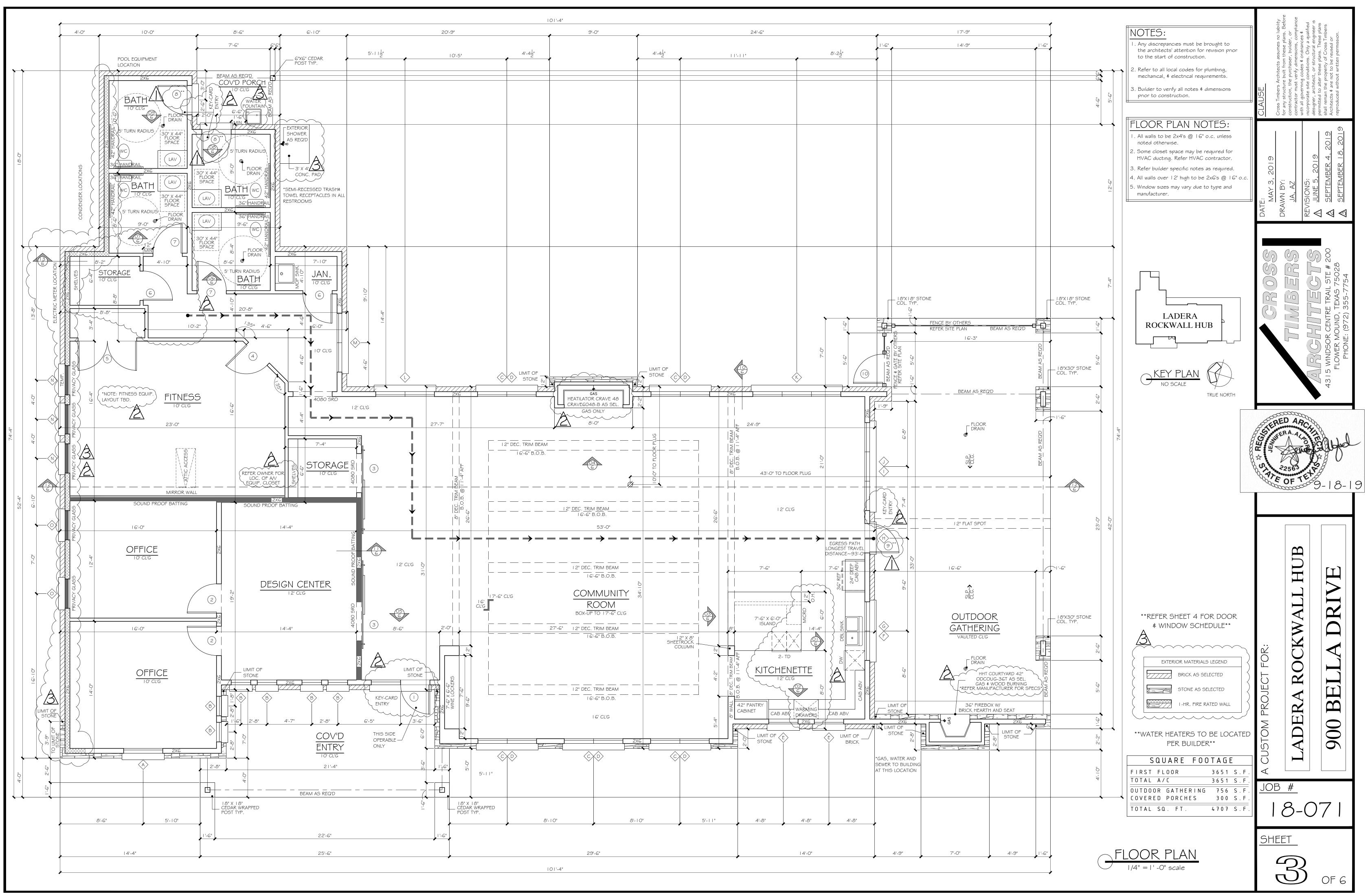
CASE # SP2019-052






REAR ELEVATION

CASE # SP2019-052



CASE # SP2019-052



CASE # SP2019-052