

Kristy Teague, City Secretary

## **ROCKWALL CITY COUNCIL NOTICE OF A QUORUM**

Monday, December 16, 2024 – 4:30 p.m.

## City Hall Council Chambers – 385 S. Goliad Street - Rockwall, TX 75087 PRESENTATION REGARDING COOPERATIVE EFFORTS BETWEEN THE ROCKWALL POLICE DEPARTMENT (RPD) AND FEDERAL PARTNER

A quorum of members of the Rockwall City Council will be present at this presentation; however, it is anticipated to be informative in nature only, so neither formal deliberation of city business nor formal action on the part of members of Council will transpire. Furthermore, no minutes will be prepared related to this event.
Writer Taggue City Conneton for the City of Daglovall Tagge do houghy portify that this matical vacance marked at City Unit
kristy Teague, City Secretary for the City of Rockwall, Texas, do hereby certify that this notice was posted at City Hall, in a place readily accessible to the general public at all times, on the 13th day of December, 2024 at 4:00 PM and remained so posted for at least 72 continuous hours preceding the scheduled time of said event.

Date Removed



#### ROCKWALL CITY COUNCIL MEETING

#### Monday, December 16, 2024 - 5:15 PM

City Hall Council Chambers - 385 S. Goliad St., Rockwall, TX 75087

#### I. Call Public Meeting to Order

#### II. Executive Session

The City of Rockwall City Council will recess into executive session to discuss the following matter as authorized by chapter 551 of the Texas government code:

- Discussion regarding possible sale/purchase/lease of real property in the vicinity of SH-66, pursuant to Section §551.072 (Real Property) and Section §551.071 (Consultation with Attorney)
- **2.** Discussion regarding (re)appointments to city boards and commissions, pursuant to §551.074 (Personnel Matters).
- **3.** Discussion regarding possible land lease agreement for a cellular communication tower on real property owned by the City of Rockwall in the vicinity of Henry Chandler Drive, pursuant to Section §551.072 (Real Property) and Section §551.071 (Consultation with Attorney).
- III. Adjourn Executive Session
- IV. Reconvene Public Meeting (6:00 P.M.)
- V. Invocation and Pledge of Allegiance Councilmember Lewis
- VI. Appointment Items
  - 1. Appointment with Planning & Zoning Commission representative to discuss and answer any questions regarding planning-related cases on the agenda.

#### VII. Open Forum

This is a time for anyone to address the Council and public on any topic not already listed on the agenda or set for a public hearing. To speak during this time, please turn in a (yellow) "Request to Address City Council" form to the City Secretary either before the meeting or as you approach the podium. Per Council policy, public comments should be limited to three (3) minutes out of respect for others' time. On topics raised during Open Forum, please know Council is not permitted to respond to your comments during the meeting since the topic has not been specifically listed on the agenda (the Texas Open Meetings Act requires that topics of discussion/deliberation be posted on an agenda not less than 72 hours in advance of the Council meeting). This, in part, is so that other citizens who may have the same concern may also be involved in the discussion.

#### VIII. Take Any Action as a Result of Executive Session

#### IX. Consent Agenda

These agenda items are routine/administrative in nature, have previously been discussed at a prior City Council meeting, and/or they do not warrant Council deliberation. If you would like to discuss one of these items, please do so during "Open Forum."

- 1. Consider approval of the minutes from the December 2, 2024 city council meeting, and take any action necessary.
- 2. P2024-040 Consider a request by Meredith Joyce of Michael Joyce Properties on behalf of Jay Hankla of SH Dev Klutts Rockwall, LLC for the approval of a Final Plat for Phase 2 of the Homestead Subdivision being a 48.170-acre tract of land identified as a portion of Tract 6 of the J. A. Ramsey Survey, Abstract No. 186, City of Rockwall, Rockwall County, Texas, zoned Planned Development District 92 (PD-92), generally located at the northeast corner of the intersection of FM-549 and FM-1139, and take any action necessary.
- **3. P2024-041** Consider a request by Johnathan McBride of NXG Services, LLC for the approval of a <u>Final Plat</u> for Lot 1, Block A, NXG Services Addition being a 1.799-acre tract of land identified as a Tract 2-8 of the J. R. Johnson Survey, Abstract No. 128, City of Rockwall, Rockwall County, Texas, zoned Heavy Commercial (HC) District, addressed as 227 National Drive, and take any action necessary.

#### X. Public Hearing Items

If you would like to speak regarding an item listed below, please turn in a (yellow) "Request to Address City Council" form to the City Secretary either before the meeting or as you approach the podium. The Mayor or Mayor Pro Tem will call upon you to come forth at the proper time. Please limit your comments to no more than three minutes.

- 1. **Z2024-053** Hold a public hearing to discuss and consider a request by Amanda Dailey for the approval of an **ordinance** for a *Zoning Change* from Agricultural (AG) District to Single-Family 10 (SF-10) District being a 1.47-acre tract of land identified as Tract 3 of the N. Butler Survey, Abstract No. 183, City of Rockwall, Rockwall County, Texas, zoned Agricultural (AG) District, addressed as 205 Dial Lane, and take any action necessary **(1st Reading)**.
- 2. Z2024-054 Hold a public hearing to discuss and consider a request by the City of Rockwall for the approval of an ordinance for a Zoning Change amending Planned Development District 9 (PD-9) [Ordinance No.'s 73-49, 86-55, 87-30, 88-13, 88-20, 95-17, 01-43, 04-02, 11-31, & 13-43] for the purpose of consolidating the regulating ordinances for a 307.57-acre tract of land situated within the E. Teal Survey, Abstract No. 207, City of Rockwall, Rockwall County, Texas, zoned Planned Development District 9 (PD-9), generally located south of Horizon Road [FM-3097], east of Ridge Road, and north of the southern corporate limits of the City of Rockwall, and take any action necessary (1st Reading).
- **3. Z2024-055** Hold a public hearing to discuss and consider a request by Bryan Cook for the approval of an **ordinance** for a *Specific Use Permit (SUP)* for a *Detached Garage* on a one (1) acre parcel of land identified as Lot 13, Block A, Saddlebrook Estates #2 Addition, City of R+ockwall, Rockwall County, Texas, zoned Single-Family 16 (SF-16) District, addressed as 2348 Saddlebrook Lane, and take any action necessary **(1st Reading)**.

- 4. Z2024-057 Hold a public hearing to discuss and consider a request by Michael Jaquette of CED Rockwall on behalf of QA Logistics Rockwall, LP for the approval of an ordinance for a <u>Specific Use Permit (SUP)</u> for General Retail Store in conjunction with a Wholesale Showroom Facility on a portion of a larger 5.1292-acre parcel of land identified Lot 2, Block D, Ellis Centre #2 Addition, City of Rockwall, Rockwall County, Texas, zoned Light Industrial (LI) District, addressed as 1915 Alpha Drive, and take any action necessary (1st Reading).
- **5. Z2024-058** Hold a public hearing to discuss and consider a request by Jerret R. Smith for the approval of an **ordinance** for a *Specific Use Permit (SUP)* for *Residential Infill in an Established Subdivision* on a 0.1960-acre parcel of land identified as Lot 2, Block A, Highridge Addition, City of Rockwall, Rockwall County, Texas, zoned Single-Family 10 (SF-10) District, addressed as 704 S. Alamo Road, and take any action necessary **(1st Reading)**.
- **6. Z2024-059** Hold a public hearing to discuss and consider a request by Daryl Schroeder for the approval of an **ordinance** for a *Specific Use Permit (SUP)* for *Short-Term Rental* on a 0.1515-acre parcel of land identified as Lot 16, Block D, Lynden Park Estates, Phase 3, City of Rockwall, Rockwall County, Texas, zoned Planned Development District 17 (PD-17), addressed as 117 Lanshire Drive, and take any action necessary **(1st Reading)**.
- 7. Z2024-060 Hold a public hearing to discuss and consider a request by Ryan Joyce of Michael Joyce Properties on behalf of Bill Lofland for the approval of an ordinance for a Zoning Change from an Agricultural (AG) District to a Planned Development District for Single-Family 10 (SF-10) and General Retail (GR) District land uses on a 544.89-acre tract of land identified as Tracts 3 & 3-1 of the A. Johnson Survey, Abstract No. 123 [355.146-acres]; Tracts 7 & 7-2 of the W. H. Baird Survey, Abstract No. 25 [45.744-acres]; and Tracts 3 & 4 of the J. R. Johnson Survey, Abstract No. 128 [144.00-acres], City of Rockwall, Rockwall County, Texas, zoned Agricultural (AG) District, situated within the SH-205 Overlay (SH-205) and SH-205 By-Pass Overlay (SH-205 BY OV) District, generally located on the east and west side of S. Goliad Street [SH-205], and take any action necessary (1st Reading).

#### XI. Action Items

If your comments are regarding an agenda item below, you are asked to speak during Open Forum.

- 1. Discuss and consider the approval of an **ordinance** for a text amendment to Article III, *Impact Fee Regulations*, of Chapter 38, *Subdivisions*, of the Municipal Code of Ordinances for the purpose of adopting revised *Impact Fee Regulations*, and take any action necessary (1st Reading).
- **2.** Discuss and consider approval of a resolution setting solid waste collection rates, and take any action necessary.

#### XII. Adjournment

This facility is wheelchair accessible and accessible parking spaces are available. Request for accommodations or interpretive services must be made 48 hours prior to this meeting. Please contact the City Secretary's Office at (972) 771-7700 or FAX (972) 771-7727 for further information.

The City of Rockwall City Council reserves the right to adjourn into executive session at any time to discuss any of

the matters listed on the agenda above, as authorized by Texas Government Code ¶ 551.071 (Consultation with Attorney) ¶ 551.072 (Deliberations about Real Property) ¶ 551.074 (Personnel Matters) and ¶ 551.087 (Economic Development)

I, Kristy Teague, City Secretary for the City of Rockwall, Texas, do hereby certify that this Agenda was posted at City Hall, in a place readily accessible to the general public at all times, on the 13th day of December 2024, at 5 PM and remained so posted for at least 72 continuous hours preceding the scheduled time of said meeting.

Kristy Teague, City Secretary or Margaret Delaney, Asst. to the City Sect.

Date Removed



#### ROCKWALL CITY COUNCIL MEETING

### Monday, December 2, 2024 - 5:30 PM

City Hall Council Chambers - 385 S. Goliad St., Rockwall, TX 75087

#### I. Call Public Meeting to Order

Mayor Johannesen called the public meeting to order at 5:30 p.m. Present were Mayor Trace Johannesen, Mayor Pro Tem Clarence Jorif, and Councilmembers Sedric Thomas, Mark Moeller, Anna Campbell, Dennis Lewis and Tim McCallum. Also present were City Manager Mary Smith and Assistant City Manager Joey Boyd. City Attorney Frank Garza was not present. Mayor Johannesen read the below listed discussion items into the record before recessing the public meeting to go into Executive Session.

#### II. Executive Session

- 1. Discussion regarding (re)appointments to city boards and commissions, pursuant to §551.074 (Personnel Matters).
- 2. Discussion regarding possible City Charter amendments and related legal advice, pursuant to §Section 551.071 (Consultation with Attorney)
- **3.** Discussion regarding possible sale/purchase/lease of real property in the vicinity of downtown, pursuant to Section §551.072 (Real Property) and Section §551.071 (Consultation with Attorney).

#### III. Adjourn Executive Session

Council adjourned from Executive Session at 5:46 p.m.

IV. Reconvene Public Meeting (6:00 P.M.)

Mayor Johannesen reconvened the public meeting at 6:00 p.m.

V. Invocation and Pledge of Allegiance - Councilmember Campbell

**Councilmember Campbell delivered** 

- VI. Proclamations / Awards / Recognitions
  - "Life Saving Award" Rockwall Police Department (Officer Mitchell Attaway)

Officer Attaway was presented this award for valiant acts he performed that helped save the life of a victim who had been stabbed in the neck.

#### VII. Open Forum

Mayor Johannesen explained how Open Forum is conducted, asking if anyone would like to come forth

and speak at this time.

Richard Henson 2424 S. FM 549 Rockwall, TX

Mr. Henson shared that he has concerns about a proposal that will come before Council for consideration at the meeting just before Christmas later this month. He has begun evaluating that proposal, and all he has identified that is different is fifteen fewer lots, but no estate lots have been added. In addition, there is still 'commercial' proposed to go in across from existing estate lots. Also, the developer has not met with existing, nearby residents. He has a lot of concerns about this proposal, especially with it coming before Council right before Christmas. He thinks that perhaps the developer believes that since it's coming forth just before Christmas, no concerned residents will show up. He went on to provide comments about the city's Comp Plan, and he encouraged Council to make changes to that Comp Plan prior to possibly considering an approval of this upcoming proposal.

VIII. Take Any Action as a Result of Executive Session

No action was taken as a result of Executive Session.

#### IX. Consent Agenda

- 1. Consider approval of the minutes from the November 18, 2024 city council meeting, and take any action necessary.
- 2. Z2024-049 Consider a request by Renee Ward, PE of Weir & Associates, Inc. on behalf of Conor Keilty, AIA of Structured REA-Rockwall Land, LLC for the approval of an ordinance for a <u>Specific Use Permit (SUP)</u> for a <u>Residence Hotel</u> on a 2.819-acre portion of a larger 4.767-acre parcel of land identified as Lot 6, Block B, Fit Sport Life Addition, City of Rockwall, Rockwall County, Texas, zoned Commercial (C) District, situated within the FM-549 Overlay (FM-549 OV) District, generally located east of the intersection of FM-549 and Fit Sport Life Boulevard, and take any action necessary (2nd Reading).
- 22024-050 Consider a request by Jim Joyce on behalf of JFI Series 1, LLC for the approval of an ordinance for a <u>Specific Use Permit (SUP)</u> for Residential Infill Adjacent to an Established Subdivision on a 0.1340-acre parcel of land identified as Lot 5A-R of the Lofland Addition, City of Rockwall, Rockwall County, Texas, zoned Two-Family (2F) District, generally located on the west side of Bost Street north of the intersection of St. Mary's Street and Bost Street, and take any action necessary (2nd Reading).
- **4. Z2024-051** Consider a request by Jim Joyce on behalf of JFI Series 1, LLC for the approval of an **ordinance** for a Specific Use Permit (SUP) for Residential Infill Adjacent to an Established Subdivision on a 0.1340-acre parcel of land identified as Lot 6A-R of the Lofland Addition, City of Rockwall, Rockwall County, Texas, zoned Two-Family (2F) District, generally located on the west side of Bost Street north of the intersection of St. Mary's Street and Bost Street, and take any action necessary **(2nd Reading).**
- **5. P2024-037** Consider a request by Frank Conselman of Conselman Equities for the approval of a *Final Plat* for Lot 1, Block A, Texas Products Addition being a 6.68-acre tract of land identified

as Tracts 21 & 21-01 of the D. Harr Survey, Abstract No. 102, City of Rockwall, Rockwall County, Texas, zoned Light Industrial (LI) District, situated within the Airport Overlay (AP-OV) District, addressed as 1775 Airport Road, and take any action necessary.

- P2024-039 Consider a request by Matthew J. Peterson of DB Constructors, Inc. on behalf of Phil Wagner of the Rockwall Economic Development Corporation (REDC) for the approval of a <u>Replat</u> for Lot 4, Block B, Rockwall Technology Park, Phase 2 being a 10.65-acre parcel of land identified as Lot 2, Block B, Rockwall Technology Park, Phase 2, City of Rockwall, Rockwall County, Texas, zoned Light Industrial (LI) District, situated within the FM-549 Overlay (FM-549 OV) District, addressed as 2911 Corporate Crossing, and take any action necessary.
- 7. Consider authorizing the City Manager to execute a contract with Pipeline Analysis, LLC for the Sanitary Sewer Condition Assessment in the amount of \$176,406.00 to be funded by the Sewer Operations Budget, and take any action necessary.
- **8.** Consider awarding a bid to United Turf & Track associated with athletic field renovations at five locations in the amount of \$114,200 to be funded by the Recreation Development Fund, including authorizing the City Manager to execute related purchase orders and/or contracts, and take any action necessary.
- **9.** Consider approval of a project budget in the amount of \$100,000 for repairs to Fire Station 2, authorizing the City Manager to execute an agreement with Custard Construction Services in the amount of \$78,078.76, amending the FY 2025 Internal Operations Department operating budget, and take any action necessary.
- **10.** Consider approval of a recommendation from the Hotel Occupancy Tax (HOT) Subcommittee awarding \$50,000 in funding for AmeriSports, authorizing the City Manager to execute the associated agreements, and take any action necessary.

Councilmember Lewis moved to approve the entire Consent Agenda (#s 1, 2, 3, 4, 5, 6, 7, 8, 9, 10). Councilmember Thomas seconded the motion. The ordinance captions were read as follows:

#### CITY OF ROCKWALL ORDINANCE NO. <u>24-48</u> SPECIFIC USE PERMIT NO. S-348

AN ORDINANCE OF THE CITY COUNCIL OF THE CITY OF ROCKWALL, TEXAS, AMENDING THE UNIFIED DEVELOPMENT CODE (UDC) [ORDINANCE NO. 20-02] OF THE CITY OF ROCKWALL, ROCKWALL COUNTY, TEXAS, AS PREVIOUSLY AMENDED, SO AS TO GRANT A SPECIFIC USE PERMIT (SUP) FOR A RESIDENCE HOTEL ON A 2.819-ACRE PORTION OF A LARGER 4.767-ACRE PARCEL OF LAND IDENTIFIED AS LOT 6, BLOCK B, FIT SPORT LIFE ADDITION, CITY OF ROCKWALL, ROCKWALL COUNTY, TEXAS; AND MORE SPECIFICALLY DESCRIBED AND DEPICTED IN EXHIBITS 'A' AND 'B' OF THIS ORDINANCE; PROVIDING FOR SPECIAL CONDITIONS; PROVIDING FOR A PENALTY OF FINE NOT TO EXCEED THE SUM OF TWO THOUSAND DOLLARS (\$2,000.00) FOR EACH OFFENSE; PROVIDING FOR A SEVERABILITY CLAUSE; PROVIDING FOR A REPEALER CLAUSE; PROVIDING FOR AN EFFECTIVE DATE.

CITY OF ROCKWALL ORDINANCE NO. 24-49

#### **SPECIFIC USE PERMIT NO. S-349**

AN ORDINANCE OF THE CITY COUNCIL OF THE CITY OF ROCKWALL, TEXAS, AMENDING THE UNIFIED DEVELOPMENT CODE (UDC) [ORDINANCE NO. 20-02] OF THE CITY OF ROCKWALL, ROCKWALL COUNTY, TEXAS, AS PREVIOUSLY AMENDED, SO AS TO GRANT A SPECIFIC USE PERMIT (SUP) FOR RESIDENTIAL INFILL ADJACENT TO AN ESTABLISHED SUBDIVISION TO ALLOW THE CONSTRUCTION OF A DUPLEX ON A 0.1340-ACRE PARCEL OF LAND, IDENTIFIED AS LOT 5A-R OF THE LOFLAND ADDITION, CITY OF ROCKWALL, ROCKWALL COUNTY, TEXAS; AND MORE SPECIFICALLY DESCRIBED AND DEPICTED IN EXHIBIT 'A' OF THIS ORDINANCE; PROVIDING FOR SPECIAL CONDITIONS; PROVIDING FOR A PENALTY OF FINE NOT TO EXCEED THE SUM OF TWO THOUSAND DOLLARS (\$2,000.00) FOR EACH OFFENSE; PROVIDING FOR A SEVERABILITY CLAUSE; PROVIDING FOR A REPEALER CLAUSE; PROVIDING FOR AN EFFECTIVE DATE.

#### CITY OF ROCKWALL ORDINANCE NO. <u>24-50</u> SPECIFIC USE PERMIT NO. S-350

AN ORDINANCE OF THE CITY COUNCIL OF THE CITY OF ROCKWALL, TEXAS, AMENDING THE UNIFIED DEVELOPMENT CODE (UDC) [ORDINANCE NO. 20-02] OF THE CITY OF ROCKWALL, ROCKWALL COUNTY, TEXAS, AS PREVIOUSLY AMENDED, SO AS TO GRANT A SPECIFIC USE PERMIT (SUP) FOR RESIDENTIAL INFILL ADJACENT TO AN ESTABLISHED SUBDIVISION TO ALLOW THE CONSTRUCTION OF A DUPLEX ON A 0.1340-ACRE PARCEL OF LAND, IDENTIFIED AS LOT 6A-R OF THE LOFLAND ADDITION, CITY OF ROCKWALL, ROCKWALL COUNTY, TEXAS; AND MORE SPECIFICALLY DESCRIBED AND DEPICTED IN EXHIBIT 'A' OF THIS ORDINANCE; PROVIDING FOR SPECIAL CONDITIONS; PROVIDING FOR A PENALTY OF FINE NOT TO EXCEED THE SUM OF TWO THOUSAND DOLLARS (\$2,000.00) FOR EACH OFFENSE; PROVIDING FOR A SEVERABILITY CLAUSE; PROVIDING FOR A REPEALER CLAUSE; PROVIDING FOR AN EFFECTIVE DATE.

The motion to approve passed by a vote of 7 ayes to 0 nays.

- X. City Manager's Report, Departmental Reports and Related Discussions Pertaining To Current City Activities, Upcoming Meetings, Future Legislative Activities, and Other Related Matters.
  - 1. Building Inspections Department Monthly Report
  - 2. Fire Department Monthly Report
  - **3.** Parks & Recreation Department Monthly Report
  - 4. Police Department Monthly Report
  - **5.** Sales Tax Historical Comparison
  - **6.** Water Consumption Historical Statistics

There being no questions about the provided reports, City Manager Mary Smith reminded Council of the upcoming Hometown Christmas events on December 7, including the parade that will occur early that

XI.	. Adjournment	
Mayo	ayor Johannesen adjourned the meeting at 6:13 p.m.	
	PASSED AND APPROVED BY THE CITY COUNCIL OF THE CITY OF R	OCKWALL, TEXAS ON THIS <u>16</u>
DAY	AY OF <u>DECEMBER</u> , 2024.	
	Trace Johann	esen, Mayor
ATTE	TEST:	
Kristy	isty Teague, City Secretary	

morning as well as the City Hall Christmas Tree Lighting Ceremony, which will begin at 6:00 p.m.



TO: Mayor and City Council DATE: December 16, 2024

**APPLICANT:** Meredith Joyce; *Michael Joyce Properties* 

CASE NUMBER: P2024-040: Final Plat for Phase 2 of the Homestead Subdivision

PHONE: (972) 771-7745 • EMAIL: PLANNING@ROCKWALL.COM

#### **SUMMARY**

Consider a request by Meredith Joyce of Michael Joyce Properties on behalf of Jay Hankla of SH Dev Klutts Rockwall, LLC for the approval of a *Final Plat* for Phase 2 of the Homestead Subdivision being a 48.170-acre tract of land identified as a portion of Tract 6 of the J. A. Ramsey Survey, Abstract No. 186, City of Rockwall, Rockwall County, Texas, zoned Planned Development District 92 (PD-92), generally located at the northeast corner of the intersection of FM-549 and FM-1139, and take any action necessary.

#### **PLAT INFORMATION**

- ☑ <u>Purpose</u>. The applicant is requesting the approval of a <u>Final Plat</u> for a 48.170-acre tract of land (i.e. Tract 6 of the J. A. Ramsey Survey, Abstract No. 186) for the purpose of establishing Phase 2 of the Homestead Subdivision, which will consist of 168 single-family residential lots and five (5) open space lots (i.e. Lots 1-31, Block A; Lots 1-30, Block B; Lots 1-15, Block C; Lots 1-8 & 42, Block D; Lots 63-72, Block H; Lots 1-3, 32-39, Block K; Lots 1-9, Block O; Lots 1-21, Block P; Lots 1-37; Block Q, Homestead Phase 2 Subdivision). Concurrently with this request, the applicant has submitted a PD Site Plan [Case No. SP2024-049] in accordance with the requirements of the Planned Development District Ordinance.
- ☑ <u>Background.</u> A portion of the subject property (i.e. 103.142-acres) was annexed by the City Council on June 15, 1998 by Ordinance No. 98-20. The City Council annexed the remainder of the subject property on October 4, 2010 by Ordinance No. 10-27. At the time of annexation both of these portions of the subject property were zoned Agricultural (AG) District. On July 6, 2021, the City Council approved Planned Development District 92 (PD-92) [Ordinance No. 21-24] for Single-Family 8.4 (SF-8.4) District land uses on the subject property. On August 16, 2021, the City Council approved a preliminary plat [Case No. P2021-044] and a master plat [Case No. P2021-041] for the subject property. On June 20, 2022, the City Council approved a final plat [Case No. P2022-042] and a master plat [Case No. P2022-043] for the subject property. On November 21, 2022, the City Council approved a final plat [Case No. P2024-055] for the subject property.
- - (1) The property owner shall pay Pro-Rata Equipment fees of \$92,195.04 (i.e. \$548.78 x 168 Lots).
- ☑ <u>Conformance to the Subdivision Ordinance</u>. The surveyor has completed the majority of the technical revisions requested by staff, and this plat -- conforming to the requirements for plats as stipulated by the Subdivision Ordinance in the Municipal Code of Ordinances -- is recommended for conditional approval pending the completion of final technical modifications, submittal requirements, and conformance to the items listed in the Conditions of Approval section of this case memo.
- ☑ <u>Conditions of Approval</u>. Conditional approval of this <u>Final Plat</u> by the City Council shall constitute approval subject to the conditions stipulated in the Conditions of Approval section below.

#### **CONDITIONS OF APPROVAL**

If the City Council chooses to approve the <u>Final Plat</u> for Phase 2 of the Homestead Subdivision, staff would propose the following conditions of approval:

- (1) All technical comments from City Staff (i.e. Engineering, Planning and Fire Department) shall be addressed prior to release of the civil engineering plans; and,
- (2) The development shall adhere to the Parks and Recreation Department's recommendations as outlined above in this case memo; and,
- (3) Any construction resulting from the approval of this <u>Final Plat</u> shall conform to the requirements set forth by the Unified Development Code (UDC), the International Building Code (IBC), the Rockwall Municipal Code of Ordinances, city adopted engineering and fire codes and with all other applicable regulatory requirements administered and/or enforced by the state and federal government.

#### PLANNING AND ZONING COMMISSION

On December 10, 2024, the Planning and Zoning Commission approved a motion to recommend approval of the final plat by a vote of 6-0, with Commissioner Conway absent.



### **DEVELOPMENT APPLICATION**

City of Rockwall Planning and Zoning Department 385 S. Goliad Street Rockwall, Texas 75087 STAFF USE ONLY

PLANNING & ZONING CASE NO.

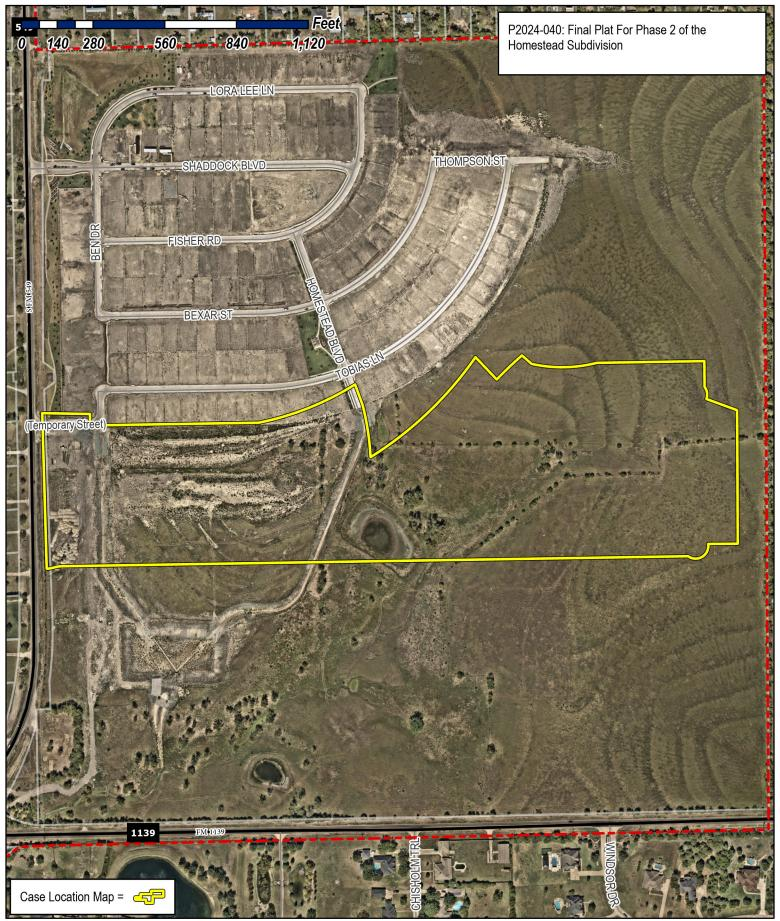
NOTE: THE APPLICATION IS NOT CONSIDERED ACCEPTED BY THE CITY UNTIL THE PLANNING DIRECTOR AND CITY ENGINEER HAVE SIGNED BELOW.

DIRECTOR OF PLANNING:

CITY ENGINEER:

	·					
PLEASE CHECK THE	APPROPRIATE BOX BELOW TO INDICATE THE T	YPE OF DEVELOPMENT REC	QUEST (SELECT ONLY ONE BOX	Ŋ:		
☐ PRELIMINARY ☐ FINAL PLAT (\$ ☐ REPLAT (\$300. ☐ AMENDING OF ☐ PLAT REINSTA  SITE PLAN APPLI ☐ SITE PLAN (\$2	(\$100.00 + \$15.00 ACRE) 1 PLAT (\$200.00 + \$15.00 ACRE) 1 300.00 + \$20.00 ACRE) 1 00 + \$20.00 ACRE) 1 R MINOR PLAT (\$150.00) ATEMENT REQUEST (\$100.00)	☐ ZONING CHA ☐ SPECIFIC US ☐ PD DEVELOR  OTHER APPLIC ☐ TREE REMO ☐ VARIANCE R  NOTES: ☐ IN DETERMINING T PER ACRE AMOUNT.  A \$1,000,00 FEE N	ZONING APPLICATION FEES:  ☐ ZONING CHANGE (\$200.00 + \$15.00 ACRE) 1 ☐ SPECIFIC USE PERMIT (\$200.00 + \$15.00 ACRE) 1 ☐ PD DEVELOPMENT PLANS (\$200.00 + \$15.00 ACRE) 1  OTHER APPLICATION FEES: ☐ TREE REMOVAL (\$75.00) ☐ VARIANCE REQUEST/SPECIAL EXCEPTIONS (\$100.00) 2  NOTES: ☐ IN DETERMINING THE FEE, PLEASE USE THE EXACT ACREAGE WHEN MULTIPLYING BY THE PER ACRE AMOUNT. FOR REQUESTS ON LESS THAN ONE ACRE, ROUND UP TO ONE (1) ACRE. ☐ A \$1,000.00 FEE WILL BE ADDED TO THE APPLICATION FEE FOR ANY REQUEST THAT INVOLVES CONSTRUCTION WITHOUT OR NOT IN COMPLIANCE TO AN APPROVED BUILDING			
PROPERTY INF	ORMATION [PLEASE PRINT]					
ADDRES		144 5137· FM 549	1			
	N.	144.0101,1111040	LOT	BLOCK		
SUBDIVISIO	nomesteau		201			
GENERAL LOCATIO	N FM 1139 and FM 549					
ZONING, SITE P	LAN AND PLATTING INFORMATION [	PLEASE PRINT]				
CURRENT ZONIN	<sup>G</sup> PD-92, Ord No. 21-24	CURRENT USE	Single Family Resi	dential		
PROPOSED ZONIN	G	PROPOSED USE	Single Family Resid	lential		
ACREAG	E 48.170 LOTS [CUR	RENT]	LOTS [PROPOSED]	168		
REGARD TO ITS	D PLATS: BY CHECKING THIS BOX YOU ACKNOWLES APPROVAL PROCESS, AND FAILURE TO ADDRESS AND DENIAL OF YOUR CASE.	OGE THAT DUE TO THE PASS NY OF STAFF'S COMMENTS BY	AGE OF <u>HB3167</u> THE CITY NO LO THE DATE PROVIDED ON THE DE	NGER HAS FLEXIBILITY WITH VELOPMENT CALENDAR WILL		
OWNER/APPLIC	ANT/AGENT INFORMATION [PLEASE PR	INT/CHECK THE PRIMARY CON	TACT/ORIGINAL SIGNATURES ARE	REQUIRED]		
☐ OWNER	SH Dev Klutts Rockwall, LLC	APPLICANT	Michael Joyce Prope	erties		
CONTACT PERSON	Jay Hankla	CONTACT PERSON	Meredith Joyce			
ADDRESS	2400 Dallas Parkway, Ste. 460	ADDRESS	767 Justin Road			
CITY, STATE & ZIP	Plano, TX 75093	CITY, STATE & ZIP	Rockwall, TX 75087			
PHONE		PHONE	512-694-6394			
E-MAIL	land@shaddockhomes.com	E-MAIL	meredith@michaeljo	byceproperties.com		
BEFORE ME. THE UNDE	ICATION [REQUIRED] ERSIGNED AUTHORITY, ON THIS DAY PERSONALLY API TION ON THIS APPLICATION TO BE TRUE AND CERTIFIE	PEARED JAMES H	OUTKLE [OWNER]	THE UNDERSIGNED, WHO		
\$1,263.40	T I AM THE OWNER FOR THE PURPOSE OF THIS APPLICAT TO COVER THE COST OF THIS APPLICATION, 20 BY SIGNING THIS APPLICATION, ED WITHIN THIS APPLICATION TO THE PUBLIC. THE OF	ION, HAS BEEN PAID TO THE CIT I AGREE THAT THE CITY OF ROCITY IS ALSO AUTHORIZED AND	Y OF ROCKWALL ON THIS THE DCKWALL (I.E. "CITY") IS AUTHORIZED D PERMITTED TO REPRODUCE ANY	DAY OF AND PERMITTED TO PROVIDE COPYRIGHTED INFORMATION		
	D AND SEAL OF OFFICE ON THIS THE 15 DAY OF	OVERTREE 202	DE Nota	ANNA WALKER ry ID #7476108		
	OWNER'S SIGNATURE	Da Mari		mmission Expires		
NOTARY PUBLIC IN AN	D FOR THE STATE OF TEXAS	COURTE .	N. S. CHERRICO COLLEGE FACE AND ADDRESS OF THE PARTY OF T			

DEVELOPMENT APPLICATION • CITY OF ROCKWALL • 385 SOUTH GOLIAD STREET • ROCKWALL, TX 75087 • [P] (972) 771-7745



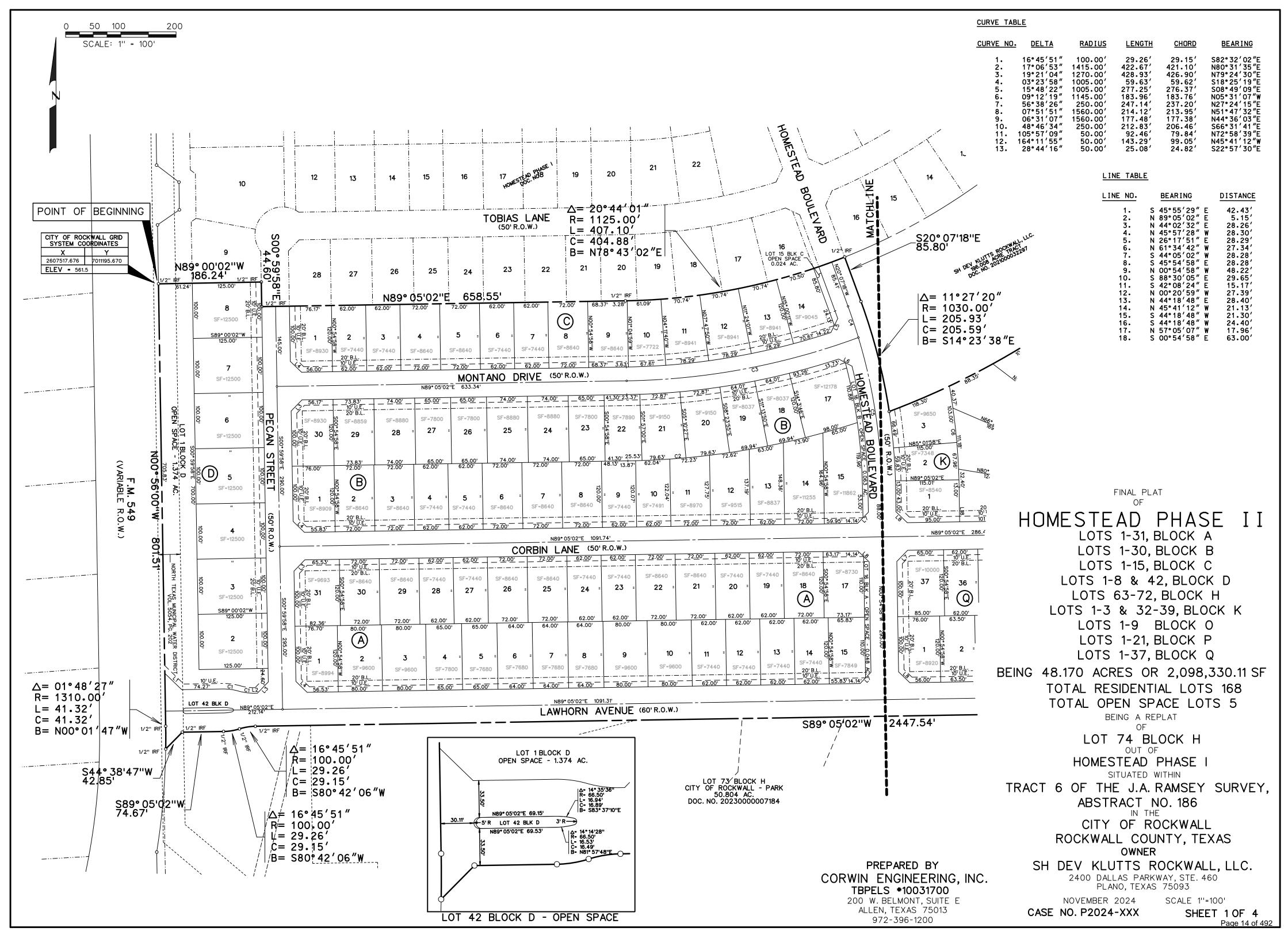


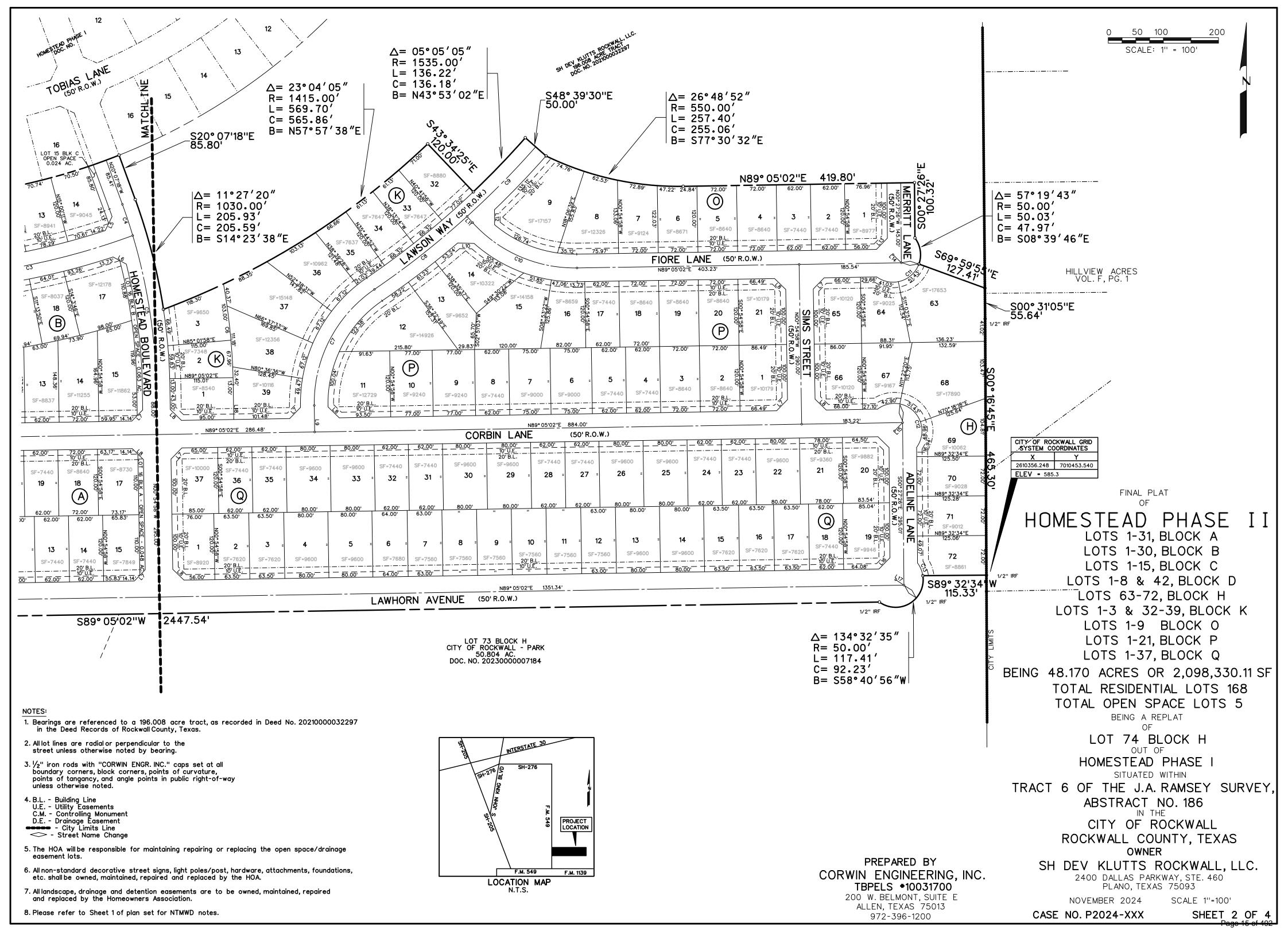
# City of Rockwall Planning & Zoning Department 385 S. Goliad Street Rockwall, Texas 75087

(P): (972) 771-7745 (W): www.rockwall.com

The City of Rockwall GIS maps are continually under development and therefore subject to change without notice. While we endeavor to provide timely and accurate information, we make no guarantees. The City of Rockwall makes no warranty, express or implied, including warranties of merchantability and fitness for a particular purpose. Use of the information is the sole responsibility of the user.







#### LEGAL DESCRIPTION

BEING, a tract of land situated in the J.A. Ramsey Survey, Abstract No. 186 in the City of Rockwall, Rockwall County, Texas, being part of a 196.008 acre tract, as described in Clerks File No. in the Deed Records of Rockwall County, Texas being more particularly described as follows:

BEGINNING, at a 1/2 inch iron rod found at the southwest corner of Homestead Phase I, an addition to the City of Rockwall, Rockwall County, Texas, as described in Doc. No. in the Plat Records of Rockwall County and being in the east line of F.M. 549 (Variable R.O.W.);

THENCE, North 89°00'02" West, along the south line of said Homestead Phase I, for a distance of 186.24 feet, to a 1/2 inch iron rod found;

THENCE, South 00° 59'58" East, continuing along said south line, for a distance of 44.60 feet, to a 1/2 inch iron rod found;

THENCE, North 89°05'02" East, continuing along said south line, for a distance of 658.55 feet, to a 1/2 inch iron rod found at the point of curvature of a curve to the left, having a radius of 1125.00 feet, a central angle of 20°44'01";

THENCE, continuing along said south line and with said curve to the left for an arc distance of 407.10 (Chord Bearing North 78° 43'02" East - 404.88 feet), to a 1/2 inch iron rod found;

THENCE, South 20°07'18" East, departing said south line, for a distance of 85.80 feet, to a 1/2 inch iron rod set with a yellow cap stamped "Corwin Eng. Inc.", at the point of curvature of a curve to the right, having a radius of 1030.00 feet, a central angle of 11°27'20";

THENCE, continuing along said curve to the right for an arc distance of 205.93 feet (Chord Bearing South 14°23'38" East - 205.59 feet), to a 1/2 inch iron rod set with a yellow cap stamped "Corwin Eng. Inc.", on a curve to the left, having a radius of 1415.00 feet, a central angle of 23°04'05";

THENCE, continuing along said curve to the left for an arc distance of 569.70 feet (Chord Bearing North 57° 57'38" East - 565.86 feet), to a 1/2 inch iron rod set with a yellow cap stamped "Corwin Eng. Inc.";

THENCE, South 43° 34'25" East, for a distance of 120.00 feet, to a 1/2 inch iron rod set with a yellow cap stamped "Corwin Eng. Inc.", on a non-tangent curve to the left, having a radius of 1535.00 feet, a central angle of 05° 05'05";

THENCE, along said curve to the left for an arc distance of 136.22 feet (Chord Bearing North 43°53'02" East - 136.18 feet), to a 1/2 inch iron rod set with a yellow cap stamped "Corwin Eng. Inc.";

THENCE, South 48° 39'30" East, for a distance of 50.00 feet, to a 1/2 inch iron rod set with a yellow cap stamped "Corwin Eng. Inc.", on a curve to the left, having a radius of 550.00 feet, a central angle of 26° 48'52";

THENCE, along said curve to the left for an arc distance of 257.40 feet (Chord Bearing South 77° 30'32" East - 255.06 feet), to a 1/2 inch iron rod set with a yellow cap stamped "Corwin Eng. Inc.", at the point of tangency;

THENCE, North 89°05'02" East, for a distance of 419.80 feet, to a 1/2 inch iron rod set with a yellow cap stamped "Corwin Eng. Inc.";

THENCE, South 00° 27'26" East, for a distance of 100.32 feet, to a 1/2 inch iron rod set with a yellow cap stamped "Corwin Eng. Inc.", on a non-tangent curve to the right, having a radius of 50.00 feet, a central angle of 57° 19'43";

THENCE, continuing along said curve to the right for an arc distance of 50.03 feet (Chord Bearing South 08° 39'49" East - 47.97 feet), to a 1/2 inch iron rod set with a yellow cap stamped "Corwin Eng. Inc.";

THENCE, South 69° 59'55" East, for a distance of 127.41 feet, to a 1/2 inch iron rod set with a yellow cap stamped "Corwin Eng. Inc.", in the east line of said 196.008 acre tract and being in the west line of Hillview Acres, an addition to Rockwall County, as described in Vol. F, Pg. 1 in said Plat Records;

THENCE, South 00° 31'05" East, along said east and west lines, for a distance of 55.64 feet, to a 1/2 inch iron rod found;

THENCE, South 00° 16'45" East, continuing along said lines, for a distance of 465.30 feet, to a 1/2 inch iron rod found at the most easterly northeast corner of a 50.804 acre tract, as recorded in Doc. No. 20230000007184 in said Deed Records;

THENCE, South 89° 32'34" West, departing said east and west lines and along the north line of said 50.804 acre tract, for a distance of 115.33 feet, to a 1/2 inch iron rod found on a curve to the right, having a radius of 50.00 feet, a central angle of 134° 32'35";

THENCE, along the north line of said 50.804 acre tract and with said curve to the right for an arc distance of 117.41 feet (Chord Bearing South 58° 40'56" West - 92.23 feet), to a 1/2 inch iron rod found;

THENCE, South 89°05'02" West, continuing along said north line, for a distance of 2447.54 feet, to a 1/2 inch iron rod found at the point of curvature of a curve to the left, having a radius of 100.00 feet, a central angle of 16°45'51";

THENCE, continuing along said north and with curve to the left for an arc distance of 29.26 feet (Chord Bearing South 80° 42'06" West - 29.15 feet), to a 1/2 inch iron rod found at the point of reverse curvature of a curve to the right, having a radius of 100.00 feet, a central angle of 16° 45'51";

THENCE, continuing along said north line and with said curve to the left for an arc distance of 29.26 feet (Chord Bearing South 80° 42'06" West - 29.15 feet), to a 1/2 inch iron rod found at the point of tangency;

THENCE, South 89°05'02" West, continuing along said north line, for a distance of 74.67 feet, to a 1/2 inch iron rod found;

THENCE, South 44° 38'47" West, continuing along said north line, for a distance of 42.85 feet, to a 1/2 inch iron rod found at the most westerly northwest corner of said 50.804 acre tract and being in the west line of said Homestead Phase I same being in the east line of said F.M. 548, being on a curve to the left, having a radius of 1310.00 feet, a central angle of 01° 48'27";

THENCE, along said east and west lines with curve to the left for an arc distance of 41.32 feet (Chord Bearing North 00° 01'47" West - 41.32 feet), to a 1/2 inch iron rod found at the point of tangency;

THENCE, North 00° 56'00" West, continuing along said east and west lines, for a distance of 801.51 feet, to the POINT OF BEGINNING and containing 48.170 acres of land.

#### SURVEYOR CERTIFICATE

I, WARREN L. CORWIN, do hereby certify that the plat shown hereon accurately represents the results of an
on-the-ground survey made under my direction and supervision and all corners are as shown thereon and there
are no encroachments, conflicts, protrusions or visible utilities on the ground except as shown and said plat has
been prepared in accordance with the platting rules and regulations of the City Plan Commission of the City of
Rockwall, Texas.

DATED the this \_\_\_\_\_ day of \_\_\_\_\_, 2024.

WARREN L. CORWIN R.P.L.S. No. 4621

THE STATE OF TEXAS COUNTY OF COLLIN

Before me, the undersigned, a Notary Public in and for the State of Texas, on this day personally appeared WARREN L. CORWIN, known to me to be the person whose name is subscribed to the foregoing instrument, and acknowledged to me that he executed same for the purpose and consideration therein expressed.

Given under my hand and seal of office, this\_\_\_\_\_day of\_\_\_\_\_\_, 2024

NOTARY PUBLIC, STATE OF TEXAS

FINAL PLAT

HOMESTEAD PHASE II

LOTS 1-30, BLOCK B

LOTS 1-15, BLOCK C LOTS 1-8 & 42, BLOCK D

LOTS 63-72, BLOCK H

LOTS 1-3 & 32-39, BLOCK K

LOTS 1-9 BLOCK O LOTS 1-21, BLOCK P

LOTS 1-37, BLOCK Q

BEING 48.170 ACRES OR 2,098,330.11 SF
TOTAL RESIDENTIAL LOTS 168
TOTAL OPEN SPACE LOTS 5

BEING A REPLAT

LOT 74 BLOCK H

HOMESTEAD PHASE I

SITUATED WITHIN

TRACT 6 OF THE J.A. RAMSEY SURVEY, ABSTRACT NO. 186

CITY OF ROCKWALL
ROCKWALL COUNTY, TEXAS
OWNER

SH DEV KLUTTS ROCKWALL, LLC.

2400 DALLAS PARKWAY, STE. 460 PLANO, TEXAS 75093 NOVEMBER 2024

CASE NO. P2024-XXX

SHEET 3 OF 4 Page 16 of 492 NOW, THEREFORE, KNOW ALL MEN BY THESE PRESENTS: STATE OF TEXAS COUNTY OF ROCKWALL

I (we) the undersigned owner(s) of the land shown on this plat, and designated herein as the HOMESTEAD PHASE II subdivision to the City of Rockwall, Texas, and whose name is subscribed hereto, hereby dedicate to the use of the public forever all streets, alleys, parks, water courses, drains, easements and public places thereon shown on the purpose and consideration therein expressed. I (we) further certify that all other parties who have a mortgage or lien interest in the HOMESTEAD PHASE II subdivision have been notified and signed this plat. I (we) understand and do hereby reserve the easement strips shown on this plat for the purposes stated and for the mutual use and accommodation of all utilities desiring to use or using same. I (we) also understand the following:

- 1. No buildings shall be constructed or placed upon, over, or across the utility easements as described herein.
- 2. Any public utility shall have the right to remove and keep removed all or part of any buildings, fences, trees, shrubs, or other growths or improvements which in any way endanger or interfere with construction, maintenance or efficiency of their respective system on any of these easement strips; and any public utility shall at all times have the right of ingress or egress to, from and upon the said easement strips for purpose of construction, reconstruction, inspecting, patrolling, maintaining, and either adding to or removing all or part of their respective system without the necessity of, at any time, procuring the permission of anyone.
- 3. The City of Rockwall will not be responsible for any claims of any nature resulting from or occasioned by the establishment of grade of streets in the subdivision.
- 4. The developer/property owner and subdivision engineer shall bear total responsibility for storm drain improvements.
- 5. The developer/property owner shall be responsible for the necessary facilities to provide drainage patterns and drainage controls such that properties within the drainage area are not adversely affected by storm drainage from the development.

6. No house dwelling unit, or other structure shall be constructed on any lot in this addition by the owner or any other person until the developer and/or owner has complied with all requirements of the Subdivision Regulations of the City of Rockwall regarding improvements with respect to the entire block on the street or streets on which property abuts, including the actual installation of streets with the required base and paving, curb and gutter, water and sewer, drainage structures, storm structures, storm sewers, and alleys, all according to the specifications of the City of Rockwall; or Until an escrow deposit, sufficient to pay for the cost of such improvements, as determined by the city's engineer and/or city administrator, computed on a private commercial rate basis, has been made with the city secretary, accompanied by an agreement signed by the developer and/or owner, authorizing the city to make such improvements at prevailing private commercial rates, or have the same made by a contractor and pay for the same out of the escrow deposit, should the developer and/or owner fail or refuse to install the required improvements within the time stated in such written agreement, but in no case shall the City be obligated to make such improvements itself. Such deposit may be used by the owner and/or developer as progress payments as the work progresses in making such improvements by making certified requisitions to the city secretary, supported by evidence of work done; or Until the developer and/or owner files a corporate surety bond with the city secretary in a sum equal to the cost of such improvements for the designated area, guaranteeing the installation thereof within the time stated in the bond, which time shall be fixed by the city council of the City of Rockwall.

I(we) further acknowledge that the dedications and/or exaction's made herein are proportional to the impact of the Subdivision upon the public services required in order that the development will comport with the present and future growth needs of the City; I(we), my (our) successors and assigns hereby waive any claim, damage, or cause of action that I(we) may have as a result of the dedication of exactions made herein.

SH DEV KLUTTS ROCKWALL, LLC.

Jay Hankla

STATE OF TEXAS COUNTY OF DALLAS Before me, the under

Notary Public in and for the State of Texas

#### **APPROVED**

I hereby certify that the above and for City Council of the City of Rockwall on	regoing plat of an addition to the City theday of	of Rockwall, Texas, was approved by the , 2024.
This approval shall be invalid unless the Rockwall, County, Texas, within one hund		corded in the office of the Counrt Clerk o e of final approval.
WITNESS OUR HANDS, thisday	of, 2024.	
Mayor, City of Rockwall	Planning & Zoning Commission	
City Secretary	City Engineer	

FINAL PLAT

## HOMESTEAD PHASE II

LOTS 1-31, BLOCK A
LOTS 1-30, BLOCK B
LOTS 1-15, BLOCK C
LOTS 1-8 & 42, BLOCK D
LOTS 63-72, BLOCK H
LOTS 1-3 & 32-39, BLOCK K
LOTS 1-9 BLOCK O
LOTS 1-21, BLOCK P
LOTS 1-37, BLOCK Q

BEING 48.170 ACRES OR 2,098,330.11 SF
TOTAL RESIDENTIAL LOTS 168
TOTAL OPEN SPACE LOTS 5

BEING A REPLAT

LOT 74 BLOCK H

HOMESTEAD PHASE

SITUATED WITHIN

TRACT 6 OF THE J.A. RAMSEY SURVEY,

ABSTRACT NO. 186

CITY OF ROCKWALL
ROCKWALL COUNTY, TEXAS
OWNER

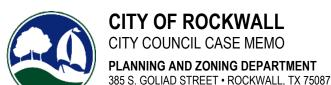
SH DEV KLUTTS ROCKWALL, LLC.

2400 DALLAS PARKWAY, STE. 460 PLANO, TEXAS 75093

NOVEMBER 2024

CASE NO. P2024-XXX

SHEET 4 OF 4



PHONE: (972) 771-7745 • EMAIL: PLANNING@ROCKWALL.COM

TO: Mayor and City Council DATE: December 16, 2024

**APPLICANT:** Jonathan McBride; *NXG Services* 

CASE NUMBER: P2024-041; Final Plat for Lot 1, Block A, NXG Services Addition

#### **SUMMARY**

Consider a request by Jonathan McBride of NXG Services, LLC for the approval of a <u>Final Plat</u> for Lot 1, Block A, NXG Services Addition being a 1.799-acre tract of land identified as a Tract 2-8 of the J. R. Johnson Survey, Abstract No. 128, City of Rockwall, Rockwall County, Texas, zoned Heavy Commercial (HC) District, addressed as 227 National Drive, and take any action necessary.

#### PLAT INFORMATION

- ☑ <u>Purpose.</u> The applicant is requesting the approval of a <u>Final Plat</u> for a 1.799-acre parcel of land (i.e. Tract 2-8 of the J.R. Johnson Survey, Abstract No. 128) for the purpose of establishing the required easements for the expansion of an existing Office/Warehouse Building on the subject property.
- ☑ <u>Background.</u> The subject property was annexed on August 30, 1999 by *Ordinance No.* 99-33 [Case No A1999-001]. At the time of annexation, the subject property was zoned Agricultural (AG) District. On June 3, 2002, the City Council approved a zoning change from Agricultural (AG) District to Heavy Commercial (HC) District by *Ordinance No.* 02-31 [Case No. PZ2002-036-01-Z]. On June 6, 2022, the City Council approved a Specific Use Permit (SUP) for outside storage for an existing *Towing and Impound Yard* on the subject property through *Ordinance No.* 22-30, S-278 [Case No. Z2022-017]. On April 30, 2024, the Planning and Zoning Commission approved an Amended Site Plan [Case No. SP2024-018] for the expansion of an existing *Office/Warehouse Building* on the subject property.
- ☑ <u>Conformance to the Subdivision Ordinance.</u> The surveyor has completed the majority of the technical revisions requested by staff, and this <u>Final Plat</u> -- conforming to the requirements for plats as stipulated by the Subdivision Ordinance in the Municipal Code of Ordinances -- is recommended for conditional approval pending the completion of final technical modifications and submittal requirements.
- ☑ <u>Conditional Approval.</u> Conditional approval of this <u>Final Plat</u> by the City Council shall constitute approval subject to the conditions stipulated in the <u>Conditions of Approval</u> section below.
- ☑ With the exception of the items listed in the *Conditions of Approval* section of this case memo, this plat is in substantial compliance with the requirements of the *Subdivision Ordinance* in the Municipal Code of Ordinances.

#### **CONDITIONS OF APPROVAL**

If the City Council chooses to approve the <u>Final Plat</u> for Lot 1, Block A, NXG Services Addition, staff would propose the following conditions of approval:

- (1) All technical comments from City Staff (i.e. Engineering, Planning and Fire Department) shall be addressed prior to the filing of this Final Plat; and,
- (2) Any construction resulting from the approval of this <u>Final Plat</u> shall conform to the requirements set forth by the Unified Development Code (UDC), the International Building Code (IBC), the Rockwall Municipal Code of Ordinances, city

adopted engineering and fire codes and with all other applicable regulatory requirements administered and/or enforced by the state and federal government.

#### PLANNING AND ZONING COMMISSION

On December 10, 2024, the Planning and Zoning Commission approved a motion to approve the *Final Plat* by a vote of 6-0, with Commissioner Conway absent.



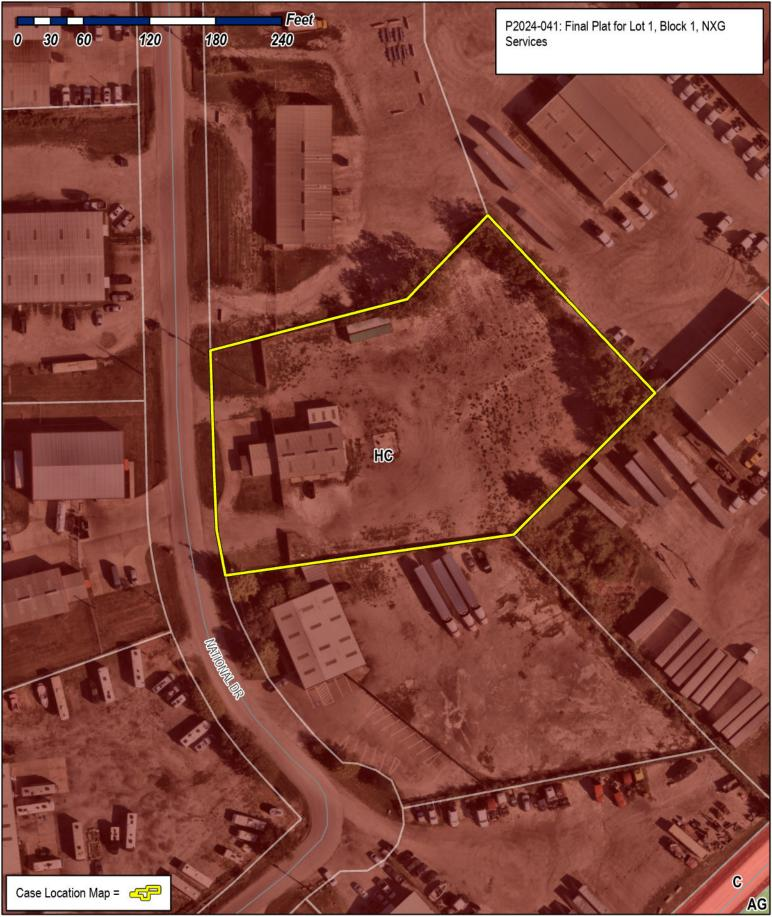
## **DEVELOPMENT APPLICATION**

City of Rockwall Planning and Zoning Department 385 S. Goliad Street Rockwall, Texas 75087

PLANNING & ZONING CASE I	NO.
	NOT CONSIDERED ACCEPTED BY THE IRECTOR AND CITY ENGINEER HAVE
DIRECTOR OF PLANNING:	
CITY ENGINEER:	

	Rockwall, Texas 75067	1	CITY E	NGINEER:			
PLEASE CHECK THE APP	PROPRIATE BOX BELOW TO I	NDICATE THE TYPE OF L	DEVELOPMENT REQU	JEST [SELECT (	ONLY ONE BOX]:		
☐ PRELIMINARY PLA  ■ FINAL PLAT (\$300.00 +  □ REPLAT (\$300.00 +  □ AMENDING OR MIN  □ PLAT REINSTATEN  SITE PLAN APPLICAT  □ SITE PLAN (\$250.00	00.00 + \$15.00 ACRE) 1 T (\$200.00 + \$15.00 ACRE) 1 00 + \$20.00 ACRE) 1 \$20.00 ACRE) 1 NOR PLAT (\$150.00) MENT REQUEST (\$100.00)	NG PLAN (\$100.00)	ZONING APPLICA  ZONING CHAN SPECIFIC USE PD DEVELOPN OTHER APPLICA TREE REMOV VARIANCE RE NOTES: 1: IN DETERMINING THE PER ACRE AMOUNT. FG 2: A \$1,000.00 FEE WILL INVOLVES CONSTRUCT	IGE (\$200.00 + \$ PERMIT (\$200. MENT PLANS (\$: TION FEES: AL (\$75.00) QUEST/SPECIA  FEE, PLEASE USE TO REQUESTS ON LE LL BE ADDED TO T	00 + \$15.00 ACRE 200.00 + \$15.00 A  L EXCEPTIONS ( THE EXACT ACREAGE SS THAN ONE ACRE, R HE APPLICATION FEE	CRE) 1 \$100.00) 2 WHEN MULTIPLYII OUND UP TO ONE FOR ANY REQU	(1) ACRE. IEST THAT
<u></u>			PERMIT.				
PROPERTY INFOR	MATION [PLEASE PRINT]						
ADDRESS	227 National Dr Ro	ckwall Tx 75032					
SUBDIVISION	Rockwall 205 Busin	iess Park		LOT	3	BLOCK	Α
GENERAL LOCATION	227 National Dr						
ZONING, SITE PLA	N AND PLATTING INFO	ORMATION [PLEASE P	PRINT]				
CURRENT ZONING			CURRENT USE				
PROPOSED ZONING			PROPOSED USE	Office / W	/arehouse		
ACREAGE	21	LOTS [CURRENT]	3		[PROPOSED]	3	
SITE PLANS AND PL REGARD TO ITS APP RESULT IN THE DENI	ATS: BY CHECKING THIS BOX PROVAL PROCESS, AND FAILURE AL OF YOUR CASE.	YOU ACKNOWLEDGE THAT TO ADDRESS ANY OF STA	T DUE TO THE PASSAC AFF'S COMMENTS BY T	GE OF <u>HB3167</u> TI THE DATE PROVIL	HE CITY NO LONG DED ON THE DEVE	ER HAS FLEXI LOPMENT CAL	BILITY WITH ENDAR WILL
OWNER/APPLICAN	T/AGENT INFORMATION	ON [PLEASE PRINT/CHEC	K THE PRIMARY CONTA	ACT/ORIGINAL SI	GNATURES ARE R	EQUIRED]	
OWNER	XG Services LLC		☐ APPLICANT	NXG Sei	rvices LLC		
CONTACT PERSON	onathan McBride	CO	ONTACT PERSON	Jonatha	n McBride		
ADDRESS	6150 Boyd Blvd		ADDRESS	5150 B	oyd Blvd		
CITY, STATE & ZIP	Rowlett Tx 75088		CITY, STATE & ZIP	Rowle	tt Tx 75088		file of the last
PHONE	214-228-8490		PHONE	214-2	28-8490		1
E-MAIL	jmcbride@nxgservi	ce.com	E-MAIL	jmcbri	de@nxgse	rvice.com	
NOTARY VERIFICA BEFORE ME, THE UNDERSIG STATED THE INFORMATION	TION [REQUIRED] SNED AUTHORITY, ON THIS DAY ON THIS APPLICATION TO BE TR	PERSONALLY APPEARED _	Jonathan DLLOWING:	McBni	de [OWNER] 1	THE UNDERSIG	SNED, WHO
S NOVEM LOR NFORMATION CONTAINED W	I THE OWNER FOR THE PURPOSE , TO COVER THE COST , 20 <b>24</b> . BY SIGNING T VITHIN THIS APPLICATION TO TH WITH THIS APPLICATION, IF SUCH	OF THIS APPLICATION, HAS B HIS APPLICATION, I AGREE T E PUBLIC. THE CITY IS AL	EEN PAID TO THE CITY ( THAT THE CITY OF ROCI SO AUTHORIZED AND I	OF ROCKWALL ON KWALL (I.E. "CITX" PERMITTED TO R	THIS THE N N I IS DUTHORIZED A EPRODUSE ANY G	ND PERMITTED OPYRIGHTED II	DAY OF
GIVEN UNDER MY HAND ANI	O SEAL OF OFFICE ON THIS THE	20 DAY OF NOVE	Mbcr 2024	ST	OTAL SETE	N N N	
NOTARY PUBLIC IN AND FO	OWNER'S SIGNATURE R THE STATE OF TEXAS	lacu 19ni	Ken	MY COM	MSSION EXPIRES	11.6	27

DEVELOPMENT APPLICATION • CITY OF ROCKWALL • 385 SOUTH GOLIAD STREET • ROCKWALL, TX 75087 • [P] (972) 771-7745



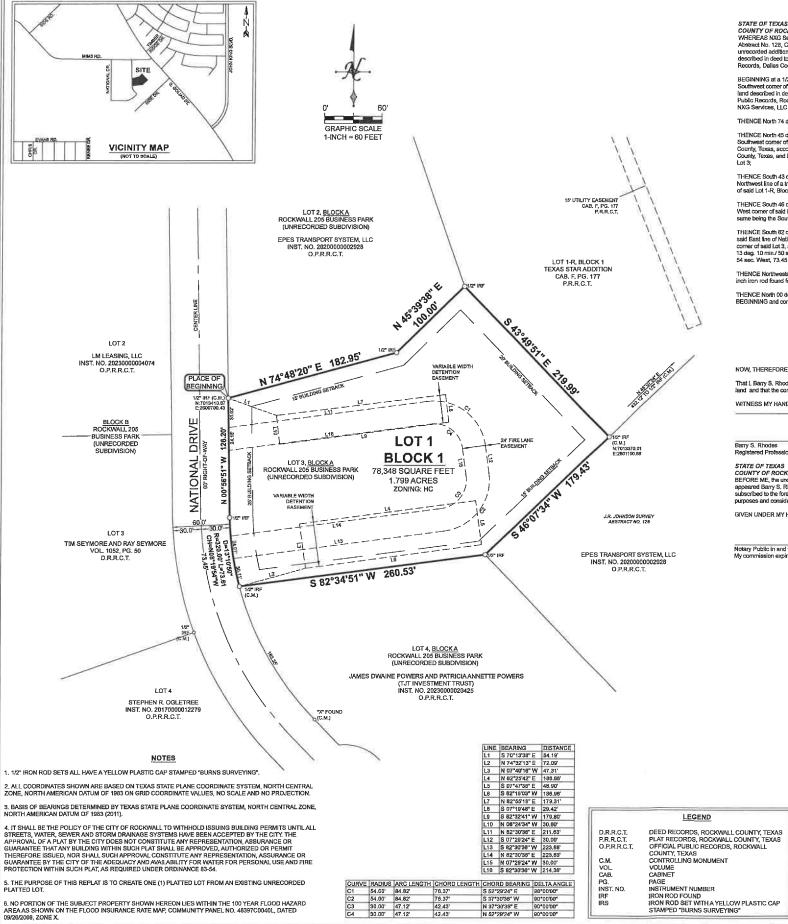


# City of Rockwall Planning & Zoning Department 385 S. Goliad Street Rockwall, Texas 75087

(P): (972) 771-7745 (W): www.rockwall.com

The City of Rockwall GIS maps are continually under development and therefore subject to change without notice. While we endeavor to provide timely and accurate information, we make no guarantees. The City of Rockwall makes no warranty, express or implied, including warranties of merchantability and fitness for a particular purpose. Use of the information is the sole responsibility of the user.





#### OWNER'S DEDICATION

#### STATE OF TEXAS

STATE OF TEXAS
COUNTY OF ROCKWALL
WHEREAS NKG Services, LLC, is the sole owner of a fract of land located in the J. R. JOHNSON SURVEY,
Astract No. 126, City of Rockwall, Rockwall County, Texas, being Lot 3, of Rockwall 205 Business Park, an
unrecorded addition to the City of Rockwall, Rockwall County, Texas, and being the same tract of land
described in deed to NKG Services, LLC, recorded in Instrument No. 2024000004497, Official Public
Records, Dallas County, Texas, and being more particularly described as follows:

BEGINNING at a 1/2 inch iron rod found in the East line of National Drive, a 80 foot right-of-way, at the Southwest corner of Lot 2, Block A, of said 205 Business Park same being the Southwest corner a tract of land described in deed to Epes Transport System, LLC, recorded in Instrument No. 2020000002928, Official Public Records, Rockwall County, Taxas, and being the Northwest corner of said Lot 3, Block A, and said NXG Services, LLC tract;

THENCE North 74 deg. 48 min. 20 sec. East, a distance of 182.95 feet to a 1/2 inch iron rod found for corner,

THENCE North 45 deg. 39 min, 38 sec. East, a distance of 100.00' to a 1/Z inch Iron rod found at the Southwest comer of Lot1-R, Block 1, of Texas Star Addition, an addition to the City of Rockwall, Rockwall County, Texas, according to the plat thereof recorded in Cabinet F, Page 177, Plat Records, Rockwall County, Texas, and being the Southeast comer of said Lot 2, Block A, same being the North comer of said Lot 3;

THENCE South 43 deg. 49 min. 51 sec. East, a distance of 219.99 feet to a 1/2 inch iron rod found in the Northwest line of a tract of land described in said deed to Epes Transport System, LLC, at the South come of said Lot 1-4, Block 1, and being the East conner of said Lot 1-4, Block 1, and being the East conner of said Lot 1-4.

THENCE South 46 deg. 07 min. 34 sec. West, a distance of 179.43 feet to a 1/2 inch iron rod found at the West corner of said Epose Transport System, LLC tract, and being the North corner of Lot 4, of said Block A same being the Southeast corner of said Lot 2.

THENCE South 62 deg. 34 min. 51 sec. West, a distance of 260.53 feet to a 1/2 inch iron rod found in the said East line of National Drive, at the Northwest comer of said Lot 4, Block A, same being the Southwest corner of said Lot 3, and being at the beginning of a non-tangent curve to the right, having a central sngle of 13 deg. 10 min./ 50 sec., a radius of 320.00 feet, and a chord bearing and distance of North 08 deg. 19 min.

THENCE Northwesterly with said East line and said curve to the right, an arc distance of 73.81 feet to a 1/2 inch iron rod found for corner.

THENCE North 00 deg. 56 min. 51 sec. West, with said East line, a distance of 126,20 feet to the PLACE OF BEGINNING and containing 78,348 square feet or 1.799 acres of land.

#### SURVEYOR'S CERTIFICATE

NOW, THEREFORE KNOW ALL MEN BY THESE PRESENTS:

That I, Barry S. Rhodes, do hereby certify that I prepared this plat from an actual on the ground survey of the

\_\_ TEXAS this the \_\_\_ WITNESS MY HAND AT\_

STATE OF TEXAS

COUNTY OF ROCKWALL

BEFORE ME, the undereigned, a Notary Public in and for the said County and State on this day personal appeared Barry S. Rhodes, R.P.L.S. 3651, State of Texas, known to me to be the person whose name is subscribed to the foregoing instrument, and acknowledged to me that he executed the same for the

GIVEN UNDER MY HAND AND SEAL OF OFFICE, this \_\_\_\_\_\_ day of \_\_\_\_

Notary Public in and for the State of Texas

#### OWNER'S CERTIFICATION

#### NOW, THEREFORE, KNOW ALL MEN BY THESE PRESENTS:

THAT, NXG Services, LLC, the undersigned owner of the land shown on this plat, and designated herein as the NXG SERVICES ADDITION, subdivision to the City of Rockwall, Texas, and whose name is subscribed herein, hereby dedicate to the use of the public forever all streets, alleys, parks, water courses, drains, easements and public places thereon shown on the purpose and consideration therein expressed. If further certify that all other parties who have a mortgage or lain interest in the NXG SERVICES ADDITION, subdivision have been notified and signed this plat. I understand and do hereby reserve the easement strips shown on this plat for the purposes stated and for the mutual use and accommodation of all utilities desiring to use or using same. I also understand the following:

1. No buildings shall be constructed or placed upon, over, or across the utility easements as described

2. Any public utility shall have the right to remove and keep removed all or part of any buildings, fences, trees, shrubs, or other growths or improvements which in any way endanger or interfere with construction, maintenance or efficiency of their respective system on any of these essement strips; and any public utility shall stall times have the right of ingress or egress to, from and upon the said essement stips for upose of construction, reconstruction, inspecting, pertorling, maritaining, and either adding to or memoving all or part of their respective system without the necessity of, at any time, procuring the permission of anyone.

3. The City of Rockwall will not be responsible for any claims of any nature resulting from or occasioned by the establishment of grade of streets in the subdivision.
4. The developer and subdivision engineer shall bear total responsibility for storm drain improvements.

The developer shall be responsible for the necessary facilities to provide drainage patterns and drainage controls such that properties within the drainage area are not adversely affected by storm

6. No house dwelling unit, or other structure shall be constructed on any lot in this addition by the owner accompanied by an agreement signed by the developer and/or owner, authorizing the city to make such improvements at prevailing private commercial rates, or have the same made by a contractor and pay for the same out of the escrow deposit, should the developer and/or owner fail or refuse to install the the same out of the escrow deposit, anound the developer analog owner and or netures to instant the required improvements within the time stated in such written agreement, but in no case shall the City be obligated to make such improvements itself. Such deposit may be used by the owner and/or developer as progress payments as the work progresses in making such improvements by making certified requisitions to the city secretary, supported by evidence of work done; or Until the developer and/or owner files a co-portes surety bond with the city secretary in a sum equal to the cost of such improvements for the designated area, guaranteeing the Installation thereof within the time stated in the bond, which time shall be fixed by the city council of the City of Rockwall.

I further acknowledge that the dedications and/or exaction's made herein are proportional to the impact of the Subdivision upon the public services required in order that the development will comport with the present and share growth needs of the City, I my successors and assigns hereby varive any claim, damage, or cause of action that I may have as a result of the dedication of exactions made herein.

STATE OF TEXAS:	
COUNTY OF ROCKWALL:	
Before me, the undersigned authority, on this day personally appeared	knowr
to me to be the person whose name is subscribed to the foregoing instrument and lacknowle	edged to m
that he executed the same for the purpose and consideration therein expressed, in the capa-	acity therein

Given upon my hand and seal of office this

Notary Public in and for the State of Texas

#### **CERTIFICATE OF APPROVAL**

CITY SIGNATURE BLOCK

Planning & Zoning Commission, Chairman

I hereby certify that the above and foregoing plat of an addition to the City of Rockwall. Texas, was approved by the City Council of the City of Rockwall on the day of

This approval shall be invalid unless the approved plat for such addition is recorded in the office of the County Clerk of Rockwall, County, Texas, within one hundred eighty (180) days from said date of final WITNESS OUR HANDS, this \_

Mayor, City of Rockwall

PROPERTY ADDRESS: 227 NATIONAL DRIVE, ROCKWALL, TX 75032 OWNER: NXG SERVICES, LLC ADDRESS: 5150 BOYD BLVD ROWLETT TX 75089



PHONE: 214-228-8490

PROFESSIONAL LAND SURVEYORS OFFICE: 2701 SUNSET RIDGE DRIVE, SUITE 303, ROCKWALL, TX 75032 SURVEYOR: BARRY S. RHODES - RPLS NO. 3691

WEBSITE: WWW.BURNSSURVEY.COM JOB NO.: 202400919-01 PREPARATION DATE: 09/27/2024 DRAWN BY: TD

FIRM NO. 10194366

#### **REPLAT** LOT 1. BLOCK 1 **NXG SERVICES ADDITION**

BEING A REPLAT OF LOT 3, BLOCK A, OF ROCKWALL 205 BUSINESS PARK, AN UNRECORDED SUBDIVISION. OUT OF THE J.R. JOHNSON SURVEY, ABSTRACT NO. 128, CITY OF ROCKWALL, ROCKWALL COUNTY, TEXAS CASE NO.



PHONE: (972) 771-7745 • EMAIL: PLANNING@ROCKWALL.COM

TO: Mayor and City Council

DATE: December 16, 2024

APPLICANT: Amanda Dailey

CASE NUMBER: Z2024-053; Zoning Change (AG to SF-10) for 205 Dial Lane

#### **SUMMARY**

Hold a public hearing to discuss and consider a request by Amanda Dailey for the approval of a <u>Zoning Change</u> from Agricultural (AG) District to Single-Family 10 (SF-10) District bring a 1.47-acre tract of land identified as Tract 3 of the N. Butler Survey, Abstract No. 183, City of Rockwall, Rockwall County, Texas, zoned Agricultural (AG) District, and addressed as 205 Dial Lane, and take any action necessary.

#### **BACKGROUND**

A portion of the subject property was annexed into the City of Rockwall on September 7, 1971 by *Ordinance No. 71-09* [*i.e. Case No. A1971-001*]. Based on the January 3, 1972 *Historic Zoning Maps*, this portion of the subject property was zoned Agricultural (AG) District. The balance of the subject property was annexed into the City of Rockwall on March 16, 1998 by *Ordinance No. 98-10* [*i.e. Case No. A1998-001*]. At the time of annexation this property was zoned Agricultural (AG) District and has remained zoned Agricultural (AG) District.

#### **PURPOSE**

On November 15, 2024, the applicant -- Amanda Dailey -- submitted an application requesting to change the zoning of the subject property from an Agricultural (AG) District to a Single-Family 10 (SF-10) District for the purpose of constructing a single-family home on the property.

#### ADJACENT LAND USES AND ACCESS

The subject property is addressed as 205 Dial Lane. The land uses adjacent to the subject property are as follows:

North:

Directly north of the subject property is a 17.1160-acre tract land of land (*i.e.* which is part of a larger 96.635-acre tract of land and is identified as Lot 6-1 of the G.W. Redlin Survey, Abstract No. 183) zoned Planned Development District 98 (PD-98) that makes up part of the Park Hills Subdivision. Beyond that is a 24.9036-acre tract of land (*i.e.* which is the remainder of the larger 96.635-acre tract of land and is identified as Lot 1 of the G.W. Redlin Survey, Abstract No. 183) zoned Planned Development District 71 (PD-71) and Planned Development District 98 (PD-98). North of this is SH-66, which is identified as a Minor Collector on the Master Thoroughfare Plan contained in the OURHometown Vision 2040 Comprehensive Plan.

South:

Directly south of the subject property is a 31.393-acre tract of land (i.e. Tract 3 of the N. Butler Survey, Abstract No 20) zoned Agricultural (AG) District. South of this are three (3) vacant lots (i.e. Tracts 4, 4-3, 4-4 of the N. Butler Survey, Abstract No. 20) zoned Agricultural (AG) District. Beyond this is Airport Road, which is identified as a M4U (i.e. major collector, four [4] lane, undivided roadway) on the Master Thoroughfare Plan contained in the OURHometown Vision 2040 Comprehensive Plan.

East:

Directly east of the subject property are two (2) vacant tracts of land (i.e. Tracts 1, 1-01 of the N. Butler Survey, Abstract No. 20) zoned Agricultural (AG) District. Beyond this is John King Boulevard, which is identified as a P6D

(i.e. principal arterial, six [6] lane, divided roadway) on the Master Thoroughfare Plan contained in the OURHometown Vision 2040 Comprehensive Plan.

West:

Directly west of the subject property is a 67.0750-acre tract of land (*i.e.* Lot 6 of the G.W. Redlin Survey, Abstract No. 183), which is zoned Planned Development District 98 (PD-98) and makes up part of the Park Hills Subdivision. Beyond this is a 30.099-acre tract of land (*i.e.* which is part of a 37.153-acre tract of land and is identified as Tract 6-3 of the G.W. Redlin Survey, Abstract No. 183) which is zoned Light Industrial (LI) District and belongs to the City of Rockwall. West of this is a municipal park (*i.e.* Harry Myers Park) which is situated on a 29.883-acre parcel of land and is zoned Light Industrial (LI) District.

MAP 1: LOCATION MAP YELLOW: SUBJECT PROPERTY



#### CHARACTERISTICS OF THE REQUEST

The applicant is requesting to rezone the 1.47-acre parcel of land from an Agricultural (AG) District to a Single-Family 10 (SF-10) District. It should be noted, that if this zoning change is approved, any development on the subject property will be required to adhere to all applicable requirements of the Unified Development Code (UDC) for a property that is zoned Single-Family 10 (SF-10) District.

#### **CONFORMANCE WITH THE CITY'S CODES**

According to Subsection 03.07, Single-Family 10 (SF-10) District, of Article 05, District Development Standards, of the Unified Development Code (UDC), "(t)he Single-Family 10 (SF-10) District is the property zoning classification for the majority of the City's existing single-family residential development and is the appropriate zoning classification for single-family developments with medium sized lots." In addition, "...this zoning district also accommodates public land uses, denominational and private schools, churches, and public/private parks essential to creating the basic neighborhood unit." In this case, the properties along Dial Lane that are adjacent to the subject property are zoned Agricultural (AG) District or Planned Development District 98 (PD-98) for Single-Family 8.4 (SF-8.4) District land uses. Based on this, the requested zoning change does appear to conform to the surrounding area. If the applicant's zoning request is approved, the subject property will be required to conform to all of the requirements stipulated for properties in a Single-Family 10 (SF-10) District, which are summarized as follows:

TABLE 1: SINGLE-FAMILY 10 (SF-10) DISTRICT STANDARDS

DWELLING UNITS/LOT	1.0
DWELLING UNITS/ACRE	4.4
MINIMUM DWELLING UNIT SIZE	2,500
MINIMUM LOT AREA	2,200 SF
MINIMUM LOT WIDTH (1)	80'

MINIMUM LOT DEPTH	100'
MINIMUM FRONT YARD SETBACK	20'
MINIMUM SIDE YARD SETBACK (2)	6'
MINIMUM REAR YARD SETBACK	10'
MINIMUM BETWEEN BUILDINGS	10'
MAXIMUM BUILDING HEIGHT	36'
MAXIMUM LOT COVERAGE	45.00%
MINIMUM REQUIRED PARKING SPACES (3) & (4)	2

#### NOTES:

- 1: FRONTAGE ON A PUBLIC STREET
- 2: THE SIDE SETBACK ADJACENT TO A STREET IS TREATED THE SAME AS A FRONT YARD BUILDING SETBACK.
- 3: MINIMUM LENGTH OF DRIVEWAY PAVEMENT FROM PUBLIC RIGHT-OF-WAY FOR REAR AND SIDE YARD IS 20-FEET.
- 4: AN ENCLOSED GARAGE SHALL NOT BE CONSIDERED IN MEETING THE OFF-STREET PARKING REQUIREMENTS.

#### CONFORMANCE WITH OURHOMETOWN VISION 2040 COMPREHENSIVE PLAN

According to the OURHometown Vision 2040 Comprehensive Plan, the subject property is located within the <u>Central District</u> and is designated for <u>Low Density Residential (LDR)</u> land uses. The <u>Central District</u> is defined as being "...composed of a wide range of land uses that vary from single-family to industrial... (t)he <u>Central District</u> still has some key vacant and underutilized tracts of land that are anticipated to shape the area moving forward." In addition, the <u>Land Use Plan</u> defines the <u>Low Density Residential</u> land use as a "...land use category [that] consists of residential subdivisions that are two (2) units per gross acre or less ..." In this case, the Single-Family 10 (SF-10) District allows up to 4.40 dwelling units per acre; however, the property does not have frontage on a public street and cannot be subdivided. Based on this, the applicant is requesting a density of one (1) dwelling unit per acre, but the request is more in line with the overall development standards of the Single-Family 10 (SF-10) District. Taking this into consideration, the applicant's request appears to be in conformance with the OURHometown Vision 2040 Comprehensive Plan.

#### <u>INFRASTRUCTURE</u>

Based on the proposed request, the following infrastructure is required to be constructed to provide adequate public services for the development of the subject property:

- (1) Roadways. Dial Lane is a private street that must be maintained by the property owner.
- (2) <u>Water</u>. The applicant will need to contact the Water Department to get the water lines located. There should be an existing water meter on the subject property that was used on the previous home.
- (3) <u>Wastewater</u>. There is no existing sewer available for this site. The applicant will need to reach out to Rockwall County for approval in order to get a septic system installed if it does not currently have one.

#### **NOTIFICATIONS**

On November 19, 2024, staff notified 16 property owners and occupants within 500-feet of the subject property. Staff also notified the Park Place Homeowners Association which is the only Homeowner's Association (HOA) or Neighborhood Organization within 1,500-feet of the subject property participating in the Neighborhood Notification Program. Additionally, staff posted a sign on the subject property, and advertised the public hearings in the Rockwall Herald Banner as required by the Unified Development Code (UDC). At the time this report was written, staff had not received any notices in regard to the applicant's request.

#### **CONDITIONS OF APPROVAL**

If City Council chooses to approve of the applicant's request to rezone the subject property from an Agricultural (AG) District to a Single-Family 10 (SF-10) District, then staff would propose the following conditions of approval:

(1) Any construction resulting from the approval of this <u>Zoning Change</u> shall conform to the requirements set forth by the Unified Development Code (UDC), the International Building Code (IBC), the Rockwall Municipal Code of Ordinances, city adopted

engineering and fire codes and with all other applicable regulatory requirements administered and/or enforced by the state and federal government.

### PLANNING AND ZONING COMMISSION

On December 10, 2024, the Planning and Zoning Commission approved a motion to recommend approval of the <u>Zoning Change</u> by a vote of 6-0, with Commissioner Conway absent.


NOTARY PUBLIC IN AND FOR THE STATE OF TEXAS

## **DEVELOPMENT APPLICATION**

City of Rockwall
Planning and Zoning Department
385 S. Goliad Street
Rockwall, Texas 75087

	PLANNING & ZONING CASE NO.
	MOTE: THE APPLICATION IS NOT CONSIDERED ACCEPTED BY THE CITY UNTIL THE PLANNING DIRECTOR AND CITY ENGINEER HAVE SIGNED BELOW.
	DIRECTOR OF PLANNING:
- 1	

	Rockwall, Texas 7508	37		CITY ENG	NEER:	3.			
DI EASE CHECK THE AP	PROPRIATE ROY RELOW TO	INDICATE THE TYPE O	E DEVELOPME	NT REQUES	ST ISELECT O	ONLY ONE BOX	]:		
PLEASE CHECK THE APPROPRIATE BOX BELOW TO INDICATE THE TYPE OF DE  PLATTING APPLICATION FEES:  MASTER PLAT (\$100.00 + \$15.00 ACRE) 1  PRELIMINARY PLAT (\$200.00 + \$15.00 ACRE) 1  FINAL PLAT (\$300.00 + \$20.00 ACRE) 1  REPLAT (\$300.00 + \$20.00 ACRE) 1  AMENDING OR MINOR PLAT (\$150.00)  PLAT REINSTATEMENT REQUEST (\$100.00)  SITE PLAN APPLICATION FEES:  SITE PLAN (\$250.00 + \$20.00 ACRE) 1  AMENDED SITE PLAN/ELEVATIONS/LANDSCAPING PLAN (\$100.00)			ZONING A ZONING SPECI PD DE OTHER A TREE VARIA NOTES: IN DETERI PER ACT	ZONING APPLICATION FEES:  ZONING CHANGE (\$200.00 + \$15.00 ACRE) 1  SPECIFIC USE PERMIT (\$200.00 + \$15.00 ACRE) 1  OTHER APPLICATION FEES:  TREE REMOVAL (\$75.00)  VARIANCE REQUEST/SPECIAL EXCEPTIONS (\$100.00) 2  NOTES:  1 IN DETERMINING THE FEE, PLEASE USE THE EXACT ACREAGE WHEN MULTIPLYING BY THE PER ACRE AMOUNT. FOR REQUESTS ON LESS THAN ONE ACRE, ROUND UP TO ONE (1) ACRE.  A \$1,000.00 FEE WILL BE ADDED TO THE APPLICATION FEE FOR ANY REQUEST THAT INVOLVES CONSTRUCTION WITHOUT OR NOT IN COMPLIANCE TO AN APPROVED BUILDING					
PROPERTY INFOR	RMATION [PLEASE PRINT]								
ADDRESS	205 Dia	1 Ln R	ockin,	all.	TX	7508	7		
SUBDIVISION				()	LOT		BLOCK		
GENERAL LOCATION	off of EWA	ashinator	st;	past	Han	y may	yers	Park	
	N AND PLATTING INF						1		
CURRENT ZONING	Agricultu		CURREN	T USE '	vacai	nt 10	+		
PROPOSED ZONING	single fami		PROPOSE			famil		me	
ACREAGE	1.47	LOTS [CURRENT]			- 1	[PROPOSED]	1		
REGARD TO ITS AP	PLATS: BY CHECKING THIS BOY PROVAL PROCESS, AND FAILUI IIAL OF YOUR CASE.	X YOU ACKNOWLEDGE TH RE TO ADDRESS ANY OF S	HAT DUE TO THE STAFF'S COMME	E PASSAGE NTS BY THE	OF <u>HB3167</u> TI DATE PROVID	HE CITY NO LON DED ON THE DEV	'GER HAS FL 'ELOPMENT (	EXIBILITY WITH CALENDAR WILL	
OWNER/APPLICAT	NT/AGENT INFORMAT	ION [PLEASE PRINT/CHI	ECK THE PRIMAI	RY CONTACT	T/ORIGINAL SI	GNATURES ARE	REQUIRED]		
OWNER #	tmanda Oc	ules	☐ APPLIC	CANT					
CONTACT PERSON 🗡	tmanda O	UN CONT	CONTACT PER	RSON					
ADDRESS S	117 marat	hon Ct	ADDF	RESS					
CITY, STATE & ZIP	Eockwall, T	X 75087	CITY, STATE	& ZIP					
PHONE (	469/360.	1113	PH	IONE					
E-MAIL		-	E-	MAIL					
NOTARY VERIFICATE SEFORE ME, THE UNDERSISTATED THE INFORMATION	ATION [REQUIRED] IGNED AUTHORITY, ON THIS DAY NON THIS APPLICATION TO BE T	Y PERSONALLY APPEAREI TRUE AND CERTIFIED THE	FOLLOWING:	rda	Dai	Dy (OWNER)	THE UNDER	RSIGNED, WHO	
NOVEM OF	M THE OWNER FOR THE PURPOS , TO COVER THE COS , 20  BY SIGNING WITHIN THIS APPLICATION TO T N WITH THIS APPLICATION, IF SUC	T OF THIS APPLICATION, HA THIS APPLICATION, I AGRE THE PUBLIC. THE CITY IS	S BEEN PAID TO T E THAT THE CITY ALSO AUTHORIZ	THE CITY OF I Y OF ROCKW ZED AND PEI	ROCKWALL ON ALL (I.E. "CITY") RMITTED TO R	THIS THE IS AUTHORIZED EPRODUCE ANY PUBLIC INFORM	AND PERMITT COPYRIGHTE	DAY OF TED TO PROVIDE D INFORMATION	
GIVEN UNIDER MY HAND AN	ND SEAL OF OFFICE ON THIS TH	DAY OF YOU	ember 1	20 24		Notary	IS J CANNON ID #134917 mmission Ex	7928 🕴 !	





## City of Rockwall Planning & Zoning Department 385 S. Goliad Street Page 1 Towns 75097

Rockwall, Texas 75087 (P): (972) 771-7745 (W): www.rockwall.com

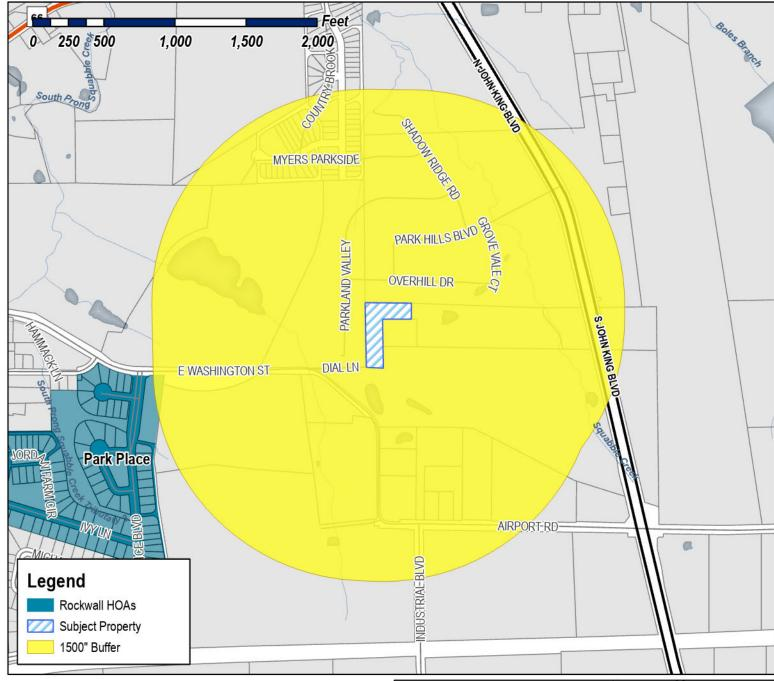
The City of Rockwall GIS maps are continually under development and therefore subject to change without notice. While we endeavor to provide timely and accurate information, we make no guarantees. The City of Rockwall makes no warranty, express or implied, including warranties of merchantability and fitness for a particular purpose. Use of the information is the sole responsibility of the user.





The City of Rockwall GIS maps are continually under development and therefore subject to change without notice. While we endeavor to provide timely and accurate information, we make no guarantees. The City of Rockwall makes no warranty, express or implied, including warranties of merchantability and fitness for a particular purpose. Use of the information is the sole responsibility of the user.





Case Number: Z2024-053

Case Name: Zoning Change from Agricultural(AG)

to Single-Family 10 (SF-10) District

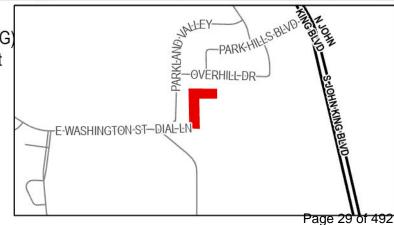
Case Type: Zoning

Zoning: Agricultural (AG) District

Case Address: 205 Dial Street

Date Saved: 11/5/2024

For Questions on this Case Call (972) 771-7745



From: Zavala, Melanie

Cc: <u>Miller, Ryan</u>; <u>Lee, Henry</u>; <u>Ross, Bethany</u>; <u>Guevara, Angelica</u>

Subject: Neighborhood Notification Program [Z2024-053]

Date: Wednesday, November 20, 2024 1:59:09 PM

Attachments: HOA Map (11.5.2024).pdf

Public Notice (P&Z) (11.18.2024).pdf

#### HOA/Neighborhood Association Representative:

Per your participation in the Neighborhood Notification Program, you are receiving this notice to inform your organization that a zoning case has been filed with the City of Rockwall that is located within 1,500-feet of the boundaries of your neighborhood. As the contact listed for your organization, you are encouraged to share this information with the residents of your subdivision. Please find the attached map detailing the property requesting to be rezoned in relation to your subdivision boundaries. Additionally, below is the summary of the zoning case that will be published in the Rockwall Herald Banner on Friday, November 22, 2024. The Planning and Zoning Commission will hold a public hearing on Tuesday, December 10, 2024 at 6:00 PM, and the City Council will hold a public hearing on Monday, December 16, 2024 at 6:00 PM. Both hearings will take place at 6:00 PM at City Hall, 385 S. Goliad, Rockwall, TX 75087.

All interested parties are encouraged to submit public comments via email to <a href="Planning@rockwall.com">Planning@rockwall.com</a> at least 30 minutes in advance of the meeting. Please include your name, address, and the case number your comments are referring to. These comments will be read into the record during each of the public hearings. Additional information on all current development cases can be found on the City's website: <a href="https://sites.google.com/site/rockwallplanning/development/development-cases.">https://sites.google.com/site/rockwallplanning/development/development-cases.</a>

#### Z2024-053: Zoning Change from AG to SF-10

Hold a public hearing to discuss and consider a request by Amanda Dailey for the approval of a Zoning Change from Agricultural (AG) District to Single-Family 10 (SF-10) District bring a 1.47-acre tract of land identified as Tract 3 of the N. Butler Survey, Abstract No. 183, City of Rockwall, Rockwall County, Texas, zoned Agricultural (AG) District, addressed as 205 Dial Lane, and take any action necessary.

Thank you,

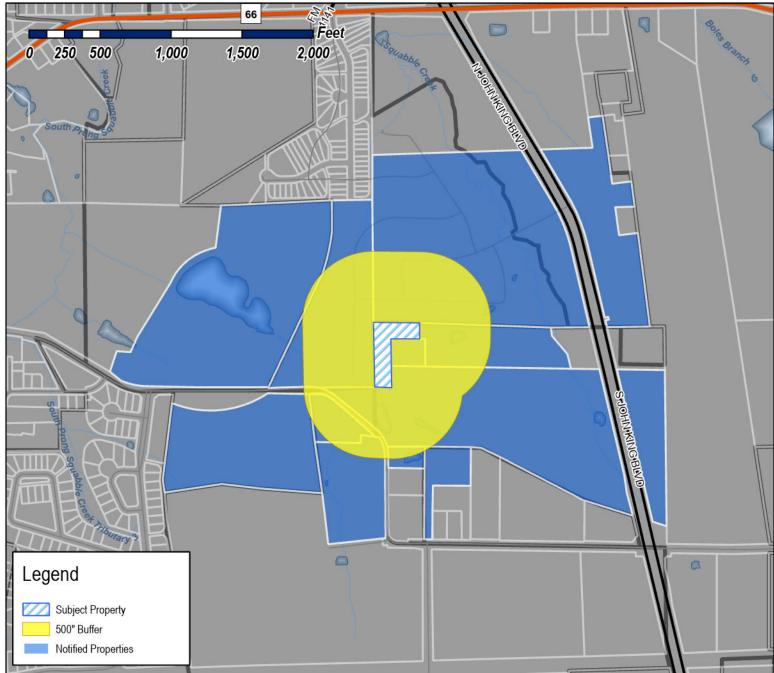
Melanie Zavala

Planning & Zoning Coordinator | Planning Dept. | City of Rockwall 385 S. Goliad Street | Rockwall, TX 75087 | Planning & Zoning Rockwall 972-771-7745 Ext. 6568



The City of Rockwall GIS maps are continually under development and therefore subject to change without notice. While we endeavor to provide timely and accurate information, we make no guarantees. The City of Rockwall makes no warranty, express or implied, including warranties of merchantability and fitness for a particular purpose. Use of the information is the sole responsibility of the user.





Case Number: Z2024-053

Case Name: Zoning Change from AG to SF-10

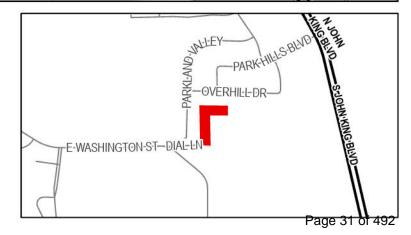
Case Type: Zoning

**Zoning:** Agricultural (AG) District

Case Address: 205 Dial Street

Date Saved: 11/18/2024

For Questions on this Case Call: (972) 771-7745



CITY OF ROCKWALL ATTN;MARY SMITH 385 S GOLIAD ST ROCKWALL, TX 75087

F & F HOLDINGS I, LTD 11226 INDIAN TRAIL DALLAS, TX 75229 F & F HOLDINGS I, LTD 11226 INDIAN TRAIL DALLAS, TX 75229

DEVENNEY DIANA 2944 PEGASUS DR GARLAND, TX 75044 QUALICO DEVELOPMENTS (US), INC 14400 THE LAKES BLVD BUILDING C, SUITE 200 AUSTIN, TX 78660 BAYS JACOB M 5602 YACHT CLUB DR. ROCKWALL, TX 75032

SOROPTIMIST INT'L OF ROCKWALL PO BOX 372 ROCKWALL, TX 75087 THE CHILDREN'S ADVOCACY CENTER FOR
ROCKWALL CTY

1350 E WASHINGTON ST
ROCKWALL, TX 75087

ROCKWALL PROPERTY CORP ATTN:BILL BRICKER 2235 RIDGE RD STE 201 ROCKWALL, TX 75087

FUNK JOSEPH 11226 INDIAN TRAIL DALLAS, TX 75229 ZAPH & ATH PROPERTIES LLC 929 ANNA CADE RD. ROCKWALL, TX 75087 CROSSPOINT COMMUNITY CHURCH P.O. BOX 1015 ROCKWALL, TX 75087

RESIDENT 945 E WASHINGTON ST ROCKWALL, TX 75087 RESIDENT 205 DIAL ROCKWALL, TX 75087 RESIDENT 1350 E WASHINGTON ROCKWALL, TX 75087

RESIDENT 1505 AIRPORT RD ROCKWALL, TX 75087 Property Owner and/or Resident of the City of Rockwall:

You are hereby notified that the City of Rockwall Planning and Zoning Commission and City Council will consider the following application:

#### Z2024-053: Zoning Change from AG to SF-10

Hold a public hearing to discuss and consider a request by Amanda Dailey for the approval of a <u>Zoning Change</u> from Agricultural (AG) District to Single-Family 10 (SF-10) District bring a 1.47-acre tract of land identified as Tract 3 of the N. Butler Survey, Abstract No. 183, City of Rockwall, Rockwall County, Texas, zoned Agricultural (AG) District, addressed as 205 Dial Lane, and take any action necessary.

For the purpose of considering the effects of such a request, the Planning and Zoning Commission will hold a public hearing on <u>Tuesday, December 10, 2024 at 6:00 PM</u>, and the City Council will hold a public hearing on <u>Monday, December 16, 2024 at 6:00 PM</u>. These hearings will be held in the City Council Chambers at City Hall, 385 S. Goliad Street.

As an interested property owner, you are invited to attend these meetings. If you prefer to express your thoughts in writing please return the form to:

#### Angelica Guevara

Rockwall Planning and Zoning Dept. 385 S. Goliad Street Rockwall, TX 75087

You may also email your comments to the Planning Department at planning@rockwall.com. If you choose to email the Planning Department please include your name and address for identification purposes.

Your comments must be received by Monday, December 16, 2024 at 4:00 PM to ensure they are included in the information provided to the City Council.

Sincerely,

Ryan Miller, AICP

Director of Planning & Zoning





MORE INFORMATION ON THIS CASE CAN BE FOUND AT: https://sites.google.com/site/rockwallplanning/development/development-cases

MOTAL WIT CHANGE OF THE COLOR O
PLEASE RETURN THE BELOW FORM
Case No. Z2024-053: Zoning Change from AG to SF-10
Please place a check mark on the appropriate line below:
☐ I am in favor of the request for the reasons listed below.
☐ I am opposed to the request for the reasons listed below.
Name:
Address:

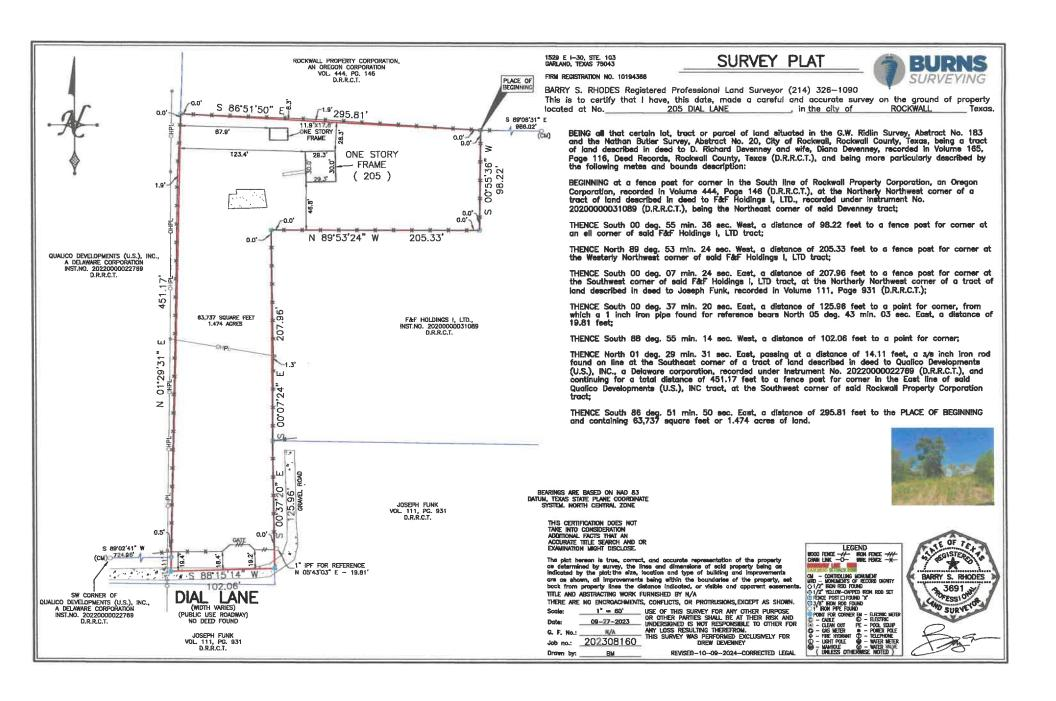
Tex. Loc. Gov. Code, Sec. 211.006 (d) If a proposed change to a regulation or boundary is protested in accordance with this subsection, the proposed change must receive, in order to take effect, the affirmative vote of at least three-fourths of all members of the governing body. The protest must be written and signed by the owners of at least 20 percent of either: (1) the area of the lots or land covered by the proposed change; or (2) the area of the lots or land immediately adjoining the area covered by the proposed change and extending 200 feet from that area.

PLEASE SEE LOCATION MAP OF SUBJECT PROPERTY ON THE BACK OF THIS NOTICE

PROPERTY ID AND LEGAL DESCRIPTION	OWNER ID, NAME, AND ADDRESS OWNER ID / %	EXEMPTIONS TAXING UNIT	S VALUES	2024 2025
12214 205 DIAL	DEVENNEY DIANA 65577	CRW	100.00 IMPROVEMENTS	0 31
	100.00%	GRW	100.00 LAND MARKET	+ 150,000 185,72
A0183 G W REDLINE & ABSTRACT N BUTLER, TRACT 3, ACRES 1,474	2944 PEGASUS DR	SRW	100.00 MARKET VALUE	= 150,000 186,03
TYPE: R DBA:	GARLAND TX 75044	CAD	100.00 SPECIAL USE EXCL APPRAISED VALUE	- 0 = 150,000 186,03
GEO ID: 0183-0000-0003-00-0R PROP USE: A1 MAP ID: 2-3			HS VALUE LIMIT	- 0
Ref ID1:         AS CODE:         A0183         MAPSCO:           Ref ID2:         R12214         SUBTYPE         RES         TIF:	(100)		CIRCUIT BRKR LIMIT	- 0 6,03
MKT AREA: N0077-2017 SUB MKT: EFF SIZE:	AGENT: EXP DATE:		NET APPRAISED	k <del></del>
LEGAL ACREAGE: 1.4740 ac APPR VAL METHOD: cost-local				= 150,000 180,00
GENERAL	REMARKS		SKETCH	
UTILITIES: R ZONING: Value Demi Hooper	N/C FOR 2019 PER GL / DEL METAL BN GONE FOR 2016 PER GL/N/C 2014 GL/CHG SITUS FROM AIRPORT RD TO			
TOPOGRAPHY: TAGS: NYL - PVC  ROAD ACCESS: P LAST APPR. DT:	DIAL FOR 08 PER GL			
AST INSP COMP DT: 2023-09-28				
VEXT INSP. DT: 2025-01-01 SUBSET:				
IEXT REASON: SR				
REASON NOTES: REDUCE FUNC. SEE SALES LISTIING - SR			14	
BUILDING PERMITS	PICTURE		COLUMN TO COMMUNICATION CONTRACTOR AND CONTRACTOR A	NOVO (STATE AND ADDRESS AND AD
B# ISSUE DT PERM # TYPE ACTIVE EST VAL APPR BUILDER COMMEN	T	9		Deposition of the second of th
	THE RESERVE TO STATE OF THE PARTY OF THE PAR			i.c
		No.		
		19	OB	
	A SHOWING A	12	168 ft²	12
INCOME APPROACH DATA	· · · · · · · · · · · · · · · · · · ·			
GBA: 0 UNITS: 0  WRA: 0 RENT: 0	<b>《通》:《李沙溪》是除</b> 为古兰三石			Co. Asserta
APPEAL HISTORY	<b>一种人工人工</b>			
	DATE			
2022 3780 A DECISION.A DEVENNEY DIANA 2022	3-07-03 2-07-07		ang atom approximately and approximately a	
2020 23177 A DECA-CAD DEVENNEY DIANA 2020	2-06-03		14	
SALES HISTORY  DATE TYPE QUAL SRC PRICE BUYER DATE TYPE BOOK	DEED HISTORY K/PG INST# BUYER SELLER	<u>                                     </u>		
1997-08-15 WD null/1		1		
1982-05-24 OT null/1				
Į.				
IMPROV	EMENT VALUATION		IMPROVEMENT DETÁIL ADJ	IMPROVEMENT FEATURES
# TYPE DESCRIPTION MODEL CLASS AREA UN PRO UNITS STY BUIL	LT YR COND VALUE DEP PHYS ECON	FUNC COMP ADJ VALUE	# ADJ TYPE ADJ AMT ADJ	% DESC CODE VA
		100.00 100.00 0.39 197 et Area: 100.00% 197		
1 OUT BUILDING 12 X 14 STCD: A1 168 Area: 0 Homes Style: Finish Out: 100 Quality: Structum	site Y (100.00%) 504 AS Code: 100.00% Mark ure: Ext. Wall:	et Area: 100.00% 197		
P/UP EXIST OB PER INSPECT & PICTOM FOR 2013 PER GL				
# TYPE DESCRIPTION MODEL CLASS AREA UN PRC UNITS STY BUILDING		FUNC COMP ADJ VALUE		
	175 1975 * 300 39.00 100.00 100.00 site Y (100.00%) 300 AS Code: 100.00% Mark	100.00 100.00 0.39 117 et Area: 100.00% 117		
Style: Finish Out: 100 Quality: Structu		777		
P/UP EXIST ST PER INSPECT & PICTOM FOR 2013 PER GL				
LAND VALUATIC			ADJUSTMENTS	PRODUCTIVITY VALUATION
L# DESCRIPTION				
A FACL MAP 3-3 AT YES AC	1.4740 ac 210000.00 0.600 AS Code: 100.00% Market Area: 100.00%	A 185,724 185,724	No	0.00
		,.		



Property ID: 12214



## 01 CENTRAL DISTRICT

### DISTRICT DESCRIPTION

The Central District is composed of a wide range of land uses that vary from single-family to industrial. The district's residential areas consist of suburban residential (e.g. Park Place), estate and rural residential (e.g. Rolling Meadows Subdivision), and higher density residential developments (e.g. Evergreen Senior Living). The Central District also incorporates a high volume of industrial land uses adjacent to the Union Pacific/Dallas Garland and Northeastern Rail Road line that bisects the district—and City—in an east/west direction. The Ralph Hall Municipal Airport and several other large public/school facilities are also located within the boundaries of this district.

02.20%

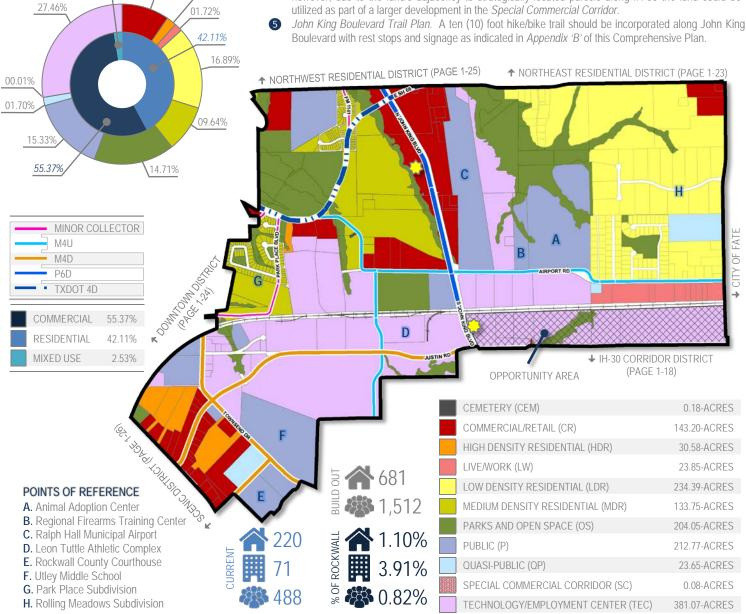
10.32%

John King Boulevard Trail Plan Rest Stop/Trailblazer Pylon

### **DISTRICT STRATEGIES**

The *Central District* still has some key vacant and underutilized tracts of land that are anticipated to shape the area moving forward. Taking these areas into consideration the following are the strategies for this district:

- 1 Live/Work. The live/work designation in this district is intended to provide flexibility for land owners, adjacent to the railroad tracks, to transition their properties -- when appropriate -- to low intensity office/retail land uses that are similar in scale and scope to the adjacent residential properties.
- 2 Suburban Residential. While many of the larger tracts in this area are not large enough to support a master planned community (which is characteristic of Northern Estates and Northwest Residential Districts), any new Suburban Residential developments should include a mix of larger to mid-sized lots. Lots in these developments should <u>not</u> be smaller than existing Suburban Residential lots in this district, but should be comparable in size to newer developments (i.e. Ridgecrest Subdivision). In addition, newer subdivisions adjacent to existing larger lot subdivisions should provide a transition (e.g. larger lots or a large landscape buffer) adjacent to the existing subdivision.
- 3 Commercial/Retail Centers. The commercial/retail centers in this district are intended to support existing and proposed residential developments, and should be compatible in scale with adjacent residential structures (i.e. are more characteristic of neighborhood/convenience centers); however, areas adjacent to John King Boulevard should be capable of accommodating mid to large-scale commercial users. All commercial developments should incorporate appropriate screening (e.g. berms, landscaping and large buffers) to transition uses.
- 4 Industrial/Special Commercial Corridor Opportunity Area. The area south of the railroad tracks that is indicated by a crosshatched pattern represents an opportunity area in the City of Rockwall. Due to its adjacency to the railroad tracks, the land is naturally suitable for Technology/Industrial land uses; however, due to the land's adjacency to strategically located parcels along IH-30 the land could be utilized as part of a larger development in the Special Commercial Corridor.



# Land Use NOT Permitted Land Use Permitted By-Right Land Use Permitted with Conditions Land Use Permitted Specific Use Permit (SUP) Land Use Prohibited by Overlay District Land Use Permitted as an Accessory Use

Antenna Dish

Utilities (*Non-Municipally Owned or Controlled*), Including Sanitary Landfill, Water Treatment, and Supply, and Wastewater Treatment

P Land Use Permitted with Conditions S Land Use Permitted Specific Use Permit (SUP) X Land Use Prohibited by Overlay District	SINGLE FAMILY 10 (SF-10) DISTRICT		
A Land Use Permitted as an Accessory Use  LAND USE SCHEDULE	LAND USE DEFINITION REFERENCE [Reference Article 13, Definitions]	CONDITIONAL USE REFERENCE Reference [Article 04, Permissible Uses]	SINGLE FAMILY 10 (SF-10) DISTRICT
AGRICULTURAL AND ANIMAL RELATED LAND USES	2.02(A)	2.03(A)	
Agricultural Uses on Unplatted Land	<u>(1)</u>		Р
Community Garden	<u>(11)</u>	<u>(7)</u>	S
Urban Farm	<u>(12)</u>	<u>(8)</u>	S
RESIDENTIAL AND LODGING LAND USES	2.02(B)	2.03(B)	
Residential Accessory Building or Structure	(1)	<u>(1)</u>	Р
Residential Garage	<u>(7)</u>	<u>(4)</u> & <u>(5)</u>	A
Guest Quarters/Secondary Living Unit/Accessory Dwelling Unit	(8)	<u>(6)</u>	A
Home Occupation	<u>(9)</u>	<u>(7)</u>	Р
Portable Building	<u>(15)</u>	<u>(10)</u>	Р
Residential Infill in an Established Subdivision	<u>(16)</u>	<u>(11)</u>	S
Single-Family Detached Structure	<u>(18)</u>	<u>(13)</u>	Р
Private Swimming Pool	<u>(20)</u>		A
Private Tennis Court	<u>(21)</u>		S
INSTITUTIONAL AND COMMUNITY SERVICE LAND USES	2.02(C)	2.03(C)	
Church/House of Worship	<u>(4)</u>	<u>(2)</u>	S
Daycare with Seven (7) or More Children	<u>(9)</u>	<u>(4)</u>	S
Group or Community Home	<u>(11)</u>	<u>(5)</u>	Р
Public or Private Primary School	<u>(21)</u>	<u>(7)</u>	S
Public or Private Secondary School	<u>(22)</u>	<u>(8)</u>	S
Temporary Education Building for a Public or Private School	<u>(23)</u>	<u>(9)</u>	S
RECREATION, ENTERTAINMENT AND AMUSEMENT LAND USES	2.02(E)	2.03(E)	
Public or Private Community or Recreation Club as an Accessory Use	<u>(4)</u>		S
Private Country Club	<u>(5)</u>		S
Temporary Fundraising Events by Non-Profit	<u>(7)</u>	<u>(4)</u>	Р
Public Park or Playground	(12)		Р
Tennis Courts (i.e. Not Accessory to a Public or Private Country Club)	(14)		S
RETAIL AND PERSONAL SERVICES LAND USES	2.02(F)	2.03(F)	
Temporary Real Estate Sales Office	(25)		Р
COMMERCIAL AND BUSINESS SERVICES LAND USES	2.02(G)	2.03(G)	
Temporary On-Site Construction Office	(18)	(6)	Р
INDUSTRIAL AND MANUFACTURING LAND USES	2.02(I)	2.03(I)	
Temporary Asphalt or Concrete Batch Plant	(2)	<u>(2)</u>	Р
Mining and Extraction of (Sand, Gravel, Oil and/or Other Materials)	(12)	(5)	S
UTILITIES, COMMUNICATIONS AND TRANSPORTATION LAND USES	2.02(K)	2.03(K)	
Antenna, as an Accessory	(2)	(1)	S
Antenna, for an Amateur Radio	(4)	(3)	A
Antonno Dich	(E)	(4)	۸

(5)

<u>(10)</u>

<u>(4)</u>

Α

S

<u>LEGEND:</u>		
	Land Use <u>NOT</u> Permitted	
Р	Land Use Permitted By-Right	
Р	Land Use Permitted with Conditions	
S	Land Use Permitted Specific Use Permit (SUP)	
Х	Land Use Prohibited by Overlay District	
А	Land Use Permitted as an Accessory Use	

# PERMITTED LAND USES IN AN SINGLE FAMILY 10 (SF-10) DISTRICT

LAND USE SCHEDULE	LAND USE DEFINITION REFERENCE [Reference Article 13, Definitions]	CONDITIONAL USE REFERENCE Reference [Article 04, Permissible Uses]	SINGLE FAMILY 10 (SF-10) DISTRICT
Municipally Owned or Controlled Facilities, Utilities and Uses	<u>(11)</u>		Р
Private Streets	<u>(12)</u>		S
Railroad Yard or Shop	<u>(14)</u>		S
Satellite Dish	<u>(16)</u>		A
Solar Energy Collector Panels and Systems	<u>(17)</u>	<u>(7)</u>	А
Utilities Holding a Franchise from the City of Rockwall	<u>(21)</u>		S
Utility Installation Other than Listed	<u>(22)</u>		S
Utility/Transmission Lines	(23)		S
Wireless Communication Tower	<u>(24)</u>		S

### **CITY OF ROCKWALL**

## **ORDINANCE NO. 25-XX**

AN ORDINANCE OF THE CITY COUNCIL OF THE CITY OF ROCKWALL. TEXAS, **AMENDING** THE UNIFIED DEVELOPMENT CODE [ORDINANCE NO. 20-02] OF THE CITY OF ROCKWALL, AS HERETOFORE AMENDED, SO AS TO APPROVE A CHANGE IN ZONING FROM AN AGRICULTURAL (AG) DISTRICT TO A SINGLE-FAMILY 10 (SF-10) DISTRICT FOR A 1.47-ACRE TRACT OF LAND IDENTIFIED AS TRACT 3 OF THE N. BUTLER SURVEY, ABSTRACT NO. 183, CITY OF ROCKWALL, ROCKWALL COUNTY, TEXAS, AND BEING MORE SPECIFICALLY DESCRIBED AND DEPICTED IN EXHIBITS 'A' & 'B' OF THIS ORDINANCE; PROVIDING FOR SPECIAL CONDITIONS: PROVIDING FOR A PENALTY OF FINE NOT TO EXCEED THE SUM OF TWO THOUSAND DOLLARS (\$2,000.00) FOR EACH OFFENSE; PROVIDING FOR A SEVERABILITY CLAUSE: PROVIDING FOR A REPEALER CLAUSE; PROVIDING FOR AN EFFECTIVE DATE.

WHEREAS, the City has received a request from Amanda Dailey for the approval of a <u>Zoning Change</u> from an Agricultural (AG) District to Single-Family 10 (SF-10) District for a 1.47-acre tract of land identified as Tract 3 of the N. Butler Survey, Abstract No. 183, City of Rockwall, Rockwall County, Texas, zoned Agricultural (AG) District, and more fully described and depicted in *Exhibits 'A' & 'B'* of this ordinance, which hereinafter shall be referred to as the *Subject Property* and incorporated by reference herein; and

WHEREAS, the Planning and Zoning Commission of the City of Rockwall and the governing body of the City of Rockwall in compliance with the laws of the State of Texas and the ordinances of the City of Rockwall have given the requisite notices by publication and otherwise, and have held public hearings and afforded a full and fair hearing to all property owners generally and to all persons interested in and situated in the affected area, and in the vicinity thereof, and the governing body in the exercise of its legislative discretion, has concluded that the Unified Development Code (UDC) [Ordinance No. 20-02] should be amended as follows:

NOW, THEREFORE, BE IT ORDAINED BY THE CITY COUNCIL OF THE CITY OF ROCKWALL, TEXAS:

**SECTION 1.** That the Unified Development Code (UDC) [*Ordinance No. 20-02*] of the City of Rockwall, Texas, as heretofore amended, be and the same are hereby amended by amending the zoning map of the City of Rockwall so as to change the zoning of the *Subject Property* from an Agricultural (AG) District to a Single-Family 10 (SF-10) District;

**SECTION 2.** That the *Subject Property* shall be used only in the manner and for the purposes provided for a Single-Family 10 (SF-10) District as stipulated in Section 01.01, *Use of Land and Buildings*, of Article 04, *Permissible Uses* and Section 03.01, *General Residential District Standards*, and Section 03.07, *Single-Family 10 (SF-10) District*, of Article 05, *District Development Standards*, of the Unified Development Code (UDC) [*Ordinance No. 20-02*] of the City of Rockwall as heretofore amended, as amended herein by granting of this zoning change, and as maybe amended in the future;

Z2024-053: Zoning Change from AG to SF-10 Ordinance No. 25-XX

Page | 1

**SECTION 3.** That the official zoning map of the City be corrected to reflect the changes in the zoning described herein;

**SECTION 4.** Any person, firm, or corporation violating any of the provisions of this ordinance shall be deemed guilty of a misdemeanor and upon conviction shall be punished by a penalty of fine not to exceed the sum of *Two Thousand Dollars* (\$2,000.00) for each offence and each and every day such offense shall continue shall be deemed to constitute a separate offense;

**SECTION 5.** If any section, paragraph, or provision of this ordinance or the application of that section, paragraph, or provision to any person, firm, corporation or situation is for any reason judged invalid, the adjudication shall not affect any other section, paragraph, or provision of this ordinance or the application of any other section, paragraph or provision to any other person, firm, corporation or situation, nor shall adjudication affect any other section, paragraph, or provision of the Unified Development Code (UDC) of the City of Rockwall, Texas, and the City Council declares that it would have adopted the valid portions and applications of the ordinance without the invalid parts and to this end the provisions for this ordinance are declared to be severable; and

**SECTION 6.** That all ordinances of the City of Rockwall in conflict with the provisions of this ordinance be and the same are hereby repealed, and all other ordinances of the City of Rockwall not in conflict with the provisions of this ordinance shall remain in full force and effect;

**SECTION 7.** That this ordinance shall take effect immediately from and after its passage.

PASSED AND APPROVED BY THE CITY COUNCIL OF THE CITY OF ROCKWALL, TEXAS, THIS THE 6<sup>th</sup> DAY OF JANUARY, 2025.

ATTEST:	Trace Johannesen, <i>Mayor</i>
Kristy Teague, City Secretary	
APPROVED AS TO FORM:	
Frank J. Garza, <i>City Attorney</i>	
1 <sup>st</sup> Reading: <u>December 10, 2024</u>	

Z2024-053: Zoning Change from AG to SF-10 Ordinance No. 25-XX

2<sup>nd</sup> Reading: January 6, 2025

Page | 2

## Exhibit 'A': Location Map

Address: 205 Dial Lane


Legal Description: Tract 3 of the N. Butler Survey, Abstract No. 183



Z2024-053: Zoning Change from AG to SF-10 Ordinance No. 25-XX

Page | 3

## Exhibit 'B': Survey



Z2024-053: Zoning Change from AG to SF-10 Ordinance No. 25-XX

Page | 4



PHONE: (972) 771-7745 • EMAIL: PLANNING@ROCKWALL.COM

**TO:** Mayor and City Council

CC: Mary Smith, City Manager

Joey Boyd, Assistant City Manager

FROM: Ryan Miller, Director of Planning and Zoning

DATE: December 16, 2024

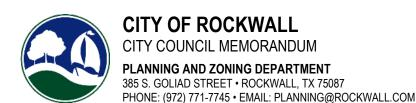
**SUBJECT:** Z2024-054; Amendment to Planned Development District 9 (PD-9)

On June 5, 2023, the City Council directed staff to begin the process of initiating zoning to amend the City's older Planned Development (PD) Districts in order to prepare consolidating ordinances (i.e. writing one [1] ordinance that supersedes all previous ordinances for the Planned Development Districts). The purpose of this effort is to [1] make zoning easier to understand for the City's external customers (i.e. developers, homebuilders, and citizens), and [2] to make the zoning ordinances easier to interpret internally by City staff; however, the proposed consolidating ordinances are not intended to change any of the requirements, concept plans, or development standards stipulated for any Planned Development (PD) District. This was successfully done recently to the Planned Development (PD) Districts for the Chandler's Landing Subdivision (i.e. Planned Development District 8 [PD-8]), Lakeside Village/Turtle Cove Subdivisions (i.e. Planned Development District 3 [PD-3]), and the Windmill Ridge Estates Subdivision (i.e. Planned Development District 13 [PD-13]).

Planned Development District 9 (PD-9) was originally adopted in 1973, and currently consists of 66 pages of regulations within ten (10) regulating ordinances. The Planned Development District also consists of approximately 205 development cases. The proposed draft ordinance consolidates these regulating ordinances and development cases into a single document. Staff should note that under the proposed amendment, staff is required to initiate zoning; however, the proposed consolidating ordinance will not change any of the requirements, concept plans, or development standards stipulated for any property within Planned Development District 9 (PD-9).

This being a zoning case, staff sent out 868 notices to all property owners and occupants within Planned Development District 9 (PD-9), and within 500-feet of the Planned Development District's boundaries. In addition, staff notified the Fox Chase, Benton Woods, Rainbow Lakes, Lago Vista, Lyndon Park, Water's Edge, Lake Ray Hubbard, Signal Ridge, Signal Ridge Phase 4, Chandler's Landing, The Cabanas at Chandlers, Match Point, Landing Townhomes, Cutter Hill Phase 3, Spyglass Phase 2 &3 Homeowner's Associations (HOAs), which were the only HOAs within 1,500-feet of Planned Development District 9 (PD-9) participating in the Neighborhood Notification Program. Included with the notice was a link to the City's website --which had all of the zoning documents associated with the case (i.e. the old Planned Development District 9 [PD-9] ordinances and the proposed draft ordinance) --, and included with the notice was a letter explaining the purpose of the zoning amendment. Currently, staff has received two (2) notices in opposition and one (1) in favor of the consolidated ordinance; however, as previously amended the consolidated ordinance does not change the current zoning ordinances.

To assist the City Council in understanding this zoning change, staff has included a copy of the current ordinances that make up Planned Development District 9 (PD-9), a timeline and summary of each development case associated with Planned Development District 9 (PD-9), and staff's proposed draft ordinance for comparison purposes. In accordance with the requirements of the Unified Development Code (UDC), staff brought the proposed zoning amendment to the Planning and Zoning Commission. On December 10, 2024, the Planning and Zoning Commission approved a motion to recommend approval of the case by a vote of 6-0, with Commissioner Conway absent. Should the City Council have any questions, staff will be available at the <u>December 16, 2024</u> City Council meeting.



TO: Mayor and City Council

**CC:** Mary Smith, *City Manager* 

Joey Boyd, Assistant City Manager

**PROM:** Bethany Ross; Planner **DATE:** December 16, 2024

SUBJECT: Development Cases for Planned Development District 9 (PD-9)

Planned Development District 9 (PD-9) was originally adopted in 1973, and currently consists of 66 pages of regulations within 10 regulating ordinances. The following is a timeline and summary of the ~205 development cases associated with this Planned Development District:

<u>RED</u>: EXPIRED ORDINANCES <u>BLUE</u>: SUPERSEDED ORDINANCES

**GREEN: PARTIALLY SUPERSEDED ORDINANCES** 

**ORANGE:** ORDINANCES

- JULY 23, 1968: [Case No. Not Found] A final plat was approved for Highland Acres Subdivision.
- OCTOBER 29, 1973 (ORDINANCE NO. 73-44): [Case No. A1973-006] An annexation was approved for a 138.5-acre portion of Planned Development District 9 (PD-9).
- OCTOBER 29, 1973 (ORDINANCE NO. 73-45): [Case No. A1973-007] An annexation was approved for a 53.6-acre portion of Planned Development District 9 (PD-9).
- <u>NOVEMBER 12, 1973 (ORDINANCE NO. 73-49)</u>: The original Planned Development District 9 (PD-9) was established as part of the 1972 Zoning Ordinance [Ordinance No. 72-02], and allowed the following land uses: shopping center uses, garden apartments, town homes, cluster homes, single-family units. [SUPERSEDED BY ORDINANCE NO. 86-55]
- <u>SEPTEMBER 10, 1979 (ORDINANCE NO. 79-16, S-008)</u>: A specific use permit (SUP) was approved for a municipally owned or controlled facility for the North Texas Municipal Water District.
- <u>JUNE 16, 1986 (ORDINANCE NO. 86-55)</u>: [Case No. PZ1986-003-01] This ordinance partially superseded the existing Planned Development District 9 (PD-9), and adopted a concept plan for the 287.403-acre tract of land and provided area requirements for the following uses: office/warehouse, single-family units, and general retail. [PARTIALLY SUPERSEDED BY ORDINANCE NO.'s 87-30, 88-13, 88-20, 95-17, 01-43, and 13-43]
- <u>APRIL 20, 1987</u>: [Case No. PZ1987-23-01-PP] A preliminary plat was approved for Lot 1, Block A, Buffalo Creek Office Park.
- MAY 18, 1987: [Case No. PZ1987-031-FP] A final plat was approved for Lot 1, Block A, Buffalo Creek Office Park.
- <u>MAY 18, 1987:</u> [Case No. PZ1987-032-01] A revised preliminary plat was approved for Planned Development District 9 (PD-9) for the purpose of reducing the required square footage for buildings and landscaped percentage in the office/warehouse area.
- <u>JUNE 1, 1987 (ORDINANCE NO. 87-30):</u> [Case No. PZ-1987-32-Z] This ordinance amended Ordinance No. 86-55.
   Under this amendment, the development standards for the office/warehouse use were amended. [PARTIALLY SUPERSEDED BY ORDINANCE NO. 95-17]
- MARCH 21,1988: [Case No. PZ1988-006-01] A preliminary plat was approved for Foxchase Subdivision, Phase 1.
- <u>APRIL 4, 1988:</u> [Case No. PZ1988-013-02] A conditional use permit (CUP) was approved to include a *garden center* as a listed use under *general retail* area.
- MAY 2, 1988: [Case No. PZ1988-005-01] A preliminary plat was approved for Lot 1, Block A, Buffalo Creek Shopping Village.
- MAY 2, 1988: [Case No. PZ1988-005-02] A site plan was approved to allow an indoor commercial amusement/recreation center.

- MAY 2, 1988: [Case No. PZ1988-005-03] A conditional use permit (CUP) was approved for an indoor commercial amusement/recreation center.
- <u>MAY 2, 1988 (ORDINANCE NO. 88-13):</u> [Case No. PZ1988-013-01] This ordinance amended Ordinance No. 86-55. Under this amendment, *garden center* was added as a listed use in the *general retail* area.
- MAY 2, 1988: [Case No. PZ1988-013-02] A conditional use permit (CUP) was approved for a garden center.
- MAY 2, 1988: [Case No. PZ1988-013-03] A site plan was approved for a *general retail building* in Buffalo Creek Shopping Center No. 2.
- MAY 2, 1988: [Case No. PZ1988-015-01] A final plat was approved for the Lot 1, Block A, Buffalo Creek Shopping Center No. 2.
- MAY 12, 1988: [Case No. PZ1988-021-01] A final plat was approved for the Lot 1, Block A, Buffalo Creek Shopping Center.
- <u>JUNE 6, 1988 (ORDINANCE NO. 88-20):</u> [Case No. PZ1988-017-01] This ordinance amended Ordinance No. 86-55. Under this amendment, a zoning change from Single-Family 12.5 (SF-12.5) District land uses to Single-Family 10 (SF-10) District land uses was approved for Foxchase Subdivision, Phase 1.
- JUNE 6, 1988: [Case No. PZ1988-017-02] A preliminary plat was approved for Foxchase Subdivision, Phase 1.
- AUGUST 11, 1988: [Case No. PZ1988-042-01] A final plat was approved for Foxchase Subdivision, Phase 1.
- MARCH 6, 1989: [Case No. PZ1989-004-01] A conditional use permit (CUP) was approved for a garden center.
- <u>DECEMBER 20, 1993:</u> [Case No. PZ1993-042-01] A final plat was approved for Foxchase Subdivision, Phase 2.
- MAY 16, 1994: [Case No. PZ1994-008-01] A final plat was approved for Foxchase Subdivision, Phase 3.
- NOVEMBER 7, 1994: [Case No. PZ1994-026-01] A preliminary plat was approved for Foxchase Subdivision, Phase 4.
- DECEMBER 19, 1994: [Case No. PZ1994-035-01] A final plat was approved for Foxchase Subdivision, Phase 4.
- MAY 15, 1995: [Case No. PZ95-019-01] A conditional use permit (CUP) was approved for a self-service car wash.
- MAY 15, 1995: [Case No. PZ95-019-01] A site plan was approved for a self-service car wash.
- MAY 15, 1995: [Case No. PZ95-019-01] A final plat was approved for Lot 1, Block A, Mark Carson Addition.
- MAY 15, 1995: [Case No. PZ95-8-RP] A replat was approved for Lots 1-R & 2-R, Block A, Buffalo Creek Shopping Center No. 2.
- <u>JUNE 5, 1995 (ORDINANCE NO. 95-17):</u> [Case No. PZ-95-8-Z/SPP.RP] This ordinance amended Ordinance No. 87-30.
   Under this amendment, the construction material requirements for Planned Development District 9 (PD-9) were revised.
- <u>JUNE 5, 1995:</u> [Case No. PZ-95-8-Z/SPP.RP] A replat was approved for Lots 2 and 3, Block A of Buffalo Creek Shopping Center.
- JUNE 5, 1995: [Case No. PZ-95-8-Z/SPP.RP] A site plan for was approved for a strip retail center.
- <u>DECEMBER 16, 1996:</u> [Case No. PZ1996-094-01-PP] A final plat was approved for Lots 1 & 2, Block A, Allen Anderson Addition.
- <u>JANUARY 21, 1997:</u> [Case No. PZ1996-89] A replat was approved for Lots 1-RA & 2-RA, Block A, Buffalo Shopping Village No. 2.
- OCTOBER 20, 1997: [Case No. PZ1997-072-01] A preliminary plat was approved for Foxchase Subdivision, Phase 5.
- <u>DECEMBER 9, 1997:</u> [Case No. PZ1997-088-01] A final plat was approved for Foxchase Subdivision, Phase 5.
- JULY 28, 1998: [Case No. PZ1998-044-01] A treescape plan was approved for Foxchase Subdivision, Phase 5.
- FEBRUARY 2, 1999: [Case No. PZ1999-005-01] A preliminary plat was approved for Foxchase Subdivision, Phase 6.
- <u>JUNE 21, 1999:</u> [Case No. PZ1999-39-01-Z] A zoning change from General Retail (GR) District land uses to Commercial (C) District land uses to allow a *major automotive repair facility* was denied for Lots 1-3, Block A, Allen Anderson Addition.
- <u>JUNE 21, 1999:</u> [Case No. PZ1999-39-02-CUP] A conditional use permit (CUP) to allow a *major automotive repair facility* was denied for the Allen Anderson Addition.
- JUNE 21, 1999: [Case No. PZ1999-39-03-FP] A final plat was denied for Lots 1-3, Block A, Allen Anderson Addition.
- <u>JULY 19, 1999:</u> [Case No. PZ1999-50-01-PP] A preliminary plat and concept plan was approved for Lots 1-9, Block A, Horizon Ridge Addition & Lots 1-3, Block B, Horizon Ridge Addition.
- <u>JULY 19, 1999:</u> [Case No. PZ1999-50-01-PP] A preliminary plat was approved for Lots 1-9, Block A, Horizon Ridge Addition & Lots 1-3, Block B, Horizon Ridge Addition.
- OCTOBER 18, 1999: [Case No. PZ1999-061-01] A final plat was approved for Foxchase Subdivision, Phase 6.
- OCTOBER 18, 1999: [Case No. PZ1999-074-01] A final plat was approved for Rainbow Lake Estates.
- <u>DECEMBER 20, 1999:</u> [Case No. PZ1999-082-01] A preliminary plat was approved for Lot 1, Block A, Walgreens Rockwall Addition.
- DECEMBER 20, 1999: [Case No. PZ1999-082-02] A site plan was approved for a general retail store (i.e. Walgreens).

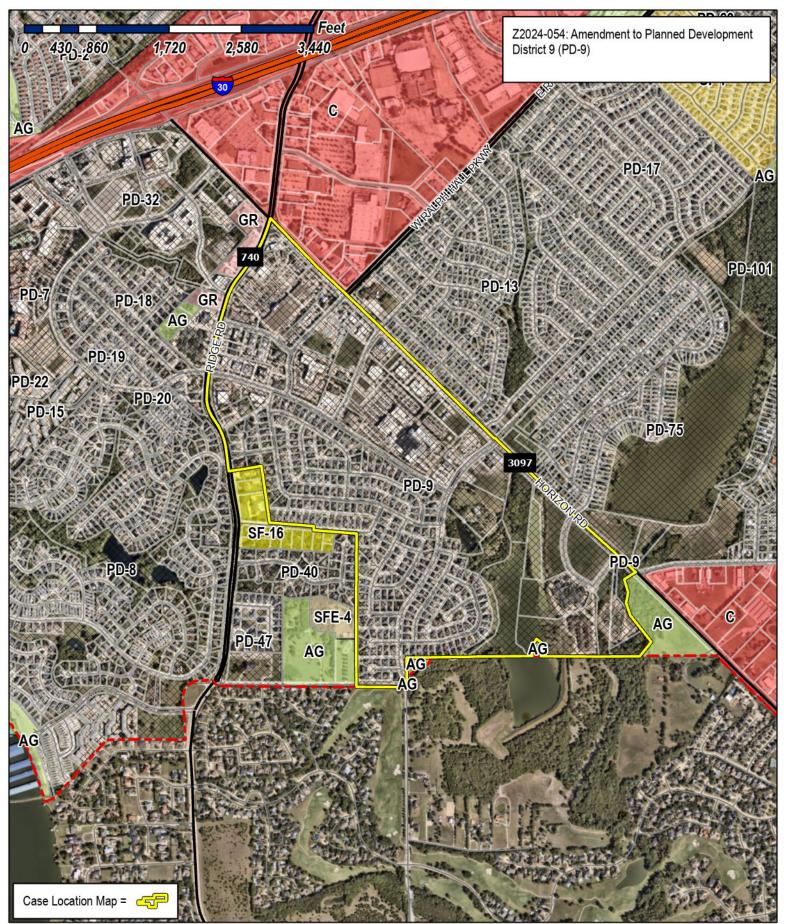
- <u>DECEMBER 20, 1999:</u> [Case No. PZ1999-082-03] A landscape plan was approved for a general retail store (i.e. Walgreens)
- <u>DECEMBER 20, 1999:</u> [Case No. PZ1999-082-04] A treescape plan was approved for a *general retail store* (i.e. Walgreens).
- <u>DECEMBER 20, 1999:</u> [Case No. PZ1999-090-01] A final plat was approved for Lots 1 & 2, Block A, Allen Anderson Addition.
- <u>DECEMBER 20, 1999:</u> [Case No. PZ1999-099-01] A replat was approved for Lot 29-R, Block C, Foxchase Subdivision, Phase 3.
- JANUARY 18. 2000: [Case No. PZ1999-109-01] A site plan was approved for a medical office building.
- FEBRUARY 21, 2000: [Case No. PZ2000-007-01] A final plat was approved for Lot 1, Block A, RDI Retail Addition.
- <u>JULY 17, 2000:</u> [Case No. PZ2000-060-01] A preliminary plat was approved for Lots 1 & 2, Block A, M.R.P. Investments
  Addition.
- <u>AUGUST 21, 2000:</u> [Case No. PZ2000-063-01] A final plat was approved for Lots 1 & 2, Block A, M.R.P. Investments
  Addition.
- AUGUST 21, 2000: [Case No. PZ2000-063-02] A site plan was approved for a medical office building.
- AUGUST 21, 2000: [Case No. PZ2000-063-03] A treescape plan was approved for a medical office building.
- AUGUST 21, 2000: [Case No. PZ2000-063-04] A landscape plan was approved for a medical office building.
- JANUARY 16, 2001: [Case No. PZ2000-113-01] A concept plan was approved for a strip retail center.
- <u>JANUARY 16, 2001:</u> [Case No. PZ2000-113-02] A preliminary plat was approved for Lots 1-13, Block A, Horizon Ridge Addition & Lots 1-5, Block B, Horizon Ridge Addition.
- <u>JULY 10. 2001:</u> [Case No. PZ2001-069-01-FP-SP-BE-LP-TP] A final plat, site plan (including building elevations), landscape plan, and treescape plan was approved for Lots 1-9, Block A, Horizon Ridge Addition & Lots 1-3, Block B, Horizon Ridge Addition.
- <u>SEPTEMBER 17, 2001 (ORDINANCE NO. 01-43):</u> [Case No. Z2001-012] This ordinance amended Ordinance No. 86-55.
   Under this amendment, use of a four-pump gasoline convince store was approved as an accessory use to a retail grocery facility. [EXPIRED: NO LONGER APPLICABLE]
- <u>NOVEMBER 19, 2001:</u> [Case No. PZ1999-049-01-FP] A final plat was approved for Lots 1 & 2, Block A, Horizon Ridge Center, Phase 1.
- <u>DECEMBER 16, 2002:</u> [Case No. PZ2002-102-RP/FP] A replat was approved for Lot 9R and 14, Block A, Horizon Ridge Addition.
- MARCH 17, 2003: [Case No. PZ2003-13-RP] A replat was approved for Lots 7R, 8R, & 12, Block A Horizon Ridge Addition.
- MARCH 17, 2003: [Case No. PZ2003-26-RP] A replat was approved for Lot 5R, Block A, Horizon Ridge Addition.
- <u>APRIL 21, 2003:</u> [Case No. PZ-2003-27-SP-BE-LP] A site plan including building elevations and landscape plan was approved for a *financial institution with a drive-through* (i.e. South Trust Bank).
- APRIL 21, 2003: [Case No. PZ-2003-29-RP] A replat was approved for Lot 10R and 13, Block A, Horizon Ridge Addition.
- <u>MAY 5, 2003:</u> [Case No. PZ2003-26-SP-BE-LP] A site plan including building elevations and landscape plan was approved for a *financial institution with a drive-through* (i.e. Bank of America).
- MAY 19, 2003: [Case No. PZ2003-035-01] A replat was approved for Lots 10R, 11R, 13, Block A, Horizon Ridge Addition.
- MAY 19, 2003: [Case No. PZ2003-035-02] A site plan was approved for a financial institution with a drive-through.
- MAY 19, 2003: [Case No. PZ2003-035-03] Building elevations were approved for a financial institution with a drivethrough.
- MAY 19, 2003: [Case No. PZ2003-035-04] A landscape plan was approved for a financial institution with a drive-through.
- JUNE 16, 2003: [Case No. P2003-009] A replat was approved for Lot 13R, Block A, Horizon Ridge Addition.
- <u>JULY 7, 2003</u>: [Case No. Z2003-004] A conditional use permit (CUP) was approved to allow combustible structural construction materials.
- <u>AUGUST 2, 2003:</u> [Case No. SP2003-005] A site plan was approved for a medical office building.
- OCTOBER 6, 2003 (ORDINANCE NO. 03-39): [Case No. A2003-001] An annexation was approved for Rainbow Lakes Subdivision and Foxchase Subdivision, Phase 7.
- OCTOBER 20, 2003: [Case No. SP2003-012] A site plan was approved for an office building.
- NOVEMBER 17, 2003: [Case No. P2003-025] A replat was approved for Lot 1, Block 1, Horizon Village Addition.
- <u>JANUARY 5, 2004 (ORDINANCE NO. 04-02):</u> [Case No. Z2003-014] A zoning change from Agricultural (AG) District to Single-Family 10 (SF-10) District was approved for Rainbow Lakes Subdivision and Foxchase Subdivision, Phase 7.

- JANUARY 20, 2024: [Case No. P2003-035] A replat was approved for Lots 10R1, 10R2, & 10R3, Block A, Horizon Ridge Addition.
- JANUARY 20, 2004; [Case No. SP2003-022] A site plan was approved for an office building.
- JULY 6, 2004: [Case No. P2004-022] A replat was approved for Lots 6 & 7, Block B, Horizon Ridge Addition.
- <u>SEPTEMBER 20, 2004:</u> [Case No. P2004-043] A replat was approved for Lot 8R, Block A, Horizon Ridge Addition.
- OCTOBER 18, 2004: [Case No. P2004-018] A final plat for was approved for Foxchase Subdivision, Phase 7.
- NOVEMBER 15, 2004: [Case No. P2004-053] A replat was approved for Lots 4 & 5, Block B, Horizon Ridge Addition.
- <u>NOVEMBER 15, 2004:</u> [Case No. P2004-054] A replat was approved for Lots 17, 18, 19, Block A, Horizon Ridge Addition.
- <u>NOVEMBER 15, 2004:</u> [Case No. SP2004-023] A site plan was approved for a medical office building (i.e. Rockwall Medical Center).
- <u>JULY 6, 2004:</u> [Case No. SP2004-009] A site plan was approved for office buildings.
- JANUARY 18, 2005: [Case No. P2004-069] A replat was approved for Lot 10, Block B, Horizon Ridge Addition.
- <u>FEBRUARY 7, 2005:</u> [Case No. SP2004-031] A site plan was approved for a medical office building (i.e. Open Imaging of Rockwall).
- FEBRUARY 21, 2005: [Case No. P2005-008] A replat was approved for Lots 15 & 16, Block A, Horizon Ridge Addition.
- FEBRUARY 21, 2005: [Case No. SP2005-003] A site plan was approved for a medical office building.
- MARCH 21, 2005: [Case No. SP2005-006] A site plan was approved for a medical office building (i.e. Eye Care Management of Rockwall).
- MAY 2, 2005: [Case No. SP2005-009] A site plan was approved for the expansion of a medical office building (i.e. Rockwall Medical Center)
- <u>MAY 2, 2005:</u> [Case No. Z2005-013] A Planned Development amendment to Planned Development District 9 (PD-09) was denied to add a permitted use for a *Congregate Care Facility/Elderly Housing*.
- MAY 2, 2005: [Case No. P2005-016] A replat was approved for Lot 11, Block B, Horizon Ridge Addition.
- <u>SEPTEMBER 27, 2005:</u> [Case No. SP2005-018] A site plan was approved for a restaurant with a drive-through (i.e Panda Express).
- OCTOBER 17, 2005 (ORDINANCE NO. 05-55, S-024): [Case No. Z2005-035] A specific use permit (SUP) was approved for a restaurant with a drive-through (i.e. Panda Express).
- DECEMBER 5, 2005: [Case No. P2005-042] A final plat was approved for Lot 1, Block A, Horizon Ridge Center, Phase I.
- JANUARY 17, 2006: [Case No. P2005-048] A replat was approved for Lot 4, Block A, Horizon Ridge Addition.
- MARCH 6, 2006: [Case No. P2006-005] An amended preliminary plat was approved for Horizon Ridge Center North.
- MARCH 6, 2006: [Case No. P2006-006] An amended preliminary plat was approved for Horizon Ridge Center South.
- APRIL 11, 2006: [Case No. SP2006-008] A site plan was approved for an office building.
- <u>JULY 11, 2006:</u> [Case No. SP2006-017] A site plan was approved for a medical office building (i.e. Rockwall Oral and Facial).
- SEPTEMBER 5, 2006: [Case No. P2006-035] A final plat was approved for Lots 1-14, Block A, Horizon Ridge Addition.
- <u>NOVEMBER 28,2006:</u> [Case No. SP2006-035] A site plan was approved for a Congregate Care Facility/Elderly Housing Facility (i.e. Lakeshore Assisted Living).
- FEBRUARY 5, 2007: [Case No. P2007-001] A replat was approved for Lot 21, Block A, Horizon Ridge Addition.
- SEPTEMBER 9, 2007: [Case No. SP2007-022] A site plan was approved for a office buildings.
- OCTOBER 9, 2007: [Case No. SP2007-021] A site plan was approved for medical office buildings (i.e. Horizon Ridge Medical Park).
- OCTOBER 15, 2007: [Case No. P2007-031] A replat was approved for Lots 1 & 2, Block A, Allen Anderson Addition.
- <u>JANUARY 22, 2008:</u> [Case No. SP2007-029] A site plan was approved for a medical office building (i.e. Presbyterian Hospital).
- <u>JANUARY 22, 2008:</u> [Case No. P2008-002] A replat was approved for Lot 15, Block A, Presbyterian Hospital of Rockwall Addition.
- JANURARY 29, 2008: [Case No. SP2007-025] A site plan was approved for a financial institution with a drive-through (i.e. Chase Bank).
- FEBRAURY 12, 2008: [Case No. SP2008-001] A site plan was approved for a medical office building.
- <u>FEBRUARY 12, 2008:</u> [Case No. SP2008-002] A site plan was approved for a medical office building (i.e. Lake Pointe Orthopedics).
- FEBRUARY 18, 2008: [Case No. P2008-004] A final plat was approved for Lot 7, Block C, Horizon Ridge Medical Park.

- MARCH 12, 2008: [Case No. SP2008-005] A site plan was approved for a medical office building.
- <u>MARCH 3, 2008:</u> [Case No. P2008-007] A replat was approved for Lots 16 and 17, Block A, Presbyterian Hospital of Rockwall Addition.
- APRIL 7, 2007: [Case No. P2008-012] A replat was approved for Lot 2, Block A, Mark Carson Addition.
- <u>APRIL 7, 2008:</u> [Case No. P2008-010] A replat was approved for Lot 18, Block A, Presbyterian Hospital of Rockwall Addition.
- APRIL 21, 2008: [Case No. P2008-013] A replat was approved for Lot 22, Block A, Horizon Ridge Addition.
- <u>JUNE 16, 2008:</u> [Case No. P2008-017] A replat was approved for Lots 16, 17, & 19, Block A, Presbyterian Hospital of Rockwall.
- JULY 21, 2008: [Case No. P2008-022] A replat was approved for Lot 8, Block C, Horizon Ridge Medical Park.
- <u>JANUARY 13, 2009:</u> [Case No. SP2008-016] A site plan was approved for a *medical office* complex south of the main entrance of Presbyterian Hospital of Rockwall.
- AUGUST 17, 2009: [Case No. P2009-017] A replat was approved for Lot 20, Block A, Presbyterian Hospital of Rockwall.
- NOVEMBER 24, 2009: [Case No. MIS2009-009] A tree preservation plan was approved for 832 Trumpeter Way.
- JANUARY 10, 2010: [Case No. SP2009-010] A site plan was denied for a retail store with gasoline sales (i.e. 7-Eleven).
- <u>JANUARY 15, 2010:</u> [Case No. Z2009-023] The applicant withdrew the specific use permit (SUP) request for a *retail store* with gasoline sales (i.e. 7-Eleven).
- MARCH 9, 2010: [Case No. SP2010-002] A site plan was approved for a medical office building.
- MARCH 30, 2010: [Case No. SP2010-003] A site plan was approved for a retail store with gasoline sales (i.e. 7-Eleven).
- <u>APRIL 19, 2010 (ORDINANCE NO. 10-09):</u> [Case No. Z2010-004] A specific use permit (SUP) was approved for a *retail* store with gasoline sales (i.e. 7-Eleven).
- <u>APRIL 19, 2010:</u> [Case No. Z2010-006] A specific use permit (SUP) was denied for a *minor auto repair shop* (i.e. Christian Brothers).
- <u>JULY 19, 2010:</u> [Case No. P2010-012] A final plat was approved for Lots 1 & 2, Block B, Horizon Ridge Center (i.e. 7-Eleven).
- OCTOBER 18, 2010 (ORDINANCE NO. 10-29): [Case No. Z2010-015] A specific use permit (SUP) was approved for outside storage at a retail store with gasoline sales (i.e. 7-Eleven).
- <u>FEBRUARY 8, 2011:</u> [Case No. SP2011-002] A site plan was approved for *gasoline sales* at Kroger but because the Planned Development District 9 (PD-09) amendment (Case No. Z2011-002) was denied on February 21, 2011, the site plan approval is considered invalid.
- <u>FEBRUARY 21, 2011:</u> [Case No. Z2011-002] An amendment to Planned Development District 9 (PD-09) was denied for the use of a proposed fuel center in conjunction with the existing *general retail store* (i.e. Kroger).
- <u>JULY 5, 2011 (ORDINANCE NO. 11-31):</u> [Case No. Z2011-012] This ordinance amended Ordinance No. 86-55. Under this amendment, use of a proposed fuel center in conjunction with the existing *general retail store* (*i.e. Kroger*).
- <u>JULY 12, 2011:</u> [Case No. SP2011-006] An amended site plan was approved for a Congregate Care Facility/Elderly Housing Facility (i.e. Broadmore Medical Lodge).
- NOVEMBER 7, 2011: [Case No. P2011-018] A final plat was approved for Lot 6, Block C, of Horizon Ridge Medical Park.
- NOVMEMBER 8, 2011: [Case No. SP2011-013] A site plan was approved for a general retail store (i.e. Autozone).
- <u>JANUARY 3, 2012:</u> [Case No. P2011-021] A replat was approved for lot 23, Block A, Horizon Ridge Addition but was never filed.
- <u>FEBRUARY 20, 2012:</u> [Case No. P2012-003] A preliminary plat was approved for Lots 1 & 2, Block A, Ridge/Summer Lee Addition.
- <u>FEBRUARY 28, 2012:</u> [Case No. SP2012-001] A site plan was approved for a *general retail store* (i.e. ALDI) on Lot 1, Block A, Ridge/Summer Lee Addition.
- APRIL 2, 2012: [Case No. P2012-008] A final plat was approved for Lots 1 & 2, Block A, Ridge/Summer Lee Addition.
- NOVEMBER 19, 2012 (ORDINANCE NO. 12-28): [Case No. A2012-002] An annexation was approved for Lot 1, Block B, Foxchase Subdivision. Phase 7.
- DECEMBER 17, 2012: [Case No. SP2012-027] A site plan was approved for a medical office building.
- <u>JULY 9, 2013:</u> [Case No. SP2013-012] A site plan was approved for a restaurant with a drive-through (i.e. Dunkin Donuts).
- AUGUST 14, 2013: [Case No. SP2013-021] An amended site plan was approved for a general retail store (i.e. Kroger).
- AUGUST 19, 2013: [Case No. P2013-025] A replat was approved for Lots 23, 24, & 25, Block A, Horizon Ridge Addition.
- AUGUST 19, 2013: [Case No. SP2013-019] A site plan was approved for two (2) office buildings.

- <u>AUGUST 19, 2013:</u> [Case No. Z2013-017] A specific use permit (SUP)was approved for a restaurant with a drive-through (i.e. Dunkin Donuts).
- <u>NOVEMBER 4, 2013 (ORDINANCE NO. 13-43):</u> [Case No. Z2013-026] This ordinance amended *Ordinance No. 86-55* and approved a zoning change from Single-Family 22.5 (SF-22.5) District land uses to a Single-Family 12.5 (SF-12.5) District land uses for Shady Dale Lane Subdivision.
- <u>NOVEMBER 4, 2013:</u> [Case No. P2013-036] A final plat was approved for Lot 1, Block A, NEC Ridge/Summer Lee Addition.
- <u>NOVEMBER 18, 2013:</u> [Case No. P2013-038] A replat was approved for Lots 26 and 27, Block A, Horizon Ridge Addition.
- JANUARY 14, 2014: [Case No. SP2013-031] A site plan was approved for a medical office building.
- JANUARY 21, 2014: [Case No. P2013-042] A final plat was approved for Lots 1-14, Block 1, Shady Dale Estates.
- <u>AUGUST 4, 2014:</u> [Case No. P2014-015] A final plat was approved for Lot 1, Block A, Eye Care and Laser Management of Rockwall.
- AUGUST 4, 2014: [Case No. SP2014-010] A site plan was approved for a medical office building.
- <u>SEPTEMBER 2, 2014:</u> [Case No. P2014-019] A replat was approved for Lot 21, Block A, Presbyterian Hospital of Rockwall Addition.
- <u>NOVEMBER 21, 2014:</u> [Case No. SP2014-030] An amended site plan was approved for a hospital (i.e. Presbyterian Hospital of Rockwall).
- March 16, 2015: [Case No. SP2015-003] A site plan was approved for a medical office building.
- MAY 12, 2015; [Case No. SP2015-009] A site plan was approved for a medical office building.
- MAY 12, 2015: [Case No. SP2015-010] A site plan was approved for a medical office building.
- JUNE 26, 2015: [Case No. P2015-026] A minor plat was approved for Lots 1-3, Block A, Temunovic Addition.
- JULY 6, 2015: [Case No. P2015-027] A replat was approved for Lot 2, Block A, Ridge/Summer Lee Addition.
- AUGUST 3, 2015: [Case No. P2015-032] A final plat was approved for Lots 4-6, Block A, Temunovic Addition.
- MAY 12, 2016: [Case No. SP2016-011] An amended site plan was approved for a general retail store (i.e. Walgreens).
- <u>JUNE 6, 2016 (ORDINANCE NO. 16-38, S-153):</u> [Case No. Z2016-012] A specific use permit (SUP) was approved for gasoline sales at Kroger.
- OCTOBER 11, 2016: [Case No. SP2016-020] A site plan was approved for a hospital (i.e. Presbyterian Hospital of Rockwall).
- NOVEMBER 21, 2016: [Case No. P2016-049] A replat was approved for Lot 22, Block A, Presbyterian Hospital.
- <u>JUNE 13, 2017:</u> [Case No. SP2017-017] An amended site plan was approved for a hospital (i.e. Presbyterian Hospital of Rockwall).
- <u>JULY 25, 2017:</u> [Case No. SP2017-023] A site plan was approved for a medical office building (i.e. Fisher and Zitterich).
- AUGUST 7, 2017: [Case No. P2017-036] A replat was approved for Lot 23, Block A, Presbyterian Hospital.
- OCTOBER 2, 2017 (ORDINANCE NO. 17-52, S-175): [Case No. Z2017-036] A specific use permit (SUP) was approved
  for exceeding the maximum height of a medical office building (i.e. Fisher and Zitterich) within the Scenic Overlay (SOV)
  District at 1310 Summer Lee Drive.
- <u>FEBRUARY 19, 2018</u>: [Case No. SP2018-001] A site plan was approved for a retail store with gasoline sales (i.e. 7-eleven).
- OCTOBER 1, 2018 (ORDINANCE NO.18-44, S-196): [Case No. Z2018-039] A specific use permit (SUP) was approved for a retail store with gasoline sales (i.e. 7-eleven).
- NOVEMBER 13, 2018: [Case No. SP2018-031] A site plan was approved for a retail store with gasoline sales (i.e. 7-eleven).
- FEBRUARY 4, 2019: [Case No. P2019-001] A replat was approved for Lots 4 & 5, Block B, Horizon Ridge Addition.
- FEBRAURY 4, 2019: [Case No. P2019-004] A replat was approved for Lot 7, Block A, Temunovic Addition.
- <u>FEBRUARY 19, 2019:</u> [Case No. P2019-001] A replat was approved for Lots 3 & 4, Block B, Horizon Ridge Center Addition.
- <u>APRIL 30, 2019:</u> [Case No. SP2019-011] An amended site plan was approved for a *medical office building* (i.e. Fisher and Zitterich).
- <u>SEPTEMBER 16, 2019:</u> [Case No. Z2019-019] A specific use permit (SUP) was withdrawn for a *freestanding commercial* antenna for a *government facility* (i.e. Fire Station No. 2).
- <u>JANUARY 14, 2020:</u> [Case No. SP2019-051] A site plan was approved for a hospital (i.e. Presbyterian Hospital of Rockwall)

- APRIL 20, 2020: [Case No. P2020-015] A replat was approved for Lot 24, Block A, Presbyterian Hospital.
- <u>APRIL 28, 2020:</u> [Case No. SP2020-004] A site plan was approved for a strip retail center (i.e. Crisp and Green & MOD Pizza).
- <u>JULY 14, 2020:</u> [Case No. SP2020-010] A site plan was approved for a medical office building (i.e. Ellis Medical Center).
- <u>AUGUST 3, 2020 (ORDINANCE NO. 20-26, S-228):</u> [Case No. Z2020-023] A specific use permit (SUP) was approved for residential infill in an established subdivision for 54 Shadydale Lane.
- OCTOBER 2, 2020: [Case No. SP2020-024] A site plan for 3140 Horizon Road was approved.
- OCTOBER 27, 2020: [Case No. MIS2020-013] A special exception to the material standards for residential fences was approved for 54 Shadydale Lane.
- <u>NOVEMBER 24, 2020:</u> [Case No. SP2020-030] An amended site plan was approved for a hospital (i.e. The Presbyterian Hospital CUP Building).
- <u>JANUARY 4, 2021 (ORDINANCE NO. 21-05, S-241):</u> [Case No. Z2020-051] A specific use permit (SUP) was approved for Residential Infill within Shady Dale Lane Subdivision.
- JANUARY 4, 2021: [Case No. P2020-051] A final plat was approved for Lot 1, Block A, SDI Rockwall Addition.
- <u>FEBRUARY 23, 2021:</u> [Case No. MIS2021-003] A special exception to the material standards for residential fences was approved for 54 Shadydale Lane.
- OCTOBER 4, 2021: [Case No. Z2021-037] A specific use permit (SUP) was approved for an accessory structure exceeding the maximum square footage for 54 Shadydale Lane.
- <u>MARCH 15, 2022:</u> [Case No. MIS2022-004] A special exception to the material standards for residential fences was approved for 54 Shadydale Lane.
- MAY 3, 2021: [Case No. P2021-017] A replat was approved for Lot 25, Block A, Presbyterian Hospital.
- <u>JANUARY 11, 2022:</u> [Case No. SP2021-035] A site plan was approved for a financial institution with a drive through (i.e. Frost Bank).
- MARCH 21, 2022: [Case No. P2022-007] A replat was approved for Lot 3, Block A, Allen Anderson Addition.
- <u>APRIL 12, 2022:</u> [Case No. SP2022-009] A site plan was approved for a *medical office building* (i.e. Capps, Morgan, Hodges).
- <u>DECEMBER 5, 2022:</u> [Case No. P2022-057] A replat for Lot 12, Block B, Horizon Ridge Addition was approved to establish the easements for the construction of a medical office (i.e. Capps, Morgan, Hodges).
- OCTOBER 29, 2024: [Case No. SP2024-035] An amended site plan was approved for a *general retail store* (i.e. Kroger).





## City of Rockwall Planning & Zoning Department 385 S. Goliad Street

Rockwall, Texas 75087 (P): (972) 771-7745 (W): www.rockwall.com

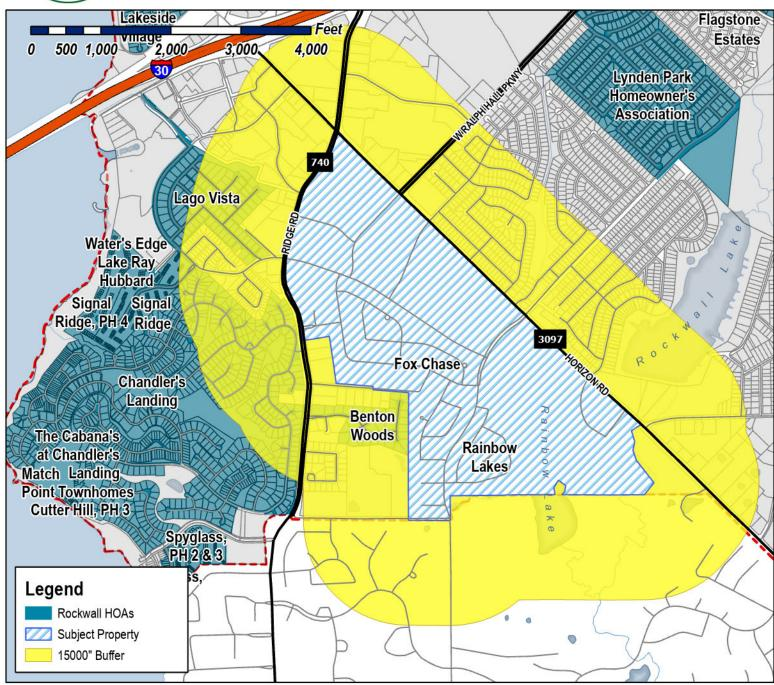
The City of Rockwall GIS maps are continually under development and therefore subject to change without notice. While we endeavor to provide timely and accurate information, we make no guarantees. The City of Rockwall makes no warranty, express or implied, including warranties of merchantability and fitness for a particular purpose. Use of the information is the sole responsibility of the user.





The City of Rockwall GIS maps are continually under development and therefore subject to change without notice. While we endeavor to provide timely and accurate information, we make no guarantees. The City of Rockwall makes no warranty, express or implied, including warranties of merchantability and fitness for a particular purpose. Use of the information is the sole responsibility of the user.





Case Number: Z2024-054

Case Name: Amendment to Planned

Development District 9 (PD-9)

Case Type: Zoning

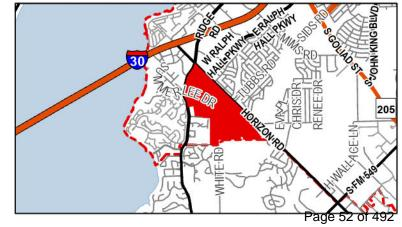
**Zoning:** Planned Development District 9

(PD-9)

Case Address: Foxchase Subdivision

Date Saved: 11/6/2024

For Questions on this Case Call (972) 771-7745



## Ross, Bethany

From: Zavala, Melanie

Sent: Wednesday, November 20, 2024 1:59 PM

**Cc:** Miller, Ryan; Ross, Bethany; Lee, Henry; Guevara, Angelica

**Subject:** Neighborhood Notification Program [Z2024-054]

**Attachments:** Public Notice (P&Z) (11.18.2024).pdf; HOA Map (11.6.2024).pdf

## HOA/Neighborhood Association Representative:

Per your participation in the <u>Neighborhood Notification Program</u>, you are receiving this notice to inform your organization that a zoning case has been filed with the City of Rockwall that is located within 1,500-feet of the boundaries of your neighborhood. As the contact listed for your organization, you are encouraged to share this information with the residents of your subdivision. Please find the attached map detailing the property requesting to be rezoned in relation to your subdivision boundaries. Additionally, below is the summary of the zoning case that will be published in the Rockwall Herald Banner on <u>Friday, November 22, 2024</u>. The Planning and Zoning Commission will hold a public hearing on <u>Tuesday, December 10, 2024 at 6:00 PM</u>, and the City Council will hold a public hearing on <u>Monday, December 16, 2024 at 6:00 PM</u>. Both hearings will take place at 6:00 PM at City Hall, 385 S. Goliad, Rockwall, TX 75087.

All interested parties are encouraged to submit public comments via email to <a href="Planning@rockwall.com">Planning@rockwall.com</a> at least 30 minutes in advance of the meeting. Please include your name, address, and the case number your comments are referring to. These comments will be read into the record during each of the public hearings. Additional information on all current development cases can be found on the City's website: <a href="https://sites.google.com/site/rockwallplanning/development/development-cases.">https://sites.google.com/site/rockwallplanning/development/development-cases.</a>

## Z2024-054: Amending PD-9

Hold a public hearing to discuss and consider a request by the City of Rockwall for the approval of a Zoning Change amending Planned Development District 9 (PD-9) [Ordinance No.'s 73-49, 86-55, 87-30, 88-13, 88-20, 95-17, 01-43, 04-02, 11-31, & 13-43] for the purpose of consolidating the regulating ordinances for a 307.57-acre tract of land situated within the E. Teal Survey, Abstract No. 207, City of Rockwall, Rockwall County, Texas, zoned Planned Development District 9 (PD-9), generally located south of Horizon Road [FM-3097], east of Ridge Road, and north of the southern corporate limits of the City of Rockwall, and take any action necessary.

Thank you,

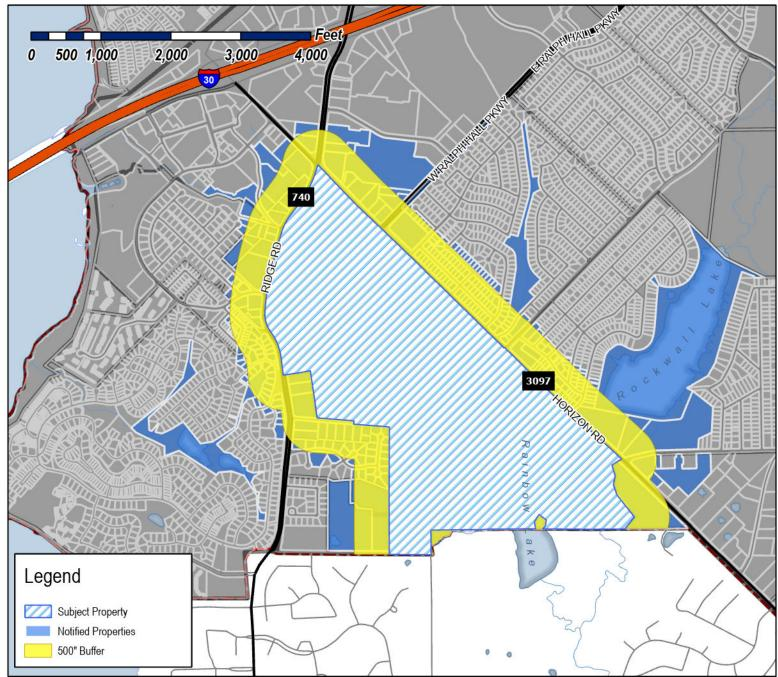
## Melanie Zavala

Planning & Zoning Coordinator | Planning Dept. | City of Rockwall 385 S. Goliad Street | Rockwall, TX 75087 | Planning & Zoning Rockwall 972-771-7745 Ext. 6568



The City of Rockwall GIS maps are continually under development and therefore subject to change without notice. While we endeavor to provide timely and accurate information, we make no guarantees. The City of Rockwall makes no warranty, express or implied, including warranties of merchantability and fitness for a particular purpose. Use of the information is the sole responsibility of the user.





Case Number: Z2024-054

Case Name: Amendment to Planned

Development District 9 (PD-9)

Case Type: Zoning

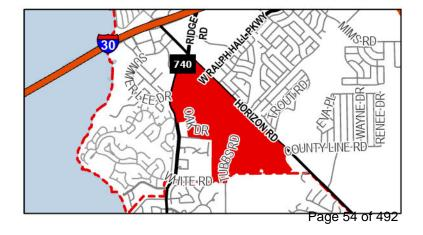
**Zoning:** Planned Development District 9

(PD-9)

Case Address: Foxchase Subdivision

Date Saved: 11/6/2024

For Questions on this Case Call: (972) 771-7745



## CHANDLERS LANDING COMMUNITY ASSOC 1 COMMODORE PLAZA ROCKWALL, TX 75032

# 2023 S H ADAMS REVOCABLE TRUST SHAWN LINDSEY ADAMS & HOLLI GAIL ADAMS TRUSTEES 1 MANOR CT HEATH, TX 75032

HATFIELD CLAUDETTE 1 SHADY DALE LN ROCKWALL, TX 75032

LOWES HOME CENTERS INC
1000 LOWES BLVD
MOORESVILLE, NC 28117
DECIDENT
RESIDENT

RESIDENT 1005 W RALPH HALL PKWY ROCKWALL, TX 75032 RESIDENT 101 BROCKWAY DR ROCKWALL, TX 75032

RESIDENT 101 FRANCE CT ROCKWALL, TX 75032 RESIDENT 101 MAPLERIDGE DR ROCKWALL, TX 75032 RENTFROW JENNIFER AND BRETT HOFFMAN 101 EASTERNER PLACE ROCKWALL, TX 75032

BECKER CHRISTIANE AND JOSEPH WORRALL 101 INDEPENDENCE PLACE ROCKWALL, TX 75032

SHOCKLEY URIAH B 101 OAKRIDGE DR ROCKWALL, TX 75032 MOULTON JENNIFER DEE 101 WINDMILL RIDGE DR ROCKWALL, TX 75032

RESIDENT 1010 W RALPH HALL PKWY ROCKWALL, TX 75032 KROGER TEXAS LP 1014 VINE STREET CINCINNATI, OH 45202

KROGER TEXAS LP 1014 VINE STREET CINCINNATI, OH 45202

BRIGHT WILLIAM MARK AND SHERRYL J 102 EASTERNER PLACE ROCKWALL, TX 75032 GARDNER PAUL S AND CINDY 102 INDEPENDENCE PL ROCKWALL, TX 75032 FUENTES MARIA E 102 MULBERRY LN ROCKWALL, TX 75032

FUENTES MARIA E 102 MULBERRY LN ROCKWALL, TX 75032 VU NGOC TRI AND LE THI THU AND DAVID VU 102 WINDMILL RIDGE DR ROCKWALL, TX 75032

RESIDENT 1020 W RALPH HALL PKWY ROCKWALL, TX 75032

HVCSG LLC 1027 WOODBRIDGE PLACE HEATH, TX 75032 RESIDENT 103 ALTHEA RD ROCKWALL, TX 75032 RESIDENT 103 MAPLERIDGE DR ROCKWALL, TX 75032

RESIDENT 103 WINDMILL RIDGE DR ROCKWALL, TX 75032 PARNELL TOMMY AND PATTI 103 BROCKWAY DRIVE ROCKWALL, TX 75032 MORENO SUSAN C 103 EASTERNER PL ROCKWALL, TX 75032

POPA VALENTIN D & CONSTANTA 103 FRANCE CT ROCKWALL, TX 75032 BCL REAL ESTATE LLC 103 GROSS RD BLDG A MESQUITE, TX 75149 BCL REAL ESTATE LLC 103 GROSS RD MESQUITE, TX 75149

UNDERHILL TERESA D AND STEPHEN TRISTAN DAVID RANEY JOHN CURTIS & BRENDA GAIL SMITH 103 INDEPENDENCE PL 103 OAKRIDGE DRIVE 104 EASTERNER PL ROCKWALL, TX 75032 ROCKWALL, TX 75032 ROCKWALL, TX 75032 NEWMAN DONALD T TREJO NICOLAS & MINDY **ROOKER ESTELLAMARIE & OBIE** 104 FRANCES CT 104 MAPLERIDGE DR 104 WINDMILL RIDGE DR ROCKWALL, TX 75032 ROCKWALL, TX 75032 ROCKWALL, TX 75032 **GABRIEL KAY GABRIEL KAY** RESIDENT 1040 TWIN BROOKS DRIVE 1040 TWIN BROOKS DRIVE 105 BROCKWAY DR **GRAND PRAIRIE, TX 75051 GRAND PRAIRIE, TX 75051** ROCKWALL, TX 75032 RESIDENT RESIDENT SCHUBERT LAURIE LEE 105 MAPLERIDGE DR 105 WINDMILL RIDGE DR 105 EASTERNER PLACE ROCKWALL, TX 75032 ROCKWALL, TX 75032 ROCKWALL, TX 75032 PARK SI GWAN & CROOKS JOHN O & PATRICIA K **HUGGS DENISE RAE** JUNG OK LEE 105 FRANCE CT 105 MULBERRY LN 105 INDEPENDENCE PL ROCKWALL, TX 75032 ROCKWALL, TX 75032 ROCKWALL, TX 75032 CM & C COMBS REAL ESTATE INVESTMENTS LLC BIRDSONG PAUL KENT AND KAREN M RESIDENT 105 N ALAMO RD SERIES K ROCKWALL FAMILY LAND 106 MAPLERIDGE DR ROCKWALL, TX 75087 10521 FINCHER ROAD ROCKWALL, TX 75032 ARGYLE, TX 76226 LAWRENCE JULIE & SUSAN J EVERETT DUGAN ADAM TL AND WHITNEY C ALLEN DONNA A 106 EASTERNER PL 106 FRANCE CT 106 WINDMILL RIDGE DR ROCKWALL, TX 75032 ROCKWALL, TX 75032 ROCKWALL, TX 75032 RESIDENT ORTIZ ADAN AND ANA ALVARENGA OSWALDO JR & JUDITH 107 WINDMILL RIDGE DR 107 BROCKWAY DR 107 EASTERNER PL ROCKWALL, TX 75032 ROCKWALL, TX 75032 ROCKWALL, TX 75032

LEAHOVCENCO ALEXANDR AND
YULYIA NESTERENKO
107 INDEPENDENCE PLACE

VALDEZ EULOGIO & JESUSA A
RESIDENT
108 MAPLERIDGE DR
108 MAPLERIDGE DR
109 MAPLERIDGE DR
100 MAPLERIDGE DR

ROCKWALL, TX 75032

ROCKWALL, TX 75032

RESIDENT SHARING SMILES LLC HUMBLE BRIAN

108 MULBERRY LN 108 CRYSTAL CT 108 EASTERNER PLACE

ROCKWALL, TX 75032 RICHARDSON, TX 75081 ROCKWALL, TX 75032

ROCKWALL, TX 75032

ROSEKRANS JOHN	GEIST JOANN	RESIDENT
108 HOMESTEAD BLVD	108 WINDMILL RIDGE DR	109 BROCKWAY DR
MILL VALLEY, CA 94941	ROCKWALL, TX 75032	ROCKWALL, TX 75032
RESIDENT 109 INDEPENDENCE PL ROCKWALL, TX 75032	RESIDENT 109 WINDMILL RIDGE DR ROCKWALL, TX 75032	POWELL ISAAC & ASHLEY TAYLOR 109 EASTERNER PL ROCKWALL, TX 75032
BARTHALT JULIE AND JOHN JR	MAC SPORTS AND REHAB LLC	MAXWELL CAROLE AND GARY
109 MAPLERIDGE DRIVE	11 SOUTH ANGELL ST	110 EASTERNER PL
ROCKWALL, TX 75032	PROVIDENCE, RI 2906	ROCKWALL, TX 75032
GAITAN JOSE EFRAIN	CROWTHER CHAD ETHAN	THE BELTRAN GROUP LLC
110 MAPLERIDGE DR	110 WINDMILL RIDGE DRIVE	1100 EDGEFIELD DR
ROCKWALL, TX 75032	ROCKWALL, TX 75032	PLANO, TX 75075
ROYALAND PROPERTIES LLC 11034 GRISSOM LANE DALLAS, TX 75229	RESIDENT 111 WINDMILL RIDGE DR ROCKWALL, TX 75032	KERR NICHOLAS H & THOMAS C KERR 111 BROCKWAY DR ROCKWALL, TX 75032
LONG DAMON & HEIDI 111 MAPLERIDGE DR ROCKWALL, TX 75032	HUCK AMBER L 111 TROUT ST ROCKWALL, TX 75032	FROST BANK ATTN: ACCOUNTING (DT SA FL 11) 111 W HOUSTON STREET SAN ANTONIO, TX 78205
MODERN PYRAMIDS INC	MCCLUNG CARL G AND MARESA A	REDDEN TRAVIS
1111 BELTLINE RD STE #100	1114 OXFORD CT	1115 CONCAN DRIVE
GARLAND, TX 75040	ROCKWALL, TX 75032	FORNEY, TX 75126
CHAKMAKJIAN ZAVEN C	RESIDENT	HARMON JIMMY R
1118 NEWCASTLE DRIVE	112 MAPLERIDGE DR	112 EASTERNER PL
ROCKWALL, TX 75032	ROCKWALL, TX 75032	ROCKWALL, TX 75032
WILLIAMS KATHY S	UNRUH CASSIDY A	RESIDENT
112 GLENN AVE	112 WINDMILL RIDGE RD	113 WINDMILL RIDGE DR
ROCKWALL, TX 75087	ROCKWALL, TX 75032	ROCKWALL, TX 75032
HEFFERNAN JOHN R	WILLIAMS GEORGE CRAIG	MEEDER JEFFREY S
113 BROCKWAY DR	113 MAPLERIDGE DRIVE	1137 SKYLAR DR
ROCKWALL, TX 75032	ROCKWALL, TX 75032	ROCKWALL, TX 75032

RESIDENT 114 MAPLERIDGE DR ROCKWALL, TX 75032 RESIDENT 114 WINDMILL RIDGE DR ROCKWALL, TX 75032 EDWARDS RICHARD J 1140 BENTON WOODS DR ROCKWALL, TX 75032

VU RUBY HONG-NGOC 11402 JOLA AVENUE GARDEN GROVE, CA 92843 SIPPLE CHRISTOPHER C & JENNIFER N 1145 SKYLAR DR ROCKWALL, TX 75032 RESIDENT 115 MAPLERIDGE DR ROCKWALL, TX 75032

RESIDENT 115 MULBERRY LN ROCKWALL, TX 75032

RESIDENT

115 WINDMILL RIDGE DR
ROCKWALL, TX 75032

STUBBS MARK A & CAROLYN C 1151 SKYLAR DR ROCKWALL, TX 75032

ERVIN PROPERTIES LLC 1155 W WALL STREET SUITE 101 GRAPEVINE, TX 76051 GEMMELL FAMILY LIVING TRUST
ANTONY JAMES FALCONER GEMMELL &
CAROLYN DOUGLAS GEMMELL - TR
1157 SKYLAR DR
ROCKWALL, TX 75032

RESIDENT 116 BASS RD ROCKWALL, TX 75032

RESIDENT 116 WINDMILL RIDGE DR ROCKWALL, TX 75032 WYONT RONALD M 116 MAPLERIDGE DR ROCKWALL, TX 75032 MASE FAMILY LIVING TRUST
RICHARD J MASE JR AND KRISTIANE K MASE TRUSTEES
1160 SKYLAR DR
ROCKWALL, TX 75032

RICHARD FLOYD M & TERI 1163 SKYLAR DR ROCKWALL, TX 75032 GARY & ELIZABETH TIMBES REVOCABLE LIVING TRUST GARY R TIMBES AND ELIZABETH S TIMBES - CO-TRUSTEES 1164 BENTON WOODS DR ROCKWALL, TX 75032

JAMESON JANIE 1164 SKYLAR DRIVE ROCKWALL, TX 75032

PINTOR KELLI AND ALFRED T 1168 SKYLAR DR ROCKWALL, TX 75032 RESIDENT 1169 SKYLAR DR ROCKWALL, TX 75032 VILLARREAL SELINA NICOLE 117 WINDMILL RIDGE DR ROCKWALL, TX 75032

WORSHAM JERRY L & CAROLYN C &
LUFF BRIAN LEE & LISA K
1172 SKYLAR DR
ROCKWALL, TX 75032

MITCHELL CASEY & DEANNA 1175 SKYLAR DR ROCKWALL, TX 75032 ESCOBAR SERGIO & ANABEL 118 ALTHEA RD ROCKWALL, TX 75032

PORTILLO LINDA FRANCES 118 WINDMILL RIDGE DR ROCKWALL, TX 75032 HAIL KATHLEEN 1181 SKYLAR DR ROCKWALL, TX 75032 DUPONT GARRETT J AND JENNY L 1187 SKYLAR DR ROCKWALL, TX 75032

HARRIS FAMILY REVOCABLE LIVING TRUST
WILLIAM J HARRIS AND JONNA R HARRISCOTRUSTEES
1188 BENTON WOODS DRIVE
ROCKWALL, TX 75032

RESIDENT 119 WINDMILL RIDGE DR ROCKWALL, TX 75032 PARKER BILLY W AND D'ANDREA TURNER 1193 SKYLAR ROCKWALL, TX 75032 CONFIDENTIAL 1199 SKYLAR DR ROCKWALL, TX 75032 SFR BORROWER 2021-2 LLC 120 S RIVERSIDE PLAZ SUITE 2000 CHICAGO, IL 60606 HPA TEXAS SUB 2017-1 LLC 120 S RIVERSIDE PLZ STE 2000 CHICAGO, IL 60606

HPA BORROWER 2019-2 LLC 120 SOUTH RIVERSIDE PLAZA SUITE 2000 CHICAGO, IL 60606 GONZALEZ ANTONIO & MARIA 120 WINDMILL RIDGE DR ROCKWALL, TX 75032 SONG CORPORATION 1200 HORIZON RD ROCKWALL, TX 75032

US REO LLC SERIES M 1200 JUPITER ROAD SUITE #940414 PLANO, TX 75094 RESIDENT 1201 ARISTA RD ROCKWALL, TX 75032

RESIDENT 1205 SKYLAR DR ROCKWALL, TX 75032

SCOTT R MAHLER LIVING TRUST SCOTT R MAHLER AND MARCUS DONALD MAHLER - TRUSTEES 1206 SKYLAR DR ROCKWALL, TX 75032

RESIDENT 1207 ARISTA DR ROCKWALL, TX 75032 BELT JACKIE 121 MULBERRY LN ROCKWALL, TX 75032

ALLEN L KEITH & BETTY L 1211 SKYLAR DR ROCKWALL, TX 75032 WINDELS R LEONARD 1212 SKYLAR DRIVE ROCKWALL, TX 75032 RESIDENT 1215 ARISTA DR ROCKWALL, TX 75032

HAMILTON LARRY WAYNE & REBA DIANE 1216 BENTON WOODS DR ROCKWALL, TX 75032 GASTON RICHARD 1217 SKYLAR DR ROCKWALL, TX 75032 MAXWELL GLENDA KAY 1218 SKYLAR DR ROCKWALL, TX 75032

RESIDENT 1220 HORIZON RD ROCKWALL, TX 75032 SUN T ENTERPRISES LLC 1221 ARISTA RD ROCKWALL, TX 75032 FRANCE'S LANDING LLC 12222 MERIT DRIVE STE 1000 DALLAS, TX 75251

WATSON WILLIAM B AND ELIZABETH A 1223 SKYLAR DR ROCKWALL, TX 75032 GULLION H DENNIS & KAY 1224 SKYLAR DR ROCKWALL, TX 75032 RODRIGUEZ PAUL AND JANAH HAMMOND 1229 SKYLAR DR ROCKWALL, TX 75032

ZOMER JOHN DAVID 123 TROUT ST ROCKWALL, TX 75032 GOFF SEAN & STEPHANIE BARNES 1250 BENTON WOODS DRIVE ROCKWALL, TX 75032 JAY & MALISHA LLC 1260 HERON LAKES CIR MOBILE, AL 36693

TYRELL ROBERT & KATHY 127 BASS RD ROCKWALL, TX 75032 HERNANDEZ ERIKA 127 MULBERRY LN ROCKWALL, TX 75032 HERNANDEZ SESAR M & MARTA P 127 PERCH RD ROCKWALL, TX 75032 RESIDENT 128 BASS RD ROCKWALL, TX 75032 OJEDA ELIZABETH RODRIGUEZ 128 ALTHEA RD ROCKWALL, TX 75032 WHITE DOVE CAPITAL LLC 12953 TRINITY BLVD STE 125 EULESS, TX 76040

RESIDENT 130 PERCH RD ROCKWALL, TX 75032 RESIDENT 1301 SUMMER LEE DR ROCKWALL, TX 75032 RESIDENT 1306 SUMMER LEE ROCKWALL, TX 75032

RESIDENT 131 MULBERRY LN ROCKWALL, TX 75032 SALAZAR JOSE & MARIA E 132 ALTHEA RD ROCKWALL, TX 75032 HALL & LEE LAND COMPANY LLC 1320 SUMMER LEE DR ROCKWALL, TX 75032

WADE CHELSEA L 133 ALTHEA ROAD ROCKWALL, TX 75032 PALMER CHRIS 135 TROUT ST ROCKWALL, TX 75032 LOWDENT LLC 1350 SUMMER LEE DR ROCKWALL, TX 75032

NATIONAL TRANSFER SERVICES, LLC 1360 POST OAK BLVD STE 100 # 16-2 HOUSTON, TX 77056 RESIDENT 139 LAKESIDE DR ROCKWALL, TX 75032 RESIDENT 140 TROUT RD ROCKWALL, TX 75032

ROCKWALL RETAIL CENTER LLC 1401 LAVACA STREET UNIT 42704 AUSTIN, TX 78701 TUTTLE LEON & BILLIE JEAN 1408 DHAKA DR ROCKWALL, TX 75087 GUZMAN LUIS & YOLANDA 142 ALTHEA RD ROCKWALL, TX 75032

VASQUEZ THOMAS J AND LORENA ALVARADO 147 TROUT ST ROCKWALL, TX 75032

RESIDENT 1489 SHADY GROVE CIR ROCKWALL, TX 75032 RESIDENT 149 LAKESIDE DR ROCKWALL, TX 75032

FW 1508 LLC 14951 DALLAS PARKWAY SUITE 400 DALLAS, TX 75254 STOKES AARON 15 KERIMORE COURT HEATH, TX 75032 DRAKE CARLA DEE & DENNIS HARTLINE 1501 SHADY GROVE CIR ROCKWALL, TX 75032

WECHES LAND LTD 1505 SUMMER LEE DR ROCKWALL, TX 75032 RESIDENT 152 ALTHEA RD ROCKWALL, TX 75032 WILSON FAMILY TRUST 15297 BOHLMAN RD SARATOGA, CA 95070

ALVARADO JOSE 154 TROUT ST ROCKWALL, TX 75032 ALVARADO JOSE 154 TROUT ST ROCKWALL, TX 75032 ALVARADO JOSE A 154 TROUT ST ROCKWALL, TX 75032

KUTI EMMANUEL AND ESE SFR JV-1 2019-1 BORROWER LLC SFR JV-1-202-1 BORROWER LLC **157 LAKESIDE DRIVE** 15771 RED HILL AVE 15771 RED HILL AVE ROCKWALL, TX 75032 TUSTIN, CA 92780 **TUSTIN, CA 92780** SC ROCKWALL LLC TNT INVESTEMENT LIMITED RESIDENT 16 VILLAGE LN STE 250 1606 HIDDEN CREEK DR 164 ALTHEA RD COLLEYVILLE, TX 76034 ROYSE CITY, TX 75189 ROCKWALL, TX 75032 BENT TREE REALTY CO RESIDENT RESIDENT 16475 DALLAS PKWY STE 880 165 LAKESIDE DR 166 TROUT RD ADDISON, TX 75001 ROCKWALL, TX 75032 ROCKWALL, TX 75032 **BALLARD STEVE & ANNABETH** YU JINWEN ARISTA OFFICE LP 1701 PAYNE ST APT 2006 1717 MAIN STREET SUITE 2950 17 SHADYDALE LANE ROCKWALL, TX 75032 **DALLAS, TX 75201 DALLAS, TX 75201** ESPINOSA DAVID AND ERIN LEMMOND BRENTON RESIDENT 174 TROUT DR 174 LAKESIDE DR 175 E INTERSTATE 30 ROCKWALL, TX 75032 ROCKWALL, TX 75032 GARLAND, TX 75043 MCCREARY LARRY & RESIDENT MAKARA MICHAEL AND LYNN SHIRLEY WINGO 177 ALTHEA RD 179 LAKESIDE DR 176 ALTHEA RD ROCKWALL, TX 75032 ROCKWALL, TX 75032 ROCKWALL, TX 75032 CROCHERON AVENUE LLC RESIDENT RESIDENT 18 BEVERLY ROAD 182 LAKESIDE DR 188 ALTHEA RD DOUGLASTON, NY 11363 ROCKWALL, TX 75032 ROCKWALL, TX 75032 FAEC HOLDINGS (ROCKWALL) LLC PARIS BRIAN I AND LINDSEY DOSKOCIL PATRICK AND GLINDA C/O HCP INC 189 LAKESIDE DR 19 SHADYDALE LN 1920 MAIN ST SUITE 1200 ROCKWALL, TX 75032 ROCKWALL, TX 75032 **IRVINE, CA 92614 BROWN WALTER R & MARJORIE C** RESIDENT

RAMIREZ EDDIE RAFAEL & CASSANDRA GAYLE 194 LAKESIDE DR ROCKWALL, TX 75032

BROWN WALTER R & MARJORIE C 196 WILLOW OAK WAY PALM COAST, FL 32137 RESIDENT 199 ALTHEA RD ROCKWALL, TX 75032

RESIDENT 199 LAKESIDE DR ROCKWALL, TX 75032 BYBEE TERRY DON & CATHERINE DENISE 2 SHADYDALE LANE ROCKWALL, TX 75032 MASSEY WAYNE O ETUX 200 MAPLERIDGE DR ROCKWALL, TX 75032

WHITNEY SARDIS LLC COMMUNITY BANK OF ROCKWALL **COLLINS MARIANNE R** 2001 MARCUS AVENUE SUITE N118 201 E KAUFMAN ST 201 MAPLERIDGE DR LAKE SUCCESS, NY 11042 ROCKWALL, TX 75087 ROCKWALL, TX 75032 **GUO ZHENJING AND** REED BRANDON ST JOSEPH'S RENTALS LLC FANRUI MENG 201 WINDMILL RIDGE DR 2012 BEDFORD RD 2017 RUMSON DRIVE ROCKWALL, TX 75032 BEDFORD, TX 76021 ARLINGTON, TX 76006 RESIDENT RESIDENT RESIDENT 202 LAKESIDE DR 202 MAPLERIDGE DR 202 WINDMILL RIDGE DR ROCKWALL, TX 75032 ROCKWALL, TX 75032 ROCKWALL, TX 75032 RESIDENT HENDERSON JORDAN RESIDENT 203 MAPLERIDGE DR 203 WINDMILL RIDGE DR 204 MAPLERIDGE DR ROCKWALL, TX 75032 ROCKWALL, TX 75032 ROCKWALL, TX 75032 RESIDENT RESIDENT RODRIGUEZ JOSE L JR 204 WINDMILL RIDGE DR 205 MAPLERIDGE DR 205 WINDMILL RIDGE DR ROCKWALL, TX 75032 ROCKWALL, TX 75032 ROCKWALL, TX 75032 RESIDENT RESIDENT LARUF PATRICIA 206 MAPLERIDGE DR 206 WINDMILL RIDGE DR 207 MAPLERIDGE DR ROCKWALL, TX 75032 ROCKWALL, TX 75032 ROCKWALL, TX 75023 MENDOZA-GARCIA FAVIOLA RUBI RESIDENT **CULEBRO EDGAR HAMED AND** 207 WINDMILL RIDGE DRIVE 208 MAPLERIDGE DR CLAUDIA ELVIRA JUAREZ VALDEZ ROCKWALL, TX 75032 ROCKWALL, TX 75032 208 ALTHEA RD **GONZALEZ MARIA A** RESIDENT RESIDENT

208 WINDMILL RIDGE DR ROCKWALL, TX 75032

ARCILA MARIA GABRIELA MORALES AND JOSE R MORALES ANGULO 209 MAPLERIDGE DRIVE ROCKWALL, TX 75032

> NIEMEYER RYAN 210 WINDMILL RIDGE DR ROCKWALL, TX 75032

ROCKWALL, TX 75032

209 LAKESIDE DR

RESIDENT 21 SHADYDALE LN ROCKWALL, TX 75032

RESIDENT 211 WINDMILL RIDGE DR ROCKWALL, TX 75032 RODRIGUEZ ALICIA 210 MAPLERIDGE DR ROCKWALL, TX 75032

209 WINDMILL RIDGE DR

ROCKWALL, TX 75032

RAMSAY ROSS 211 MAPLERIDGE DR ROCKWALL, TX 75032

RESIDENT **ROSSMAN CONNIE HERNANDEZ JOSE** 212 MAPLERIDGE DR 212 WINDMILL RIDGE DR 213 MAPLERIDGE DR ROCKWALL, TX 75032 ROCKWALL, TX 75032 ROCKWALL, TX 75032 CLEM CHRISTOPHER AND NANCY AND RESIDENT RESIDENT **HOLLY CLEM** 214 MAPLERIDGE DR 214 WINDMILL RIDGE DR 213 WINDMILL RIDGE ROCKWALL, TX 75032 ROCKWALL, TX 75032 ROCKWALL, TX 75032 **PS5 PROPERTIES LLC** YOUNG DANIEL JOSEPH MORRIS KATE E 214 STANFORD CT 2144 CORDERO RD 215 MAPLERIDGE DR HEATH, TX 75032 **DEL MAR, CA 92014** ROCKWALL, TX 75032 SMITH JACOB **RODRIGUEZ SUZANNA** HALL TIMOTHY D & BRENDA K 215 WINDMILL RIDGE 216 WINDMILL RIDGE DR 217 MAPLERIDGE DR ROCKWALL, TX 75032 ROCKWALL, TX 75032 ROCKWALL, TX 75032 CAMACHO JOEL MEJIA AND TURNER CYNTHIA J HAYMAC VENTURES LLC EMMA HERRERA LUNA 217 WINDMILL RIDGE 218 CULLINS ROAD 218 LAKESIDE DRIVE ROCKWALL, TX 75032 ROCKWALL, TX 75032 ROCKWALL, TX 75032 **BROWN REBECCA H &** REYNA FRANCISCO & DOLORES RESIDENT FIMER F HILL 218 WINDMILL RIDGE DR 220 ALTHEA RD 219 WINDMILL RIDGE DR ROCKWALL, TX 75032 ROCKWALL, TX 75032 ROCKWALL, TX 75032 RESIDENT RESIDENT RESIDENT 220 WINDMILL RIDGE DR 221 WINDMILL RIDGE DR 222 WINDMILL RIDGE DR ROCKWALL, TX 75032 ROCKWALL, TX 75032 ROCKWALL, TX 75032 LUU NGHIA H AND RESIDENT RESIDENT JULIE THURSTON 223 ALTHEA RD 223 WINDMILL RIDGE DR 224 WINDMILL RIDGE DR ROCKWALL, TX 75032 ROCKWALL, TX 75032 ROCKWALL, TX 75032 TURNER RICHARD D AND JANET L TURNER AND RIPP THOMAS V DR & HAZEL T YV ROCKWALL REALTY HOLDINGS LLC ANDREW M TURNER 2266 LAFAYETTE LNDG 2266 LAFAYETTE LNDG 226 ROCKWALL PARKWAY HEATH, TX 75032 ROCKWALL, TX 75032 ROCKWALL, TX 75032 **HWANG SEUNG RYONG &** RESIDENT REIMER TROY A & LISA C **EUN SUN KIM HWANG** 228 ROCKWALL PKWY 23 KESWICK CT 23 SHADY DALE LN ROCKWALL, TX 75032 HEATH, TX 75032 ROCKWALL, TX 75032

RESIDENT 230 LAKESIDE DR ROCKWALL, TX 75032 SHIPMAN KATHLEEN (MERRI) 230 ROCKWALL PKWY ROCKWALL, TX 75032 DICKINSON JIMMY AND BARBARA 2317 FAIRWAY CIR ROCKWALL, TX 75032

RESIDENT 232 ALTHEA RD ROCKWALL, TX 75032 KELLY EDDY DELMAR AND
REX ALLEN KELLY AND RUSSELL GENE KELLY
2324 E I-30
ROYSE CITY, TX 75189

RESIDENT 235 ALTHEA RD ROCKWALL, TX 75032

B R DALLAS PROPERTIES LLC 23801 CALABASAS RD STE 1036 CALABASAS, CA 91302 LEMUS MIGUEL 2381 FIELDCREST DRIVE ROCKWALL, TX 75032

WILLIS GEORGE V & KAREN 24 SHADY DALE LN ROCKWALL, TX 75032

RESIDENT 2400 HORIZON RD ROCKWALL, TX 75032 RESIDENT 242 ALTHEA RD ROCKWALL, TX 75032 1306 SUMMER LEE LLC 244 HARVEST RIDGE DR ROCKWALL, TX 75032

SERIES 305 WINTER PARK, A PROTECTED SERIES
WITHIN
DFRW INVESTMENT HOLDING LLC
2443 FILLMORE ST #380-3288
SAN FRANCISCO, CA 94115

TOVAR LUISIHNO 245 ALTHEA RD ROCKWALL, TX 75032 RESIDENT 2450 HORIZON RD ROCKWALL, TX 75032

SIDNEY S NOE REVOCABLE TRUST SIDNEY S NOE- TRUSTEE 2497 ASHBURY CIRCLE CAPE CORAL, FL 33991

SNIDER VICTOR BRUCE & JUDY LYNNE 25 SHADY DALE LN ROCKWALL, TX 75032 ASTUMIAN SARA LYNN 250 COUNTY ROAD 2504 MINEOLA, TX 75773

RESIDENT 2500 SUMMER LEE DR ROCKWALL, TX 75032 ALDI TEXAS LLC 2500 WESTCOURT ROAD DENTON, TX 76207 NEW BLB CORPORATION 2501 HORIZON RD ROCKWALL, TX 75032

CONFIDENTIAL 25014 KIOWA CRK SAN ANTONIO, TX 78255 RESIDENT 252 ALTHEA RD ROCKWALL, TX 75032 RESIDENT 2525 HORIZON RD ROCKWALL, TX 75032

C M GUIDRY REVOCABLE TRUST CHRISTOPHER MARK GUIDRY- TRUSTEE 2540 WINCREST DRIVE ROCKWALL, TX 75032

SELMA HOSPITALITY INC 2560 ROYAL LN STE 210 DALLAS, TX 75229 SELMA HOSPITALITY INC 2560 ROYAL LN STE 210 DALLAS, TX 75229

RESIDENT 2581 HORIZON RD ROCKWALL, TX 75032 SUDELA THOMAS S AND KAREN C 26 SHADY DALE LN ROCKWALL, TX 75032 HIMMELREICH STEVEN D & NANCY L 2620 WHITE RD ROCKWALL, TX 75032 RESIDENT 264 ALTHEA RD ROCKWALL, TX 75032 DUHON CRAIG R & DONNA L 2640 WHITE RD ROCKWALL, TX 75032 RESIDENT 265 ALTHEA RD ROCKWALL, TX 75032

PARVIN RHONDA 27 SHADY DALE LN ROCKWALL, TX 75032 RESIDENT 2700 SUMMER LEE ROCKWALL, TX 75032 TRAN JAY 2701 CEDAR COURT ROCKWALL, TX 75032

HARBOR LAKE POINTE INVESTORS LLC 2701 SUNSET RIDGE DR SUITE 607 ROCKWALL, TX 75032 HARBOR LAKE POINTE INVESTORS LLC 2701 SUNSET RIDGE DR SUITE 607 ROCKWALL, TX 75032 HERRIAGE JENNIFER RANEY & TIMOTHY 2701 WHISPERING OAKS ROCKWALL, TX 75087

MUMPHREY SCHEDRICK RANDTEZ AND MELODY HOSKINS 2702 FOXCHASE LANE ROCKWALL, TX 75032

ESTES JACK D & DELORES E 2703 CEDAR CT ROCKWALL, TX 75032 HOWELL BRIAN AND KATHRYN 2704 FOXCHASE LN ROCKWALL, TX 75032

DANZEISEN AMANDA WEST & LLOYD ROSS 2705 CEDAR CT ROCKWALL, TX 75032 NIXON KENNETH G & MARY H 2707 CEDAR CT ROCKWALL, TX 75032 ALBRECHT LAWRENCE & LINDA 2709 CEDAR CT ROCKWALL, TX 75032

VENTAS AH ROCKWALL LLC 27101 PUERTA REAL, SUITE 450 MISSION VIEJO, CA 92691 LUO JIAN AND KUN 2711 CEDAR CT ROCKWALL, TX 75032 ARMSTRONG MARY B 2713 CEDAR CT ROCKWALL, TX 75032

KRUSZ WILLIAM C & EVELYN KAY 2715 CEDAR CT ROCKWALL, TX 75032 WEINTRAUB DONALD AND KATHLEEN 28 SHADY DALE LANE ROCKWALL, TX 75032 RESIDENT 2805 HORIZON RD ROCKWALL, TX 75032

TAGGART MICHAEL AND KELLY 2843 MIRA VISTA LN ROCKWALL, TX 75032 RESIDENT 2850 RIDGE RD ROCKWALL, TX 75032 RESIDENT 2855 RIDGE RD ROCKWALL, TX 75032

RESIDENT 2860 RIDGE RD ROCKWALL, TX 75032 RESIDENT 2861 RIDGE RD ROCKWALL, TX 75032 RESIDENT 2865 RIDGE RD ROCKWALL, TX 75032

RESIDENT 2890 RIDGE RD ROCKWALL, TX 75032 HUFFMAN JAMES D & STEPHANIE L 29 SHADY DALE LN ROCKWALL, TX 75032 RESIDENT 2901 RIDGE RD ROCKWALL, TX 75032

RESIDENT RESIDENT **TOVAR LAURA** 2910 RIDGE RD 2911 RIDGE RD 2916 TANGLEGLEN DR ROCKWALL, TX 75032 ROCKWALL, TX 75032 ROCKWALL, TX 75032 RESIDENT RESIDENT RESIDENT 2918 RIDGE RD 2930 SOUTH RIDGE RD 2931 RIDGE RD ROCKWALL, TX 75032 ROCKWALL, TX 75032 ROCKWALL, TX 75032 BAKER DON RESIDENT RESIDENT 2931 RIDGE RD STE 101-220 2935 RIDGE RD 2945 LAGO VISTA LN ROCKWALL, TX 75032 ROCKWALL, TX 75032 ROCKWALL, TX 75032 PRINCE BARRY J RESIDENT STOKES LEVIN E & MISUZU 2945 LAGO VISTA LN 2951 RIDGE RD 2951 RISING TIDE DR ROCKWALL, TX 75032 ROCKWALL, TX 75032 FRISCO, TX 75034 PATEL HIMANSHU S AND NIKITA H STORBAKKEN JESSICA & NICHOLAS CONFIDENTIAL 2952 OAK DR 2953 LAGO VISTA LANE 2954 OAK DR ROCKWALL, TX 75032 ROCKWALL, TX 75032 ROCKWALL, TX 75032 WHISMAN RAYMOND V & KATHY M BRELAND JUNIOR L & SERENIAH K JORDAN WILLIAM 2956 LAGO VISTA LANE 2956 OAK DR 2958 OAK DR ROCKWALL, TX 75032 ROCKWALL, TX 75032 ROCKWALL, TX 75032 **BURBULYS PAUL D** FRIZZELL BARBARA **CROSSLAND RAY WALKER & STACY WORSHAM** 2961 HUNTERS GLN N 2959 OAK DR 2960 OAK DRIVE ROCKWALL, TX 75032 ROCKWALL, TX 75032 ROCKWALL, TX 75032

LAMBOURNE STEPHEN C & KELLY J 2961 OAK DR ROCKWALL, TX 75032

SERCY NORMAN W & MARSHA M 2963 LAGO VISTA LN

ROCKWALL, TX 75032

RESIDENT 2970 HORIZON RD ROCKWALL, TX 75032 POWELL TIMOTHY J AND BARBARA TURNER
POWELL
2962 HUNTERS GLEN N
ROCKWALL, TX 75032

WOOD DANNY A & CHERYL 2963 OAK DR ROCKWALL, TX 75032

BEKKA MUSTAPHA & JACQUELINE A 2970 N HUNTERS GLEN ROCKWALL, TX 75032 KEVIN T MONK AND LISA M MONK REVOCABLE LIVING TRUST KEVIN T AND LISA M MONK TRUSTEES 2962 OAK DR ROCKWALL, TX 75032

> RESIDENT 2969 N HUNTERS GLEN ROCKWALL, TX 75032

PREWITT CARROLL O JR AND MARY E 2970 OAK DR ROCKWALL, TX 75032 LANE RICHARD ALLAN 2971 OAK DRIVE ROCKWALL, TX 75032 VARNER GLENN MERRILL & CARRIE G 2972 OAK DR ROCKWALL, TX 75032 BOURQUIN LAUREN 2973 OAK DRIVE ROCKWALL, TX 75032

BOWERMAN FAMILY TRUST JACK E AND HELEN R BOWERMAN TRUSTEES 2974 OAK DR ROCKWALL, TX 75032

CHANCELLOR CINDY R 2975 HUNTERS GLEN NORTH ROCKWALL, TX 75032 EVANS JENNIFER BEARD 2975 OAK DR ROCKWALL, TX 75032

MORGAN DALE S & KAY C 2976 HUNTERS GLN N ROCKWALL, TX 75032 RAMOS EMILIO & MARIA C 2976 OAK DR ROCKWALL, TX 75032

KARLEN FRANK W & CHANDRA J 2977 OAK DR ROCKWALL, TX 75032

FOSTER DONNA JO 2978 OAK DRIVE ROCKWALL, TX 75032 SEXTON CHRISTOPHER 2979 OAK DR ROCKWALL, TX 75032 SALUCCI JOSEPH LILIA 2980 OAK DR ROCKWALL, TX 75032

DUNAWAY STEVEN FRANKLIN 2981 HUNTERS GLEN NORTH ROCKWALL, TX 75032 CONFIDENTIAL OWNER 2981 OAK DRIVE ROCKWALL, TX 75032 RESIDENT 2982 OAK DR ROCKWALL, TX 75032

ELWONGER MARLENA JOY AND JASON COLEMAN 2983 OAK DR ROCKWALL, TX 75032 BLACK SHERYL NKA SHERYL L COMPTON AND WILLIAM D COMPTON
2984 HUNTERS GLEN NORTH
ROCKWALL, TX 75032

QUALLS CHARLES S & MARY K 2985 OAK DR ROCKWALL, TX 75032

ANDERSON WILLIAM D & KRISTIN R 2987 HUNTERS GLN N ROCKWALL, TX 75032 HENDRICKS MILLIE E 2990 HUNTERS GLEN ROCKWALL, TX 75032 CONNET STEPHEN R AND DONNA JEAN 2990 OAK DRIVE ROCKWALL, TX 75032

CHOATE RANDELL G & CAROLYN J 2993 OAK DR ROCKWALL, TX 75032 RESIDENT 2994 HORIZON RD ROCKWALL, TX 75032 RESIDENT 2995 HORIZON RD ROCKWALL, TX 75032

THORNLEY JILL E & GERALD R 2996 HUNTERS GLN N ROCKWALL, TX 75032 BORGES DEAN A AND VALARIE D 2998 OAK DRIVE ROCKWALL, TX 75032 COUGHLIN BRIAN & KAREN 2999 OAK DR ROCKWALL, TX 75032

MITCHELL RYAN PATTON & AMANDA NICOLE 3 SHADYDALE LANE ROCKWALL, TX 75032 BESS JULIE M AND JOHN HAGAMAN 30 SHADY DALE LN ROCKWALL, TX 75032 RESIDENT 3000 HORIZON RD ROCKWALL, TX 75032

OUR SAVIOR EVANGELIC LUTHERAN CHURCH OF RESIDENT RESIDENT **ROCKWALL** 3001 RIDGE RD 3003 HORIZON RD C/O E H CONSTION ROCKWALL, TX 75032 ROCKWALL, TX 75032 3003 HORIZON ROCKWALL, TX 75032 HOYA CHARLOTTE G EEEM ENTERPRISES LLC RESIDENT 3006 OAK DR 3009 N SPRING CT 3007 OAK DR ROCKWALL, TX 75032 ROCKWALL, TX 75032 GARLAND, TX 75044 **FAULKNER SCOTT** SEALOCK MICHAEL C & SONIA KAY JBE RIDGE LLC **301 WINTER PARK** 3010 RIDGE RD **3012 RIDGE RD STE 204** ROCKWALL, TX 75032 ROCKWALL, TX 75032 ROCKWALL, TX 75032 JBE RIDGE LLC RESIDENT RESIDENT **3012 RIDGE RD STE 204** 3013 RIDGE RD 3014 RIDGE RD ROCKWALL, TX 75032 ROCKWALL, TX 75032 ROCKWALL, TX 75032 **GROSS STEPHEN R & MICHELLE L** RESIDENT RESIDENT 3014 OAK DR 3015 OAK DR 3016 RIDGE RD ROCKWALL, TX 75032 ROCKWALL, TX 75032 ROCKWALL, TX 75032 RESIDENT PEOPLES BILLY W RESIDENT 3018 RIDGE RD 302 S GOLIAD ST 3020 RIDGE RD ROCKWALL, TX 75032 ROCKWALL, TX 75087 ROCKWALL, TX 75032 **5 SHARP REAL ESTATE LLC 5 SHARP REAL ESTATE LLC 5 SHARP REAL ESTATE LLC** 3021 RIDGE RD #160 3021 RIDGE RD #160 3021 RIDGE RD #160 ROCKWALL, TX 75032 ROCKWALL, TX 75032 ROCKWALL, TX 75032 **5 SHARP REAL ESTATE LLC** CONFIDENTIAL RIDGE ROAD PROPERTIES LLC 3021 RIDGE RD #160 3021 RIDGE RD DR #198 3021 RIDGE RD PMB 144 ROCKWALL, TX 75032 ROCKWALL, TX 75032 ROCKWALL, TX 75032 **VANHORN WILLIAM & PENNI** OSBORN DAVID R & DELL A **FOLKS ARCHIE PATRICK & JANETTE E** JOSEPH HENRY & KRISTINE ELIZABETH ZYLKA 3021 RIDGE RD SUITE A PMB #131 3022 OAK DR 3021 RIDGE RD SUITE A-66 ROCKWALL, TX 75032 ROCKWALL, TX 75032 ROCKWALL, TX 75032 PETROCELLY JUNE LIVING TRUST COOKS LESTER L WHEELER KEITH P AND TINA KAREN MCMILLAN JUNE PETROCELLY TRUSTEE 3026 ANDREW DR **303 FEATHERSTONE** 3023 OAK DRIVE

FARMERSVILLE, TX 75442

ROCKWALL, TX 75087

ROCKWALL, TX 75087

2024 G S SLOAN REVOCABLE TRUST GARY DEAN & STEPHANIE ANN SLOAN -TRUSTEE 3030 OAK DR ROCKWALL, TX 75032

CLARK ROGER AND VICKIE LYNN 3033 OAK DRIVE ROCKWALL, TX 75032 RESIDENT 3035 RIDGE RD ROCKWALL, TX 75032

RESIDENT 305 WINTER PARK ROCKWALL, TX 75032 RESIDENT 3060 RIDGE RD ROCKWALL, TX 75032 BARTELL RICKY J 307 ROCKBROOK DR ROCKWALL, TX 75087

BARTELL RICKY J 307 ROCKBROOK DR ROCKWALL, TX 75087 RESIDENT 3085 RIDGE RD ROCKWALL, TX 75032

RESIDENT 309 WINTER PARK ROCKWALL, TX 75032

HORIZON RIDGE PROFFESSIONAL CNTR LTD 309 ROOKERY CT MARCO ISLAND, FL 34145 GILLEAN AND POTTER REAL ESTATE LLC 3090 RIDGE RD ROCKWALL, TX 75032 RESIDENT 3100 RIDGE RD ROCKWALL, TX 75032

VEAL JEREMY 3101 BOURBON ST ROCKWALL, TX 75032 PATTERSON BRANDY & RYAN LOCKWOOD 3103 BOURBON STREET CIR ROCKWALL, TX 75032 BELL WILLIAM B AND KRISTA D 3104 BOURBON STREET CIRCLE ROCKWALL, TX 75032

LYNN KELSIE 3105 BOURBON STREET CIRCLE ROCKWALL, TX 75032 LIEBSCH MICHAEL JR 3107 BOURBON STREET CIR ROCKWALL, TX 75032 NANCE CARLTON ERIC & RHONDA D 3107 OAK DR ROCKWALL, TX 75032

GREEN DAVID D JR AND JESSICA L 3108 BOURBON STREET CIR ROCKWALL, TX 75032 BOWERS DENNIS & COLLEEN 3108 OAK DR ROCKWALL, TX 75032 SORRELL PATRICIA A AND MARK ANDREWS 3109 BOURBON STREET CIR ROCKWALL, TX 75032

LONG SHAWN 3110 BOURBON STREET CIR ROCKWALL, TX 75032 RESIDENT 3111 BOURBON ST CIR ROCKWALL, TX 75032 RESIDENT 3112 BOURBON ST CIR ROCKWALL, TX 75032

RESIDENT 3113 BOURBON ST. CIR ROCKWALL, TX 75032 RESIDENT 3114 BOURBON ST CIR ROCKWALL, TX 75032 RESIDENT 3115 RIDGE RD ROCKWALL, TX 75032

BILLY AND VICKIE COLEMAN REVOCABLE TRUST
BILLY C COLEMAN AND VICKIE D COLEMAN TRUSTEES
3115 BOURBON ST CIR
ROCKWALL, TX 75032

MCMAHON SANDRA 3115 OAK DR ROCKWALL, TX 75032 BEVAN MARILYN 3116 OAK DR ROCKWALL, TX 75032 ANDERSON CLAUDIA 3117 BOURBON STREET CIR ROCKWALL, TX 75032 KELBERT ERIC R 3119 BOURBON STREET CIR ROCKWALL, TX 75032 IMAN SUE ROFFEE LIVING TRUST
IMAN SUE ROFFEE AND JOSEPH MICHAEL ALKIRWI
3121 BOURBON STREET CIRCLE
ROCKWALL, TX 75032

RESIDENT 3123 BOURBON ST CIR ROCKWALL, TX 75032 KUBIAK NICHOLAS E AND JENNIFER L 3123 OAK DR ROCKWALL, TX 75032 CHILDRESS SHERRY L 3124 OAK DR ROCKWALL, TX 75032

RESIDENT 3125 RIDGE RD ROCKWALL, TX 75032 YORK MICHELLE 3125 BOURBON STREET CIRCLE ROCKWALL, TX 75032

SLAUGHTER CATHY 3127 BOURBON STREET CIR ROCKWALL, TX 75032

HOUSE CHRISTOPHER W 3129 BOURBON STREET CIR ROCKWALL, TX 75032 MORTON JONNA 313 ROCKBROOK ROCKWALL, TX 75087 MILLS JASON E & SARAH C 313 WINTER PARK ROCKWALL, TX 75032

HOVAGUIMIAN MICHAEL GREGORY AND LARA 3131 BOURBON ST CR ROCKWALL, TX 75032 MISHLER JEREMY & CHRISTI 3131 OAK DR ROCKWALL, TX 75032 HALL KEVIN A & MICHELLE D 3133 BOURBON STREET CIR ROCKWALL, TX 75032

MANNO SHARON & PAUL FULLINGTON 3134 OAK DR ROCKWALL, TX 75032

RESIDENT 3136 HORIZON RD ROCKWALL, TX 75032 DODSON GERELDENE 3139 OAK DR ROCKWALL, TX 75032

RESIDENT 3140 HORIZON RD ROCKWALL, TX 75032 GARZA ERIC ISAAC AND KARINA RUBIO 3140 BOURBON STREET CIR ROCKWALL, TX 75032 CROWELL SHANNON P 3142 BOURBON STREET CIRCLE ROCKWALL, TX 75032

HOWARD WILLIAM ARTHUR AND DEBORAH 3144 BOURBON STREET CIR ROCKWALL, TX 75032 DICKINSON JONATHAN PAUL & THERESA MICHELLE 3144 OAK DRIVE ROCKWALL, TX 75032

SALITURE CODY AND BRITTANY 3146 BOURBON STREET CIRCLE ROCKWALL, TX 75032

STANLEY RONALD ALAN & JENNIFER J 3147 OAK DR ROCKWALL, TX 75032 RESIDENT 3150 HORIZON RD ROCKWALL, TX 75032 LEVINE ERIC HARRIS & MARIO MONZON

CUELLAR

3155 BOURBON STREET CIRCLE

ROCKWALL, TX 75032

HOWELL RANDALL R & DANA L 3155 OAK DR ROCKWALL, TX 75032 DIESSONGO THIERRY AND MARIAME DIESSONGO 3163 OAK DR ROCKWALL, TX 75032

RESIDENT 3164 HORIZON RD ROCKWALL, TX 75032 BELL CAROLYN 317 WINTER PARK ROCKWALL, TX 75032 PIKE MARTIN E & JANET L 3171 OAK DRIVE ROCKWALL, TX 75032 WEICHEL JAMES D & KRISTEN E 3182 OAK DR ROCKWALL, TX 75032

RESIDENT 3185 S RIDGE RD ROCKWALL, TX 75032 LEWELLYN DARYL G & SARAH 3187 RIDGE RD ROCKWALL, TX 75032 BALLI NOE III & LYNN E 3190 OAK DR ROCKWALL, TX 75032

CULLISON LLOYD AND REBECCA 3198 OAK DR ROCKWALL, TX 75032 KASIRI SAHBA AND SARA SADEGHI 32 SHADY DALE LN ROCKWALL, TX 75032

JANKE JOEL & HALEY BETHEL 3200 OAK DR ROCKWALL, TX 75032

ST CLAIR PAUL M & GENEVIEVE J 3201 RIDGE RD ROCKWALL, TX 75032 SWAGERTY TOMMY & DEBORAH K HARGROVE 321 WINTER PARK ROCKWALL, TX 75032 KIYA ENTERPRISES INC OF ROCKWALL 3312 HAYLEY COURT RICHARDSON, TX 75082

SOUTHTRUST BANK
C/O WELLS FARGO
333 MARKET ST 10TH FLOOR 10TH
FLMACA0109-101
SAN FRANCISCO, CA 94105

TINDALL CINDY P 34 SHADY DALE LN ROCKWALL, TX 75032 RESIDENT 3520 HORIZON ROCKWALL, TX 75032

DRIBBEN FAMILY TRUST RONALD MARTIN DRIBBEN AND DOLLY MARNA DRIBBEN- COTRUSTEES 357 MARIAH BAY DR HEATH, TX 75032

HAYWOOD CHARLES E AND LISA K 36 IONA DRIVE RD3 TAURANGA NEW ZEALAND 3173, WATSON BRANDON AND VALERIE 36 SHADY DALE LN ROCKWALL, TX 75032

PARKER SLURPEE 2 LLC 3600 POTOMAC AVENUE HIGHLAND PARK, TX 75205 RESIDENT 3615 FM3097 ROCKWALL, TX 75032 RESIDENT 3775 FM3097 ROCKWALL, TX 75032

RESIDENT 38 SHADYDALE LN ROCKWALL, TX 75032 MMAC 300 ROCKWALL TX LLC C/O MONTECITO MEDICAL REAL ESTATE, ATTN BRIAN MAAS 3807 CLEGHORN AVENUE SUITE 903 NASHVILLE, TN 37215

RESIDENT 3835 FM3097 ROCKWALL, TX 75032

CITY OF ROCKWALL ATTN;MARY SMITH 385 S GOLIAD ST ROCKWALL, TX 75087

RESIDENT 3885 FM3097 ROCKWALL, TX 75032 KELLY REX ALLEN 3919 BETTY ST ROCKWALL, TX 75087

RHUDY FAMILY REVOCABLE LIVING TRUST RHUDY THOMAS RICHARD AND LAURA MARIE-TRUSTEES 3923 POSTRIDGE TRAIL MELBOURNE, FL 32934

RESIDENT 3935 FM3097 ROCKWALL, TX 75032 KELBERT ERIC R 3939 E ALLIN ST UNIT 322 LONG BEACH, CA 90803 RESIDENT 3985 FM3097 ROCKWALL, TX 75032 TASSET AUSTIN & KENNEDY 4 SHADY DALE LANE ROCKWALL, TX 75032 JETER PATRICK ALAN AND NATALIE F 40 SHADY DALE LANE ROCKWALL, TX 75032

KRUGER KARIN 400 CHAPARRAL LN ROCKWALL, TX 75032 NERITA LLC 4001 MCEWEN RD SUITE 408 FARMERS BRANCH, TX 75244 RESIDENT 4065 FM3097 ROCKWALL, TX 75032

CASTILLO SILVIA 4125 FM 3097 ROCKWALL, TX 75032

RESIDENT 4175 FM3097 ROCKWALL, TX 75032 PITTMAN JAMES CHRISTOPHER AND AMY 42 SHADY DALE LANE ROCKWALL, TX 75032

RESIDENT 4215 FM3097 ROCKWALL, TX 75032 RESIDENT 4275 FM3097 ROCKWALL, TX 75032 RESIDENT 4325 FM3097 ROCKWALL, TX 75032

RESIDENT 4375 FM3097 ROCKWALL, TX 75032 BREWER ELIZABETH CAITLIN AND NICOLAS LUKASHEVICH 44 SHADY DALE LN ROCKWALL, TX 75032

RESIDENT 4425 FM3097 ROCKWALL, TX 75032

LAKESIDE SURGERY LAND HOLDINGS LLC 4450 TUBBS RD ROCKWALL, TX 75032 RESIDENT 4475 TUBBS RD ROCKWALL, TX 75032 RESIDENT 4485 HORIZON RD ROCKWALL, TX 75032

HERNANDEZ ANDRES & MISTY 4550 STEEPLE CHASE LN ROCKWALL, TX 75032 HARRIS GERALD T & SHERRI K 4558 STEEPLE CHASE LN ROCKWALL, TX 75032 KIRK MARGIE 4566 STEEPLE CHASE LN ROCKWALL, TX 75032

KEITH LARRY J & CAROLYN K 4574 STEEPLE CHASE LN ROCKWALL, TX 75032 GAGNON STEVEN C ETUX SUZANNE 459 WINDING RIDGE LN ROCKWALL, TX 75032 HARGETT STEPHEN WAYNE 46 SHADYDALE LN ROCKWALL TX, 75032

ARNDT GARY & DIANNE 4608 STEEPLE CHASE LN ROCKWALL, TX 75032 POWELL ALEAH D 4609 STEEPLE CHASE LN ROCKWALL, TX 75032 BRANNING BARRY S & LINDA R 4616 STEEPLE CHASE LN ROCKWALL, TX 75032

RESIDENT 4617 STEEPLE CHASE LN ROCKWALL, TX 75032 WATSON MATTHEW WAYNE 4625 STEEPLE CHASE ROCKWALL, TX 75087 KHODAPARAST RAHIM & ROYA 4630 PARKWOOD DR ROCKWALL, TX 75087 VEST DONALD R 4633 PARKWOOD DR ROCKWALL, TX 75032 FLORANCE WILLIAM C & KATHRYN E 4633 STEEPLE CHASE LANE ROCKWALL, TX 75032 CARNEVALE EDWARD A JR AND PAMELA D 4648 PARKWOOD DRIVE ROCKWALL, TX 75032

LEONARD N AND LINDA L SPINELLI TRUST LEONARD N AND LINDA L SPINELLI- TRUSTEES 4648 STEEPLE CHASE ROCKWALL, TX 75032

RESIDENT 4649 PARKWOOD DR ROCKWALL, TX 75032 FREEMAN DENWARD LEE & ELIZABETH ANN 4660 GREENBRIAR CT ROCKWALL, TX 75032

KUBIN CHRISTOPHER J AND ABIGAIL 4670 PARKWOOD DR ROCKWALL, TX 75032 LIGHT LEIGH ANN AND JEFF 4671 GREENBRIAR CT ROCKWALL, TX 75032 ZEHR JACK L & EDITH L 4671 PARKWOOD DR ROCKWALL, TX 75032

MONGER JUSTIN C AND EVA 4684 GREENBRIAR CT ROCKWALL, TX 75032 HAIN MARGARET GUNTHER AND STEPHANIE HAIN TORRES 4685 GREENBRIAR CT HEATH, TX 75032

RICHARDSON JIM & CAROL 4690 PARKWOOD DR ROCKWALL, TX 75032

PARENT RICHARD DAVID & MARIE L 4691 PARKWOOD DR ROCKWALL, TX 75032 BICKLEY AMANDA 4702 STEEPLE CHASE LN ROCKWALL, TX 75032 BICKLEY AMANDA 4702 STEEPLE CHASE LN ROCKWALL, TX 75032

PAUL AMANDA K & SEAN K 4702 STEEPLE CHASE LN ROCKWALL, TX 75032 PARKS TODD L AND RHONDA DENISE 4704 GREENBRIAR CT ROCKWALL, TX 75032 ENOCH PRESTON 4705 GREENBRIAR CIR ROCKWALL, TX 75032

CARPENTER CRAIG S & EVE E 4710 PARKWOOD DR ROCKWALL, TX 75032 WOLOV MATTHEW BLAKE & KRISTINA MARIE, TRUSTEES MATTHEW & KRISTINA WOLOV LIVING TRUST 4710 PIN OAKS CIR ROCKWALL, TX 75032

BRACE CALVIN & CAROLYN 4710 STEEPLE CHASE LN ROCKWALL, TX 75032

COLONNA DANIEL AND SANDRA 4711 PARKWOOD DR ROCKWALL, TX 75032 WILLIAMS FAMILY LIVING TRUST 4718 STEEPLE CHASE LN ROCKWALL, TX 75032 RESIDENT 4725 BENTON CT ROCKWALL, TX 75032

RESIDENT 4726 STEEPLE CHASE LN ROCKWALL, TX 75032 BELZOWSKI JOSEPH II & LAURA 4734 STEEPLECHASE LN ROCKWALL, TX 75032 HARRIS JUANITA AND JUREL F SMITH JR 4740 PARKWOOD DR ROCKWALL, TX 75032

HUGHES THOMAS DANIEL AND MADISON ELIZABETH 4741 PARKWOOD DRIVE ROCKWALL, TX 75032

JENNINGS CHARLES R & NITA MARIE 4741 SECRET CV ROCKWALL, TX 75032 DORINSKI FAMILY LIVING TRUST
DAVID ALLEN DORINSKI AND TAMMY LYNN
DORINSKI - CO-TRUSTEES
4745 SECRET COVE LN
ROCKWALL, TX 75032

LULE STEVEN & LEANNA 4748 SECRET CV ROCKWALL, TX 75032

JOHNSON SCOTT BRADLEY & JULIE 4749 SECRET CV ROCKWALL, TX 75032 WALLER BENJAMIN E IV 4752 SECRET CV ROCKWALL, TX 75032

MILLS MICHAEL D & MINA R MILLS 4754 PARKWOOD DR ROCKWALL, TX 75032 YOUNES ERIC A & CECILEE M 4755 PARKWOOD DR ROCKWALL, TX 75032 CHRYSSICAS NICOLE AND JOHN 4756 SECRET CV ROCKWALL, TX 75032

WADE KENNETH M & DEBRA L 4760 SECRET COVE ROCKWALL, TX 75032 MCVANEY JEFFREY AND MORGAN 4761 SECRET COVE ROCKWALL, TX 75032 DAVIS JAMES B AND JULIE A 4764 SECRET COVE ROCKWALL, TX 75032

BENNINGFIELD WILLIAM D 4765 SECRET CV HEATH, TX 75032 LONG JOY 4768 PARKWOOD DR ROCKWALL, TX 75032 GALLOWAY JONATHAN 4768 SECRET COVE ROCKWALL, TX 75032

MEEK CHARMA 4769 SECRET CV ROCKWALL, TX 75032 BRITT PAUL D AND HOLLY 4772 SECRET CV ROCKWALL, TX 75474 THOMAS SIMI JOJI AND JOJIMON 4773 SECRET COVE ROCKWALL, TX 75032

WATERS JOHN TAYLOR AND DAVID JOSHUA REYES 4776 SECRET COVE ROCKWALL, TX 75032 MASTROGIANNOPOULOS EMMANUEL AND RUBY 4777 SECRET COVE ROCKWALL, TX 75032

LEE LARRY EDWARD 4780 SECRET COVE ROCKWALL, TX 75032

JOHNSON MATTHEW 4781 SECRET COVE ROCKWALL, TX 75032 FIELDING JEREMY & LAURA S 4784 SECRET COVE LN ROCKWALL, TX 75032 FOLZ GILBERT FRANK JR & MARY TERESA 4785 SECRET CV ROCKWALL, TX 75032

BELL ADAM & JANETTE 4788 SECRET COVE LANE ROCKWALL, TX 75032 MITCHELL CHARLES F AND PATSY 4789 SECRET COVE ROCKWALL, TX 75032 SARAZEN RAECHELLA AND JOHN 4792 SECRET COVE ROCKWALL, TX 75032

RESIDENT 4793 SECRET COVE LN ROCKWALL, TX 75032 SMITH HUGH CLARK AND NATALIE ANN 4796 SECRET COVE LANE ROCKWALL, TX 75032 ROTE MATTHEW J AND LAURA WRIGHT 4797 SECRET COVE ROCKWALL, TX 75032

HANSON TYLER & SUMMER HANSON 48 SHADY DALE LN ROCKWALL, TX 75032 RESIDENT 4850 TUBBS RD ROCKWALL, TX 75032 RESIDENT 4920 HORIZON RD ROCKWALL, TX 75032

VANDERGRIFFT IRA E & MARY L	RESIDENT	BLPT LLC	
4975 HORIZON RD	5 SHADYDALE LN	5 BROCKFIELD CT	
ROCKWALL, TX 75032	ROCKWALL, TX 75032	HEATH, TX 75032	
C. REAL ESTATE, LLC	AJ SQUARED LLC	SLABAS KAREN AND JEFFREY	
5 TERRABELLA LANE	5 TERRABELLA LN	50 SHADY DALE LN	
HEATH, TX 75032	HEATH, TX 75032	ROCKWALL, TX 75032	
SLABAS KAREN AND JEFFREY	ARMM ASSET COMPANY 2, LLC	WEBSTER DAVID L	
50 SHADY DALE LN	5001 PLAZA ON THE LK STE 200	501 E OLD GREENVILLE RD	
ROCKWALL, TX 75032	AUSTIN, TX 78746	ROYSE CITY, TX 75189	
ALSOBROOK HAROLD DAVID JR	ALSOBROOK HAROLD DAVID JR	KENYON REAL PROPERTY LLC	
505 CARRIAGE TR	505 CARRIAGE TRAIL	5093 TEN OAKS RD	
ROCKWALL, TX 75087	ROCKWALL, TX 75087	CLARKSVILLE, MD 21029	
BUCHANAN DANIEL K AND MINDY M 510 CHAPS DR HEATH, TX 75032	HONEYCUTT WELDON & LINDA 5102 YACHT CLUB DR ROCKWALL, TX 75032	BOUGHTON JANENE MARK STUERTZ 5104 YACHT CLUB DR ROCKWALL, TX 75032	
SOUTHAM THOMAS & MELISSA	RESIDENT	LOPEZ RICARDO C	
5106 YACHT CLUB DRIVE	5108 YACHT CLUB DR	519 E I 30 #306	
ROCKWALL, TX 75032	ROCKWALL, TX 75032	ROCKWALL, TX 75087	
RESIDENT	THOMAS JERRY & MARSHA	MERKEL STEPHANIE L	
52 SHADYDALE LN	5202 YACHT CLUB DR	5204 YACHT CLUB DR	
ROCKWALL, TX 75032	ROCKWALL, TX 75032	ROCKWALL, TX 75032	
RESIDENT	METRY GREGORY K	RESIDENT	
5206 YACHT CLUB DR	5208 YACHT CLUB DRIVE	5242 MEDICAL DR	
ROCKWALL, TX 75032	ROCKWALL, TX 75032	ROCKWALL, TX 75032	
RESIDENT	DAVIES DAVID B & HELEN J	NORTON JO ANN	
5250 MEDICAL DR	5302 YACHT CLUB DR	5303 YACHT CLUB DR	
ROCKWALL, TX 75032	ROCKWALL, TX 75032	ROCKWALL, TX 75032	
RANSOM DEBRA POOVEY	MARTIN CAREN	ADRIAN AMANDA C AND MICHAEL S	
5304 YACHT CLUB DR	5305 YACHT CLUB DR	5306 YACHT CLUB DR	
ROCKWALL, TX 75032	ROCKWALL, TX 75032	ROCKWALL, TX 75032	

ADDISON MARAVIN G AND FAYE 5308 YACHT CLUB DR. ROCKWALL, TX 75033 RESIDENT 5335 FM3097 ROCKWALL, TX 75032 LEATHERS TIMOTHY 5335 COUNTY ROAD 597 FARMERSVILLE, TX 75442

ATTICUS SUMMER LEE TOWNHOMES LLC 5339 ALPHA ROAD SUITE 300 DALLAS, TX 75240 RESIDENT 5399 FM3097 ROCKWALL, TX 75032 RESIDENT 54 SHADY DALE LN ROCKWALL, TX 75032

FEKADU HENOK 5402 ONSET BAY DR ROWLETT, TX 75089 ODOM JOSHUA D-WAYNE AND LACEY ALEXANDRA 5402 YACHT CLUB DRIVE ROCKWALL, TX 75032

RAMOS JAIME & JUDITH 5411 VICTOR ST DALLAS, TX 75214

RAMOS JAIME & JUDITH 5411 VICTOR ST DALLAS, TX 75214 HASTINGS CLAIMS SERVICE INC 5532 HUFFINES BLVD ROYSE CITY, TX 75189 MATTHEWS GERALD W & DONNA C 5550 HORIZON RD ROCKWALL, TX 75032

M & M ROCKWALL PROPERTIES LLC 5601 RANGER DR ROCKWALL, TX 75032 STEGER TOWNE CROSSING LP 580 DECKER DR STE 203 IRVING, TX 75062 STEGER TOWNE CROSSING II LP 580 DECKER DR STE 203 IRVING, TX 75062

SPT IVEY ROCKWALL MOB II LLC C/O STARWOOD PROPERTY TRUST INC 591 WEST PUTNAM AVENUE GREENWICH, CT 6830 SPT IVEY ROCKWALL MOB LLC C/O STARWOOD PROPERTY TRUST INC 591 WEST PUTNAM AVENUE GREENWICH, CT 6830 CARTER SHARON R BLANKENSHIP DON L & AUDREY LIFE ESTATE 6 SHADY DALE LN ROCKWALL, TX 75032

28 PLAZA LTD 601 KILLARNEY RICHARDSON, TX 75201 BALDERAS VICTORIO AND SUSAN GAMEZ 602 LAWRENCE HEATH, TX 75032

CHEN XIANSONG 609 BELLHAVEN DR ALLEN, TX 75013

ROCKWALL REGIONAL HOSPITAL LLP 612 E LAMAR BLVD STE 100 ARLINGTON, TX 76011 ROCKWALL REGIONAL HOSPITAL LLP 612 E LAMAR BLVD STE 100 ARLINGTON, TX 76011 BAILEY BLAKE C & LAINE E 613 DOVE HILL CIRCLE HEATH, TX 75032

RIDGE ROAD REAL ESTATE LLC 6245 RYEWORTH DR FRISCO, TX 75035 AKP REALTY-DALROCK LLC 6411 ORCHID LN DALLAS, TX 75230 SAUDER WILLIAM MICHAEL TRAN 646 FREED DR ROCKWALL, TX 75087

LEAL ROLAND RYAN AND ERIN TAYLOR 654 SHARPLEY FATE, TX 75087 EMERIROCK LLC
DBA EMERITUS SENIOR LIVING
6737 W WASHINGTON ST STE 2300
MILWAUKEE, WI 53214

RESIDENT
7 SHADYDALE LN
ROCKWALL, TX 75032

RESIDENT **CASTRO RENE AND BETSY DOTSON DANIEL A & KARA** 7 SHADYDALE LN 700 WINDSONG LN 704 WINDSONG LANE ROCKWALL, TX 75032 ROCKWALL, TX 75032 ROCKWALL, TX 75032 **BIG H REVOCABLE TRUST** R. C. AND I. K. ANDERSON LIVING TRUST ADAMS RAYMOND J JR & CINDI F JOHN S HOHENSHELT & KELLI JENKINS R.C. AND INA KAY ANDERSON 712 WINDSONG LN **HOHENSHELT - CO-TRUSTEES** 708 WINDSONG LANE ROCKWALL, TX 75032 716 WINDSONG LN ROCKWALL, TX 75032 ROCKWALL, TX 75032 MANN DAVID & EVELYN **ROELOFS ALBERT & KAREN K** DAVIS BENJAMIN C & TRACY R 717 WINDSONG LANE 720 WINDSONG LN 721 WINDSONG LN ROCKWALL, TX 75032 ROCKWALL, TX 75032 ROCKWALL, TX 75032 AYRES DAVID L AND ELAINE F SULLIVAN RESIDENT PATRICK REGGIE AND BARBARA L 724 WINDSONG LN 728 WINDSONG LN 732 WINDSONG LANE ROCKWALL, TX 75032 ROCKWALL, TX 75032 ROCKWALL, TX 75032 SANDRA J SHURLEFF MARITAL TRUST VAVRIK LUCIA E & ROBERT A CHM REAL ESTATE LLC SANDRA J SHURLEFF - TRUSTEE 735 MICAH DR 740 WILFORD WAY 736 WINDSONG LN ROCKWALL, TX 75032 HEATH, TX 75032 ROCKWALL, TX 75032 MCKNIGHT BYRON M & CAROLINE WATSON BARBARA REICHARDT LARRY W & JENNIFER L 740 WINDSONG LN 743 MICAH DR 743 WINDSONG LN ROCKWALL, TX 75032 ROCKWALL, TX 75032 ROCKWALL, TX 75032 JOSEPH P AGOSTINI AND DEBRA R AGOSTINI **FAMILY TRUST** MEDINA DAVID JR & JERE HILL VAN D & ANNE B JOSEPH P AGOSTINI AND DEBRA R AGOSTINI-747 WINDSONG LANE 748 WINDSONG LANE **COTRUSTEES** ROCKWALL, TX 75032 ROCKWALL, TX 75032 744 WINDSONG LANE ROCKWALL, TX 75032 **SWART TAGGART TRUST** RESIDENT KROGER TEXAS LP JAMES STEPHEN SWART AND ANNETTE M 750 RALPH HALL PKWY 751 FREEPORT PKWY **TAGGART CO TRUSTEES** ROCKWALL, TX 75032 COPPELL, TX 75019 751 MICAH DR ROCKWALL, TX 75032 BENNETT FAMILY LIVING TRUST KOHAN FERNANDO AND MATA JAIME & TRINA T WILLIAM THOMAS AND JUDY M BENNETT FLAVIA BELPOLITI 752 WINDSONG LN TRUSTEES

ROCKWALL, TX 75032

KEYES IOANN

755 WINDSONG LN

ROCKWALL, TX 75087

751 WINDSONG LN

ROCKWALL, TX 75032

MARKS DONALD W

PAMELA A MARKS

755 HUNTERS GLN

ROCKWALL, TX 75032

7557 RAMBLER ROAD, SUITE 980 DALLAS, TX 75231

754 HUNTERS GLN

ROCKWALL, TX 75032

HP ROCKWALL 740 LTD

C/O GARY P HAMMER

ROCK SOUTH INVESTMENTS LTD. A TEXAS LIMITED PARTNERSHIP 756 RIDGE HOLLOW RD ROCKWALL, TX 75032

SCHWERTNER RAY AND SHEILA 756 WINDSONG LANE ROCKWALL, TX 75032 BROWN TOMMY & AMANDA 757 VENUS CT ROCKWALL, TX 75032

ALFINITO JOSEPH J & KAREN D 759 WINDSONG LN ROCKWALL, TX 75032 RESIDENT 760 RALPH HALL ROCKWALL, TX 75032 WASHBURN COBY J & MARCA M 760 VENUS COURT ROCKWALL, TX 75032

MAXWELL CARL T & LISA G 760 WINDSONG LANE ROCKWALL, TX 75032 SAVAGE CLIFFORD & JEANA 761 HUNTERS GLN ROCKWALL, TX 75032 KUEHL FAMILY LIVING TRUST LESLIE L KUEHL AND SUSAN B KUEHL- TRUSTEES 762 HUNTERS GLEN ROCKWALL, TX 75032

GILLIGAN JASON & KIM 763 WINDSONG LANE ROCKWALL, TX 75032 CROSS MARK F AND LORI E 764 WINDSONG LANE ROCKWALL, TX 75032 THE TRANSPORT TO THE TR

JENKINS SHEILA KAREN REVOCABLE LIVING TRUST SHEILA KAREN JENKINS TRUSTEE 767 HUNTERS GLEN ROCKWALL, TX 75032

HOGGAN JARED M & ELISE D 767 WINDSONG LN ROCKWALL, TX 75032 KEMP KENNETH W & BARBARA J 768 VENUS CT ROCKWALL, TX 75032

CUNNINGHAM RONNIE & NANCY 768 WINDSONG LANE ROCKWALL, TX 75032 BROWN SANDRA MARIE 770 HUNTERS GLEN ROCKWALL, TX 75032 GADSDEN CURTIS & MARSHA 771 HUNTERS GLN ROCKWALL, TX 75032

FISHER DANA 771 WINDSONG LANE ROCKWALL, TX 75032 PIRRONE GEORGE & LISA 772 WINDSONG LANE ROCKWALL, TX 75032 NOWAKOWSKI RICHARD T AND DEBORAH T 775 HUNTERS GLEN ROCKWALL, TX 75032

PYTER EDWARD AND KAZIMIERA 775 WINDSONG LN ROCKWALL, TX 75032 CHARLES W CLEMENTS REVOCABLE TRUST
CHARLES W CLEMENTS JR AND VICKI GARRETTTRUSTEES
776 WINDSONG LANE
ROCKWALL, TX 75032

SHERROD ROBERT T & AMY 778 HUNTERS GLN ROCKWALL, TX 75032

HOVENDEN DANETTE & DAVID 779 HUNTERS GLEN ROCKWALL, TX 75032 ARKELL STEVEN A AND SHELLEY L 780 WINDSONG LN ROCKWALL, TX 75032 GARCIA FAMILY REVOCABLE LIVING TRUST 784 WINDSONG LN ROCKWALL, TX 75032

JOHNSTON BRENT ALAN AND DALLAS 785 HUNTER GLEN ROCKWALL, TX 75032 ROMER FRANK L & MARCY L AND MARISSA P 786 HUNTERS GLEN ROCKWALL, TX 75032

SMITH LYLE AND IMELDA 788 WINDSONG LN ROCKWALL, TX 75032

QUAN KRIS GENNIFER	SIKES CAMERON & MEGAN	NGUYEN TAMMY	
791 HUNTERS GLEN	791 WINDSONG LN	7910 SARAHVILLE DR	
ROCKWALL, TX 75032	ROCKWALL, TX 75032	DALLAS, TX 75252	
NGUYEN TAMMY	KEYES CHRISTINA R	HONG TAE SU & SUNSIL	
7910 SARAHVILLE DR	792 WINDSONG LN	794 HUNTERS GLN	
DALLAS, TX 75252	ROCKWALL, TX 75032	ROCKWALL, TX 75032	
CASTEEL GERALD & CATHERINE	LANG WILLIAM ALLYN & MELANIE L	GOYAL SANJAY K	
797 HUNTERS GLEN	800 TRUMPETER WAY	8008 STRECKER LN	
ROCKWALL, TX 75032	ROCKWALL, TX 75032	PLANO, TX 75025	
STANFORD STEVEN R AND KIRSTEN L	KAMPER JENNIFER E & ROBERT	MOORE ROBERT W & DIANE B	
802 HUNTERS GLEN	804 TRUMPETER WAY	805 HUNTERS GLN	
ROCKWALL, TX 75032	ROCKWALL, TX 75032	ROCKWALL, TX 75032	
CARSE JOHN DANIEL	GARY DENNIS & DIANNE	CHRISTENSEN BRIAN & JENNIFER	
808 TRUMPETER WAY	809 COUNTY CLUB DRIVE	810 HUNTERS GLN	
ROCKWALL, TX 75032	HEATH, TX 75032	ROCKWALL, TX 75032	
HOLLY FISHER BRITT INVESTMENTS LLC	LD2020 LLC	WILSON GLENN & ALLISON	
810 ROCKWALL PKWY SUITE 2020	8111 PRESTON ROAD SUITE 225	812 TRUMPETER WAY	
ROCKWALL, TX 75032	DALLAS, TX 75225	ROCKWALL, TX 75032	
WARD ANNE AND EDWARD	FORTUNE DEAN WARREN AND LAURA THOMAS	SOLARES MARIA E	
813 HUNTERS GLEN	816 TRUMPETER WAY	817 TRUMPETER WAY	
ROCKWALL, TX 75032	ROCKWALL, TX 75032	ROCKWALL, TX 75032	
RESIDENT 818 HUNTERS GLEN ROCKWALL, TX 75032	CFT NV DEVELOPMENTS LLC CT CORPORATION SYSTEM 818 WEST 7TH STREET 2ND FLOOR LOS ANGELES, CA 90017	JOSEPH MATHEW CORBETE AND SARAH KATHRYN 819 HUNTERS GLEN ROCKWALL, TX 75032	
BUTLER CLAYTON E	CHRISTIAN ALBERT C AND JIMNETA R	RESIDENT	
820 TRUMPETER WAY	821 TRUMPETER WAY	824 TRUMPETER WAY	
ROCKWALL, TX 75032	ROCKWALL, TX 75032	ROCKWALL, TX 75032	
HANIE BRIAN K & CONNI C	GILLEAN JULIA REBECCA	BRADY LISA AND RALPH	
825 HUNTERS GLEN	825 TRUMPETER WAY	826 HUNTERS GLEN	
ROCKWALL, TX 75032	ROCKWALL, TX 75032	ROCKWALL, TX 75032	

HAMMER MICHAEL AND AMANDA METSKER JUSTIN LEE AND TARA LYNN HASENYAGER MARCIA A AND MELVIN K 827 CANTERBURY DRIVE **827 TURQUOISE POINT** 828 TRUMPETER ROCKWALL, TX 75032 ROCKWALL, TX 75032 ROCKWALL, TX 75032 WILSON ROBERT & CAROLE RUTH **ESQUIVEL MARIA GARCIA & JAVIER A** MILLER FRANCIS EDWARD AND NATALIE 829 TRUMPETER WAY 830 ELGIN COURT 831 ELGIN CT ROCKWALL, TX 75032 ROCKWALL, TX 75032 ROCKWALL, TX 75032 **LOAFMAN MELISSA & THOMAS BOWNE BENJAMIN AND VALERIE CARTER JEANNE** 831 HUNTERS GLEN 831 TURQUOISE PT 832 TRUMPETER WAY ROCKWALL, TX 75032 ROCKWALL, TX 75032 ROCKWALL, TX 75032 WATKINS SPENCER P & JENNIFER A EASON GEORGE ALLAN AND MARTHA SCOTT MARY ELIZABETH 833 TRUMPETER WAY 834 CANTERBURY DR 834 HUNTERS GLEN ROCKWALL, TX 75032 ROCKWALL, TX 75032 ROCKWALL, TX 75032 HELTON SHARMON BRAD AND SHIRLEY H KERN JEFFREY BEASLEY MARSHA G 834 TURQUOISE PT 835 CANTERBURY DR 835 TURQUOISE POINT ROCKWALL, TX 75032 ROCKWALL, TX 75032 ROCKWALL, TX 75032 JACKSON WILLIAM HARRISON & KATHRYN SHULTZ ZACHARY AND CRYSTAL RESIDENT GRACE 837 ELGIN CT 837 HUNTERS GLEN 836 TRUMPETER WAY ROCKWALL, TX 75032 ROCKWALL, TX 75032 ROCKWALL, TX 75032 CONAWAY TIMOTHY E AND ELIZABETH A REULER MARIA M LOWRY PAUL E & PENNY G 838 ELGIN COURT 837 TRUMPETER WAY 838 TURQUOISE PT ROCKWALL, TX 75032 ROCKWALL, TX 75032 ROCKWALL, TX 75032 **BAXTER DOUGLAS & CINDY** DE LA PENA ENRIQUE & WENDY J FINLEY MATTHEW AND CHARITY 839 TURQUOISE PT 840 TRUMPETER WAY 841 TRUMPETER WAY ROCKWALL, TX 75032 ROCKWALL, TX 75032 ROCKWALL, TX 75032 HAYDEN VICKY **BRISCOE JULIE** LADD HARVEY S & RILA B 842 CANTERBURY DRIVE 842 TURQUOISE PT 842 HUNTERS GLEN ROCKWALL, TX 75032 ROCKWALL, TX 75032 ROCKWALL, TX 75032

KRAUS MARY E AND ROBERT G

843 ELGIN CT

ROCKWALL, TX 75032

REDDEN DARREN LEE AND SHERRY ANN

843 CANTERBURY DRIVE

ROCKWALL, TX 75032

STROTHER PHILLIP S

843 TURQUOISE PT

ROCKWALL, TX 75032

MAHMOUD HASSAN PERRY CHRISTOPHER AND JENNA L DIETERICH GEORGE D & JOHANNA 844 ELGIN COURT 844 TRUMPETER WAY 846 STEEPLE CHASE CT ROCKWALL, TX 75032 ROCKWALL, TX 75032 ROCKWALL, TX 75032 RICH TRAVIS AND ANGELA L STEPHENS ROBERT M JR AND LIBBY D BRUMMETT JOHN OSCAR AND GAYLE KATE 846 TURQUOISE POINT 847 TURQUOISE POINT 849 ELGIN COURT ROCKWALL, TX 75032 ROCKWALL, TX 75032 ROCKWALL, TX 75032 KELLY WILLIS G AND GENEVA BRODNAX JOE B & CINDY L CARNES LINDA M 850 CANTERBURY DRIVE 850 ELGIN CT 850 HUNTERS GLN ROCKWALL, TX 75032 ROCKWALL, TX 75032 ROCKWALL, TX 75032 HESKETT RHEA FOX WILLIAM BENJAMIN & MEREDITH PAIGE RESIDENT 850 STEEPLE CHASE COURT **850 TURQUOISE POINT** 851 STEGER TOWNE DR ROCKWALL, TX 75032 ROCKWALL, TX 75032 ROCKWALL, TX 75032 ANDERSON LAWRENCE C & JANICE L ANDERSON LARY & LAURIE RESIDENT 851 CANTERBURY DR 854 STEEPLE CHASE CT 856 ELGIN CT ROCKWALL, TX 75032 ROCKWALL, TX 75032 ROCKWALL, TX 75032 KRAFT RHONDA N AND KEVIN LEONARD SCOTT E AND CATHERINE W MCGUIRE JOHN L & LISA L 858 CANTERBURY DRIVE 858 STEEPLE CHASE CT 862 STEEPLE CHASE CT ROCKWALL, TX 75032 ROCKWALL, TX 75032 ROCKWALL, TX 75032 **BEST JAMES AND KIMBERLY** SALDANA FLOR RESIDENT 890 ROCKWALL PKWY 870 W INTERSTATE SUITE 100 8820 COUNTY RD 136 GARLAND, TX 75043 TERRELL, TX 75161 ROCKWALL, TX 75032 HSU TAI-YI RESIDENT SOLID ROCK HOLDINGS LLC 901 ROCKWALL PKWY 904 CAMPTON CT ROCKWALL, TX 75032 ROCKWALL, TX 75032

8F,-1, NO 7., LN. 173 SHANG'AN RD TAICHUNG CITY, TAIWAN 407,

CTR PARTNERSHIP LP MILLER JAYME AND JASON T RESIDENT 906 ROCKWALL PKWY 905 CALLE AMANACER SUITE 300 905 HUNTERS GLEN SAN CLEMENTE, CA 92673 ROCKWALL, TX 75032 ROCKWALL, TX 75032

**ERICKSON MARIUM E LIVING TRUST NELSON SANDRA** RESIDENT 906 HUNTERS GLEN 908 BRIDLE PATH CT 909 ROCKWALL PKWY ROCKWALL, TX 75032 HEATH, TX 75032 ROCKWALL, TX 75032

LANCE A HOLLAND FAMILY TRUST SAUNDRA G HOLLAND TRUSTEE 909 CULLINS ROAD ROCKWALL, TX 75032

RESIDENT 913 N HUNTERS GLEN ROCKWALL, TX 75032 MONK JEFFREY CHAD REVOCABLE LIVING TRUST
JEFFREY CHAD MONK TRUSTEE
914 HUNTERS GLEN
ROCKWALL, TX 75032

RESIDENT 920 ROCKWALL PKWY ROCKWALL, TX 75032 WARREN LARRY RAY AND BEVERLY JOAN 921 HUNTERS GLEN ROCKWALL, TX 75032 TEAFF DAVID J & KAREN L 922 HUNTERS GLN ROCKWALL, TX 75032

B AND V SMITH LIVING TRUST VONDA K SMITH - TRUSTEE 922 KEY COLONY DR GARLAND, TX 75043

LEAL JAIME & LORI DEANN GILLILAN 929 HUNTERS GLEN ROCKWALL, TX 75032 CLARKE VANCE M & PAMELA L 930 HUNTERS GLN ROCKWALL, TX 75032

RESIDENT 930 W RALPH HALL PKWY ROCKWALL, TX 75032 RESIDENT 935 W RALPH HALL ROCKWALL, TX 75032 RESIDENT 935 W RALPH HALL ROCKWALL, TX 75032

RESIDENT 938 HUNTERS GLEN ROCKWALL, TX 75032 ALLECO LLC 941 W RALPH HALL PARKWAY SUITE 101 ROCKWALL, TX 75032 RESIDENT 947 W RALPH HALL ROCKWALL, TX 75032

RH REALTY HOLDINGS LLC 947 W RALPH HALL PKWY SUITE 103 ROCKWALL, TX 75032 GAIL HERVEY FAMILY TRUST GAIL H HERVEY - TRUSTEE 948 HUNTERS GLN ROCKWALL, TX 75032

RESIDENT 955 W RALPH HALL ROCKWALL, TX 75032

M&K REAL ESTATE DEV LLC 959 W RALPH HALL PKWY STE 101 ROCKWALL, TX 75032 CHRISMER LANE LTD 960 W RALPH HALL PKWY ROCKWALL, TX 75032 SCRITCHFIELD RICHARD AND JANE 9605 WATERVIEW PKWY ROWLETT, TX 75089

RESIDENT 965 W RALPH HALL ROCKWALL, TX 75032 965 RHP 103 LLC ATTN: GARON R HORTON 965 W RALPH HALL PKWY SUITE 103 ROCKWALL, TX 75032

H4HIM LEGACY LLC-SUITE 105 SERIES 965 W RALPH HALL PKWY ROCKWALL, TX 75032

SIMPSON BLAKE JORDAN AND JESSICA MARIE 973 BENTON WOODS DRIVE ROCKWALL, TX 75032 RESIDENT 990 W RALPH HALL PKWY ROCKWALL, TX 75032 HUDSON SFR PROPERTY HOLDINGS II LLC C/O HUDSON HOME MANAGEMENT LLC ATTN: HEATHER HAWKINS 2711 N HASKELL, SUITE 2100 DALLAS, TX 75204

TENET EQUITY FUNDING SPE I, LLC
ATTN: MIKE ZIEG 7332 E BUTHERUS DRIVE,
SUITE 100
SCOTTSDALE, AZ 85260

ARP 2014-1 BORROWER LLC
ATTN: PROPERTY TAX DEPARTMENT 23975
PARK SORRENTO , SUITE 300
CALABASAS, CA 91302

GLEN HILLS CEMETERY C/O INEZ GIBSON 512 COOL MEADOW COURT DESOTO, TX 75115 750 HALL PARKWAY LLC NTW LLC C/O MARVIN F POER & COMPANY PO BOX 52427 ATLANTA, GA 30355

FHS ROCKWALL, L.P.
C/O MGR ASSETS INC 3160 CROW CANYON
PLACE, SUITE 135
SAN RAMON, CA 94583

2021 B N CARROLL REVOCABLE TRUST BENJAMIN THOMAS CARROLL AND NICOLE CAMILLE (LIUDAHL) CARROL- TRUSTEES 1169 SKYLAR DRIVE ROCKWALL, TX 75087

ARMSTRONG RALPH HALL LP
C/O ARMSTRONG DEVELOPMENT PROPERTIES
INC
ONE ARMSTRONG PLACE
BUTLER, PA 16004

P O BOX 1784 ROCKWALL, TX 75087 NORTH TEXAS MUNICIPAL WATER DIST P O BOX 2408 WYLIE, TX 75098

PAIGE RYAN PROPERTIES LLC P. O. BOX 853 WYLIE, TX 75098 PAIGE RYAN PROPERTIES LLC P. O. BOX 853 WYLIE, TX 75098 PARKHILL GAIL C &
PHILIP W CLIFFORD & ROY MCGAHEE
PO BOX 100
PARIS, TX 75461

GIST JESSE JR AND JANAE E BARNES PO BOX 1381 ROCKWALL, TX 75087

PO BOX 1499 PROSPER, TX 75078 ZOBECK TED M AND VIRGINIA F PO BOX 2045 ROCKWALL, TX 75087

NORTH TEXAS MUNICIPAL WATER DIST PO BOX 2408 WYLIE, TX 75098 FOX CHASE DEVELOPMENT CORP PO BOX 369 ROCKWALL, TX 75087 FOX CHASE DEVELOPMENT CORP PO BOX 369 ROCKWALL, TX 75087

AMERICAN NATIONAL BANK THE PO BOX 40 TERRELL, TX 75160 PROGRESS RESIDENTIAL BORROWER 3, LLC
PO BOX 4090
SCOTTSDALE, AZ 85261

YAMASA CO LTD., A JAPANESE CORPORATION PO BOX 4090 SCOTTSDALE, AZ 85261

PROGRESS RESIDENTIAL BORROWER 3, LLC
PO BOX 4090
SCOTTSDALE, AZ 85261

YANDELL TRUE & DAVID PO BOX 477 ROCKWALL, TX 75087 W & R PROPERTIES INC PO BOX 657 KAUFMAN, TX 75142

HOUZZ ROCK, LLC PO BOX 670 ROCKWALL, TX 75087 2930 S RIDGE ROAD ROCKWALL, LLC PO BOX 741209 HOUSTON, TX 77274 2930 S RIDGE ROAD ROCKWALL, LLC PO BOX 741209 HOUSTON, TX 77274

STOKES RICHARD & JULIE PO BOX 8 ROCKWALL, TX 75087 HAMILTON DIRECT LLC PO BOX 849 ROCKWALL, TX 75087 GRUBBS DAVID G PO BOX 852 ROCKWALL, TX 75087

WAGON RANCH LLC 1010 W RALPH HALL PKWY STE 100 ROCKWALL, TX 75032 Property Owner and/or Resident of the City of Rockwall:

You are hereby notified that the City of Rockwall Planning and Zoning Commission and City Council will consider the following application:

# Z2024-054: Zoning Change Amending PD-9

Hold a public hearing to discuss and consider a request by the City of Rockwall for the approval of a <u>Zoning Change</u> amending Planned Development District 9 (PD-9) [Ordinance No.'s 73-49, 86-55, 87-30, 88-13, 88-20, 95-17, 01-43, 04-02, 11-31, & 13-43] for the purpose of consolidating the regulating ordinances for a 307.57-acre tract of land situated within the E. Teal Survey, Abstract No. 207, City of Rockwall, Rockwall County, Texas, zoned Planned Development District 9 (PD-9), generally located south of Horizon Road [FM-3097], east of Ridge Road, and north of the southern corporate limits of the City of Rockwall, and take any action necessary.

For the purpose of considering the effects of such a request, the Planning and Zoning Commission will hold a public hearing on <u>Tuesday, December 10, 2024 at 6:00 PM</u>, and the City Council will hold a public hearing on <u>Monday, December 16, 2024 at 6:00 PM</u>. These hearings will be held in the City Council Chambers at City Hall, 385 S. Goliad Street.

As an interested property owner, you are invited to attend these meetings. If you prefer to express your thoughts in writing please return the form to:

### **Bethany Ross**

Rockwall Planning and Zoning Dept. 385 S. Goliad Street Rockwall, TX 75087

You may also email your comments to the Planning Department at planning@rockwall.com. If you choose to email the Planning Department please include your name and address for identification purposes.

Your comments must be received by Monday, December 16, 2024 at 4:00 PM to ensure they are included in the information provided to the City Council.

Sincerely,

Ryan Miller, AICP

Director of Planning & Zoning





MORE INFORMATION ON THIS CASE CAN BE FOUND AT: https://sites.google.com/site/rockwallplanning/development/development-cases

PLEASE RETURN THE BELOW FORM — · — · — · — · — · — · — · — · — · —
ase No. Z2024-054: Zoning Change Amending PD-9
lease place a check mark on the appropriate line below:
I am in favor of the request for the reasons listed below.
I am opposed to the request for the reasons listed below.
Name:
address:

Tex. Loc. Gov. Code, Sec. 211.006 (d) If a proposed change to a regulation or boundary is protested in accordance with this subsection, the proposed change must receive, in order to take effect, the affirmative vote of at least three-fourths of all members of the governing body. The protest must be written and signed by the owners of at least 20 percent of either: (1) the area of the lots or land covered by the proposed change; or (2) the area of the lots or land immediately adjoining the area covered by the proposed change and extending 200 feet from that area.

PLEASE SEE LOCATION MAP OF SUBJECT PROPERTY ON THE BACK OF THIS NOTICE



November 18, 2024

TO:

The Property Owners and/or Residents Located within Planned Development District 9 (PD-9)

FROM:

Bethany Ross

City of Rockwall Planning and Zoning Department

385 S. Goliad Street Rockwall, Texas 75087

SUBJECT:

Case No. Z2024-054; Amendment to Planned Development District 9 (PD-9)

Property Owners and/or Residents Located within Planned Development District 9 (PD-9),

The City of Rockwall has initiated an amendment to Planned Development District 9 (PD-9) for the purpose of consolidating the regulating ordinances contained within this Planned Development District. Currently, Planned Development District 9 (PD-9) -- which regulates the Fox Chase Subdivision, the Shadydale Estates Subdivision, -the Rainbow Lake Estates Subdivision, and various other commercial and residential properties -- consists of over 65 pages of regulations within ten (10) regulating ordinances, and over 205 development cases. The proposed amendment does not change the land uses, development requirements, or the concept plans associated with these ordinances. The proposed amendment will, however, consolidate these ordinances and development cases into a single Planned Development District ordinance. The purpose of making this change is to make the document easier to read and understand for residents, developers, and contractors looking to do work on properties situated within this area, and for City staff when reviewing permits.

# WHY AM I GETTING THIS NOTICE?

The Local Government Code for the State of Texas requires notices to be sent to all property owners and occupants effected by a zoning change. The City of Rockwall establishes a 500-foot notification buffer around the subject property as the notice area. This means that you are receiving this notice because you either live within the boundaries of Planned Development District 9 (PD-9) or within 500-feet of its boundaries. The attached map is a visual representation of the subject property and the 500-foot notification buffer surrounding the zoning area.

# DOES THIS CHANGE MY PROPERTY'S ZONING?

<u>NO</u>. The proposed amendment to Planned Development District 9 (PD-9) will <u>not</u> change your zoning or any development requirements associated with your property or any other properties located within the subject property. It will <u>only</u> make it easier to find the development requirements associated with property for property owners, developers, contractors, and city staff. Any property that is located within the 500-foot notification area -- but is not situated within Planned Development District 9 (PD-9) -- will <u>not</u> be affected by the proposed zoning change.

## WHEN CAN I LEARN MORE ABOUT THIS AMENDMENT?

The Planning and Zoning Commission will hold a *PUBLIC HEARING* on Tuesday, <u>December 10, 2024</u> at 6:00 PM, and the City Council will hold a *PUBLIC HEARING* on Monday, <u>December 16, 2024</u> at 6:00 PM. These hearings will be held in the City Council Chambers at City Hall, 385 S. Goliad Street. Should a resident wish to attend these meetings they will be open to the public. In addition, all meetings will be available to be streamed live and via recording after the meeting through the City's website (*i.e. www.rockwall.com*). If you have specific questions about the amendment you can contact the Rockwall Planning and Zoning Department at (972) 772-6488 or email planning@rockwall.com.

Sincerely.

Bethany Ross

Planner

City of Rockwall Planning and Zoning Department

Chroniskov

Case No. Z2024-054: Zoning Change Amending PD-9
Please place a check mark on the appropriate line below:
☐ I am in favor of the request for the reasons listed below.
I do not have in-depth information as to what this zoning Change would extail, and what the benefits would be to me as a home owner.
Name: Albert Christian
Address: 821 Trumpeter Way, Rock wall, Texas 75032-5857

Tex. Loc. Gov. Code, Sec. 211.006 (d) If a proposed change to a regulation or boundary is protested in accordance with this subsection, the proposed change must receive, in order to take effect, the affirmative vote of at least three-fourths of all members of the governing body. The protest must be written and signed by the owners of at least 20 percent of either. (1) the area of the lots or land covered by the proposed change; or (2) the area of the lots or land immediately adjoining the area covered by the proposed change and extending 200 feet from that area.

PLEASE SEE LOCATION MAP OF SUBJECT PROPERTY ON THE BACK OF THIS NOTICE

CASE NUMB	BER	Z2024-054					
PLEASE PLACE A CHECK MARK ON THE APPROPRIATE LINE BELOW.							
☑ I am in	favor of	the request					
□ I am in	oppositio	on of the request					
NAME	Justin	Holland					
ADDRESS	3125 F	Ridge Rd, Rockwall, TX, 75032, USA					
PLEASE PRO	OVIDE A	NY ADDITIONAL INFORMATION CONCERNING	YOUR SUPPORT OR OPPOSITION TO THE REQUEST.				
		ing this change is to make the document (PD-9) eas n properties situated within this area, and for City sta	ier to read and understand for residents, developers and contractors aff when reviewing permits.				
PLEASE CH	ECK AL	L THAT APPLY.					
☐ I live ne	earby the	proposed Zoning or Specific Use Permit (SUP) req	uest.				
☐ I work r	nearby th	ne proposed Zoning or Specific Use Permit (SUP) re	quest.				
☑ I own p	roperty r	nearby the proposed Zoning or Specific Use Permit	SUP) request.				
☑ I own a	busines	s nearby the proposed Zoning or Specific Use Perm	it (SUP) request.				
□ Other:							
HOW DID YO	U HEAI	R ABOUT THIS ZONING OR SPECIFIC USE PERM	IIT (SUP) REQUEST?				
✓ I receiv	ed a pro	perty owner notification in the mail					
☐ I read a	about the	request on the City's website					
□ I saw a	zoning	sign on the property					
☐ I read a	about the	request in the Rockwall Herald Banner					
☐ My neig	ghbors to	old me about the request					
☐ Other:							

Property Owner and/or Resident of the City of Rockwall:

You are hereby notified that the City of Rockwall Planning and Zoning Commission and City Council will consider the following application:

### Z2024-054: Zoning Change Amending PD-9

Hold a public hearing to discuss and consider a request by the City of Rockwall for the approval of a <u>Zoning Change</u> amending Planned Development District 9 (PD-9) [Ordinance No.'s 73-49, 86-55, 87-30, 88-13, 88-20, 95-17, 01-43, 04-02, 11-31, & 13-43] for the purpose of consolidating the regulating ordinances for a 307.57-acre tract of land situated within the E. Teal Survey, Abstract No. 207, City of Rockwall, Rockwall County, Texas, zoned Planned Development District 9 (PD-9), generally located south of Horizon Road [FM-3097], east of Ridge Road, and north of the southern corporate limits of the City of Rockwall, and take any action necessary.

For the purpose of considering the effects of such a request, the Planning and Zoning Commission will hold a public hearing on <u>Tuesday</u>, <u>December 10</u>, 2024 at 6:00 <u>PM</u>, and the City Council will hold a public hearing on <u>Monday</u>, <u>December 16</u>, 2024 at 6:00 <u>PM</u>. These hearings will be held in the City Council Chambers at City Hall, 385 S. Goliad Street.

As an interested property owner, you are invited to attend these meetings. If you prefer to express your thoughts in writing please return the form to:

### **Bethany Ross**

Rockwall Planning and Zoning Dept. 385 S. Goliad Street Rockwall, TX 75087

You may also email your comments to the Planning Department at planning@rockwall.com. If you choose to email the Planning Department please include your name and address for identification purposes,

Your comments must be received by Monday, December 16, 2024 at 4:00 PM to ensure they are included in the information provided to the City Council.

Sincerely,

Ryan Miller, AICP Director of Planning & Zoning USE THIS OR CODE TO GO DIRECTLY TO THE WEBSITE



MORE INFORMATION ON THIS CASE CAN BE FOUND AT: https://sites.google.com/site/rockwallplanning/development/development-pases

PLEASE RETURN THE BELOW FORM -

Case No. Z2024-054: Zoning Change Amending PD-9

Please place a check mark on the appropriate line below:

am in favor of the request for the reasons listed below.

I am opposed to the request for the reasons listed below.

I am opposed to the request until the Consolidated ordinances are detailed and home owners rights are explained with respect the preposed charges.

Name:

havin T. Nouk

Address: 2962 Oak Dn

Oak Drive Pockwall, TX 750-32

Tex. Loc. Gov. Code. Sec. 211.006 (d) If a proposed change to a regulation or boundary is protested in accordance with this subsection, the proposed change must receive, in order to take effect, the affirmative vote of at least three-fourths of all members of the governing body. The protest must be written and signed by the owners of at least 20 percent of either. (1) the area of the lots or land covered by the proposed change; or (2) the area of the lots or land immediately adjoining the area covered by the proposed change and extending 200 feet from that area.

PLEASE SEE LOCATION MAP OF SUBJECT PROPERTY ON THE BACK OF THIS NOTICE

# ORDINANCE NO. 73-49

AN ORDINANCE OF THE CITY OF ROCKWALL, TEXAS, AMENDING THE COMPREHENSIVE ZONING ORDINANCE, AS HERETOFORE AMENDED, SO AS TO GIVE THE FOLLOWING-DESCRIBED TRACTS OF LAND A "PD" PLANNED DEVELOPMENT DISTRICT CLASSIFICATION ZONING FOR A COMBINATION OF SINGLE-FAMILY, MULTIPLE-FAMILY AND SHOPPING CENTER USES, TO BE DESIGNATED AS PLANNED DEVELOPMENT DISTRICT NUMBER 9, SAID PLANNED DEVELOPMENT DISTRICT BEING DESCRIBED ON THE PLAT ATTACHED HERETO; PROVIDING FOR SPECIAL CONDITIONS; PROVIDING FOR A PENALTY OF FINE NOT TO EXCEED THE SUM OF TWO HUNDRED DOLLARS (\$200.00) FOR EACH OFFENSE; AND DECLARING AN EMERGENCY.

WHEREAS, the Planning and Zoning Commission of the City of Rockwall and the governing body of the City of Rockwall, in compliance with the laws of the State of Texas and the ordinances of the City of Rockwall, have given the requisite notices by publication and otherwise, and have held due hearings and afforded a full and fair hearing to all property owners generally and to all persons interested in and situated in the affected area, and in the vicinity thereof, the governing body, in the exercise of its legislative discretion, has concluded that the Comprehensive Zoning Ordinance of the City of Rockwall should be amended as follows:

BE IT ORDAINED BY THE CITY COUNCIL OF THE CITY OF ROCKWALL, TEXAS:

SECTION 1. That the Comprehensive Zoning Ordinance of the City of Rockwall, as heretofore amended, be, and the same is hereby, amended by amending the Zoning Map of the City of Rockwall so as to give the following-described property the zoning classification hereinafter set out, to-wit:

SECTION 2. The granting of the Planned Development District Number 9 to the above-described property is subject to the following Special Conditions:

- (1) Planned Development District Number 9 shall be developed generally in accordance with the site plan for said area, which is attached to and made a part hereof as Exhibit "A."
- (2) That all development of property covered by this ordinance shall be in accordance with the approved site plan, and no substantial change in the development shall be permitted except after obtaining approval of the change of such site plan in the manner required for change and amendments to the Comprehensive Zoning Ordinance.
- (3) Prior to the issuance of any building permit in Planned Development District Number 9, a Comprehensive Site Plan of the Development shall be filed with the City Council of the City and shall be approved by them and filed as a part of this ordinance. Such required detailed plan shall set forth the requirements for ingress and egress to the property, public or private streets or drives, with adequate right-of-way to conform to the thoroughfare plan of the City of Rockwall, sidewalks, utilities, drainage, parking space, height of buildings, maximum lot coverage, yards and open spaces, screening walls or fences and other development and protective requirements considered necessary by the City Council to create a reasonable transition to and protection of the adjacent property. Such approval by the City Council of the detailed site plan shall be considered as an amendment to this ordinance and shall be applicable to the property involved.

# TRACT I.

BEING a tract or parcel of land situated in Rockwall County, Texas, out of the E. Teal Survey, Abstract No. 207 and being a part of a tract of land conveyed to Kirby Albright from J. L. Parker by Deed, dated August 11, 1967, and recorded in Vol. 80, Pg. 7, Rockwall County Deed Records and further being part of a tract of land conveyed to Kirby Albright, et al by Deed recorded in Vol. 81, Pg. 33, Deed Records, Rockwall County, Texas, and being more particularly described as follows:

BEGINNING at the Point of Intersection of the present Southeast City Limit Line with the South R.O.W. line of F.M. Road 3097; THENCE: Following said South R.O.W. line South 44° 37' East, 467.6 feet; South 43° 01' 32" East, 900.35 feet; South 44° 37' East 1,000 feet; South 51° 44' 30" East, 201.56 feet and South 44° 37' East, 53.06 feet to the Westerly line of a County road; Following said Westerly line South 46° 19' 31" West, 1525.63 feet; South 65° 38' 39" West, 76.35 feet; South 40° 53' 25" West, 100.9 feet; South 30° 48' 15" West, 125.28 feet and South 32° 49' 05" West a distance of 900 feet more or less to the present North City Limit Line of the City of Heath; THENCE: Following said North City Limit Line, West a distance of 445 feet to a point for corner; THENCE: North 01° 40' 02" East a distance of 1560 feet more or less to the South line of a 50' wide access road easement (known as Shadydale Lane); THENCE: With said South line, North 84° 32' 49" West a distance of 642.85 feet to a point for a corner; THENCE: Crossing said easement, North 06° 00' 11" East 50 feet to a point for a corner on the North line of said easement; THENCE: With said North line, North 84° 32' 49" West a distance of 526.33 feet to a point for a corner, same being the Southwest corner of Lot 1, Block "B" of Highland Acres Addition; THENCE: Following said addition line North 7° 24' West a distance of 678.54 feet to a point for a corner at the Southeast corner of Lot 5, Block B of said addition; THENCE: South 82° 36' West along the lot line between Lots 4 and 5 of said addition a distance of 350 feet to a point for a corner in the Easterly R.O.W. line of F.M. Road: 740; THENCE: Following said Easterly R.O.W. line, North 7° 24' West a distance of 319.06 feet, along a curve to the left an arc distance of 40 feet more or less to the present City Limit Line of the City of Rockwall; THENCE: Following said existing City Limit Line, South 80° 20' East a distance of 918 feet and North 32° 30' East a distance of 1680 feet more or less to the PLACE OF BEGINNING and containing 138.5 acres of land more or less.

# TRACT II.

more or less.

BEING a tract or parcel of land situated in Rockwall County, Texas, out of the E. Teal Survey, Abstract No. 207, and being a part of a tract of land conveyed to Ralph M. Hall by Mrs. J. A. Wilkerson, et al, by Deed, dated December 24, 1964, and recorded in Vol. 71, Pg. 474, Deed Records, Rockwall County, Texas, and being more particularly described as follows:

BEGINNING at a point on the South R.O.W. line of F.M. 3097, said point being located South 44° 37' East, 467.6 feet; South 43° 01' 32" East, 900.35 feet; South 44° 37' East, 1,000 feet; South 51° 44' 30" East, 201.56 feet and South 44° 37' East, 53.06 feet from the Point of Intersection of the City Limit Line (as extended March 6, 1961) with said South R.O.W. line; THENCE: Along said South R.O.W. line South 44° 37' 38" East a distance of 339.63 feet; along the arc of a curve 218.56 feet and South 46° 47' 38" East a distance of 823.15 feet to a point for a corner; THENCE: South 58° 33' 35" West 55.88 feet to a point for a corner; THENCE: In a Southerly direction along the meanders of Buffalo Creek as follows: 22' 03" East 116.17 feet; South 13° South 18° 26' 06" East 47.43 feet; South 14° 02' 10" West 123.69 feet; South 20° 13' 29" East 101.24 feet; South 10° 18' 17" East 55.90 feet; South 36° 26' 40" East 404.01 feet; South 42° 42' 34" West 176.91 feet; South 33° 41' 24" West 108.16 feet; North 77° 54 19" West 71.58 feet; South 61° 41' 57"-West-73.82 feet; South 84° 17' 22" West 50.24 feet; South 62° 06' 10" West 96.17 feet; and South 60 feet more or less to the existing North City Limits of the City of Heath; West along said existing North City Limit Line 960 feet more or less to a point in Rainbow Lake; North 44° 45' East 224.00 feet; North 09° 30' East 87.00 feet; THENCE: North 52° 15' West 130.00 feet; South 32° 05! West 126.00 feet; South 09° 00' East 109.00 feet; South 76° 00' West 59.00 feet; North 23° 45' West 125.00 feet; North 53° 45' West 107.00 feet; North 00° 15' West 107.00 feet; North 72° 45' East 88.00 feet; North 06° 45' West 218.00 feet; North 89° 45' East 126.00 feet; North 06° 30' East 43.00 feet; North 47° 00' West 92.00 feet; North 43° 00' East 180.00 feet; North 07° 30' West 118.00 feet; North 75° 30' West 250.00 feet; North 19° 15' West 103.00 feet; North 75° 00' East 211.00 feet; North 43° 00' West 146.00 feet; North 04° 45' East 195.00 feet; North 70° 00' West 122.00 feet; North 01° 30' East 220.00 feet to a point in the Westerly line of a public road; THENCE: North 46° 19' 31" East a distance of 510.0 feet more or

less to the PLACE OF BEGINNING and containing 53.6 acres of land

(4) Planned Development District Number 9 shall be limited to the following uses, with acreage of each, number of dwelling units and density as noted:

	AREA	PERCENTAGE OF ACREAGE	DWELLING UNITS	DWELLING UNITS PER ACRE
Shopping Center Uses – Under General Retail Zoning	26.5 <u>+</u> *	10.2%	-0-	-0-
Garden Apartments Under Multiple- Family Zoning	5 25.7 <u>+</u> *	9.8 %	360	14.0
Town Homes - Under Multiple-	47 614	3.7. O. W	001	
Family Zoning  Cluster Homes - Under Multiple-	47.6+*	17.9 %	381	8.0
Family Zoning Single-Family	42.0+*	15.8 %	168	4.0
Units - Under Single-Family Zoning	95.7+*	36.0 %	163	1.5
TOTAL DWELLING UNITS:	·	· <b></b>	- 1,072	
TOTAL NUMBER OF DWELLING				
UNITS PER ACRE: -	. 1004 2004 2004 2004 2004 2004 2004			4.0

TOTAL ACREAGE: --- 265.7±\*

(\* plus or minus, more or less)

SECTION 3. That all ordinances of the City of Rockwall in conflict with the provisions of this ordinance be, and the same are hereby, repealed, and all other ordinances of the City of Rockwall not in conflict with the provisions of this ordinance shall remain in full force and effect.

SECTION 4. That the above-described tract of land shall be used only in the manner and for the purposes provided for by the Comprehensive Zoning Ordinance of the City of Rockwall, as heretofore amended, and as amended herein, by the granting of this zoning change.

SECTION 5. Any person, firm or corporation violating any of the provisions of this ordinance shall be subject to the same penalty as provided for in the Comprehensive Zoning Ordinance of the City of Rockwall, as heretofore amended, and as amended hereby, and upon conviction shall be punished by a fine not to exceed the sum of Two Hundred Dollars (\$200.00) for each offense, and each and every day such offense shall continue shall be deemed to constitute a separate offense.

SECTION 6. Whereas, it appears that the above-described property requires classification as a Planned Development District in order to permit its proper development and in order to protect the public interest and general welfare of the City of Rockwall, such requirement creates an urgency and an emergency in the preservation of the public welfare and requires that this ordinance take effect immediately from and after its passage and the publication of the caption of said ordinance, as the law in such cases provides.

DULY PASSED by the City Council of the City of Rockwall, Texas, on the 12th day of November, 1973.

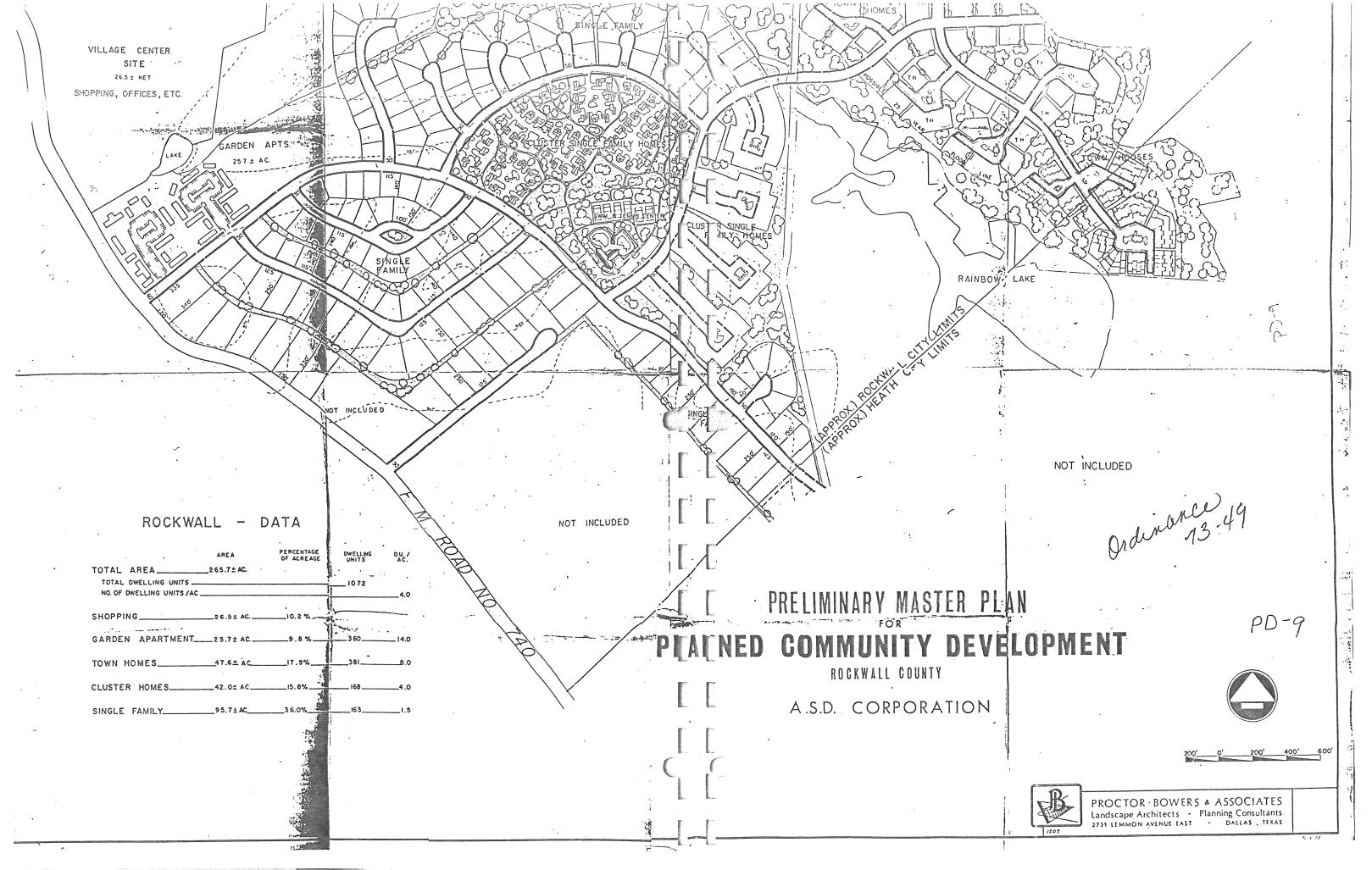
APPROVED:

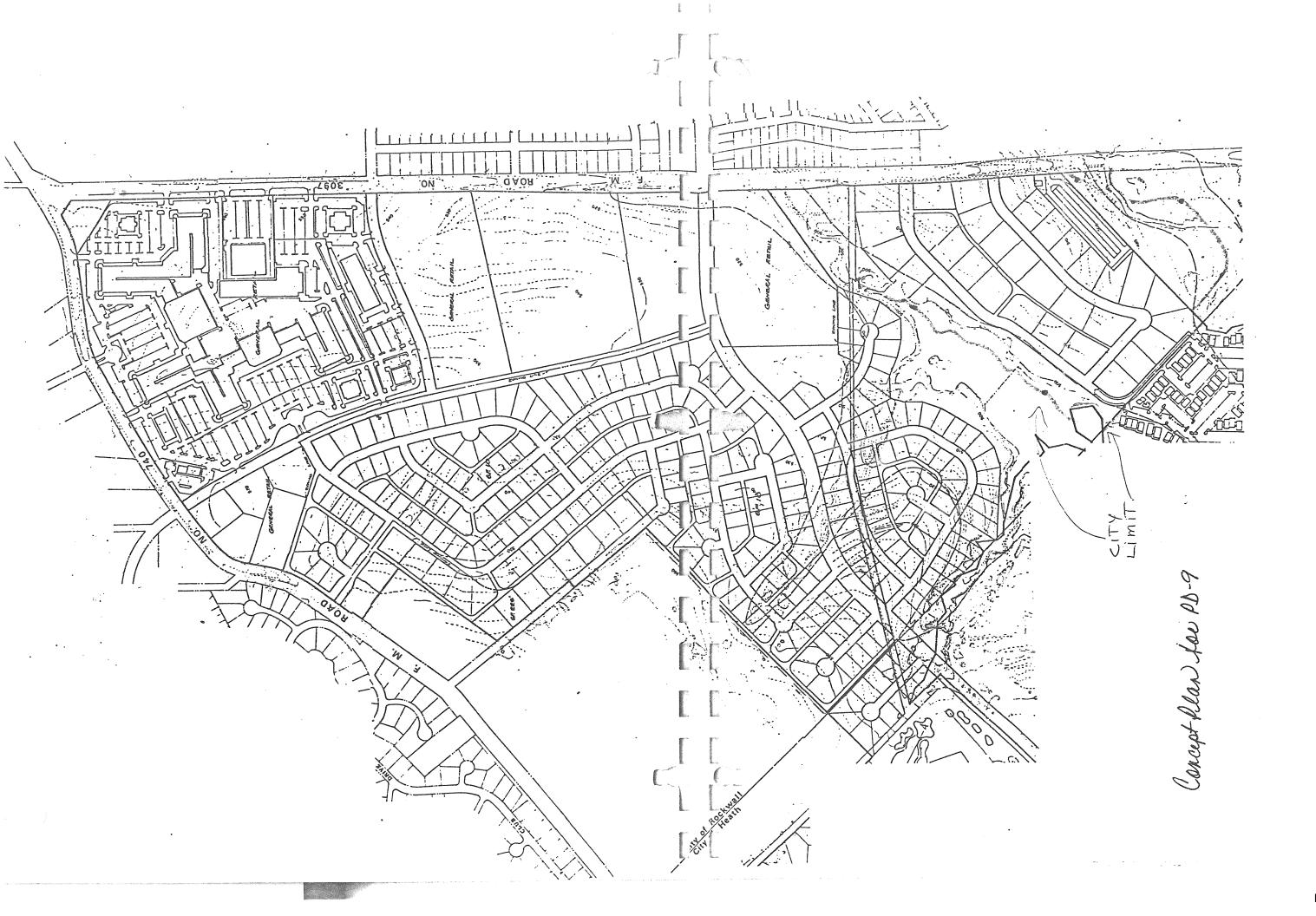
ATTEST:

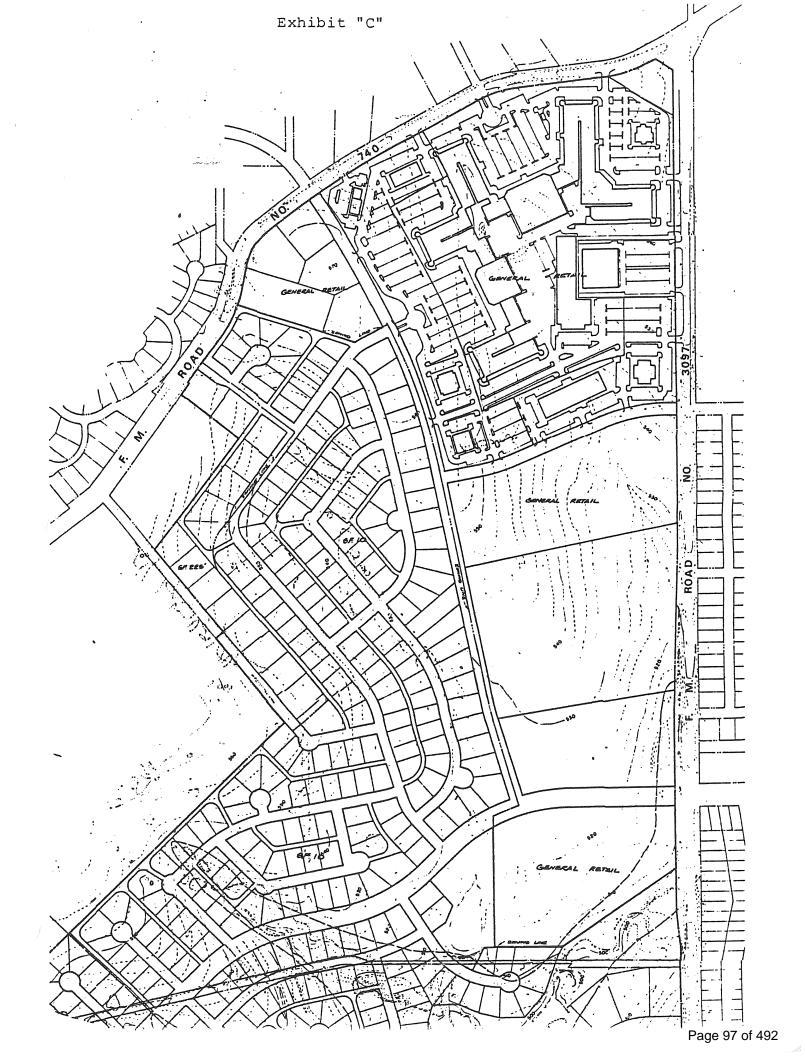
CITY SECRETARY

PROVED AS TO FORM:

CITY ATTORNEY







# ROCKWALL, TEXAS OF THE CITY OF ORDINANCE

ORDINANCE NUMBER 73-49

ATTACHED HERETO, SAID BEING DESCRIBED ON THE PLAT LARLY DESCRIBED AS FOLLOWS: TRACTS BEING MORE PARTICU-NED DEVELOPMENT DISTRICT TRICT NUMBER 9, SAID PLAN-PLANNED DEVELOPMENT DIS-USES, TO BE DESIGNATED AS FAMILY AND SHOPPING CENTER OF SINGLE-FAMILY, MULTIPLE-ZONING FOR A COMBINATION DISTRICT CLASSIFICATION SCRIBED TRACTS OF LAND A GIVE THE FOLLOWING-DE-"PD" PLANNED DEVELOPMENT FORE AMENDED, SO AS TO ING ORDINANCE, AS HERETO-OF ROCKWALL, TEXAS, AMEND-ING THE COMPREHENSIVE ZON-AN ORDINANCE OF THE CITY

particularly described as follows. County, Texas, and being more Pg. 33, Deed Records, Rockwall by Deed recorded in Vol. 81, veyed to Kirby Albright, et al being part of a tract of land con-County Deed Records and further in Vol. 80, Pg. 7, Rockwall August 11, 1967, and recorded conveyed to Kirby Albright from J. L. Parker by Deed, dated vey, Abstract No. 207 and being a part of a tract of land Texas, out of the E. Teal Sursituated in Rockwall County, BEING a tract or parcel of land

Intersection of the present BEGINNING at the Point of

Southeast City Limit Line

East, 467.6 feet; South 430 R.O. W. line Sol THENCE: Follow of F.M. Road 3097; with the South R.O. W. line ±40 37' said South

> to the PLACE OF BEGINNING and containing 138.5 acres of tance of 1680 feet more or less and North 32° 30' East a dising City Limit Line, South 80°C of the City of Rockwall; a curve to the left an arc disa distance of 319.06 feet, along land more or less. 20' East a distance of 918 feet THENCE: Following said existto the present City Limit Line tance of 40 feet more or less R.O.W. line, North 7º 24' West THENCE: Following said Easterly line of F.M. Road 740; a corner in the Easterly R.O.W.

follows: vey, Abstract No. 207, and Deed, dated December 24, situated in Rockwall County,

South R.O. W. line of F.M.

tance of 350 feet to a point for 4 and 5 of said addition a disalong the lot line between Lots THENCE: South 820 36' West Line (as extended March 6, 3097, said point being located South 43° 01' 32" East, 900, 35 South 440 37' East, 467.6 feet.

more particularly described as wall County, Texas, and being Pg. 474, Deed Records, Rock-1964, and recorded in Vol. 71 conveyed to Ralph M. Hall by being a part of a tract of land Mrs. J.A. Wilkerson, et al by Texas, out of the E. Teal Sur-BEING a tract or parcel of land

BEGINNING at a point on the

of Intersection of the City Limit 1961) with said South R.O. W. East, 53.06 feet from the Point 201.56 feet and South 440 37 feet: South 510 44'30" East, feet: South 440 37' East, 1,000

a distance of 823.15 feet to a point for a corner; a distance of 339.63 feet; afeet and South 46° 47' 38" East long the arc of a curve 218.56 W. line South 440 37'38" East THENCE: Along said South R.O

Buffalo Creek as follows: tion along the meanders of THENCE: In a Southerly direc-

feet; South 13° 22' 03" East 116.17

feet; South 180 26'06" East 47.43

ieet; South 14º 02' 10" West 123.69

teet; South 36° 26' 40" East 404,01

South 420

feet; South 33° 41' 24" West 108.16

of a public road;

West 55.88 feet to a point for THENCE: South 580 33' 35"

South 100 18'17" East 55.90 South 200 13 '29" East 101.24 42'34" West 176.91

North 77º 54' 19" West 71.58

South 840 17' 22" West 50, 24

South 62° 06' 10" West 96, 17

Rainbow Lake; feet more or less to a point in ing North City Limit Line 960 THENCE: West along said exist-Limits of the City of Heath: less to the existing North City feet; and South 60 feet more or

THENCE: North 44° 45' East 224.-

to a point in the Westerly line North 01° 30' East 220,00 feet North 70° 00' West 122.00 feet; North 04° 45' East 195.00 feet; North 43° 00' West 146,00 feet 00 feet; North 750 00' East 211.00 feet; North 190 15' West 103,00 feet; North 75° 30' West 250.00 feet; North 07° 30' West 118.00 feet; North 43° 00' East 180.00 feet; North 470 North 89° North 060 30' East 43.00 feet; North 06° North 72º North 530 North 230 South 32° 05' West 126.00 feet: South 090 00' East 109.00 feet; North 520 15' West 130,00 feet: North South 76° North 09° 30' East 87.00 feet; 000 00' West 92.00 feet: 45 East 126,00 feet; 45' West 218,00 feet; 45' East 88.00 feet; 45' West 107.00 feet; 15' West 107,00 feet; 45' West 125.00 feet; 00' West 59.00 feet;

South 61° 41' 57" West 73,82

of land more or less.

ING and containing 53.6 acres less to the PLACE OF BEGINNa distance of 510.0 feet more or THENCE: North 460 19'31" East

PENALTY OF FINE NOT TO EX-

DITIONS; PROVIDING FOR A PROVIDING FOR SPECIAL CON-

Texas, on the 12th day of November, 1973. Council of the City of Rockwall, DULY PASSED by the City

ING AN ENIERGENCY.

EACH OFFENSE; AND DECLAR-DRED DOLLARS (\$200,00) FOR CEED THE SUM OF TWO HUN-

Harry F. Myers, Mayor APPROVED

ATTEST:

Galen Williams, City Secretary

wide access road easement of a County road; corner of Lot 5, Block B of said for a corner at the Southeast tance of 678.54 feet to a point cance of 642.85 feet to a point known as Shadydale Lane); less to the South line of a 50' Southwest corner of Lot 1, Block for a corner, same being the ance of 526.33 feet to a point North 840 32' 49" West a disor a corner; North 84° 32' 49" West a dis-THENCE: With said South line, THENCE: North 010 40' 02" East of 445 feet to a point for corner; City Limit Line, West a distance o the present North City Limit South 32° 49' 05" West a dis-ance of 900 feet more or less West, 76.35 feet; South 40° 53' 25" West, 100.9 feet; South 30° ine South 46° 19'31" West, 1525.63 feet; South 65° 38'39" 3.06 feet to the Westerly line eet and South 44° 37' East, South 51° 44' 30" East, 201.56 South 440 37' East 1,000 feet; addition; ine North 7º 24' West a dis-B" of Highland Acres Addition; THENCE: Crossing said easement, THENCE: Following said North ine of the City of Heath; 18'15" West, 125.28 feet and East, 467.6 feet; South 430 THENCE: Following said addition lorth line of said easement; to a point for a corner on the Jorth 06° 00' 11" East 50 feet distance of 1560 feet more or HENCE: Following said Westerly HENCE: With said North line,

# ORDINANCE NO. 86-55

AN ORDINANCE OF THE CITY OF ROCKWALL, TEXAS, AMEND-ING THE COMPREHENSIVE ZONING ORDINANCE OF THE CITY OF ROCKWALL, TEXAS, AS HERETOFORE AMENDED, SO AS TO GRANT A ZONING CHANGE AND AMEND THE PRELIMINARY PLAN FOR "PD-9" MORE FULLY DESCRIBED HEREIN; PROVIDING SPECIAL CONDITIONS; REPEALING ORDINANCE NO. 73-49; PROVIDING FOR A PENALTY OF FINE NOT TO EXCEED THE SUM OF ONE THOUSAND DOLLARS (\$1,000.00) FOR EACH OFFENSE; PROVIDING FOR A SEVERABILITY CLAUSE; PROVIDING FOR A REPEALER CLAUSE; AND PROVIDING FOR AN EFFECTIVE DATE.

WHEREAS, the Planning and Zoning Commission of the City of Rockwall and the governing body of the City of Rockwall in compliance with the laws of the State of Texas and the ordinances of the City of Rockwall, have given the requisite notices by publication and otherwise, and have held public hearings and afforded a full and fair hearing to all property owners generally and to all persons interested in and situated in the affected area, and in the vicinity thereof, and the governing body in the exercise of its legislative discretion, has concluded that the Comprehensive Zoning Ordinance of the City of Rockwall should be amended as follows:

NOW, THEREFORE, BE IT ORDAINED by the City Council of the City of Rockwall, Texas:

Section 1. That the Comprehensive Zoning Ordinance of the City of Rockwall, Texas, as heretofore amended, be and the same is hereby amended by amending the zoning map of the City of Rockwall so as to approve a zoning change and change in the preliminary plan for "PD" Planned Development District Number 9 on the property described in Exhibit "A".

Section 2. That Planned Development District Number 9 shall be used only in the manner and for the purposes authorized by the Comprehensive Zoning Ordinance of the City of Rockwall, as heretofore amended

and as amended hereby, provided that the granting of Planned Development District No. 9 to the above described tract of land is subject to the following special conditions:

- Prior to issuance of any building permit in Planned Development District No. 9 a comprehensive development plan shall be filed with the Planning and Zoning Commission, and after hearing, the City Council shall approve a final development plan, which shall be filed and included as Exhibit "B" and made a part of this ordinance for all purposes. Such development plan shall set forth in detail the requirements for ingress and egress to the property, public or private streets or drives, with adequate right-of-way to conform to the Thoroughfare Plan of the City of Rockwall, sidewalks, utilities, drainage, parking space, height of buildings, maximum lot coverage, yards and open spaces, screening walls or fences and other development and protective requirements considered necessary by the City Council so as to create a reasonable transition to and protection of the adjacent property.
- B. All development of property covered by Planned Development District No. 9 shall be in accordance with the
  provisions of this ordinance and the finally approved
  comprehensive development plan and list of approved uses,
  and no substantial change in the development shall be
  permitted except after obtaining approval of the changes
  and amendments to the Comprehensive Zoning Ordinance.
- C. Development of Planned Development No. 9 shall be in conformance with the approved preliminary plan shown on Exhibit "B" and shall be regulated by the area requirements in Exhibit "C". Area requirements not specifically addressed in this ordinance shall be regulated by the requirements set forth in the "GR", "SF-10", and "O" classifications as applicable to the land uses approved under this ordinance.

Section 3. Any person, firm or corporation violating any of the provisions of this ordinance shall be deemed guilty of a misdemeanor and upon conviction shall be punished by a penalty of fine not to exceed the sum of ONE THOUSAND DOLLARS (\$1,000.00) for each offense and each and every day such offense shall continue shall be deemed to constitute a separate offense.

Section 4. If any section or provision of this ordinance or the application of that section or provision to any person, firm, corporation, situation, or circumstance is for any reason judged invalid, the adjudication shall not affect any other section or provision of this ordinance

or the application of any other section or provision to any other person, firm, corporation, situation, or circumstance, nor shall adjudication affect any other section or provision of the Comprehensive Zoning Ordinance No. 83-23 of the City of Rockwall, Texas, and the City Council declares that it would have adopted the valid portions and applications of the ordinance without the invalid parts and to this end the provisions for this ordinance are declared to be severable.

Section 5. That ordinance No. 73-49 and all other ordinances of the City of Rockwall in conflict with the provisions of this be and the same are hereby repealed, and all other ordinances of the City of Rockwall not in conflict with the provisions of this ordinance shall remain in full force and effect.

Section 6. That this ordinance shall take effect immediately from and after its passage and the publication of the caption of said ordinance as the law in such cases provides.

DULY PASSED AND APPROVED this 16thday of June, 1986.

APPROVED:

Mayor

ATTEST:

lst reading 6-9-86

2nd reading 6-16-86

Jenney & Janet

## SINGLE FAMILY

SF-10

STATE OF TEXAS
COUNTY OF ROCKWALL

BEING a tract of land situated in Rockwall County, Texas, part of the E. Teal Survey, Abstract No. 207, being part of Tracts 5 and 6, and being part of Tracts 3 and 7, as recorded in Volume 184, Page 490, Deed Records of Rockwall County, Texas, and being more particularly described as follows:

COMMENCING at a concrete highway right-of-way marker found for the Easterly Southeast corner of the intersection of Farm to Market Road 740 and F.M. 3097, same being the most Northerly corner of the herein described tract;

THENCE: Along the Southwesterly line of Farm to Market Road 3097 as follows: South 45° 35' 20" East a distance of 2225.71 feet to a concrete highway monument; South 44° 03' 08" East a distance of 900.21 feet to a concrete highway monument;

South 45° 31' 22" East a distance of 802.41 feet to the Point of Beginning;
THENCE: Continuing along said Southwesterly line as follows: South 45° 31' 22"
Fast a distance of 196 87 feet to a point for a corner: and South 52° 42' 43" Fast

East a distance of 196.87 feet to a point for a corner; and South 52° 42' 43" East a distance of 134.10 feet to a point for a corner;

THENCE: South  $6^{\circ}$  24' 04" West a distance of 1811.29 feet to a point for a corner in a branch and on the Southerly line of Tract 7;

THENCE: Along said branch and the Southerly line of Tract 7 as follows: South 18° 44' West a distance of 170.0 feet; South 89° 43' West a distance of 208.3 feet; South 59° 32' West a distance of 274.4 feet; and South 45° 25' West a distance of 32.8 feet to said City Limits line;

THENCE: Westerly a distance of 71.3 feet along said City Limits line to its intersection with said branch;

THENCE: Along said branch and the Southerly line of Tract 7 as follows: North 50° 49' West a distance of 102.5 feet; South 7° 11' West a distance of 63.9 feet; and South 67° 56' West a distance of 5.4 feet to said City Limits line;

THENCE: Westerly a distance of 172.0 feet along said City Limits line to its intersection with said branch;

THENCE: Along said branch and the Southerly line of Tract 7 as follows: North 65° 38' West a distance of 27.6 feet; South 81° 29' West a distance of 37.9 feet; South 10° 13' West a distance of 6.2 feet to said City Limits line;

THENCE: Westerly a distance of 96.5 feet along said City Limits line to its intersection with said branch;

THENCE: Along said branch and the Southerly line of Tract 7 as follows: North 82° 45' West a distance of 7.5 feet; and South 28° 34' West a distance of 1.1 feet to said City Limits line;

THENCE: Westerly a distance of 912.5 feet along said City Limits line to a point for a corner on the West line of said Tract 6;

THENCE: North  $0^{\circ}$  41' 42" East a distance of 1482.21 feet along said West line to a point for a corner;

THENCE: Traversing said Tract 5 & 6 as follows: South 85° 31' 09" East a distance of 50.00 feet to a point for a corner; North 4° 28' 51" East a distance of 220.00 feet to a point for a corner; North 85° 31' 09" West a distance of 787.79 feet to the point of curvature of a circular curve to the right having a central angle of 77° 08' 49" and a radius of 175.00 feet; Along said curve an arc distance of 235.63 feet to a point for a corner; North 8° 22' 20" West a distance of 604.10 feet to a point for a corner; and South 81° 37' 40" West a distance of 546.19 feet to a point for a corner on the Easterly line of F.M. 740;

THENCE: Along the Easterly line of F.M. 740 as follows: North 8° 22' 20" West a distance of 119.80 feet to the point of curvature of a circular curve to the left having a central angle of 19° 01' 57" and a radius of 613.99 feet; and Along said curve an arc distance of 203.95 feet;

THENCE: Traversing said tracts as follows: North 62° 35' 43" East a distance of 588.16 feet to a point for a corner; North 18° 25' 30" East a distance of 10.00 feet to the point of curvature of a circular curve to the right having a central angle of 15° 09' 27", a radius of 2614.27 feet, and a chord that bears South 63° 59' 47" East a distance of 689.59 feet; Along said curve an arc distance of 691.60 feet to a point for a corner; South 56° 25' 03" East a distance of 1149.08 feet to the point of curvature of a circular curve to the left having a central angle of 6° 10' 17" and a radius of 1035.00 feet; Along said curve an arc distance of 111.48 feet to a point for a corner; South 62° 35' 20" East a distance of 296.89 feet to a point for a corner; South 77° 45' 55" East a distance of 173.73 feet to a point for a corner; South 45° 31' 22" East a distance of 638.11 feet to a point for a corner; North 44° 24' 40" East a distance of 662.77 feet to the Point of Beginning and Containing 112.786 Acres of Land.

# SINGLE FAMILY SF-12.5

STATE OF TEXAS COUNTY OF ROCKWALL

BEING a tract of land situated in Rockwall County, Texas, part of the E. Teal Survey, Abstract No. 207, being part of Tract 5, as recorded in Volume 184, Page 490, Deed Records of Rockwall County, Texas, and being more particularly described as follows:

COMMENCING at a point on the Easterly line of F.M. 740 at the most Northerly Southwest corner of said Tract 5;

THENCE: North 8° 22' 20" West a distance of 314.80 feet along said Easterly line to the point of curvature of a circular curve to the left having a central angle of 19° 01' 57" and a radius of 613.99 feet;

THENCE: Along said curve and said Easterly line an arc distance of 203.95

feet to a point for a corner;

THENCE: Leaving said Easterly line and traversing said Tract 5 as follows: North 62° 35' 43" East a distance of 588.16 feet; and North 18° 25' 30" East

a distance of 10.00 feet to the Point of Beginning;

THENCE: Continuing to traverse said Tract 5 as follows: North 18° 25' 30" East a distance of 180.00 feet to a point for a corner on a circular curve to the right having a central angle of 15° 09' 27", a radius of 2794.27 feet, and a chord that bears South 63° 59' 47" East a distance of 737.07 feet; Along said curve an arc distance of 739.22 feet to a point for a corner; South 56° 25' 03" East a distance of 1149.08 feet to the point of curvature of a circular curve to the left having a central angle of 6° 10' 17", and a radius of 855.00 feet; Along said curve an arc distance of 92.09 feet to a point for a corner; South 62° 35' 20" East a distance of 453.91 feet to a point for a corner on a circular curve to the left having a central angle of 9° 03' 08", a radius of 855.00 feet, and a chord that bears South 22° 53' 06" West a distance of 134.94 feet; Along said curve an arc distance of 135.08 feet to a point for a corner; North 77° 45' 55" West a distance of 173.73 feet to a point for a corner; North 62° 35' 20" West a distance of 296.89 feet to the point of curvature of a circular curve to the right having a central angle of 6° 10' 17" and a radius of 1035.00 feet; Along said curve an arc distance of 111.48 feet to a point for a corner; North 56° 25' 03" West a distance of 1149.08 feet to the point of curvature of a circular curve to the left having a central angle of 15° 09' 27" and a radius of 2614.27 feet; Along said curve an arc distance of 691.60 feet to the Point of Beginning and Containing 9.935 Acres of Land.

# SINGLE FAMILY

SF-22.5

STATE OF TEXAS
COUNTY OF ROCKWALL

BEING a tract of land situated in Rockwall County, Texas, part of the E. Teal Survey, Abstract No. 207, being part of Tract 5 as recorded in Volume 184, Page 490, Deed Records of Rockwall County, Texas, and being more particularly described as follows:

BEGINNING at a point on the Easterly line of F.M. 740 at the most Northerly Southwest corner of said Tract 5;

THENCE: North 8° 22' 20" West a distance of 195.00 feet to a point for a corner; THENCE: Leaving said Easterly line and traversing said Tracts 5 and 6 as follows: North 81° 37' 40" East a distance of 546.19 feet to a point for a corner; South 8° 22' 20" East a distance of 604.10 feet to the point of curvature of a circular curve to the left having a central angle of 77° 08' 49" and a radius of 175.00 feet; Along said curve an arc distance of 235.63 feet to a point for a corner; South 85° 31' 09" East a distance of 787.79 feet to a point for a corner; South 4° 28' 51" West a distance of 220.00 feet to a point for a corner; and North 85° 31' 09" West a distance of 50.00 feet to a point for a corner at the North corner of Tract 6 as described in the above mentioned deed;

THENCE: Along the Southerly lines and Westerly lines of said Tract 5 as follows: North 85° 31' 09" West a distance of 515.68 feet to a point for a corner; North 5° 01' 51" East a distance of 50.00 feet to a point for a corner; North 85° 31' 09" West a distance of 523.38 feet to a point for a corner; and North 8° 22' 20" West a distance of 678.54 feet to a point for a corner; and South 81° 37' 40" West a distance of 351.19 feet to the Point of Beginning and Containing 9.862 Acres of Land.

# GENERAL RETAIL

STATE OF TEXAS
COUNTY OF ROCKWALL

BEING a tract of land situated in Rockwall County, Texas, part of the E. Teal Survey, Abstract No. 207, being part of Tract 5, as recorded in Volume 184, Page 490, Deed Records of Rockwall County, Texas, and being more particularly described as follows:

BEGINNING at a concrete highway right-of-way marker found for the Easterly Southeast corner of the intersection of Farm to Market Road 740 and F.M. 3097, said being the most Northerly corner of the herein described tract; THENCE: Along the Southwesterly right-of-way of Farm to Market Road 3097 as follows: South 45° 35' 20" East a distance of 2225.71 feet to a concrete highway monument; South 44° 03' 08" East a distance of 900.21 feet to a concrete highway monument; South 45° 31' 22" East a distance of 802.41 feet to a point for a corner; THENCE: Leaving said line of F.M. 3097 and traversing said tract as follows: South 10° 28' 38" West a distance of 662.77 feet to a point for a corner; South 44° 24' 40" West a distance of 334.49 feet to a point for a corner; South 45° 31' 22" West a distance of 638.11 feet to the point of curvature of a circular curve to the right having a central angle of 9°  $03^\circ$  08", a radius of 855.00 feet and a chord that bears North 22° 53' 06" East a distance of 134.94 feet; Along said curve an arc distance of 135.08 feet to a point for a corner; North 62° 351 20" West a distance of 453.91 feet to the point of curvature of a circular curve to the right having a central angle of 6° 10' 17" and a radius of 855.00 feet; Along said curve an arc distance of 92.09 feet to a point for a corner; North 56° 25' 03" West a distance of 1149.08 feet to the point of curvature of a circular curve to the left having a central angle of 15° 09' 27" and a radius of 2794.27 feet; Along said curve an arc distance of 739.22 feet to a point for a corner; South 18° 25' 30" West a distance of 190.00 feet to a point for a corner; and South 62° 35' 43" West a distance of 588.16 feet to a point for a corner on the Easterly line of F.M. 740, said point being on a circular curve to the left having a central angle of 5° 09' 03", a radius of 613.99 feet, and a chord that bears North 29° 58' 48" West a distance of 55.18 feet:

THENCE: Along the Easterly line of F.M. 740 as follows: Along said curve an arc distance of 55.20 feet to a point for a corner; North 32° 33' 20" West a distance of 165.29 feet to the point of curvature of a circular curve to the right having a central angle of 38° 47' 00" and a radius of 247.93 feet; Along said curve an arc distance of 167.82 feet to a point for a corner; North 6° 13' 40" East a distance of 199.88 feet to the point of curvature of a circular curve to the right having a central angle of 9° 33' 00" and a radius of 3780.17 feet; Along said curve an arc distance of 630.07 feet to a point for a corner; North 15° 46' 40" East a distance of 394.23 feet to the point of curvature of a circular curve to the right having a central angle of 21° 50' 00" and a radius of 533.69 feet; Along said curve an arc distance of 203.37 feet to a point for a corner; North 37° 36' 40" East a distance of 408.71 feet to the point of curvature of a circular curve to the left having a central angle of 19° 16' 00" and a radius of 613.69 feet; Along said curve an arc distance of 206.36 feet to a point for a corner; North 18° 20' 40" East a distance of 69.72 feet to a point for a corner; and North 74° 40' 57" East a distance of 103.42 feet to the Point of Beginning and Containing 115.228 Acres of Land.

Harold L. Evans, Consulting Engineer February 24, 1986

### OFFICE/WAREHOUSE

STATE OF TEXAS
COUNTY OF ROCKWALL

BEING a tract of land situated in Rockwall County, Texas, part of the E. Teal Survey, Abstract No. 207, being part of Tracts 3 and 7, as recorded in Volume 184, Page 490, Deed Records of Rockwall County, Texas, and being more particularly described as follows:

COMMENCING at a concrete highway right-of-way marker found for the Easterly Southeast corner of the intersection of Farm to Market Road 740 and F.M. 3097; THENCE: Along the Southwesterly line of Farm to Market Road 3097 as follows: South 45° 35' 20" East a distance of 2225.71 feet to a concrete highway monument; South 44° 03' 08" East a distance of 900.21 feet to a concrete highway monument; South 45° 31' 22" East a distance of 999.27 feet to a concrete highway monument; and South 52° 42' 43" East a distance of 134.10 feet to the Point of Beginning; THENCE: Continuing along said Southwesterly line as follows: South 52° 42" 43" East a distance of 67.16 feet to a point for a corner; South 45° 38' 43" East a distance of 391.20 feet to the point of curvature of a circular curve to the left having a central angle of 2° 10' 00" and a radius of 5779.58 feet; Along said curve an arc distance of 218.56 feet to a point for a corner; and South 47° 48' 43" East a distance of 643.15 feet to the East corner of said Tract 3; THENCE: South 2° 18' 48" West a distance of 1158.04 feet along the East line of said Tract 3 to a point for a corner on the Southerly City Limits line of the City of Rockwall;

THENCE: Westerly along said City Limits line a distance of 829.06 feet, more or less to a point for corner in a branch;

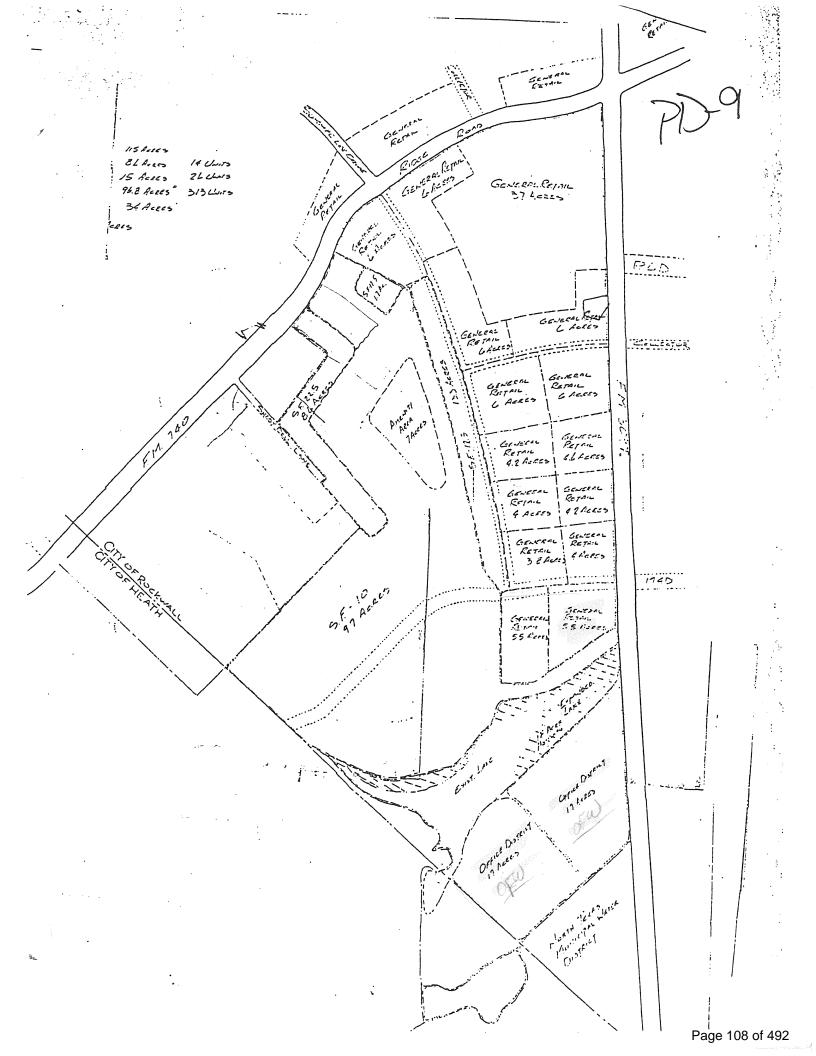
THENCE: Along said branch and the Southerly lines of said Tract 3 as follows: North 43° 44' East a distance of 60.1 feet; North 8° 29' East a distance of 87.0 feet; North 53° 16' West a distance of 130.0 feet; North 31° 04' West a distance of 126.0 feet; and South 10° 01' East a distance of 101.5 feet to said City Limits line;

THENCE: Westerly a distance of 65.9 feet along said City Limits line to its intersection with said branch;

THENCE: Along said branch and the Southerly lines of said Tract 3 and Tract 7 as follows: South 24° 46' West a distance of 100.6 feet; North 54° 46' West a distance of 107.0 feet; North 1° 16' West a distance of 107.0 feet;

THENCE: North 6° 24' 04" East a distance of 1811.29 feet leaving said branch to the Point of Beginning and Containing 39.592 Acres of Land.

Harold L. Evans, Consulting Engineer February 24, 1986



#### EXHITIB "C"

#### Permitted Uses:

- 1. All those as defined in the Rockwall Comprehensive Zoning Ordinance under Office District, Ordinance #83-23, adopted May 16, 1983.
- 2. In addition to those defined, include the following:
  - a) Light Assembly with or without front showroom and with or without warehouse storage within the same building. Maximum area restricted to 10,000 square feet.
  - b) Furniture Store with front showroom and warehouse storage within the same building or similar business.
  - c) Hardware Store with showroom and warehouse storage within the same building or similar business.
  - d) Pastery Shop with cooking facilities within the same building or similar business.
  - e) Warehouse and Office Combination for terminal establishment and distribution point. Maximum area up to 25,000 square feet area increases considered under conditional use permit or similar business.
  - f) Wholesale Trade or Accessory Outlets with or without showroom and with or without warehouse storage within the same building or similar business.
  - g) Small Business Office with or without showroom, with or without warehouse storage within the same building.
- 3. Other uses similar related to any within item 1 or 2 and those which may be included in special use permit.

#### EXHIBIT "C"

## P.D. 9 - WHITTLE DEVELOPMENT AREA REQUIREMENTS

Product: (S.F.-10) Single Family Residential District Minimum 10,000 Square Feet.

- 1. Minimum lot area 10,000 square feet
- 2. Maximum number of single family detached units per lot 1 each
- 3. Minimum square footage per dwelling unit 1,500 square feet
- 4. Minimum lot frontage on a public street 60 feet
- 5. Minimum lot depth 100 feet
- 6. Minimum depth of front setback 20 feet
- 7. Minimum depth of rear setback 10 feet
- 8. Minimum width of side setback
  - a) Internal lot 6 feet
  - b) Side yard abutting street 15 feet
  - c) Abutting an arterial 20 feet
- 9. Minimum distance between separate buildings on the same parcel of land or lot 10 feet
- 10. Minimum length of driveway pavement from the public right-of-way for rear and side yard 18 feet
- 11. Maximum building coverage as a percent of lot area 35 percent
- 12. Maximum height of structures 36 feet
- 13. Minimum number of off-street parking spaces (excluding garage) 2 each

#### EXHIBIT "C"

# P.D. 9 - WHITTLE DEVELOPMENT AREA REQUIREMENTS

Product: (S.F. - 12.5) Single Family Residential District Minimum 12,500 Square Feet.

- 1. Minimum lot area 12,500 square feet
- 2. Maximum number of single family detached units per lot 1 each
- 3. Minimum square footage per dwelling unit 1,500 square feet
- 4. Minimum lot frontage on a public street 60 feet
- 5. Minimum lot depth 100 feet
- 6. Minimum depth of front setback 20 feet
- 7. Minimum depth of rear setback 10 feet
- 8. Minimum width of side setback
  - a) Internal lot 6 feet
  - b) Side yard abutting street 15 feet
  - c) Abutting an arterial 20 feet
- 9. Minimum distance between separate buildings on the same parcel of land or lot 10 feet
- 10. Minimum length of driveway pavement from the public right-of-way for rear and side yard 18 feet
- 11. Maximum building coverage as a percent of lot area 35 percent
- 12. Maximum height of structures 36 feet
- 13. Minimum number of off-street parking spaces (excluding garage) 2 each

# P.D. 9 - WHITTLE DEVELOPMENT AREA REQUIREMENTS

Product: (S.F.-22.5) Single Family Residential District Minimum 22,500 Square Feet.

- 1. Minimum lot area 22,500 square feet
- 2. Maximum number of single family detached units per lot 1 each
- 3. Minimum square footage per dwelling unit 1,800 square feet
- 4. Minimum lot frontage on a public street 80 feet
- 5. Minimum lot depth 100 feet
- 6. Minimum depth of front setback 25 feet
- 7. Minimum depth of rear setback 10 feet
- 8. Minimum width of side setback
  - a) Internal lot 8 feet
  - b) Side yard abutting street 15 feet
  - c) Abutting an arterial 20 feet
- 9. Minimum distance between separate buildings on the same parcel of land or lot 10 feet
- 10. Minimum length of driveway pavement from public right-of-way for rear and side yard 20 feet
- 11. Maximum building coverage as a percentage of area 35 percent
- 12. Maximum height of structures 36 feet
- 13. Maximum number of paved off-street parking spaces (excluding garage) 2 each

#### EXHIBIT "C"

## P.D. 9 - WHITTLE DEVELOPMENT AREA REQUIREMENTS

#### Product: General Retail District

- 1. Minimum site size 6,000 square feet
- 2. Minimum site frontage 60 feet
- 3. Minimum site depth 100 feet
- 4. Minimum depth of front setback 20 feet
- 5. Minimum width of side setback
  - a) Without fire wall 15 feet
  - b) With fire wall 0 feet
  - c) Abutting residential 20 feet
  - d) Abutting an arterial 20 feet
  - e) Abutting other streets 15 feet
- 6. Minimum depth of rear setback
  - a) Abutting non-residential with fire wall 0 feet
  - b) Abutting residential without fire wall 20 feet
- 7. Minimum distance between detached buildings on same parcel of land or lot
  - a) Without fire wall 15 feet
  - b) With fire wall 0 feet
- 8. Minimum requirement for construction materials
  - a) Structures non-combustible 100 percent
  - b) Exterior building facing masonry 90 percent
- 9. Maximum building coverage percent of lot 40 percent
- 10. Maximum amount of impervious coverage 90 percent
- 11. Minimum amount of landscape by lot area 10 percent
- 12. Maximum floor area ratio 2:1
- 13. Maximum height of structures 120 feet -
- 14. Maximum number of entrances
  - a) Arterial 1 per 200 feet
  - b) Collector 1 per 100 feet
  - c) Local 1 per 50 feet

# P.D. 9 - WHITTLE DEVELOPMENT AREA REQUIREMENTS

Product: Office Warehouse (OFW) - (39.555 Acres)

- 1. Minimum site size 6,000 square feet
- 2. Minimum site frontage 50 feet
- 3. Minimum site depth 100 feet
- 4. Minimum depth of front setback 25 feet
- 5. Minimum width of side setback
  - a) Without fire retardant wall 6 feet
  - b) With fire retardant wall 0 feet
  - c) Abutting residential zoned property 20 feet
  - d) Abutting arterial from right-of-way 25 feet
  - e) Abutting other streets 20 feet
- 6. Minimum depth of rear setback
  - a) Abutting non-residential property with fire wall 0 feet
  - b) Without fire retardant wall 20 feet
- 7. Minimum distance between detached buildings on the same parcel of land or lot
  - a) Without fire wall 15 feet
  - b) With fire wall 0 feet
- 8. Minimum requirement for construction materials
  - a) Structures non-combustible 100 feet
  - b) Exterior buildings facing masonry 90 percent
- 10. Maximum amount of impervious coverage 80 percent
- 11. Minimum amount of landscaping 20 percent
- 12. Maximum floor area ratio 2:1
- 13. Maximum height of structures 60 feet
- 14. Maximum number of entrances
  - a) On arterial (street frontage) 1 per 200 feet
  - b) On collector (street frontage) 1 per 100 feet
  - c) On local street frontage 1 per 50 feet

### ORDINANCE NO 87-30

AN ORDINANCE OF THE CITY OF ROCKWALL, TEXAS, AMENDING THE COMPREHENSIVE ZONING ORDINANCE OF THE CITY OF ROCKWALL, AS HERETOFORE AMENDED, SO AS TO AMEND ORDINANCE 86-55, SO AS TO AMEND THE LAND USES AND AREA REQUIREMENTS APPROVED IN THE PRELIMINARY PLAN FOR "PD-9" PLANNED DEVELOPMENT DISTRICT NO. 9; ATTACHING THE APPROVED REVISIONS AS EXHIBIT "B"; PROVIDING FOR SPECIAL CONDITIONS; PROVIDING FOR A PENALTY OF FINE NOT TO EXCEED THE SUM OF ONE THOUSAND DOLLARS (\$1,000.00) FOR EACH OFFENSE; AND PROVIDING AN EFFECTIVE DATE

WHEREAS, the Planning and Zoning Commission of the City of Rockwall and the governing body of the City of Rockwall in compliance with the laws of the State of Texas and the ordinances of the City of Rockwall, have given the requisite notices by publication and otherwise, and have held public hearings and afforded a full and fair hearing to all property owners generally and to all persons interested in and situated in the affected area, and in the vicinity thereof, and the governing body in the exercise of its legislative discretion, has concluded that the Comprehensive Zoning Ordinance of the City of Rockwall should be amended as follows, NOW, THEREFORE,

BE IT ORDAINED BY THE CITY COUNCIL OF THE CITY OF ROCKWALL, TEXAS:

SECTION 1. That the Comprehensive Zoning Ordinance of the City of Rockwall, Texas, and Ordinance 86-55 as heretofore amended, be, and the same is hereby amended by amending the approved land uses and approved development criteria for the Office/Warehouse tract as described in Exhibit "A". That said amended land uses and development criteria are attached hereto as Exhibit "B" and made a part hereof for all purposes.

SECTION 2. That all ordinances of the City of Rockwall in conflict with the provisions of this ordinance be, and the same are hereby, repealed and all other ordinances of the City of Rockwall not in conflict with the provisions of this ordinance shall remain in full force and effect.

SECTION 3. That Planned Development District No. 9 shall be used only in the manner and for the purposes authorized by the Comprehensive Zoning Ordinance of the City of Rockwall, as heretofore amended and as amended hereby, provided that the amendment of the approved preliminary plan for Planned Development District No. 9 shall affect only the property shown thereon and said property shall be limited to the uses, density, area, setback and

other requirements set forth thereon, subject to the following special conditions:

- a. That the amended and approved land uses and development criteria attached hereto as Exhibit "B", and made a part hereof shall control the development of Planned Development District No. 9 and any and all such development shall be in strict accordance with such development criteria.
- b. No substantial change in development of "PD-9" shall be permitted except after obtaining approval of the change of such development through amendment of this site plan or other changes in the Comprehensive Zoning Ordinance applicable to Planned Development District No. 9 in the manner required for changes or amendments to the Comprehensive Zoning Ordinance.
- c. All other area requirements for each use not specifically covered in the Development Criteria attached as Exhibit "B" shall be as required in the least restrictive zoning district in the Comprehensive Zoning Ordinance in which such use is allowed.

SECTION 4. Any person, firm or corporation violating any of the provisions of this ordinance shall be subject to the same penalty as provided for in the Comprehensive Zoning Ordinance of the City of Rockwall, as heretofore amended, and as amended hereby, and upon conviction shall be punished by a fine not to exceed the sum of One Thousand Dollars (\$1,000.00) for each offense, and each and every day such offense shall continue shall be deemed to constitute a separate offense.

SECTION 5. This ordinance shall become effective from and after its passage and the publication of the caption as the law in such cases provides.

DULY PASSED by the City Council of the City of Rockwall, Texas, on the 1st day of June, 1987.

ATTEST:

APPROVED

1st reading 5/18/87

Mii Cons

2nd reading 6/1/87

#### PERMITTED USES:

1. All those as defined in the Rockwall Comprehensive Zoning Ordinance under Office District, Ordinance #83-23, adopted May 16,1983.

- 2. In addition to those defined, include the following:
  - a) Light Assembly with without front showroom and with or without warehouse storage within the same building. Maximum area restricted to 30,000 square feet.
  - b) Furniture Store with front showroom and warehouse storage within the same building or similar business.
  - c) Hardware Store with showroom and warehouse storage within the same building or similar business.
  - d) Pastery Shop with cooking facilities within the same building or similar business.
  - e) Warehouse and Office Combination for terminal establishment and distribution point. Maximum area up to 25,000 square feet area increases considered under conditional use permit or similar business.
  - f) Wholesale Trade or Accessory Outlets with or without showroom and with or without warehouse storage within the same building or similar business.
  - g) Small Business Office with or without showroom, with or without warehouse storage within the same building.
  - h) Manufacturer and assembly of electrical wiring harnesses for irrigation systems with or without accessory warehouse storage.
- 3. Other uses similarly related to any within item 1 or 2 and those which may be included in special use permit.

TOOM NO OFFICE = GR

### OFFICE/WAREHOUSE

BEING a tract of land situated in Rockwall County, Texas, part of the E. Teal Survey, Abstract No. 207, being part of Tracts 3 and 7, as recorded in Volume 184, Page 490, Deed Records of Rockwall County, Texas, and being more particularly described as follows:

COMMENCING at a concrete highway right-of-way marker found for the Easterly Southeast corner of the intersection of Farm to Market Road 740 and F.M. 3097; THENCE: Along the Southwesterly line of Farm to Market Road 3097 as follows: South 45° 35' 20" East a distance of 2225.71 feet to a concrete highway monument; South 44° 03' 08" East a distance of 900.21 feet to a concrete highway monument; and South 45° 31' 22" East a distance of 999.27 feet to a concrete highway monument; and South 52° 42' 43" East a distance of 134.10 feet to the Point of Beginning; THENCE: Continuing along said Southwesterly line as follows: South 52° 42' 43" East a distance of 67.16 feet to a point for a corner; South 45° 38' 43" East a distance of 391.20 feet to the point of curvature of a circular curve to the left having a central angle of 2° 10' 00" and a radius of 5779.58 feet; Along said curve an arc distance of 218.56 feet to a point for a corner; and South 47° 48' THENCE: South 2° 18' 48" West a distance of 1158.04 feet along the East line of Rockwall;

THENCE: Westerly along said City Limits line a distance of 829.06 feet, more or less to a point for corner in a branch;

THENCE: Along said branch and the Southerly lines of said Tract 3 as follows: North 43° 44' East a distance of 60.1 feet; North 8° 29' East a distance of 87.0 feet; North 53° 16' West a distance of 130.0 feet; North 31° 04' West a distance of 126.0 feet; and South 10° 01' East a distance of 101.5 feet to said City Limits line;

THENCE: Westerly a distance of 65.9 feet along said City Limits line to its intersection with said branch;

THENCE: Along said branch and the Southerly lines of said Tract 3 and Tract 7 as follows: South 24° 46' West a distance of 100.6 feet; North 54° 46' West a distance of 107.0 feet; North 1° 16' West a distance of 107.0 feet; THENCE: North 6° 24' 04" East a distance of 1811.29 feet leaving said branch to the Point of Beginning and Containing 39.592 Acres of Land.

#### TRACT A

(Shall include the following described property less the acreage described in tract B)

BEING a tract of land situated in Rockwall County, Texas, part of the E. Teal Survey, Abstract No. 207, being part of Tracts 3 and 7, as recorded in Volume 184, Page 490, Deed Records of Rockwall, County, Texas, and being more particularly described as follows:

COMMENCING at a concrete highway right-of-way marker found for the Easterly Southeast corner of the Intersection of Farm to Market Road 740 and F.M. 3097; THENCE: Along the Southwesterly line of Farm to Market Road 3097 as follows: South 45° 35' 20" East a distance of 2225.71 feet to a concrete highway monument; South 44° 03' 08" East a distance of 900.21 feet to a concrete highway monument; South 45° 31' 22" East a distance of 999.27 feet to a concrete highway monument; and South 52° 42' 43" East a distance of 134.10 feet to the Point of Beginning; THENCE: Continuing along said Southwesterly line as follows: South 52° 42' 43" East a distance of 67.16 feet to a point for a corner; South 45° 30' 43" East a distance of 391.20 feet to the point of curvature of a circular curve to the left having a central angle of 2° 10' 00" and a radius of 5779.58 feet; Along said curve an arc distance of 218.56 feet to a point for a corner; and South 47° 40' 43" East a distance of 643.15 feet to the East corner of said Tract 3; THENCE: South 2° 10' 48" West a distance of 1150.04 feet along the East line of said Tract 3 to a point for a corner on the Southerly City Limits line of the City of Rockwall;

THENCE: Westerly along said City Limits line a distance of 829.06 feet, more or less to a point for corner in a branch;

THENCE: Along said branch and the Southerly lines of said Tract 3 as follows: North 43° 44° East a distance of 60.1 feet; North 8° 29' East a distance of 87.0 feet; North 53° 16' West a distance of 130.0 feet; North 31° 04' West a distance of 126.0 feet; and South 10° 01' East a distance of 101.5 feet to said City Limits line;

THENCE: Westerly a distance of 65.9 feet along said City Limits line to its intersection with said branch;

THENCE: Along said branch and the Southerly lines of said Tract 3 and Tract 7 as follows: South 24° 46' West a distance of 100.6 feet; North 54° 46' West a distance of 107.0 feet; North 1° 16' West a distance of 107.0 feet; THENCE: North 6° 24' 04" East a distance of 1011.29 feet leaving said branch to the Point of Beginning and Containing 39.592 Acres of Land.

#### TRACT B

STATE OF TEXAS
COUNTY OF ROCKWALL

217.800 Square Feet or 3.0000 Acres of Land.

BEING a tract of land situated in the E. Teal Survey, Abstract No. 207, Rockwall County, Texas, and being a part of that certain tract of land described as Tract 3 in deed recorded in Volume 184, Page 490, Deed Records, Rockwall County, Texas, and being more particularly described as follows:

COMMENCING at the intersection of the Southeast line of a County Road with the Southwest line of F.M. 3097, a variable width right-of-way, and at the North corner of said Tract 3; THENCE: South 45° 38' 43" East a distance of III.49 feet with the Southwest line of F.M. 3097 to an iron rod set at the Point of Beginning; THENCE: South 45° 38' 43" East a distance of 188.14 feet continuing with said Southwest line to an iron rod set at the point of curvature of a circular curve to the left having a central angle of 0° 36' 48", a radius of 5779.58 feet, and a chord that bears South 45° 57' 07" East a distance of 61.86 feet to an iron rod set for a corner on an intersecting circular curve to the left having a central angle of 52° 49' 33", a radius of 250.09 feet, and a chord that bears South 18° 01' 04" West a distance of 272.47 feet; THENCE: Along said curve an arc distance of 230.50 feet to an iron rod set for a corner; THENCE: South 8° 23' 43" East a distance of 525.93 feet to an iron rod set for a corner; THENCE: South 8° 23' 43" East a distance of 250.00 feet to an iron rod set for a corner; THENCE: North 8° 23' 43" West a distance of 525.93 feet to an iron rod set for a corner; THENCE: North 8° 23' 43" West a distance of 525.93 feet to an iron rod set for a corner; THENCE: North 8° 23' 43" West a distance of 525.93 feet to an iron rod set for a corner; THENCE: North 8° 23' 43" West a distance of 525.93 feet to an iron rod set for a corner; THENCE: North 8° 23' 43" West a distance of 525.93 feet to an iron rod set for a corner; THENCE: North 8° 23' 43" West a distance of 525.93 feet to an iron rod set for a corner; THENCE: North 8° 23' 43" West a distance of 525.93 feet to an iron rod set for a corner; THENCE: North 8° 23' 43" West a distance of 525.93 feet to an iron rod set for a corner; THENCE: North 8° 23' 43" West a distance of 525.93 feet to an iron rod set for a corner; THENCE: North 8° 23' 43" West a distance of 525.93 feet to an iron rod set for a corner; THENCE: North 8° 23' 43" West a distance of 525.9

THENCE: Along said curve an arc distance of 460.33 feet to the Point of Beginning and Containing

## PD-9 - WHITTLE DEVELOPMENT AREA REQUIREMENTS

PRODUCT: OFFICE WAREHOUSE (OFW) - 39.555 Acres

- 1. Minimum site size 6,000 square feet
- 2. Minimum site frontage 50 feet
- 3. Minimum site depth 100 feet
- 4. Minimum depth of front setback 25 feet
- 5. Minimum width of side setback
  - a) without fire retardant wall 6 feet
    b) with fire retardant wall 0 feet
    c) abutting residential zoned property 20 feet
    d) abutting arterial from right-of-way 25 feet
    e) abutting other streets 20 feet
- 6. Minimum depth of rear setback
  - a) abutting non residential property with fire wall O feet
  - b) without fire retardant wall 20 feet
- 7. Minimum distance between detached buildings on the same parcel of land or lot
  - a) without fire wall 15 feet
  - b) with fire wall O feet
- 8. Minimum requirement for construction materials
  - a) structures non-combustible 100%
  - b) exterior buildings facing masonry 90%
- 9. Maximum amount of impervious coverage 95%
- 10. Minimum amount of landscaping TRACT A- (Described in attachment A-20% TRACT B- (Described in Attachment A-12.9% In Addition to the minimum % required in tract B, all adjacent street parkway shall be permanently landscaped.
- 11. Maximum floor area ratio 2:1
- 12. Maximum height of structures 60 feet
- 13. Maximum number of entrances
  - a) on arterial (street frontage) 1 per 200 feet
  - b) on collector (street frontage) 1 per 100 feet
  - c) on local street frontage 1 per 50 feet

### ORDINANCE NO. 88-13

AN ORDINANCE OF THE CITY OF ROCKWALL, TEXAS, AMENDING THE COMPREHENSIVE ZONING ORDINANCE OF THE CITY OF ROCKWALL AS HERETOFORE AMENDED AND ORDINANCE 86-55 TO INCLUDE GARDEN CENTERS AS APPROVED USES UNDER "PD-9" PLANNED DEVELOPMENT DISTRICT NO. 9; PROVIDING FOR SPECIAL CONDITIONS; PROVIDING FOR A PENALTY OF FINE NOT TO EXCEED THE SUM OF TWO THOUSAND DOLLARS (\$2,000.00) FOR EACH OFFENSE; AND PROVIDING A SEVERABILITY CLAUSE; PROVIDING A REPEALER CLAUSE; AND PROVIDING AN EFFECTIVE DATE.

WHEREAS, the Planning and Zoning Commission of the City of Rockwall and the governing body of the City of Rockwall in compliance with the laws of the State of Texas and the ordinances of the City of Rockwall have given the requisite notice by publication and otherwise, and have held public hearings and afforded a full and fair hearing to all property owners generally and to all persons interested in and situated in the affected area and in the vicinity thereof, and the governing body in the exercise of its legislative discretion has concluded that the Comprehensive Zoning Ordinance of the City of Rockwall should be amended as follows, NOW, THEREFORE

BE IT ORDAINED BY THE CITY COUNCIL OF THE CITY OF ROCKWALL, TEXAS:

Section 1. That the Comprehensive Zoning Ordinance of the City of Rockwall, Texas, as heretofore amended, be and the same is hereby amended by amending Exhibit "C" of Ordinance 86-55 as follows: (wording in " " indicates additions):

#### Exhibit "C"

Product: General Retail District "including garden centers as approved uses".

Section 2. That the above described tract of land shall be used only in the manner and for the purpose authorized by the Comprehensive Zoning Ordinance of the City of Rockwall, as heretofore amended and as amended hereby, by including garden center uses as approved uses under "PD-9" Planned Development District No. 9.

Section 3. Any person, firm, or corporation violating the provisions of this ordinance shall be subject to the same penalty as provided for in the Comprehensive Zoning Ordinance of the City of Rockwall as heretofore amended and as amended hereby, and upon conviction shall be punished by fine not to exceed the sum of TWO THOUSAND DOLLARS (\$2,000) for each offense, and each and every day such offense shall continue shall be deemed to constitute a separate offense.

Section 4. If any section or provision of this ordinance or the application of that section or provision to any person, firm, corporation, situation or circumstance is for any reason judged invalid, the adjudication

shall not affect any other section or provision of this ordinance or the application of any other section or provision to any other person, firm, corporation, situation or circumstance, nor shall adjudication affect any other section or provision of the Comprehensive Zoning Ordinance of the City of Rockwall, Texas, and the City Council declares that it would have adopted the valid portions and applications of the ordinance without the invalid parts and to this end the provisions for this ordinance shall remain in full force and effect.

Section 5. That all ordinances of the City of Rockwall in conflict with the provisions of this be and the same are hereby repealed, and all other ordinances of the City of Rockwall not in conflict with the provisions of this ordinance shall remain in full force and effect.

Section 6. That this ordinance shall take effect immediately from and after its passage and the publication of the caption of said ordinance as the law in such case provides.

DULY PASSED AND APPROVED this 2nd day of May, 1988

APPROVED:

ATTEST:-

lst Reading 4/18/88 2nd Reading 5/2/88

#### ORDINANCE NO. 88-20

AN ORDINANCE OF THE CITY OF ROCKWALL, TEXAS, AMENDING THE COMPREHENSIVE ZONING ORDINANCE OF THE CITY OF ROCKWALL, TEXAS AS HERETOFORE AMENDED AND ORDINANCE 86-55 TO AMEND THE PRELIMINARY PLAN FOR "PD-9" PLANNED DEVELOPMENT DISTRICT NO.9; PROVIDING FOR SPECIAL CONDITIONS; PROVIDING FOR A PENALTY OF FINE NOT TO EXCEED THE SUM OF TWO THOUSAND DOLLARS (\$2,000.00) FOR EACH OFFENSE; PROVIDING A SEVERABILITY CLAUSE; PROVIDING A REPEALER CLAUSE; AND PROVIDING AN EFFECTIVE DATE.

WHEREAS, a change in the preliminary plan for "PD-9" has been requested by Whittle Development to change the land use from "SF-12.5" TO "SF-10" on the property described in Exhibit "A" and relocate the amenities from the property described in Exhibit "B" to the property described in Exhibit "D"attached hereto; and

WHEREAS, the Planning and Zoning Commission of the City of Rockwall and the governing body of the City of Rockwall, in compliance with the laws of the State of Texas and the ordinances of the City of Rockwall, have given the requisite notices by publication and otherwise, and have held public hearings and afforded a full and fair hearing to all property owners generally and to all persons interested in and situated in the affected area and in the vicinity thereof, the governing body in the exercise of its legislative discretion has concluded that the Comprehensive Zoning Ordinance should be amended as follows:

NOW, THEREFORE, BE IT ORDAINED BY THE CITY COUNCIL OF THE CITY OF ROCKWALL, TEXAS:

- Section 1. That the Comprehensive Zoning Ordinance of the City of Rockwall, Texas, as heretofore amended, be and the same is hereby amended by amending Exhibit "B" of Ordinance 86-55 as follows:
  - a. Changing the zoning designation from "SF-12.5" to "SF-10" on the 1.7 acre tract of land as shown on Exhibit "B" and further described in Exhibit "A"
  - b. Removing the 7 acre amenities area as shown on Exhibit "B", and
  - c. Locating a 3.5 acre public park as shown on the revised concept plan attached hereto as Exhibit "C" and as further described on Exhibit "D"
- Section 2. That the above described tracts of land shall be used on in the manner and for the purpose authorized by the Comprehensive Zoning Ordinance of the City of Rockwall as heretofore amended and as amended hereby, by relocating the amenities area and changing the zoning designation from "SF-12.5" to "SF-10" on the tract of land described in Exhibit "A".
- Section 3. Any person, firm, or corporation violating the provisions of this ordinance shall be subject to the same penalty as provided for in the

Comprehensive Zoning Ordinance of the City of Rockwall as heretofore amended and as amended hereby, and upon conviction shall be punished by fine not to exceed the sum of TWO THOUSAND DOLLARS (\$2,,000) for each offense, and each and every day such offense shall continue shall be deemed to constitute a separate offense.

Section 4. If any section or provision of this ordinance or the application of that section or provision to any person, firm, corporation, situation or circumstance is for any reason judged invalid, the adjudication shall not affect any other section or provision of this ordinance or the application of any other section or provision to any other person, firm, corporation, situation or circumstance, nor shall adjudication affect any other section or provision of the Comprehensive Zoning Ordinance of the City of Rockwall, Texas, and the City Council declares that it would have adopted the valid portions and applications of the ordinance without the invalid parts and to this end the provisions for this ordinance shall remain in full force and effect.

Section 5. That all ordinances of the City of Rockwall in conflict with the provisions of this be and the same are hereby repealed,, and all other ordinances of the City of Rockwall no in conflict with the provisions of this ordinance shall remain in full force and effect.

Section 6. That this ordinance shall take effect immediately from and after its passage and the publication of the caption of said ordinance as the law in such case provides.

DULY PASSED AND APPROVED THIS \_\_6th\_ DAY OF \_\_june, 1988

APPROVED:

The RMiller Mayor

ATTEST:

1st reading 5/16/88 2nd reading 6/6/88 STATE OF TEXAS
COUNTY OF ROCKWALL

BEING a tract of land situated in Rockwall County, Texas, part of the E. Teal Survey, Abstract No. 207, being part of Tract 5 as recorded in Volume 184, Page 490, Deed Records of Rockwall County, Texas, and being more particularly described as follows:

COMMENCING at a point on the Easterly line of F.M. 740 at the most Northerly Southwest corner of said Tract 5;

THENCE: North  $8^{\circ}$  22' 20" West a distance of 314.80 feet along said Easterly line to the beginning of a circular curve to the left;

THENCE: Along said curve having a central angle of 19° 01' 57", a radius of 613.99 feet, a tangent length of 102.93 feet, for an arc length of 203.95 feet;

THENCE: North 62° 35' 43' East a distance of 300.00 feet to the Point of Beginning;

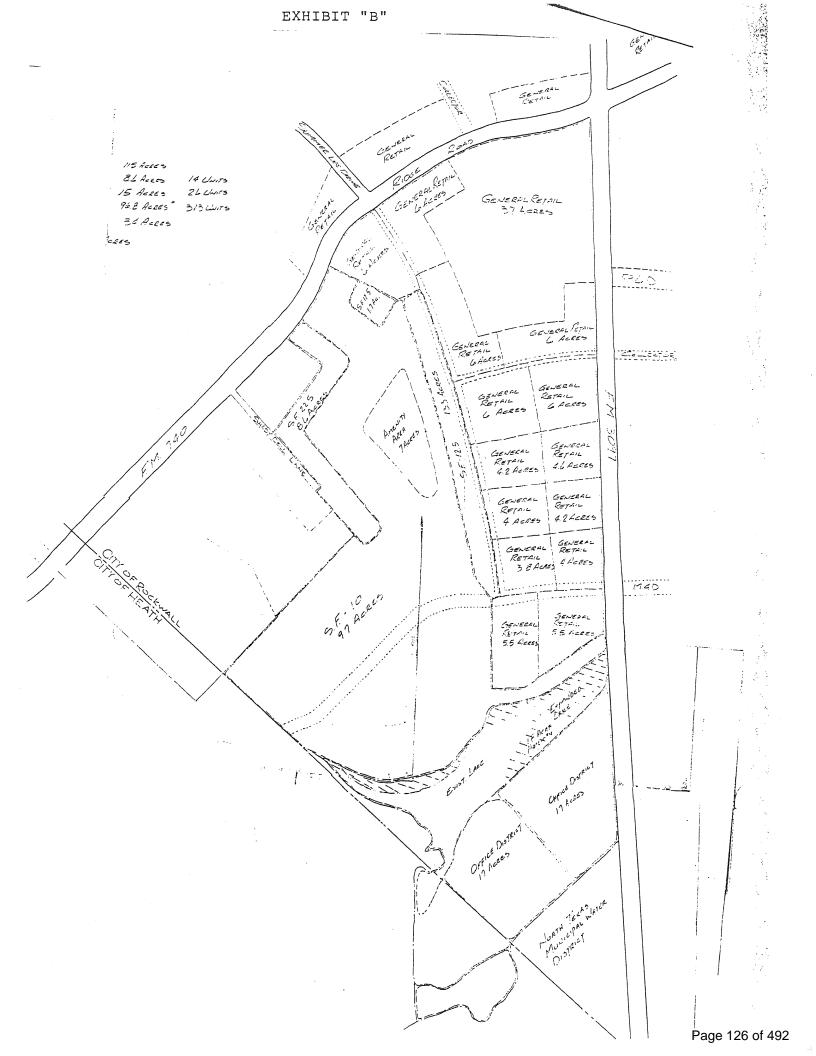
THENCE: North 62° 35' 43' East a distance of 299.60 feet to a point for a corner;

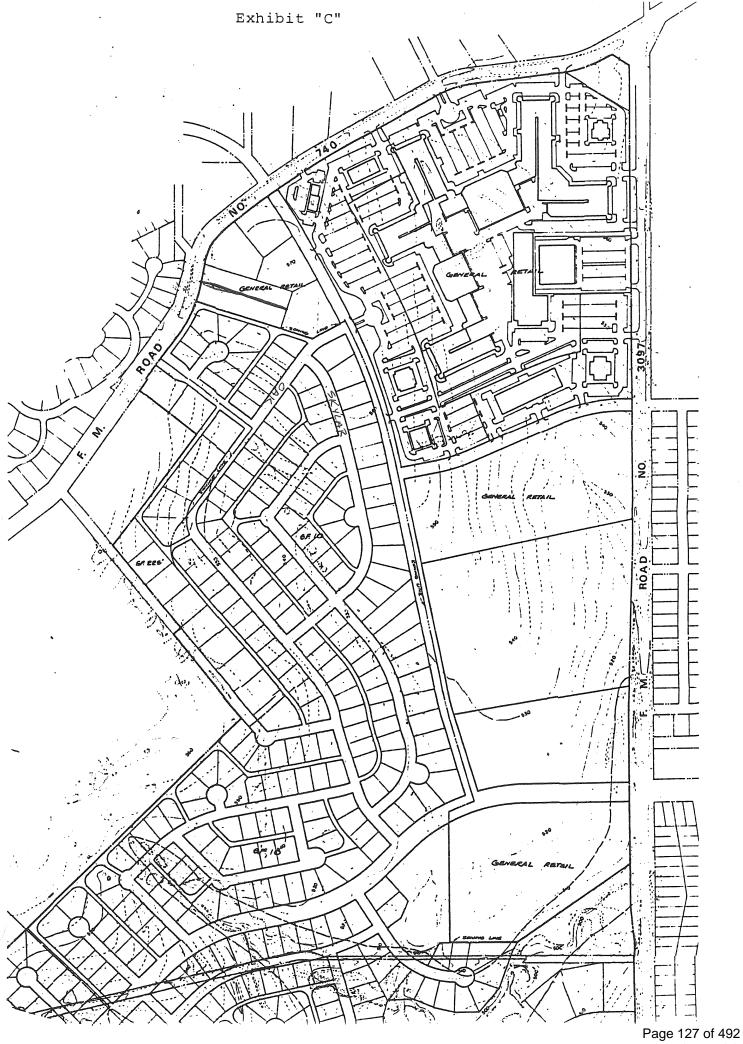
THENCE: South 27° 24' 17" East a distance of 247.17 feet to a point for a corner;

THENCE: South 62° 35' 43" West a distance of 299.60 feet to a point for a corner;

THENCE: North 27° 24' 17" West a distance of 247.17 feet to the Point of Beginning and Containing 1.700 Acres of Land.

area designated as SF-12.5 to be amended to SF-10





STATE OF TEXAS
COUNTY OF ROCKWALL

EXHIBIT "D"

BEING a tract of land situated in Rockwall County, Texas, part of the E. Teal Survey, Abstract No. 207, being part of Tract 5 and 7, as recorded in Volume 184, Page 490, Deed Records of Rockwall County, Texas, and being more particularly described as follows:

COMMENCING at a concrete highway right-of-way marker found for the Easterly Southeast corner of the intersection of Farm to Market Road 740 and F.M. 3097, same being the most Northerly corner of the herein described tract; THENCE: Along the Southwesterly line of Farm to Market Road 3097 as follows: South 45° 35' 20" East a distance of 2225.71 feet to a concrete highway monument; South 44° 03' 08" East a distance of 900.21 feet to a concrete highway monument; South 45° 31' 22" East a distance of 802.41 feet to a point for a corner; THENCE: Leaving said Southwesterly line as follows: South 10° 28' 38" West a distance of 662.77 feet to a point for a corner; and South 44° 24' 40" West a distance of 334.49 feet to the Point of Beginning; THENCE: South 44° 24' 40" West a distance of 47.00 feet to a point for a corner; THENCE: South 20° 02' 12" East a distance of 126.71 feet to the point of curvature of a circular curve to the right having a central angle of 32° 17′ 34″, a radius of 375.00 feet, and a chord that bears South 84° 30' 18" West a distance of 208.57 feet; THENCE: Along said curve an arc distance of 211.36 feet to a point for a corner: THENCE: North 79° 20' 55" West a distance of 264.95 feet to the point of curvature of a circular curve to the left having a central angle of 6° 24' 51", a radius of 955.00 feet, and a chord that bears North 4° 37' 05" East a distance of 106.85 feet: THENCE: Along said curve an arc distance of 106.91 feet to a point for a corner; THENCE: North 1° 24' 40" East a distance of 214.65 feet to the point of curvature of a circular curve to the right having a central angle of 15° 00' 00', a radius of 800.00 feet, and a chord that bears North  $8^{\circ}$  54' 40" East a distance of 208.84 feet; THENCE: Along said curve an arc distance of 209.44 feet to a point for a corner; THENCE: South 45° 31' 22" East a distance of 576.34 feet to the Point of Beginning and Containing 164,371 Square Feet or 3.7734 Acres of Land.

area to be designated as park

Harold L. Evans & Associates March 29, 1988

#### ORDINANCE NO. 95-17

AN ORDINANCE OF THE CITY OF ROCKWALL, TEXAS, AMENDING THE COMPREHENSIVE ZONING ORDINANCE AND ORDINANCE NO. 86-55 OF THE CITY OF ROCKWALL, TEXAS, AS HERETOFORE AMENDED, SO AS TO CHANGE THE AREA REQUIREMENTS IN PLANNED DEVELOPMENT 9, SHOWN AS PART OF EXHIBIT "C", ; PROVIDING SPECIAL CONDITIONS; PROVIDING FOR A PENALTY OF FINE NOT TO EXCEED THE SUM OF TWO THOUSAND DOLLARS (\$2,000) FOR EACH OFFENSE; PROVIDING FOR A REPEALER CLAUSE; AND PROVIDING FOR AN EFFECTIVE DATE.

WHEREAS, the Planning and Zoning Commission of the City of Rockwall and the governing body of the City of Rockwall in compliance with the laws of the State of Texas and the ordinances of the City of Rockwall have given the requisite notices by publication and otherwise, and have held public hearings and afforded a full and fair hearing to all property owners generally and to all persons interested in and situated in the affected area, and in the vicinity thereof, and the governing body in the exercise of its legislative discretion, has concluded that the Comprehensive Zoning Ordinance and Exhibit "C" of Ordinance 86-55 of the City of Rockwall should be amended as follows:

NOW, THEREFORE, BE IT ORDAINED by the City Council of the City of Rockwall, Texas:

Section 1. That the Comprehensive Zoning Ordinance and Exhibit "C" of Ordinance No. 86-55 of the City of Rockwall, Texas, as heretofore amended, be and the same are hereby amended so as to approve an amendment to the area requirements of PD-9 Exhibit "C" as follows:

- 8. Minimum requirements for construction materials
  - a. All structural materials for new buildings greater than 5,000 square feet in floor area, or additions of more than 40% of the existing floor area or exceeding 5,000 square feet, shall consist of 100% non-combustible materials.
  - b. All structural materials for new buildings 5,000 square feet or less in floor area, and any additions to existing buildings 40% or less than the existing floor area and 5,000 square feet or less may consist of combustible materials rated a minimum of one-hour fire resistive on all walls, floors and ceilings.

c. <u>Exterior walls</u> - Each exterior wall shall consist of 90% masonry materials as defined in the comprehensive zoning ordinance.

Section 2. That Planned Development District No. 9, shall be used only in the manner and for the purposes authorized by the Comprehensive Zoning Ordinance of the City of Rockwall, as heretofore amended and as amended hereby, provided that the granting of these changes to Planned Development District No. 9 and are subject to the following special conditions:

A. All development of property covered by Planned Development District No. 9, shall be in accordance with the provisions of this ordinance and the finally approved site plan and list of approved uses, and no substantial change in the development shall be permitted except after obtaining approval of the changes and amendments to the Comprehensive Zoning Ordinance.


Section 3. Any person, firm, or corporation violating any of the provisions of this ordinance shall be deemed guilty of a misdemeanor and upon conviction shall be punished by a penalty of fine not to exceed the sum of TWO THOUSAND DOLLARS (\$2,000.00) for each offense and each and every day such offense shall continue shall be deemed to constitute a separate offense.

Section 4. If any section or provision of this ordinance or the application of that section or provision to any person, firm, corporation, situation, or circumstance is for any reason judged invalid, the adjudication shall not affect any other section or provision of this ordinance or the application of any other section or provision to any other person, firm, corporation, situation, or circumstance, nor shall adjudication affect any other section or provision of the Comprehensive Zoning Ordinance No. 83-23 of the City of Rockwall, Texas, and the City Council declares that it would have adopted the valid portions and applications of the ordinance without the invalid parts and to this end the provisions of this ordinance are declared to be severable.

Section 5. That all ordinances of the City of Rockwall in conflict with the provisions of this be and the same are hereby repealed, and all other ordinances of the City of Rockwall not in conflict with the provisions of this ordinance shall remain in full force and effect.

Section 6. That this ordinance shall take effect immediately from and after its passage and the publication of the caption of said ordinance as the law in such cases provides.

DULY PASSED AND APPROVED	this 5th	day of	June
1995.			
		APPROVED:	
	Day	A Baix	
		Mayor	
ATTEST:	George R.	Hatfield	
By: Staney ( Wolf)	<u>.                                    </u>		,
Stacey Robbins, City Secretary			
1st reading 5/15/95 2nd reading 6/5/95		-	



## ORDINANCE NO. 01-43

AN ORDINANCE OF THE CITY OF ROCKWALL, TEXAS, AMENDING THE COMPREHENSIVE ZONING ORDINANCE (ORD. NO. 83-23) OF THE CITY OF ROCKWALL AS HERETOFORE AMENDED AND ORDINANCE NO. 86-55, TO PERMIT A FOUR-PUMP GASOLINE CONVENIENCE STORE AS AN ACCESSORY TO A RETAIL GROCERY FACILITY AS AN APPROVED USE UNDER "PD-9", PLANNED DEVELOPMENT DISTRICT NO. 9; PROVIDING FOR SPECIAL CONDITIONS; PROVIDING FOR A PENALTY OF FINE NOT TO EXCEED THE SUM OF TWO THOUSAND DOLLARS (\$2,000.00) FOR EACH OFFENSE; PROVIDING FOR A SEVERABILITY CLAUSE; PROVIDING FOR A REPEALER CLAUSE; PROVIDING FOR AN EFFECTIVE DATE.

WHEREAS, an amendment to the City of Rockwall Comprehensive Zoning Ordinance has been requested by the Regency Realty Corporation to provide for the general provision and requirements for an amendment to Ordinance No. 86-55 so as to approve the use of a four-pump gasoline convenience store as an accessory to a retail grocery facility on property described on Exhibit A attached hereto and made a part hereof; and

WHEREAS, the Planning and Zoning Commission of the City of Rockwall and the governing body of the City of Rockwall, in compliance with the laws of the State of Texas and the ordinances of the City of Rockwall, have given the requisite notices by publication and otherwise, and have held public hearings and afforded a full and fair hearing to all property owners generally, and to all persons interested in and situated in the affected area and in the vicinity thereof, the governing body in the exercise of its legislative discretion has concluded that the Comprehensive Zoning Ordinance of the City of Rockwall should be amended as follows:

NOW, THEREFORE, BE IT ORDAINED by the City Council of the City of Rockwall, Texas:

**Section 1.** That the Comprehensive Zoning Ordinance, as heretofore amended, be and the same is hereby amended by the approval of an amendment to the planned development to allow a four-pump gasoline convenience store as an accessory to a retail grocery facility in the "PD-9", Planned Development District, on property as described on Exhibit A attached hereto and made a part hereof.

**Section 2.** That the tract of land described on Exhibit "A" shall be used only in the manner and for the purposes provided for in the Comprehensive Zoning Ordinance of the City of Rockwall has herefore amended, as amended herein by granting of this approval shall affect only the property as heretofore described and said property shall be limited to the uses, density, area, setback and other requirements set forth herein.

Section 3. That development on property described on Exhibit "A" shall include the use 2001-12-Z/PD Gasoline sales facility FM 740 and FM 3097

of a four-pump gasoline convenience store as an accessory to a grocery retail facility with the following conditions:

- 1. That the area requirements conform to the PD-9, Planned Development District (Ordinance No. 86-55).
- 2. That the fuel center be limited to four pumps.
- 3. That no free standing pole sign be allowed.
- 4. That no incidental display be allowed, including vending machines.
- 5. That the building materials conform to Exhibit "B".
- **6.** That the fuel center be manned at all times during operating hours. The fuel center shall not operate unmanned.
- 7. Additional road work to be performed on FM 3097 and FM 740 to conform to Exhibit "C". Construction for road work will start within 45 days after the following conditions have been met:
  - a. Filing of the plat.
  - b. Relocation of utilities by the local provider.
  - c. Approval of construction drawings by TXDOT and other governmental authorities.
  - d. Issuance of TXDOT permit for construction of the roadwork.

**Section 4.** Any person, firm, or corporation violating any of the provisions of this ordinance shall be deemed guilty of a misdemeanor and upon conviction shall be punished by a penalty of fine not to exceed the sum of TWO THOUSAND DOLLARS (\$2,000.00) for each offence and each and every day such offense shall continue shall be deemed to constitute a separate offense.

**Section 5.** If any section paragraph, or provision of this ordinance or the application of that section, paragraph, or provision to any person, firm, corporation or situation is for any reason judged invalid, the adjudication shall not affect any other section, paragraph, or provision of this ordinance or the application of any other section, paragraph or provision to any other person, firm, corporation or situation, nor shall adjudication affect any other section, paragraph, or provision of the Comprehensive Zoning Ordinance No. 83-23 of the City of Rockwall, Texas, and the City Council declares that it would have adopted the valid portions and applications of the ordinance without the invalid parts and to this end the provisions for this ordinance are declared to be severable.

**Section 6.** That this ordinance shall take effect immediately from and after its passage and the publication of the caption of said ordinance as the law in such cases provides.

DULY PASSED AND APPROVED this 17th day of September, 2001.

APPROYED

Terry Raulston, Mayor Pro Tem

ATTEST, Cheryl Austin
City Secretary

1st Reading 9/4/01

2nd Reading \_\_\_\_\_<sup>9/17/01</sup>



### EXHIBIT "A"

### ZONING EXHIBIT 0.861ACRE TRACT ROCKWALL, TEXAS

Being a 0.861 acre tract situated in the City of Rockwall, Rockwall County, Texas, being out of the E. Teal Survey, Abstract No. 207, said tract being more particularly described as follows:

COMMENCING at a ½-inch iron road found for corner of the southwest line of said F.M. Road No. 3097, a 100 foot right-of-way at this point, said point being at the southeasterly corner of a 7.5 foot strip of land dedicated for widening of said F.M. Road No. 3097 as shown by plat of Lot 1, Block A, of Mr. M. Addition, an addition of the City of Rockwall, according to the map thereof dated October 9, 1987 and recorded in Cabinet C, Page 24, of the Plat Records of Rockwall County, Texas;

THENCE along the southwest line of said F.M. Road 3097 the following:

South 45°37'17" East, a distance of 374.66 feet to a point found for corner, same point being the *POINT OF BEGINNING*;

South 45°37'17" East, a distance of 268.00 feet to a point found for corner;

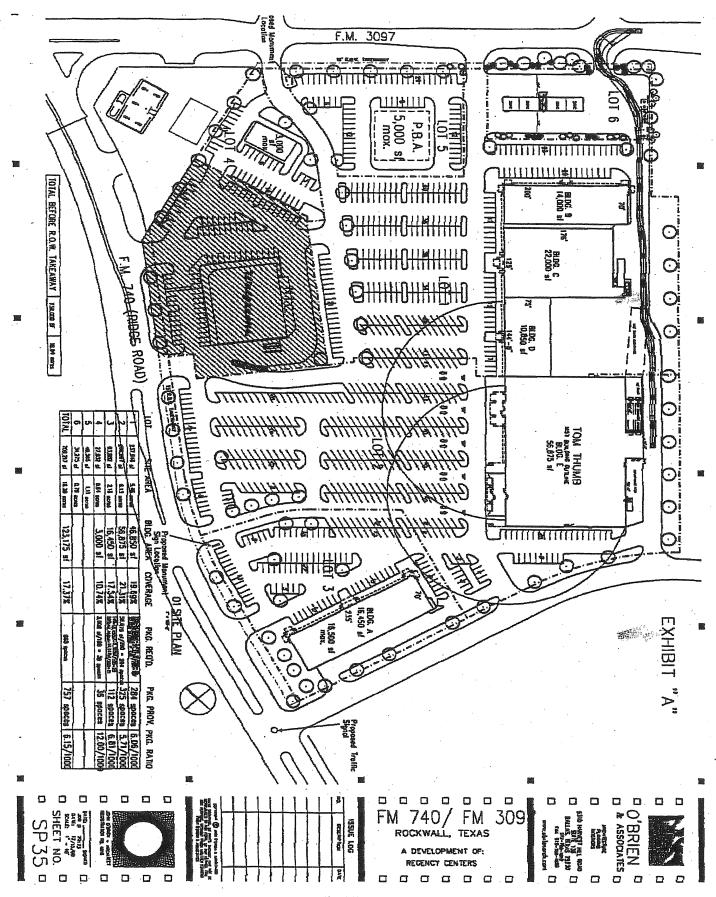
THENCE South 44°22'43" West, a distance of 140.00 feet to a point found for corner;

THENCE North 45°37'17" West, a distance of 268.00 feet to a point found for corner;

THENCE North 44°22'43" East, a distance of 140.00 feet to the **POINT OF BEGINNING**:

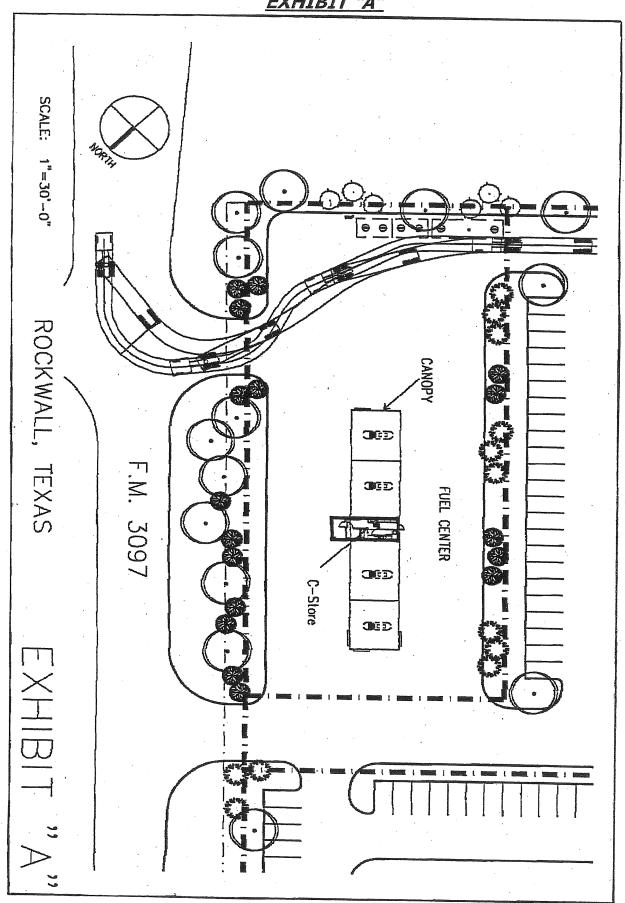
CONTAINING a computed are of 37,520 square feet or 0.861 acres of land.

## EXHIBIT "A"



01-12- PD-9 — Amendment to allow gas station (2 of 3)

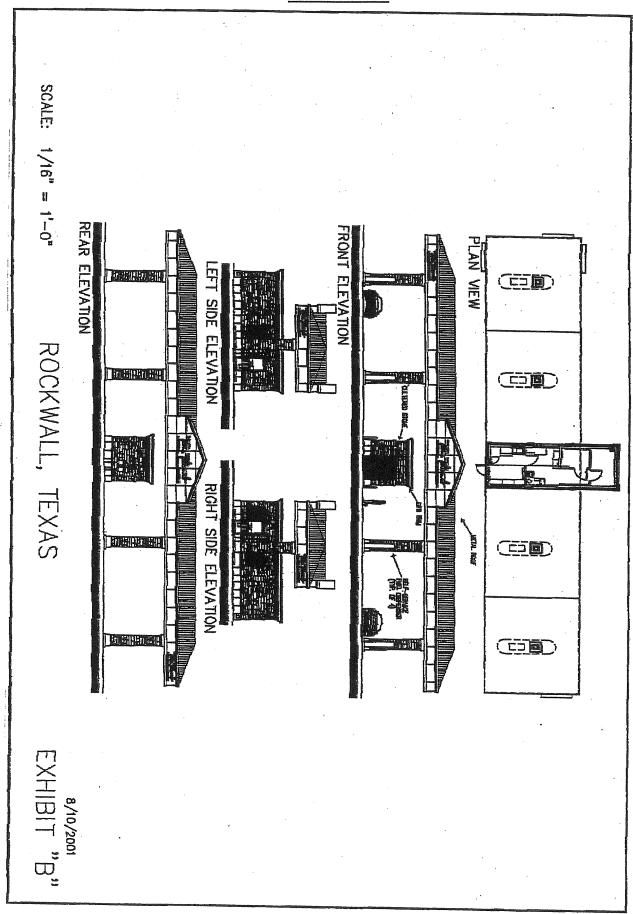
EXHIBIT "A"



01-12- PD-9 - Amendment to allow gas station

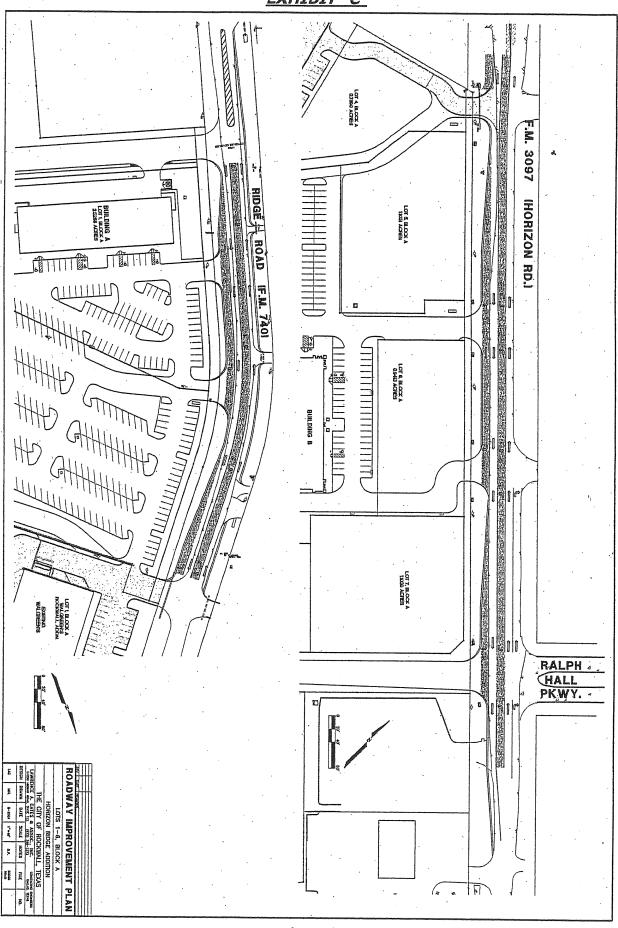
(3 of 3)

EXHIBIT "A"



01-12- PD-9 - Amendment to allow gas station

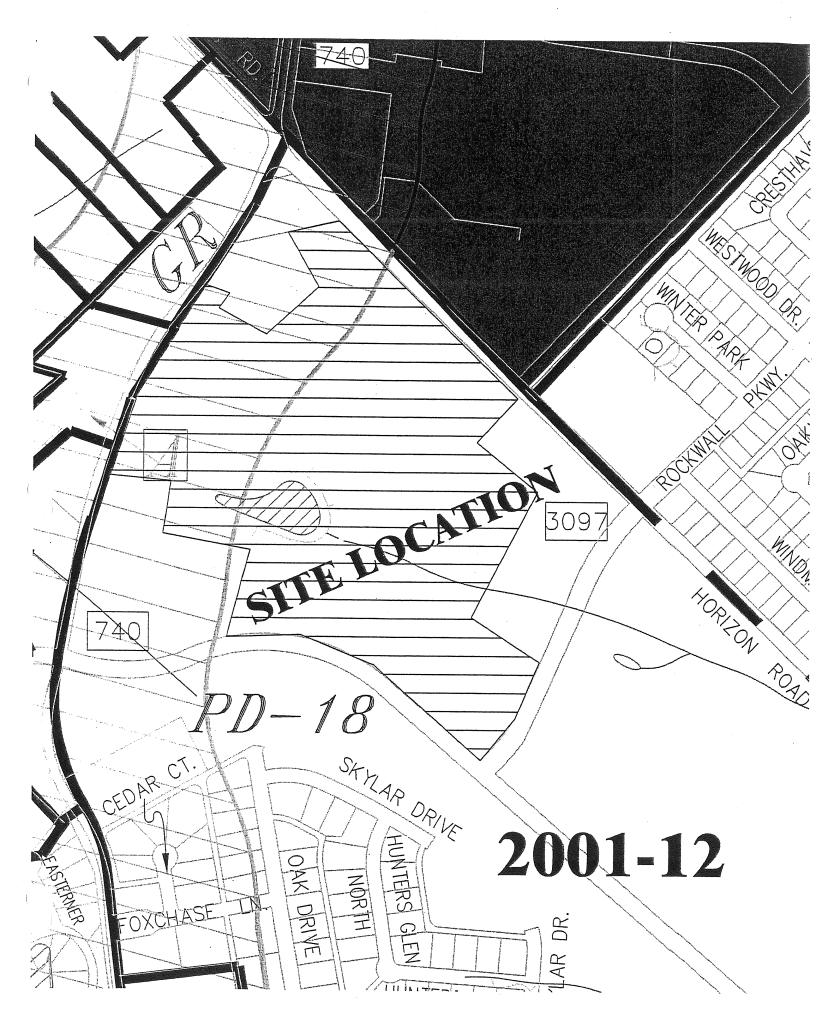
## EXHIBIT "C"



01-12- PD-9 — Amendment to allow gas station

(1 of 1)

EXHIBIT "C"



#### CITY OF ROCKWALL

#### **ORDINANCE NO. <u>04-02</u>**

AN ORDINANCE OF THE CITY COUNCIL OF THE CITY OF ROCKWALL, TEXAS, AMENDING THE COMPREHENSIVE ZONING ORDINANCE OF THE CITY OF ROCKWALL, AS PREVIOUSLY AMENDED, SO AS TO APPROVE A CHANGE IN ZONING FROM "A", AGRICULTURAL TO "PD-9", PLANNED DEVELOPMENT NO. 9 DISTRICT, FOR A 36.5427-ACRE TRACT BEING A PORTION OF THE RAINBOW LAKE ESTATES ADDITION AND ALL OF TRACTS 4-1 AND 4-3, ABSTRACT 207, AND MORE FULLY DESCRIBED HEREIN AS EXHIBIT "A"; PROVIDING FOR SPECIAL CONDITIONS; PROVIDING FOR A PENALTY OF FINE NOT TO EXCEED THE SUM OF TWO THOUSAND DOLLARS (\$2,000.00) FOR EACH OFFENSE; PROVIDING FOR A SEVERABILITY CLAUSE; PROVIDING FOR A REPEALER CLAUSE; PROVIDING FOR AN EFFECTIVE DATE.

WHEREAS, the Planning and Zoning Commission of the City of Rockwall and the governing body of the City of Rockwall in compliance with the laws of the State of Texas and the ordinances of the City of Rockwall have given the requisite notices by publication and otherwise, and have held public hearings and afforded a full and fair hearing to all property owners generally and to all persons interested in and situated in the affected area, and in the vicinity thereof, and the governing body in the exercise of its legislative discretion, has concluded that the Comprehensive Zoning Ordinance of the City of Rockwall should be amended as follows:

## NOW, THEREFORE, BE IT ORDAINED BY THE CITY COUNCIL OF THE CITY OF ROCKWALL, TEXAS:

**Section 1.** That the Comprehensive Zoning Ordinance of the City of Rockwall, Texas, as heretofore amended, be and the same are hereby amended by amending the zoning map of the City of Rockwall so as to change the zoning for a tract of land containing 36.5427-acres being a portion of the Rainbow Lake Estates Addition and Tracts 4-1 and 4-3 of the E. Teal Survey, Abstract 207, and more fully described herein as Exhibit "A", City of Rockwall, Rockwall County, Texas, from "A", Agricultural District to "PD-9", Planned Development No. 9 District, and;

**Section 2.** That the property described herein shall be used only in the manner and for the purposes provided for in §2.3 – (SF-10) SINGLE FAMILY RESIDENTIAL DISTRICT of the Comprehensive Zoning Ordinance of the City of Rockwall as heretofore amended, as amended herein by granting of this zoning change, and as may be amended in the future, and the following conditions shall apply:

1. Development of vacant land south of Foxchase Phase 6 and Rainbow Lake Estates shall include a 5-ft landscape buffer and screening element along the Tubbs Road extension and White Road.

**Section 3.** That the official zoning map of the City be corrected to reflect the changes in zoning described herein.

**Section 4.** Any person, firm, or corporation violating any of the provisions of this ordinance shall be deemed guilty of a misdemeanor and upon conviction shall be punished by a penalty of fine not to exceed the sum of TWO THOUSAND DOLLARS (\$2,000.00) for each offence and each and every day such offense shall continue shall be deemed to constitute a separate offense.

**Section 5.** If any section, paragraph, or provision of this ordinance or the application of that section, paragraph, or provision to any person, firm, corporation or situation is for any reason judged invalid, the adjudication shall not affect any other section, paragraph, or provision of this ordinance or the application of any other section, paragraph or provision to any other person, firm, corporation or situation, nor shall adjudication affect any other section, paragraph, or provision of the Subdivision Regulations of the City of Rockwall, Texas, and the City Council declares that it would have adopted the valid portions and applications of the ordinance without the invalid parts and to this end the provisions for this ordinance are declared to be severable.

**Section 6.** That all ordinances of the City of Rockwall in conflict with the provisions of this be and the same are hereby repealed, and all other ordinances of the City of Rockwall not in conflict with the provisions of this ordinance shall remain in full force and effect.

**Section 7.** That this ordinance shall take effect immediately from and after its passage and the publication of the caption of said ordinance as the law in such cases provides.

PASSE	AND	APPROVE	BY THE	CITY CO	UNCIL OF	THE	CITY OF	ROCKWALL	,
 					<b>167</b>				

TEXAS, this 5<sup>th</sup> day of January, 2004.

ATTEST:

Dorothy Brooks, City Secretary

APPROVED AS TO FORM:

Pete Eckert, City Attorney

1<sup>st</sup> Reading: December 15, 2003

2<sup>nd</sup> Reading: January 5, 2004

ATTION ROCKWA!

Tolling Samuel Control of the Contro

ones, Mayor

# Exhibit "A" Legal Description

## STATE OF TEXAS COUNTY OF ROCKWALL

Being a tract of land situated in the E. Teal Survey, Abstract No. 207, Rockwall County, Texas, including a part of an addition known as Rainbow Lake Estates recorded in Cabinet D, Slide 344; a part of Tract 7, as described in Deed recorded in Volume 184, Page 490, Deed Records, Rockwall County, Texas; and a 1.8652 acre tract described in Deed to Whittle Development, recorded in Volume 269, Page 45; and being more particularly described by metes and bounds as follows:

BEGINNING at a point in the center of Rainbow Road, a County road, at a corner of the City Limits of the City of Rockwall and at the North corner of said Tract 7;

THENCE, With the meanders of Brockway Branch a tributary of Buffalo Creek), the East lines of said Tract 7, and said City Limits line as follows:

South 00°06' 21" East a distance of 183.00 feet;

South 71°36' 01" East a distance of 122.00 feet;

South 03°08' 59" West a distance of 195.00 feet;

South 44°36' 01" East a distance of 146.00 feet;

South 73°23' 59" West a distance of 211.00 feet;

South 20°51' 01" East a distance of 103.00 feet:

South 77°06' 01" East a distance of 250.00 feet;

South 9°06' 01" East a distance of 118.00 feet;

South 41°23' 59" West a distance of 180.00 feet;

South 48°36' 01" East a distance of 92.00 feet;

South 04°53' 59" West a distance of 43.00 feet;

South 88°08' 59" West a distance of 126.00 feet;

South 08°21' 01" East a distance of 218.00 feet; and

South 71°08' 59" West a distance of 87.98 feet to the North corner of a tract of land conveyed to Thomas W. Jones et al by Deed recorded in Volume 166, Page 410, Deed Records, Rockwall County, Texas;

THENCE, Along the Northeast lines of said Jones Tract and continuing along said City Limits Line as follows:

South 01°25' 42" East a distance of 107.53 feet;

South 54°55' 42" East a distance of 106.99 feet; and

South 24°55′ 42" East a distance of 100.58 feet to a point on the common City Limits line of the City of Rockwall and the City of Heath;

THENCE, South 89°25' 57" West a distance of 634.45 feet along said Heath City Limit line to a point in a dry wash and on the Southerly lines of said Tract 7;

THENCE, In a Westerly direction with the meanders of said dry wash and the Southerly lines of said Tract 7 as follows:

South 45°15' 18" West a distance of 22.28 feet;

North 83°12' 42" West a distance of 43.70 feet; and

North 50°58' 42" West a distance of 15.58 feet to a point on the previously mentioned Heath City Limits line;

THENCE, South 89°25' 57" West a distance of 92.46 feet, leaving said dry wash and said Southerly lines of Tract 7, along said Heath City Limits line to a point in said dry wash and said southerly lines;

Z2003-014: Rainbow Lake Estates\_(A) to (PD-9)

## Exhibit "A" Legal Description

- THENCE, With the meanders of said dry wash and the Southerly lines of said Tract 7 as follows: South 67°46' 18" West a distance of 99.50 feet; and North 65°47' 42" West a distance of 87.65 feet to a point on said Heath City Limits line;
- THENCE, South 89°25' 57" West a distance of 63.51 feet, leaving said dry wash and said Southerly lines of Tract 7, along said Heath City Limit line to a point in said dry wash and said Southerly Lines;
- THENCE, With the meanders of said dry wash and the Southerly lines of said Tract 7 as follows: South 10°03' 18" West a distance of 12.88 feet; and North 82°54' 42" West a distance of 94.99 feet to a point on said Heath City Limits Line;
- THENCE, South 89°25' 57" West a distance of 325.59 feet, leaving said dry wash and said Southerly lines of Tract 7, along said Heath City Limit line to a point on the projected line of the original West line of White Road;
- THENCE, South 00°22' 56" East a distance of 353.97 feet along said projected line of the original White Road to a point at the Eastward projection of the South right-of-way line of White Road;
- THENCE, North 89°33' 15" West a distance of 583.26 feet along the south right-of-way line of White Road, to a point being a projection of the west line of said Whittle Development tract;
- THENCE, North 00°02' 30" West a distance of 343.69 feet to a point being the southwest corner of an addition known as Foxchase Phase Six recorded in Cabinet D, Slides 335-336;
- THENCE, North 89°25' 57" East a distance of 525.72 feet to a point within the right-of-way of Tubbs Road, also being a point on the existing Rockwall City Limits line and within the original Rainbow Road;
- THENCE, North 31°41' 03" East a distance of 955.02 feet, along Rockwall City Limits line within the said Rainbow Lake Estates Addition to a point for a corner;
- THENCE, North 45°08' 44" East a distance of 1131.97 feet continuing with said Rockwall City Limits line to the Point of Beginning and containing approximately 36.5427 acres (1,591,800.58 sf) of land.

#### CITY OF ROCKWALL

#### ORDINANCE NO. 11-31

AN ORDINANCE OF THE CITY COUNCIL OF THE CITY OF ROCKWALL, TEXAS, AMENDING THE UNIFIED DEVELOPMENT CODE OF THE CITY OF ROCKWALL, TEXAS, AS PREVIOUSLY AMENDED, SO AS TO AMEND (PD-9) PLANNED DEVELOPMENT NO. 9 DISTRICT, SPECIFICALLY TO ALLOW FOR A PROPOSED FUEL CENTER IN CONJUNCTION WITH THE EXISTING KROGER STORE LOCATED ON LOT 18, BLOCK A, HORIZON RIDGE ADDITION, BEING 7.1779-ACRES AND LOCATED AT 2935 RIDGE ROAD, AND MORE SPECIFICALLY SHOWN IN EXHIBIT "A"; PROVIDING FOR SPECIAL CONDITIONS; PROVIDING FOR A PENALTY OF FINE NOT TO EXCEED THE SUM OF TWO THOUSAND DOLLARS (\$2,000.00) FOR EACH OFFENSE; PROVIDING FOR A SEVERABILITY CLAUSE; PROVIDING FOR A REPEALER CLAUSE; PROVIDING FOR AN EFFECTIVE DATE.

WHEREAS, an amendment to (PD-9) Planned Development No. 9 District has been requested by Christina Konrad of Kroger Texas LP, specifically to allow for a proposed fuel center in conjunction with the existing Kroger store located on Lot 18, Block A, Horizon Ridge Addition, being 7.1779-acres and located at 2935 Ridge Road, City and County of Rockwall, Texas, and more specifically shown in Exhibit "A"; and

WHEREAS, the Planning and Zoning Commission of the City of Rockwall and the governing body of the City of Rockwall, in compliance with the laws of the State of Texas and the ordinances of the City of Rockwall, have given the requisite notices by publication and otherwise, and have held public hearings and afforded a full and fair hearing to all property owners generally, and to all persons interested in and situated in the affected area and in the vicinity thereof, the governing body in the exercise of its legislative discretion has concluded that the Unified Development Code of the City of Rockwall should be amended as follows:

## NOW, THEREFORE, BE IT ORDAINED BY THE CITY COUNCIL OF THE CITY OF ROCKWALL, TEXAS:

- **Section 1.** That the Unified Development Code of the City of Rockwall, as heretofore amended, be and the same is hereby amended by approval of an amendment to (PD-9) Planned Development No. 9 District to allow for a proposed fuel center in conjunction with the existing Kroger store located on Lot 18, Block A, Horizon Ridge Addition, being 7.1779-acres and located at 2935 Ridge Road, City and County of Rockwall, Texas, and more specifically shown in Exhibit "A"; and
- **Section 2.** That the tract of land described in the attached Exhibit "A" shall be used only in the manner and for the purposes provided for in the Unified Development Code (Ord. No. 04-38) of the City of Rockwall and to the conditions set forth in (PD-9) Planned Development No. 9 District, as heretofore amended, and as amended herein by granting of this approval, and shall be subject to the following conditions:
  - 1. The development shall strictly adhere to the approved concept plan (Exhibit A), landscape plan (Exhibit B) and building elevations (Exhibit C).
  - 2. The construction of the "Right-in/Right-out" raised median as shown on concept plan (Exhibit A) shall commence within twelve (12) months of the issuance of building permit for the fuel center.

- 3. No outside display of merchandise shall be permitted within or around the proposed fuel center, except for the ice machine as shown on the concept plan and elevations, which shall be painted to match the exterior materials of the adjacent kiosk. However, the grocery store shall continue to display merchandise as permitted under the City's "incidental display" requirements of the Unified Development Code.
- 4. No seasonal sales of merchandise or other special event (e.g. Christmas tree sales, Valentine's Day tent sale) that would result in a further reduction of the required parking spaces shall be allowed on the property, unless specifically permitted on a case-by-case basis by the City Council.

**Section 3.** That the official zoning map of the City be corrected to reflect the changes in zoning described herein.

**Section 4.** That all ordinances of the City of Rockwall in conflict with the provisions of this ordinance be, and the same are hereby repealed to the extent of that conflict.

**Section 5.** Any person, firm, or corporation violating any of the provisions of this ordinance shall be deemed guilty of a misdemeanor and upon conviction shall be punished by a penalty of fine not to exceed the sum of TWO THOUSAND DOLLARS (\$2,000.00) for each offence and each and every day such offense shall continue shall be deemed to constitute a separate offense.

**Section 6.** If any section, paragraph, or provision of this ordinance or the application of that section, paragraph, or provision to any person, firm, corporation or situation is for any reason judged invalid, the adjudication shall not affect any other section, paragraph, or provision of this ordinance or the application of any other section, paragraph or provision to any other person, firm, corporation or situation, nor shall adjudication affect any other section, paragraph, or provision of the Unified Development Code No. 04-38 of the City of Rockwall, Texas, and the City Council declares that it would have adopted the valid portions and applications of the ordinance without the invalid parts and to this end the provisions for this ordinance are declared to be severable.

**Section 7.** That this ordinance shall take effect immediately from and after its passage and the publication of the caption of said ordinance as the law in such cases provides.

PASSED AND APPROVED BY THE CITY COUNCIL OF THE CITY OF ROCKWALL, TEXAS, this 5<sup>th</sup> day of July, 2011.

David Sweet, Mayor

MINIMINA

Management of the second of th

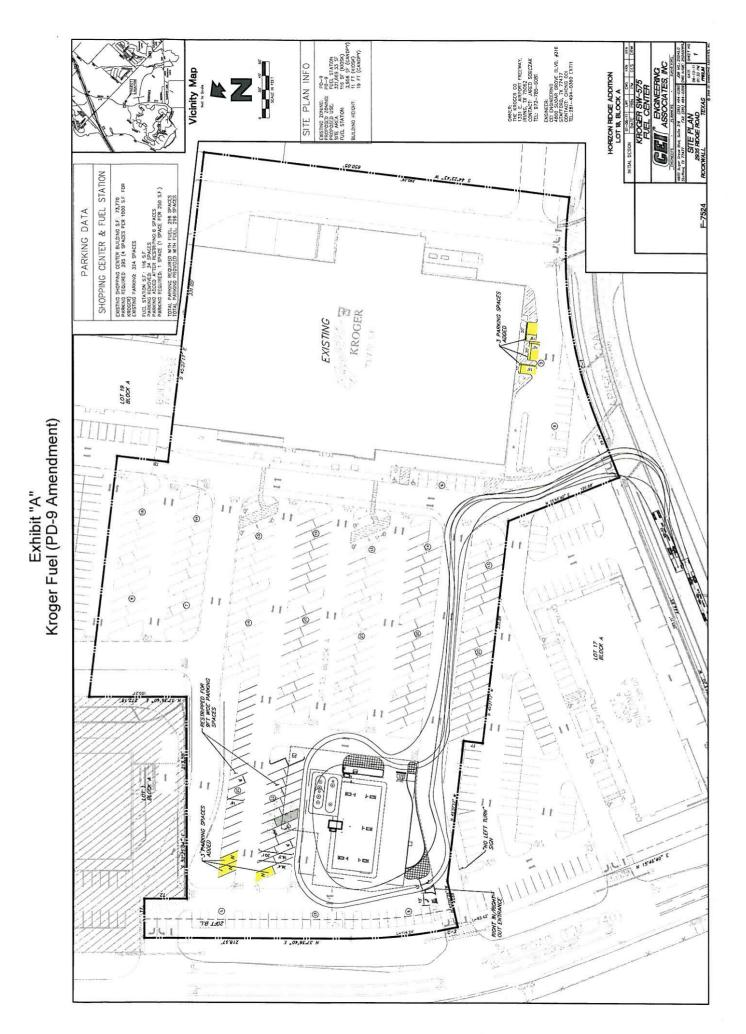
ATTEST:

Kristy Ashberry, City Secretary

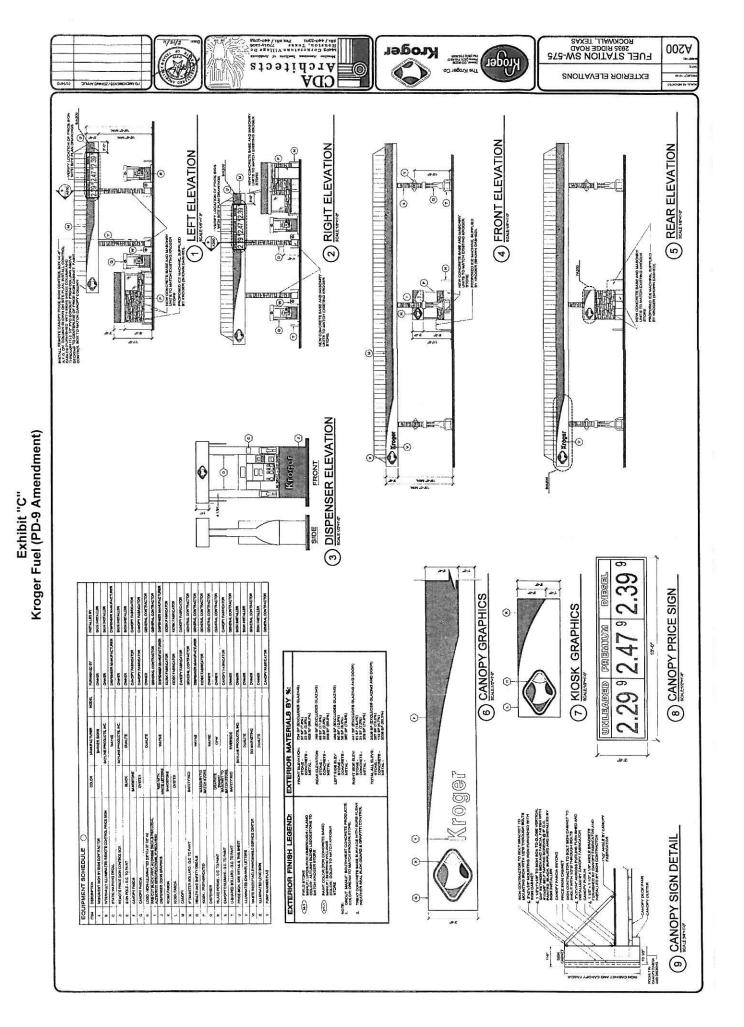
APPROYED AS TO FORM:

Pete Eckert, City Attorney

1st Reading: <u>06-20-11</u> 2nd Reading: <u>07-05-11</u>



HORIZON RIDGE ADDITION ROOT SZE RELAINES 248 F CA, Part at Brown 248 F CA, Raat at Brown Vicinity Map LOT 18, BLOCK A STAN SE LEGEND A MATCHING CONTROL OF THE STATE 0 INCH CALIPE ENGNEERS CD ENGNEERS 400 SUGAR GROVE BLVD 4316 STAFFORD, TX TXTA CNTACT: GIGHS DOI TEL 281-494-0340 EXT11 OWNER. THE KROSER CO. 1,331 E. AIRPORT REEWAY, IRANG, TX 75052 CONTACT. JARED SOBCZAK TEL: 972-785-6081 STATUS PLAN TREE PLANTING EXISTING TREES WITHIN AREA OF DISTURBANCE BALD CPRESS/Toxodium distibuum BALD CPRESS/Toxodium distibuum BALD CPRESS/Toxodium distibuum BALD CPRESS/Toxodium distibuum BALD CYPRESS/Taxodium distichum NOTE. PROPOSED TREES TO BE PLANTED AT LEAST 55T AWAY FROM WATER, SEWER AND STORM SEWER LINES, SPECIE Exhibit "B" Kroger Fuel (PD-9 Amendment) N 45'37'17" 11 11 11 N 37.36'40" E 272.18' 11 00 00000 11 |- |=| 11 0 1-1 III · 1.



Page 150 of 492

#### CITY OF ROCKWALL

#### ORDINANCE NO. <u>13-43</u>

AN ORDINANCE OF THE CITY COUNCIL OF THE CITY OF ROCKWALL, TEXAS, AMENDING THE UNIFIED DEVELOPMENT CODE (ORD. 04-38) OF THE CITY OF ROCKWALL, TEXAS, AS PREVIOUSLY AMENDED, SO AS TO AMEND (PD-9) PLANNED DEVELOPMENT NO. 9 DISTRICT AND ORDINANCE 86-55, SO AS TO AMEND THE RESIDENTIAL STANDARDS AND CHANGE THE ZONING FROM (SF-22.5) SINGLE FAMILY RESIDENTIAL DISTRICT TO (SF-12.5) SINGLE FAMILY RESIDENTIAL DISTRICT FOR A 4.96-ACRE PORTION OF (PD-9) PLANNED DEVELOPMENT DISTRICT NO. 9, AND BEING IDENTIFIED AS TRACTS 4-13 & 4-14, EDWARD TEAL SURVEY, ABSTRACT 207 AND LOCATED EAST OF THE INTERSECTION OF RIDGE ROAD AND SHADY DALE LANE, AND MORE SPECIFICALLY SHOWN AS EXHIBIT "B" (BOUNDARY SURVEY); PROVIDING FOR SPECIAL CONDITIONS; PROVIDING FOR A PENALTY OF FINE NOT TO EXCEED THE SUM OF TWO THOUSAND DOLLARS (\$2,000.00) FOR EACH OFFENSE; PROVIDING FOR A SEVERABILITY CLAUSE; PROVIDING FOR A REPEALER CLAUSE; PROVIDING FOR AN EFFECTIVE DATE.

WHEREAS, an amendment to (PD-9) Planned Development No. 9 District has been requested by John P. Allender of Architexas and on behalf of Greener City Group, Inc., to amend the residential standards and change the zoning from (SF-22.5) Single Family Residential District to (SF-12.5) Single Family Residential District for a 4.96-acre portion of (PD-9) Planned Development District No. 9, and being identified as tracts 4-13 &4-14 of the Edward Teal Survey, Abstract 207 and located east of the intersection of Ridge Road and Shady Dale Lane, City and County of Rockwall, Texas, and more specifically shown in Exhibit "B" (Boundary Survey) of this ordinance, which hereinafter shall be referred to as the Subject Property and incorporated by reference herein; and;

WHEREAS, the Planning and Zoning Commission of the City of Rockwall and the governing body of the City of Rockwall, in compliance with the laws of the State of Texas and the ordinances of the City of Rockwall, have given the requisite notices by publication and otherwise, and have held public hearings and afforded a full and fair hearing to all property owners generally, and to all persons interested in and situated in the affected area and in the vicinity thereof, the governing body in the exercise of its legislative discretion has concluded that the Unified Development Code of the City of Rockwall should be amended as follows:

## NOW, THEREFORE, BE IT ORDAINED BY THE CITY COUNCIL OF THE CITY OF ROCKWALL, TEXAS:

- **Section 1.** That the Unified Development Code of the City of Rockwall, as heretofore amended, be and the same is hereby amended by approval of an amendment to (PD-9) Planned Development No. 9 District so as to change the zoning from a (SF-22.5) Single Family Residential District to a (SF-12.5) Single Family Residential District for the *Subject Property*; and:
- **Section 2.** That the *Subject Property* shall be used only in the manner and for the purposes provided for in the Unified Development Code (Ord. No. 04-38) of the City of Rockwall and to the (SF-12.5) Single Family Residential District standards set forth in (PD-9) Planned

Development No. 9 District, as heretofore amended, and as amended herein by granting of this zoning change, and as may be amended in the future, and;

- That the development shall strictly adhere to the standards as established in the (SF-12.5) Single Family Residential District referred to as the P.D. 9 – Shady Dale Lane Development Area Requirements attached hereto as Exhibit "A".
- **Section 3.** That the official zoning map of the City be corrected to reflect the changes in zoning described herein.
- **Section 4.** That all ordinances of the City of Rockwall in conflict with the provisions of this ordinance be, and the same are hereby repealed to the extent of that conflict.
- **Section 5.** That any person, firm, or corporation violating any of the provisions of this ordinance shall be deemed guilty of a misdemeanor and upon conviction shall be punished by a penalty of fine not to exceed the sum of TWO THOUSAND DOLLARS (\$2,000.00) for each offence and each and every day such offense shall continue shall be deemed to constitute a separate offense.
- **Section 6.** That if any section, paragraph, or provision of this ordinance or the application of that section, paragraph, or provision to any person, firm, corporation or situation is for any reason judged invalid, the adjudication shall not affect any other section, paragraph, or provision of this ordinance or the application of any other section, paragraph or provision to any other person, firm, corporation or situation, nor shall adjudication affect any other section, paragraph, or provision of the Unified Development Code No. 04-38 of the City of Rockwall, Texas, and the City Council declares that it would have adopted the valid portions and applications of the ordinance without the invalid parts and to this end the provisions for this ordinance are declared to be severable.

**Section 7.** That this ordinance shall take effect immediately from and after its passage and the publication of the caption of said ordinance as the law in such cases provides.

PASSED AND APPROVED BY THE	CITY	COUNCIL	OF T	HE CITY	OF ROCKW	ALL
TEXAS, this <u>4th</u> day of <u>November, 2013</u> .		/1 /	//	//		

David Sweet, Mayor

De De Manuelle Manuel

ATTEST:

Kristy Ashberry, City Secretary

APPROVED AS TO FORM:

Frank Garza, City Attorney

1st Reading: October 21, 2013

2nd Reading: November 4, 2013

Ord. 13-43\_Z2013-026 - Shady Dale Lane - PD-9 Amendment

(Page 2 of 4)

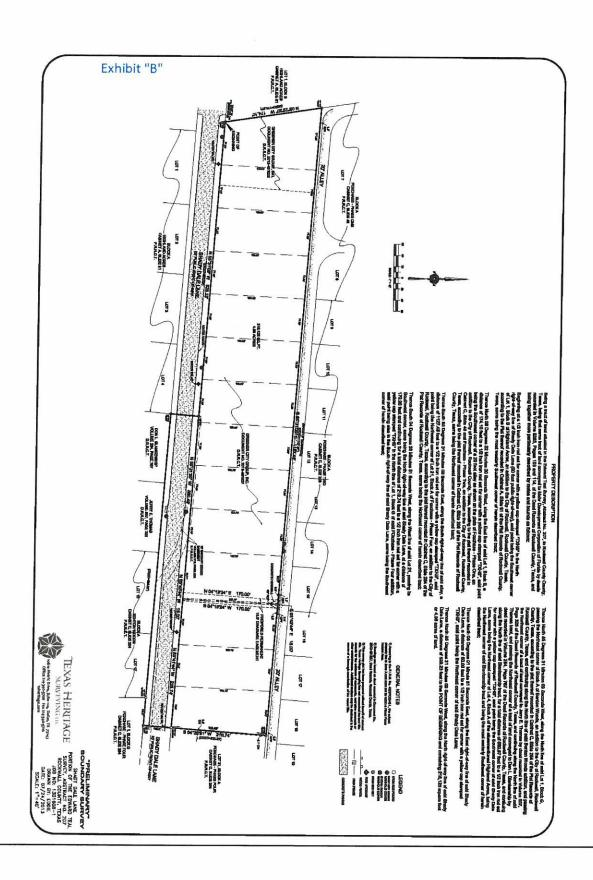
#### EXHIBIT "A"

#### P.D. 9 – SHADY DALE LANE DEVELOPMENT AREA REQUIREMENTS

Product:

(S.F. – 12.5) Single Family Residential District Minimum 12,500 Square Feet.

- 1. Minimum lot area 12,500 square feet
- 2. Maximum number of single family detached units per lot 1 each
- 3. Minimum square footage per dwelling unit 2,000 square feet
- 4. Minimum lot frontage on public street 75 feet
- 5. Minimum lot depth 160 feet
- 6. Minimum depth of front setback 20 feet
- 7. Minimum depth of rear setback 10 feet
- 8. Minimum width of side setback
  - a) Internal lot 6 feet
  - b) Side yard abutting street 15 feet
  - c) Abutting an arterial 20 feet
- 9. Minimum distance between separate buildings on the parcel of land or lot 10 feet
- 10. Minimum length of driveway pavement from the public right-of-way for rear and side yard 18 feet
- 11. Maximum building coverage as percent of lot area 35 percent
- 12. Maximum height of structures 36 feet
- 13. Minimum number of off-street parking spaces (excluding garage) 2 each



#### CITY OF ROCKWALL

#### ORDINANCE NO. 25-XX

AN ORDINANCE OF THE CITY COUNCIL OF THE CITY OF ROCKWALL, TEXAS, AMENDING PLANNED DEVELOPMENT DISTRICT 9 (PD-9) AND THE UNIFIED DEVELOPMENT CODE [ORDINANCE NO. 20-02] OF THE CITY OF ROCKWALL, AS HERETOFORE AMENDED, SO AS TO CONSOLIDATE THE REGULATING ORDINANCES OF THE PLANNED DEVELOPMENT DISTRICT, BEING A 307.57-ACRE TRACT OF LAND SITUATED WITHIN THE E TEAL SURVEY, ABSTRACT NO. 207, CITY OF ROCKWALL, ROCKWALL COUNTY, TEXAS AND MORE FULLY DESCRIBED HEREIN BY EXHIBIT 'A' AND DEPICTED HEREIN BY EXHIBIT 'B': PROVIDING FOR SPECIAL CONDITIONS: PROVIDING FOR A PENALTY OF FINE NOT TO EXCEED THE SUM OF TWO THOUSAND DOLLARS (\$2,000.00) FOR EACH PROVIDING FOR A SEVERABILITY CLAUSE: PROVIDING FOR A REPEALER CLAUSE; PROVIDING FOR AN EFFECTIVE DATE.

**WHEREAS**, the City of Rockwall has initiated an amendment to the Planned Development District 9 (PD-9) for the purpose of consolidating the regulating ordinances [*Ordinance No.'s* 73-49, 86-55, 87-30, 88-13, 88-20, 95-17, 01-43, 04-02, 11-31, & 13-43].

**WHEREAS**, Planned Development District 9 (PD-9) is a 307.57-acre tract of land situated within the E. Teal Survey, Abstract No. 207, City of Rockwall, Rockwall County, Texas and which is more fully described in *Exhibit 'A'* of this ordinance, which hereinafter shall be referred to as the *Subject Property* and incorporated by reference herein; and

WHEREAS, the Planning and Zoning Commission of the City of Rockwall and the governing body of the City of Rockwall in compliance with the laws of the State of Texas and the ordinances of the City of Rockwall have given the requisite notices by publication and otherwise, and have held public hearings and afforded a full and fair hearing to all property owners generally and to all persons interested in and situated in the affected area, and in the vicinity thereof, and the governing body in the exercise of its legislative discretion, has concluded that Planned Development District 9 (PD-9) [Ordinance No.'s 73-49, 86-55, 87-30, 88-13, 88-20, 95-17, 01-43, 04-02, 11-31, & 13-43] and the Unified Development Code [Ordinance No. 20-02] should be amended as follows:

NOW, THEREFORE, BE IT ORDAINED BY THE CITY COUNCIL OF THE CITY OF ROCKWALL, TEXAS:

**SECTION 1.** That the approval of this ordinance shall supersede all requirements stipulated in *Ordinance No.'s* 73-49, 86-55, 87-30, 88-13, 88-20, 95-17, 01-43, 04-02, 11-31, & 13-43;

**SECTION 2.** That the *Subject Property* shall be used only in the manner and for the purposes authorized by this Planned Development District Ordinance and the Unified Development Code [*Ordinance No. 20-02*] of the City of Rockwall as heretofore amended, as amended herein by granting this zoning change, and as maybe amended in the future;

**SECTION 3.** That development of the *Subject Property* shall generally be in accordance with the *Concept Plan*, depicted in *Exhibit 'C'* of this ordinance, attached hereto and incorporated herein by reference as *Exhibit 'C'*, which is deemed hereby to be a condition of approval of the

amended zoning classification for the Subject Property;

**SECTION 4.** That development of the *Subject Property* shall generally be in accordance with the *Density and Development Standards*, outlined in *Exhibit 'D'* of this ordinance, attached hereto and incorporated herein by reference as *Exhibit 'D'*, which is deemed hereby to be a condition of approval of the amended zoning classification for the *Subject Property*;

**SECTION 5.** The Homeowner's Association (HOA) shall be responsible for the maintenance of all common areas, screening walls and features, landscape areas, deed restriction enforcement, and all other functions required to maintain the quality of the development.

**SECTION 6.** That any person, firm, or corporation violating any of the provisions of this ordinance shall be deemed guilty of a misdemeanor and upon conviction shall be punished by a penalty of fine not to exceed the sum of *Two Thousand Dollars* (\$2,000.00) for each offense and each and every day such offense shall continue shall be deemed to constitute a separate offense;

**SECTION 7.** That if any section, paragraph, or provision of this ordinance or the application of that section, paragraph, or provision to any person, firm, corporation or situation is for any reason judged invalid, the adjudication shall not affect any other section, paragraph, or provision of this ordinance or the application of any other section, paragraph or provision to any other person, firm, corporation or situation, nor shall adjudication affect any other section, paragraph, or provision of the Unified Development Code, and the City Council declares that it would have adopted the valid portions and applications of the ordinance without the invalid parts and to this end the provisions for this ordinance are declared to be severable;

**SECTION 8.** The standards in this ordinance shall control in the event of a conflict between this ordinance and any provision of the Unified Development Code or any provision of the City Code, ordinance, resolution, rule, regulation, or procedure that provides a specific standard that is different from and inconsistent with this ordinance. References to zoning district regulations or other standards in the Unified Development Code (including references to the *Unified Development Code*), and references to overlay districts, in this ordinance or any of the Exhibits hereto are those in effect on the date this ordinance was passed and approved by the City Council of the City of Rockwall, Texas;

**SECTION 9.** That this ordinance shall take effect immediately from and after its passage;

PASSED AND APPROVED BY THE CITY COUNCIL OF THE CITY OF ROCKWALL, TEXAS, THIS THE 6<sup>TH</sup> DAY OF JANUARY, 2024.

ATTEST:	Trace Johannesen, <i>Mayor</i>
Kristy Teague, City Secretary	
APPROVED AS TO FORM:	
Frank J. Garza, City Attorney	

Z2024-054: Amendment to PD-9 Ordinance No. 25-XX; PD-9

Page 2

City of Rockwall, Texas



#### Exhibit 'A': Legal Description

BEING 307.57 acres of land situated in Abstract 207, E. Teal Survey in the County of Rockwall, Texas and being more particularly described by metes and bounds as follows:

BEGINNING in the center of the intersection of Horizon Rd (FM3097) and Ridge Rd, (NAD83 Texas State Plane GPS Coordinate (Grid): E 2,591,264.736, N 7,013,506.983 Feet);

- **THENCE** South 42°-42'-40" East, along the center of Horizon Road, a distance of 796.38 feet to a point;
- 2 **THENCE** South 45°-17'-46" East, continuing along said centerline, a distance of 1067.835 feet to a point;
- 3 THENCE South 44°-34'-21" East, a distance of 1870.922 feet to a point;
- THENCE South 44°-49'-17" East, a distance of 1399.251 feet to a point; 4
- 5 **THENCE** South 46°-51'-8" East, a distance of 481.716 feet to a point;
- 6 **THENCE** South 46°-42'-30" East, a distance of 258.877 feet for a corner:
- **THENCE** South 57°-1'-39" West, a distance of 111.082 feet to a point; 7 8 **THENCE** South 3°-49'-47" West, a distance of 337.364 feet to a point;
- 9 **THENCE** South 80°-0'-50" West, a distance of 32.893 feet to a point;
- 10 **THENCE** South 40°-15'-7" East, a distance of 532.823 feet to a point;
- 11
- THENCE South 60°-15'-43" West, a distance of 620.808 feet for a corner;
- 12 THENCE North 88°-24'-50" West, along the Southern City Limits line of the City of Rockwall, a distance of 842.312 feet to a point;
- 13 THENCE North 89°-38'-21" West, continuing along said City Limits line, a distance of 1438.136 for a corner;
- 14 **THENCE** South 0°-17'-52" West, a distance of 0.253 feet to a point;
- 15 **THENCE** South 0°-15'-51" West, a distance of 227.577 feet to a point:
- **THENCE** South 0°-47'-17" West, a distance of 123.607 feet for a corner; 16
- 17 **THENCE** North 88°-31'-26" West, a distance of 598.278 feet for a corner;
- 18 THENCE North 0°-44'-41" East, along the West line of the Foxchase Addition, a distance of 348.465 feet to
- 19 **THENCE** North 1°-2'-26" East, a distance of 351.601 feet to a point;
- 20 **THENCE** North 1°-20'-59" East, a distance of 1122.141 for a corner:
- **THENCE** North 84°-24'-12" West, a distance of 513.729 feet for a corner; 21
- 22 **THENCE** North 6°-36'-59" East, a distance of 48.053 feet for a corner;
- 23 **THENCE** North 84°-19'-46" West, a distance of 528.673 feet for a corner;
- 24 **THENCE** North 7°-8'-19" West, a distance of 680.962 feet for a corner;
- 25 **THENCE** South 81°-59'-27" West, a distance of 392.733 feet for a corner;
- 26 **THENCE** North 5°-54'-11" West, generally following the Centerline of Ridge Rd, a distance of 252.075 feet to the beginning of a curve:
- 27 THENCE along said curve to the left having an angle of 27°-0'-51" and a radius of 759.035 feet with a chord distance of 354.568 feet and a chord bearing of North 19°-11'-18" West, to the beginning of a curve;
- 28 THENCE along said curve to the left having an angle of 3°-50'-26" and a radius of 974.115 feet with a chord distance of 65.281 feet and a chord bearing of North 33°-37'-15" West, to the beginning of a curve;
- 29 THENCE along said curve to the right having an angle of 36°-52'-27" and a radius of 438.264 feet with a chord distance of 277.213 feet and a chord bearing of North 13°-29'-36" West, to the beginning of a curve;
- 30 THENCE along said curve to the right having an angle of 3°-29'-57" and a radius of 4,089.283 feet with a chord distance of 249.711 feet and a chord bearing of North 6°-45'-24" East, to a point;
- 31 **THENCE** North 11°-48'-52" East, a distance of 245.242 feet to a point;
- 32 **THENCE** North 13°-45'-2" East, a distance of 282.517 feet to a point;
- 33 **THENCE** North 17°-1'-45" East, a distance of 347.78 feet to the beginning of a curve;
- 34 THENCE along said curve to the right having an angle of 22°-5'-10" and a radius of 792.43 feet with a chord distance of 303.575 feet and a chord bearing of North 26°-26'-2" East, to a point;
- 35 **THENCE** North 38°-42'-35" East, a distance of 116.194 feet to a point;
- THENCE North 37°-33'-44" East, a distance of 226.689 feet to the beginning of a curve; 36
- 37 THENCE along said curve to the left having an angle of 16°-48'-35" and a radius of 1687.504 feet with a chord distance of 493.314 feet and a chord bearing of North 24°-11'-9" East, to the POINT OF BEGINNING AND CONTAINING 307.57 acres of land (13,397,751.98 square feet) more or less.

Exhibit 'B':
Survey

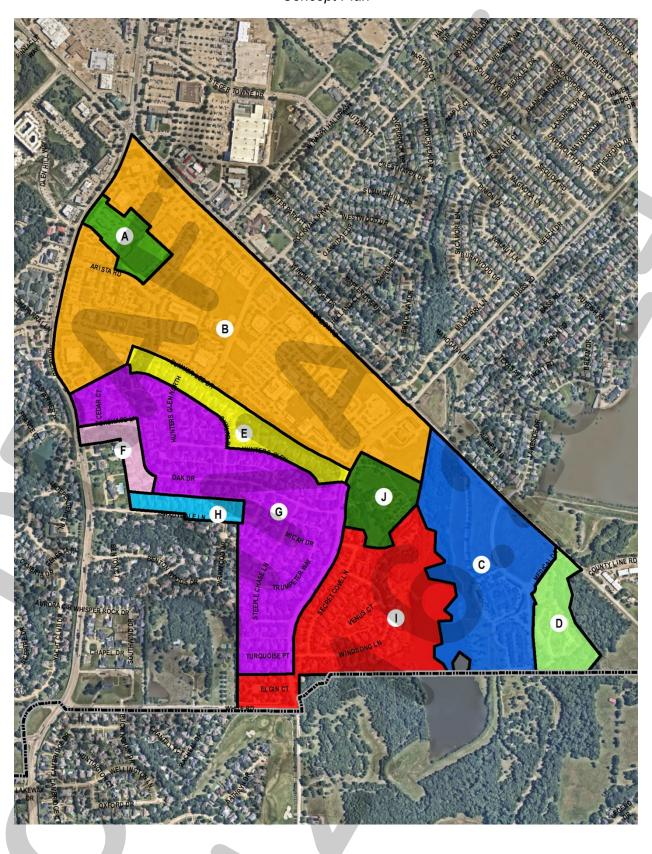


Z2024-054: Amendment to PD-9 Ordinance No. 25-XX; PD-9

Page 5

City of Rockwall, Texas

Exhibit 'C':
Concept Plan



### (1) TRACT A. [Ordinance 11-31]

(A) Concept Plan. All development of Tract A shall conform with the Concept Plan depicted in Figure 1.

FIGURE 1. CONCEPT PLAN FOR TRACT A



- (A) <u>Permitted Land Uses</u>. Unless specifically provided by this Planned Development District ordinance, <u>Tract A -- as depicted in Exhibit 'C' of this ordinance --</u> shall be subject to the land uses permitted within the General Retail (GR) District, as stipulated by the <u>Permissible Use Charts</u> contained in Article 04, <u>Permissible Uses</u>, of the Unified Development Code (UDC), as heretofore amended, as amended herein by granting this zoning change, and as maybe amended in the future; however, the following additional land uses shall be permitted <u>by-right</u>:
  - ☑ RETAIL STORE WITH GASOLINE SALES THAT HAS TWO (2) OR LESS DISPENSERS (I.E. A MAXIMUM OF FOUR [4] VEHICLES) (1) & (2)

#### NOTES:

- (1) NO OUTSIDE DISPLAY OF MERCHANDISE SHALL BE PERMITTED WITHIN OR AROUND THE PROPOSED FUEL CENTER, EXCEPT FOR THE ICE MACHINE AS SHOWN IN *EXHIBIT 'E'* OF THIS ORDINANCE, WHICH SHALL BE PAINTED TO MATCH THE EXTERIOR MATERIALS OF THE ADJACENT KIOSK; HOWEVER, THE GROCERY STORE SHALL CONTINUE TO DISPLAY MERCHANDISE AS PERMITTED UNDER THE CITY'S INCIDENTAL DISPLAY REQUIREMENTS OF THE UNIFIED DEVELOPMENT CODE (UDC).
- (2) NO SEASONAL SALES OF MERCHANDISE OR OTHER SPECIAL EVENT (E.G. CHRISTMAS TREE SALES, VALENTINE'S DAY TENT SALE) THAT WOULD RESULT IN A FURTHER REDUCTION OF THE REQUIRED PARKING SPACES SHALL BE ALLOWED ON THE PROPERTY, UNLESS SPECIFICALLY PERMITTED ON A CASE-BY-CASE BASIS THROUGH THE SEASONAL OUTDOOR DISPLAY POLICIES OF THE CITY OF ROCKWALL OR BY THE CITY COUNCIL.

Page 7

#### Density and Development Standards

(B) <u>Density and Development Standards</u>. The development of *Tract A -- as depicted in Exhibits 'C' & 'E' of this ordinance --* shall be subject to the density and dimensional standards stipulated for properties in a General Retail (GR) District as required by Subsection 04.04, *General Retail (GR) District*, of Article 05, *District Development Standards*, of the Unified Development Code [*Ordinance No. 20-02*] of the City of Rockwall as heretofore amended, and as amended herein by granting this zoning change, and as maybe amended in the future; however, *Tract A* shall conform to the standards depicted in *Table 1*, which are as follows:

TABLE 1: LOT DIMENSIONAL REQUIREMENTS

MINIMUM LOT AREA	6,000 SF
MINIMUM LOT FRONTAGE	60'
MINIMUM LOT DEPTH	100'
MINIMUM FRONT YARD SETBACK	20'
MINIMUM SIDE YARD SETBACK WITHOUT A FIRE WALL	15'
MINIMUM SIDE YARD SETBACK WITH A FIRE WALL	0'
MINIMUM SIDE YARD SETBACK ABUTTING RESIDENTIAL	20'
MINIMUM SIDE YARD SETBACK ABUTTING AN ARTERIAL	20'
MINIMUM SIDE YARD SETBACK ADJACENT TO A STREET	15'
MINIMUM REAR YARD SETBACK ABUTTING NON-RESIDENTIAL WITH A FIRE WALL	0'
MINIMUM REAR YARD SETBACK ABUTTING RESIDENTIAL WITHOUT A FIRE WALL	20'
MINIMUM BUILDING SEPERATION WITHOUT A FIRE WALL	15'
MINIMUM BUILDING SEPERATION WITH A FIRE WALL	0,
MINIMUM PERCENTAGE OF NON-COMBUSTIBLE MATERIALS	100%
MINIMUM PERCENTAGE OF MASONRY MATERIALS OF EACH BULIIDNG FAÇADE	90%
MAXIMUM BUILDING COVERAGE	40%
MAXIMUM IMPERVIOUS COVERAGE	90%
MINIMUM AMOUNT OF LANDSCAPED AREAS	10%
MAXIMUM FLOOR AREA RATIO	2:1
MAXIMUM HEIGHT OF STRUCTURES	120'
MAXIMUM NUMBER OF ENTRANCES (ARTERIAL)	1/200'
MAXIMUM NUMBER OF ENTRANCES (COLLECTOR)	1/100'
MAXIMUM NUMBER OF ENTRANCES (LOCAL)	1/50'

#### Density and Development Standards

#### (2) TRACT B. [Ordinance 86-55]

(A) Concept Plan. All development of Tract B shall conform with the Concept Plan depicted in Figure 2.

FIGURE 2. CONCEPT PLAN FOR TRACT B



- (B) <u>Permitted Land Uses</u>. Unless specifically provided by this Planned Development District ordinance, *Tract B -- as depicted in Exhibit 'C' of this ordinance --* shall be subject to the land uses permitted within the General Retail (GR) District, as stipulated by the Permissible Use Charts contained in Article 04, Permissible Uses, of the Unified Development Code (UDC), as heretofore amended, as amended herein by granting this zoning change, and as maybe amended in the future.
- (C) <u>Density and Development Standards</u>. The development of *Tract B -- as depicted in Exhibit 'C' of this ordinance --* shall be subject to the density and dimensional standards stipulated for properties in a General Retail (GR) District as required by Subsection 04.04, *General Retail (GR) District*, of Article 05, *District Development Standards*, of the Unified Development Code [*Ordinance No. 20-02*] of the City of Rockwall as heretofore amended, and as amended herein by granting this zoning change, and as maybe amended in the future; however, *Tract B* shall conform to the standards depicted in *Table 2*, which are as follows:

TABLE 2: LOT DIMENSIONAL REQUIREMENTS

MINIMUM LOT AREA	6,000 SF
MINIMUM LOT FRONTAGE	60'
MINIMUM LOT DEPTH	100'
MINIMUM FRONT YARD SETBACK	20'
MINIMUM SIDE YARD SETBACK WITHOUT A FIRE WALL	15'
MINIMUM SIDE YARD SETBACK WITH A FIRE WALL	0'

MINIMUM SIDE YARD SETBACK ABUTTING RESIDENTIAL	20'
MINIMUM SIDE YARD SETBACK ABUTTING AN ARTERIAL	20'
MINIMUM SIDE YARD SETBACK ADJACENT TO A STREET	15'
MINIMUM REAR YARD SETBACK ABUTTING NON-RESIDENTIAL WITH A FIRE WALL	0'
MINIMUM REAR YARD SETBACK ABUTTING RESIDENTIAL WITHOUT A FIRE WALL	20'
MINIMUM BUILDING SEPERATION WITHOUT A FIRE WALL	15'
MINIMUM BUILDING SEPERATION WITH A FIRE WALL	0'
MINIMUM PERCENTAGE OF NON-COMBUSTIBLE MATERIALS	100%
MINIMUM PERCENTAGE OF MASONRY MATERIALS OF EACH BULIIDNG FAÇADE	90%
MAXIMUM BUILDING COVERAGE	40%
MAXIMUM IMPERVIOUS COVERAGE	90%
MINIMUM AMOUNT OF LANDSCAPED AREAS	10%
MAXIMUM FLOOR AREA RATIO	2:1
MAXIMUM HEIGHT OF STRUCTURES	120'
MAXIMUM NUMBER OF ENTRANCES (ARTERIAL)	1/200'
MAXIMUM NUMBER OF ENTRANCES (COLLECTOR)	1/100'
MAXIMUM NUMBER OF ENTRANCES (LOCAL)	1/50'



### (3) TRACT C. [Ordinance 87-30]

(A) Concept Plan. All development of Tract C shall conform with the Concept Plan depicted in Figure 3.

FIGURE 3. CONCEPT PLAN FOR TRACT C



- (B) <u>Permitted Land Uses</u>. Unless specifically provided by this Planned Development District ordinance, *Tract C -- as depicted in Exhibit 'C' of this ordinance --* shall be subject to the land uses permitted within the General Retail (GR) District, as stipulated by the *Permissible Use Charts* contained in Article 04, *Permissible Uses*, of the Unified Development Code (UDC), as heretofore amended, as amended herein by granting this zoning change, and as maybe amended in the future; however, the following additional land uses shall be permitted *by-right*:
  - ☑ LIGHT ASSEMBLY WITH OR WITHOUT FRONT SHOWROOM AND WITH OR WITHOUT WAREHOUSE STORAGE WITHIN THE SAME BUILDING. THE MAXIMUM BUILDING SHALL BE RESTRICTED TO 30,000 SF.
  - ☑ FURNITURE STORE WITH FRONT SHOWROOM AND WAREHOUSE STORAGE WITHIN THE SAME BUILDING OR SIMILAR BUSINESS.
  - ☑ HARDWARE STORE WITH SHOWROOM AND WAREHOUSE STORAGE WITHIN THE SAME BUILDING OR SIMILAR BUSINESS.
  - ☑ PASTRY SHOP WITH COOKING FACILITIES WITHIN IN THE SAME BUILDING OR SIMILAR BUSINESS.
  - OFFICE WITH WAREHOUSE/DISTRIBUTION CENTER. THE MAXIMUM BUILDING AREA SHALL BE 25,000 SF. A SPECIFIC USE PERMIT (SUP) MAY BE APPROVED FOR INCREASED BUILDING AREA OR TO ALLOW A SIMILAR LAND USE.
  - WHOLESALE TRADE OR ACCESSORY OUTLETS WITH OR WITHOUT SHOWROOM AND WITH OR WITHOUT WAREHOUSE STORAGE WITHIN THE SAME BUILDING.

#### Density and Development Standards

- ☑ SMALL BUSINESS OFFICE WITH OR WITHOUT SHOWROOM, WITH OR WITHOUT WAREHOUSE STORAGE WITHIN THE SAME BUILDING.
- MANUFACTURER AND ASSEMBLY OF ELECTRICAL WIRING HARNESSES FOR IRRIGATION SYSTEMS WITH OR WITHOUT ACCESSORY WAREHOUSE STORAGE.
- (C) <u>Density and Development Standards</u>. The development of *Tract C -- as depicted in Exhibit 'C' of this ordinance --* shall be subject to the density and dimensional standards stipulated for properties in a General Retail (GR) District as required by Subsection 04.04, *General Retail (GR) District*, of Article 05, *District Development Standards*, of the Unified Development Code [*Ordinance No. 20-02*] of the City of Rockwall as heretofore amended, and as amended herein by granting this zoning change, and as maybe amended in the future; however, *Tract C* shall conform to the standards depicted in *Table 3*, which are as follows:

TABLE 3: LOT DIMENSIONAL REQUIREMENTS

	MINIMUM LOT AREA		6	6,000 SF
	MINIMUM LOT FRONTAGE			50'
	MINIMUM LOT DEPTH			100'
	MINIMUM FRONT YARD SETBACK			25'
	MINIMUM SIDE YARD SETBACK WITHOUT FIRE WALL			6'
	MINIMUM SIDE YARD SETBACK WITH A FIRE WALL			0'
	MINIMUM SIDE YARD SETBACK ABBUTTING RESIDENTIAL			20'
	MINIMUM SIDE YARD SETBACK ABUTTING AN ARTERIAL			25'
	MINIMUM SIDE YARD SETBACK ADJACENT TO A STREET			20'
	MINIMUM REAR YARD SETBACK ABUTTING NON-RESIDENTIAL W	ITH A FIRE WALL		0'
	MINIMUM REAR YARD SETBACK WITHOUT A FIRE WALL			20'
	MINIMUM BUILDING SEPARATION WITHOUT A FIRE WALL			15'
	MINIMUM BUILDING SEPERATION WITH A FIRE WALL			0'
4	MINIMUM PERCENTAGE OF NON-COMBUSTIBLE MATERIALS			100%
	MINIMUM PERCENTAGE OF MASONRY MATERIALS OF EACH BUL	IIDNG FAÇADE		90%
•	MAXIMUM IMPERVIOUS COVERAGE			95%
	MINIMUM AMOUNT OF LANDSCAPED AREAS			20%
	MAXIMUM FLOOR AREA RATIO			2:1
	MAXIMUM HEIGHT OF STRUCTURES		<u> </u>	60'
	MAXIMUM NUMBER OF ENTRANCES ON ARTERIAL			1/200'
	MAXIMUM NUMBER OF ENTRANCES ON COLLECTOR			1/100'
	MAXIMUM NUMBER OF ENTRANCES ON LOCAL STREET			1/50'

### Density and Development Standards

- (4) TRACT D. [Ordinance No. 73-49]
  - (A) <u>Concept Plan</u>. All development of *Tract D* shall conform with the <u>Concept Plan</u> depicted in <u>Figure 4</u>.

FIGURE 4. CONCEPT PLAN FOR TRACT D



- (B) <u>Permitted Land Uses</u>. Unless specifically provided by this Planned Development District ordinance, *Tract D -- as depicted in Exhibit 'C' of this ordinance --* shall be subject to the land uses permitted within the General Retail (GR) District, as stipulated by the *Permissible Use Charts* contained in Article 04, *Permissible Uses*, of the Unified Development Code (UDC), as heretofore amended, as amended herein by granting this zoning change, and as maybe amended in the future; however, the following additional land uses shall be permitted *by-right*:
  - MUNICIPALLY OWNED OR CONTROLLED FACILITIES, UTILITIES, AND USES (INCLUDES UTILITIES WITH A FRANCHISE UTILITY AGREEMENT WITH THE CITY OF ROCKWALL)
- (C) <u>Density and Development Standards</u>. The development of *Tract D -- as depicted in Exhibit 'C' of this ordinance --* shall be subject to the density and dimensional standards stipulated for properties in a General Retail (GR) District as required by Subsection 04.04, *General Retail (GR) District*, of Article 05, *District Development Standards*, of the Unified Development Code [Ordinance No. 20-02] of the City of Rockwall as heretofore amended, and as amended herein by granting this zoning change, and as maybe amended in the future.

Page 13

#### Density and Development Standards

- (5) TRACT E. [Ordinance No. 86-55]
  - (A) Concept Plan. All development of Tract E shall conform with the Concept Plan depicted in Figure 5.

FIGURE 5. CONCEPT PLAN FOR TRACT E



- (B) <u>Permitted Land Uses</u>. Unless specifically provided by this Planned Development District ordinance, *Tract E -- as depicted in Exhibit 'C' of this ordinance --* shall be subject to the land uses permitted within the Single-Family 10 (SF-10) District, as stipulated by the *Permissible Use Charts* contained in Article 04, *Permissible Uses*, of the Unified Development Code (UDC), as heretofore amended, as amended herein by granting this zoning change, and as maybe amended in the future.
- (C) <u>Density and Development Standards</u>. The development of *Tract E -- as depicted in Exhibit 'C' of this ordinance --* shall be subject to the density and dimensional standards stipulated for properties in a Single-Family 10 (SF-10) District as required by Subsection 03.07, Single-Family 10 (SF-10) District, of Article 05, District Development Standards, of the Unified Development Code [Ordinance No. 20-02] of the City of Rockwall as heretofore amended, and as amended herein by granting this zoning change, and as maybe amended in the future; however, Tract E shall conform to the standards depicted in Table 4, which are as follows:

TABLE 4: LOT DIMENSIONAL REQUIREMENTS

MINIMUM LOT AREA		12,500 SF
MAXIMUM NUMBER OF DWELLING U	NITS PER LOT	1
MINIMUM DWELLING UNIT (SF)		1,500 SF
MINIMUM LOT WIDTH		60'
MINIMUM LOT DEPTH		100'
MINIMUM FRONT YARD SETBACK		20'
MINIMUM REAR YARD SETBACK		10'
MINIMUM SIDE YARD SETBACK ON A	AN INTERNAL LOT	6'
MINIMUM SIDE YARD SETBACK ON A	A SIDE YARD ABUTTING A STREET	15'
MINIMUM REAR YARD SETBACK ABU	JTTING AN ARTERIAL	20'

MINIMUM BUILDING SEPARATION	10'
MINIMUM LENGTH OF DRIVEWAY PAVEMENT (1)	18'
MAXIMUM BUILDING COVERAGE	35%
MAXIMUM HEIGHT OF STRUCTURES	36'
MAXIMUM NUMBER OF PAVED OFF-STREET PARKING (2)	2

### NOTES:

- (1) MEASURED FROM PUBLIC RIGHT-OF-WAY FOR REAR AND SIDE YARD.(2) EXCLUDING GARAGE.



Ordinance No. 24-XX; PD-9

City of Rockwall, Texas

#### Density and Development Standards

- (6) TRACT F. [Ordinance No. 86-55]
  - (A) <u>Concept Plan</u>. All development of *Tract F* shall conform with the *Concept Plan* depicted in *Figure 6*.

FIGURE 6. CONCEPT PLAN FOR TRACT F



- (B) <u>Permitted Land Uses</u>. Unless specifically provided by this Planned Development District ordinance, *Tract F -- as depicted in Exhibit 'C' of this ordinance --* shall be subject to the land uses permitted within the Single-Family 10 (SF-10) District, as stipulated by the *Permissible Use Charts* contained in Article 04, *Permissible Uses*, of the Unified Development Code (UDC), as heretofore amended, as amended herein by granting this zoning change, and as maybe amended in the future.
- (C) <u>Density and Development Standards</u>. The development of *Tract F* -- as depicted in Exhibit 'C' of this ordinance -- shall be subject to the density and dimensional standards stipulated for properties in a Single-Family 10 (SF-10) District as required by Subsection 03.07, Single-Family 10 (SF-10) District, of Article 05, District Development Standards, of the Unified Development Code [Ordinance No. 20-02] of the City of Rockwall as heretofore amended, and as amended herein by granting this zoning change, and as maybe amended in the future; however, Tract F shall conform to the standards depicted in Table 5, which are as follows:


#### **TABLE 5: LOT DIMENSIONAL REQUIREMENTS**

MINIMUM LOT AREA	22,500 SF
MAXIMUM NUMBER OF DWELLING UNITS PER LOT	1
MINIMUM DWELLING UNIT (SF)	1,800 SF

MINIMUM LOT WIDTH		80'
MINIMUM LOT DEPTH		100'
MINIMUM FRONT YARD SETBACK		25'
MINIMUM REAR YARD SETBACK		10'
MINIMUM SIDE YARD SETBACK ON AN INTERNAL LOT		8'
MINIMUM SIDE YARD SETBACK ON A SIDE YARD ABUTTING A	A STREET	15'
MINIMUM REAR YARD SETBACK ABUTTING AN ARTERIAL		20'
MINIMUM BUILDING SEPARATION		10'
MINIMUM LENGTH OF DRIVEWAY PAVEMENT (1)		20'
MAXIMUM BUILDING COVERAGE		35%
MAXIMUM HEIGHT OF STRUCTURES		36'
MAXIMUM NUMBER OF PAVED OFF-STREET PARKING (2)		2

## NOTES:

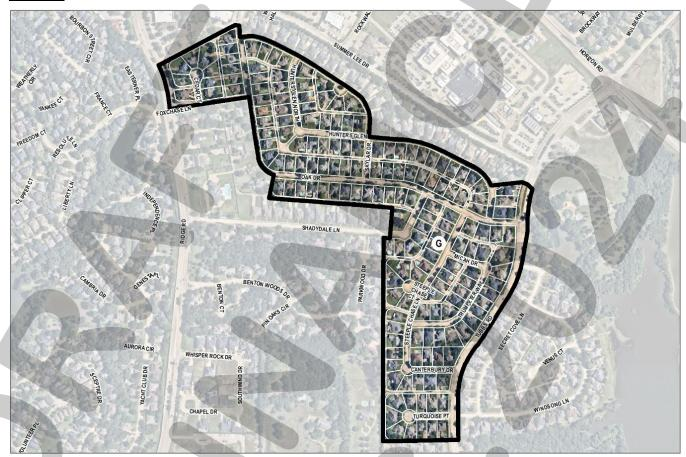
- (1) MEASURED FROM PUBLIC RIGHT-OF-WAY FOR REAR AND SIDE YARD.(2) EXCLUDING GARAGE.



#### Density and Development Standards

- (7) TRACT G. [Ordinance No. 86-55]
  - (A) Concept Plan. All development of Tract G shall conform with the Concept Plan depicted in Figure 7.

FIGURE 7. CONCEPT PLAN FOR TRACT G



- (B) <u>Permitted Land Uses</u>. Unless specifically provided by this Planned Development District ordinance, *Tract G -- as depicted in Exhibit 'C' of this ordinance --* shall be subject to the land uses permitted within the Single-Family 10 (SF-10) District, as stipulated by the *Permissible Use Charts* contained in Article 04, *Permissible Uses*, of the Unified Development Code (UDC), as heretofore amended, as amended herein by granting this zoning change, and as maybe amended in the future.
- (C) <u>Density and Development Standards</u>. The development of *Tract G -- as depicted in Exhibit 'C' of this ordinance --* shall be subject to the density and dimensional standards stipulated for properties in a Single-Family 10 (SF-10) District as required by Subsection 03.07, Single-Family 10 (SF-10) District, of Article 05, District Development Standards, of the Unified Development Code [Ordinance No. 20-02] of the City of Rockwall as heretofore amended, and as amended herein by granting this zoning change, and as maybe amended in the future; however, *Tract G* shall conform to the standards depicted in *Table* 6, which are as follows:

**TABLE 6: LOT DIMENSIONAL REQUIREMENTS** 

MINIMUM LOT AREA	10,000 SF
MAXIMUM NUMBER OF DWELLING UNITS PER LOT	1
MINIMUM DWELLING UNIT (SF)	1,500 SF
MINIMUM LOT WIDTH	60'

MINIMUM LOT DEPTH		100'
MINIMUM FRONT YARD SETBACK		20'
MINIMUM REAR YARD SETBACK		10'
MINIMUM SIDE YARD SETBACK ON AN INTERNAL LOT		6'
MINIMUM SIDE YARD SETBACK ON A SIDE YARD ABUTTING A STRE	ET	15'
MINIMUM REAR YARD SETBACK ABUTTING AN ARTERIAL		20'
MINIMUM BUILDING SEPARATION		10'
MINIMUM LENGTH OF DRIVEWAY PAVEMENT (1)		18'
MAXIMUM BUILDING COVERAGE		35%
MAXIMUM HEIGHT OF STRUCTURES		36'
MAXIMUM NUMBER OF PAVED OFF-STREET PARKING (2)		2

## NOTES:

- (1) MEASURED FROM PUBLIC RIGHT-OF-WAY FOR REAR AND SIDE YARD.(2) EXCLUDING GARAGE.

#### Density and Development Standards

- (8) TRACT H. [Ordinance No. 13-43]
  - (A) <u>Concept Plan</u>. All development of *Tract H* shall conform with the *Concept Plan* depicted in *Figure 8*.

FIGURE 8. CONCEPT PLAN FOR TRACT H



- (B) <u>Permitted Land Uses</u>. Unless specifically provided by this Planned Development District ordinance, <u>Tract H -- as depicted in Exhibit 'C' of this ordinance --</u> shall be subject to the land uses permitted within the Single-Family 10 (SF-10) District, as stipulated by the <u>Permissible Use Charts</u> contained in Article 04, <u>Permissible Uses</u>, of the Unified Development Code (UDC), as heretofore amended, as amended herein by granting this zoning change, and as maybe amended in the future.
- (C) <u>Density and Development Standards</u>. The development of *Tract H* -- as depicted in Exhibit 'C' of this ordinance -- shall be subject to the density and dimensional standards stipulated for properties in a Single-Family 10 (SF-10) District as required by Subsection 03.07, Single-Family 10 (SF-10) District, of Article 05, District Development Standards, of the Unified Development Code [Ordinance No. 20-02] of the City of Rockwall as heretofore amended, and as amended herein by granting this zoning change, and as maybe amended in the future; however, Tract H shall conform to the standards depicted in Table 7, which are as follows:

TABLE 7: LOT DIMENSIONAL REQUIREMENTS

MINIMUM LOT AREA	12,500 SF
MAXIMUM NUMBER OF DWELLING UNITS PER LOT	1
MINIMUM DWELLING UNIT (SF)	2,000 SF
MINIMUM LOT WIDTH	75'
MINIMUM LOT DEPTH	160'
MINIMUM FRONT YARD SETBACK	20'
MINIMUM REAR YARD SETBACK	10'
MINIMUM SIDE YARD SETBACK ON AN INTERNAL LOT	6'
MINIMUM SIDE YARD SETBACK ON A SIDE YARD ABUTTING A STREET	15'
MINIMUM REAR YARD SETBACK ABUTTING AN ARTERIAL	20'
MINIMUM BUILDING SEPARATION	10'
MINIMUM LENGTH OF DRIVEWAY PAVEMENT (1)	18'
MAXIMUM BUILDING COVERAGE	35%
MAXIMUM HEIGHT OF STRUCTURES	36'
MAXIMUM NUMBER OF PAVED OFF-STREET PARKING (2)	2

#### NOTES:

- (1) MEASURED FROM PUBLIC RIGHT-OF-WAY FOR REAR AND SIDE YARD.
- (2) EXCLUDING GARAGE.

### Density and Development Standards

- (9) TRACT I. [Ordinance No. 04-02]
  - (A) <u>Concept Plan</u>. All development of *Tract I* shall conform with the *Concept Plan* depicted in *Figure 9*.

FIGURE 9. CONCEPT PLAN FOR TRACT I



- (B) <u>Permitted Land Uses</u>. Unless specifically provided by this Planned Development District ordinance, *Tract I -- as depicted in Exhibit 'C' of this ordinance --* shall be subject to the land uses permitted within the Single-Family 10 (SF-10) District, as stipulated by the *Permissible Use Charts* contained in Article 04, *Permissible Uses*, of the Unified Development Code (UDC), as heretofore amended, as amended herein by granting this zoning change, and as maybe amended in the future.
- (C) <u>Density and Development Standards</u>. The development of *Tract I* -- as depicted in Exhibit 'C' of this ordinance -- shall be subject to the density and dimensional standards stipulated for properties in a Single-Family 10 (SF-10) District as required by Subsection 03.07, Single-Family 10 (SF-10) District, of Article 05, District Development Standards, of the Unified Development Code [Ordinance No. 20-02] of the City of Rockwall as heretofore amended, and as amended herein by granting this zoning change, and as maybe amended in the future.
- (D) <u>Landscaping Buffer Requirements</u>. The development of vacant land -- south of Phase 6 of the Foxchase and Rainbow Lake Estates Subdivision -- shall include a five (5) foot landscape buffer and screening elements along Tubbs Road and White Road.

### (10) TRACT J. [Ordinance No. 88-20]

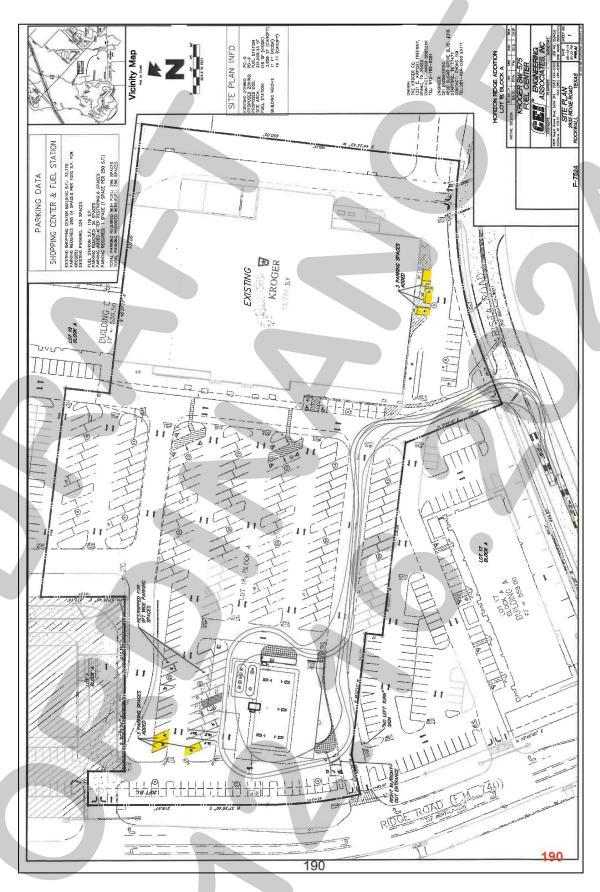
(A) Concept Plan. All development of Tract J shall conform with the Concept Plan depicted in Figure 10.

FIGURE 10. CONCEPT PLAN FOR TRACT J



- (B) <u>Permitted Land Uses</u>. Unless specifically provided by this Planned Development District ordinance, *Tract J -- as depicted in Exhibit 'C' of this ordinance --* shall be subject to the land uses permitted within the Single-Family 10 (SF-10) District, as stipulated by the *Permissible Use Charts* contained in Article 04, *Permissible Uses*, of the Unified Development Code (UDC), as heretofore amended, as amended herein by granting this zoning change, and as maybe amended in the future; however, the following land uses shall be the only permitted *by-right* land use:
  - ☑ PUBLIC PARK
- (C) <u>Density and Development Standards</u>. The development of *Tract J* -- as depicted in Exhibit 'C' of this ordinance -- shall be subject to the density and dimensional standards stipulated for properties in a Single-Family 10 (SF-10) District as required by Subsection 03.07, Single-Family 10 (SF-10) District, of Article 05, District Development Standards, of the Unified Development Code [Ordinance No. 20-02] of the City of Rockwall as heretofore amended, and as amended herein by granting this zoning change, and as maybe amended in the future.


Exhibit 'E':
Tract 'A' Concept Plan



Z2024-0XX: Amendment to PD-9 Ordinance No. 24-XX; PD-9

Page 23

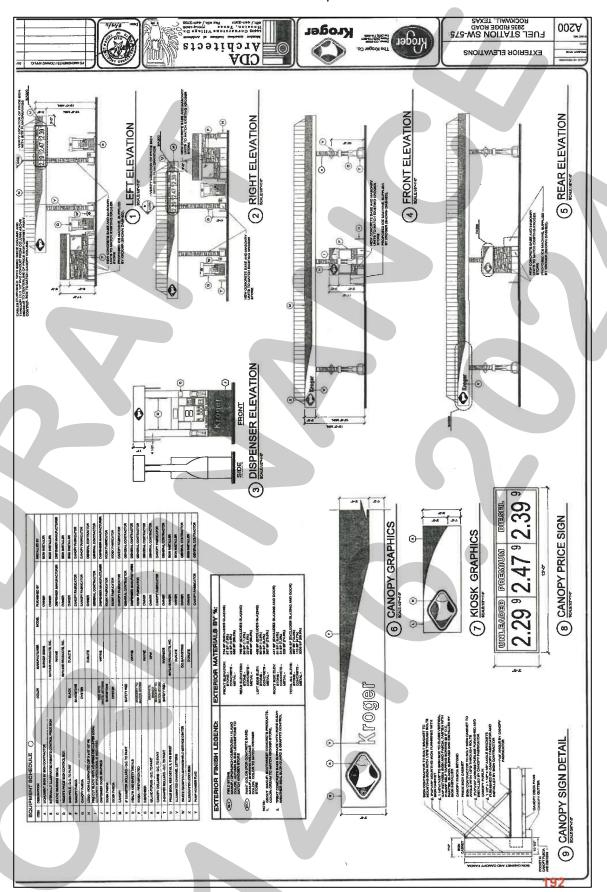
Exhibit 'E':
Tract 'A' Concept Plan



Z2024-0XX: Amendment to PD-9 Ordinance No. 24-XX; PD-9

Page 24

Exhibit 'E':
Tract 'A' Concept Plan



Z2024-0XX: Amendment to PD-9 Ordinance No. 24-XX; PD-9



385 S. GOLIAD STREET • ROCKWALL, TX 75087 PHONE: (972) 771-7745 • EMAIL: PLANNING@ROCKWALL.COM

TO: Mayor and City Council

DATE: December 16, 2024

**APPLICANT:** Bryan Cook

CASE NUMBER: Z2024-055; Specific Use Permit for a Detached Garage at 2348 Saddlebrook Lane

# **SUMMARY**

Hold a public hearing to discuss and consider a request by Bryan Cook for the approval of a <u>Specific Use Permit (SUP)</u> for a <u>Detached Garage and</u> for More Accessory Structures Than Permitted on a one (1) acre parcel of land identified as Lot 13, Block A, Saddlebrook Estates #2 Addition, City of Rockwall, Rockwall County, Texas, zoned Single-Family 16 (SF-16) District, addressed as 2348 Saddlebrook Lane, and take any action necessary.

# **BACKGROUND**

The subject property was annexed into the City of Rockwall on August 30, 1999 by *Ordinance No.* 99-33 [Case No. A1999-002]. At the time of annexation, the subject property was zoned Agricultural (AG) District. On January 19, 2000, Saddlebrook Estates #2 Addition was adopted, establishing 45 single-family homes on 51.47-acres. Based on this information, at some point between the time of annexation and January 19, 2000, the subject property was rezoned to Single-Family 16 (SF-16) District. This remains the current zoning designation of the subject property. According to the Rockwall Central Appraisal District (RCAD), a 3,718 SF single-family home was constructed on the subject property in 2002. Also existing on the subject property is a 164 SF covered porch constructed in 2002, a 216 SF pergola constructed in 2008, and a 128 SF accessory building constructed in 2016. Staff was unable to locate a building permit for the accessory building that was constructed in 2016; however, after conveying this to the applicant, the applicant has applied for a building permit (*i.e.* RES2024-6198). On December 5, 2022, the City Council denied a Specific Use Permit (SUP) for the construction of a Guest Quarters/Secondary Living Unit and Detached Garage on the subject property. On January 3, 2023, a concrete permit [Case No. RES2022-7606] was approved for s 3,450 SF concrete pad that was constructed in the backyard of the subject property.

# **PURPOSE**

The applicant -- Bryan Cook -- is requesting the approval of a Specific Use Permit (SUP) to allow for the construction of a Detached Garage that exceeds the overall maximum allowable square footage for a Detached Garage and the maximum number of accessory structures permitted on a property.

# ADJACENT LAND USES AND ACCESS

The subject property is addressed as 2348 Saddlebrook Lane. The land uses adjacent to the subject property are as follows:

North: Directly north of the subject property are two (2), one (1) acre lots (i.e. Lots 14 and 15, Block A, Saddlebrook Estates #2) zoned Single Family 16 (SF-16) District. Each of the lots currently has a single-family home situated on it. Beyond this is the corporate limits of the City of Rockwall followed by the Saddlebrook Estates Subdivision, which was established in 1978 and consisting of nine (9) single-family homes.

South: Directly south of the subject property is The Rock, which is classified as a R2 (i.e. residential, two [2] lane, undivided roadway) on the City's Master Thoroughfare Plan contained in the OURHometown Vision 2040 Comprehensive Plan. Beyond this are three (3), one (1) acre lots (i.e. Lots 10, 11, &12, Block A, Saddlebrook Estates #2), zoned Single Family 16 (SF-16) District. Each of the lots currently has a single-family home situated on it. Beyond that is the corporate limits of the City of Rockwall followed by several lots with single-family homes situated on them.

East: Directly east of the subject property is Saddlebrook Lane, which is classified as a R2 (i.e. residential, two [2] lane, undivided roadway) on the City's Master Thoroughfare Plan contained in the OURHometown Vision 2040 Comprehensive Plan. Beyond this is ten (10), one (1) acre lots (i.e. Lots 11-20, Block B, Saddlebrook Estates #2) zoned Single Family 16 (SF-16) District. Each of the lots currently has a single-family home situated on it. Beyond this is FM-1141, which is classified as an M4D (i.e. major collector, four [4] lane, divided roadway) on the City's Master Thoroughfare Plan contained in the OURHometown Vision 2040 Comprehensive Plan.

<u>West</u>: Directly west of the subject property is a 17.51-acre parcel of land (*i.e.* Lot 1, Block A, Cox Acres) developed with a 4,295 SF single family home. Beyond this is a 2.12-acre parcel of land (*i.e.* Lot 2, Block A, Utley Addition) developed with a 2,475 SF single family home. Beyond this is E. Old Quail Run Road, which is classified as a R2 (*i.e.* residential, two [2] lane, undivided roadway) on the City's Master Thoroughfare Plan contained in the OURHometown Vision 2040 Comprehensive Plan.

MAP 1: LOCATION MAP
YELLOW: SUBJECT PROPERTY



# CHARACTERISTICS OF THE REQUEST

The applicant has submitted an application, site plan, and conceptual building elevations for the proposed *Detached Garage*. According to the provided documents, the applicant plans to construct a *Detached Garage* measuring 30-feet by 35-feet (*i.e.* 1,050 square feet) with an associated concrete driveway connecting to The Rock. The *Detached Garage* is proposed to be located 35-feet from the western property line (*i.e. the rear property line*) and 30-feet from the northern property line (*i.e. the* 

side yard property line), within the backyard. It will be positioned behind an existing 8-foot wood fence, which includes a gated entrance for access.

# **CONFORMANCE WITH THE CITY'S CODES**

According to Subsection 07.04, Accessory Structure Development Standards, of Article 05, District Development Standards, of the Unified Development Code (UDC), the Single-Family 10 (SF-10) District allows a maximum of two (2) accessory structures with a maximum square footage of 144 SF each. In addition, the Unified Development Code (UDC) allows one (1) of these accessory structures to be a detached garage with a maximum square footage of 625 SF. The proposed detached garage is 1,050 SF (i.e. 425 SF over the maximum allowable square footage) and currently there are two (2) existing accessory structures, with one (1) being an accessory building having a building footprint of 120 SF, and one (1) being a covered patio cover having a building footprint of 216 SF. The proposed Detached Garage is required to meet the density and dimensional requirements for Single-Family 16 (SF-16) District contained in Subsection 07.01, Residential District Development Standards, of Article 05, District Development Standards, of the Unified Development Code (UDC), and which are summarized as follows:

Ordinance Provisions	Zoning District Standards	Conformance to the Standards
Number of Accessory Structures Permitted	2	X=3; Not in Conformance
Detached Garage (Maximum Square Footage)	625 SF	1,050 SF; Not in Conformance
Minimum Rear Yard Setback	10-Feet	X>10-feet; In Conformance
Minimum Side Yard Setback	8-Feet	X>8-feet; In Conformance
Maximum Building Height	15-Feet	X=14-Feet; In Conformance
Between Buildings	10-feet	X>10-feet; In Conformance

# **STAFF ANALYSIS**

In reviewing a Specific Use Permit (SUP), the Planning and Zoning Commission and City Council shall consider: [1] if the structure was constructed without a permit or under false pretenses, [2] the size of the proposed accessory structure compared to the size of other accessory structures in the area/neighborhood/subdivision, and [3] the size, architecture and building materials proposed for the structure compared to those of the primary structure. The proposed *Accessory Structure* submitted by the applicant does <u>not</u> appear to create a negative impact on any of the adjacent properties; however, it could set a precedence with regard to the size of the proposed structure, building materials, and number of accessory structures permitted per lot in this neighborhood. For the purpose of comparing the proposed *Detached Garage* for the subject to other *Detached Garages* constructed in the Saddlebrook Estates Subdivision, staff has identified 11 *Detached Garages* constructed in the subdivision. Three (3) of the structures are larger than what the applicant is proposing (i.e. an 1,836 SF detached garage at 2312 Saddlebrook Lane, and an 1,860 SF detached garage at 2364 Saddlebrook Lane, and a 1,156 SF Detached Garage at 2312 Saddlebrook Lane). Staff should point out that all three (3) of these *Detached Garages* were constructed with the same building materials as the primary structure, which was a requirement for *Detached Garages* under the previous zoning ordinance. With all that being said, a Specific Use Permit (SUP) is a discretionary decision for the City Council pending a recommendation from the Planning and Zoning Commission.

# **NOTIFICATIONS**

On November 21, 2024, staff mailed 24 notices to property owners and occupants within 500-feet of the subject property. Staff also sent a notice to the Stoney Hollow Homeowners Association (HOA), which is the only HOA or Neighborhood Organizations within 1,500-feet of the subject property participating in the Neighborhood Notification Program. Additionally, staff posted a sign on the subject property, and advertised the public hearings in the Rockwall Herald Banner as required by the Unified Development Code (UDC). At the time this report was drafted, staff has received five (5) notices in favor of the applicant's request.

# **CONDITIONS OF APPROVAL**

If the City Council chooses to approve of the applicant's request for a <u>Specific Use Permit (SUP)</u> for a <u>Guest Quarters/Detached</u> Garage, then staff would propose the following conditions of approval:

- (1) The development of the *Subject Property* shall generally conform to the <u>Site Plan</u> as depicted in *Exhibit 'B'* of the Specific Use Permit (SUP) ordinance.
  - (a) The construction of a *Detached Garage* on the *Subject Property* shall generally conform to the *Building Elevations* depicted in *Exhibit 'C'* of the Specific Use Permit (SUP) ordinance.
  - (b) The *Detached Garage* shall not exceed a maximum size of 1,100 SF.
  - (c) The applicant will be required to obtain a building permit for the existing accessory building prior to the issuance of a building permit for the *Detached Garage*.
  - (d) The subject property shall be limited to a maximum of three (3) accessory structures.
  - (e) The maximum height of the *Detached Garage* shall not exceed a total height of 16-feet as measured to midpoint of the pitched roof.
  - (f) The *Detached Garage* shall not be sold or conveyed separately from the single-family home without meeting the requirements of the zoning district and subdivision ordinance.
- (2) The applicant shall provide staff with a site plan that shows conformance to the with the Residential District Development Standards contained in Subsection 07.01 of Article 05, District Development Standards, of the Unified Development Code (UDC), before the issuance of a building permit.
- (3) The driveway connection to The Rock shall be concrete and meet the Engineering Department's Standards of Design and Construction Manual. In addition, the associated culvert and plans shall also meet the Engineering Department's Standards of Design and Construction Manual as well as be signed and sealed by an engineer.
- (4) Any construction resulting from the approval of this <u>Specific Use Permit (SUP)</u> shall conform to the requirements set forth by the Unified Development Code (UDC), the International Building Code (IBC), the Rockwall Municipal Code of Ordinances, city adopted engineering and fire codes and with all other applicable regulatory requirements administered and/or enforced by the state and federal government.

## PLANNING AND ZONING COMMISSION

On December 10, 2024, the Planning and Zoning Commission approved a motion to approve the <u>Specific Use Permit (SUP)</u> by a vote of 6-0.



# **DEVELOPMENT APPLICATION**

City of Rockwall Planning and Zoning Department 385 S. Goliad Street Rockwall, Texas 75087

PLANNING & ZONING CASE NO.		
NOTE: THE APPLICATION IS NOT CONSIDERED ACCEPTED BY THE CITY UNTIL THE PLANNING DIRECTOR AND CITY ENGINEER HAVE SIGNED BELOW.		
DIRECTOR OF PLANNING:		
CITY ENGINEED.		

CITY ENGINEER: PLEASE CHECK THE APPROPRIATE BOX BELOW TO INDICATE THE TYPE OF DEVELOPMENT REQUEST [SELECT ONLY ONE BOX]. PLATTING APPLICATION FEES: ZONING APPLICATION FEES: ■ MASTER PLAT (\$100.00 + \$15.00 ACRE) 1 ■ ZONING CHANGE (\$200.00 + \$15.00 ACRE) 1 🔽 SPECIFIC USE PERMIT (\$200.00 + \$15.00 ACRE) 1 &2 □ PRELIMINARY PLAT (\$200.00 + \$15.00 ACRE)¹ □ PD DEVELOPMENT PLANS (\$200.00 + \$15.00 ACRE) 1 ☐ FINAL PLAT (\$300.00 + \$20.00 ACRE) 1 ☐ REPLAT (\$300.00 + \$20.00 ACRE)1 OTHER APPLICATION FEES: ☐ AMENDING OR MINOR PLAT (\$150.00) □ TREE REMOVAL (\$75.00) ☐ PLAT REINSTATEMENT REQUEST (\$100.00) ☐ VARIANCE REQUEST/SPECIAL EXCEPTIONS (\$100.00) 2 SITE PLAN APPLICATION FEES: IN DETERMINING THE FEE, PLEASE USE THE EXACT ACREAGE WHEN MULTIPLYING BY THE ☐ SITE PLAN (\$250.00 + \$20.00 ACRE) 1 PER ACRE AMOUNT. FOR REQUESTS ON LESS THAN ONE ACRE, ROUND UP TO ONE (1) ACRE. A \$1,000.00 FEE WILL BE ADDED TO THE APPLICATION FEE FOR ANY REQUEST THAT ☐ AMENDED SITE PLAN/ELEVATIONS/LANDSCAPING PLAN (\$100.00) INVOLVES CONSTRUCTION WITHOUT OR NOT IN COMPLIANCE TO AN APPROVED BUILDING PROPERTY INFORMATION (PLEASE PRINT) **ADDRESS** LOT SUBDIVISION **BLOCK** GENERAL LOCATION ZONING, SITE PLAN AND PLATTING INFORMATION IPLEASE PRINT] Residential **CURRENT USE CURRENT ZONING** PROPOSED ZONING PROPOSED USE LOTS [PROPOSED] **ACREAGE** LOTS [CURRENT] SITE PLANS AND PLATS: BY CHECKING THIS BOX YOU ACKNOWLEDGE THAT DUE TO THE PASSAGE OF HB3167 THE CITY NO LONGER HAS FLEXIBILITY WITH REGARD TO ITS APPROVAL PROCESS, AND FAILURE TO ADDRESS ANY OF STAFF'S COMMENTS BY THE DATE PROVIDED ON THE DEVELOPMENT CALENDAR WILL RESULT IN THE DENIAL OF YOUR CASE. OWNER/APPLICANT/AGENT INFORMATION (PLEASE PRINT/CHECK THE PRIMARY CONTACT/ORIGINAL SIGNATURES ARE REQUIRED) □ APPLICANT **☑** OWNER CONTACT PERSON CONTACT PERSON Coldlebrook LN **ADDRESS ADDRESS** CITY, STATE & ZIP CITY, STATE & ZIP PHONE PHONE E-MAIL E-MAIL NOTARY VERIFICATION [REGUIRED] BEFORE ME, THE UNDERSIGNED AUTHORITY, ON THIS DAY PERSONALLY APPEARED [OWNER] THE UNDERSIGNED, WHO STATED THE INFORMATION ON THIS APPLICATION TO BE TRUE AND CERTIFIED THE FOLLOWING: "I HER EBY CERTIFY THAT I AM THE OWNER FOR THE PURPOSE OF THIS APPLICATION; ALL INFORMATION SUBMITTED HEREIN IS TRUE AND CORRECT; AND THE APPLICATION FEE OF TO COVER THE COST OF THIS APPLICATION, HAS BEEN PAID TO THE CITY OF ROCKWALL ON THIS THE Tober , 2014. BY SIGNING THIS APPLICATION, I AGREE THAT THE CITY OF ROCKWALL (I.E. "CITY") IS AUTHORIZED AND PERMITTED TO PROVIDE INFORMATION CONTAINED WITHIN THIS APPLICATION TO THE PUBLIC. THE CITY IS ALSO AUTHORIZED AND PERMITTED SUBMITTED IN CONJUNCTION WITH THIS APPLICATION, IF SUCH REPRODUCTION IS ASSOCIATED OR IN RESPONSE TO A REQUES CINFORMATION" Notary ID #133883341 GIVEN UNDER MY HAND AND SEAL OF OFFICE ON THIS THE My Commission Expires July 28, 2026 OWNER'S SIGNATURE MY COMMISSION EXPIRES NOTARY PUBLIC IN AND FOR THE STATE OF TEXAS 07/28/2026





# City of Rockwall Planning & Zoning Department 385 S. Goliad Street

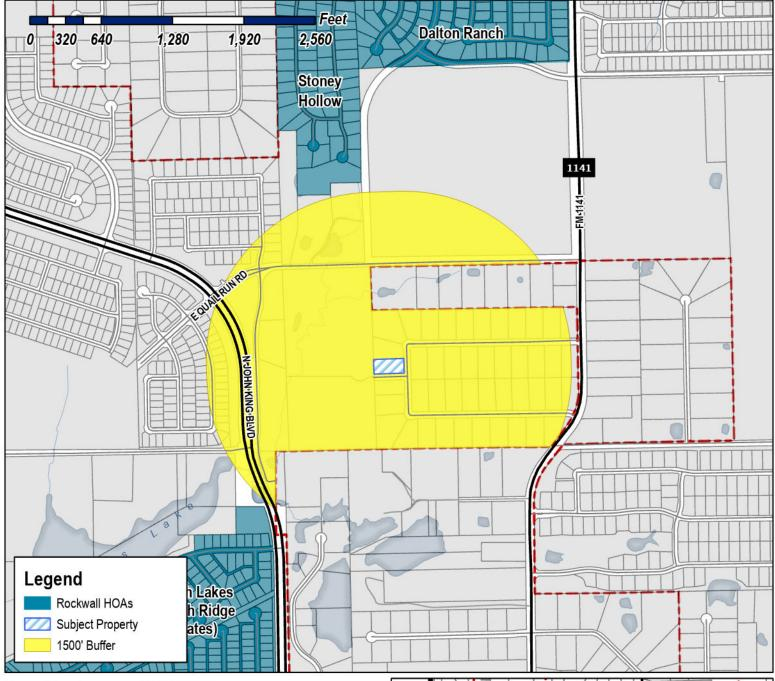
Planning & Zoning Department 385 S. Goliad Street Rockwall, Texas 75087 (P): (972) 771-7745 (W): www.rockwall.com The City of Rockwall GIS maps are continually under development and therefore subject to change without notice. While we endeavor to provide timely and accurate information, we make no guarantees. The City of Rockwall makes no warranty, express or implied, including warranties of merchantability and fitness for a particular purpose. Use of the information is the sole responsibility of the user.





The City of Rockwall GIS maps are continually under development and therefore subject to change without notice. While we endeavor to provide timely and accurate information, we make no guarantees. The City of Rockwall makes no warranty, express or implied, including warranties of merchantability and fitness for a particular purpose. Use of the information is the sole responsibility of the user.





Case Number: Z2024-055

Case Name: SUP for a Detached Garage

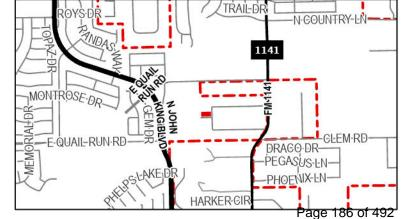
Case Type: Zoning

**Zoning**: Single-Family 16 (SF-16) District

Case Address: 2348 Saddlebrook Lane

Date Saved: 11/19/2024

For Questions on this Case Call (972) 771-7745





The City of Rockwall GIS maps are continually under development and therefore subject to change without notice. While we endeavor to provide timely and accurate information, we make no guarantees. The City of Rockwall makes no warranty, express or implied, including warranties of merchantability and fitness for a particular purpose. Use of the information is the sole responsibility of the user.





**Case Number**: Z2024-055

Case Name: SUP for a Detached Garage

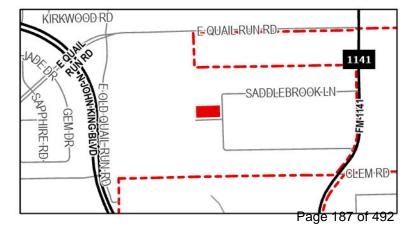
Case Type: Zoning

**Zoning:** Single-Family 16 (SF-16) District

Case Address: 2348 Saddlebrook Lane

Date Saved: 11/19/2024

For Questions on this Case Call: (972) 771-7745



TYLER WILLIAM L AND VANITA RAE 1501 THE ROCK ROCKWALL, TX 75087 RESIDENT 1800 E QUAIL RUN RD ROCKWALL, TX 75087 FLANNERY SHEILA S & WILLIAM J III JOINT TENANTS W/RIGHT SURVIVORSHIP 2095 E QUAIL RUN RD ROCKWALL, TX 75087

FREDERICK CURTIS 2181 E QUAIL RUN RD ROCKWALL, TX 75087 CONFIDENTIAL 2325 SADDLEBROOK LANE ROCKWALL, TX 75087 BROWN CHRISTOPHER & SHELLEY 2329 SADDLEBROOK LN ROCKWALL, TX 75087

WHITE JOHN C & PAMELA E 2332 SADDLEBROOK LN ROCKWALL, TX 75087 MACK SUSAN M AND TIMOTHY S 2333 SADDLEBROOK LN ROCKWALL, TX 75087 FISK JENNIFER 2336 SADDLEBROOK LN ROCKWALL, TX 75087

THOMAS WILLARD L AND PEGGY J 2337 SADDLEBROOK LANE ROCKWALL, TX 75087 WRIGHT MARTY ALLEN & DEBRA KAY 2340 SADDLEBROOK LN ROCKWALL, TX 75087 TROISE GUTHRIE CHASE 2341 SADDLEBROOK LN ROCKWALL, TX 75087

SCHALE WILLIAM AND CORTNEY 2345 SADDLEBROOK LN ROCKWALL, TX 75087 COOK HEIDI AND BRYAN 2348 SADDLEBRROK LN ROCKWALL, TX 75087 JONES BRADLEY K AND SUSAN M 2352 SADDLEBROOK LANE ROCKWALL, TX 75087

COX ROBERT & BEVERLY 2356 SADDLEBROOK LN ROCKWALL, TX 75087 OROZCO ARTHUR 2360 SADDLEBROOK LANE ROCKWALL, TX 75087 HARVEY LEE L AND MARIA J PEREIRA 2361 SADDLEBROOK LANE ROCKWALL, TX 75087

BERGER KEVIN M & DEBBIE R 2364 SADDLEBROOK LN ROCKWALL, TX 75087 PROCTOR CAROLYN 2365 SADDLEBROOK LN ROCKWALL, TX 75087 STELZER WADE L & MISTY M 2368 SADDLEBROOK LN ROCKWALL, TX 75087

GILKINSON DOYLE D & LORA A 2369 SADDLEBROOK LN ROCKWALL, TX 75087 TRUITT PAMELA MARIE & ROBERT EDWIN 2372 SADDLEBROOK LN ROCKWALL, TX 75087 COX GERALD GLEN AND ROSALBA CARRASCO 815 T.L. TOWNSEND SUITE 101 ROCKWALL, TX 75087 Property Owner and/or Resident of the City of Rockwall:

You are hereby notified that the City of Rockwall Planning and Zoning Commission and City Council will consider the following application:

## Z2024-055: SUP for a Detached Garage

Hold a public hearing to discuss and consider a request by Bryan Cook for the approval of a <u>Specific Use Permit (SUP)</u> for a <u>Detached Garage</u> on a one (1) acre parcel of land identified as Lot 13, Block A, Saddlebrook Estates #2 Addition, City of Rockwall, Rockwall County, Texas, zoned Single-Family 16 (SF-16) District, addressed as 2348 Saddlebrook Lane, and take any action necessary.

For the purpose of considering the effects of such a request, the Planning and Zoning Commission will hold a public hearing on <u>Tuesday, December 10, 2024 at 6:00 PM</u>, and the City Council will hold a public hearing on <u>Monday, December 16, 2024 at 6:00 PM</u>. These hearings will be held in the City Council Chambers at City Hall, 385 S. Goliad Street.

As an interested property owner, you are invited to attend these meetings. If you prefer to express your thoughts in writing please return the form to:

#### **Bethany Ross**

Rockwall Planning and Zoning Dept. 385 S. Goliad Street Rockwall, TX 75087

You may also email your comments to the Planning Department at planning@rockwall.com. If you choose to email the Planning Department please include your name and address for identification purposes.

Your comments must be received by Monday, December 16, 2024 at 4:00 PM to ensure they are included in the information provided to the City Council.

Sincerely,

Ryan Miller, AICP

Director of Planning & Zoning





MORE INFORMATION ON THIS CASE CAN BE FOUND AT: https://sites.google.com/site/rockwallplanning/development/development-cases

MOTE WIT OTHER THE CHEE GRAPE TO SHEET TO SHEET THE SHEET SHEET THE SHEET SHEE	
- · - PLEASE RETURN THE BELOW FORM - · - · - · - · - · - · - · - · - · -	
Case No. Z2024-055: SUP for a Detached Garage	
Please place a check mark on the appropriate line below:	
☐ I am in favor of the request for the reasons listed below.	
☐ I am opposed to the request for the reasons listed below.	
Name:	
Address:	

Tex. Loc. Gov. Code, Sec. 211.006 (d) If a proposed change to a regulation or boundary is protested in accordance with this subsection, the proposed change must receive, in order to take effect, the affirmative vote of at least three-fourths of all members of the governing body. The protest must be written and signed by the owners of at least 20 percent of either: (1) the area of the lots or land covered by the proposed change; or (2) the area of the lots or land immediately adjoining the area covered by the proposed change and extending 200 feet from that area.

PLEASE SEE LOCATION MAP OF SUBJECT PROPERTY ON THE BACK OF THIS NOTICE

From:
To:
Ross, Bethany; lanning
Subject:
Case Number: Z2024-055

**Date:** Saturday, December 7, 2024 7:17:37 PM

Bradley K. Jones 2352 Saddlebrook Ln Rockwall, TX 75087

I am in favor of the request below.

Regards, Brad

Sent from my iPad

CAUTION: This email originated from outside of the organization. Do not click links or open attachments unless you recognize the sender and know the content is safe.

CAUTION: This email originated from outside of the organization. Do not click links or open attachments unless you recognize the sender and know the content is safe.

CASE NUMB	ER	Z2024-055			
PLEASE PLACE A CHECK MARK ON THE APPROPRIATE LINE BELOW.  ☑ I am in favor of the request					
□ I am in	☐ I am in opposition of the request				
NAME	John White				
ADDRESS	2332 5	Saddlebrook Ln, Rockwall, TX, 75087, USA			
PLEASE PROVIDE ANY ADDITIONAL INFORMATION CONCERNING YOUR SUPPORT OR OPPOSITION TO THE REQUEST.					
N/A					
PLEASE CH	ECK AL	L THAT APPLY.			
✓ I live ne	☑ I live nearby the proposed Zoning or Specific Use Permit (SUP) request.				
☐ I work n	☐ I work nearby the proposed Zoning or Specific Use Permit (SUP) request.				
☐ I own p	roperty i	nearby the proposed Zoning or Specific Use Permit (	SUP) request.		
□ I own a	☐ I own a business nearby the proposed Zoning or Specific Use Permit (SUP) request.				
□ Other:					
HOW DID YOU HEAR ABOUT THIS ZONING OR SPECIFIC USE PERMIT (SUP) REQUEST?					
✓ I receive	☑ I received a property owner notification in the mail				
☐ I read a	☐ I read about the request on the City's website				
□ I saw a	☐ I saw a zoning sign on the property				
☐ I read a	☐ I read about the request in the Rockwall Herald Banner				
☐ My neig	☐ My neighbors told me about the request				
☐ Other:	□ Other:				

CASE NUM	<b>IBER</b> Z2024-055		
_	LACE A CHECK MARK ON THE APPROPRIATE LINE BELOW.  In favor of the request		
□ I am in	n opposition of the request		
NAME	Marty Wright		
ADDRESS	2340 Saddlebrook Ln, Rockwall, TX, 75087, USA		
PLEASE PR	ROVIDE ANY ADDITIONAL INFORMATION CONCERNING YOUR SUPPORT OR OPPOSITION TO THE REQUEST.		
	or of the detached garage Mr Cook is requesting to build. I live across the street and have a metal detached garage myself. Knowing whatever he builds you can rest assured it will be first class and an asset to the neighborhood.		
PLEASE CHECK ALL THAT APPLY.			
☑ I live n	nearby the proposed Zoning or Specific Use Permit (SUP) request.		
☐ I work	nearby the proposed Zoning or Specific Use Permit (SUP) request.		
□ I own p	property nearby the proposed Zoning or Specific Use Permit (SUP) request.		
□ I own a	☐ I own a business nearby the proposed Zoning or Specific Use Permit (SUP) request.		
☐ Other:			
HOW DID Y	OU HEAR ABOUT THIS ZONING OR SPECIFIC USE PERMIT (SUP) REQUEST?		
☑ I receiv	ived a property owner notification in the mail		
□ I read	about the request on the City's website		
□ I saw a	a zoning sign on the property		
□ I read	about the request in the Rockwall Herald Banner		
☐ My nei	eighbors told me about the request		
☐ Other:			

Property Owner and/or Resident of the City of Rockwall:

You are hereby notified that the City of Rockwall Planning and Zoning Commission and City Council will consider the following application:

#### Z2024-055: SUP for a Detached Garage

Hold a public hearing to discuss and consider a request by Bryan Cook for the approval of a <u>Specific Use Permit (SUP)</u> for a <u>Detached Garage</u> on a one (1) acre parcel of land identified as Lot 13, Block A, Saddlebrook Estates #2 Addition, City of Rockwall, Rockwall County, Texas, zoned Single-Family 16 (SF-16) District, addressed as 2348 Saddlebrook Lane, and take any action necessary.

For the purpose of considering the effects of such a request, the Planning and Zoning Commission will hold a public hearing on <u>Tuesday, December 10, 2024 at 6:00 PM</u>, and the City Council will hold a public hearing on <u>Monday, December 16, 2024 at 6:00 PM</u>. These hearings will be held in the City Council Chambers at City Hall, 385 S. Goliad Street.

As an interested property owner, you are invited to attend these meetings. If you prefer to express your thoughts in writing please return the form to:

#### **Bethany Ross**

Rockwall Planning and Zoning Dept. 385 S. Goliad Street Rockwall, TX 75087

You may also email your comments to the Planning Department at planning@rockwall.com. If you choose to email the Planning Department please include your name and address for identification purposes.

Your comments must be received by Monday, December 16, 2024 at 4:00 PM to ensure they are included in the information provided to the City Council.

Sincerely,

Ryan Miller, AICP

Director of Planning & Zoning





MORE INFORMATION ON THIS CASE CAN BE FOUND AT: https://sites.google.com/site/rockwallplanning/development/development-cases

PLEASE RETURN THE BELOW FORM

Case No. Z2024-055: SUP for a Detached Garage

Please place a check mark on the appropriate line below:

I am in favor of the request for the reasons listed below.

I am opposed to the request for the reasons listed below.

Name:

Schale

Address:

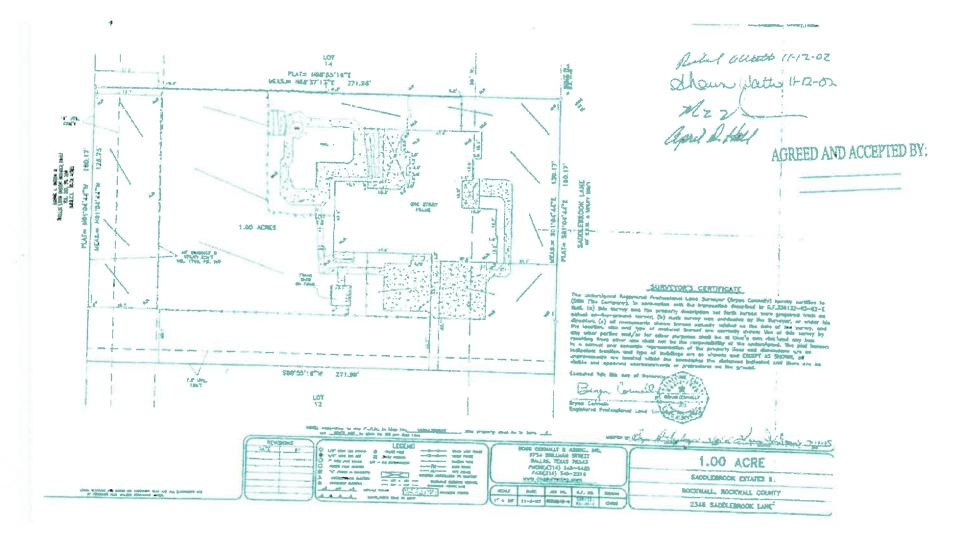
Saddlebrook

Tex. Loc. Gov. Code, Sec. 211.006 (d) If a proposed change to a regulation or boundary is protested in accordance with this subsection, the proposed change must receive, in order to take effect, the affirmative vote of at least three-fourths of all members of the governing body. The protest must be written and signed by the owners of at least 20 percent of either: (1) the area of the lots or land covered by the proposed change; or (2) the area of the lots or land immediately adjoining the area covered by the proposed change and extending 200 feet from that area.

PLEASE SEE LOCATION MAP OF SUBJECT PROPERTY ON THE BACK OF THIS NOTICE

Tex. Loc. Gov. Code, Sec. 211.006 (d) If a proposed change to a regulation or boundary is protested in accordance with this subsection, the proposed change must receive, in order to take effect, the affirmative vote of at least three-fourths of all members of the governing body. The protest must be written and signed by the owners of at least 20 percent of either: (1) the area of the lots or land covered by the proposed change; or (2) the area of the lots or land immediately adjoining the area covered by the proposed change and extending 200 feet from that area.

PLEASE SEE LOCATION MAP OF SUBJECT PROPERTY ON THE BACK OF THIS NOTICE



# T-47 RESIDENTIAL REAL PROPERTY AFFIDAVIT DIFIED AS APPROPRIATE FOR COMMERCIAL TRANSACTIONS) Name of Affiant(s): Stephen John Griffin and Richard Allen James Address of Affiant: 2348 Saddlebrook Description of Property 2348 Saddlebrook Lane, Rockwall, TX 75087 Texas County Rockwall "Title Company" as used herein is the Title Insurance Company whose policy of title insurance is usued in reliance upon the statements contained herein.

me being sworn, stated We are the owners of the Property. (Or state other basis for knowledge by Affiant(s) of the Property, such as lease, management, neighbor, etc. For example, "Affiant is the manager of the Property for the record title owners.")

, personally appeared Affiant(s) who after by

We are familiar with the property and the improvements located on the Property.

Before me, the undersigned notary for the State of Texas

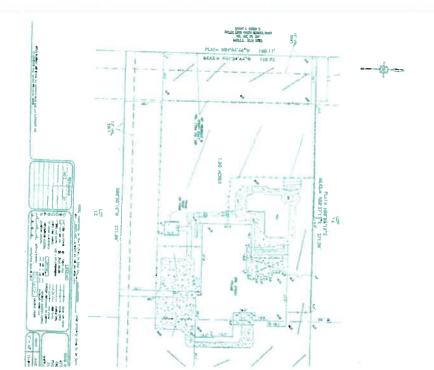
- We are closing a transaction requiring title insurance and the proposed insured owner or lender has requested area and boundary coverage in the title insurance policy(ies) to be issued in this transaction. We understand that the Title Company may make exceptions to the coverage of the title insurance as Title Company may deem appropriate. We understand that the owner of the property, if the current transaction is a sale, may request a similar amendment to the area and boundary coverage in the Owner's Policy of Title Insurance transaction of the property. Title Insurance upon payment of the promulgated premium
- To the best of our actual knowledge and belief, since \_
  - construction projects such as new structures, additional buildings, rooms, garages, swimming pools or other permanent improvements or fixtures;
  - changes in the location of boundary fences or boundary walls;
  - construction projects on immediately adjoining property(ies) which encroach on the Property;
  - conveyances, replattings, easement grants and/or easement dedications (such as a utility line) by any party affecting the Property.

- EXCEPT for the following (If None, fasert "None" Below:) Riddle provide note from and below fool

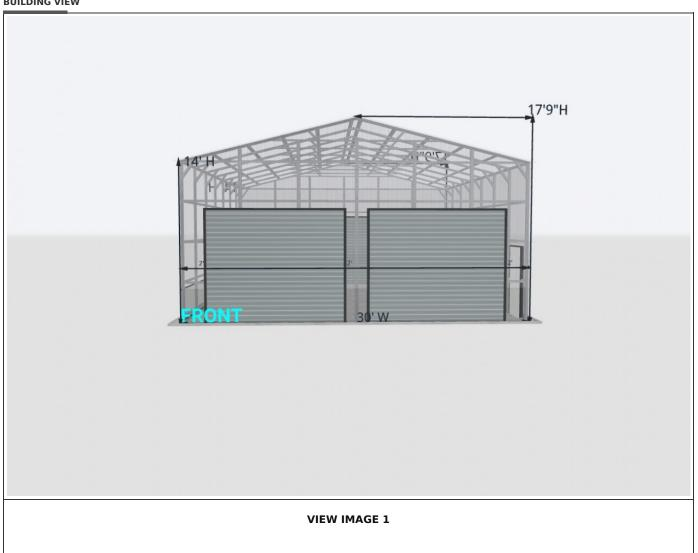
  Add 44 force amount pro-1

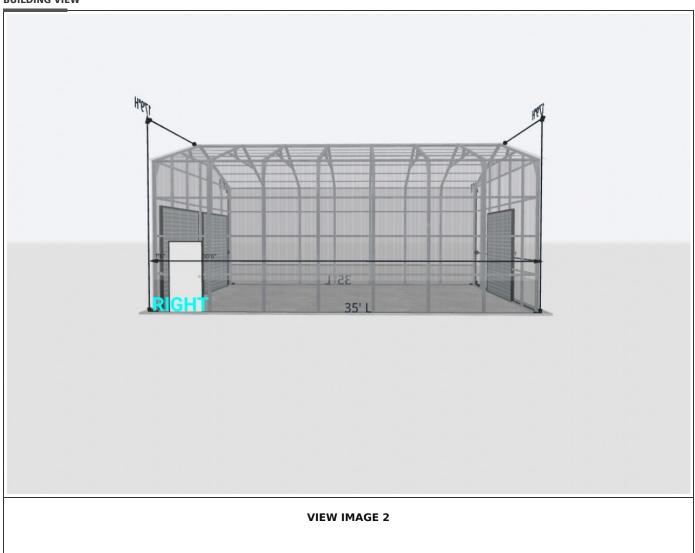
  5. We understand that Title Company is relying on the truthfulness of the statements made in this affided to provide the area and boundary coverage and upon the evidence of the existing real property survey of the Property. This Affidavit is not made for the benefit of any other parties and this Affidavit does not constitute a warrant! To exercise a of the location of improvements. constitute a warranty or guarantee of the location of improvements.
- We understand that we have no liability to Title Company that will issue the policy(ies) should the information in this Affidavit be incorrect other than information that we personally know to be incorrect information. and which we do not disclose to the Title Company.

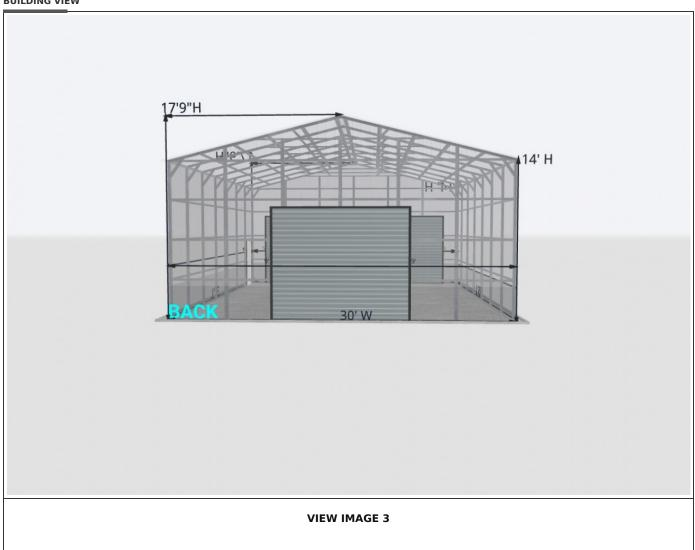
SUBSCRIBED this otos Rockwall 2701 Survey Bloge, Suite #109 209 Rockwall, TX 75032 972-

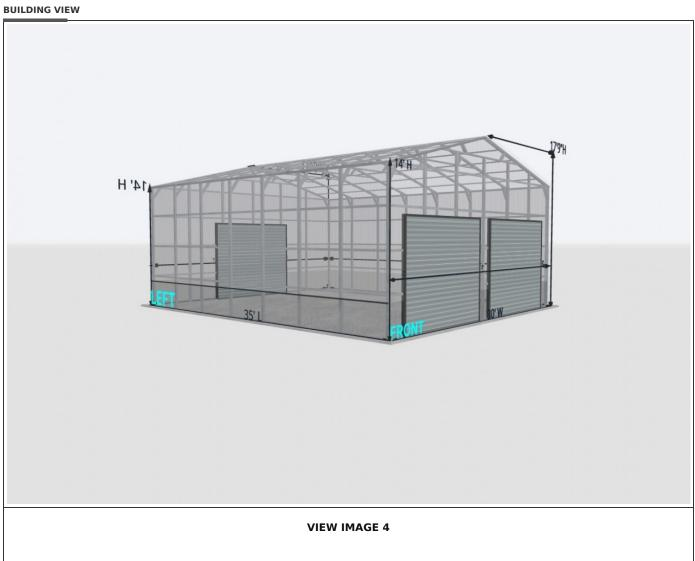


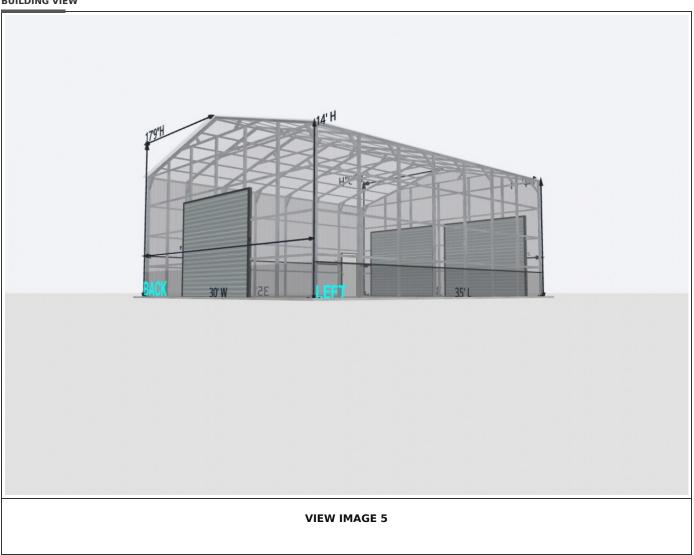

















## **CITY OF ROCKWALL**

# **ORDINANCE NO. 25-XX**

# SPECIFIC USE PERMIT NO. <u>S-3XX</u>

AN ORDINANCE OF THE CITY COUNCIL OF THE CITY OF ROCKWALL, TEXAS, AMENDING THE UNIFIED DEVELOPMENT CODE (UDC) [ORDINANCE NO. 20-02] OF THE CITY OF ROCKWALL, ROCKWALL COUNTY, TEXAS, AS PREVIOUSLY AMENDED, SO AS TO GRANT A SPECIFIC USE PERMIT (SUP) FOR DETACHED GARAGE AND FOR MORE ACCESSORY STRUCTURES THAN PERMITTED ON A ONE (1) ACRE PARCEL OF LAND IDENTIFIED AS LOT 13, BLOCK A, SADDLEBROOK ESTATES #2 ADDITION, CITY OF ROCKWALL, ROCKWALL COUNTY, TEXAS, ZONED SINGLE-FAMILY 16 (SF-16) DISTRICT, ADDRESSED AS 2348 SADDLEBROOK LANE, CITY ROCKWALL. ROCKWALL COUNTY, TEXAS, AND SPECIFICALLY DESCRIBED AND DEPICTED IN EXHIBIT 'A' OF THIS ORDINANCE; PROVIDING FOR SPECIAL CONDITIONS; PROVIDING FOR A PENALTY OF FINE NOT TO EXCEED THE SUM OF TWO THOUSAND DOLLARS (\$2,000.00) FOR EACH OFFENSE; PROVIDING FOR A SEVERABILITY CLAUSE; PROVIDING FOR A REPEALER CLAUSE; PROVIDING FOR AN EFFECTIVE DATE.

WHEREAS, the City has received a request from Bryan Cook for the approval of a Specific Use Permit (SUP) for a *Detached Garage* and for More Accessory Structures than Permitted on a one (1) acre parcel of land being identified as Lot 13, Block A, Saddlebrook Estates #2 Addition, City of Rockwall, Rockwall County, Texas, zoned Single-Family 16 (SF-16) District, addressed as 2348 Saddlebrook Lane, and being more specifically described and depicted in *Exhibit 'A'* of this ordinance, which herein after shall be referred to as the *Subject Property* and incorporated by reference herein; and

**WHEREAS**, the Planning and Zoning Commission of the City of Rockwall and the governing body of the City of Rockwall, in compliance with the laws of the State of Texas and the ordinances of the City of Rockwall, have given the requisite notices by publication and otherwise, and have held public hearings and afforded a full and fair hearing to all property owners generally, and to all persons interested in and situated in the affected area and in the vicinity thereof, the governing body in the exercise of its legislative discretion has concluded that the Unified Development Code (UDC) [Ordinance No. 20-02] of the City of Rockwall should be amended as follows:

NOW, THEREFORE, BE IT ORDAINED by the City Council of the City of Rockwall, Texas;

**SECTION 1.** That the Unified Development Code (UDC) [*Ordinance No. 20-02*] of the City of Rockwall, as heretofore amended, be and the same is hereby amended so as to grant a Specific Use Permit (SUP) for a *Detached Garage* in accordance with Article 04, *Permissible Uses*, of the Unified Development Code (UDC) [*Ordinance No. 20-02*] on the *Subject Property*; and,

**SECTION 2.** That the Specific Use Permit (SUP) shall be subject to the requirements set forth in Subsection 03.01, *General Residential District Standards*; Subsection 03.06, *Single-Family 16 (SF-16) District*; and Subsection 07.04, *Accessory Structure Development Standards*, of Article 05, *District Development Standards*, of the Unified Development Code (UDC) [Ordinance No. 20-

Z2024-055: SUP for a *Detached Garage* at 2348 Saddlebrook Lane
Ordinance No. 25-XX; SUP # S-3XX

02] -- as heretofore amended and may be amended in the future -- and with the following conditions:

## 2.1 OPERATIONAL CONDITIONS

The following conditions pertain to the construction of a *Detached Garage* on the *Subject Property* and conformance to these operational conditions is required for continued operation:

- 1) The development of the *Subject Property* shall generally conform to the <u>Site Plan</u> as depicted in *Exhibit* 'B' of the Specific Use Permit (SUP) ordinance.
- 2) The construction of a *Detached Garage* on the *Subject Property* shall generally conform to the *Building Elevations* depicted in *Exhibit 'C'* of the Specific Use Permit (SUP) ordinance.
- 3) The *Detached Garage* shall not exceed a maximum size of 1,100 SF.
- 4) The applicant will be required to obtain a building permit for the existing accessory building prior to the issuance of a building permit for the *Detached Garage*.
- 5) The subject property shall be limited to a maximum of three (3) accessory structures.
- 6) The maximum height of the *Detached Garage* shall not exceed a total height of 16-feet as measured to midpoint of the pitched roof.
- 7) The *Detached Garage* shall not be sold or conveyed separately from the single-family home without meeting the requirements of the zoning district and subdivision ordinance.

# 2.2 COMPLIANCE

Approval of this ordinance in accordance with Subsection 02.02, *Specific Use Permits (SUP)* of Article 11, *Development Applications and Review Procedures*, of the Unified Development Code (UDC) will require the *Subject Property* to comply with the following:

- 1) Upon obtaining a *Building Permit*, should the contractor or property owner operating under the guidelines of this ordinance fail to meet the minimum operational requirements set forth herein and outlined in the Unified Development Code (UDC), the City may (*after proper notice*) initiate proceedings to revoke the Specific Use Permit (SUP) in accordance with Subsection 02.02(F), *Revocation*, of Article 11, *Development Applications and Revision Procedures*, of the Unified Development Code (UDC) [*Ordinance No. 20-02*].
- **SECTION 3.** That the official zoning map of the City be corrected to reflect the changes in zoning described herein.
- **SECTION 4.** That all ordinances of the City of Rockwall in conflict with the provisions of this ordinance be, and the same are hereby repealed to the extent of that conflict.
- **SECTION 5.** Any person, firm, or corporation violating any of the provisions of this ordinance shall be deemed guilty of a misdemeanor and upon conviction shall be punished by a penalty of fine not to exceed the sum of *TWO THOUSAND DOLLARS* (\$2,000.00) for each offence and each and every day such offense shall continue shall be deemed to constitute a separate offense.

Z2024-055: SUP for a *Detached Garage* at 2348 Saddlebrook Lane
Ordinance No. 25-XX; SUP # S-3XX

**SECTION 6.** If any section or provision of this ordinance or the application of that section or provision to any person, firm, corporation, situation or circumstance is for any reason judged invalid, the adjudication shall not affect any other section or provision of this ordinance or the application of any other section or provision to any other person, firm, corporation, situation or circumstance, and the City Council declares that it would have adopted the valid portions and applications of the ordinance without the invalid parts and to this end the provisions of this ordinance shall remain in full force and effect.

**SECTION 7.** That this ordinance shall take effect immediately from and after its passage.

PASSED AND APPROVED BY THE CITY COUNCIL OF THE CITY OF ROCKWALL, TEXAS, THIS THE 6<sup>TH</sup> DAY OF JANUARY, 2025.

	Trace Johannesen, Mayor
ATTEST:	
Kristy Teague, City Secretary	
APPROVED AS TO FORM:	3 0
Frank J. Garza, City Attorney	
1 <sup>st</sup> Reading: <u>December 16, 2024</u>	
2 <sup>nd</sup> Reading: January 6, 2025	

Page | 3

# Exhibit 'A' Location Map and Legal Description

<u>Address:</u> 2348 Saddlebrook Lane <u>Legal Description:</u> Lot 13, Block A, Saddlebrook Estates #2 Addition



Z2024-055: SUP for a *Detached Garage* at 2348 Saddlebrook Lane Ordinance No. 25-XX; SUP # S-3XX

Page | 4

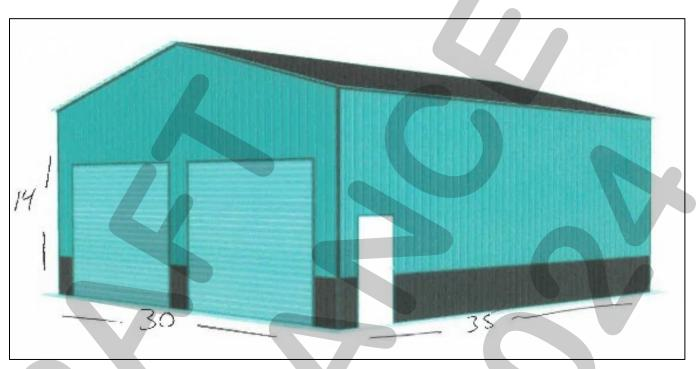
Exhibit 'B':
Site Plan

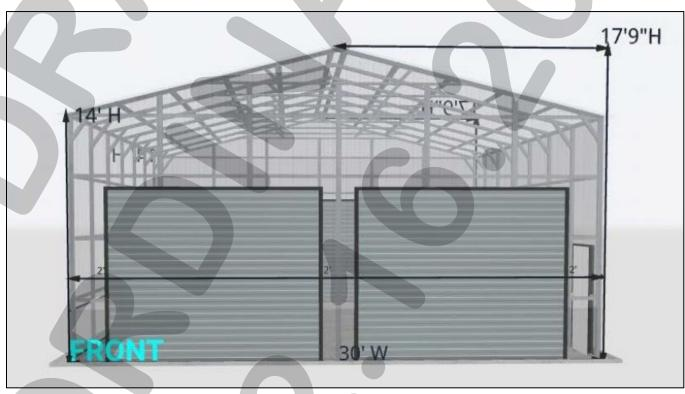


Z2024-055: SUP for a *Detached Garage* at 2348 Saddlebrook Lane Ordinance No. 25-XX; SUP # S-3XX

Page | 5

Exhibit 'C':
Building Elevations




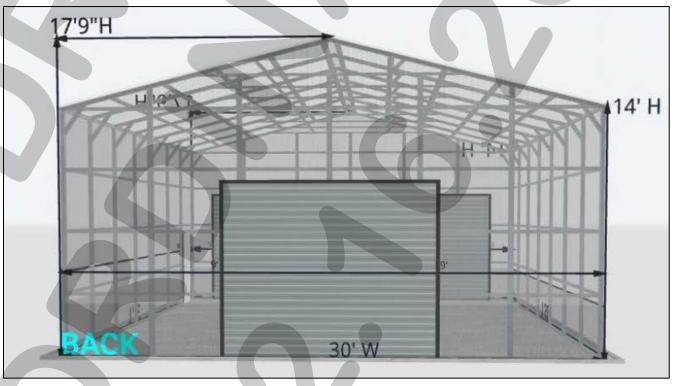


Z2024-055: SUP for a *Detached Garage* at 2348 Saddlebrook Lane Ordinance No. 25-XX; SUP # S-3XX

Page | 6

Exhibit 'C':
Building Elevations





Z2024-055: SUP for a *Detached Garage* at 2348 Saddlebrook Lane Ordinance No. 25-XX; SUP # S-3XX

Page | 7



385 S. GOLIAD STREET • ROCKWALL, TX 75087 PHONE: (972) 771-7745 • EMAIL: PLANNING@ROCKWALL.COM

TO: Mayor and City Council DATE: December 16, 2024

APPLICANT: Michael Jaquette; CED Rockwall

CASE NUMBER: Z2024-057; Specific Use Permit for 1915 Alpha Drive

# **SUMMARY**

Hold a public hearing to discuss and consider a request by Michael Jaquette of CED Rockwall on behalf of QA Logistics Rockwall, LP for the approval of a <u>Specific Use Permit (SUP)</u> for <u>General Retail Store</u> in conjunction with a <u>Wholesale Showroom Facility</u> on a portion of a larger 5.1292-acre parcel of land identified Lot 2, Block D, Ellis Centre #2 Addition, City of Rockwall, Rockwall County, Texas, zoned Light Industrial (LI) District, addressed as 1915 Alpha Drive, and take any action necessary.

# **BACKGROUND**

The subject property was annexed into the City of Rockwall on September 5, 1960 by *Ordinance No. 60-02*. At the time of annexation, the subject property was zoned Agricultural (AG) District. On November 7, 1983, the City Council approved a zoning case [Case No. PZ1983-035] that changed the zoning on the subject property from Agricultural (AG) District to Light Industrial (LI) District. On June 4, 2018, the City Council approved a replat [Case No. P2018-015] that establish the subject property as Lot 1, Block D, Ellis Centre #2 Addition. On November 12, 2019, the Planning and Zoning Commission approved a site plan [Case No. SP2019-040] to allow the construction of three (3) multi-tenant industrial buildings on the subject property.

## **PURPOSE**

The applicant -- Michael Jaquette of CED Rockwall -- is requesting the approval of a Specific Use Permit (SUP) to allow a General Retail Store in a Light Industrial (LI) District on the subject property.

# **ADJACENT LAND USES AND ACCESS**

The subject property is addressed as 1915 Alpha Drive. The land uses adjacent to the subject property are as follows:

North: Directly north of the subject property is a vacant 71.9480-acre tract of land (i.e. Tract 20-2 of the A. Hanna Survey, Abstract No. 99) zoned Light Industrial (LI) District. Beyond this is Justin Road, which is classified as a A4D (i.e. arterial, four [4] lane, divided roadway) on the City's Master Thoroughfare Plan contained in the OURHometown Vision 2040 Comprehensive Plan.

South: Directly south of the subject property are six (6) parcels of land (i.e. Lots 2AR, 2B-R, 7, Block C, Ellis Centre #2 Addition; Lot 1, Block C, Ellis Centre Addition; Lot 1, Block A, Emerus Emergency Hospital Addition) that make up the remainder of the Ellis Centre #2 Addition, the Ellis Centre Addition, and the Emerus Emergency Hospital Addition. All of these properties are zoned Light Industrial (LI) District. Beyond this is the westbound Frontage Road for IH-30, followed by the main lanes of IH-30, and the eastbound Frontage Road for IH-30.

East: Directly east of the subject property is a 3.8730-acre parcel of land (i.e. Lot 1, Rockwall Industrial Foundation Addition) developed with five (5) multi-tenant industrial buildings. Beyond this is Industrial Boulevard, which is classified as a M4U (i.e. major collector, four [4] lane, undivided roadway) on the City's Master Thoroughfare Plan contained in the OURHometown Vision 2040 Comprehensive Plan. Following this is a 17.719-acre parcel of land (i.e. Lot 2, Rockwall Industrial Foundation Addition) developed with five (5) multi-tenant industrial buildings. East

of this is a vacant 37.487-acre tract of land (i.e. Tract 3 of the A. Hanna Survey, Abstract No. 99). All of these properties are zoned Light Industrial (LI) District.

West:

Directly west of the subject property is the terminus of Alpha Drive, which is identified as a R2 (*i.e. residential, two [2] lane, undivided roadway*) on the Master Thoroughfare Plan contained in the OURHometown Vision 2040 Comprehensive Plan. Beyond this is a 1.8907-acre parcel of land (*i.e. Lot 3, Block D, Ellis Centre #2 Addition*) developed with a 12,000 SF industrial building, zoned Light Industrial (LI) District. Following this is a 41.649-acre parcel of land (*i.e. Lot 1, Block 1, Herman E. Utley Middle School Addition*) developed with Herman E. Utley Middle School, zoned Agricultural (AG) District.

MAP 1: LOCATION MAP YELLOW: SUBJECT PROPERTY



# CHARACTERISTICS OF THE REQUEST

The applicant has submitted an application and a zoning exhibit requesting a Specific Use Permit (SUP) for a *General Retail Store* on the subject property. According to the Rockwall Central Appraisal District (RCAD) there is an existing 50,400 SF multi-tenant industrial building situated on the subject property. Within this building the applicant is leasing a 6,213 SF space for their *Wholesale Showroom Facility*, which engages in the wholesale – *primarily to contractors* -- of electrical components and parts. As part of the applicant's operations, they sell Personal Protective Equipment (PPE) and individually packaged goods in the entry lobby. This component of the business is open to both contractors and the general public. Given this, the applicant is requesting to include an 812 SF *General Retail Store* as part of their *Wholesale Showroom Facility*. Staff has included all of the applicant's submitted materials in the attached packet for the Planning and Zoning Commission and City Council's review.

# **CONFORMANCE WITH THE CITY'S CODES**

Subsection 02.01(F), Retail and Personal Service Land Uses, of Article 13, Definitions, of the Unified Development Code (UDC), defines a General Retail Store as "(a) facility or area for the retail sale of general merchandise or food to the public for

direct consumption and not for wholesale." In this case, the applicant's proposed use falls under this classification. According to the *Permissible Use Charts* contained in Article 04, *Permitted Uses*, of the Unified Development Code (UDC), a *General Retail Store* requires a Specific Use Permit (SUP) in a Light Industrial (LI) District. The purpose of this requirement is to acknowledge that the *General Retail Store* land use is <u>not</u> appropriate within all of the City's light industrial areas, and that the City Council should have discretionary oversite with regard to this land use and their impacts within these types of districts.

# **STAFF ANALYSIS**

According to Subsection 02.02, Specific Use Permits (SUP), of Article 11, Development Applications and Review Procedures, of the Unified Development Code (UDC), "(t)he purpose of a Specific Use Permit (SUP) is to allow discretionary consideration of certain uses that would typically be considered incompatible within certain locations of a zoning district." In review of the surrounding land uses, they are not all typical light industrial land uses (i.e. Manufacturing, Fabrication, Warehouse/Distribution, etc.), and include land uses such as Office, Animal Boarding, and a Gym. Based on this, the proposed General Retail Store would not be the only deviation from traditional light industrial land uses. In addition, the applicant has indicated that their primary customers for the General Retail Store will be contractors picking up Wholesale orders and not the general public. All that being said, the approval of a Specific Use Permit (SUP) is a discretionary decision for the City Council pending a recommendation from the Planning and Zoning Commission.

# **OURHOMETOWN VISION 2040 COMPREHENSIVE PLAN**

According to the *Land Use Plan* contained in the OURHometown Vision 2040 Comprehensive Plan, the subject is situated within the *IH-30 Corridor District*. This district is composed primarily of a *Special Commercial Corridor (SC)*. The *IH-30 Corridor District* classifies the *SC* into three (3) zones: *Preservation Zone*, *Transitional Zone*, and *Opportunity Zone*. In this case, the subject property is located within the *Transitional Zone*, which is defined as "(a) segment of the existing corridor that is currently underutilized due to incompatible land uses, building design, commercial densities, and/or land uses that do not maximize tax potential." That being said, the proposed *General Retail Store* is located within a new multi-tenant light industrial building that now better maximizes the tax potential. It is at the discretion of the Planning and Zoning Commission and City Council if the proposed *General Retail Store* meets the *District Strategies* outlined within the OURHometown Vision 2040 Comprehensive Plan.

# **NOTIFICATIONS**

On November 21, 2024, staff mailed 15 notices to property owners and occupants within 500-feet of the subject property. In addition, there were no Homeowner's Association (HOA) within 1,500-feet of the subject property participating in the Neighborhood Notification Program. Additionally, staff posted a sign on the subject property, and advertised the public hearings in the Rockwall Herald Banner as required by the Unified Development Code (UDC). Staff has received no notices in favor or opposed to the applicant's request.

# **CONDITIONS OF APPROVAL**

If the City Council chooses to approve the applicant's request for a Specific Use Permit (SUP) for a *General Retail Store* within a Light Industrial (LI) District, then staff would propose the following conditions of approval:

- (1) The applicant shall be responsible for maintaining compliance with the operational conditions contained in the SUP ordinance and which are detailed as follows:
  - (a) The development of the *Subject Property* shall generally conform to the *Floor Plan* as depicted in *Exhibit 'B'* of this ordinance; and
  - (b) The General Retail Store shall not occupy more 812 SF of the 6,213 SF Wholesale Showroom Facility.
- (2) Any construction resulting from the approval of this zoning change shall conform to the requirements set forth by the Unified Development Code (UDC), the International Building Code (IBC), the Rockwall Municipal Code of Ordinances, city adopted engineering and fire codes and with all other applicable regulatory requirements administered and/or enforced by the state and federal government.

PLANNING AND ZONING COMMISSION
On December 10, 2024, the Planning and Zoning Commission approved a motion to recommend approval of the SUP by a vote of 6-0, with Commissioner Conway absent.

DEVELOPMENT APPLICATION
City of Rockwall
Planning and Zoning Department

PLANNING & ZONING CASE NO.
NOTE: THE APPLICATION IS NOT CONSIDERED ACCEPTED BY THE CITY UNTIL THE PLANNING DIRECTOR AND CITY ENGINEER HAVE SIGNED BELOW.
DIRECTOR OF PLANNING:

385 S. Goliad Street Rockwall, Texas 75087	DIRECTOR OF PLANNING:  CITY ENGINEER:				
PLEASE CHECK THE APPROPRIATE BOX BELOW TO INDICATE THE T  PLATTING APPLICATION FEES:  MASTER PLAT (\$100.00 + \$15.00 ACRE) 1  PRELIMINARY PLAT (\$200.00 + \$15.00 ACRE) 1  FINAL PLAT (\$300.00 + \$20.00 ACRE) 1  REPLAT (\$300.00 + \$20.00 ACRE) 1  AMENDING OR MINOR PLAT (\$150.00)  PLAT REINSTATEMENT REQUEST (\$100.00)  SITE PLAN APPLICATION FEES:  SITE PLAN (\$250.00 + \$20.00 ACRE) 1  AMENDED SITE PLAN/ELEVATIONS/LANDSCAPING PLAN (\$100.00)	ZONING APPLICATION FEES:  ZONING CHANGE (\$200.00 + \$15.00 ACRE) 1  SPECIFIC USE PERMIT (\$200.00 + \$15.00 ACRE) 1  PD DEVELOPMENT PLANS (\$200.00 + \$15.00 ACRE) 1  OTHER APPLICATION FEES:  TREE REMOVAL (\$75.00)  VARIANCE REQUEST/SPECIAL EXCEPTIONS (\$100.00) 2  NOTES:  IN DETERMINING THE FEE, PLEASE USE THE EXACT ACREAGE WHEN MULTIPLYING BY THE PER ACRE AMOUNT. FOR REQUESTS ON LESS THAN ONE ACRE, ROUND UP TO ONE (1) ACRE.				
PROPERTY INFORMATION [PLEASE PRINT]					
ADDRESS 1915 Alpha Dr. Suite 400, Rockwal	TX 75087				
SUBDIVISION Ellis Centere-2	LOT 2 BLOCK D				
GENERAL LOCATION Gamma Ct and Alpha Dr					
ZONING, SITE PLAN AND PLATTING INFORMATION (	PLEASE PRINTI				
CURRENT ZONING Light Industrial	CURRENT USE Shell Space / New Construction				
PROPOSED ZONING Warehouse / retail space	PROPOSED USE Electrical supply Warehouse/retail showroom				
ACREAGE <1 acre LOTS [CUR	RENT] LOTS [PROPOSED]				
	DGE THAT DUE TO THE PASSAGE OF <u>HB3167</u> THE CITY NO LONGER HAS FLEXIBILITY WITH MY OF STAFF'S COMMENTS BY THE DATE PROVIDED ON THE DEVELOPMENT CALENDAR WILL				
OWNER/APPLICANT/AGENT INFORMATION [PLEASE PR	INT/CHECK THE PRIMARY CONTACT/ORIGINAL SIGNATURES ARE REQUIRED]				
OWNER QUE LANTICS PARAMEL LP	APPLICANT CEO ROCKINGO				
CONTACT PERSON MASSAGE Housen	CONTACT PERSON MICHAEL JAQUETTE				
ADDRESS 1200   N CENTRAL EX					
SUITE 200	DALLWAY TO TENST				
CITY, STATE & ZIP DALLAS, TX 75243	OIT, OIAIE & ZII				
PHONE 972 - 415-4911	PHONE 714-474-3151				
E-MAIL MARSHALL @ MTCAP. COM	E-MAIL MJAQUETTECCEORGEMIL. CON				
NOTARY VERIFICATION [REQUIRED] BEFORE ME, THE UNDERSIGNED AUTHORITY, ON THIS DAY PERSONALLY API STATED THE INFORMATION ON THIS APPLICATION TO BE TRUE AND CERTIFIE					
\$215.00 TO COVER THE COST OF THIS APPLICATION, 2024. BY SIGNING THIS APPLICATION,	,				
GIVEN UNDER MY HAND AND SEAL OF OFFICE ON THIS THE TAY DAY OF	Notary ID #130212349				
OWNER'S SIGNATURE DILLUM 28 2027					

DEVELOPMENT APPLICATION • CITYLOF ROCKWALL • 385 SOUTH GOLIAD STREET • ROCKWALL, TX 75087 • [P] (972) 771-7749





# City of Rockwall Planning & Zoning Department 385 S. Goliad Street

Rockwall, Texas 75087 (P): (972) 771-7745 (W): www.rockwall.com

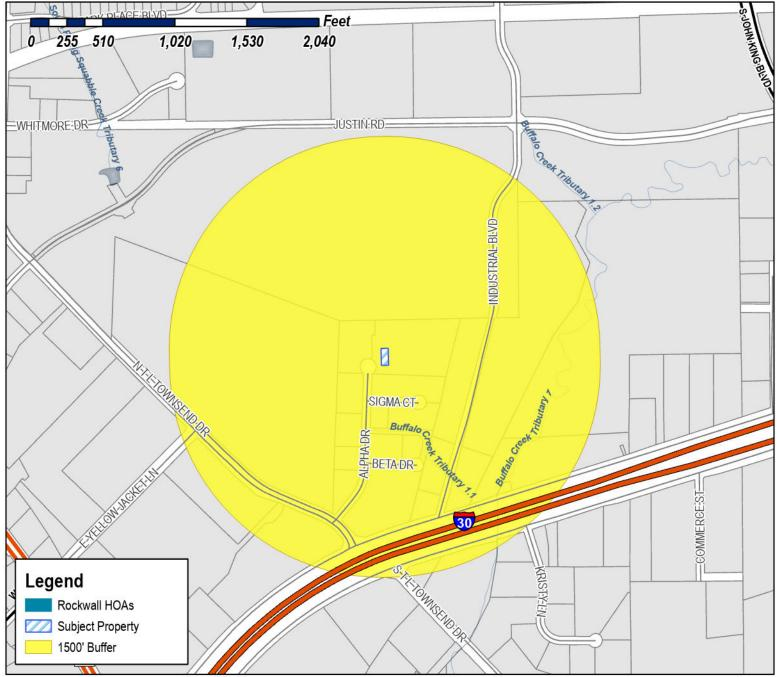
The City of Rockwall GIS maps are continually under development and therefore subject to change without notice. While we endeavor to provide timely and accurate information, we make no guarantees. The City of Rockwall makes no warranty, express or implied, including warranties of merchantability and fitness for a particular purpose. Use of the information is the sole responsibility of the user.





The City of Rockwall GIS maps are continually under development and therefore subject to change without notice. While we endeavor to provide timely and accurate information, we make no guarantees. The City of Rockwall makes no warranty, express or implied, including warranties of merchantability and fitness for a particular purpose. Use of the information is the sole responsibility of the user.





Case Number: Z2024-057

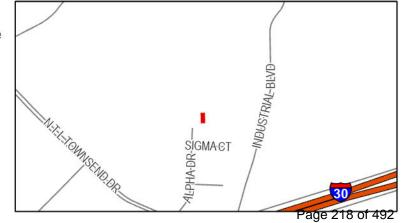
Case Name: SUP for a Warehouse/ Retail Store

Case Type: Zoning

Zoning: Light Industrial (LI) District
1915 Alpha Drive Suite 140

Date Saved: 11/19/2024

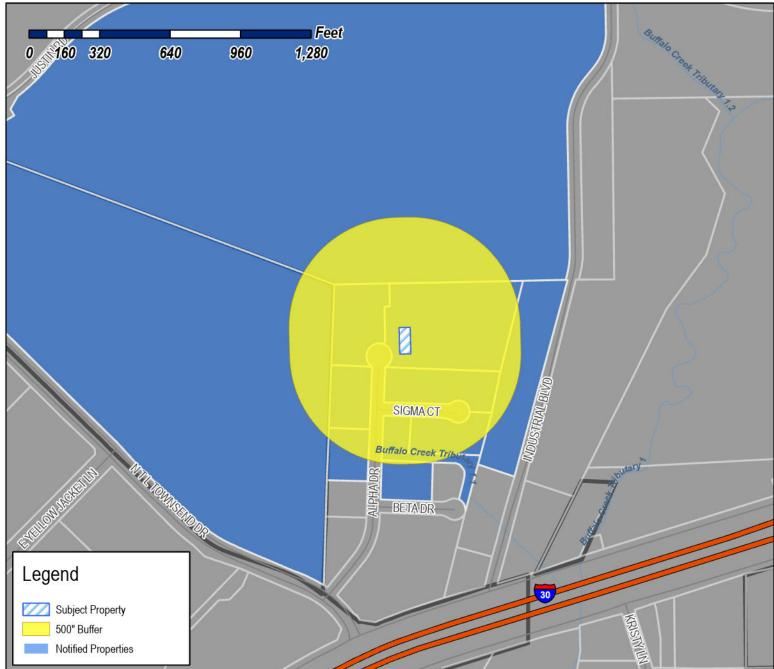
For Questions on this Case Call (972) 771-7745





The City of Rockwall GIS maps are continually under development and therefore subject to change without notice. While we endeavor to provide timely and accurate information, we make no guarantees. The City of Rockwall makes no warranty, express or implied, including warranties of merchantability and fitness for a particular purpose. Use of the information is the sole responsibility of the user.





Case Number: Z2024-057

Case Name: SUP for a Warehouse/ Retail Store

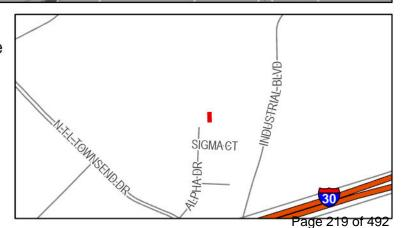
Case Type: Zoning

Zoning: Light Industrial (LI) District

Case Address: 1915 Alpha Drive Suite 140

Date Saved: 11/19/2024

For Questions on this Case Call: (972) 771-7745



RESIDENT 1197 T L TOWNSEND DR ROCKWALL, TX 75087 QA LOGISTICS ROCKWALL LP C/O ATCAP PARTNERS LLC 12001 N CENTRAL EXPY STE 200 DALLAS, TX 75243

RESIDENT 1203 BETA CT ROCKWALL, TX 75087

RESIDENT 1203 SIGMA CT ROCKWALL, TX 75087 MITCHELL II LTD 1208 SIGMA CT ROCKWALL, TX 75087 ELLIS RICHARD M III AND
DAVID M ELLIS AND JODY M ELLIS AND CHARLES
M ELLIS
1223 WATERSIDE CIR
DALLAS, TX 75218

SVEA INDUSTRIAL II LLC 12333 SOWDEN RD STE B HOUSTON, TX 77080 RESIDENT 1905 ALPHA CT ROCKWALL, TX 75087 CANINE PROPERTIES LLC 1920 ALPHA DR ROCKWALL, TX 75087

RESIDENT 1930 ALPHA DR ROCKWALL, TX 75087 RESIDENT 2005 INDUSTRIAL ROCKWALL, TX 75087

BASK INVESTMENTS LLC 401 COLUMBIA DR ROCKWALL TX 75032

ROCKWALL STEEL CO PO BOX 159 ROCKWALL, TX 75087 SPEC AERO PROPERTIES LP PO BOX 683 GREENVILLE, TX 75403 AMAZON.COM SERVICES LLC C/O AMAZON PROPERTY TAX PO BOX 80416 SEATLLE, WA 98108 Property Owner and/or Resident of the City of Rockwall:

You are hereby notified that the City of Rockwall Planning and Zoning Commission and City Council will consider the following application:

#### Z2024-057: SUP for General Retail Store

Hold a public hearing to discuss and consider a request by Michael Jaquette of CED Rockwall on behalf of QA Logistics Rockwall, LP for the approval of a <u>Specific Use Permit (SUP)</u> for General Retail Store in conjunction with a Wholesale Showroom Facility on a portion of a larger 5.1292-acre parcel of land identified Lot 2, Block D, Ellis Centre #2 Addition, City of Rockwall, Rockwall County, Texas, zoned Light Industrial (LI) District, addressed as 1915 Alpha Drive, and take any action necessary.

For the purpose of considering the effects of such a request, the Planning and Zoning Commission will hold a public hearing on <u>Tuesday, December 10, 2024 at 6:00 PM</u>, and the City Council will hold a public hearing on <u>Monday, December 16, 2024 at 6:00 PM</u>. These hearings will be held in the City Council Chambers at City Hall, 385 S. Goliad Street.

As an interested property owner, you are invited to attend these meetings. If you prefer to express your thoughts in writing please return the form to:

#### **Henry Lee**

Rockwall Planning and Zoning Dept. 385 S. Goliad Street Rockwall, TX 75087

You may also email your comments to the Planning Department at planning@rockwall.com. If you choose to email the Planning Department please include your name and address for identification purposes.

Your comments must be received by Monday, December 16, 2024 at 4:00 PM to ensure they are included in the information provided to the City Council.

Sincerely,

Ryan Miller, AICP

Director of Planning & Zoning

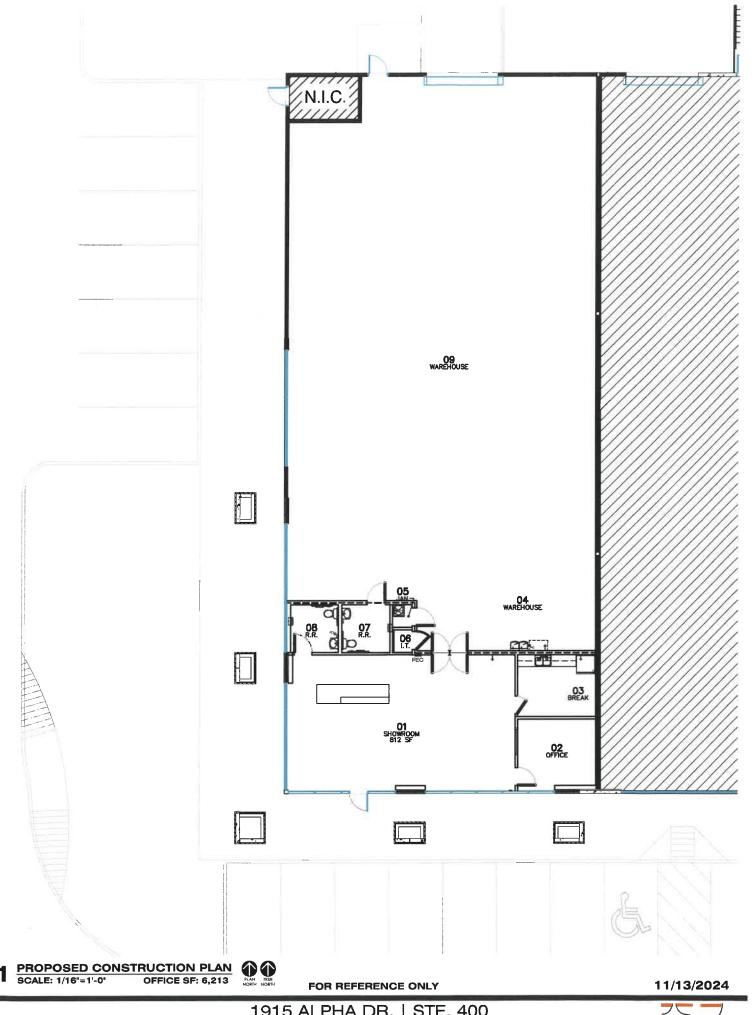




TO THE WEDSTI	
MORE INFORMATION ON THIS CASE CAN BE FOUND AT: https://sites.google.com/site/rockwallplanning/development/development/	t-cases
- · - PLEASE RETURN THE BELOW FORM - · - · - · - · - · - · - · - · - · -	
Case No. Z2024-057: SUP for General Retail Store	
Please place a check mark on the appropriate line below:	
☐ I am in favor of the request for the reasons listed below.	
☐ I am opposed to the request for the reasons listed below.	
Name:	
Address:	

Tex. Loc. Gov. Code, Sec. 211.006 (d) If a proposed change to a regulation or boundary is protested in accordance with this subsection, the proposed change must receive, in order to take effect, the affirmative vote of at least three-fourths of all members of the governing body. The protest must be written and signed by the owners of at least 20 percent of either: (1) the area of the lots or land covered by the proposed change; or (2) the area of the lots or land immediately adjoining the area covered by the proposed change and extending 200 feet from that area.

PLEASE SEE LOCATION MAP OF SUBJECT PROPERTY ON THE BACK OF THIS NOTICE



## **ORDINANCE NO. 25-XX**

## SPECIFIC USE PERMIT NO. <u>S-3XX</u>

AN ORDINANCE OF THE CITY COUNCIL OF THE CITY OF ROCKWALL, TEXAS, AMENDING THE UNIFIED DEVELOPMENT CODE (UDC) [ORDINANCE NO. 20-02] OF THE CITY OF ROCKWALL, ROCKWALL COUNTY, TEXAS, AS PREVIOUSLY AMENDED, SO AS TO GRANT A SPECIFIC USE PERMIT (SUP) TO ALLOW A GENERAL RETAIL STORE ON A 5.1292-ACRE PARCEL OF LAND IDENTIFIED AS LOT 2, BLOCK D, ELLIS CENTRE #2 ADDITION, CITY OF ROCKWALL, ROCKWALL COUNTY, TEXAS; AND MORE SPECIFICALLY DEPICTED IN EXHIBIT 'A' AND EXHIBIT 'B' OF THIS ORDINANCE; PROVIDING FOR SPECIAL CONDITIONS; PROVIDING FOR A PENALTY OF FINE NOT TO EXCEED THE SUM OF TWO THOUSAND DOLLARS (\$2,000.00) FOR EACH OFFENSE; PROVIDING FOR A SEVERABILITY CLAUSE; PROVIDING FOR A REPEALER CLAUSE; PROVIDING FOR AN EFFECTIVE DATE.

WHEREAS, the City has received a request from Michael Jaquette of CED Rockwall on behalf of QA Logistics Rockwall LP for the approval of a Specific Use Permit (SUP) to allow a *General Retail Store* on a 5.1292-acre parcel of land identified as Lot 2, Block D, Ellis Centre #2 Addition, City of Rockwall, Rockwall County, Texas, zoned Light Industrial (LI) District, addressed as 1915 Alpha Drive, and being more specifically depicted in *Exhibit 'A'* and *Exhibit 'B'* of this ordinance, which herein after shall be referred to as the *Subject Property* and incorporated by reference herein; and

WHEREAS, the Planning and Zoning Commission of the City of Rockwall and the governing body of the City of Rockwall, in compliance with the laws of the State of Texas and the ordinances of the City of Rockwall, have given the requisite notices by publication and otherwise, and have held public hearings and afforded a full and fair hearing to all property owners generally, and to all persons interested in and situated in the affected area and in the vicinity thereof, the governing body in the exercise of its legislative discretion has concluded that the Unified Development Code (UDC) [Ordinance No. 20-02] of the City of Rockwall should be amended as follows:

# NOW, THEREFORE, BE IT ORDAINED BY THE CITY COUNCIL OF THE CITY OF ROCKWALL, TEXAS:

**SECTION 1.** The Unified Development Code (UDC) [Ordinance No. 20-02] of the City of Rockwall, as heretofore amended, be and the same is hereby amended so as to grant a Specific Use Permit (SUP) to allow a General Retail Store in accordance with Article 04, Permissible Uses, of the Unified Development Code (UDC) [Ordinance No. 20-02] on the Subject Property; and,

**SECTION 2.** That the Specific Use Permit (SUP) shall be subject to the requirements set forth in Subsection 04.04, *Light Industrial (LI) District*, of Article 05, *District Development Standards*, of the Unified Development Code (UDC) [Ordinance No. 20-02] -- as heretofore amended and may be amended in the future -- and with the following conditions:

#### 2.1 OPERATIONAL CONDITIONS

Z2024-057: SUP for 1915 Alpha Drive Ordinance No. 25-XX; SUP # S-3XX

City of Rockwall, Texas

The following conditions pertain to the operation of the *General Retail Store* on the *Subject Property* and conformance to these conditions is required for continued operation:

- 1) The development of the *Subject Property* shall generally conform to the *Floor Plan* as depicted in *Exhibit 'B'* of this ordinance.
- 2) The General Retail Store shall not occupy more 812 SF of the 6,213 SF Wholesale Showroom Facility.

#### 2.2 COMPLIANCE

Approval of this ordinance in accordance with Subsection 02.02, *Specific Use Permits (SUP)* of Article 11, *Development Applications and Review Procedures*, of the Unified Development Code (UDC) will require the *Subject Property* to comply with the following:

1) Upon obtaining a *Certificate of Occupancy (CO)*, should the business owner operating under the guidelines of this ordinance fail to meet the minimum operational requirements set forth herein and outlined in the Unified Development Code (UDC), the City may (*after proper notice*) initiate proceedings to revoke the Specific Use Permit (SUP) in accordance with Subsection 02.02(F), *Revocation*, of Article 11, *Development Applications and Revision Procedures*, of the Unified Development Code (UDC) [*Ordinance No. 20-02*].

**SECTION 3.** That the official zoning map of the City be corrected to reflect the changes in zoning described herein.

**SECTION 4.** That all ordinances of the City of Rockwall in conflict with the provisions of this ordinance be, and the same are hereby repealed to the extent of that conflict.

**SECTION 5.** Any person, firm, or corporation violating any of the provisions of this ordinance shall be deemed guilty of a misdemeanor and upon conviction shall be punished by a penalty of fine not to exceed the sum of *TWO THOUSAND DOLLARS* (\$2,000.00) for each offence and each and every day such offense shall continue shall be deemed to constitute a separate offense.

**SECTION 6.** If any section or provision of this ordinance or the application of that section or provision to any person, firm, corporation, situation or circumstance is for any reason judged invalid, the adjudication shall not affect any other section or provision of this ordinance or the application of any other section or provision to any other person, firm, corporation, situation or circumstance, and the City Council declares that it would have adopted the valid portions and applications of the ordinance without the invalid parts and to this end the provisions of this ordinance shall remain in full force and effect.

**SECTION 7.** That this ordinance shall take effect immediately from and after its passage.

PASSED AND APPROVED BY THE CITY COUNCIL OF THE CITY OF ROCKWALL, TEXAS, THIS THE 6<sup>TH</sup> DAY OF JANUARY, 2025.

Trace Johannesen, Mayor	

ATTEST:

Z2024-057: SUP for 1915 Alpha Drive Ordinance No. 25-XX; SUP # S-3XX

Page | 2

City of Rockwall, Texas

Kristy Teague, City Secretary

## **APPROVED AS TO FORM:**

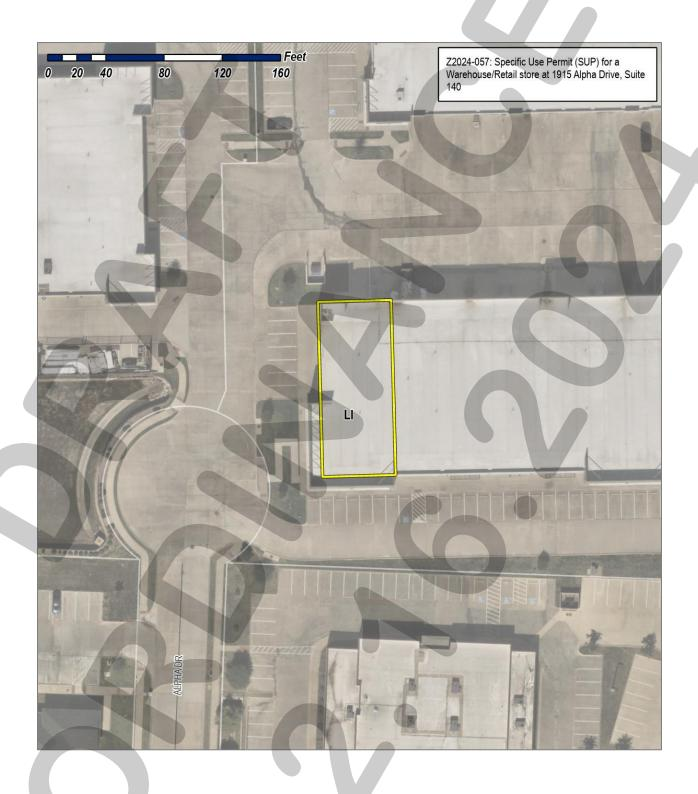
Frank J. Garza, City Attorney

1<sup>st</sup> Reading: <u>December 16, 2024</u>

2<sup>nd</sup> Reading: January 6, 2025

## Exhibit 'A' Location Map

<u>Legal Description</u>: Lot 2, Block D, Ellis Centre #2 Addition <u>Address</u>: 1915 Alpha Drive

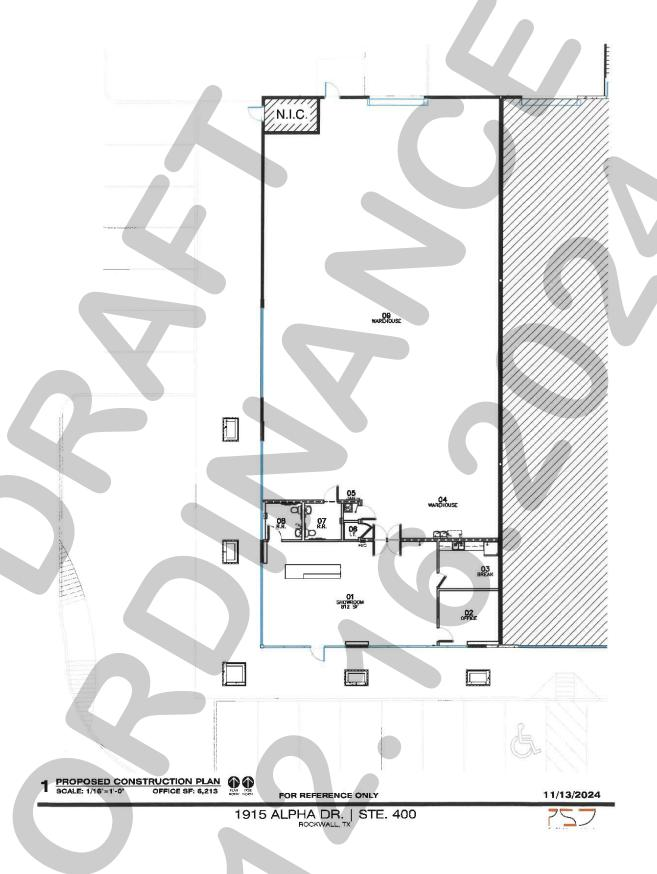


Z2024-057: SUP for 1915 Alpha Drive Ordinance No. 25-XX; SUP # S-3XX

Page | 4

City of Rockwall, Texas

Exhibit 'B': Floor Plan



Z2024-057: SUP for 1915 Alpha Drive Ordinance No. 25-XX; SUP # S-3XX

Page | 5

City of Rockwall, Texas



385 S. GOLIAD STREET • ROCKWALL, TX 75087 PHONE: (972) 771-7745 • EMAIL: PLANNING@ROCKWALL.COM

TO: Mayor and City Council

DATE: December 16, 2024

APPLICANT: Jerret R. Smith

CASE NUMBER: Z2024-058; Specific Use Permit (SUP) for a Residential Infill at 704 S. Alamo Road

#### **SUMMARY**

Hold a public hearing to discuss and consider a request by Jerret R. Smith for the approval of a <u>Specific Use Permit (SUP)</u> for Residential Infill in an Established Subdivision on a 0.1960-acre parcel of land identified as Lot 2, Block A, Highridge Addition, City of Rockwall, Rockwall County, Texas, zoned Single-Family 10 (SF-10) District, and addressed as 704 S. Alamo Road, and take any action necessary.

#### **BACKGROUND**

The subject property was annexed into the City of Rockwall on June 20, 1959 by *Ordinance No. 59-02* [Case No. A1959-002]. According to the January 3, 1972 *Historic Zoning Maps*, the subject property was zoned Single-Family 2 (SF-2) District. Sometime between January 3, 1972 and May 16, 1983, the subject property was rezoned to Single-Family 10 (SF-10) District, and has remained zoned Single-Family 10 (SF-10) District since this change. The subject property has remained vacant since its annexation.

#### **PURPOSE**

The applicant -- Jerret R. Smith -- is requesting the approval of a <u>Specific Use Permit (SUP)</u> for the purpose of constructing a single-family home on the subject property in accordance with Subsection 02.03(B)(11), Residential Infill in or Adjacent to an Established Subdivision, of Article 04, Permissible Uses, of the Unified Development Code (UDC).

#### ADJACENT LAND USES AND ACCESS

The subject property is addressed as 704 S. Alamo Road. The land uses adjacent to the subject property are as follows:

North:

Directly north of the subject property is a vacant parcel of land (i.e. Lot 1, Block A, Highridge Estates Addition) zoned Single-Family 10 (SF-10) District. Beyond this is W. Boydstun Avenue, which is identified as a Minor Collector on the City's Master Thoroughfare Plan contained in the OURHometown Vision 2040 Comprehensive Plan. North of this is First Baptist Church of Rockwall (i.e. Lot 1, Block A, First Baptist Church Addition Phase 3) which is situated on a 9.43-acre tract of land and is zoned both Single-Family 10 (SF-10) District and General Retail (GR) District.

South:

Directly south of the subject property are six (6) parcels of land (*i.e.* 706, 710, 804, 806, 808, & 810 S. Alamo Road) developed with single-family homes that are within the Highridge Estates Subdivision. Beyond this is the Spong Subdivision, which consists of five (5) lots developed with single-family homes. All of these parcels are zoned Single-Family 10 (SF-10) District. South of this is Glenn Avenue, which is identified as a R2U (*i.e.* residential, two [2] lane, undivided roadway) on the City's Master Thoroughfare Plan contained in the OURHometown Vision 2040 Comprehensive Plan.

East:

Directly east of the subject property is S. Alamo Road, which is identified as a R2U (*i.e. residential, two [2] lane, undivided roadway*) on the City's Master Thoroughfare Plan contained in the OURHometown Vision 2040 Comprehensive Plan. East of this is the Amachris Subdivision, which consists of seven (7) lots developed with

single-family homes and is zoned Planned Development District 12 (PD-12). Beyond this is a 1.9192-acre parcel of land (*i.e. Lot 2, Block 1, Goliad Place Addition*), which consists of the First Baptist Church Student Ministry and is zoned General Retail (GR) District.

West:

Directly west of the subject property are six (6) parcels of land (*i.e.* 703, 705, 707, 711, 713, & 715 Forest Trace) developed with single-family homes and one (1) vacant parcel of land (*i.e.* 709 Forest Trace). Beyond this is Forest Trace, which is identified as a R2U (*i.e.* residential, two [2] lane, undivided roadway) on the City's Master Thoroughfare Plan contained in the OURHometown Vision 2040 Comprehensive Plan. West of this is the remainder of the Highridge Estates Subdivision, which consists of 99 lots and is zoned Single-Family District 10 (SF-10) District.

### CHARACTERISTICS OF THE REQUEST AND CONFORMANCE TO THE CITY'S CODES

Article 13, *Definitions*, of the Unified Development Code (UDC) defines *Residential Infill in or Adjacent to an Established Subdivision* as "(t)he new development of a single-family home or duplex on an existing vacant or undeveloped parcel of land or the redevelopment of a developed parcel of land for a new single-family home or duplex within an established subdivision that is mostly or entirely built-out." An *established subdivision* is further defined in Subsection 02.03(B) (11) of Article 04, *Permissible Uses*, of the UDC as "...a subdivision that consists of five (5) or more lots, that is 90.00% developed, and that has been in existence for more than ten (10) years." In this case, the subject property is situated within the Highridge Subdivision, which is 98.00% developed, consists of 97 residential lots, and has been in existence since June 1, 1972. The *Permissible Use Charts* contained in Article 04, *Permissible Uses*, of the UDC, requires a Specific Use Permit (SUP) for *Residential Infill in or Adjacent to an Established Subdivision* in all single-family zoning districts, the Two-Family (2F) District, the Downtown (DT) District, and the Residential-Office (RO) District. This property, being within an established subdivision, requires a Specific Use Permit (SUP).

In addition, Subsection 02.03(B)(11) of Article 04, *Permissible Uses*, of the UDC states that, "...the Planning and Zoning Commission and City Council shall consider the proposed size, location, and architecture of the home compared to the existing housing ... [and] (a)ll housing proposed under this section [i.e. Residential Infill in or Adjacent to an Established Subdivision] shall be constructed to be architecturally and visually similar or complimentary to the existing housing ..." The following is a summary of observations concerning the housing within close proximity of E. Kaufman Street compared to the house proposed by the applicant:

Housing Design and Characteristics	Existing Housing on S. Alamo Road and in Close Proximity to the Subject Property	Proposed Housing
Building Height	One (1) and Two (2) Story	Two (2) Story
Building Orientation	The homes along S. Alamo face onto S. Alamo Road.	The front elevation of the home will face S. Alamo Road.
Year Built	1910- 1995	N/A
Building SF on Property	1,403 SF – 3,100 SF	5,059 SF
Building Architecture	Single Family Homes and Four (4) Vacant Lots	Comparable Architecture to the surrounding Single-Family Homes
Building Setbacks:		,
Front	20-Feet	25-Feet
Side	6- feet	5-Feet
Rear	10-Feet	X>10-Feet
<b>Building Materials</b>	Brick, Siding, Stone and Stucco	Board and Batten Siding
Paint and Color	Brown, Red, White, Orange	N/A
Roofs	Composite Shingles	Board and Batten
Driveways/Garages	Driveways all front the same street the single-family home faces. Homes consist of rear entry garages or no garages.	The proposed home will incorporate a j-swing garage.

Staff should note that the proposed single-family home meets all of the density and dimensional requirements for the Single Family 10 (SF-10) District as stipulated by the Unified Development Code (UDC). For the purpose of comparing the proposed home to the existing single-family housing located adjacent to or in the vicinity of the subject property, staff has provided photos of the properties along S. Alamo Road and Forest Trace and also provided the proposed building elevations in the attached packet. The approval of this request is a discretionary decision for the City Council pending a recommendation from

the Planning and Zoning Commission and a finding that the proposed house will not have a negative impact on the existing subdivision.

#### **NOTIFICATIONS**

On November 19, 2024, staff mailed 69 notices to property owners and occupants within 500-feet of the subject property. Staff also notified the Stonebridge Meadows, Bent Creek Condos, and Highridge Estates Homeowners Associations (HOAs), which are the only HOAs within 1,500-feet of the subject property participating in the Neighborhood Notification Program. Additionally, staff posted a sign on the subject property, and advertised the public hearings in the Rockwall Herald Banner as required by the Unified Development Code (UDC). At the time this report was drafted, staff had not received any notices back regarding the applicant's request.

#### **CONDITIONS OF APPROVAL**

If City Council chooses to approve of the applicant's request for a <u>Specific Use Permit (SUP)</u> for Residential Infill in an Established Subdivision, then staff would propose the following conditions of approval:

- (1) The applicant shall be responsible for maintaining compliance with the operational conditions contained in the <u>Specific</u> Use Permit (SUP) ordinance and which are detailed as follows:
  - (a) Development of the Subject Property shall generally conform to the Residential Plot Plan as depicted in Exhibit 'B' of the draft ordinance.
  - (b) Construction of a single-family home on the *Subject Property* shall generally conform to the *Building Elevations* depicted in *Exhibit 'C'* of the draft ordinance.
  - (c) All residential structures shall be constructed with a minimum 3:12 roof pitch.
  - (d) The residential plot plan shall meet the required side yard setback of six (6) feet; and,
  - (e) Once construction of the single-family home has been completed, inspected, and accepted by the City, the Specific Use Permit (SUP) shall expire, and no further action by the property owner shall be required.
- (2) Any construction resulting from the approval of this <u>Specific Use Permit (SUP)</u> shall conform to the requirements set forth by the Unified Development Code (UDC), the International Building Code (IBC), the Rockwall Municipal Code of Ordinances, city adopted engineering and fire codes and with all other applicable regulatory requirements administered and/or enforced by the state and federal government.

#### PLANNING AND ZONING COMMISSION

On December 10, 2024, the Planning and Zoning Commission approved a motion to recommend approval of the <u>Specific Use</u> <u>Permit (SUP)</u> by a vote of 6-0, with Commissioner Conway absent.



# **DEVELOPMENT APPLICATION**

City of Rockwall Planning and Zoning Department 385 S. Goliad Street Rockwall, Texas 75087

STAFF	USE	ONLY	•
-------	-----	------	---

PLANNING & ZONING CASE NO.

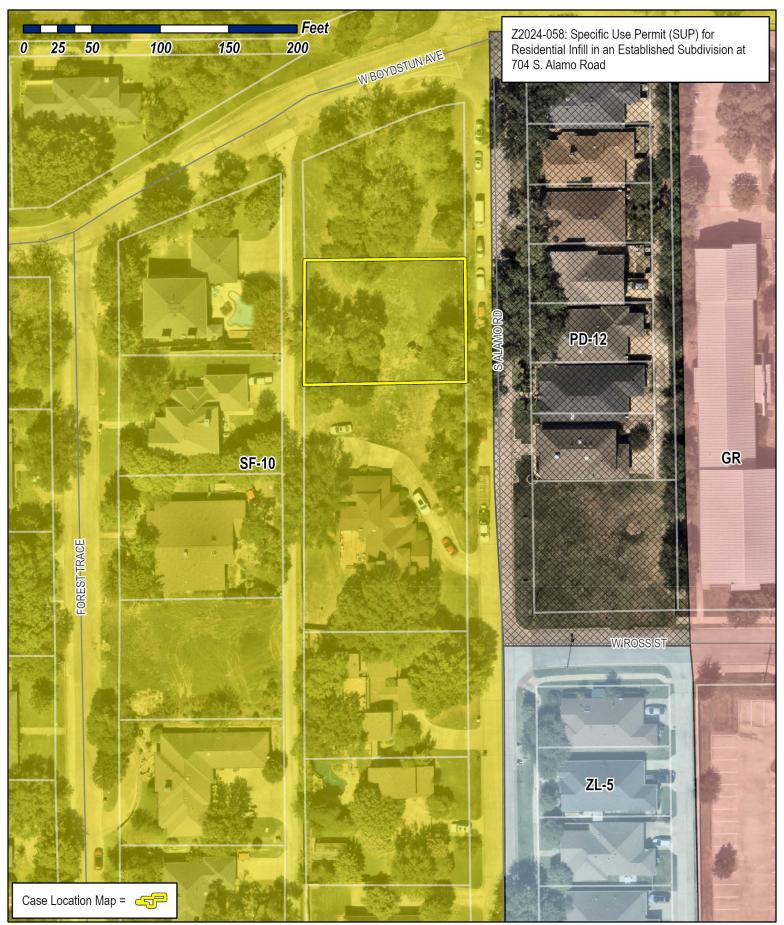
NOTE: THE APPLICATION IS NOT CONSIDERED ACCEPTED BY THE CITY UNTIL THE PLANNING DIRECTOR AND CITY ENGINEER HAVE SIGNED BELOW.

DIRECTOR OF PLANNING:

CITY ENGINEER:

PLEASE CHECK THE APPROPRIATE BOX BELOW	TO INDICATE THE TYPE OF L	DEVELOPMENT REQU	JEST [SELECT ONL	Y ONE BOX]:		
PLATTING APPLICATION FEES:  ☐ MASTER PLAT (\$100.00 + \$15.00 ACRE) 1  ☐ PRELIMINARY PLAT (\$200.00 + \$15.00 ACRE) 1  ☐ FINAL PLAT (\$300.00 + \$20.00 ACRE) 1  ☐ REPLAT (\$300.00 + \$20.00 ACRE) 1  ☐ AMENDING OR MINOR PLAT (\$150.00)  ☐ PLAT REINSTATEMENT REQUEST (\$100.00)	ZONING APPLICATION FEES:  ☐ ZONING CHANGE (\$200.00 + \$15.00 ACRE) 1  ☑ SPECIFIC USE PERMIT (\$200.00 + \$15.00 ACRE) 1 8 2  ☐ PD DEVELOPMENT PLANS (\$200.00 + \$15.00 ACRE) 1  OTHER APPLICATION FEES: ☐ TREE REMOVAL (\$75.00) ☐ VARIANCE REQUEST/SPECIAL EXCEPTIONS (\$100.00) 2					
SITE PLAN APPLICATION FEES:  ☐ SITE PLAN (\$250.00 + \$20.00 ACRE) 1 ☐ AMENDED SITE PLAN/ELEVATIONS/LANDS(	NOTES:  1: IN DETERMINING THE FEE, PLEASE USE THE EXACT ACREAGE WHEN MULTIPLYING BY THE PER ACRE AMOUNT. FOR REQUESTS ON LESS THAN ONE ACRE, ROUND UP TO ONE (1) ACRE.  2: A \$1,000.00 FEE WILL BE ADDED TO THE APPLICATION FEE FOR ANY REQUEST THAT INVOLVES CONSTRUCTION WITHOUT OR NOT IN COMPLIANCE TO AN APPROVED BUILDING PERMIT.					
PROPERTY INFORMATION [PLEASE PRINT	n					
ADDRESS 704 S. 1	Alamo					
SUBDIVISION Highrido			LOT	2	BLOCK	A
GENERAL LOCATION						
ZONING, SITE PLAN AND PLATTING I	NFORMATION [PLEASE F	PRINT]				
current zoning Vacant Lo	+	CURRENT USE	Vacant	Lot		
PROPOSED ZONING		PROPOSED USE	Single	Family	1 Res	rdent
ACREAGE 0.1960	LOTS [CURRENT]	1	LOTS [PI	ROPOSED]	1	
SITE PLANS AND PLATS: BY CHECKING THIS IN REGARD TO ITS APPROVAL PROCESS, AND FAIR RESULT IN THE DENIAL OF YOUR CASE.	BOX YOU ACKNOWLEDGE THA LURE TO ADDRESS ANY OF ST.	T DUE TO THE PASSAC AFF'S COMMENTS BY T	GE OF <u>HB3167</u> THE ( THE DATE PROVIDED	CITY NO LONG ON THE DEVE	ER HAS FLE LOPMENT C	EXIBILITY WITH ALENDAR WILI
OWNER/APPLICANT/AGENT INFORM		K THE PRIMARY CONTA	ACT/ORIGINAL SIGNA	TURES ARE R	EQUIRED]	
NOWNER Jerret P.		☐ APPLICANT				
CONTACT PERSON Jervet 72.	Smith c	ONTACT PERSON				
ADDRESS 9091 Fm 2	123	ADDRESS				
CITY, STATE & ZIP TERVELL TX	75 141	CITY, STATE & ZIP				
PHONE 214 317-00		PHONE				
E-MAIL		E-MAIL				
NOTARY VERIFICATION [REQUIRED] BEFORE ME, THE UNDERSIGNED AUTHORITY, ON THIS STATED THE INFORMATION ON THIS APPLICATION TO E		Jervet R. Si DLLOWING:	nith	[OWNER] T	HE UNDER:	SIGNED, WHO
	OST OF THIS APPLICATION, HAS E NG THIS APPLICATION, I AGREE O THE PUBLIC. THE CITY IS AL	BEEN PAID TO THE CITY O THAT THE CITY OF ROCI LSO AUTHORIZED AND I	OF ROCKWALL ON THIS KWÄLL (I.E. "CITY") IS PERMITTED TO REPR	STHE\ 5 AUTHORIZED A PODUCE ANY C	OTK ND PERMITTE OPYRIGHTED	DAY OF
GIVEN UNDER MY HAND AND SEAL OF OFFICE ON THIS	THE 15th DAY OF Nove	mber, 20,24.	Same	4000	xeccesso	Samon B
OWNER'S SIGNATURE	St			No.	NISE MCI ptary Publi ate of Texa	c   ₹
NOTARY PUBLIC IN AND FOR THE STATE OF TEXAS	Iguil Conise M	Lange	M		13165069	9-4

DEVELOPMENT APPLICATION = CITY O ROCKWALL • 385 SOUTH GOLIAD STREET = ROCKWALL, TX 75087 • [P] (972) 771-7745





# City of Rockwall Planning & Zoning Department 385 S. Goliad Street

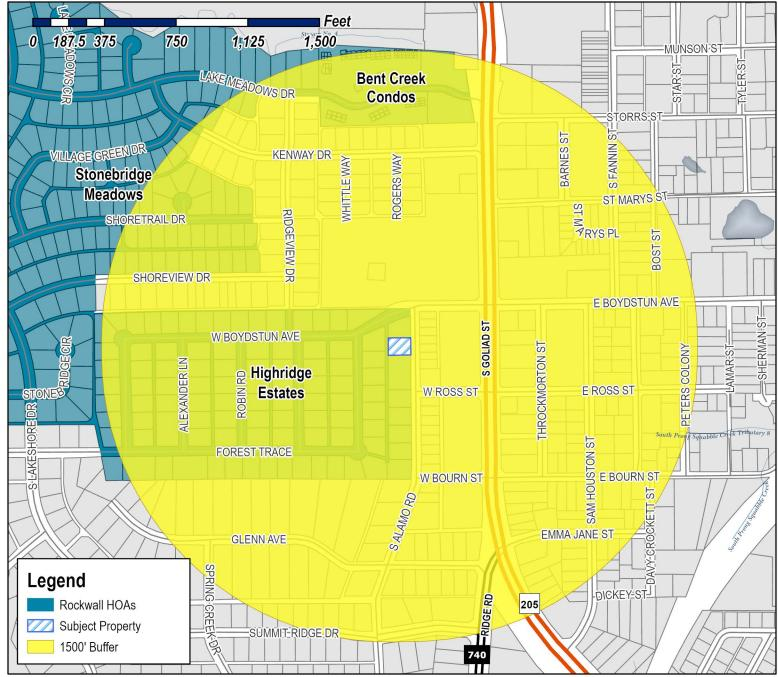
Planning & Zoning Department 385 S. Goliad Street Rockwall, Texas 75087 (P): (972) 771-7745 (W): www.rockwall.com The City of Rockwall GIS maps are continually under development and therefore subject to change without notice. While we endeavor to provide timely and accurate information, we make no guarantees. The City of Rockwall makes no warranty, express or implied, including warranties of merchantability and fitness for a particular purpose. Use of the information is the sole responsibility of the user.





The City of Rockwall GIS maps are continually under development and therefore subject to change without notice. While we endeavor to provide timely and accurate information, we make no guarantees. The City of Rockwall makes no warranty, express or implied, including warranties of merchantability and fitness for a particular purpose. Use of the information is the sole responsibility of the user.





Case Number: Z2024-058

Case Name: Specific Use Permit (SUP) for

Residential Infill in an Established

Subdivision

Case Type: Zoning

**Zoning:** Single-Family 10 (SF-10) District

Case Address: 704 S. Alamo Road

Date Saved: 11/15/2024

For Questions on this Case Call (972) 771-7745



From: Zavala, Melanie

Cc: Miller, Ryan; Lee, Henry; Ross, Bethany; Guevara, Angelica

Subject:Neighborhood Notification Program [Z2024-058]Date:Wednesday, November 20, 2024 2:00:37 PMAttachments:Public Notice (P&Z) (11.18.2024).pdf

HOA Map (11.15.2024).pdf

#### HOA/Neighborhood Association Representative:

Per your participation in the Neighborhood Notification Program, you are receiving this notice to inform your organization that a zoning case has been filed with the City of Rockwall that is located within 1,500-feet of the boundaries of your neighborhood. As the contact listed for your organization, you are encouraged to share this information with the residents of your subdivision. Please find the attached map detailing the property requesting to be rezoned in relation to your subdivision boundaries. Additionally, below is the summary of the zoning case that will be published in the Rockwall Herald Banner on Friday, November 22, 2024. The Planning and Zoning Commission will hold a public hearing on Tuesday, December 10, 2024 at 6:00 PM, and the City Council will hold a public hearing on Monday, December 16, 2024 at 6:00 PM. Both hearings will take place at 6:00 PM at City Hall, 385 S. Goliad, Rockwall, TX 75087.

All interested parties are encouraged to submit public comments via email to <a href="Planning@rockwall.com">Planning@rockwall.com</a> at least 30 minutes in advance of the meeting. Please include your name, address, and the case number your comments are referring to. These comments will be read into the record during each of the public hearings. Additional information on all current development cases can be found on the City's website: <a href="https://sites.google.com/site/rockwallplanning/development/development-cases.">https://sites.google.com/site/rockwallplanning/development/development-cases.</a>

#### Z2024-058: SUP for Residential Infill

Hold a public hearing to discuss and consider a request by Jerret R. Smith for the approval of a <u>Specific Use Permit (SUP)</u> for Residential Infill in an Established Subdivision on a 0.1960-acre parcel of land identified as Lot 2, Block A, Highridge Addition, City of Rockwall, Rockwall County, Texas, zoned Single-Family 10 (SF-10) District, addressed as 704 S. Alamo Road, and take any action necessary.

Thank you,

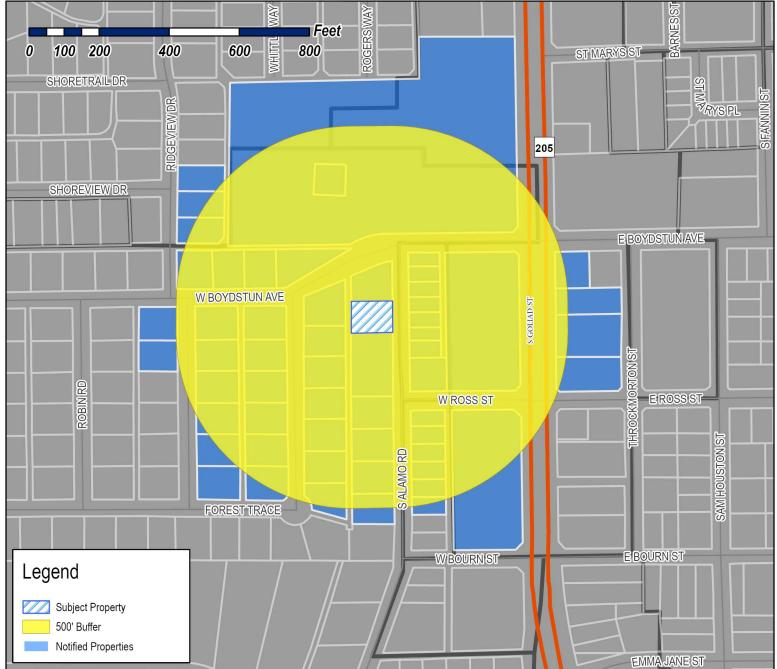
Melanie Zavala

Planning & Zoning Coordinator | Planning Dept. | City of Rockwall 385 S. Goliad Street | Rockwall, TX 75087 | Planning & Zoning Rockwall 972-771-7745 Ext. 6568



The City of Rockwall GIS maps are continually under development and therefore subject to change without notice. While we endeavor to provide timely and accurate information, we make no guarantees. The City of Rockwall makes no warranty, express or implied, including warranties of merchantability and fitness for a particular purpose. Use of the information is the sole responsibility of the user.





Case Number: Z2024-058

Case Name: Specific Use Permit (SUP) for

Residential Infill in an Established

Subdivision

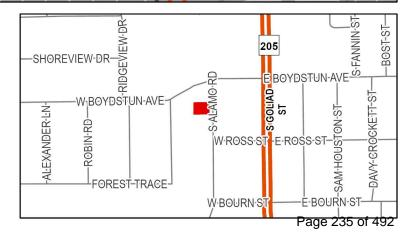
Case Type: Zoning

**Zoning:** Single-Family 10 (SF-10) District

Case Address: 704 S. Alamo Road

Date Saved: 11/15/2024

For Questions on this Case Call: (972) 771-7745



BAUMANN HARRY EDWARD 10 WATERS EDGE CT HEATH, TX 75032 FLEMING LINDA 1116 SQUAW VALLEY ROCKWALL, TX 75087 MCCAMPBELL CHARLES C & PATRICIA S 1203 WYNDEN CREEK DR HOUSTON, TX 77056

OTTO IRIS 1502 S 1ST ST STE 3 GARLAND, TX 75040 CRUSE ROBERT B JR AND MARGARET A 1510 SOUTH ALAMO ROCKWALL, TX 75087 TIJERINA MANUEL 1713 MISSION DR GARLAND, TX 75042

BARNHILL BARNEY M 202 DARTBROOK ROCKWALL, TX 75087 LAZY DALE PARTNERS LP 202 N SAN JACINTO ST ROCKWALL, TX 75087 RUESS JOHN CHARLES & KATHY LEA 202 W BOYDSTUN ST ROCKWALL, TX 75087

MARKS RICHARD R & JUNE
TRUSTEES OF THE MARKS FAMILY LIVING TRUST
204 W BOYDSTUN AVE
ROCKWALL, TX 75087

REX AND PATTY PREDDY FAMILY TRUST OF 2011
REX M PREDDY AND PATTI S PREDDY- TRUSTEES
206 WEST BOYDSTUN AVE
ROCKWALL, TX 75087

JUSTICE BLAKE AND CHELSEA 208 BOYDSTUN AVE ROCKWALL, TX 75087

BOYDSTON CEMETERY C/O JOHN R HANEY 308 S FANNIN ST ROCKWALL, TX 75087

HOGUE NEVA MAE 513 RIDGEVIEW DR ROCKWALL, TX 75087 RESIDENT 515 RIDGEVIEW DR ROCKWALL, TX 75087

ROGGE CONNIE PENNINGTON 517 RIDGEVIEW DR ROCKWALL, TX 75087 RESIDENT 602 S GOLIAD ROCKWALL, TX 75087 FIRST BAPTIST CHURCH OF ROCKWALL 610 S GOLIAD ST ROCKWALL, TX 75087

THE SCUDDER FAMILY LIVING TRUST 664 SORITA CIR HEATH, TX 75032 REED DARLENE 701 S ALAMO RD ROCKWALL, TX 75087 RESIDENT 702 S ALAMO DR ROCKWALL, TX 75087

CRESPO DENYS AND HALEY 703 FOREST TRACE ROCKWALL, TX 75087 JOHNSON ROBERT M AND CATHY 703 RIDGEVIEW DRIVE ROCKWALL, TX 75087 RESIDENT 703 S ALAMO ROCKWALL, TX 75087

RESIDENT 703 S GOLIAD ROCKWALL, TX 75087 FREED SARAH 704 FOREST TRACE ROCKWALL, TX 75087 PASSON BRETT A & LAURIE J 704 RIDGEVIEW DR ROCKWALL, TX 75087

SMITH JERRET R & ALICIA N 704 S ALAMO RD ROCKWALL, TX 75087 CULLINS JENNIFER L 705 FOREST TRACE ROCKWALL, TX 75087 SCHLUMPF REVOCABLE TRUST C/O ROBERT LOUIS AND 705 RIDGEVIEW DR ROCKWALL, TX 75087 RESIDENT 705 S ALAMO ROCKWALL, TX 75087 GREER JOSEPH CARLTON III AND CORI 705 SOUTH GOLIAD STREET ROCKWALL, TX 75087 FORD CLYDE G 706 FOREST TRACE ROCKWALL, TX 75087

REYNOLDS MICHAEL EUGENE & FRANCES S 706 RIDGEVIEW DRIVE ROCKWALL, TX 75087 MILLS CHARLES O 706 S ALAMO RD ROCKWALL, TX 75087 WRIGHT MELISSA ANN & DAVID SCOTT 707 FOREST TRCE ROCKWALL, TX 75087

BRADFORD KENNETH AND LESLIE 707 RIDGEVIEW DR ROCKWALL, TX 75087 RESIDENT 707 S ALAMO ROCKWALL, TX 75087 KELEMEN ANNA V AND MATTHEW BURBRIDGE 708 FOREST TRACE ROCKWALL, TX 75087

RESIDENT 709 FOREST TRACE ROCKWALL, TX 75087 FALCON ANN L & LEONARD 709 RIDGEVIEW DR ROCKWALL, TX 75087 RESIDENT 709 S ALAMO ROCKWALL, TX 75087

PERSYN KYLE AND LINDSEY 710 FOREST TRACE ROCKWALL, TX 75087 BRYANT KRISTI & BRENT 710 S ALAMO ROAD ROCKWALL, TX 75087 BRYANT KRISTI & BRENT 710 S ALAMO ROAD ROCKWALL, TX 75087

RESIDENT 710 S GOLIAD ST ROCKWALL, TX 75087 SMITH MARY 711 FOREST TRACE ROCKWALL, TX 75087 CONWAY SCOTT A & DEIRDRE M 711 RIDGEVIEW ROCKWALL, TX 75087

POPP KATHLEEN 711 S ALAMO ROCKWALL, TX 75087 MILLER FRANK 711 S GOLIAD ST ROCKWALL, TX 75087 MILLER FRANK R 711 S GOLIAD ST ROCKWALL, TX 75087

GRAY JIM 712 FOREST TRACE ROCKWALL, TX 75087 HILLMAN DORIANN AND JOEL OTT 713 FOREST TRACE ROCKWALL, TX 75087

COHEN MARK A 713 RIDGEVIEW DR ROCKWALL, TX 75087

SHERA DEBORAH K 713 S ALAMO RD ROCKWALL, TX 75087 COLLETT CYNTHIA DAVISS 714 FOREST TRCE ROCKWALL, TX 75087 DELBOSQUE ROLOLFO & LORENA P 715 FOREST TRCE ROCKWALL, TX 75087

RESIDENT 715 S ALAMO RD ROCKWALL, TX 75087 WATSON RONNIE BILL AND BARBARA JEAN 801 S ALAMO ROAD ROCKWALL, TX 75087 RESIDENT 802 S GOLIAD ROCKWALL, TX 75087 TALLEY CRAIG J AND JAMIE S 803 S ALAMO RD ROCKWALL, TX 75087 RESIDENT 804 S ALAMO DR ROCKWALL, TX 75087 LOTT JOHN DOUGLAS AND CYNTHIA 805 S ALAMO RD ROCKWALL, TX 75087

FRENCH SHARON K LIVING TRUST SHARON K FRENCH, TRUSTEE 806 SOUTH ALAMO ROAD ROCKWALL, TX 75087

RESIDENT 807 S ALAMO RD ROCKWALL, TX 75087 KELLY RYAN AND LACEY WALLACE 808 S ALAMO ROAD ROCKWALL, TX 75087

RESIDENT 809 ALAMO RD ROCKWALL, TX 75087 SHIELDS MIKE AND DEBBIE 811 S ALAMO RD ROCKWALL, TX 75087 CONFIDENTIAL PO BOX 1816 ROCKWALL, TX 75087 Property Owner and/or Resident of the City of Rockwall:

You are hereby notified that the City of Rockwall Planning and Zoning Commission and City Council will consider the following application:

#### Z2024-058: SUP for Residential Infill

Hold a public hearing to discuss and consider a request by Jerret R. Smith for the approval of a <u>Specific Use Permit (SUP)</u> for Residential Infill in an Established Subdivision on a 0.1960-acre parcel of land identified as Lot 2, Block A, Highridge Addition, City of Rockwall, Rockwall County, Texas, zoned Single-Family 10 (SF-10) District, addressed as 704 S. Alamo Road, and take any action necessary.

For the purpose of considering the effects of such a request, the Planning and Zoning Commission will hold a public hearing on <u>Tuesday, December 10, 2024 at 6:00 PM</u>, and the City Council will hold a public hearing on <u>Monday, December 16, 2024 at 6:00 PM</u>. These hearings will be held in the City Council Chambers at City Hall, 385 S. Goliad Street.

As an interested property owner, you are invited to attend these meetings. If you prefer to express your thoughts in writing please return the form to:

#### Angelica Guevara

Rockwall Planning and Zoning Dept. 385 S. Goliad Street Rockwall, TX 75087

You may also email your comments to the Planning Department at planning@rockwall.com. If you choose to email the Planning Department please include your name and address for identification purposes.

Your comments must be received by Monday, December 16, 2024 at 4:00 PM to ensure they are included in the information provided to the City Council.

Sincerely,

Ryan Miller, AICP
Director of Planning & Zoning

USE THIS QR CODE TO GO DIRECTLY TO THE WEBSITE

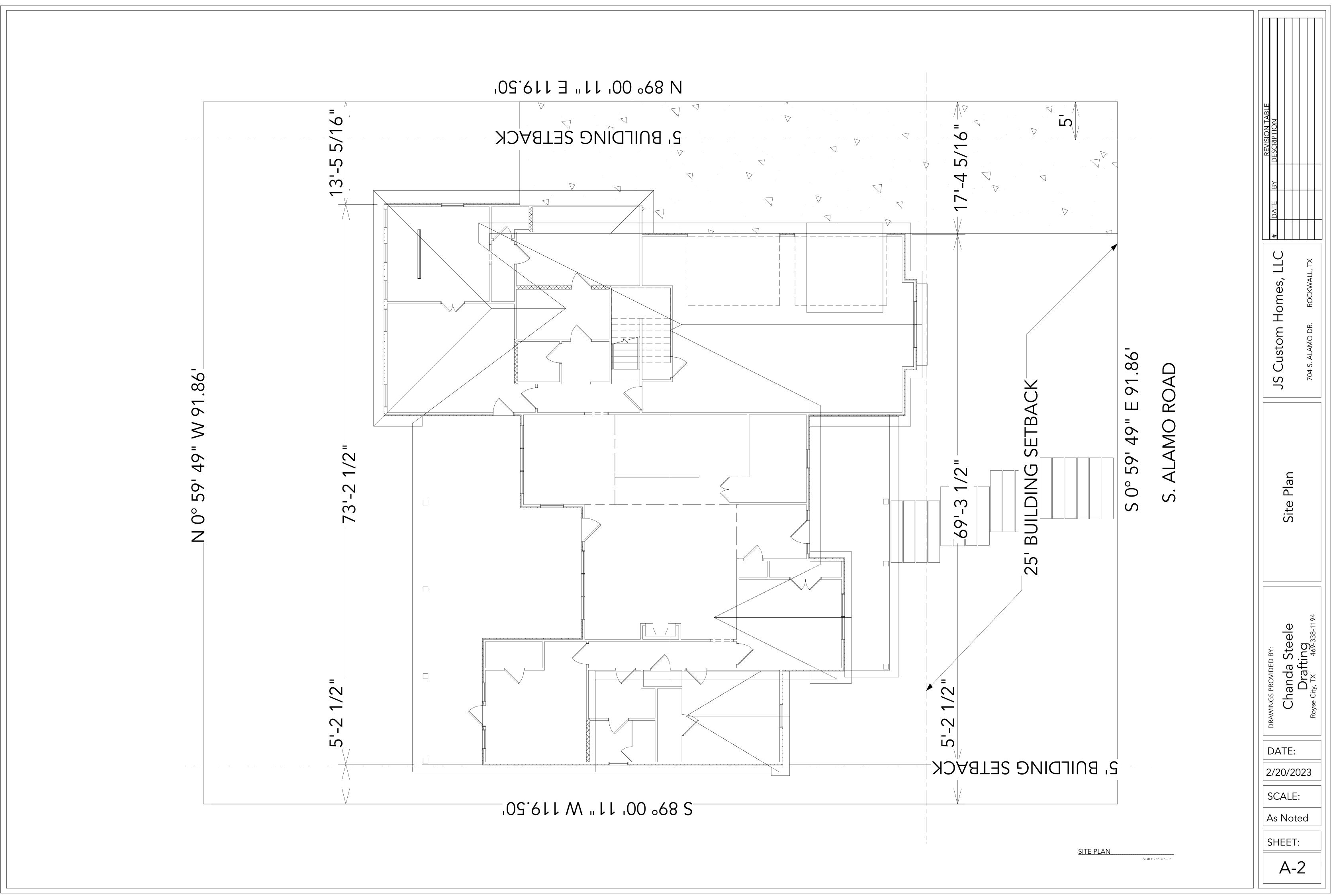


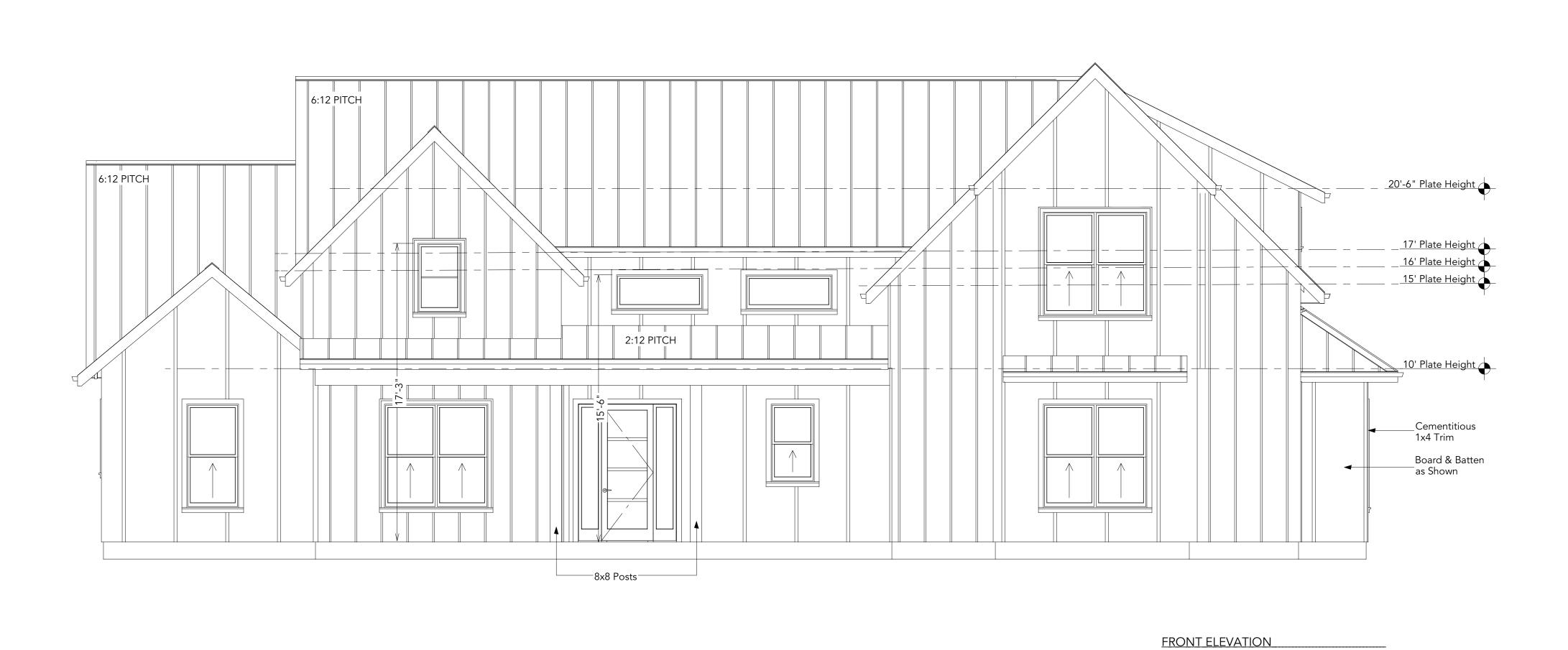
MORE INFORMATION ON THIS CASE CAN BE FOUND AT: https://sites.google.com/site/rockwallplanning/development/development-cases

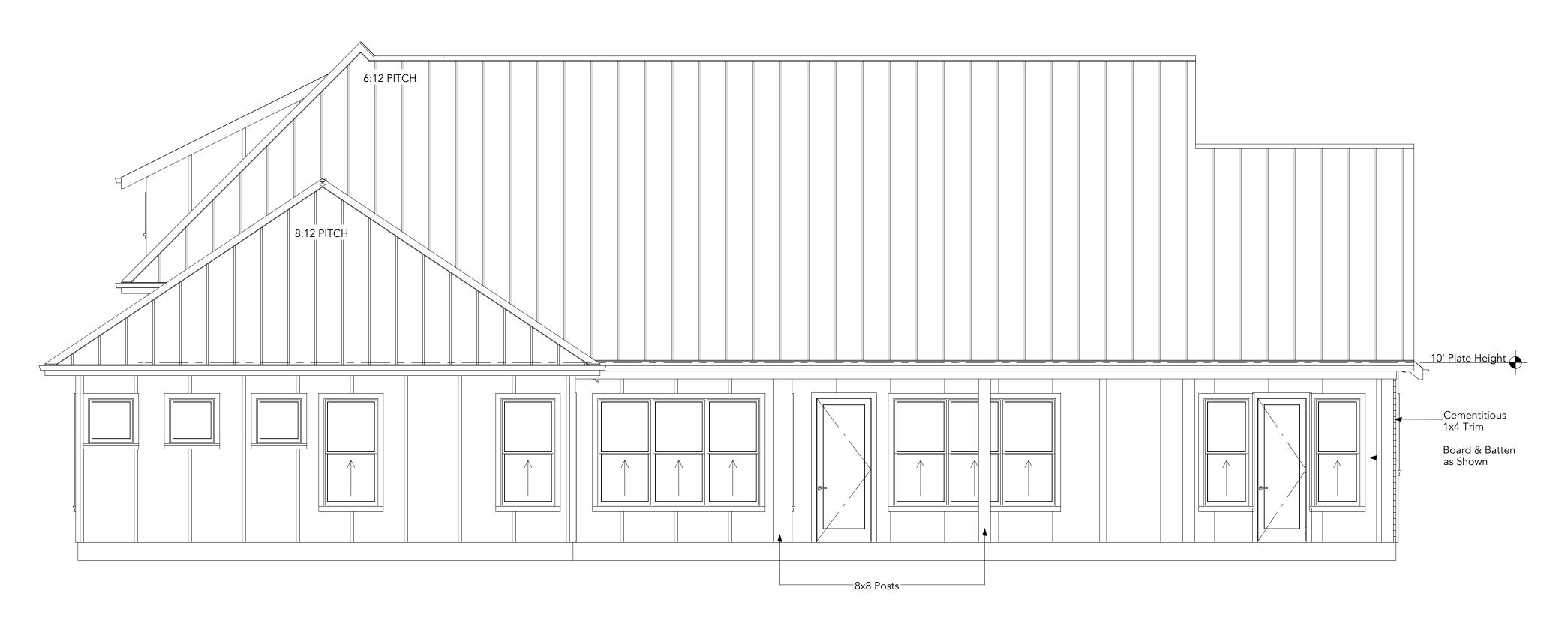
MONE IN CHINATION ON THIS CASE CAN BE I COMB AT. Https://sites.google.com/site/rockwallplanning/development-cases
PLEASE RETURN THE BELOW FORM
Case No. Z2024-058: SUP for Residential Infill
Please place a check mark on the appropriate line below:
☐ I am in favor of the request for the reasons listed below.
☐ I am opposed to the request for the reasons listed below.
Name:
Address:

Tex. Loc. Gov. Code, Sec. 211.006 (d) If a proposed change to a regulation or boundary is protested in accordance with this subsection, the proposed change must receive, in order to take effect, the affirmative vote of at least three-fourths of all members of the governing body. The protest must be written and signed by the owners of at least 20 percent of either: (1) the area of the lots or land covered by the proposed change; or (2) the area of the lots or land immediately adjoining the area covered by the proposed change and extending 200 feet from that area.

PLEASE SEE LOCATION MAP OF SUBJECT PROPERTY ON THE BACK OF THIS NOTICE







REAR ELEVATION

SCALE - 1/4" = 1'-0"

Custom Homes, LLC # DATE BY DESCRIPTION
4 S. ALAMO DR. ROCKWALL, TX

Front & Rear Elevations

JS

SCALE - 1/4" = 1'-0"

Chanda Steele Drafting Royse City, TX 469-338-1194

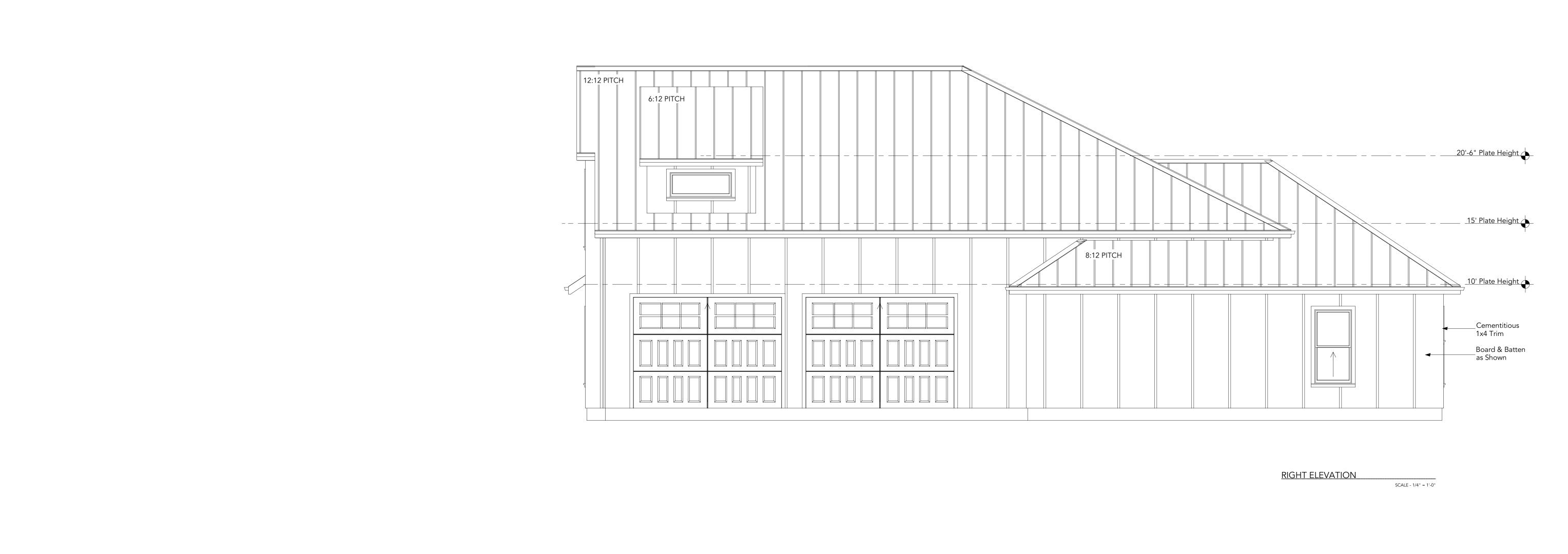
DATE:

2/20/2023

SCALE:
As Noted

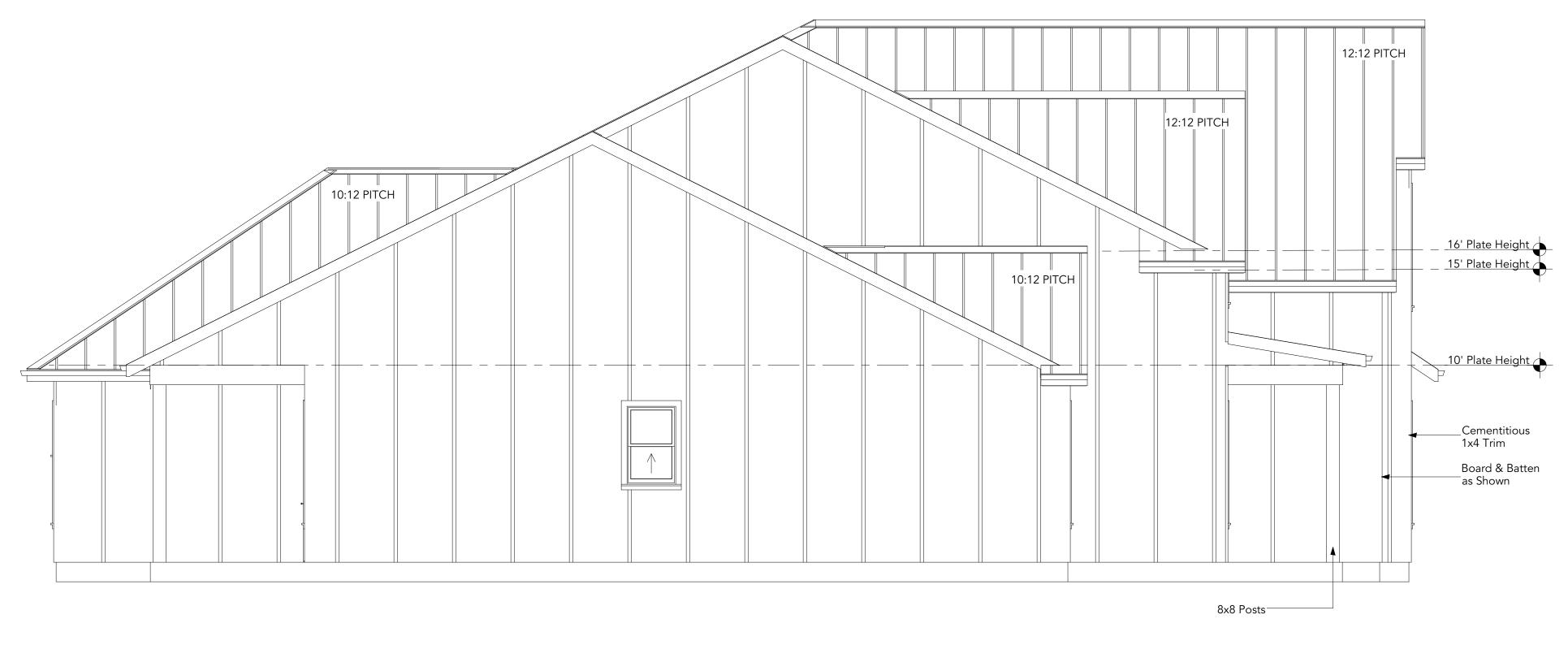
SHEET:

A-3



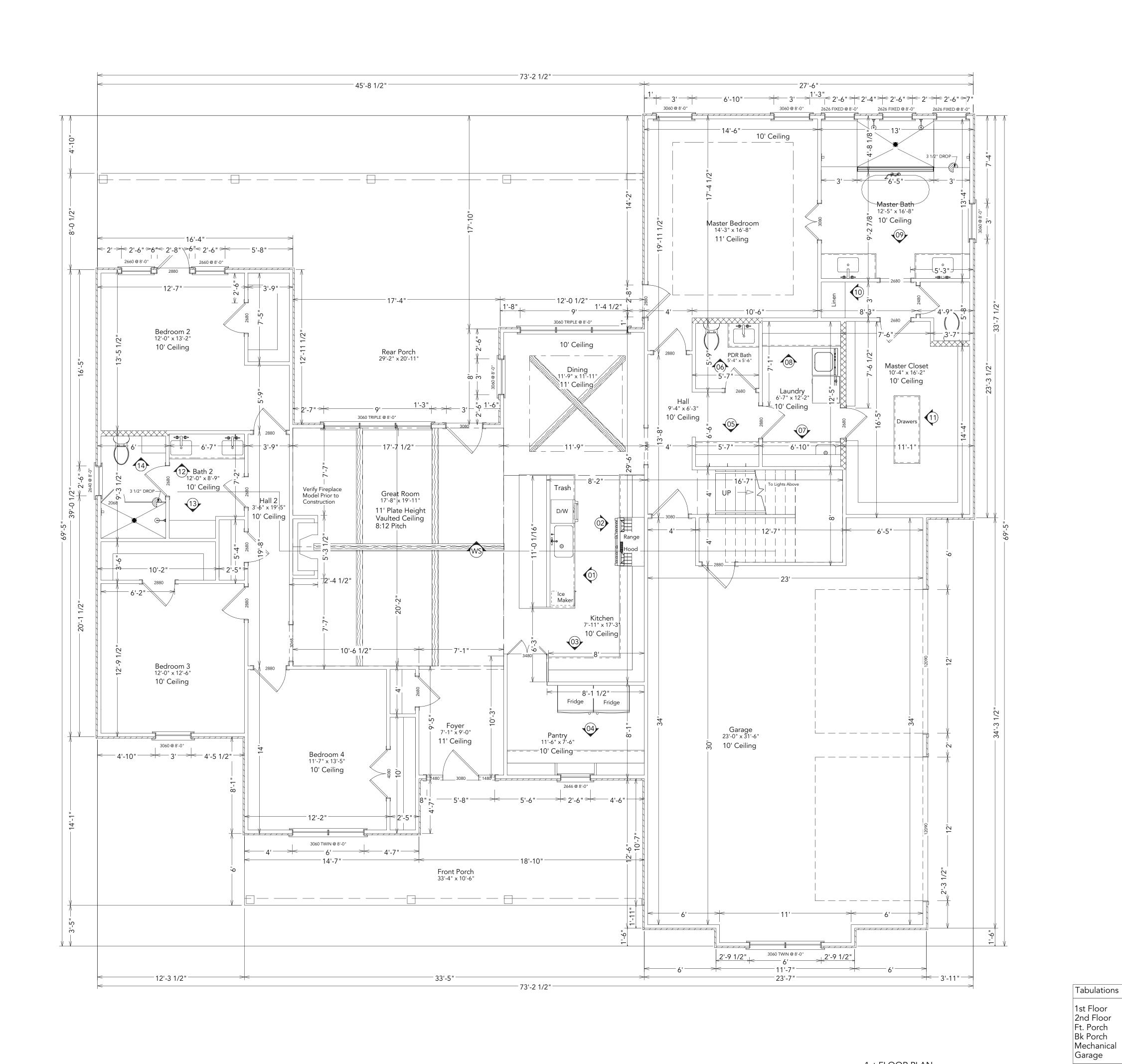
LEFT ELEVATION

SCALE - 1/4" = 1'-0"



Custom Homes, Right & Left Elevations Chanda Steele Drafting Royse City, TX 469-338-1194 DATE: 2/20/2023 SCALE: As Noted SHEET:

A-4



<u>Р</u> Floor 1st

DRAWINGS PROVIDED BY:

Chanda Steele

Drafting

Royse City, TX 469-338-1194

DATE:

2/20/2023

SCALE:

As Noted

2,665 s.f. 526 s.f. 290 s.f. 652 s.f. 160 s.f. 766 s.f.

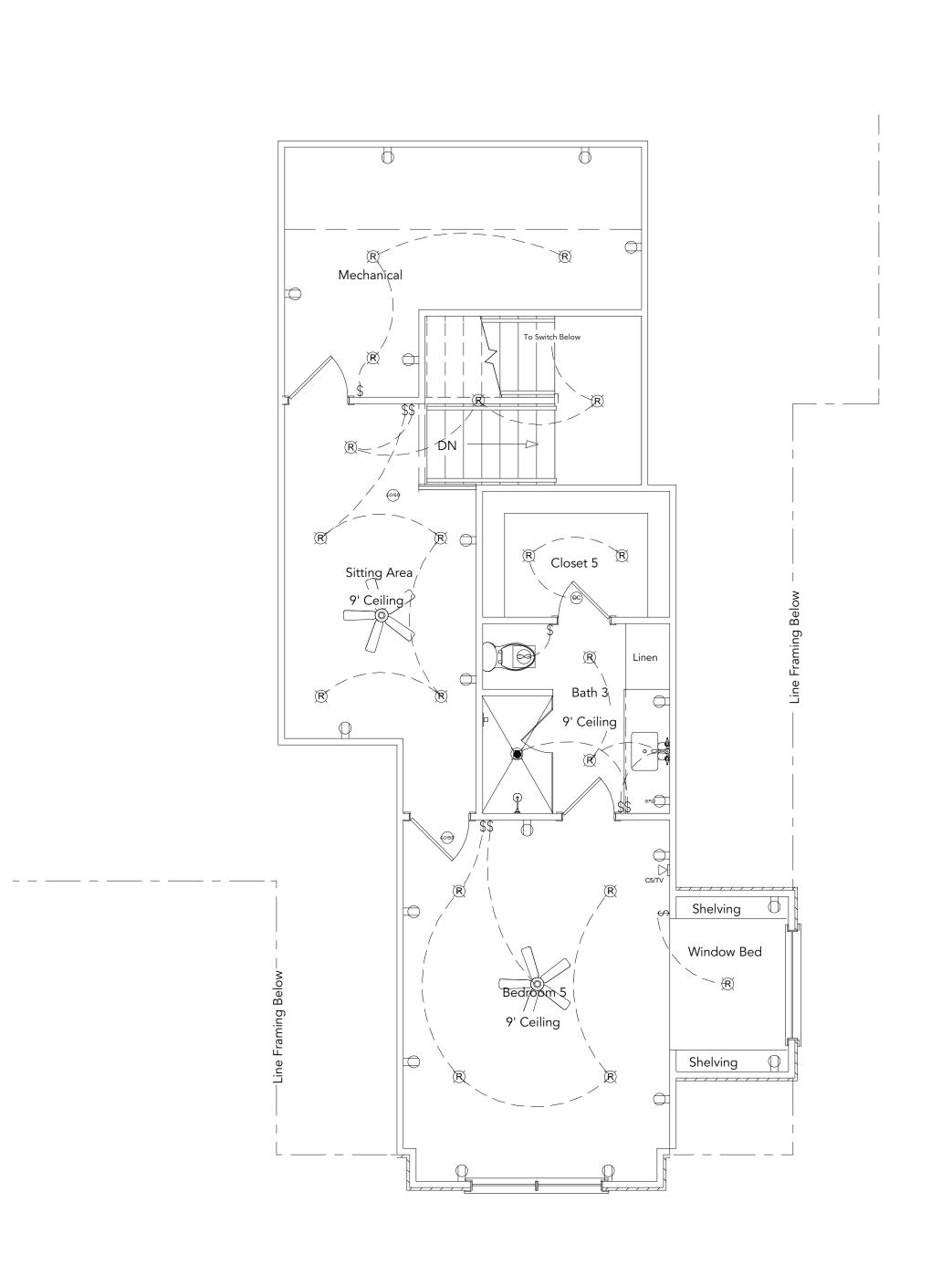
5,059 s.f.

SHEET:
A-5

1st FLOOR PLAN

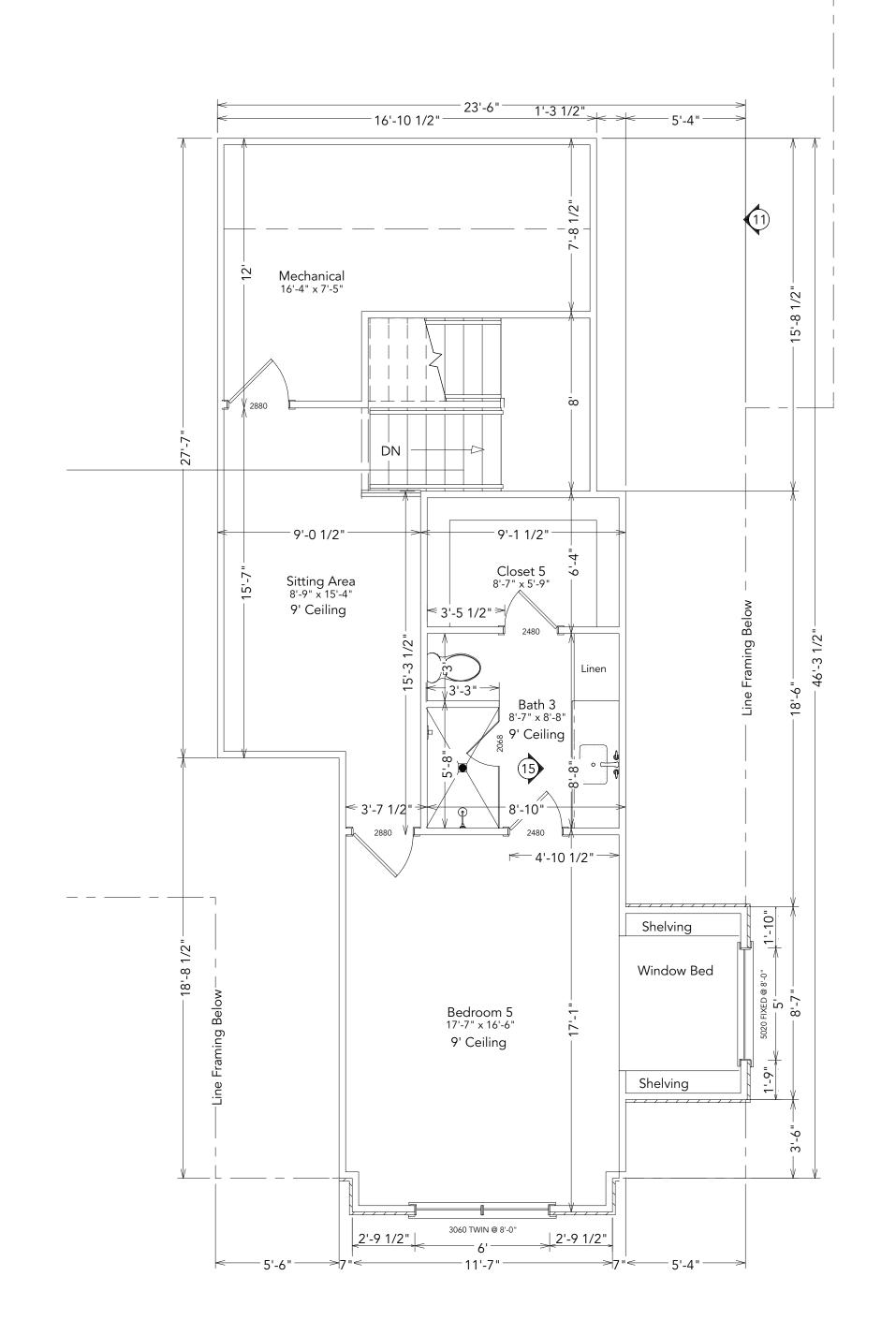
SCALE - 1/4" = 1'-0"

Total



2nd FLOOR ELECTRICAL

SCALE - 1/4" = 1'-0"



2nd FLOOR PLAN SCALE - 1/4" = 1'-0"

T 1 1 ··		
Tabulations		
1st Floor	-	2,665 s.f
2nd Floor	-	526 s.f
Ft. Porch	-	290 s.f
Bk Porch	-	652 s.f
Mechanical	-	160 s.f
Garage	-	766 s.f
Total	_	5 059 s f

abulations		
st Floor	-	2,665 s.f.
nd Floor	-	526 s.f.
t. Porch	-	290 s.f.
k Porch	-	652 s.f.
lechanical	-	160 s.f.
arage	-	766 s.f.
otal	-	5,059 s.f.

Page 244 of 492

2nd Floor Plan/ 2nd Floor Electrical

DATE:

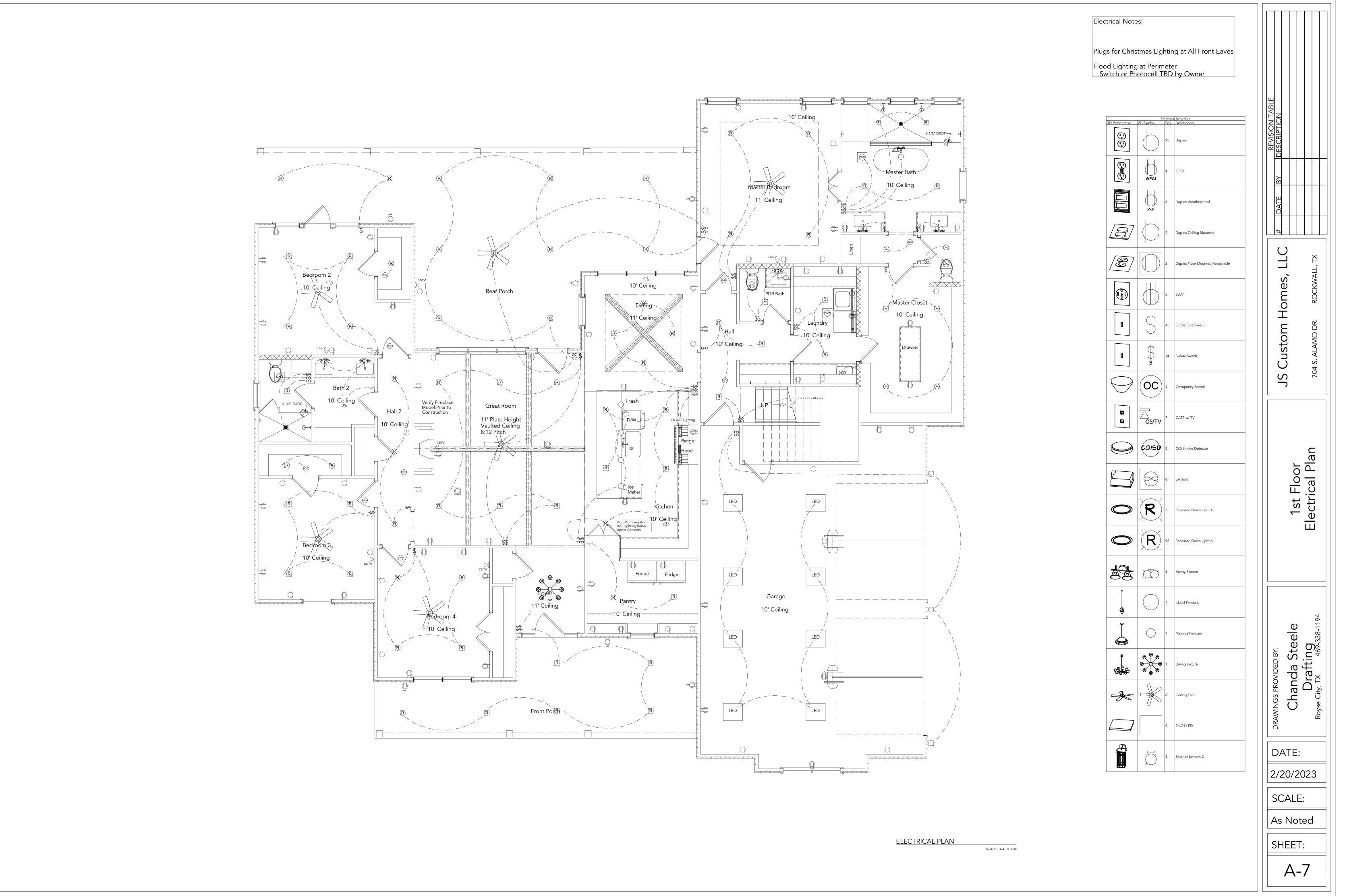
2/20/2023

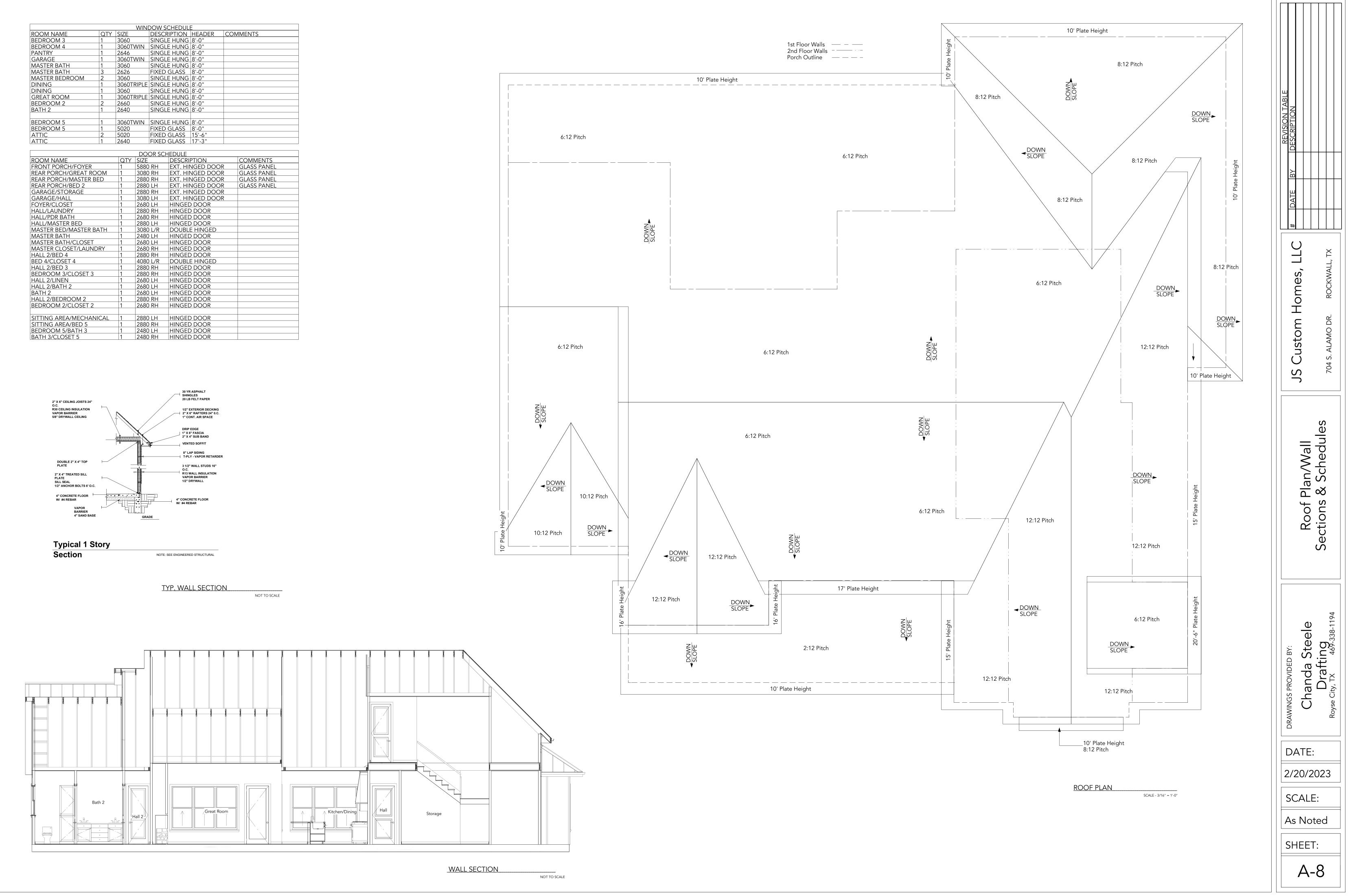
SCALE:

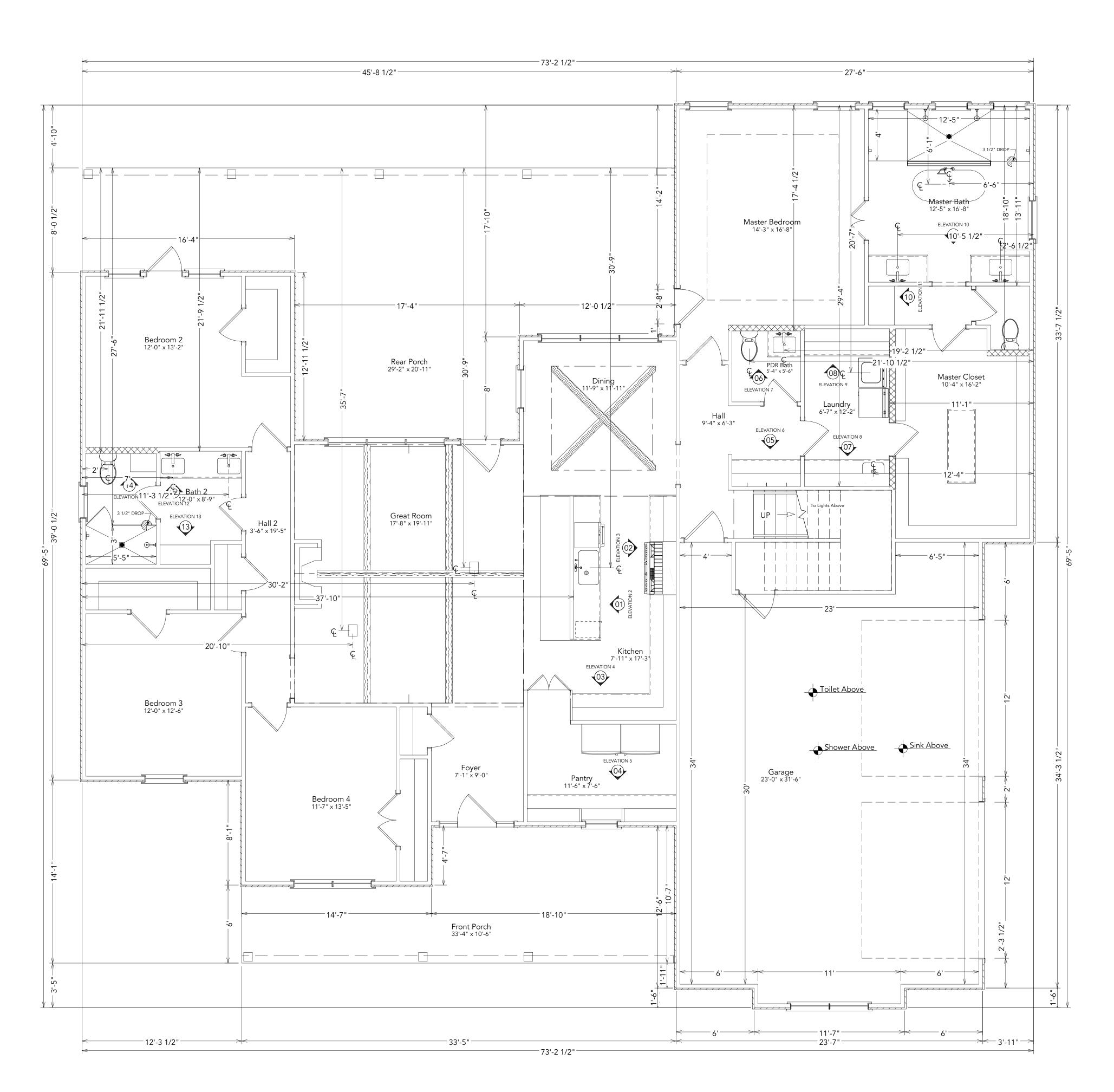
As Noted

SHEET:

A-6







Foundation/
Plumbing Plan

JS Custom Homes, LLC

# Date BY DESCRIPTION

# DATE BY DESCRIPTION

\*\* TOA S. ALAMO DR. ROCKWALL, TX

DRAWINGS PROVIDED BY:

Chanda Steele

Drafting

Royse City, TX 469-338-1194

DATE:

2/20/2023

SCALE:

As Noted
SHEET:

2,665 s.f. 526 s.f. 290 s.f. 652 s.f. 160 s.f. 766 s.f.

5,059 s.f.

Tabulations

1st Floor 2nd Floor Ft. Porch Bk Porch Mechanical Garage

Total

A-9

FOUNDATION/PLUMBING PLAN



HOUSING ANALYSIS FOR CASE NO. **Z2024-058** 

### PLANNING AND ZONING DEPARTMENT

385 S. GOLIAD STREET • ROCKWALL, TX 75087

PHONE: (972) 771-7745 • EMAIL: PLANNING@ROCKWALL.COM

### ADJACENT HOUSING ATTRIBUTES

ADDRESS	HOUSING TYPE	YEAR BUILT	HOUSE SF	ACCESSORY BUILDING	EXTERIOR MATERIALS
702 S. Alamo Road	Vacant	N/A	N/A	N/A	N/A
704 S. Alamo Road	Vacant	N/A	N/A	N/A	N/A
706 S. Alamo Road	Single-Family Home	1981	4,374	N/A	Brick and Siding
710 S. Alamo Road	Single-Family Home	1981	4,957	N/A	Brick and Stucco
804 S. Alamo Road	Vacant	N/A	N/A	N/A	N/A
806 S. Alamo Road	Single-Family Home	2007	3,745	N/A	Brick
808 S. Alamo Road	Single-Family Home	2015	3,814	N/A	Brick
703 Forest Trace	Single-Family Home	1978	4,730	N/A	Brick
705 Forest Trace	Single-Family Home	2003	4,085	N/A	Brick and Stone
707 Forest Trace	Single-Family Home	1976	3,346	90	Brick, Stone, & Siding
709 Forest Trace	Vacant	N/A	N/A	N/A	N/A
711 Forest Trace	Single-Family Home	1985	3,540	N/A	Brick
·	A) (ED A O EO	4004	4.074	00	<u> </u>

AVERAGES: 1991 4,074 90



HOUSING ANALYSIS FOR CASE NO. **Z2024-058** 

PLANNING AND ZONING DEPARTMENT
385 S. GOLIAD STREET • ROCKWALL, TX 75087
PHONE: (972) 771-7745 • EMAIL: PLANNING@ROCKWALL.COM



702 S. Alamo Road



704 S. Alamo



HOUSING ANALYSIS FOR CASE NO. **Z2024-058** 

PLANNING AND ZONING DEPARTMENT
385 S. GOLIAD STREET • ROCKWALL, TX 75087
PHONE: (972) 771-7745 • EMAIL: PLANNING@ROCKWALL.COM



706 S. Alamo Road



710 S. Alamo Road



HOUSING ANALYSIS FOR CASE NO. **Z2024-058** 

PLANNING AND ZONING DEPARTMENT
385 S. GOLIAD STREET • ROCKWALL, TX 75087
PHONE: (972) 771-7745 • EMAIL: PLANNING@ROCKWALL.COM



804 S. Alamo Road



806 S. Alamo Road



HOUSING ANALYSIS FOR CASE NO. **Z2024-058** 

PLANNING AND ZONING DEPARTMENT
385 S. GOLIAD STREET • ROCKWALL, TX 75087
PHONE: (972) 771-7745 • EMAIL: PLANNING@ROCKWALL.COM



808 S. Alamo Road



703 Forest Trace



HOUSING ANALYSIS FOR CASE NO. Z2024-058

PLANNING AND ZONING DEPARTMENT
385 S. GOLIAD STREET • ROCKWALL, TX 75087
PHONE: (972) 771-7745 • EMAIL: PLANNING@ROCKWALL.COM



705 Forest Trace



707 Forest Trace



HOUSING ANALYSIS FOR CASE NO. Z2024-058

PLANNING AND ZONING DEPARTMENT
385 S. GOLIAD STREET • ROCKWALL, TX 75087
PHONE: (972) 771-7745 • EMAIL: PLANNING@ROCKWALL.COM







711 Forest Trace

#### ORDINANCE NO. 25-XX

#### SPECIFIC USE PERMIT NO. <u>S-3XX</u>

AN ORDINANCE OF THE CITY COUNCIL OF THE CITY OF ROCKWALL. TEXAS. **AMENDING** THE UNIFIED DEVELOPMENT CODE (UDC) [ORDINANCE NO. 20-02] OF THE CITY OF ROCKWALL, ROCKWALL COUNTY, TEXAS, AS PREVIOUSLY AMENDED, SO AS TO GRANT A SPECIFIC USE PERMIT (SUP) FOR RESIDENTIAL INFILL IN AN ESTABLISHED SUBDIVISION TO ALLOW THE CONSTRUCTION OF A SINGLE-FAMILY HOME ON A 0.1960-ACRE PARCEL OF LAND, IDENTIFIED AS LOT 2, BLOCK A, HIGHRIDGE ADDITION, CITY OF ROCKWALL, ROCKWALL COUNTY, TEXAS; AND MORE SPECIFICALLY DESCRIBED AND DEPICTED IN EXHIBIT 'A' OF THIS ORDINANCE; PROVIDING FOR SPECIAL CONDITIONS; PROVIDING FOR A PENALTY OF FINE NOT TO EXCEED THE SUM OF TWO THOUSAND DOLLARS (\$2,000.00) FOR EACH OFFENSE; PROVIDING FOR A SEVERABILITY CLAUSE; PROVIDING FOR A REPEALER CLAUSE; PROVIDING FOR AN EFFECTIVE DATE.

**WHEREAS**, the City has received a request by Jerret R.Smith for the approval of a <u>Specific Use Permit (SUP)</u> for Residential Infill in an Established Subdivision for the purpose of constructing a single-family home on a 0.1960-acre parcel of land identified as Lot 2, Block A, Highridge Addition, City of Rockwall, Rockwall County, Texas, zoned Single-Family 10 (SF-10) District, addressed as 704 S. Alamo Road, and being more specifically described and depicted in *Exhibit 'A'* of this ordinance, which herein after shall be referred to as the *Subject Property* and incorporated by reference herein; and

WHEREAS, the Planning and Zoning Commission of the City of Rockwall and the governing body of the City of Rockwall, in compliance with the laws of the State of Texas and the ordinances of the City of Rockwall, have given the requisite notices by publication and otherwise, and have held public hearings and afforded a full and fair hearing to all property owners generally, and to all persons interested in and situated in the affected area and in the vicinity thereof, the governing body in the exercise of its legislative discretion has concluded that and the Unified Development Code (UDC) [Ordinance No. 20-02] of the City of Rockwall should be amended as follows:

NOW, THEREFORE, BE IT ORDAINED by the City Council of the City of Rockwall, Texas;

**SECTION 1.** That the Unified Development Code (UDC) [*Ordinance No. 20-02*] of the City of Rockwall, as heretofore amended, be and the same is hereby amended so as to grant a Specific Use Permit (SUP) for *Residential Infill in an Established Subdivision* to allow for the construction of a single-family home in an established subdivision in accordance with Article 04, *Permissible Uses*, of the Unified Development Code (UDC) [*Ordinance No. 20-02*] on the *Subject Property*; and,

**SECTION 2.** That the Specific Use Permit (SUP) shall be subject to the requirements set forth in Subsection 03.01, *General Residential District Standards*, and Subsection 03.07, *Single-Family 10 (SF-10) District*, of Article 05, *District Development Standards*, of the Unified Development

Z2024-058: SUP for 704 S. Alamo Road Ordinance No. 25-XX; SUP # S-3XX City of Rockwall, Texas

Code (UDC) [Ordinance No. 20-02] -- as heretofore amended and may be amended in the future -- and with the following conditions:

#### 2.1 OPERATIONAL CONDITIONS

The following conditions pertain to the construction of a single-family home on the *Subject Property* and conformance to these operational conditions are required:

- 1) The development of the *Subject Property* shall generally conform to the <u>Residential Plot Plan</u> as depicted in *Exhibit 'B'* of this ordinance.
- 2) The construction of a single-family home on the *Subject Property* shall generally conform to the *Building Elevations* depicted in *Exhibit 'C'* of this ordinance.
- 3) All residential structures shall be constructed with a minimum 3:12 roof pitch.
- 4) The residential plot plan shall meet the required side yard setback of six (6) feet; and,
- 5) Once construction of the single-family home has been completed, inspected, and accepted by the City of Rockwall, this Specific Use Permit (SUP) shall expire, and no further action by the property owner shall be required.

#### 2.2 COMPLIANCE

Approval of this ordinance in accordance with Subsection 02.02, *Specific Use Permits (SUP)* of Article 11, *Development Applications and Review Procedures*, of the Unified Development Code (UDC) will require the *Subject Property* to comply with the following:

- 1) Upon obtaining a *Building Permit*, should the contractor operating under the guidelines of this ordinance fail to meet the minimum operational requirements set forth herein and outlined in the Unified Development Code (UDC), the City may (*after proper notice*) initiate proceedings to revoke the Specific Use Permit (SUP) in accordance with Subsection 02.02(F), *Revocation*, of Article 11, *Development Applications and Revision Procedures*, of the Unified Development Code (UDC) [*Ordinance No. 20-02*].
- **SECTION 3.** That the official zoning map of the City be corrected to reflect the changes in zoning described herein.
- **SECTION 4.** That all ordinances of the City of Rockwall in conflict with the provisions of this ordinance be, and the same are hereby repealed to the extent of that conflict.
- **SECTION 5.** Any person, firm, or corporation violating any of the provisions of this ordinance shall be deemed guilty of a misdemeanor and upon conviction shall be punished by a penalty of fine not to exceed the sum of *TWO THOUSAND DOLLARS* (\$2,000.00) for each offence and each and every day such offense shall continue shall be deemed to constitute a separate offense.
- **SECTION 6.** If any section or provision of this ordinance or the application of that section or provision to any person, firm, corporation, situation or circumstance is for any reason judged invalid, the adjudication shall not affect any other section or provision of this ordinance or the application of any other section or provision to any other person, firm, corporation, situation or circumstance, and the City Council declares that it would have adopted the valid portions and applications of the ordinance without the invalid parts and to this end the provisions of this ordinance shall remain in full

Z2024-058: SUP for 704 S. Alamo Road Ordinance No. 25-XX; SUP # S-3XX Page | 2 City of Rockwall, Texas

force and effect.

**SECTION 7.** That this ordinance shall take effect immediately from and after its passage.

PASSED AND APPROVED BY THE CITY COUNCIL OF THE CITY OF ROCKWALL, TEXAS, THIS THE  $6^{\rm th}$  DAY OF JANUARY, 2025.

	Trace Johannesen, <i>Mayor</i>
ATTEST:	
Kristy Teague, City Secretary	
APPROVED AS TO FORM:	
Frank J. Garza, City Attorney	

1st Reading: December 16, 2024

2<sup>nd</sup> Reading: January 6, 2025

# Exhibit 'A': Location Map

Address: 704 S. Alamo Road

Legal Description: Lot 2, Block A, Highridge Addition

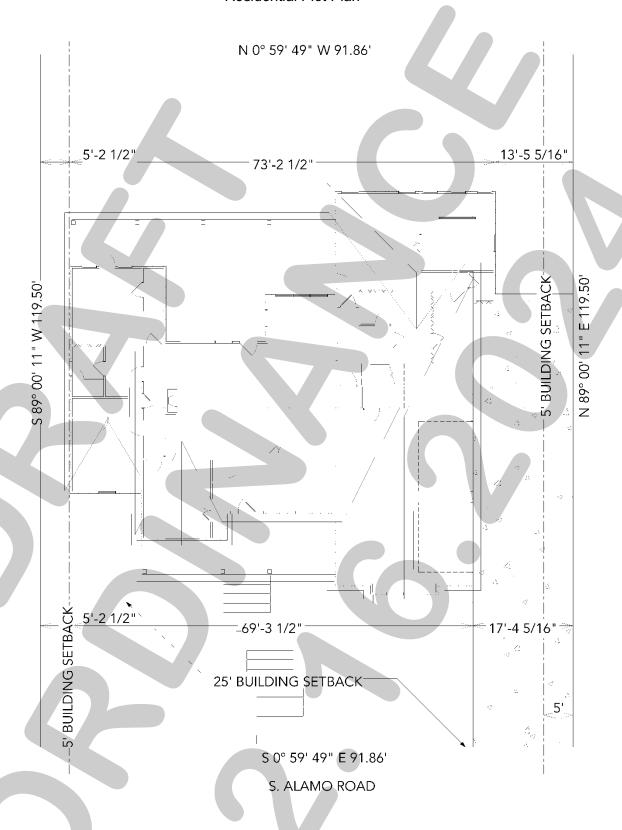


Z2024-058: SUP for 704 S. Alamo Road Ordinance No. 25-XX; SUP # S-3XX

Page | 4

City of Rockwall, Texas

**Exhibit 'B':**Residential Plot Plan



Z2024-058: SUP for 704 S. Alamo Road Ordinance No. 25-XX; SUP # S-3XX

Page | 5

City of Rockwall, Texas

Exhibit 'C':
Building Elevations




Z2024-058: SUP for 704 S. Alamo Road Ordinance No. 25-XX; SUP # S-3XX

Page | 6

City of Rockwall, Texas

Exhibit 'C':
Building Elevations





385 S. GOLIAD STREET • ROCKWALL, TX 75087 PHONE: (972) 771-7745 • EMAIL: PLANNING@ROCKWALL.COM

TO: Mayor and City Council

DATE: December 16, 2024

APPLICANT: Daryl Schroeder

CASE NUMBER: Z2024-059; Specific Use Permit (SUP) for a Short-Term Rental at 117 Lanshire Drive

#### **SUMMARY**

Hold a public hearing to discuss and consider a request by Daryl Schroeder for the approval of a <u>Specific Use Permit (SUP)</u> for Short-Term Rental on a 0.1515-acre parcel of land identified as Lot 16, Block D, Lynden Park Estates, Phase 3, City of Rockwall, Rockwall County, Texas, zoned Planned Development District 17 (PD-17), addressed as 117 Lanshire Drive, and take any action necessary.

#### **BACKGROUND**

The subject property was annexed on May 19, 1986 by *Ordinance No. 86-37* [Case No. A1986-005]. At the time of annexation, the subject property was a portion of a larger 103.79-acre tract of land (i.e. Tract 2 of the E.P. Gaines Chisum Survey, Abstract No. 64), and was zoned Agricultural (AG) District. On December 4, 1995, the subject property was rezoned to Planned Development District 17 (PD-17) for Single Family 7 (SF-7) District land uses. On December 28, 2001, the subject property was platted as Lot 20, Block D, Lynden Park, Phase 3 Addition as part of Case No. PZ2001-076-01. According to the Rockwall Central Appraisal District (RCAD), the existing 3,591 SF single-family home situated on the subject property was constructed in 2003.

#### **PURPOSE**

The applicant -- Daryl Schroeder-- is requesting the approval of a <u>Specific Use Permit (SUP)</u> for the purpose of allowing a <u>Short-Term Rental (Non-Owner-Occupied Single-Family Home)</u> on the subject property, which is located within 1,000-feet of an existing <u>Short-Term Rental (Non-Owner-Occupied Single-Family Home)</u>.

#### ADJACENT LAND USES AND ACCESS

The subject property is addressed as 117 Lanshire Drive. The land uses adjacent to the subject property are as follows:

North:

Directly north of the subject property is Lynden Park Estates, Phase 2 Addition, which was established on December 22, 2000 and consists of 104 single-family residential lots. Beyond this is Lynden Park Estates, Phase 1B Addition, which was established on August 4, 1997 and consists of 27 single-family residential lots. North of this is Lynden Park Estates, Phase 1A Addition, which was established on June 10, 1997 and consists of 70 single-family residential lots. All of the Lynden Park Estates Subdivision is zoned Planned Development District 17 (PD-17) for Single Family 7 (SF-7) District land uses. Beyond this is W. Ralph Hall Parkway, which is classified as an M4D (*i.e. major collector, four [4] lane, divided roadway*) on the City's Master Thoroughfare Plan contained in the OURHometown Vision 2040 Comprehensive Plan.


East:

Directly east of the subject property is Lynden Park Estates, Phase 4 Addition, which was established on January 5, 2005 and consists of 94 single-family residential lots. This area is zoned Planned Development District 17 (PD-17) for Single-Family 7 (SF-7) District land uses. Beyond this is a 90.50-acre vacant tract of land, which is a part of a larger 140.50-acre tract of land (*i.e. Tract 3 of the G Wells Survey, Abstract No. 219*), which is zoned Planned Development District 101 (PD-101) for Single-Family 10 (SF-10) District land uses. This is the future location of the Peachtree Meadows Subdivision, which is currently under construction.

<u>South</u>: Directly south of the subject property is the continuation of Lynden Park Estates, Phase 3 Addition. Beyond this is Tubbs Road, which is classified as an M4U (*i.e. major collector, four [4] lane, undivided roadway*) on the City's Master Thoroughfare Plan contained in the OURHometown Vision 2040 Comprehensive Plan. Beyond this is Rockwall Lake Estates, Phase 1 Addition, which was established on June 15, 1956 and is zoned Planned Development District 75 (PD-75).

<u>West</u>: Directly west of the subject property is the Windmill Ridge Estates Subdivision, which was established on September 9, 1962 and consists of 551 single-family residential lots. Beyond this is Horizon Road (*i.e. FM 3097*), which is classified as a TXDOT4D (*i.e. Texas Department of Transportation, four [4] lane, divided roadway*) on the City's Master Thoroughfare Plan contained in the OURHometown Vision 2040 Comprehensive Plan.

MAP 1: LOCATION MAP YELLOW: SUBJECT PROPERTY



#### CHARACTERISTICS OF THE REQUEST AND CONFORMANCE TO THE CITY'S CODES

On April 1, 2024, the City Council approved *Ordinance No. 24-10*, which amended both the Unified Development Code (UDC) and the Municipal Code of Ordinances for the purpose of creating zoning and regulatory restrictions for *Short-Term Rentals*.

Specifically, this ordinance: [1] amended the *Permissible Land Use Charts* to create a *Short-Term Rental* land use, [2] created *Conditional Land Use Standards* for each type of *Short-Term Rental* (i.e. Owner Occupied and Non-Owner Occupied), [3] created a *Short-Term Rental Permit and Registration Program*, [4] created *General Standards* for *Short-Term Rentals*, [5] established a minimum general commercial insurance coverage requirement, [6] established enforcement and penalty procedures, [7] required a responsible party as part of the permit and registration, [8] created an appeal process, and [9] established non-conforming rights for properties that were in operation prior to the adoption of the ordinance. As part of this process, staff sent out notices to all existing *Short-Term Rentals* in the City of Rockwall, and established a *grace period* from April 1, 2024 to July 1, 2024 to allow existing *Short-Term Rentals* the ability to submit for a *Short-Term Rental Permit and Registration*. During this *grace period* existing *Short-Term Rentals* were exempted from the proximity requirements established by the zoning ordinance.

According to Article 13, *Definitions*, of the Unified Development Coe (UDC), a *Short-Term Rental* is defined as "... a residential dwelling unit, apartment, condominium, or *Guest Quarters/Secondary Living Unit/Accessory Dwelling Unit* in which the entire structure or a portion thereof is offered for rent for a period exceeding 12-hours, but less than 30 consecutive days, to a particular occupant. In practice, a *Short-Term Rental* is considered to be a residential land use, and is not considered to be a *Limited-Service Hotel, Full-Service Hotel, Residence Hotel, Motel*, or *Bed and Breakfast* as defined in this Unified Development Code (UDC)." This definition section goes on to define a *Non-Owner Occupied Short-Term Rental* as "(a) single-family home, townhome, or duplex -- or a portion thereof -- in which the property owner or operator does not occupy the dwelling unit during the rental, or that the owner or property owner does not occupy another dwelling unit -- or portion thereof -- on the same property (i.e. the property owner or operator is not on-site as an occupant during the rental of the property)." According to the *Permissible Use Charts* contained in Article 04, *Permissible Uses*, of the Unified Development Code (UDC), a *Non-Owner-Occupied Short-Term Rental* is permitted in a Single-Family 7 (SF-7) District with the following conditions:

- (a) Short-Term Rentals that are Non-Owner-Occupied shall not be located within 1,000-feet of another Short-Term Rental that is Non-Owner Occupied; however, Short-Term Rentals that were in existence prior to April 1, 2024 that [1] meet the criteria established in Subsection 06.05, Non-Conforming Short-Term Rentals, of this Article, and [2] received a valid permit and registration -- in accordance with Article 2, Short-Term Rentals, of Chapter 13, Rental Housing, of the Municipal Code of Ordinances -- prior to July 1, 2024 shall be exempted from the proximity requirements.
- (b) Short-Term Rentals that are Non-Owner-Occupied that do not meet proximity requirements may be considered on a case-by-case basis by the Planning and Zoning Commission and City Council through a Specific Use Permit (SUP). In considering a Specific Use Permit (SUP) for a Short-Term Rental that is Non-Owner-Occupied the Planning and Zoning Commission and City Council shall consider the size, location, and impact of the proposed and existing Short-Term Rentals on the adjacent residential properties and their occupants.
- (c) The Short-Term Rental shall not incorporate accessory land uses that are not permitted within the underlying zoning district (e.g. Banquet Facility/Event Hall which includes meeting halls and wedding venues) as stipulated by the Permissible Use Charts.
- (d) In order to establish and operate a *Short-Term Rental* (*Non-Owner-Occupied Single-Family Home, Townhome, or Duplex*) in the City of Rockwall, a permit and registration shall be required in accordance with the requirements of Article 2, *Short-Term Rentals*, of Chapter 13, *Rental Housing*, of the *Municipal Code of Ordinances*.

In this case, the applicant submitted a request for a *Non-Owner-Occupied Short-Term Rental (STR)* at 117 Lanshire Drive, and at the time of application it was determined that there was already a permitted *Non-Owner-Occupied Short-Term Rental* within 1,000-feet of the subject property, and that the applicant's request failed to meet the proximity requirements to allow another *Non-Owner-Occupied Short-Term Rental*. Based on this, the applicant was notified that a *Specific Use Permit (SUP)* would need to be requested before the *Short-Term Rental Permit* could be submitted and issued. In response to this, the applicant has provided the necessary permit application and photos of the property, which are included in the attached packet.

#### STAFF'S ANALYSIS

When evaluating a Specific Use Permit (SUP) for a Non-Owner-Occupied Short-Term Rental, the Planning and Zoning Commission and City Council should assess the size, location, and impact of both the proposed and existing Short-Term Rentals

on nearby residential properties and their occupants. The proposed Short-Term Rental is located 58.80-feet from an existing, permitted Non-Owner-Occupied Short-Term Rental (i.e.114 Lanshire Drive) [Permit No. STR2024-3481] that accommodates up to eight (8) guests with three (3) bedrooms and three (3) bathrooms. In addition, the proposed Short-Term Rental is also located within the 1,000-foot buffer of two (2) other Non-Owner-Occupied Short-Term Rentals (STRs) [i.e. 112 Sequoia Road and 141 Summerhill Drive]. These three (3) Non-Owner-Occupied Short-Term Rentals (STRs) were in existence before the Short-Term Rental (STR) ordinance was adopted on April 1, 2024 and applied for the Short-Term Rental (STR) permit within the three (3) month grace period. The proposed Short-Term Rental is a 3,591 SF single-family home that has five (5) bedrooms and three (3) bathrooms. In this case, the City Council – pending a recommendation from the Planning and Zoning Commission – must consider if the request for the Specific Use Permit (SUP) for a Non-Owner-

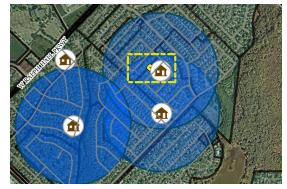


FIGURE 1: SUBJECT PROPERTY PROXIMITY TO EXISTING NON-OWNER-OCCUPIED SHORT-TERM RENTAL

Occupied Short-Term Rental (STR) would constitute a proliferation of the land use within this subdivision. With all that being said, a Specific Use Permit (SUP) is a discretionary decision for the City Council pending a recommendation from the Planning and Zoning Commission.

#### **NOTIFICATIONS**

On November 21, 2024, staff mailed 154 notices to property owners and occupants within 500-feet of the subject property. Staff also notified the Lynden Park Homeowners Association (HOA), which was the only homeowners association or neighborhood organization within 1,500-feet of the subject property participating in the Neighborhood Notification Program. Additionally, staff posted a sign on the subject property, and advertised the public hearings in the Rockwall Herald Banner as required by the Unified Development Code (UDC). At the time this report was drafted, staff has received one (1) notice in favor and two (2) notices in opposition of the applicant's request.

#### **CONDITIONS OF APPROVAL**

If the City Council chooses to approve of the applicant's request for a <u>Specific Use Permit (SUP)</u> for a Non-Owner-Occupied Short-Term Rental (STR), then staff would propose the following conditions of approval:

- (1) The applicant shall be responsible for maintaining compliance with the operational conditions contained in the <u>Specific Use</u> Permit (SUP) ordinance and which are detailed as follows:
  - (1) The Subject Property shall conform to the information provided within the <u>Short-Term Rental Permit Application</u> depicted in Exhibits 'B' of this ordinance; and,
  - (2) After the issuance of a Short-Term Rental Permit and Registration by the City of Rockwall, should the applicant allow this permit/registration to expire, lapse or be revoked by the City of Rockwall, this Specific Use Permit (SUP) shall automatically expire and be considered abandoned in accordance with Subsection 02.02, Specific Use Permit (SUP), of Article 11, Development Applications and Review Procedures, of the Unified Development Code (UDC).
- (2) Upon obtaining a *Short-Term Rental Permit and Registration*, should the property owner/responsible party operating under the guidelines of this ordinance fail to meet the minimum operational requirements set forth herein and outlined in the Unified Development Code (UDC), the City may (*after proper notice*) initiate proceedings to revoke the Specific Use Permit (SUP) in accordance with Subsection 02.02(F), *Revocation*, of Article 11, *Development Applications and Revision Procedures*, of the Unified Development Code (UDC) [*Ordinance No. 20-02*].

#### PLANNING AND ZONING COMMISSION

On December 10, 2024, the Planning and Zoning Commission approved a motion to deny the <u>Specific Use Permit (SUP)</u> by a vote of 6-0. According to Subsection 02.03(G), *Protest of a Zoning Change*, of Article 11, *Development Applications and Review Procedures*, of the Unified Development Code (UDC), if a zoning change "...is recommended for denial by the Planning and

Zoning Commission, such zoning change or Specific Use Permit (SUP) shall require a supermajority vote ( <i>i.e.</i> a three-fourths vote of those members present), with a minimum of four (4) votes in the affirmative required for approval."



# DEVEL MENT APPLICATION

City of Rockwall Planning and Zoning Department 385 S. Goliad Street Rockwall, Texas 75087

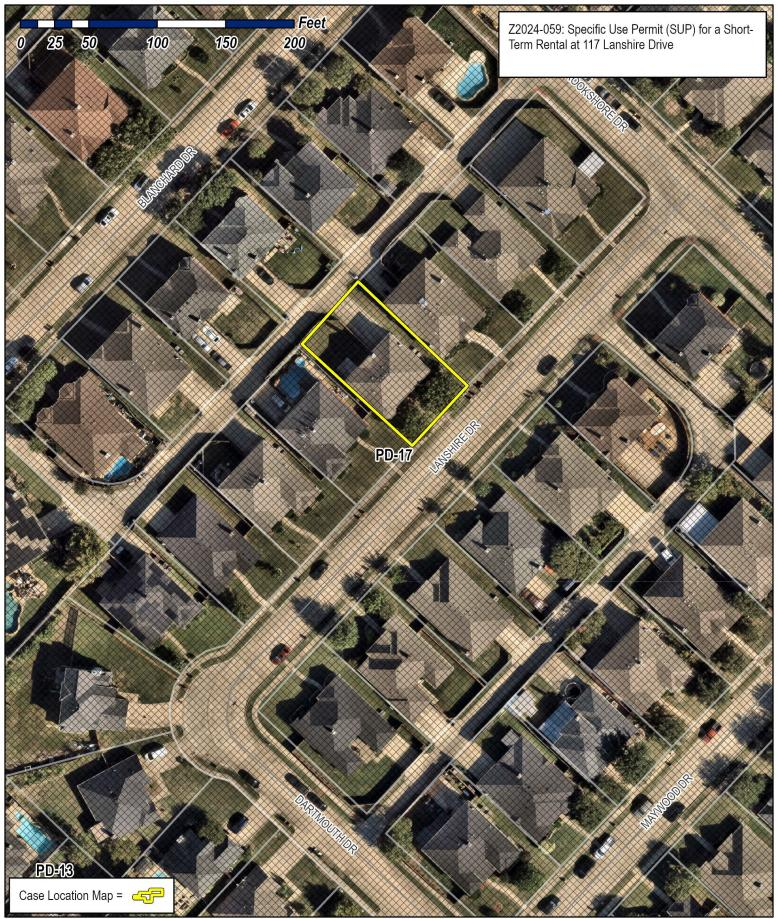
PLANNI & ZONING CASE	NO.
	NOT CONSIDERED ACCEPTED BY THE DIRECTOR AND CITY ENGINEER HAVE
DIRECTOR OF PLANNING:	

CITY ENGINEER: PLEASE CHECK THE APPROPRIATE BOX BELOW TO INDICATE THE TYPE OF DEVELOPMENT REQUEST [SELECT ONLY ONE BOX]: **PLATTING APPLICATION FEES: ZONING APPLICATION FEES:** ■ MASTER PLAT (\$100.00 + \$15.00 ACRE) 1 ☐ ZONING CHANGE (\$200.00 + \$15.00 ACRE) 1 K SPECIFIC USE PERMIT (\$200.00 + \$15.00 ACRE) 1 & 2 ☐ PRELIMINARY PLAT (\$200.00 + \$15.00 ACRE) 1 □ PD DEVELOPMENT PLANS (\$200.00 + \$15.00 ACRE) 1 ☐ FINAL PLAT (\$300.00 + \$20.00 ACRE) 1 ☐ REPLAT (\$300.00 + \$20.00 ACRE) 1 OTHER APPLICATION FEES: ☐ AMENDING OR MINOR PLAT (\$150.00) □ TREE REMOVAL (\$75.00) ☐ PLAT REINSTATEMENT REQUEST (\$100.00) ☐ VARIANCE REQUEST/SPECIAL EXCEPTIONS (\$100.00) 2 NOTES SITE PLAN APPLICATION FEES: TIN DETERMINING THE FEE, PLEASE USE THE EXACT ACREAGE WHEN MULTIPLYING BY THE PER ACRE AMOUNT. FOR REQUESTS ON LESS THAN ONE ACRE, ROUND UP TO ONE (1) ACRE. ☐ SITE PLAN (\$250.00 + \$20.00 ACRE) 1 ? A \$1,000.00 FEE WILL BE ADDED TO THE APPLICATION FEE FOR ANY REQUEST THAT INVOLVES CONSTRUCTION WITHOUT OR NOT IN COMPLIANCE TO AN APPROVED BUILDING ☐ AMENDED SITE PLAN/ELEVATIONS/LANDSCAPING PLAN (\$100.00) PROPERTY INFORMATION [PLEASE PRINT] 117 Lanshire Dr Rockwall **ADDRESS** Lynden Park Estates SUBDIVISION LOT **BLOCK GENERAL LOCATION** ZONING, SITE PLAN AND PLATTING INFORMATION [PLEASE PRINT] Single **CURRENT USE CURRENT ZONING** PROPOSED USE PROPOSED ZONING LOTS [CURRENT] LOTS [PROPOSED] **ACREAGE** 25 SITE PLANS AND PLATS: BY CHECKING THIS BOX YOU ACKNOWLEDGE THAT DUE TO THE PASSAGE OF HB3167 THE CITY NO LONGER HAS FLEXIBILITY WITH REGARD TO ITS APPROVAL PROCESS, AND FAILURE TO ADDRESS ANY OF STAFF'S COMMENTS BY THE DATE PROVIDED ON THE DEVELOPMENT CALENDAR WILL RESULT IN THE DENIAL OF YOUR CASE. OWNER/APPLICANT/AGENT INFORMATION [PLEASE PRINT/CHECK THE PRIMARY CONTACT/ORIGINAL SIGNATURES ARE REQUIRED] Daryl Schroeder □ APPLICANT **W**OWNER arul Schroeder CONTACT PERSON CONTACT PERSON 205 Lake Glen Cir **ADDRESS ADDRESS** Rockwall TX 75081 CITY, STATE & ZIP CITY, STATE & ZIP 425-931 -1518 PHONE PHONE E-MAIL E-MAIL NOTARY VERIFICATION [REQUIRED] Schroeder [OWNER] THE UNDERSIGNED, WHO BEFORE ME, THE UNDERSIGNED AUTHORITY, ON THIS DAY PERSONALLY APPEARED LOCAL STATED THE INFORMATION ON THIS APPLICATION TO BE TRUE AND CERTIFIED THE FOLLOWING: J "I HEREBY CERTIFY THAT I AM THE OWNER FOR THE PURPOSE OF THIS APPLICATION; ALL INFORMATION SUBMITTED HEREIN IS TRUE AND CORRECT; AND THE APPLICATION FEE OF S. 0. TO COVER THE COST OF THIS APPLICATION, HAS BEEN PAID TO THE CITY OF ROCKWALL ON THIS THE DAY OF CONTROL OF SUBMITTED TO PROVIDE INFORMATION CONTAINED WITHIN THIS APPLICATION TO THE PUBLIC. THE CITY IS ALSO AUTHORIZED AND PERMITTED TO REPRODUCE ANY COPYRIGHTED INFORMATION SUBMITTED IN CONJUNCTION WITH THIS APPLICATION, IF SUCH REPRODUCTION IS ASSOCIATED OR IN RESPONSE TO A REQUE KAREN PORTER Notary ID #133883341 GIVEN UNDER MY HAND AND SEAL OF OFFICE ON THIS THE 15My Commission Expires July 28, 2026

DEVELOPMENT APPLICATION • CITY OF ROCKWALL • 385 SOUTH GOLIAD STREET • ROCKWALL, TX 75087 • [P] (972) 771-7745

OWNER'S SIGNATURE

NOTARY PUBLIC IN AND FOR THE STATE OF TEXAS





# City of Rockwall Planning & Zoning Department 385 S. Goliad Street Rockwall, Texas 75087

(P): (972) 771-7745 (W): www.rockwall.com

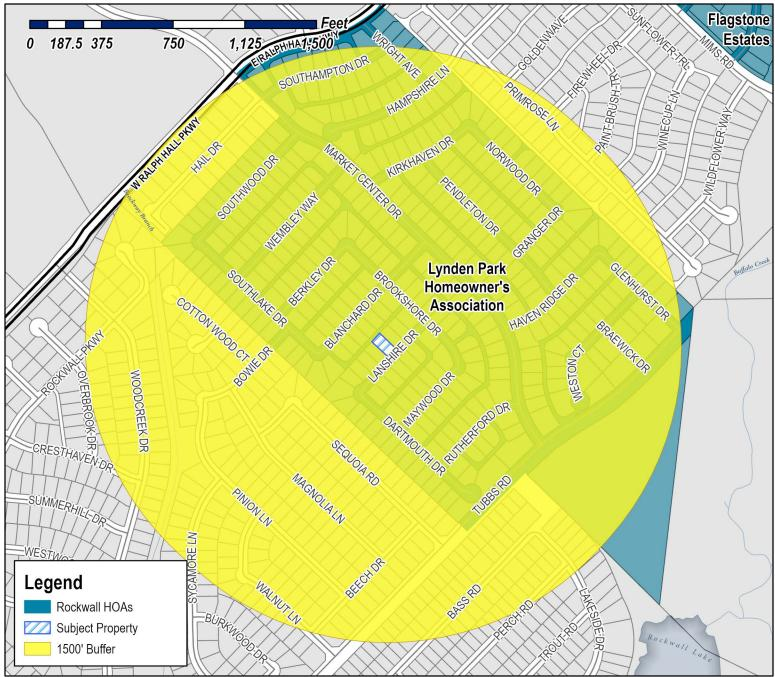
The City of Rockwall GIS maps are continually under development and therefore subject to change without notice. While we endeavor to provide timely and accurate information, we make no guarantees. The City of Rockwall makes no warranty, express or implied, including warranties of merchantability and fitness for a particular purpose. Use of the information is the sole responsibility of the user.





The City of Rockwall GIS maps are continually under development and therefore subject to change without notice. While we endeavor to provide timely and accurate information, we make no guarantees. The City of Rockwall makes no warranty, express or implied, including warranties of merchantability and fitness for a particular purpose. Use of the information is the sole responsibility of the user.





Case Number: Z2024-059

Case Name: Specific Use Permit (SUP) for a

**Short-Term Rental** 

Case Type: Zoning

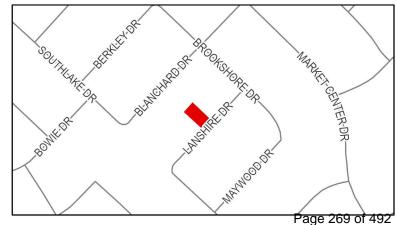
**Zoning:** Planned Development District 17

(PD-17)

Case Address: 117 Lanshire Drive

Date Saved: 11/15/2024

For Questions on this Case Call (972) 771-7745



#### Ross, Bethany

From: Zavala, Melanie

Sent: Wednesday, November 20, 2024 2:02 PM

**Cc:** Miller, Ryan; Lee, Henry; Ross, Bethany; Guevara, Angelica

**Subject:** Neighborhood Notification Program [Z2024-059]

**Attachments:** HOA Map (11.15.2024).pdf; Public Notice (P&Z) (11.18.2024).pdf

#### HOA/Neighborhood Association Representative:

Per your participation in the <u>Neighborhood Notification Program</u>, you are receiving this notice to inform your organization that a zoning case has been filed with the City of Rockwall that is located within 1,500-feet of the boundaries of your neighborhood. As the contact listed for your organization, you are encouraged to share this information with the residents of your subdivision. Please find the attached map detailing the property requesting to be rezoned in relation to your subdivision boundaries. Additionally, below is the summary of the zoning case that will be published in the Rockwall Herald Banner on <u>Friday, November 22, 2024</u>. The Planning and Zoning Commission will hold a public hearing on <u>Tuesday, December 10, 2024 at 6:00 PM</u>, and the City Council will hold a public hearing on <u>Monday, December 16, 2024 at 6:00 PM</u>. Both hearings will take place at 6:00 PM at City Hall, 385 S. Goliad, Rockwall, TX 75087.

All interested parties are encouraged to submit public comments via email to <a href="Planning@rockwall.com">Planning@rockwall.com</a> at least 30 minutes in advance of the meeting. Please include your name, address, and the case number your comments are referring to. These comments will be read into the record during each of the public hearings. Additional information on all current development cases can be found on the City's website: <a href="https://sites.google.com/site/rockwallplanning/development/development-cases.">https://sites.google.com/site/rockwallplanning/development/development-cases.</a>

#### Z2024-059: SUP for Short-Term Rental

Hold a public hearing to discuss and consider a request by Daryl Schroeder for the approval of a <u>Specific Use Permit (SUP)</u> for Short-Term Rental on a 0.1515-acre parcel of land identified as Lot 16, Block D, Lynden Park Estates, Phase 3, City of Rockwall, Rockwall County, Texas, zoned Planned Development District 17 (PD-17), addressed as 117 Lanshire Drive, and take any action necessary.

Thank you,

## Melanie Zavala

Planning & Zoning Coordinator | Planning Dept. | City of Rockwall 385 S. Goliad Street | Rockwall, TX 75087

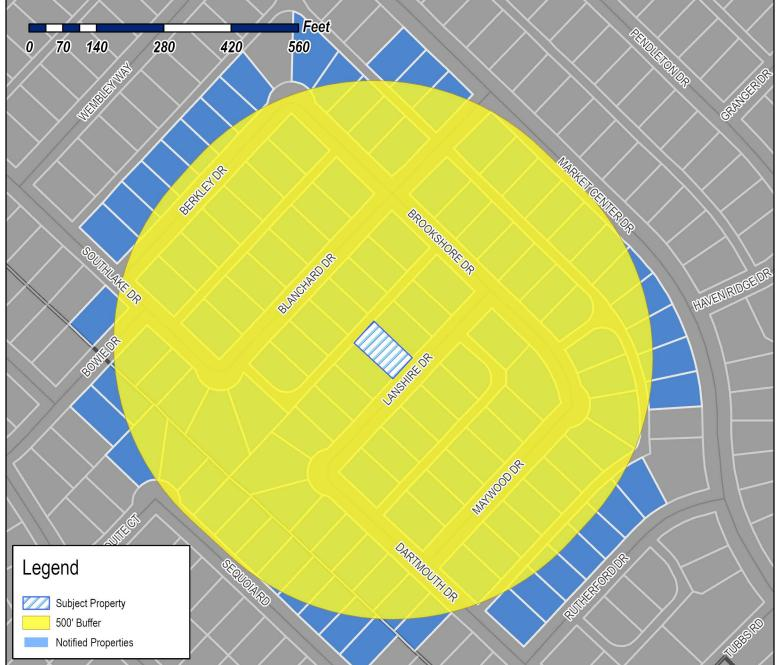
Planning & Zoning Rockwall

972-771-7745 Ext. 6568



The City of Rockwall GIS maps are continually under development and therefore subject to change without notice. While we endeavor to provide timely and accurate information, we make no guarantees. The City of Rockwall makes no warranty, express or implied, including warranties of merchantability and fitness for a particular purpose. Use of the information is the sole responsibility of the user.





Case Number: Z2024-059

Case Name: Specific Use Permit (SUP) for a

Short-Term Rental

Case Type: Zoning

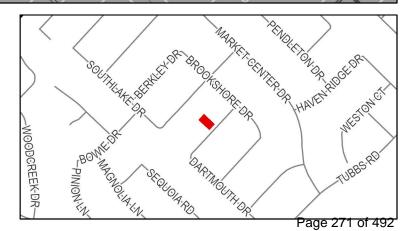
**Zoning:** Planned Development District 17

(PD-17)

Case Address: 117 Lanshire Drive

Date Saved: 11/15/2024

For Questions on this Case Call: (972) 771-7745



HOLLAND STEVEN & NAOMI 100 BROOKSHORE DRIVE ROCKWALL, TX 75032

#### PURCHASING FUND 2023-2, LLC 1001 S CAPITAL OF TEXAS HWY BLDG 1 STE 100 WEST LAKE HILLS, TX 78746

ISYA LIMITED PARTNERSHIP 1018 MOUNT AUBURN DALLAS, TX 75223

KFLETSION SIMON HADEGE 102 BROOKSHORE DR ROCKWALL, TX 75032 BURGETT BRYAN DELL 104 BROOKSHORE DR ROCKWALL, TX 75032 CAMPBELL FLORENCE I 106 BROOKSHORE DR ROCKWALL, TX 75032

STARNES CHARLES O & LORRAINE K 108 BROOKSHORE DR ROCKWALL, TX 75032 RESIDENT 110 BROOKSHORE DR ROCKWALL, TX 75032 OFFILL ROBERT L & CRYSTAL J 110 LANSHIRE DR ROCKWALL, TX 75032

DELIZ CRYSTAL D 110 MAYWOOD DRIVE ROCKWALL, TX 75032

RESIDENT 111 LANSHIRE DR ROCKWALL, TX 75032 ENRIGHT THOMAS & ROXANNE 111 MAYWOOD DR ROCKWALL, TX 75032

MARCIA GAIL BROWN BORDERS LIVING TRUST 111 RUTHERFORD DR ROCKWALL, TX 75032 RESIDENT 112 MAYWOOD DR ROCKWALL, TX 75032 GUAJARDO RAUL E & JORDANNE MORROW 112 BROOKSHORE DRIVE ROCKWALL, TX 75032

RESIDENT 113 LANSHIRE DR ROCKWALL, TX 75032 RESIDENT 113 RUTHERFORD DR ROCKWALL, TX 75032 GONZALEZ VICTOR M 113 MAYWOOD ROCKWALL, TX 75032

CSH PROPERTY ONE, LLC 1131 W WARNER RD STE 102 TEMPE, AZ 85284 RESIDENT 114 MAYWOOD DR ROCKWALL, TX 75032 GALLOWAY STEPHEN J & GWENDOLYN R 114 BROOKSHORE DR ROCKWALL, TX 75032

LECLERC ANDRE 114 LANSHIRE DR ROCKWALL, TX 75032 RESIDENT 115 MAYWOOD DR ROCKWALL, TX 75032 BOYLE HEBRON VICTORIA 115 LANSHIRE DR ROCKWALL, TX 75032

LO CHAYRA & JUDY LAM 115 RUTHERFORD DR ROCKWALL, TX 75032 RESIDENT 116 MAYWOOD DR ROCKWALL, TX 75032 WAFER CHRISTOPHER D & WILANDA L 116 BROOKSHORE DR ROCKWALL, TX 75032

TRAN NGOC AND XUYEN HUYNH 116 LANSHIRE DR ROCKWALL, TX 75032 RESIDENT 117 LANSHIRE DR ROCKWALL, TX 75032 IGNACIO DAVID SCOTT A 117 BERKLEY DRIVE ROCKWALL, TX 75032 LIMON MARIA ARACELY AND NORBERTO 117 MAYWOOD ROCKWALL, TX 75032 CLARK ERIC DWAYNE & PATRICIA D 117 RUTHERFORD DR ROCKWALL, TX 75032 RESIDENT 118 BROOKSHORE DR ROCKWALL, TX 75032

RESIDENT 118 MAYWOOD DR ROCKWALL, TX 75032 VAN HEYST DAUAN N & RANDALL 118 LANSHIRE DR ROCKWALL, TX 75032 RESIDENT 119 SOUTHLAKE DR ROCKWALL, TX 75032

PAGADUAN KEVIN I & DEEJAY 119 LANDSHIRE DRIVE ROCKWALL, TX 75032 NUNEZ ARMANDO M & DELIA ANGUIANO 119 MAYWOOD ROCKWALL, TX 75032 SOUMIE NAHNAH P 119 RUTHERFORD DR ROCKWALL, TX 75032

RESIDENT 120 LANSHIRE DR ROCKWALL, TX 75032 SAMMIS FLEETWOOD & MELONIE 120 MAYWOOD ROCKWALL, TX 75032 WANI LLC 12048 S.E. 210TH STREET KENT, WA 98031

RESIDENT 121 RUTHERFORD DR ROCKWALL, TX 75032 CALAGUING MILA B 121 BERKLEY DR ROCKWALL, TX 75032 WILLIAMS LATONYA 121 BLANCHARD DRIVE ROCKWALL, TX 75032

UKPAI OGBEYALU 121 LANSHIRE DR ROCKWALL, TX 75032 SIMONS EKATERINA SMIRNOVA & CHRISTOPHER
CLARK
121 MAYWOOD
ROCKWALL, TX 75032

RESIDENT 122 BERKLEY DR ROCKWALL, TX 75032

MARROQUIN DOMINGO & CLAUDIA D 122 BLANCHARD DR ROCKWALL, TX 75032 HOUSER MICKEY AND JENNIFFER MALABOSA 122 LANSHIRE DRIVE ROCKWALL, TX 75032

CORUJO JAMES AND JANISS 122 MAYWOOD DR ROCKWALL, TX 75032

COZART MICHAEL 123 LANSHIRE DR ROCKWALL, TX 75032 MAREZ SARAH E AND MICHAEL E 123 MAYWOOD DRIVE ROCKWALL, TX 75032 JACKSON DALE E 123 RUTHERFORD DR ROCKWALL, TX 75032

MYLES BOBBY J JR 123 SOUTHLAKE DR ROCKWALL, TX 75032 BYERS JEFFREY 124 BROOKSHORE DR ROCKWALL, TX 75032 CUELLAR JOEL A & MARTHA C 124 LANSHIRE DR ROCKWALL, TX 75032

RODRIGUEZ RUBEN & LUCY 125 BERKLEY DR ROCKWALL, TX 75032 ELKINS THOMAS 125 BLANCHARD DR ROCKWALL, TX 75032 HUA THI THIEN HUONG 125 LANSHIRE DR ROCKWALL, TX 75032

NABI NABIULLAH AND SIMIN **DUNN CLAYTON F AND JILLIAN RESIDENT** 126 BERKLEY DRIVE 126 BLANCHARD 127 SOUTHLAKE DR ROCKWALL, TX 75032 ROCKWALL, TX 75087 ROCKWALL, TX 75032 MUCHILWA PHENIKE AND FAY TERRENCE R & RENEE L RESIDENT **OLVER SAMUEL** 127 LANSHIRE DR 129 BERKLEY DR 128 BROOKSHORE DRIVE ROCKWALL, TX 75032 ROCKWALL, TX 75032 ROCKWALL, TX 75032 SKYLES BRENDA RENEE AND RICHARD ERIC PEMBERTON DAVID S & SABRINA AL BANNA WALID AHMAD HYATT 129 BLANCHARD DR 130 BLANCHARD DRIVE 130 BERKLEY DR ROCKWALL, TX 75032 ROCKWALL, TX 75032 ROCKWALL, TX 75032 BANKS LIDIA ELIZABETH & DARREL JAMES RESIDENT **COKELEZ KENAN** 131 SOUTHLAKE DRIVE 132 BROOKSHORE DR 132 SEQUOIA ROAD ROCKWALL, TX 75032 ROCKWALL, TX 75032 ROCKWALL, TX 75032 PROPERTY RENAISSANCE INVESTMENTS LLC RESIDENT **UDOFIA UKO** 1321 UPLAND DR UNIT 6293 133 BERKLEY DR 133 BLANCHARD DR HOUSTON, TX 77043 ROCKWALL, TX 75032 ROCKWALL, TX 75032 NAIDOO VINCENT PAUL & SCHENNEL PEREIRA & BIRDSONG SERENA AND RESIDENT PONAMAL NAIDOO BILLY COCHARD 135 SOUTHLAKE DR 134 BERKLEY DR 134 BLANCHARD DR ROCKWALL, TX 75032 ROCKWALL, TX 75032 ROCKWALL, TX 75032 RESIDENT RESIDENT RESIDENT 136 BROOKSHORE DR 137 BLANCHARD DR 136 SEQUOIA RD ROCKWALL, TX 75032 ROCKWALL, TX 75032 ROCKWALL, TX 75032 WESTERVELT BARBARA RESIDENT RESIDENT 137 BERKLEY DR 138 BERKLEY DR 138 BLANCHARD DR ROCKWALL, TX 75032 ROCKWALL, TX 75032 ROCKWALL, TX 75032 RESIDENT **ROSARIO JUAN** DEDNER WANDA G 140 BROOKSHORE DRIVE 140 SEQUOIA RD 141 BERKLEY DR ROCKWALL, TX 75032 ROCKWALL, TX 75032 ROCKWALL, TX 75032 MORGAN PAULA JOSEPH STEPHEN K & JESSY CONFIDENTIAL 141 BLANCHARD DR 142 BERKLEY DR 142 BLANCHARD DRIVE ROCKWALL, TX 75032 ROCKWALL, TX 75032 ROCKWALL, TX 75032

NGUYEN VINH AND GINA SEDLAK AMANDA MARIE THOMAS MAKIA S 14264 FAITH DR 144 SEQUOIA ROAD 145 BERKLEY DR FRISCO, TX 75035 ROCKWALL, TX 75032 ROCKWALL, TX 75032 **TATUM LANCE & APRIL** RESIDENT **GONZALEZ GRACIELA & ROLANDO** 145 BLANCHARD DR 146 BOWIE DR 146 BERKLEY DR ROCKWALL, TX 75032 ROCKWALL, TX 75032 ROCKWALL, TX 75032 MURPHY AUDREY LENEE ANDREWS RESIDENT RESIDENT 146 BLANCHARD DR 147 MESQUITE CT 148 SEQUOIA RD ROCKWALL, TX 75032 ROCKWALL, TX 75032 ROCKWALL, TX 75032 **BOYD SONIA B AND** RESIDENT **TUNNELL DAVID AND PENNY** MACEO R PRICE JR 150 BOWIE DR 152 SEQUOIA ROAD 150 BLANCHARD DRIVE ROCKWALL, TX 75032 ROCKWALL, TX 75032 ROCKWALL, TX 75032 ARGONAUT RENTALS SERIES B LLC SHAH VIREN MENCHACA JENNIFER 1521 FAIRFIELD DR 156 SEQUOIA 160 SEQUOIA RD PLANO, TX 75074 ROCKWALL, TX 75032 ROCKWALL, TX 75032 **KAO GEN FANG** SUAREZ MARIA J & BETSY M RIVERA ERIK 161 PINE DR 164 SEQUOIA RD 168 SEQUOIA RD PORT TOWNSEND, WA 98368 ROCKWALL, TX 75032 ROCKWALL, TX 75032 RIDGEWAY RYAN A & HARRIS H JORGENSEN PANG SUSAN JANG RESIDENT 225 DARTMOUTH DR 1935 WIND HILL RD 2033 HUNTCLIFFE CT ROCKWALL, TX 75087 ALLEN, TX 75013 ROCKWALL, TX 75032 ARELLANO-CRUZ PAULA M AND FELIX TATE ANTHONY R **AUSTIN TAMIKA S** 227 DARTMOUTH DR 227 LUMSDEN CIR W APT 101 229 DARTMOUTH DR ROCKWALL, TX 75032 COLLIERVILLE, TN 38017 ROCKWALL, TX 75032 RODRIGUEZ ROGELIO RESIDENT RATHMELL DONNA SUE 231 DARTMOUTH DR 233 DARTMOUTH DR 235 DARTMOUTH DR ROCKWALL, TX 75032 ROCKWALL, TX 75032 ROCKWALL, TX 75032 SAGUM CHRISTOPHER AND MONICA AMH 2014-2 BORROWER LLC MANDARI EMILIANA 2351 BRITTAN AVE 237 DARTMOUTH DR 23975 PARK SORRENTO SUITE 300 SAN CARLOS, CA 94070 ROCKWALL, TX 75032 CALABASAS, CA 91302

AMERICAN HOMES 4 RENT PROPERTIES EIGHT LLC 23975 PARK SORRENTO SUITE 300 CALABASAS, CA 91302

AH4R PROPERTIES TWO LLC 23975 PARK SORRENTO SUITE 300 CALABASAS, CA 91302 LU TIANSHI 2840 CLEAR CREEK DRIVE ROCKWALL, TX 75032

FALLS DAVID & TERRI 309 ROOKERY CT MARCO ISLAND, FL 34145 520 YFLK LLC 3105 CORNELL AVENUE DALLAS, TX 75205 RAMIREZ RAUL JR 3145 MARKET CENTER DR ROCKWALL, TX 75032

DASGUPTA MONOROMA & MALA DAS GUPTA 3149 MARKET CENTER DR ROCKWALL, TX 75032 DOWLATSHAHI MIRABOUTALEB S MOLLY D DOWLATSHAHI 3153 MARKET CENTER DR ROCKWALL, TX 75032 ALVARADO DEANDRA CHRISTINE AND DANIEL ALONSO 3159 MARKET CENTER DRIVE ROCKWALL, TX 75032

ABU JENABO 3163 MARKET CENTER DRIVE ROCKWALL, TX 75032 SANCHEZ RINA 3167 MARKET CENTER DR ROCKWALL, TX 75032 RESIDENT
3171 MARKET CENTER DR
ROCKWALL, TX 75032

FIGUEROA MARISELA L AND SUSAN L FIGUEROA 3175 MARKET CENTER DR ROCKWALL, TX 75032

GLENN JUDITH J 3179 MARKET CENTER DR ROCKWALL, TX 75032 PARKER EDDIE E 3181 MARKET CENTER DR ROCKWALL, TX 75032

HUYNH ANNIE 3183 MARKET CENTER DR ROCKWALL, TX 75032 IHNE FAMILY TRUST
WILLIAM F IHNE & HENRIETTA IHNE - TRUSTEES
3187 MARKET CENTER DR
ROCKWALL, TX 75032

NGUYEN JONATHAN L JR 3191 MARKET CENTER DR ROCKWALL, TX 75032

SMIETANKO MIECZYSLAW Z SZPYRKO AND MIROSLAWA AND MAGDALENA SMIETANKO 3193 MARKET CENTER DR ROCKWALL, TX 75032

LOZA FABIOLA ESTRADA 4518 CARMEL LN ROWLETT, TX 75088 CHEN QINGSHENG & YAN FENG 4715 147TH PL SE BELLEVUE, WA 98006

LIGHT JEFF 519 INTERSTATE 30 #140 ROCKWALL, TX 75032 YIP FRANCIS W AND MARGARET W 545 MOUNTAIN HOME DR SAN JOSE, CA 95136 GJD REAL ESTATE LLC- 121 RUTHERFORD SERIES 637 FOREST BEND DRIVE PLANO, TX 75025

ALSAMMAK PROPERTIES LLC- SERIES 3 7857 CR 542 NEVADA, TX 75173 ALSAMMAK AHMED AND BAN AL TAIE 7858 CR 542 NEVADA, TX 75173

HUTCHINS MATTHEW AND JULIE 9 LANTERN DRIVE HEATH, TX 75032

AMERICAN RESIDENTIAL LEASING COMPANY LLC ATTN: PROPERTY TAX DEPARTMENT 23975 PARK SORRENTO, SUITE 300 CALABASAS, CA 91302 AMH 2014-3 BORROWER LLC
ATTN: PROPERTY TAX DEPARTMENT 23975
PARK SORRENTO SUITE 300
CALABASAS, CA 91302

ELLIS MARK AND DENISE HENRY M/R , TX RSB TOKEN INVESTMENTS LLC PO BOX 1664 ROCKWALL, TX 75087

#### PROGRESS RESIDENTIAL BORROWER 16 LLC PO BOX 4090 SCOTTSDALE, AZ 85261

HENDERSON NORMA PO BOX 705 ROCKWALL, TX 75087

PARAMOUNT LAURELS LLC PO BOX 786 WYLIE, TX 75098 Property Owner and/or Resident of the City of Rockwall:

You are hereby notified that the City of Rockwall Planning and Zoning Commission and City Council will consider the following application:

#### Z2024-059: SUP for Short Term Rental

Hold a public hearing to discuss and consider a request by Daryl Schroeder for the approval of a Specific Use Permit (SUP) for Short-Term Rental on a 0.1515-acre parcel of land identified as Lot 16, Block D, Lynden Park Estates, Phase 3, City of Rockwall, Rockwall County, Texas, zoned Planned Development District 17 (PD-17), addressed as 117 Lanshire Drive, and take any action necessary.

For the purpose of considering the effects of such a request, the Planning and Zoning Commission will hold a public hearing on Tuesday, December 10, 2024 at 6:00 PM, and the City Council will hold a public hearing on Monday, December 16, 2024 at 6:00 PM. These hearings will be held in the City Council Chambers at City Hall, 385 S. Goliad Street.

As an interested property owner, you are invited to attend these meetings. If you prefer to express your thoughts in writing please return the form to:

#### **Bethany Ross**

Rockwall Planning and Zoning Dept. 385 S. Goliad Street Rockwall, TX 75087

You may also email your comments to the Planning Department at planning@rockwall.com. If you choose to email the Planning Department please include your name and address for identification purposes.

Your comments must be received by Monday, December 16, 2024 at 4:00 PM to ensure they are included in the information provided to the City Council.

Sincerely,

Ryan Miller, AICP

Director of Planning & Zoning





	MORE INFORMATION ON THIS CASE CAN BE FOUND AT. https://sites.google.com/siterockwaiipianning/development/development/cases
	PLEASE RETURN THE BELOW FORM
Case No.	Z2024-059: SUP for Short Term Rental
Please pla	ace a check mark on the appropriate line below:
☐ I am in	favor of the request for the reasons listed below.
☐ I am o	pposed to the request for the reasons listed below.
Name:	
Address:	

Tex. Loc. Gov. Code, Sec. 211.006 (d) If a proposed change to a regulation or boundary is protested in accordance with this subsection, the proposed change must receive, in order to take effect, the affirmative vote of at least three-fourths of all members of the governing body. The protest must be written and signed by the owners of at least 20 percent of either: (1) the area of the lots or land covered by the proposed change; or (2) the area of the lots or land immediately adjoining the area covered by the proposed change and extending 200 feet from that area.

PLEASE SEE LOCATION MAP OF SUBJECT PROPERTY ON THE BACK OF THIS NOTICE

 From:
 Planning

 Subject:
 SUP: Z2024-059

**Date:** Tuesday, December 10, 2024 9:57:48 AM

I am in favor for the SUP because I assume that it will be well managed and the exterior will be more maintained than some of the rentals in the neighborhood. There is no reason that short term rentals should be banned when other houses in the neighborhood are run like a hostel - renting out rooms to numerous tenants with turnover almost monthly. A short term rental will have no less cars on the street than the house I am referring to - there are at least 6 cars at all times, with a semi truck cab also there for days at a time.

Thank you, Brenda Skyles

The information contained in this e-mail may be privileged, confidential, and/or protected from disclosure. If you are the intended recipient, further disclosures are prohibited without proper authorization. If you are not the intended recipient (or have received this e-mail in error) please notify the sender immediately and destroy this e-mail. Any unauthorized copying, disclosure or distribution of the material in this e-mail is strictly prohibited and no waiver of any attorney-client, work product, or other privilege is intended. No binding agreement on behalf of Baylor Scott & White Health, or any affiliated entity, is permitted by e-mail without express written confirmation by a duly authorized representative of Baylor Scott & White Health.

CAUTION: This email originated from outside of the organization. Do not click links or open attachments unless you recognize the sender and know the content is safe.

CAUTION: This email originated from outside of the organization. Do not click links or open attachments unless you recognize the sender and know the content is safe.

From:

To: Ross, Bethany; Planning; Deejay Pagaduan

**Subject:** Case #: Z2024-059

**Date:** Thursday, December 12, 2024 9:41:25 AM

#### Good morning,

I am stating my reasons for voting a "NO" as I am the owner of the residence DIRECTLY next door (119 Lanshire Dr.) to the residence in question (117 Lanshire Dr.). I have 4 daughters, 2 of which are 7 yr old SPECIAL NEEDS TWINS who live with my wife and me.

A short-term, Airbnb-style, home would be a disaster for our community of young families, especially mine. My SPECIAL NEEDS TWINS have ANXIETY issues, who are bothered by the slightest abrupt NOISE. Our homes are TOO CLOSE, as I share a fence with the residence in question, too close to buffer any noises or SAFEGUARD against unruly, dangerous, behaviors that a short-term rental would invite with those looking to party with alcohol on a daily basis.

A Dallas Fire Marshall lives in our neighborhood and HIGHLY recommends AGAINST a short-term rental as the Dallas Fire Dept. deals with CONSTANT COMPLAINTS from similar rentals every day. The likelihood of PARTIES with ALCOHOL within a neighborhood of YOUNG FAMILIES whose houses with little to NO ROOM in between them is UNSAFE, irrational and irresponsible on the part of decision-makers. Also, our street is not big enough for multiple vehicles of invited guests looking to party on a nightly basis.

A short-term rental is a VERY HIGH-RISK proposal with absolutely NO GOOD BENEFITS to the surrounding community. Our local POLICE and FIRE DEPARTMENTS would be adversely affected as they'd be called upon often due to the endless SAFETY HAZARDS posed by irresponsibly placing a short-term rental right in the middle of a tight community of young family residents.

So please consider highly my VOTE AGAINST the idea of a short-term rental. All of my neighbors whom I've spoken with have similar concerns and unanimously say an emphatic "NO!"

Thank you,

Kevin Pagaduan 119 Lanshire Drive Rockwall, TX 75032 214-681-0825

Sent from my iPhone

CAUTION: This email originated from outside of the organization. Do not click links or open attachments unless you recognize the sender and know the content is safe.

CAUTION: This email originated from outside of the organization. Do not click links or open attachments unless you recognize the sender and know the content is safe.

Property Owner and/or Resident of the City of Rockwall:

You are hereby notified that the City of Rockwall Planning and Zoning Commission and City Council will consider the following application:

#### 72024-059: SUP for Short Term Rental

Hold a public hearing to discuss and consider a request by Daryl Schroeder for the approval of a <u>Specific Use Permit (SUP)</u> for Short-Term Rental on a 0.1515-acre parcel of land identified as Lot 16, Block D, Lynden Park Estates, Phase 3, City of Rockwall, Rockwall County, Texas, zoned Planned Development District 17 (PD-17), addressed as 117 Lanshire Drive, and take any action necessary.

For the purpose of considering the effects of such a request, the Planning and Zoning Commission will hold a public hearing on <u>Tuesday, December 10, 2024 at 6:00 PM</u>, and the City Council will hold a public hearing on <u>Monday, December 16, 2024 at 6:00 PM</u>. These hearings will be held in the City Council Chambers at City Hall, 385 S. Goliad Street.

As an interested property owner, you are invited to attend these meetings. If you prefer to express your thoughts in writing please return the form to:

#### **Bethany Ross**

Rockwall Planning and Zoning Dept. 385 S. Goliad Street Rockwall, TX 75087

You may also email your comments to the Planning Department at planning@rockwall.com. If you choose to email the Planning Department please include your name and address for identification purposes.

Your comments must be received by Monday, December 16, 2024 at 4:00 PM to ensure they are included in the information provided to the City Council.

Sincerely,

Ryan Miller, AICP Director of Planning & Zoning USE THIS OR CODE TO GO DIRECTLY TO THE WEBSITE



MORE INFORMATION ON THIS CASE CAN BE FOUND AT: https://sites.google.com/site/rockwallplanning/development/development-cases

Case No. Z2024-059: SUP for Short Term Rental

Please place a check mark on the appropriate line below:

DI EASE RETIIRN THE RELOW FORM

I am in favor of the request for the reasons listed below.

I am opposed to the request for the reasons listed below.

Short-Term Rental (STR) offer's no Value to our Neighbors or Neighbors had

(STR's offers only one's a short time convenience).

STR could affect our property market value.

STR's has a history of neighborhood problems annecessary distress,

Name: Eddie PARKER

Address: 3181 Market Center Dr

Tex. Loc. Gov. Code, Sec. 211.006 (d) If a proposed change to a regulation or boundary is protested in accordance with this subsection, the proposed change must receive, in order to take effect, the affirmative vote of at least three-fourths of all members of the governing body. The protest must be written and signed by the owners of at least 20 percent of either. (1) the area of the lots or land covered by the proposed change; or (2) the area of the lots or land immediately adjoining the area covered by the proposed change and extending 200 feet from that area.

PLEASE SEE LOCATION MAP OF SUBJECT PROPERTY ON THE BACK OF THIS NOTICE

# RO

#### SHORT-TERM RENTAL PERMIT APPLICATION AND REGISTRATION

City of Rockwall
Neighborhood Improvement Services (NIS) Department
385 S. Goliad Street
Rockwall, Texas 75087

STAFF USE ONLY ———— RECEIVED BY:	
DATE RECEIVED:	
STR PERMIT NO.	

A	KNOWLEDGE	MENTS BY PROPERT	TY OWNER IP	PLEASE INITIAL BY EACH STATEMEN	<b>T</b> 1
~~	/   \	MINISTED DI LIVOI EIG	, ,	I FEVOR HILLY DI PUCH CIVIPINE	1.1

I acknowledge that a Short-Term Rental Permit granted by the City of Rockwall does not supersede any property specific restrictions against Short-Term Rentals that may exist under law, agreement, lease, covenant, or deed restriction.

Lacknowledge that if three (3) violations/citations occur in any consecutive 12-month period, that my Short-Term Rental Permit will be revoked and that I will not be eligible to apply for a new Short-Term Rental Permit for 12-months from the date of revocation. In addition, I acknowledge that the City of Rockwall will have the right to inspect my property when a violation is reported or suspected.

Lacknowledge that a Short-Term Rental Permit and any non-conforming rights associated with a Short-Term Rental Permit are non-transferable to another property owner or operator, or address or location.

Lacknowledge that Lam responsible for remitting all applicable state, county, and local hotel occupancy taxes in a timely manner pursuant to all applicable laws and the requirements of Chapter 13, Rental Housing, of the Municipal Code of Ordinance. Lalso acknowledge that failure to pay hotel occupancy tax will result in the revocation of my Short-Term Rental Permit.

I acknowledge that a Short-Term Rental Permit is valid for a period of three (3) years, and — as the owner of the subject property — it is my responsibility to apply for a renewal 30-days prior to the expiration of my Short-Term Rental Permit. Should I fail to submit a renewal application in this time period, I will forfeit all non-conforming rights and be required to submit a new as plication that will be subject to all the current requirements stipulated by the Unified Development Code (UDC) and Chapter 13, Rental Housing, of the Municipal Code of Ordinances.

RE	CIS	:TR	ΔΤΙ	ΠN	TYPE

New Registration | 
Renewal of an Existing Registration

Was this property being used as a short-term rental prior to April 1, 2024? ☐ Yes | ▶ No

#### PROPERTY INFORMATION (PLEASE PRINT)

Address 117 Lanshire Dr
Subdivision Lynden Park Estate Phase 3

Lot 16

Block
General Location

#### TYPE OF SHORT-TERM RENTAL

Please indicate the type of short-term rental being permitted and registered:

- □ SHORT-TERM RENTAL (OWNER-OCCUPIED SINGLE-FAMILY HOME, TOWNHOME, OR DUPLEX). A single-family home, townhome, or duplex or portion thereof in which the property owner or operator, as reflected in a valid lease agreement, is a resident (i.e. occupies the primary structure) and is present during the rental. This includes when a Guest Quarters/Secondary Living Unit/Accessory Dwelling Unit is detached from the primary structure and either the primary or secondary structure is rented, but the owner or operator resides on the property.
- SHORT-TERM RENTAL (NON-OWNER-OCCUPIED SINGLE-FAMILY HOME, TOWNHOME, OR DUPLEX). A single-family home, townhome, or duplex -- or a portion thereof -- in which the property owner or operator does not occupy the dwelling unit during the rental, or that the owner or property owner does not occupy another dwelling unit -- or portion thereof -- on the same property (i.e. the property owner or operator is not on-site as an occupant during the rental of the property).
- □ <u>SHORT-TERM RENTAL (APARTMENT OR CONDOMINIUM)</u>. An apartment or condominium (or similar multi-family structure, excluding duplexes, but including triplexes or quadplexes, as defined in this Unified Development Code [UDC]} or a portion thereof in which the property owner or operator may or may not be an occupant of the dwelling unit during the rental.

#### PROPERTY OWNER INFORMATION [PLEASE PRINT]

Name	Daryl	Schr	order		Phone	425 - 93	1-15	7/8			
maming / laar abo	12.05	Lake	Glen	circle	City	Rockwall	State	TX	Zip Code	75087	
Email	.4										

#### RESPONSIBLE PARTY [PLEASE PRINT]

Please note that a Responsible Party is required for all Short-Term Rental Permit applications. A Responsible Party is a local representative that resides in Rockwall County and who is available at all time the rental is in use. The Responsible Party must be available within one (1) hour of contact and must be authorized to make decisions regarding the property and its occupants.

Same as Property	y Owner				
Name		Phon	e		
Mailing Address		City	,	State	Zip Code
Email					

# 20

#### SHORT-TERM RENTAL PERMIT APPLICATION AND REGISTRATION

City of Rockwall Neighborhood Improvement Services (NIS) Department 385 S. Goliad Street Rockwall, Texas 75087

#### REQUIREMENTS CHECKLIST

Please indicate that the following required items have been provided with this application by checking the box next to each required item:

- REGISTRATION FEE. A \$500.00 application fee payable to the City of Rockwall.
- SITE PLAN. A site plan showing the location of the Short-Term Rental and the parking areas provided for the Short-Term Rental.
- PICTURES. Pictures of the subject property showing the rear, front, and side yards of the subject property. In addition, pictures of all structures one (1) per each façade of a structure and any on-site amenities.
- COMMERCIAL INSURANCE. Each Short-Term Rental shall be required to have and provide proof of general commercial insurance (or an equivalent) coverage of a minimum of \$500,000.00 per occurrence coverage and an aggregate of \$1,000,000.00.
- ☑ DRIVER LICENSE. A copy of the driver license for the property owner and responsible party.

#### **GENERAL STANDARDS CHECKLIST**

Please indicate that subject properly currently conforms with the following requirements by checking the box next to each general standard:

- ADVERTISING. All advertising for the Short-Term Rental including online or on a proprietary website, application, or other technology will include the Short-Term Rental Permit Number within the description or body of the advertisement for public reference.
- PARKING. The parking on the subject property currently conforms to the requirements of Table 5: Parking Requirement Schedule of Article 06, Parking and Loading, of the Unified Development Code (UDC). In addition, I understand that all parking shall be on an improved surface (i.e. gravel, pavers, asphalt, or concrete) and no guest or occupant will park on an unimproved surface (e.g. grass, vegetation, soil, etc.).
- EVACUATION PLAN. [ONLY APPLICABLE TO APARTMENTS AND CONDOMINIUMS THAT DO NOT HAVE DIRECT INGRESS/EGRESS TO THE EXTERIOR OF THE BUILDING FROM THE FRONT DOOR] An evacuation plan showing how to exit the building has been posted on the front door.
- X <u>TEMPORARY STRUCTURES</u>. There are <u>no</u> temporary structures (i.e. recreational vehicles/campers, vehicles intended for occupancy, tents, canopies or shade structures that are not permitted by the City of Rockwall, or similar structures or vehicles) being utilized as a Short-Term Rental.
- TRASH/RUBBISH/SOLID WASTE. There are enough City approved containers (i.e. a polycarts or approved garage cans) to hold all trash/rubbish/solid waste produced on-site. I also understand that it will be a violation to have any trash/rubbish/solid waste bagged or otherwise placed on the ground.
- SIGNAGE. No external signage shall be installed or constructed on the property indicating or advertising the property as a Short-Term Rental.
- FIRE EXTINGUISHER. A standard five (5) pound fire extinguisher (i.e. 2A:10B:C) has been properly mounted within 75-feet of all portions of the Short-Term Rental on each floor.
- SMOKE AND CARBON MONOXIDE DETECTORS. Operable smoke and carbon monoxide duectors have been installed in the Short-Term Rental in accordance with all applicable City of Rockwall codes.
- INGRESS/EGRESS. All bedrooms in the Short-Term Rental have at least one (1) operable emergency point of ingress/egress for rescue and escape (i.e. windows and/or doors).
- SLEEPING ACCOMMODATIONS. There is no overnight sleeping outdoors or outdoor sleeping spaces provided as part of the Short-Term Rental.
- TENANT NOTIFICATION. The following information has been posted in a visible and obvious location inside the Short-Term Rental: [1] the property owner's and/or the Responsible Party's contact information and phone number; [2] pertinent information relating to the aforementioned standards (i.e. the location of the required off-street parking; the schedule, location, and requirements regarding trash/rubbish/solid waste; information regarding the conduct of guests; and etc.); [3] information to assist guests in the case of an emergency (i.e. emergency and non-emergency telephone numbers for police, fire, and medical services); and, [4] a notice that failure to conform to the requirements and codes of the City of Rockwall is a violation, and that an owner, occupant, or visitor can be cited for violations to these requirements.

#### **RESPONSIBLE PARTY'S CERTIFICATION**

I hereby certify that I am the Responsible Party of the property identified in this application, and that my primary residence is located in Rockwall County. I further understand my responsibilities as the Responsible Party as stipulated by Chapter 13, Rental Housing, of the Municipal Code of Ordinances, and consent to have my information posted online. I further acknowledge that failure to comply with these requirements and attests will lead to the revocation of this Short-Term Kentan require.

GIVEN UNDER MY HAND AND SEAL OF OFFICE ON THIS THE 15 DAY OF NOVEMBER , 2024.

RESPONSIBLE PARTY'S SIGNATURE

NOTARY PUBLIC IN AND FOR THE STATE OF TEXAS

PROPERTY OWNER'S CERTIFICATION

I hereby certify that I am the property owner of the property identified in this application, and that all information provided on this application is true and correct. I also hereby certify that the property identified in this application is in compliance with all of the requirements of Chapter 13, Rental Housing, of the Municipal Code of Ordinances, and that it is my sole responsibility to ensure that the property continues to be in compliance with the report of the repor

GIVEN UNDER MY HAND AND SEAL OF OFFICE ON THIS THE 15 DAY OF NO WINDER

PROPERTY OWNER'S SIGNATURE

NOTARY PUBLIC IN AND FOR THE STATE OF TEXAS

On of his Rental REENIPORTER
Notary ID #133883341
My Commission Expires
July 28, 2026

Notary ID #133883341 My Commission Expires

-July 28, 2026



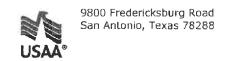












DARYL SCHROEDER 117 LANSHIRE DR ROCKWALL, TX 75032 November 12, 2024

Reference: Existing USAA Rental Property Insurance Policy Summary

We're writing to provide the following summary of the USAA rental property policy:

Effective date of policy:

Policy expiration date:

Policy location:

October 18, 2024 12:01 a.m. local time October 18, 2025 12:01 a.m. local time

117 LANSHIRE DR, ROCKWALL, TX 75032

Policy number: Named Insured: GIC 017729247 80A DARYL SCHROEDER

Description of coverage(s)

Dwelling coverage:
Home Protector:
Personal belongings:
Personal liability:
Medical payments:

\$559,000 Included \$5,000 \$500,000 \$5,000

Deductible(s)
All other perils:

\$2,000

Wind and hail: 2.00% (\$11,180)

**Revised Annual Premium:** 

\$2,718.65

Mortgage clause:

SFMC, LP ISAOA/ATIMA

5408 W PLANO PARKWAY

PLANO, TX 75093

Loan number:

Your Home Protector coverage, if included, provides you an additional 25% of dwelling coverage. Policy terms, conditions and exclusions apply.

## **Notification to Additional Interest Upon Cancellation**

If this policy is canceled or not renewed, the mortgagee/lender will be properly notified at least 10 days before the date cancellation or nonrenewal takes effect.

017729247 - DM-04664

131780-0521

If you have questions about the changes to the policy, please call us at 210-531-USAA (8722), our mobile shortcut #8722 or 800-531-8722. As always, we appreciate the opportunity to serve you.

Thank you, USAA General Indemnity Company

017729247 - DM-04664 131780-0521

# ACORD®

#### SHORT TERM RENTAL PROOF OF INSURANCE

# CERTIFICATE OF LIABILITY INSURANCE

DATE (MM/DD/YYYY) 06/04/2024

THIS CERTIFICATE IS ISSUED AS A MATTER OF INFORMATION ONLY AND CONFERS NO RIGHTS UPON THE CERTIFICATE HOLDER. THIS CERTIFICATE DOES NOT AFFIRMATIVELY OR NEGATIVELY AMEND, EXTEND OR ALTER THE COVERAGE AFFORDED BY THE POLICIES BELOW. THIS CERTIFICATE OF INSURANCE DOES NOT CONSTITUTE A CONTRACT BETWEEN THE ISSUING INSURER(S), AUTHORIZED REPRESENTATIVE OR PRODUCER, AND THE CERTIFICATE HOLDER.

ellevies) must be endered If SURPOGATION IS WANTED

certificate holder in lieu of such endorsement(8).	NAME:	
710000611	PHONE FA	X
ABC Insurance Services, LLC	(A) E-MAIL of incide (No. 100)	C No: 800-777-0001
50 On My Way, Suite 100	ADDRESS: BOCH SHIP & BC.COM	-
Somewhere, TX 75123	INSURER(S) AFFORDING COVERAGE	NAIC
HSURED	INSURER A: ABC Local Agents of Texas LLC	
	INSURER B :	
Jane & John Doe	INSURER C :	
123 North Side Street		
Fate, TX 75087	INSURER D :	
	INSURER E :	
2009 of 11 11 11 11 11 11 11 11 11 11 11 11 11	INSURER F:	
OVERAGES CERTIFICATE NUMBER:	REVISION NUMBI	ER:
THIS IS TO CERTIFY THAT THE POLICIES OF INSURANCE LISTED BELOW INDICATED. NOTWITHSTANDING ANY REQUIREMENT, TERM OR CONDI- CERTIFICATE MAY BE ISSUED OR MAY PERTAIN, THE INSURANCE AFF EXCLUSIONS AND CONDITIONS OF SUCH POLICIES. LIMITS SHOWN MAY	ITION OF ANY CONTRACT OR OTHER DOCUMENT WITH R FORDED BY THE POLICIES DESCRIBED HEREIN IS SUBJE HAVE BEEN REDUCED BY PAID CLAIMS.	ESPECT TO WHICH TH
R TYPE OF INSURANCE ADDL SUBR POLICY NUMB	POLICY EFF POLICY EXP (MM/DD/YYYY) (MM/DD/YYYY)	LIMITS
X COMMERCIAL GENERAL LIABILITY	06/27/2024 06/27/2025 EACH OCCURRENC	
	DAWAGE TO RENTED	
CLAIMS-MADE X OCCUR	PREMISES /Ea occurren	
	MED EXP (Any one pers	
	PERSONAL & ADV INJU	
GENL AGGREGATE LIMIT APPLIES PER:	GENERAL AGGREGATE	· ·
X POLICY PRO LOC	PRODUCTS - COMP/OP	AGG \$ 1,000.000
OTHER:	COMBINED SINGLE CIM	m - 2
AUTOMOBILE LIABILITY	(Es accident)	3
ANY AUTO	BODILY INJURY (Per pa	rson) \$
ALL OWNED SCHEDULED AUTOS	BODILY INJURY (Per acc	cident) \$
AUTOS AUTOS NON-OWNED AUTOS	PROPERTY DAMAGE (Per accident)	\$
UMBRELLA LIAB OCCUR	EACH OCCURRENCE	•
EXCESS LIAB CLAIMS-MADE	AGGREGATE	\$ 123
DED AETENTIONS		
WORKERS COMPENSATION AND EMPLOYERS' LIABILITY	STATUTE	TH-
	E.L. EACH ACCIDENT	s
ANY PROPRIETOR/PARTNER/EXECUTIVE OFFICER/MEMBER EXCLUDED?	E.L. DISEASE - EA EMPL	OYFE s
I ves, describe under	E.L. DISEASE - POLICY	-
DÉSCRIPTION OF OPERATIONS below	E.L. DISEASE - POLICY	LIMIT ;\$
SCRIPTION OF OPERATIONS / LOCATIONS / VEHICLES (ACORD 101, Additions) Remarks S	ichadula may ha attachad if more enace is nominal	and therefore to the said
ORT TERM RENTAL for: 1234 Sunny Place Circle, Rockwall, TX75087	consults, they be attached it made space to required,	
RTIFICATE HOLDER	CANCELLATION	
Which is a finite property approximately and the second se		ж
litional Insured:	SHOULD ANY OF THE ABOVE DESCRIBED POLICIES	
itional Insured: of Rockwall.	SHOULD ANY OF THE ABOVE DESCRIBED POLICIES THE EXPIRATION DATE THEREOF, NOTICE WILL	
RTIFICATE HOLDER  litional Insured:  of Rockwall.  S Goliad SI  kwall. TX 75087	SHOULD ANY OF THE ABOVE DESCRIBED POLICIES	
itional Insured: of Rockwall.	SHOULD ANY OF THE ABOVE DESCRIBED POLICIES THE EXPIRATION DATE THEREOF, NOTICE WILL	
itional Insured: of Rockwall. S Goliad St	SHOULD ANY OF THE ABOVE DESCRIBED POLICIES THE EXPIRATION DATE THEREOF, NOTICE WILL ACCORDANCE WITH THE POLICY PROVISIONS.	

The ACORD name and logo are registered marks of ACORD



# SHORT-TERM RENTALS LIABLITY INSURANCE REQUIREMENTS

# MUNICIPAL CODE OF ORDINANCES AND ARTICLE 04 AND 13 OF THE UDC ORDINANCE NO. 24-10:

7) Commercial Insurance. Each Short-Term Rental property shall be required to have general commercial insurance (or an equivalent) coverage of a minimum of \$500,000.00 per occurrence coverage and an aggregate of \$1,000,000.00. The applicant for a Short-Term Rental shall provide a copy of the certificate of insurance which shows the name insured, any additional insureds, the location address, the effective date, the coverage limit and type. The owner must notify the City of Rockwall within 30 days if the insurance status changes and provide the City with the updated insurance information. The Short-Term Rental Permit shall be revoked in accordance with Section 13-29, Revocation or Suspension of a Short-Term Rental Permit, of this Article if updated insurance information is not provided.

Z2024- 006: CH. 13 of the Municipal Code of Ordinances and Art. 04 & Art. 13 of the UDC Page | 5 City of Rockwall, Texas Ordinance No. 24-10

# How does Airbnb home insurance work?

For homeowners considering renting their property as a short-term rental via a website like Airbnb, you must know whether or not your <u>homeowners insurance</u> provides the proper coverage. Short-term rentals (STRs) most often require additional <u>endorsements</u> or a new type of coverage altogether. Below, you'll find out how a typical homeowners policy handles home sharing, as well as some short-term rental insurance options that can help ensure that you are properly covered.

# **Key Takeaways**

- Hosts of short-term rentals like Airbnbs require additional insurance to fully protect you and your belongings
- Airbnb offers its own type of insurance, but there are gaps in coverage that lead hosts to other options
- Some insurers offer home-sharing insurance options as an endorsement

# Does standard homeowners insurance cover Airbnb properties?

Homeowners insurance coverage was developed to offer protection in the event of <u>perils</u> (causes of loss) such as <u>fire</u>, lightning, and <u>wind</u>. Things quickly get murky when you operate a <u>business from your</u> home — and insurers typically consider home-sharing a business activity.

If you rent out your property regularly, a standard homeowners policy isn't likely to provide adequate coverage. Home insurance policies often exclude <u>liability coverage</u> — including <u>bodily injury</u> and <u>property damage</u> — <u>for any business activity run from the home</u>. If you are relying solely on your homeowners policy for protection, you may be at risk of being underinsured. Exception: Most homeowners insurance policies offer protection for the occasional rental, as long as you inform the company beforehand.

### Coverage by Policy Type for Short Term Rental Hosts

Coverage type	What it covers	Standard homeowners insurance	Other homeshare- specific policies	Standard landlord policy	Airbnb Insurance
Loss of rent coverage	Reimburses hosts for loss of rental income due to guest behavior	No	√*	<b>/*</b>	✓
Liability	Guest injuries and damages to property belonging to guests	Maybe**	✓	✓	✓
Personal Property	Covers damage to property belonging to you such as furniture and electronics	Maybe**	✓	✓	✓
Dwelling coverage	Covers the building itself and any damage that may arise	Maybe**	1	✓	✓

<sup>\*</sup>Coverage may be available but might require additional add-ons.

## The risks of home-sharing

Opening your home to strangers comes with some risks. Should a guest damage your belongings or incur bodily injury while staying on your property, you could be exposed to risk if you don't carry the correct insurance. Have a look at some of the most common risks of home-sharing below:

<sup>\*\*</sup>Claims accepted at the discretion of the carrier (most insurers won't cover claims resulting from commercial activity on your property under a standard home policy).

- Vandalism
- Theft
- Property damage
- Personal liability

Landlords may be liable for the actions of tenants renting out their apartments. If a guest is injured, the landlord — as the owner of the property — could be held liable depending on the situation. This is one reason that many leasing agreements explicitly prohibit home-sharing.

# What is home-sharing insurance?

Home-sharing insurance refers to the portion of insurance coverage necessary to protect your home as you operate an STR. Regular home-sharing is considered to be a business activity, rendering your standard homeowners policy nullified as it does not protect business activity on your property.

A standard home insurance policy provides liability coverage and property damage, typically extending to the *property's guests and their belongings*. Once you begin operating your home as an STR, this coverage suite may leave gaps.

In some cases, insurance companies offer protection for Airbnb or VRBO hosts with tenants who stay only occasionally. Bear in mind, however, the major differences between a one-off rental situation and the operation of a dedicated Airbnb business. To carry coverage in the latter case, you will need a homesharing endorsement or a separate commercial insurance policy.

Regular home-sharing is considered to be a business activity, and since standard homeowners policies do not cover this, you must add on an endorsement.

A short-term rental insurance <u>endorsement</u> may be available through your current insurance company. These cover theft and property damage. Certain endorsements may cover liability, theft, vandalism, as well as damage to guests' property.

However, if property rentals comprise a significant portion of your income, you may need to purchase a separate insurance policy. In many cases, a <u>landlord policy</u> may suffice. Landlord insurance covers the <u>primary dwelling</u>, <u>other structures</u> on the property, <u>personal property</u> inside the dwelling, lost rental income, and any liability claims filed against you.

Zebra tip: Consider specialized home-sharing insurance policies

Companies like Proper Insurance sell insurance products specifically tailored to Airbnb and the home-sharing industry. This is often known as **short-term rental insurance**. These policies cover issues such as accidental damage to property, infestations, and <u>mold</u>. They also increase your personal liability coverage substantially, even covering legal fees in the event claims are made against you.

# Does Airbnb offer insurance?

Some home-sharing companies offer a form of coverage for hosts. For instance, **Airbnb offers protection through their own program called AirCover**, which is free for hosts and automatically included. AirCover is the name of the overall protection plan and comprises three programs: **Host Damage Protection**, Host Liability Insurance, and Experience Liability Insurance.

The majority of hosts on the Airbnb platform rent out their homes for standard lodging purposes. Airbnb Experiences differ in that they include in-person activities hosted by local experts, often offering activities like cooking classes, nature-based experiences and exercise. Because such experiences pose a unique level of risk, hosts who participate are covered by the Experience Liability insurance section of AirCover.

For everyone else, the other sections of AirCover protect you and your property. Let's take a deeper look at Host Damage Protection and Host Liability Insurance.



Host damage protection: Provides up to \$1 million in property damage coverage.

- What is covered: Damage caused by guests, unexpected cleaning costs due to the behavior of a
  guest, income lost if you are forced to cancel a booking due to damage caused by a guest.
- What's not covered: Damage from wear and tear, loss due to acts of nature, injury or property damage to guests



Host liability protection: Provides up to \$1 million in coverage for guests' property damage or bodily injury.

- What is covered: Bodily injury to a guest, damage or theft of guest property, damage caused by a
  guest in common areas.
- What is not covered: Intentional damage, damage to your personal property.

It's important to be aware of the gaps in Airbnb's insurance coverage. Airbnb Host Protection Insurance does not cover loss of income, intentional acts, or mold. It is not intended as a replacement for homeowners insurance, and should instead be treated as supplementary protection to your primary coverage. Also, be aware that the claims process can be tedious, as claims go through Airbnb directly and are not handled by your own insurance company.

# Insurance for VRBO, HomeAway, FlipKey, onefinestay, and others

Sites like VRBO, Homeaway, FlipKey, and onefinestay offer guidance on recommended insurance coverage for hosts. VRBO suggests using a vacation rental policy. The company worked to help design the coverage to suit the needs of its users. It is designed to cover homes that rotate between being rented out, being owner-occupied, and sitting empty for long periods. VRBO insurance is offered via Proper Insurance.

HomeAway offers \$1 million in liability coverage for its users, while Onefinestay has a policy underwritten by a syndicate of Lloyd's of London, though the details on the coverage are vague. FlipKey suggests finding an insurance company that offers home-sharing coverage.

Research exactly what is covered by your home-sharing network and how it works with your current homeowners insurance. This can help you avoid gaps in coverage for whichever STR platform you choose to utilize.



## Why you still need insurance even with Airbnb's damage policy

While the damage policy serves as one layer of protection, you still need the proper insurance policy to fill in the gaps. Airbnb's security deposits and Host Damage Protection plans offer coverage for damages made by the behavior of a guest, but damages caused by other perils will not be covered. This is where your home-sharing insurance policy kicks in. Airbnb recommends thinking of supplemental insurance as a must have, rather than a "nice-to-have."

Learn more about Airbnb statistics.

# Does renters insurance cover Airbnb and home-sharing networks?

If you rent your home, it may still be possible to advertise it on a home-sharing site as a rental (referred to as rental arbitrage). The first thing you'll need to do, however, is to check with your landlord to verify that this is allowed. Many leases explicitly prohibit such activity, so it always pays to check. Some renters forgo getting permission from their landlord, which can lead to trouble if an insurance claim is necessary, potentially resulting in eviction.

After receiving your landlord's consent, the next step is to consult your <u>renters insurance</u> policy to check for any restrictions. Some insurers may not allow you to rent out your apartment for longer than a certain duration, while others might restrict how much money you're allowed to make via home rentals each year. Some renters insurance companies may not offer STR coverage at all.

As with homeowners insurance, it's always wise to check with your renters insurance company to explore your options.

# The best insurance companies for Airbnb hosts

Not every <u>homeowners insurance company</u> looks kindly on home-sharing. The sharing economy has forced insurance companies to change how they provide coverage. As with <u>ride-sharing</u>, some insurers have responded with special short-term rental insurance options for home-sharing. Along with the limited liability insurance policy offered by most home-sharing companies, other insurance carriers offer options, including:

- Allstate HostAdvantage<sup>(6)</sup>: This program from Allstate protects against theft and damage to personal property up to \$10,000 per rental period.
- Erie Homeshare : Erie's product offers coverage for property damage, theft and liability claims, and is only available for the insured's primary residence.
- Proper Insurance<sup>[8]</sup>: This home-sharing policy operates a bit differently than others in that these
  plans are written as business policies that are meant to replace your existing plan. Proper takes
  components of commercial, personal, tenant and unoccupied policies to create a custom
  coverage suite for hosts.

Does Airbnb offer insurance for guests?

Yes, coverage provided to hosts through Airbnb explicitly covers injuries and damages to your personal property. However, be aware that the claims process in these situations often goes through the host,

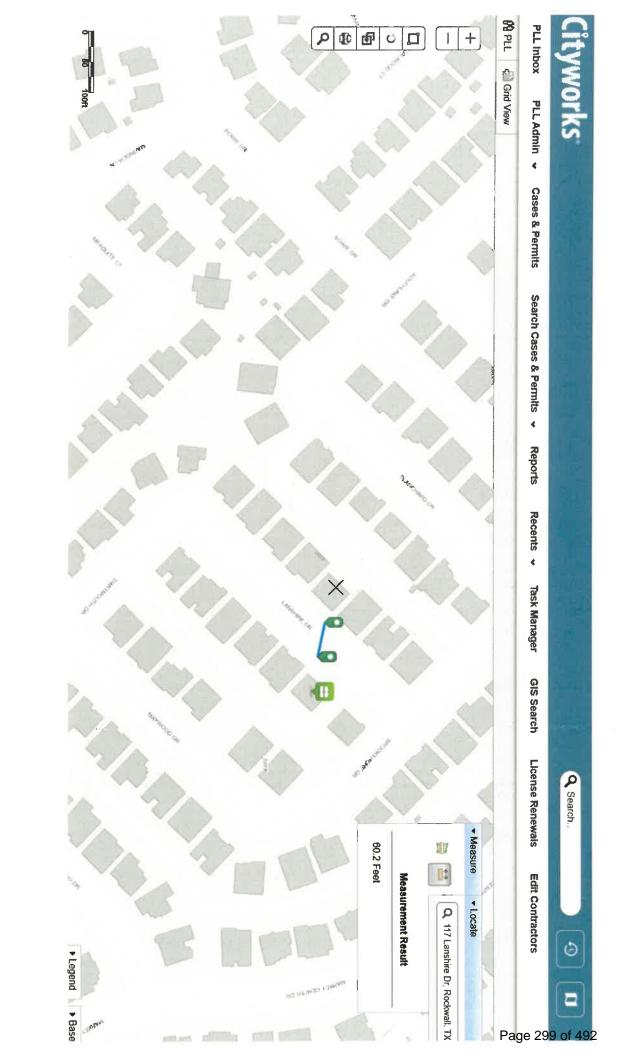
which could lead to challenges. Note that protections such as cancellation fees are not typically offered through home-share sites and refunds are typically at the discretion of the host.

In most cases, your homeowners or renters insurance policy will provide you with a fair amount of protection while you're traveling. Your personal belongings are covered against most losses, including theft or fire. Your personal property coverage for belongings outside your residence is 10% of coverage C (your total personal property amount) or up to \$1,000, whichever is greater. This is subject to a <u>deductible</u>. This may be limited to theft alone on certain policies, so you'll need to check with your insurance company. Travel insurance is also a great option to consider while staying in an Airbnb or similar short-term rental.

Zebra tip: Always inform your insurance company of home-sharing

One of the most important things you can do before becoming an STR host is to inform your insurance company. The company can then help you determine what's covered by your current homeowners policy, as well as whether you'll need an Airbnb endorsement or altogether different coverage. Without informing your provider, you risk having gaps in your coverage or potentially violating the terms of your policy if your insurer does not allow vacation rentals.

https://www.thezebra.com/homeowners-insurance/coverage/airbnb-insurance/#:~:text=Do%20you%20need%20commercial%20insurance,their%20home%20as%20an%20STR.





89 PLL PLL inbox B Œ, Ü Grid View PLL Admin + Cases & Permits Search Cases & Permits . Short Term Rental STR2024-3481 License: Zoom to Tag: SubType: Type Type: Number: Accepted Date: Accepted By: Status: Description: SubType Description: Ca Object ID: Initiated Date: Initiated By: Location: Reports STR STR2024-3481 6/28/2024 2:16:57 cherbst 6/28/2024 2:07:10 STRNOWNOCC Short Term Rental cherbst 114 LANSHIRE DR STR - ISSUED Occupied Non-Owner-187140 ISSUED Recents + Task Manager MC ASTMAD

Rage 300 of 492

## Introduction

I'm applying for 117 Lanshire Drive, Rockwall TX, 75087 to be a short-term-rental to produce income while we work towards my autistic son, Luke (18), becoming viable to live with peers in what the Autism Resource Center of Dallas calls a "neighborhood home". Having it as a short term rental provides benefits of having a furnished house with a very short lease cycle that would allow a transition to occur on a temporary or continuous basis without interrupting tenants.



## Meet Luke

18 Years old.

Loves stuffies - especially pokemon and 'weird' ones such as stuffed stomach/teeth (I Heart Guts). Loves science, and drawing.

Diagnosed with Autism at age 2.

"High functioning" - can clean, cook, walk to store, go shopping, do laundry, ask for help, use a phone, etc.

Still diagnosed as "Level 2 autism" (significant help needed) due to his social issues - he's unable to focus, has had an aide for all years of schooling. He passed general education classes with that help.

Will need significant work to be able to hold a job - is working with Rockwall ISD, not on job skills, but work tolerance and social skills. He has been progressing well.

## Notes:

- Luke does not qualify for state housing until medicare is approved this takes approximately 400 days in Texas, and was started in May 2024.
- The closest state Housing is in Greenville.
- Lakes Regional indicates there's long waiting lists and may not be able to get into one without private pay ( > \$3,000/ mo).

• It becomes more clear that the best way forward for everyone is a "neighborhood home" approach - to keep Luke close to family, as well as continue with Rockwall ISD until age 22.

### **Historical Timeline**

# Introduction to "Neighborhood home" concept.

### 2/10/2024

- "A look ahead" conference by the Autism Resource Center of Dallas (ARC). Led me down a path to discovering what I could do for my son, Luke in what they call a "Neighborhood home"
- See Appendix 1.

# 2/28/2024

 I ask the school system (Amber Wagoner - transition specialist Heather Weaver - Luke's ARD manager) about guidance, but find they'd never heard of the prospect. We discussed options and thoughts of how this could go forward.

# 7/5/2024 - Luke's escalated at home aggression

- Luke, while doing arts and crafts with cousin (9) and sister, Chloe, (5) gets aggressive due to a cat figure that he prefers being taken by Chloe.
- Luke is taken to ER at Baylor Scott. Doctors change medicine, drastically, and takes 2-3 months to fully get back to normal dosages. Luke is released back to family as they state "the hospitals or for those who don't have ongoing care, and Luke does".

# 8/18/2024

- Luke, due to a conversation, gets escalated and bites step-mom, Melissa. Police are called, and after deliberation, Luke is transported by them to ER. (Methodist hospital)
- When we go to the ER, Luke is still in heightened aggression. The civil worker at the hospital summarises "We – the state of Texas – do not have facilities for someone like Luke."

### Luke moves out of the home

## 8/19/2024 -

- I take Luke to Lakes Regional MHMR facility to try to seek help. We'd been trying to contact them for months but this time, I just go into the office, as it's urgent. They give us a few resources, and eventually leads to somewhere.
- We set our house up with barricades to keep Luke separated from the family until we can find a better solution. It's like living in a prison.

## 8/19/2024

Lakes Regional Intake

# 8/20/2024

 I ask Lakes Regional and School system about the prospect of Luke living independently. Both say there's no known reason he can't. They both suggest "we all want him to live in the least restrictive environment".

## 8/22/2024

- I take out a lease on an apartment at EastBank apartments for Luke to live independently @ \$1500/mo.
- We set up minor monitoring (Camera on main room, camera on medicine), door sensors, and watch / phone that have location tracking.

8/23/2024 - Luke Moves in, and by all accounts is thriving.

# The search for a long term solution

9/10/2024 -

 I get the itch to make a long term solution. I reach out to a known realtor, and after looking at 3-4 houses, I jump on one that has the potential to be a "Neighborhood home". I think of the worst case scenario being that it'd be an AirBnB or Long term Rental.

## 10/18/2024

 I sign on 117 Lanshire Drive - a 5 bedroom house, which was bought well under market value, and required significant investment to get liveable - all of which is completed, or underway.

# **Going forward:**

The goal of 117 Lanshire is to have a "neighborhood home". In short, it would be registered as a HUD house and accept housing vouchers from Section 504 (Disabled/IDD) clients. With the intent that Luke, and people like Luke, could live together in a welcoming environment.

At this time, however, Luke is not capable of living with others due to the continued aggression. While we work on his medicine, and behavioral training through the school district and Lakes Regional, it is not viable to put Luke in a house with another disabled individual. To be financially viable, there needs to be at least 3 to 4 individuals at the home to cover expenses

# This leaves 2 options:

# Long-Term-Rental

- Ties up the house for months/years at a time, meaning if Luke becomes capable of behaviorally working with others ,we may have to wait a full lease-cycle prior to transition.
- Also makes it harder to coordinate with peers joining Luke in the home.

# Short-Term-Rental

- Ties up the house for short periods. Allowing us to switch to the Neighborhood home model as soon as Luke is ready.
- Short Term Rentals need to be furnished, similar to the needs of a Neighborhood home.

# Appendix 1: Neighborhood home reference Sheet

NOTE: <a href="https://vimeo.com/video/545247624">https://vimeo.com/video/545247624</a>; password **Icandothis** 



# Know the Difference

# HCS Group Home Texas State Approved Service-Centered

- Planned group activities
- Housemate is assigned
- Homes are in specific locations
- Limited stock of government supported housing (HCS residential, Companion Care, ICF, SSLC)
- Service Agencies own or rent thus become landlord- dilutes focus from service
- Self actualization is limited
- Desire for choice and control limited in implementation of Person-Centered Plan

# Neighborhood Home Person-Centered

- Property owned by family or property owner
- Property owner does not live in home
- Housemate compatibility a priority
- Each person chooses their own service agency for in home services
- Each person creates their own schedule
- Person can choose where they want to live
- Progressive Service Agencies provide services in the home if needed
- Gives property owners more opportunities to participate in improving lives

# **Neighborhood Homes**

Are owned by people who want to offer housing to people with disabilities.

- Advantage: More family control over how the house is run so that issues can be resolved quickly and tenants can live their lives as independently as possible.
- Rental property is in the neighborhood.
- Type of property needs to follow laws and regulations.
  - Personal investment property. Could be in an LLC.
  - Business investment property.
- Can be a collaborative effort among families.
- Using a housing voucher one lease for tenant "family" (all tenants living in a house are defined as a family by housing authorities).
- No housing voucher lease for family or lease for each tenant.
- https://www.txcpsh.org/openings-in-neighborhood-homes



# **Housing Vouchers**



A housing voucher allows people living in a voucher home to have affordable rent (about 30% of income, SSI (\$794)SSDI included). The voucher is attached to the property.

- A Project-Based Voucher(PBV) is valued at the Small Area Fair Market Rent (SAFMR) for a zip code assigned by Housing and Urban Development (HUD).
- The housing authority distributing the voucher has leeway to increase (or decrease) the value of the voucher. <a href="https://www.txcpsh.org/pbv">https://www.txcpsh.org/pbv</a>
- The amount the property owner receives in defined by the housing authority.
- CPSH is offering a free workshop series to go into detail on Project-Based Vouchers May 3, 10, & 17- registration at txcpsh.org/pbvworkshop
- https://www.huduser.gov/portal/datasets/fmr/fmrs/FY2021\_code/select\_ge\_ ography\_sa.odn



Copyright 2021 by COMMUNITY FOR PERMANENT SUPPORTED HOUSING.
All rights reserved. Copy permission: admin@txcpsh.org

4

# Neighborhood Home with a Voucher

- You own the home. This program is NOT about how to finance or purchase a home.
- · Property owner does NOT live in home.
- CPSH suggests a 3 or 4 bedroom home. The HUD voucher program allows more bedrooms. (HCS-residential programs limit 4 bedrooms per home so this guideline is on the safe side. Also, local ordinances may look at more than 4 bedrooms rented out as a boarding house. Check local city ordinances.)
- Property owner applies for the Project-Based Housing voucher.



Copyright 2021 by COMMUNITY FOR PERMANENT SUPPORTED HOUSING.
All rights reserved. Copy permission: admin@txcpsh.org

## CITY OF ROCKWALL

# ORDINANCE NO. 25-XX

# SPECIFIC USE PERMIT NO. S-3XX

AN ORDINANCE OF THE CITY COUNCIL OF THE CITY OF ROCKWALL, TEXAS, AMENDING PLANNED DEVELOPMENT DISTRICT 17 (PD-17) AND THE UNIFIED DEVELOPMENT CODE (UDC) [ORDINANCE NO. 20-02] OF THE CITY OF ROCKWALL, ROCKWALL COUNTY, TEXAS, AS PREVIOUSLY AMENDED, SO AS TO GRANT A SPECIFIC USE PERMIT (SUP) TO ALLOW A NON-OWNER-OCCUPIED SHORT-TERM RENTAL ON A 0.1515-ACRE PARCEL OF LAND IDENTIFIED AS LOT 16. BLOCK D, LYNDEN PARK ESTATES, PHASE 3, CITY OF ROCKWALL, ROCKWALL COUNTY, TEXAS; AND MORE SPECIFICALLY DEPICTED AND DESCRIBED IN EXHIBIT 'A' OF THIS ORDINANCE; PROVIDING FOR SPECIAL CONDITIONS; PROVIDING FOR A PENALTY OF FINE NOT TO EXCEED THE SUM OF TWO THOUSAND DOLLARS (\$2,000.00) FOR EACH OFFENSE; PROVIDING FOR A SEVERABILITY CLAUSE; PROVIDING FOR A REPEALER CLAUSE; PROVIDING FOR AN EFFECTIVE DATE.

**WHEREAS**, the City has received a request from Trenton Austin for the approval of a <u>Specific Use Permit (SUP)</u> for a *Non-Owner Occupied Short-Term Rental* on a 0.1515-acre parcel of land identified as Lot 16, Block D, Lynden Park Estates, Phase 3, City of Rockwall, Rockwall County, Texas, zoned Planned Development District 17 (PD-17), addressed as 117 Lanshire Street, and being more specifically depicted and described in *Exhibit 'A'* of this ordinance, which herein after shall be referred to as the *Subject Property* and incorporated by reference herein; and

WHEREAS, the Planning and Zoning Commission of the City of Rockwall and the governing body of the City of Rockwall, in compliance with the laws of the State of Texas and the ordinances of the City of Rockwall, have given the requisite notices by publication and otherwise, and have held public hearings and afforded a full and fair hearing to all property owners generally, and to all persons interested in and situated in the affected area and in the vicinity thereof, the governing body in the exercise of its legislative discretion has concluded that Planned Development District 17 (PD-17) and the Unified Development Code (UDC) [Ordinance No. 20-02] of the City of Rockwall should be amended as follows:

NOW, THEREFORE, BE IT ORDAINED by the City Council of the City of Rockwall, Texas;

**SECTION 1.** That Planned Development District 17 (PD-17) and the Unified Development Code (UDC) [Ordinance No. 20-02] of the City of Rockwall, as heretofore amended, be and the same is hereby amended so as to grant a Specific Use Permit (SUP) allowing a Non-Owner-Occupied Short-Term Rental as stipulated by Subsection 01.02, Land Use Schedule, of Article 04, Permissible Uses, of the Unified Development Code (UDC) [Ordinance No. 20-02] on the Subject Property; and,

**SECTION 2.** That the Specific Use Permit (SUP) shall be subject to the requirements set forth in Planned Development District 17 (PD-17); Subsection 02.03, *Conditional Land Use Standards*, of Article 04, *Permissible Uses*, and Subsection 03.01, *General Residential Standards*, of Article

Z2024-059: SUP for a STR at 117 Lanshire Street Page | 1 Ordinance No. 25-XX; SUP # S-3XX

City of Rockwall, Texas

05, District Development Standards, of the Unified Development Code (UDC) [Ordinance No. 20-02]; and, Article 02, Short-Term Rentals, of Chapter 13, Rental Housing, of the Municipal Code of Ordinances -- as heretofore amended and as may be amended in the future --, and with the following conditions:

## 2.1. OPERATIONAL CONDITIONS

The following conditions pertain to the operation of a *Non-Owner-Occupied Short-Term Rental* on the *Subject Property* and conformance to these conditions are required for continued operations:

- (1) The Subject Property shall conform to the information provided within the <u>Short-Term</u> Rental Permit Application depicted in Exhibits 'B' of this ordinance.
- (2) After the issuance of a Short-Term Rental Permit and Registration by the City of Rockwall, should the applicant allow this permit/registration to expire, lapse or be revoked by the City of Rockwall, this Specific Use Permit (SUP) shall automatically expire and be considered abandoned in accordance with Subsection 02.02, Specific Use Permit (SUP), of Article 11, Development Applications and Review Procedures, of the Unified Development Code (UDC).

# 2.2. COMPLIANCE

Approval of this ordinance in accordance with Subsection 02.02, *Specific Use Permits (SUP)*, of Article 11, *Development Applications and Review Procedures*, of the Unified Development Code (UDC) will require compliance to the following:

- (1) Upon obtaining a Short-Term Rental Permit and Registration, should the property owner/responsible party operating under the guidelines of this ordinance fail to meet the minimum operational requirements set forth herein and outlined in the Unified Development Code (UDC), the City may (after proper notice) initiate proceedings to revoke the Specific Use Permit (SUP) in accordance with Subsection 02.02(F), Revocation, of Article 11, Development Applications and Revision Procedures, of the Unified Development Code (UDC) [Ordinance No. 20-02].
- **SECTION 3.** That the official zoning map of the City be corrected to reflect the changes in zoning described herein.
- **SECTION 4.** That all ordinances of the City of Rockwall in conflict with the provisions of this ordinance be, and the same are hereby repealed to the extent of that conflict.
- **SECTION 5.** Any person, firm, or corporation violating any of the provisions of this ordinance shall be deemed guilty of a misdemeanor and upon conviction shall be punished by a penalty of fine not to exceed the sum of *TWO THOUSAND DOLLARS* (\$2,000.00) for each offence and each and every day such offense shall continue shall be deemed to constitute a separate offense.
- **SECTION 6.** If any section or provision of this ordinance or the application of that section or provision to any person, firm, corporation, situation or circumstance is for any reason judged invalid, the adjudication shall not affect any other section or provision of this ordinance or the application of any other section or provision to any other person, firm, corporation, situation or circumstance, and the City Council declares that it would have adopted the valid portions and applications of the ordinance without the invalid parts and to this end the provisions of this

Z2024-059: SUP for a STR at 117 Lanshire Street Page | 2 Ordinance No. 25-XX; SUP # S-3XX ordinance shall remain in full force and effect.

2<sup>nd</sup> Reading: January 6, 2025

**SECTION 7.** That this ordinance shall take effect immediately from and after its passage.

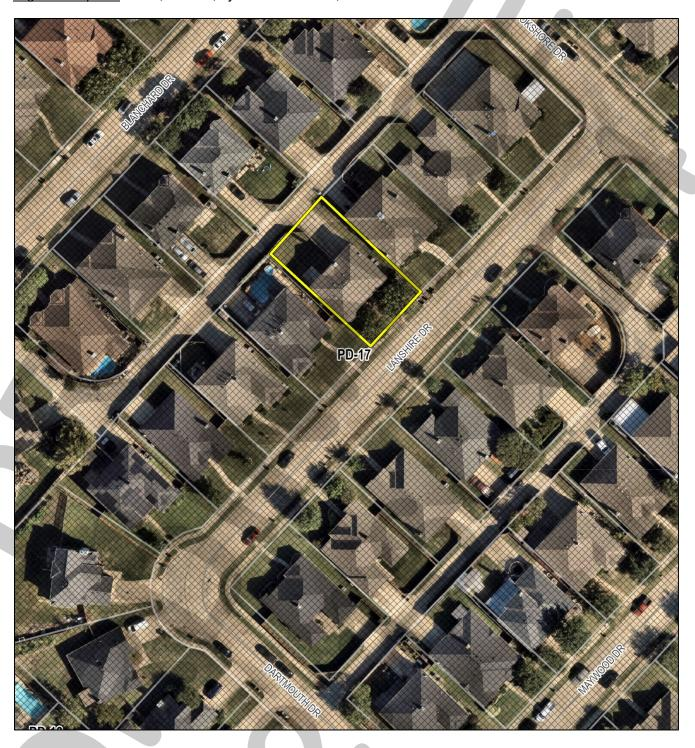
PASSED AND APPROVED BY THE CITY COUNCIL OF THE CITY OF ROCKWALL, TEXAS, THIS THE 6<sup>th</sup> DAY OF JANUARY, 2025.

ATTEST:	Trace Johannesen, <i>Mayor</i>
Kristy Teague, City Secretary	
APPROVED AS TO FORM:	
Frank J. Garza, City Attorney	
1 <sup>st</sup> Reading: <u>December 16, 2024</u>	

Z2024-059: SUP for a STR at 117 Lanshire Street Page | 3 Ordinance No. 25-XX; SUP # S-3XX

# Exhibit 'A' Legal Description

<u>Address:</u> 114 Lanshire Drive <u>Legal Description:</u> Lot 16, Block D, Lyden Park Estates, Phase 3



### Exhibit 'B':

# Short-Term Rental Permit Application



# SHORT-TERM RENTAL PERMIT APPLICATION AND REGISTRATION

City of Rockwall
Neighborhood Improvement Services (NIS) Department
385 S. Goliad Street
Rockwall, Texas 75087

STAFF USE ONLY
RECEIVED BY;
DATE RECEIVED:
STR PERMIT NO.

## ACKNOWLEDGEMENTS BY PROPERTY OWNER [PLEASE INITIAL BY EACH STATEMENT]

I acknowledge that a Short-Term Rental Permit granted by the City of Rockwall does not supersede any property specific restrictions against Short-Term Rentals that may exist under law, agreement, lease, covenant, or deed restriction.

I acknowledge that if three (3) violations/citations occur in any consecutive 12-month period, that my Short-Term Rental Permit will be revoked and that I will not be eligible to apply for a new Short-Term Rental Permit for 12-months from the date of revocation. In addition, I acknowledge that the City of Rockwall will have the right to inspect my property when a violation is reported or suspected.

I acknowledge that a Short-Term Rental Permit and any non-conforming rights associated with a Short-Term Rental Permit are non-transferable to another property owner or operator, or address or location.

I acknowledge that I am responsible for remitting all applicable state, county, and local hotel occupancy taxes in a timely manner pursuant to all applicable laws and the requirements of Chapter 13, Rental Housing, of the Municipal Code of Ordinance. I also acknowledge that failure to pay hotel occupancy tax will result in the revocation of my Short-Term Rental Permit.

I acknowledge that a Short-Term Rental Permit is valid for a period of three (3) years, and — as the owner of the subject property — it is my responsibility to apply for a renewal 30-days prior to the expiration of my Short-Term Rental Permit. Should I fail to submit a renewal application in this time period, I will forfeit all non-conforming rights and be required to submit a new an plication that will be subject to all the current requirements stipulated by the Unified Development Code (UDC) and Chapter 13, Rental Housing, of the Municipal Code of Ordinances.

### **REGISTRATION TYPE**

New Registration | Renewal of an Existing Registration

Was this property being used as a short-term rental prior to April 1, 2024? ☐ Yes | ☑ No

### PROPERTY INFORMATION [PLEASE PRINT]

Address 117 Lanshire Dr Subdivision Lynden Park Estates Phase 3 Lot 16 Block
General location

### TYPE OF SHORT-TERM RENTAL

Please indicate the type of short-term rental being permitted and registered:

- SHORT-TERM RENTAL (OWNER-OCCUPIED SINGLE-FAMILY HOME. TOWNHOME, OR DUPLEX). A single-family home, townhome, or duplex or portion thereof in which the property owner or operator, as reflected in a valid lease agreement, is a resident (i.e. occupies the primary structure) and is present during the rental. This includes when a Guest Quarters/Secondary Living Unit/Accessory Dwelling Unit is detached from the primary structure and either the primary or secondary structure is rented, but the owner or operator resides on the property.
- SHORT-TERM RENTAL (NON-OWNER-OCCUPIED SINGLE-FAMILY HOME, TOWNHOME, OR DUPLEX). A single-family home, townhome, or duplex or a portion thereof in which the property owner or operator does not occupy the dwelling unit during the rental, or that the owner or property owner does not occupy another dwelling unit or portion thereof on the same property (i.e. the property owner or operator is not on-site as an occupant during the rental of the property)
- SHORT-TERM RENTAL (APARTMENT OR CONDOMINIUM). An apartment or condominium (or similar multi-family structure, excluding duplexes, but including triplexes or quadplexes, as defined in this Unified Development Code [UDC]) or a portion thereof in which the property owner or operator may or may not be an occupant of the dwelling unit during the rental.

# PROPERTY OWNER INFORMATION [PLEASE PRINT]

Name Dary 1 Schroeder Phone 425-931-1578

Mailing Address 1205 Lake Glen Circle City Rockwell State TX Zip Code 75087

Email dmss holdings 1@gmail.com

### RESPONSIBLE PARTY [PLEASE PRINT]

Please note that a Responsible Party is required for all Short-Term Rental Permit applications. A Responsible Party is a local representative that resides in Rockwall County and who is available at all time the rental is in use. The Responsible Party must be available within one (1) hour of contact and must be authorized to make decisions regarding the property and its occupants.

Name Phone

Mailing Address City State Zip Code

Email

SHORT-TERM RENTAL APPLICATION AND REGISTRATION CITY OF RECENVALL + 3RESOUTH COLLAD STREET - ROOKWALL, IX 75987 + IPI (972) 771-7769

Z2024-059: SUP for a STR at 117 Lanshire Street Page | 5 Ordinance No. 25-XX; SUP # S-3XX

City of Rockwall, Texas

### Exhibit 'B':

# Short-Term Rental Permit Application



## SHORT-TERM RENTAL PERMIT APPLICATION AND REGISTRATION

City of Rockwall Neighborhood Improvement Services (NIS) Department 385 S. Goliad Street Rockwall, Texas 75087

#### REQUIREMENTS CHECKLIST

Please indicate that the following required items have been provided with this application by checking the box next to each required item:

- REGISTRATION FEE. A \$500,00 application fee payable to the City of Rockwall.
- SITE PLAN. A site plan showing the location of the Short-Term Rental and the parking areas provided for the Short-Term Rental.
- PICTURES. Pictures of the subject property showing the rear, front, and side yards of the subject property. In addition, pictures of all structures one (1) per each façade of a structure and any on-site amenities.
- COMMERCIAL INSURANCE. Each Short-Term Rental shall be required to have and provide proof of general commercial insurance (or an equivalent) coverage of a minimum of \$500,000.00 per occurrence coverage and an aggregate of \$1,000,000.00.
- DRIVER LICENSE. A copy of the driver license for the property owner and responsible party.

### **GENERAL STANDARDS CHECKLIST**

Please indicate that subject properly currently conforms with the following requirements by checking the box next to each general standard:

- ADVERTISING. All advertising for the Short-Term Rental including online or on a proprietary website, application, or other technology will include the Short-Term Rental Permit Number within the description or body of the advertisement for public reference.
- PARKING. The parking on the subject property currently conforms to the requirements of Table 5: Parking Requirement Schedule of Article 06, Parking and Loading, of the Unified Development Code (UDC). In addition, I understand that all parking shall be on an improved surface (i.e. gravel, pavers, asphall, or concrete) and no guest or occupant will park on an unimproved surface (e.g. grass, vegetation, soil, etc.).
- EVACUATION PLAN. [ONLY APPLICABLE TO APARTMENTS AND CONDOMINIUMS THAT DO NOT HAVE DIRECT INGRESS/EGRESS TO THE EXTERIOR OF THE BUILDING FROM THE FRONT DOOR; An evacuation plan showing how to exit the building has been posted on the front door.
- TEMPORARY STRUCTURES. There are no temporary structures (i.e. recreational vehicles/campers, vehicles intended for occupancy, tents, canopies or shade structures that are not permitted by the City of Rockwall, or similar structures or vehicles) being utilized as a Short-Term Rental.
- TRASH/RUBBISH/SOLID WASTE. There are enough City approved containers (i.e. a polycarts or approved garage cans) to hold all trash/rubbish/solid waste produced on-site. I also understand that it will be a violation to have any trash/rubbish/solid waste bagged or otherwise placed on the ground.
- SIGNAGE. No external signage shall be installed or constructed on the property indicating or advertising the property as a Short-Term Rental.
- FIRE EXTINGUISHER. A standard five (5) pound fire extinguisher (i.e. 2A:10B:C) has been properly mounted within 75-feet of all portions of the Short-Term Rental on each floor.
- M SMOKE AND CARBON MONOXIDE DETECTORS. Operable smoke and carbon monoxide duectors have been installed in the Short-Term Rental in accordance with all applicable City of Rockwall codes.
- INGRESS/EGRESS. All bedrooms in the Short-Term Rental have at least one (1) operable emergency point of ingress/egress for rescue and escape (i.e. windows and/or doors).
- SLEEPING ACCOMMODATIONS. There is no overnight sleeping outdoors or outdoor sleeping spaces provided as part of the Short-Term Rental.
- TENANT NOTIFICATION. The following information has been posted in a visible and obvious location inside the Short-Term Rental: [1] the property owner's and/or the Responsible Party's contact information and phone number; [2] pertinent information relating to the aforementioned standards (i.e. the location of the required off-street parking; the schedule, location, and requirements regarding trast/rubbish/solid waste; information regarding the conduct of guests; and etc.); [3] information to assist guests in the case of an emergency (i.e. emergency and non-emergency telephone numbers for police, fire, and medical services); and, [4] a notice that failure to conform to the requirements and codes of the City of Rockwall is a violation, and that an owner, occupant, or visitor can be cited for violations to these requirements.

### **RESPONSIBLE PARTY'S CERTIFICATION**

I hereby certify that I am the Responsible Party of the property identified in this application, and that my primary residence is located in Rockwall County. I further understand my responsibilities as the Responsible Party as stipulated by Chapter 13, Rental Housing, of the Municipal Code of Ordinances, and consent to have my information posted online. I further acknowledge that failure to comply with these requirements and attests will lead to the responsibilities as the Responsible Party as stipulated by Chapter 13, Rental Housing, of the Municipal Code of Ordinances, and consent to have my information posted online. I further acknowledge that failure to comply with these requirements and attests will lead to the responsibilities as the Responsible Party as stipulated by Chapter 13, Rental Housing, of the Municipal Code of Ordinances, and consent to have my information posted online. I further acknowledge that failure to comply with these requirements and attests will lead to the responsibilities as the Responsible Party as stipulated by Chapter 13, Rental Housing, of the Municipal Code of Ordinances, and consent to have my information posted online. I further acknowledge that failure to comply with these requirements and attests will lead to the responsibilities as the Responsi

GIVEN UNDER MY HAND AND SEAL OF OFFICE ON THIS THE 15 DAY OF NOVEmber 2024 Notary ID #133883341 AND COMMISSION EXPIRES NOTARY PUBLIC IN AND FOR THE STATE OF TEXAS

### PROPERTY OWNER'S CERTIFICATION

I hereby certify that I am the property owner of the property identified in this application, and that all information provided on this application is true and correct. I also hereby certify that the property identified in this application is in compliance with all of the requirements of Chapter 13, Rental Housing, of the Municipal Code of Ordinances, and that it is my sole responsibility to ensure that the property continues to be in compliance with the runs of the compliance with the compliance with the runs of the compliance with the runs of the compliance with the runs of the

GIVEN UNDER MY HAND AND SEAL OF OFFICE ON THIS THE 15 DAY OF No winder 20,24.

PROPERTY OWNER'S SIGNATURE

NOTARY PUBLIC IN AND FOR THE STATE OF TEXAS

SHORT-TERM RENTAL APPLICATION AND REGISTRATION & CITY OF ROCKWALL + 355 SOUTH GOLIAD STREET + ROCKWALL, TX 75037 + [P] (972) 774-7709

Z2024-059: SUP for a STR at 117 Lanshire Street Page | 6
Ordinance No. 25-XX; SUP # S-3XX

Notary ID #133883341

My Commission Expires July 28, 2026

# **Exhibit 'C'**Short-Term Rental Photographs



Z2024-034: SUP for a STR at 161 Walnut Lane
Ordinance No. 23-XX; SUP # S-3XX

Page | 7

City of Rockwall, Texas

385 S. GOLIAD STREET • ROCKWALL, TX 75087 PHONE: (972) 771-7745 • EMAIL: PLANNING@ROCKWALL.COM

TO: Mayor and City Council DATE: December 16, 2024

**APPLICANT:** Ryan Joyce; *Michael Joyce Properties* 

CASE NUMBER: Z2024-048; Zoning Change (AG to PD) for the Juniper Subdivision

# **SUMMARY**

Hold a public hearing to discuss and consider a request by Ryan Joyce of Michael Joyce Properties on behalf of Bill Lofland for the approval of a <u>Zoning Change</u> from an Agricultural (AG) District to a Planned Development District for Single-Family 10 (SF-10) and General Retail (GR) District land uses on a 519.53-acre tract of land identified as Tracts 3 & 3-1 of the A. Johnson Survey, Abstract No. 123 [355.146-acres]; Tract 7 of the W. H. Baird Survey, Abstract No. 25 [20.3942-acres]; and Tracts 3 & 4 of the J. R. Johnson Survey, Abstract No. 128 [144.00-acres], City of Rockwall, Rockwall County, Texas, zoned Agricultural (AG) District, situated within the SH-205 Overlay (SH-205) and SH-205 By-Pass Overlay (SH-205 BY OV) District, generally located on the east and west side of S. Goliad Street [SH-205] at the corner of the intersection of John King Boulevard and S. Goliad Street [SH-205], and take any action necessary.

# **BACKGROUND**

The portions of the subject property adjacent to the current alignment of S. Goliad Street [SH-205] were annexed into the City on May 19, 1986 by *Ordinance No.* 86-37 [Case No. A1986-005]. The remainder of the subject property, north of S. Goliad Street [SH-205], was annexed into the City on June 15, 1998 by *Ordinance No.* 98-20 [Ordinance No. A1998-002]. The portion of the subject property southeast of S. Goliad Street [SH-205] was annexed into the City on August 30, 1999 by *Ordinance No.* 99-33 [i.e. Case No. A1999-001]. At the time of annexation, the subject property was zoned Agricultural (AG) District. There have been no changes to the zoning designation, and the property has remained vacant since annexation.

On May 17, 2024, the applicant -- Ryan Joyce of Michael Joyce Properties -- submitted a development application requesting to change the zoning of the subject property from an Agricultural (AG) District to a Planned Development District for Single-Family 10 (SF-10) District and limited General Retail (GR) District land uses (i.e. Case No. Z2024-027). Specifically, the applicant was proposing to entitle the subject property for 41.00-acres of limited General Retail (GR) District land uses, and a 989-lot single-family residential subdivision that would have consisted of five (5) lot sizes (i.e. [A] 27, 185' x 200' lots; [B] 71, 100' x 110' lots; [C] 54, 80' x 110' lots; [D] 372, 72' x 110' lots; and [E] 465, 62' x 110' lots). On June 4, 2024, the applicant submitted a letter requesting to withdraw the case to allow the applicant time to "...handle some contractual issues ..." and make changes to the concept plan to address community feedback. On June 25, 2024, the Planning and Zoning Commission approved a motion to allow the withdraw of the request by a vote of 6-0, with one (1) vacant seat.

Following this withdraw request, on July 19, 2024, the applicant submitted a development application requesting to change the zoning of the subject property from an Agricultural (AG) District to a Planned Development District for Single-Family 10 (SF-10) District and limited General Retail (GR) District land uses (*i.e. Case No. Z2024-033*). Specifically, the applicant was proposing to entitle the subject property for 41.00-acres of limited General Retail (GR) District land uses, and a 960-lot single-family residential subdivision that would have consisted of seven (7) lot sizes (*i.e.* [A] 24, 185' x 200' lots; [B] 15, 100' x 200' lots; [C] 46, 100' x 140' lots; [D] 125, 82' x 125' lots; [E] 377, 72' x 125' lots; [F] 308, 62' x 125' lots; and, [G] 65, 52' x 120' lots). On August 13, 2024, the Planning and Zoning Commission reviewed the applicant's case and approved a motion to recommend approval of the request by a vote of 3-2, with Commissioners Hagaman and Hustings dissenting and Commissioners Conway and Thompson absent. Subsequently, this case went before the City Council on August 19, 2024, and was ultimately denied without prejudice by a vote of 6-1, with Mayor Johannesen dissenting.

Since this case was denied without prejudice, the applicant was permitted to resubmit an application without being subject to the application prohibition stipulated by Subsection 01.04, *Denial of an Application*, of Article 11, *Development Applications and Review Procedures*, of the Unified Development Code (UDC). Based on this, on September 13, 2024, the applicant resubmitted a new development application requesting to change the zoning of the subject property from an Agricultural (AG) District to a Planned Development District for Single-Family 10 (SF-10) District and limited General Retail (GR) District land uses (*i.e. Case No. Z2024-048*). Specifically, the applicant was proposing to entitle the subject property for 41.00-acres of limited General Retail (GR) District land uses, and a 885-lot single-family residential subdivision that would have consisted of seven (7) lot sizes (*i.e.* [A] 12, 185' x 200' lots that are a minimum of 65,340 SF; [B] 13, 185' x 200' lots that are a minimum of 43,560 SF; [C] 18, 120' x 200' lots that are a minimum of 32,670 SF; [D] 66, 100' x 150' lots that are a minimum of 12,000 SF; [E] 168, 82' x 125' lots that are a minimum of 7,440 SF). On October 15, 2024, the Planning and Zoning Commission reviewed the applicant's new request and approved a motion to recommend approval by a vote of 5-1, with Commissioner Hagaman dissenting and Commissioner Odom absent. Following this action, the City Council reviewed the case on October 21, 2024 and approved a motion to deny the request without prejudice by a vote of 4-2, with Mayor Johannesen and Councilmember Thomas dissenting.

Again, since the case was denied without prejudice, the applicant resubmitted a new development application on November 15, 2024 (*i.e. Case No. Z2024-060*). A summary of all of the requests submitted to the City and the change from submittal to submittal and an overall change in the request is as follows:

TABLE 1: SUMMARY OF CHANGES FOR CASES Z2024-027, Z2024-033, Z2024-048 & Z2024-060

	Z2024-027	Z2024	-033	Z2024	-048	Z2024	-060	OVERALL CHANGE
ACREAGES	PROPOSED	PROPOSED	CHANGE	PROPOSED	CHANGE	PROPOSED	CHANGE	
DEVELOPABLE RESIDENTIAL	427.92	427.92	-	427.92	-	427.92	-	-
RESIDENTIAL FLOODPLAIN	67.50	67.50	-	67.50	-	67.50	-	-
DEVELOPABLE COMMERCIAL	28.65	28.65	-	28.65	-	15.01	(-13.64)	(-13.64)
COMMERCIAL FLOODPLAIN	12.35	12.35	-	12.35	-	9.1	(-3.25)	(-3.25)
GROSS ACREAGE	536.42	536.42	-	536.42	-	519.53	(-16.89)	(-16.89)
OPEN SPACE								
OPEN SPACE ACREAGE	190.85	190.85	-	187.00	(-3.85)	183.75	(-3.25)	(-7.1)
OPEN SPACE PERCENTAGE	28.14%	28.14%	-	27.42%	(-0.72%)	28.00%	(+0.58%)	(-0.14%)
LOTS TYPES								
185' x 200' (65,340 SF)	0	0	-	12	(+12)	12		(+12)
185' x 200' (43,560 SF)	27	24	(-3)	13	(-11)	13	-	(-14)
120' x 200' (32,670 SF)	0	0	-	18	(+18)	18	-	(+18)
100' x 200' (21,780 SF)	0	15	(+15)	0	(-15)	8	(+8)	(+8)
100' x 150' (12,000 SF)	0	0	-	66	(+66)	65	(-1)	(+65)
100' x 140' (12,000 SF)	0	46	(+46)	0	(-46)	0	-	-
100' x 110' (12,000 SF)	71	0	(-71)	0	-	0	-	(-71)
82' x 125' (9,600 SF)	0	125	(+125)	168	(+43)	247	(+79)	(+247)
80' x 110' (9,600 SF)	54	0	(-54)	0	-	0		(-54)
72' x 125' (8,640 SF)	0	377	(+377)	339	(-38)	249	(-90)	(+249)
72' x 110' (8,640 SF)	372	0	(-372)	0	-	0	-	(-372)
62' x 125' (7,440 SF)	0	308	(+308)	269	(-39)	258	(-11)	(+258)
62' x 110' (7,440 SF)	465	0	(-465)	0	-	0	-	(-465)
52' x 120' (6,000 SF)	0	65	(+65)	0	(-65)	0	-	-
TOTAL LOTS	989	960	(-29)	885	(-75)	870	(-15)	(-119)
DENSITY								
GROSS DENSITY	2.02	1.79	(-0.23)	1.65	(-0.14)	1.68	(+0.03)	(-0.34)
GROSS RESIDENTIAL DENSITY	2.00	1.94	(-0.06)	1.79	(-0.15)	1.76	(-0.03)	(-0.24)
NET DENSITY	2.31	2.24	(-0.07)	2.07	(-0.17)	2.03	(-0.04)	(-0.28)

KEY:

RED: DECREASED FROM PREVIOUS SUBMITTAL GREEN: INCREASED FROM PREVIOUS SUBMITTAL

### **PURPOSE**

On November 15, 2024, the applicant -- Ryan Joyce of Michael Joyce Properties -- submitted a new development application requesting to change the zoning of the subject property from an Agricultural (AG) District to a Planned Development District for

Single-Family 10 (SF-10) District and limited General Retail (GR) District land uses. Specifically, the applicant is proposing to entitle the subject property for 24.10-acres of limited General Retail (GR) District land uses, and a 870-lot single-family residential subdivision that will consist of eight (8) lot sizes (i.e. [A] 12, 185' x 200' lots that are a minimum of 65,340 SF; [B] 13, 185' x 200' lots that are a minimum of 32,670 SF; [D] eight [8], 100' x 200' lots that are a minimum of 32,670 SF; [D] eight [8], 100' x 200' lots that are a minimum of 21,780 SF; [E] 65, 100' x 150' lots that are a minimum of 12,000 SF; [F] 247, 82' x 125' lots that are a minimum of 9,600 SF; [G] 249, 72' x 125' lots that are a minimum of 8,640 SF; and, [H] 258, 62' x 125' lots that are a minimum of 7,440 SF).

# **ADJACENT LAND USES AND ACCESS**

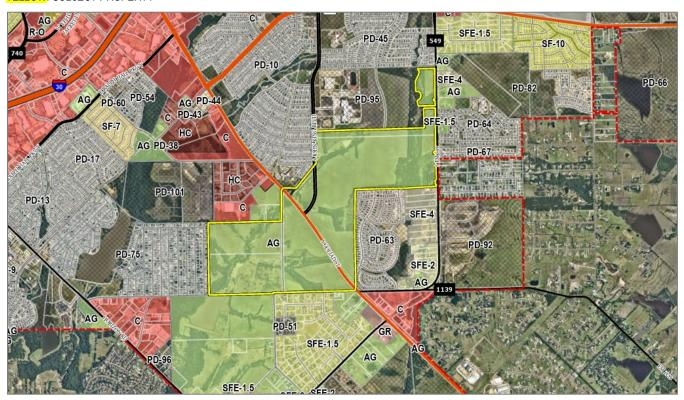
The subject property is generally located north and south of S. Goliad Street [SH-205]; with the northside being bounded by John King Boulevard, S. Goliad Street [SH-205], FM-549, and a property owned by the Rockwall Independent School District (RISD), and the southside being bounded by S. Goliad Street [SH-205], Lofland Circle, and the Lake Rockwall Estates Subdivision. The land uses adjacent to the subject property are as follows:

North: Directly north of the subject property is an 80.00-acre parcel of land (i.e. Lot 3, Block A, Rockwall CCA Addition), which is occupied by a Public Secondary School (i.e. Rockwall 9th Grade Center South). North of this is a 27.4460-acre parcel of land (i.e. Lot 1, Block A, Rockwall CCA Addition), which is occupied by a Public Secondary School (i.e. the Rockwall College and Career Academy). Also, north of the subject property is a 145.554-acre tract of land (i.e. Tract 7-1 of the W. H. Baird Survey, Abstract No. 25), which is vacant. All of these properties are owned by the Rockwall Independent School District, and are zoned Planned Development District 95 (PD-95) for limited Neighborhood Services (NS) District land uses. Beyond these tracts of land is the Lofland Farms Subdivision, which consists of 401 single-family residential lots on 130.52-acres of land. This subdivision is zoned Planned Development District 45 (PD-45) for Single-Family 10 (SF-10) District land uses.

South: Directly south of the subject property is the following: [1] the Somerset Park Subdivision, which consists of 309 single-family residential lots on 139.31-acres that are zoned Planned Development District 63 (PD-63) for Single-Family 10 (SF-10) District land uses; [2] the Lofland Lake Estates Subdivision, which consists of 15 single-family residential lots on 66.10-acres that are zoned Agricultural (AG), Single-Family Estate 2.0 (SFE-2.0), and Single-Family Estates 4.0 (SFE-4.0) Districts; and, [3] Lofland Circle, which is identified as a Minor Collector on the City's Master Thoroughfare Plan contained in the OURHometown Vision 2040 Comprehensive Plan. South of Lofland Circle is the Oaks of Buffalo Way Subdivision, which consists of 65 single-family residential lots on 117.63-acres. This subdivision is zoned Single-Family Estate 1.5 (SFE-1.5) District.

East: Directly east of the subject property are the following subdivisions: [1] the Somerset Park Subdivision, which consists of 309 single-family residential lots on 139.31-acres that are zoned Planned Development District 63 (PD-63) for Single-Family 10 (SF-10) District land uses; [2] the Lofland Lake Estates Subdivision, which consists of 15 single-family residential lots on 66.10-acres that are zoned Agricultural (AG), Single-Family Estate 2.0 (SFE-2.0), and Single-Family Estates 4.0 (SFE-4.0) Districts; and, [3] the Oaks of Buffalo Way Subdivision, which consists of 65 single-family residential lots on 117.63-acres that are zoned Single-Family Estate 1.5 (SFE-1.5) District. Also, east of the subject property is FM-549, which is identified as a TXDOT4D (i.e. Texas Department of Transportation [TXDOT], four [4] lane, divided roadway) on the City's Master Thoroughfare Plan contained in the OURHometown Vision 2040 Comprehensive Plan.

<u>West</u>: Directly west of the subject property are the following subdivisions: [1] the Hickory Ridge Subdivision, which consists of 544 single-family residential lots on 191.83-acres that are zoned Planned Development District 10 (PD-10) for Single-Family 6 (SF-6), Single-Family 7 (SF-7) and Single-Family 8.4 (SF-8.4) District land uses; and, [2] the Lake Rockwall Estates East Subdivision, which consists of 638 single-family residential lots on 156.99-acres that are zoned Planned Development District 75 (PD-75) for Single-Family 7 (SF-7) District land uses.



# **CHARACTERISTICS OF THE REQUEST**

The applicant has submitted a concept plan and development standards for the proposed residential subdivision. The concept plan shows that the 519.53-acre subject property will incorporate commercial and residential land uses. This includes ~24.10acres of land dedicated to limited General Retail (GR) District land uses and ~495.42-acres of land consisting of 870 residential lots, two (2) public parks, private open space, two (2) amenities centers, and a proposed water tower site. The proposed 870 single-family residential lots will consist of eight (8) lot types: [1] 12 Type 'A' lots that are a minimum of 185' x 200' or a minimum of 65,340 SF, [2] 13 Type 'B' lots that are a minimum of 185' x 200' or a minimum of 43,560 SF, [3] 18 Type 'C' lots that are a minimum of 120' x 200' or a minimum of 32,670 SF, [4] eight (8) Type 'D' lots that are a minimum of 100' x 200' or a minimum of 21,780 SF, [5] 65 Type 'E' lots that are a minimum of 100' x 150' or a minimum of 12,000 SF, [6] 247 Type 'F' lots that are a minimum of 82' x 125' or a minimum of 9,600 SF, [7] 249 Type 'G' lots that are a minimum of 72' x 125' or a minimum of 8,640 SF, and [8] 258 Type 'H' lots that are a minimum of 62' x 125' or a minimum of 7,440 SF. This translates to a gross density of  $\underline{1.68}$  dwelling units per gross acre for the total development (i.e.  $\underline{1.76}$  dwelling units per acre without the ~24.10-acre tracts of land designated for limited General Retail [GR] District land uses). The minimum dwelling unit size (i.e. air-condition space) will range from 2,750 SF to 3,500 SF. With regard to the proposed housing product, staff has incorporated the upgraded antimonotony standards and masonry requirements into the proposed Planned Development District ordinance. Specifically, the ordinance will require a minimum of 100.00% masonry; however, the Planned Development District ordinance will also incorporate provisions that allow up to 80.00% cementitious fiberboard utilized in a horizontal lap-siding, board-and-batten siding, or decorative pattern to allow a more Traditional Neighborhood Design product (also referred to as Gingerbread -- similar to what is allowed in the Somerset Park Subdivision). The proposed subdivision will be subject to the land uses and density and dimensional requirements stipulated for properties within a Single-Family 10 (SF-10) District unless otherwise specified in the Planned Development District ordinance. The following is a summary of the lot composition and density and dimensional standards contained in the proposed Planned Development District ordinance:

TABLE 2: LOT COMPOSITION

LOT TYPE	MINIMUM LOT SIZE (FT)	MINIMUM LOT SIZE (SF)	DWELLING UNITS (#)	DWELLING UNITS (%)
Α	185' x 200'	65,340 SF	12	01.38%
В	185' x 200'	43,560 SF	13	01.49%
С	120' x 200'	32,670 SF	18	02.07%

D	100' x 200'	21,780 SF	8	00.92%
Е	100' x 150'	12,000 SF	65	07.47%
F	82' x 125'	9,600 SF	247	28.39%
G	72' x 125'	8,640 SF	249	28.62%
Н	62' x 120'	7,440 SF	258	29.66%
			870	100.00%

# TABLE 3: LOT DIMENSIONAL REQUIREMENTS

LOT TYPE (SEE CONCEPT PLAN) ▶	Α	В	С	D	Ε	F	G	Н
MINIMUM LOT WIDTH (1)	185'	185'	120'	100'	100'	82'	72'	62'
MINIMUM LOT DEPTH	200'	200'	200'	200'	150'	125'	125'	125'
MINIMUM LOT AREA (SF)	65,340	43,560	32,670	21,780	12,000	9,600	8,640	7,440
MINIMUM FRONT YARD SETBACK (2), (5) & (6)	30'	30'	30'	30'	30'	20'	20'	20'
MINIMUM SIDE YARD SETBACK (9)	15'	15'	15'	10'	10'	6'	6'	6'
MINIMUM SIDE YARD SETBACK (ADJACENT TO A STREET)	15'	15'	15'	15'	15'	15'	15'	15'
MINIMUM LENGTH OF DRIVEWAY PAVEMENT (8)	20'	20'	20'	20'	20'	20'	20'	20'
MAXIMUM HEIGHT (3)	35'	35'	35'	35'	35'	35'	35'	35'
MINIMUM REAR YARD SETBACK (4)	30'	30'	30'	10'	10'	10'	10'	10'
MINIMUM AREA/DWELLING UNIT (SF) (7)	3,500	3,500	3,200	3,200	3,200	2,800	2,800	2,750
MAXIMUM LOT COVERAGE	40%	40%	50%	50%	50%	65%	65%	65%
MINIMUM GARAGE PARKING SPACES	3	3	3	3	3	3	3	2

### **GENERAL NOTES:**

- 1: LOTS FRONTING ONTO CURVILINEAR STREETS, CUL-DE-SACS AND EYEBROWS MAY HAVE THE FRONT LOT WIDTH REDUCED BY 20% AND THE REAR LOT WIDTH REDUCED BY TEN (10) PERCENT AS MEASURED AT THE FRONT OR REAR PROPERTY LINE PROVIDED THAT THE LOT WIDTH WILL BE MET AT THE FRONT YARD AND REAR YARD BUILDING SETBACK. ADDITIONALLY, THE LOT DEPTH ON LOTS FRONTING ONTO CURVILINEAR STREETS, CUL-DE-SACS AND EYEBROWS MAY BE REDUCED BY UP TO TEN (10) PERCENT, BUT SHALL MEET THE MINIMUM LOT SIZE FOR EACH LOT TYPE REFERENCED IN TABLE 1.
- 2: THE LOCATION OF THE FRONT YARD BUILDING SETBACK AS MEASURED FROM THE FRONT PROPERTY LINE. FOR CORNER LOTS, THE FRONT YARD BUILDING SETBACK SHALL BE APPLIED TO ALL PROPERTY LINES THAT HAVE FRONTAGE ON A PUBLIC STREET. KEYSTONE LOTS (I.E. CORNER LOTS THAT SHARE A REAR YARD WITH THE SIDE YARD OF ANOTHER PROPERTY) SHALL BE REQUIRED TO HAVE THE FENCING AT OR BEHIND THE FRONT YARD BUILDING SETBACK.
- 3: THE MAXIMUM HEIGHT SHALL BE MEASURED TO THE EAVE OR TOP PLATE (WHICHEVER IS GREATER) OF THE SINGLE-FAMILY HOME.
- 4: THE LOCATION OF THE REAR YARD BUILDING SETBACK AS MEASURED FROM THE REAR PROPERTY LINE.
- 5: SUNROOMS, PORCHES, STOOPS, BAY WINDOWS, BALCONIES, MASONRY CLAD CHIMNEYS, EAVES AND SIMILAR ARCHITECTURAL FEATURES MAY ENCROACH BEYOND THE FRONT YARD BUILDING SETBACK BY UP TO TEN (10) FEET FOR ANY PROPERTY; HOWEVER, THE ENCROACHMENT SHALL NOT EXCEED FIVE (5) FEET ON SIDE YARD SETBACKS. A SUNROOM IS AN ENCLOSED ROOM NO MORE THAN 15-FEET IN WIDTH THAT HAS GLASS ON AT LEAST 50% OF EACH OF THE ENCROACHING FACES.
- 6: J-SWING OR TRADITIONAL SWING GARAGES ARE PERMITTED TO ENCROACH INTO THE FRONT YARD BUILDING SETBACK A MAXIMUM OF FIVE (5) FEET.
- 7: AIR-CONDITIONED SPACE.
- 8: NO DRIVE APPROACH FOR A RESIDENTIAL LOT SHALL BE SITUATED TO ALLOW ACCESS ON A COLLECTOR OR ARTERIAL ROADWAY EXCEPT AS OTHERWISE DEPICTED ON THE CONCEPT PLAN FOR THE TWO (2) LOTS FRONTING ON MERCER'S COLONY AVENUE.
- 9: ALL CORNER LOTS THAT BACK TO A LOT THAT FRONTS ONTO THE SAME STREET THAT THE CORNER LOT SIDES TO (I.E. A KEYSTONE LOT), SHALL HAVE A SIDE SETBACK THAT IS EQUAL TO THE FRONT SETBACK OF THE FRONTING LOT. IN ADDITION, NO SOLID FENCE SHALL BE SITATED WITHIN THIS SETBACK.

The proposed concept plan shows that the development will consist of 65.78-acres of private open space, 6.40-acres of amenity centers (*which includes two* [2] *amenity centers*), a 1.97-acre site for a future City water tower, and the proposed two (2) public parks consisting of 33.00-acres. This -- *with the* 76.60-acres of floodplain -- represents a total of 183.75-acres of open space, which translates to 28.00% (*i.e.* [76.60-acres of floodplain/2] + 65.78 + 6.40 + 1.97 + 33.00 = 145.45-acres/519.53-acres gross = 27.99645%) of the site being dedicated to open space/amenity. This exceeds the total required open space of 20.00% (*or* 103.906-acres) by 7.99645% (*or* ~41.544-acres). In addition, the proposed development will incorporate a minimum of an 80-foot landscape buffer with a ten (10) foot meandering trail for all residential adjacency to John King Boulevard, SH-205, and FM-549. The concept plan also depicts the provision of an eight (8) foot trail system that will be provided throughout the development to connect the future residential lots with the private open spaces, public parks, and non-residential developments. Staff should also note that the applicant has consented to incorporating a 50-foot landscape buffer, with a berm, and solid living screen consisting of evergreen trees along Lofland Circle (*i.e.* adjacent to the Oaks of Buffalo Way Subdivision). All of these items have been included into the proposed Planned Development District ordinance and will be requirements of the proposed subdivision.

With regard to the proposed ~24.10-acres designated for limited General Retail (GR) District land uses, staff has identified all of the land uses within the General Retail (GR) District that would be inconsistent with residential adjacency and specifically prohibited these land uses in the Planned Development District ordinance. Staff has also incorporated language in the Planned Development District ordinance that requires a 50-foot landscape buffer with a minimum of a 48-inch berm and three (3) tiered screening (i.e. [1] a row of small to mid-sized shrubs, [2] a row of large shrubs or accent trees, and [3] a row of canopy trees on 20-foot centers) to be situated between the commercial and residential land uses. Along SH-205, FM-549, and John King Boulevard a landscape buffer meeting the General Overlay District Standards has been required.

# <u>INFRASTRUCTURE</u>

Based on the applicant's concept plan and the proposed density, the following infrastructure is required to be constructed to provide adequate public services for the proposed development:

- (1) <u>Roadways</u>. All residential streets are required to be constructed to an R2 (*i.e.* residential, two [2] lane, undivided roadway) standard, which is a 29-foot back-to-back concrete street center within a 50-foot right-of-way with a five (5) foot concrete sidewalk on either side of the street. All residential streets are required to be curb and gutter. With regard to the Master Thoroughfare Plan contained in the OURHometown Vision 2040 Comprehensive Plan, the applicant will be required to construct the following:
  - (a) <u>Mercers Colony Avenue</u>. Mercers Colony Avenue is identified as a <u>Minor Collector</u>, which is a 41-foot <u>back-to-back</u> concrete street center within a 60-foot right-of-way with a minimum of a five (5) foot concrete sidewalks on either side of the street.
  - (b) <u>Stableglen Drive</u>. Stableglen Drive is identified as a *Minor Collector*, which is a 41-foot *back-to-back* concrete street center within a 60-foot right-of-way with a minimum of a five (5) foot concrete sidewalk constructed on either side of the roadway.
  - (c) <u>Lofland Circle</u>. Lofland Circle is identified as a *Minor Collector*, which is a 41-foot *back-to-back* concrete street center within a 60-foot right-of-way with a minimum of a five (5) foot concrete sidewalk constructed on either side of the roadway. In this case, the applicant will be required to verify the right-of-way and dedicate any necessary right-of-way for the future roadway; however, since the proposed plan does not show access off of this roadway, no roadway improvements will be required. The applicant's trail plan does show a five (5) foot concrete sidewalk, which will be required to be constructed along the northern right-of-way line of this roadway.
  - (d) <u>Unnamed Roadway Extending from SH-205 to the Future Extension of Lofland Circle (AKA the John King Extension)</u>. This unnamed roadway is identified as a M4U (*i.e. major collector, four [4] lane, divided roadway*), which is a 45-foot back-to-back concrete street center within a 65-foot right-of-way with a minimum of a five (5) foot concrete sidewalk constructed on either side of the roadway.

All of these streets are required to be curb and gutter, and any medians are required to be curbed with the streets draining away from the medians. In addition to these roadways, the applicant will be required to perform a Traffic Impact Analysis (TIA) that is prepared in accordance with the requirements of the Engineering Department's *Design and Construction Manual*.

- (2) <u>Water</u>. The applicant shall submit for an *Infrastructure Study* to the City's water/wastewater consultant. At a minimum, the applicant will be required to loop an eight (8) inch water line on-site to the property lines, install a minimum 12-inch water line, and dedicate any necessary easements in accordance with the City's Master Water Plan and approved *Infrastructure Study*. Staff should note that the applicant has indicated on the concept plan the dedication of a ~1.97-acre *Water Tower Site*, which would be utilized as a future water tower site for the 780 Pressure Zone. A corridor for the City of Heath's 24-inch water transmission line will also need to be provided and protected running north-south along the present-day alignment of Lofland Circle.
- (3) <u>Wastewater</u>. The applicant shall submit for an *Infrastructure Study* to the City's water/wastewater consultant. At a minimum, the applicant will need to install an eight (8) inch and 12-inch sewer mains in accordance with the City's Wastewater Plan and the approved *Infrastructure Study*. In addition, a minimum eight (8) inch sewer line will need to extend

through the site to the property lines. Any sewer pro-rata agreements will be assessed per acre, and shall be paid prior to construction.

(4) <u>Drainage</u>. The applicant shall be required to perform a flood study to delineate the fully developed 100-year localized floodplain for all ponds, creeks or streams, and draws on the subject property. Detention will be required and sized per the required detention study, and be situated <u>outside</u> the floodplain. The applicant will also be required to perform a Wetlands and Waters of the United States (WOTUS) study for any existing ponds on the subject property. Any changes to the existing floodplain will require approval from the Natural Resource Conservation Service (NRCS). All residential lots shall be exclusive of the erosion hazard setback and the floodplain.

# **CONFORMANCE TO THE CITY'S CODES**

The proposed Planned Development District conforms to the majority of the City's code requirements; however, it should be noted that the development standards contained within the Planned Development District ordinance deviate from the requirements of the Unified Development Code (UDC), the Municipal Code of Ordinances, and the Engineering Department's Standards of Design and Construction Manual in the following ways:

- (1) <u>Alleyways</u>. The Engineering Department's <u>Standards of Design and Construction Manual</u> stipulates that "(a)lleys shall be provided in all residential areas and shall be paved with steel reinforced concrete..." The code does grant the City Council the ability to "... waive the residential alley requirement, if it is in the best interest of the City." [Page 14; Section 2.11 of the Standards of Design and Construction Manual]
- (2) <u>Garage Configuration</u>. Section 04, Residential Parking, of Article 06, Parking and Loading, of the Unified Development Code (UDC) requires that, "(i)n single-family or duplex districts, parking garages must be located at least 20-feet behind the front building façade for front entry garages unless it is a *J-Swing* [or traditional swing] garage where the garage door is perpendicular to the street."

Applicant's Response to (1) & (2): In lieu of providing the required alleyways, the applicant is proposing to provide 80.00% *J-Swing* or *Traditional Swing* garages (or a total of 696 Lots) and 20.00% *Flat Front Entry* garages (or a total of 174 Lots). In addition, the only lots that will incorporate the *Flat Front Entry* garage product will be the *Type 'H'* lots (which are the 62' x 125' lot product). As a compensatory measure the applicant is proposing to: [1] set the garages back from the front façade a minimum of five (5) feet, and [2] provide additional architectural elements into all garage configurations in the form of decorative wood doors or wood overlays on insulated metal doors with carriage style hardware. In addition, the applicant has consented to increasing the front yard building setback on all *Flat Front Entry* garages from 20-feet to 25-feet. All of these compensatory measures conform with the guidelines of the OURHometown Vision 2040 Comprehensive Plan. Staff should also note, that 80.00% of all lots (i.e. all Lot Types other than the Type 'H' lots) are required to have a three (3) car garage.

# CONFORMANCE WITH OURHOMETOWN VISION 2040 COMPREHENSIVE PLAN

According to the *Future Land Use Plan* contained in the OURHometown Vision 2040 Comprehensive Plan, the subject property is located within the <u>South Central Residential District</u> and the <u>Southwest Residential District</u> and is primarily designated for <u>Low Density Residential</u> land uses. The plan defines <u>Low Density Residential</u> land uses as "... residential subdivisions that are two (2) units per gross acre or less; however, a density of up to two and one-half (2½) units per gross acre may be permitted for developments that incorporate increased amenity and a mix of land uses ..." In addition, the Comprehensive Plan defines increased amenity as, "... developments that provide some of the following: (1) open space beyond the required 20%, (2) a golf course and/or other comparable recreation facilities, (3) amenity/recreation facilities, (4) school site integration, (5)

# TABLE 4: DENSITY CALCULATIONS FOR NET AND GROSS

ACREAGE CALCULATIONS	
DEVELOPABLE RESIDENTIAL ACREAGE	427.92
RESIDENTIAL FLOODPLAIN ACREAG	67.50
DEVELOPABLE COMMERCIAL ACREAGE	15.01
COMMERCIAL FLOODPLAIN ACREAGE	9.01
GROSS ACREAGE	519.53
TOTAL RESIDENTIAL LOTS	870
TOTAL RESIDENTIAL LOTS  DENSITY CALCULATIONS	870
	870 1.68
DENSITY CALCULATIONS	1.68 1.76

### NOTES.

7: RESIDENTIAL DENSITY LESS FLOODPLAIN IN THE RESIDENTALLY ZONED AREA

dedication or development of park land beyond the required park land dedication, (6) additional development of trails, (7) other amenities deemed appropriate by the City Council." In addition, according to Subsection 01.04, Calculation of Density, of Article 05, District Development Standards, of the Unified Development Code (UDC), "(t)he calculation of allowable density for residential developments shall be based on the gross site area including right-of-way, floodplain, open space and public/private parks that will be dedicated to the City or preserved and maintained by some other mechanism." In this case the applicant is proposing a total gross density of 1.68 dwelling units per acre [i.e. 870/519.53 = 1.67459 or 1.68] (or a gross residential density of 1.76 dwelling units per gross acre less the ~24.10-acre tracts of land designated for limited General Retail [GR] District land uses). Based on this, the applicant's request is in conformance with the required density for the Low Density Residential land use. Even though the gross density meets the requirements of the Comprehensive Plan, staff should point out that the applicant is still proposing to provide two (2) amenities centers on 6.40-acres of land, dedicate two (2) public parks on 33.00-acres of land, dedicate a site for a future public water tower on 1.97-acres of land, provide 65.78-acres of private open space, and is providing an excess of ~41.544-acres of open space beyond the 103.906-acres of required open space. In addition, the applicant is proposing to construct ten (10) foot trails along John King Boulevard and FM-549, and eight (8) foot trails internal to the site. This coupled with the ~24.10-acres of land – 15.01-acres of which is developable -- dedicated to Commercial/Retail land uses, the applicant's request does appear to be substantially in compliance with the criteria for increased amenity and a mix of land uses.

As previously stated, the Future Land Use Plan contained in the OURHometown Vision 2040 Comprehensive Plan designates the majority of the subject property for <u>Low Density Residential</u> land uses; however, there are areas adjacent to the intersection of John King Boulevard and S. Goliad Street [SH-205] that are designated for <u>Commercial/Retail</u> land uses. Currently, the concept plan only shows ~24.10-acres of land in this area that will be designated for <u>Iimited General Retail</u> (GR) District land uses. This represents a reduction of ~37.40-acres in the area designated for <u>Commercial/Retail</u> land uses. This reduction will require the City Council to change the Future Land Use Plan from the <u>Commercial/Retail</u> land use designation to a <u>Low Density Residential</u> land use designation. The proposed change in the Future Land Use Plan is a discretionary decision for the City Council pending a recommendation from the Planning and Zoning Commission.

Looking at the pertinent District Strategies for the <u>South Central Residential District</u> (i.e. the portion of the proposed development northeast of S. Goliad Street [SH-205]) and how the proposed concept plan conforms to these strategies, staff identified the following:

- (1) <u>Suburban Residential</u>. This <u>District</u> has several large tracts of land that can support highly amenitized master planned communities. These developments should look to incorporate Traditional Neighborhood Design (TND) design principles to create unique developments from the more traditional suburban design prevalent in the northern <u>Districts</u>. These developments should include a mix of larger to mid-sized lots.
  - <u>Staff Response</u>: The submitted PD Standards include language that allows for the incorporation of Traditional Neighborhood Design (TND) principles; however, the ordinance does <u>not</u> require these standards and leaves it open to completely exclude this product type. This is an important aspect of the *District Strategies* and was implemented in the adjacent development (*i.e. the Somerset Park Subdivision*). In addition, the proposed 62' x 125' and 72' x 125' lots (*i.e. Lot Types 'G' & 'H'*) -- which are the predominate lot types at 58.97% for Phase 1, 66.67% for Phase 2, and 53.45% for Phase 3 -- are <u>not</u> considered to be a mix of *larger to mid-sized lots*; however, staff should note that this has been heavily decreased from previous submittals. With this being said, this aspect of the proposed concept plan does <u>not</u> appear to conform with this *District Strategy*.
- (2) <u>Commercial Land Uses</u>. Commercial in the northern areas of this district are intended to support the existing and proposed residential developments and should be compatible in scale with the adjacent residential structures. Commercial areas along SH-205 can include supportive and larger commercial developments. Larger commercial developments and cluster development is anticipated at the intersection of S. Goliad Street [SH-205] and SH-276 and S. Goliad Street [SH-205] and John King Boulevard. All commercial development should use berms, landscaping and large buffers to transition to residential land uses.

<u>Staff Response</u>: The concept plan provided by the applicant does show changes to how the *Commercial/Retail* areas are laid out in the Future Land Use Map; however, the changes appear to be nominal in nature, and the applicant's request <u>does</u> appear to conform with this *District Strategy*.

(3) <u>John King Boulevard Trail Plan</u>. A ten (10) foot hike/bike trail should be incorporated along John King Boulevard with rest stops and signage as indicated in *Appendix 'A'* of this Comprehensive Plan.

<u>Staff Response</u>: The <u>District Strategies Map</u> for the <u>South Central Residential District</u> shows that a <u>Rest Stop/Trailblazer Pylon</u> element is designated for the southeast corner of the future intersection of Mercers Colony Avenue and John King Boulevard. The <u>Layout Plan</u> provided by the applicant shows that two (2) <u>Trail Stops/Rest Stops</u> will be provided (i.e. one [1] at the northeast corner of the intersection of John King Boulevard and Mercers Colony Avenue, and one [1] at the northwest corner of <u>Lofland Circle and S. Goliad Street [SH-205]</u>), and has provided an exhibit showing that a covered trail head with picnic table and seat wall will be provided for both locations. This appears to be in conformance with this <u>District Strategy</u>.

Looking at the pertinent *District Strategies* for the <u>Southwest Residential District</u> (i.e. the portion of the proposed development southwest of S. Goliad Street [SH-205]) and how the proposed concept plan conforms to these strategies, staff identified the following:

(1) <u>Suburban Residential</u>. This district has several large tracts of land that can support highly amenitized master planned communities. Areas adjacent to the Oaks of Buffalo Way Subdivision should utilize larger lots adjacent to the subdivision to transition to smaller lot sizes; however, these areas should incorporate a mix of larger to mid-sized lots.

<u>Staff Response</u>: In this case, the Oaks of Buffalo Way Subdivision is composed of larger lots that are a minimum of 1½-acres in size or larger. The proposed transition provided by the applicant shows the same size lot product (*i.e.* Lot Type 'A') lining a street that runs parallel to



FIGURE 1. AREA ADJACENT TO OAKS OF BUFFALO WAY.

Lofland Circle and the northern boundary of the Oaks of Buffalo Way Subdivision. This is followed by a one (1) acre lot product (*i.e. Lot Type 'B'*) and a 0.75-acre lot product north of this (*i.e. Lot Type 'C'*). In addition, the applicant has incorporated a 50-foot landscape buffer along Lofland Circle that will incorporate additional landscaping. Based on this, the applicant's request is *in conformance* with this *District Strategy*.

With regard to the policies and goals for residential and commercial development contained in the Comprehensive Plan, the applicant's request incorporates the majority of these policies and goals (e.g. minimum of six [6] foot side yard setbacks on all lot types, 25-foot setback for front entry garages, etc.); however, staff has identified the following non-conformities on the original concept plan and provided the following recommendations to the applicant:

(1) <u>CH. 1; Section 2.02; Goal #2 | Policy #3 (Page 1-2)</u>. Existing development patterns and surrounding conditions (e.g. lot size, architectural style, public improvements, etc.) should be considered in conjunction with this Comprehensive Plan to determine the appropriate zoning designation for a property.

<u>Staff Response</u>: The proposed concept plan appears to generally conform to the existing development patterns north of S. Goliad Street [SH-205] (i.e. adjacent to the Somerset Park and Fontana Ranch Subdivisions) and adjacent to the Lake Rockwall Estates Subdivision; however, better requirements for Traditional Neighborhood Design (TND) housing product should be incorporated north of S. Goliad Street [SH-205] to match the style of the homes established in the Somerset Park Subdivision. Based on this there are aspects of the applicant's proposal that conform to this goal; however, it cannot be considered to be completely conforming because the transition between the Somerset Park Subdivision and the proposed subdivision will be apparent considering the architectural styles.

<u>Staff's Recommendation to the Applicant</u>: Requirements stipulating that Traditional Neighborhood Design (TND) housing product be incorporated north of S. Goliad Street [SH-205] would better conform with the existing Somerset Park Subdivision.

(2) <u>CH. 8; Section 2.03; Goal #1 | Policy #2 (Page 8-3)</u>. To maximize the value of properties that are directly adjacent to or across the street from a park and/or public open space, and should not back or side to the park and/or open space. If homes face onto a park and/or public open space and there is no public street, then the homes should be accessed via a mew-type street design.

<u>Staff Response</u>: In this case, the applicant's design incorporates homes that both side and back to the proposed public parks and open space. There are some areas where the applicant has included lots that are single-loaded on a street and in which the future home would front towards the proposed open space areas; however, this is <u>not</u> the norm throughout the development. Based on this, the proposed concept plan appears to only partially conform to this goal.

<u>Staff's Recommendation to the Applicant</u>: A majority of the lots in the proposed development should front to open space as opposed to side or back to open space.

(3) <u>CH. 08 | Sec. 02.02 | Goal 01; Policy 4</u>: Developments should be encouraged to provide a mixture of lot sizes throughout each phase to ensure that maximum value accrues for all properties. This is particularly important in developments that propose clusters of smaller lots.

<u>Staff Response</u>: Homogenous pods of lots should be avoided except where called for by the Comprehensive Plan (e.g. smaller lots fronting on to parks and larger lots being arranged towards the outside of the development). The applicant has provided changes to mix lot types throughout various phases. There does remain a homogenous pod of the *Type 'A'*, 'B' & 'C' Lots adjacent to the Oaks of Buffalo Way Subdivision; however, the applicant has stated that this is to provide a transition of lots from the subdivision into the proposed development. It should also be pointed out that the lots north of John King Boulevard tend to only consist of the *Types 'D'*, 'E', 'F', 'G' & 'H' Lots, and *Types 'G'* & 'H' are primarily the smaller lot types.

<u>Staff's Recommendation to the Applicant</u>: Change the concept plan to better mix more the of the *Lot Types* throughout all phases of the proposed development.

Taking into account the applicant's concept plan and other submitted exhibits, the proposed density, and the development standards, the request does appear to be in conformance with the majority of the goals and policies of the OURHometown Vision 2040 Comprehensive Plan and the development standards of the Unified Development Code (UDC); however, the changes to the Future Land Use Map and the nature of this Planned Development District makes this request a discretionary decision for the City Council pending a recommendation from the Planning and Zoning Commission.

#### **NOTIFICATIONS**

On November 19, 2024, staff mailed 557 notices to property owners and occupants within 500-feet of the subject property. Staff also notified the Hickory Ridge, Hickory Ridge East, Lofland Farms, Fontanna Ranch, and the Oaks of Buffalo Way Homeowner's Associations (HOAs), which are the only HOAs within 1,500-feet of the subject property participating in the Neighborhood Notification Program. Additionally, staff posted a sign on the subject property, and advertised the public hearings in the Rockwall Herald Banner as required by the Unified Development Code (UDC). At the time this report was drafted, staff had received 214 responses from property owners inside the City limits. These responses were as follows:

- (1) Three (3) response from property owners within the 500-foot notification buffer in favor of the applicant's request.
- (2) 17 responses from property owners within the 500-foot notification buffer opposed to the applicant's request.
- (3) Three (3) responses from property owners outside the 500-foot notification buffer in favor of the applicant's request.
- (4) 191 responses from property owners outside the 500-foot notification buffer opposed to the applicant's request.

Staff has provided a map showing the location of all the responses received, and a *For/Against Map* showing that the 20.00% land area was not achieved within the 200-foot notification buffer as stipulated by the Texas Local Government Code (TLGC).

\* Staff should note that the notices from property owners outside the 500-foot notification buffer opposed reduced from 202 at the Planning and Zoning Commission meeting to 191 in this case memo. This was due to the removal of several duplicated notices that were not caught because of spelling errors in the names or addresses.

#### **CONDITIONS OF APPROVAL**

If the City Council chooses to approve the applicant's request to rezone the subject property from an Agricultural (AG) District to a Planned Development District for Single-Family 10 (SF-10) District and limited General Retail (GR) District land uses, then staff would propose the following conditions of approval:

- (1) The applicant shall be responsible for maintaining compliance with the concept plan and development standards contained in the Planned Development District ordinance.
- (2) By approving this <u>Zoning Change</u>, the City Council will effectively be approving changes to the Comprehensive Plan and Future Land Use Map. Specifically, this will change the designation of ~37.40-acre tracts of land from a <u>Commercial/Retail</u> designation to a <u>Low Density Residential</u> designation.
- (3) A PD Development Plan for the ~24.10-acre tracts of Commercial land will be required prior to site plan. This PD Development Plan will be required to delineate the required pedestrian connectivity between the Residential and Commercial land uses.
- (4) Any construction resulting from the approval of this <u>Zoning Change</u> shall conform to the requirements set forth by the Unified Development Code (UDC), the International Building Code (IBC), the Rockwall Municipal Code of Ordinances, city adopted engineering and fire codes and with all other applicable regulatory requirements administered and/or enforced by the state and federal government.

### PLANNING AND ZONING COMMISSION

On December 10, 2024, the Planning and Zoning Commission approved a motion to recommend approval of the <u>Zoning Change</u> by a vote of 5-1, with Commissioner Hagaman dissenting and Commissioner Conway absent.

NOTARY PUBLIC IN AND FOR THE STATE OF TEXAS

## DEVELOP INT APPLICATION

City of Rockwall Planning and Zoning Department 385 S. Goliad Street Rockwall, Texas 75087

STAFF USE Q	
DI ANNING	Al

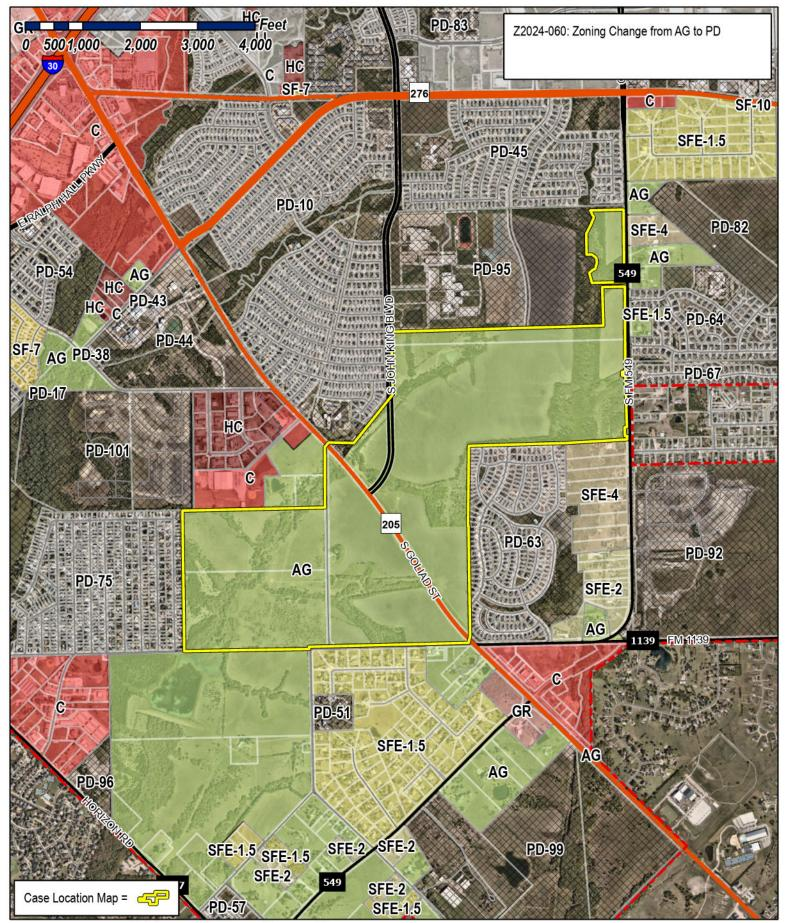
LANNING & .NG CASE NO.

<u>NOTE:</u> THE APPLICATION IS NOT CONSIDERED ACCEPTED BY THE CITY UNTIL THE PLANNING DIRECTOR AND CITY ENGINEER HAVE SIGNED BELOW.

**DIRECTOR OF PLANNING:** 

CITY ENGINEER:

PLEASE CHECK THE APPROPRIATE BOX BELOW TO INDICATE THE TYPE O	F DEVELOPMENT REQUEST [SELECT ONLY ONE BOX]:
PLATTING APPLICATION FEES:  ☐ MASTER PLAT (\$100.00 + \$15.00 ACRE) ¹ ☐ PRELIMINARY PLAT (\$200.00 + \$15.00 ACRE) ¹ ☐ FINAL PLAT (\$300.00 + \$20.00 ACRE) ¹ ☐ REPLAT (\$300.00 + \$20.00 ACRE) ¹ ☐ AMENDING OR MINOR PLAT (\$150.00) ☐ PLAT REINSTATEMENT REQUEST (\$100.00)  SITE PLAN APPLICATION FEES: ☐ SITE PLAN (\$250.00 + \$20.00 ACRE) ¹ ☐ AMENDED SITE PLAN/ELEVATIONS/LANDSCAPING PLAN (\$100.00)	ZONING APPLICATION FEES:  ☑ ZONING CHANGE (\$200.00 + \$15.00 ACRE) 1  ☐ SPECIFIC USE PERMIT (\$200.00 + \$15.00 ACRE) 1  ☑ PD DEVELOPMENT PLANS (\$200.00 + \$15.00 ACRE) 1  OTHER APPLICATION FEES:  ☐ TREE REMOVAL (\$75.00)  ☐ VARIANCE REQUEST/SPECIAL EXCEPTIONS (\$100.00) 2  NOTES:  ☑ IN DETERMINING THE FEE, PLEASE USE THE EXACT ACREAGE WHEN MULTIPLYING BY THE PER ACRE AMOUNT. FOR REQUESTS ON LESS THAN ONE ACRE, ROUND UP TO CNE (1) ACRE.  ② A \$1,000.00 FEE WILL BE ADDED TO THE APPLICATION FEE FOR ANY REQUEST THAT INVOLVES CONSTRUCTION WITHOUT OR NOT IN COMPLIANCE TO AN APPROVED BUILDING PERMIT.
PROPERTY INFORMATION [PLEASE PRINT]	
ADDRESS FM 205, TX	
SUBDIVISION W.H. Baird Survey, Ab. No. 25; A. Johnson Survey,	Ab No. 123; J.R. Johnson Surley, Ab No. 128 BLOCK
GENERAL LOCATION At Intersection of Goliad & S. John	King Blvd.
ZONING, SITE PLAN AND PLATTING INFORMATION (PLEAS	
CURRENT ZONING Agricultural	CURRENT USE Agricultural
PROPOSED ZONING Planned Development District	PROPOSED USE Single Family, Commercial
ACREAGE 536.42 LOTS [CURRENT]	] LOTS [PROPOSED]
SITE PLANS AND PLATS: BY CHECKING THIS BOX YOU ACKNOWLEDGE THE REGARD TO ITS APPROVAL PROCESS, AND FAILURE TO ADDRESS ANY OF SRESULT IN THE DENIAL OF YOUR CASE.	HAT DUE TO THE PASSAGE OF <u>HB3167</u> THE CITY NO LONGER HAS FLEXIBILITY WITH STAFF'S COMMENTS BY THE DATE PROVIDED ON THE DEVELOPMENT CALENDAR WIL
OWNER/APPLICANT/AGENT INFORMATION (PLEASE PRINT/CHI	ECK THE PRIMARY CONTACT/ORIGINAL SIGNATURES ARE REQUIRED]
□ OWNER William Lofland	☑ APPLICANT Michael Joyce Properties
CONTACT PERSON	CONTACT PERSON Ryan Joyce
ADDRESS 105 E. Kaufman Street	ADDRESS 767 Justin Road
CITY, STATE & ZIP Rockwall, TX 75087	CITY, STATE & ZIP Rockwall, TX 75087
PHONE	PHONE 512-965-6280
E-MAIL	E-MAIL ryan@michaeljoyceproperties.com
NOTARY VERIFICATION [REQUIRED] REFORE ME, THE UNDERSIGNED AUTHORITY, ON THIS DAY PERSONALLY APPEARED RETATED THE INFORMATION ON THIS APPLICATION TO BE TRUE AND CERTIFIED THE	
8246.30 TO COVER THE COST OF THIS APPLICATION, HAS NOVE & BY SIGNING THIS APPLICATION, I AGRE	
SIVEN UNDER MY HAND AND SEAL OF OFFICE ON THIS THE 12 DAY OF	CARLY LEWIS  Notary Public, State of Texas
OWNER'S SIGNATURE	Comm. Expires 04-16-2025





# City of Rockwall Planning & Zoning Department 385 S. Goliad Street

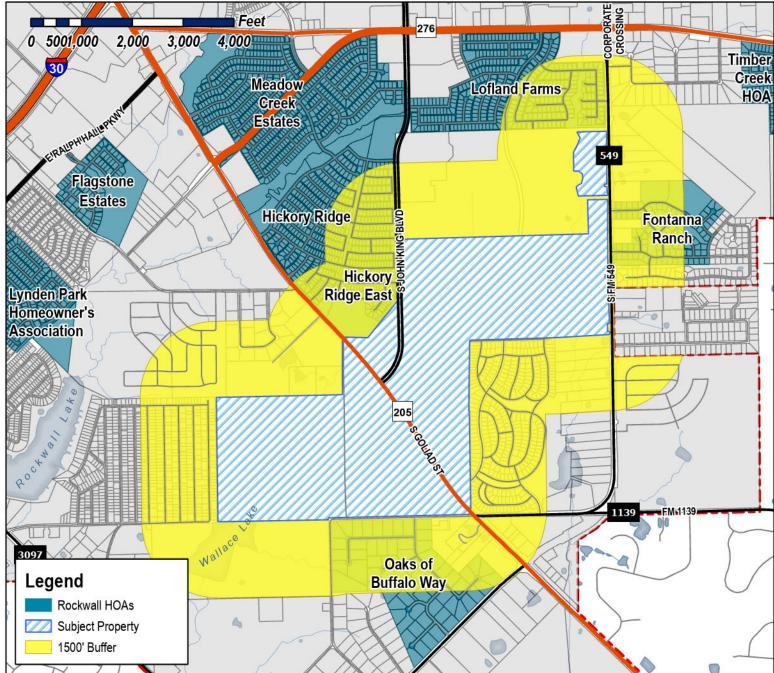
Planning & Zoning Department 385 S. Goliad Street Rockwall, Texas 75087 (P): (972) 771-7745 (W): www.rockwall.com The City of Rockwall GIS maps are continually under development and therefore subject to change without notice. While we endeavor to provide timely and accurate information, we make no guarantees. The City of Rockwall makes no warranty, express or implied, including warranties of merchantability and fitness for a particular purpose. Use of the information is the sole responsibility of the user.





The City of Rockwall GIS maps are continually under development and therefore subject to change without notice. While we endeavor to provide timely and accurate information, we make no guarantees. The City of Rockwall makes no warranty, express or implied, including warranties of merchantability and fitness for a particular purpose. Use of the information is the sole responsibility of the user.





Case Number: Z2024-060

Case Name: Zoning Change from AG to PD

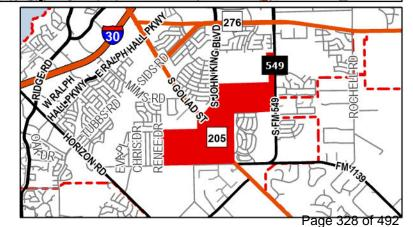
Case Type: Zoning

**Zoning:** Agricultural (AG) District

Case Address: FM 205

Date Saved: 11/15/2024

For Questions on this Case Call (972) 771-7745



From: Zavala, Melanie

Cc: <u>Miller, Ryan</u>; <u>Lee, Henry</u>; <u>Ross, Bethany</u>; <u>Guevara, Angelica</u>

Subject: Neighborhood Notification Program [Z2024-060]

Date: Wednesday, November 20, 2024 2:05:39 PM

Attachments: Public Notice (11.18.2024).pdf

HOA Map (11.15.2024).pdf

#### HOA/Neighborhood Association Representative:

Per your participation in the Neighborhood Notification Program, you are receiving this notice to inform your organization that a zoning case has been filed with the City of Rockwall that is located within 1,500-feet of the boundaries of your neighborhood. As the contact listed for your organization, you are encouraged to share this information with the residents of your subdivision. Please find the attached map detailing the property requesting to be rezoned in relation to your subdivision boundaries. Additionally, below is the summary of the zoning case that will be published in the Rockwall Herald Banner on Friday, November 22, 2024. The Planning and Zoning Commission will hold a public hearing on Tuesday, December 10, 2024 at 6:00 PM, and the City Council will hold a public hearing on Monday, December 16, 2024 at 6:00 PM. Both hearings will take place at 6:00 PM at City Hall, 385 S. Goliad, Rockwall, TX 75087.

All interested parties are encouraged to submit public comments via email to <a href="Planning@rockwall.com">Planning@rockwall.com</a> at least 30 minutes in advance of the meeting. Please include your name, address, and the case number your comments are referring to. These comments will be read into the record during each of the public hearings. Additional information on all current development cases can be found on the City's website: <a href="https://sites.google.com/site/rockwallplanning/development/development-cases.">https://sites.google.com/site/rockwallplanning/development/development-cases.</a>

#### Z2024-060: Zoning Change from AG to PD

Hold a public hearing to discuss and consider a request by Ryan Joyce of Michael Joyce Properties on behalf of Bill Lofland for the approval of a Zoning Change from an Agricultural (AG) District to a Planned Development District for Single-Family 10 (SF-10) and General Retail (GR) District land uses on a 544.89-acre tract of land identified as Tracts 3 & 3-1 of the A. Johnson Survey, Abstract No. 123 [355.146-acres]; Tracts 7 & 7-2 of the W. H. Baird Survey, Abstract No. 25 [45.744-acres]; and Tracts 3 & 4 of the J. R. Johnson Survey, Abstract No. 128 [144.00-acres], City of Rockwall, Rockwall County, Texas, zoned Agricultural (AG) District, situated within the SH-205 Overlay (SH-205) and SH-205 By-Pass Overlay (SH-205 BY OV) District, generally located on the east and west side of S. Goliad Street [SH-205] at the corner of the intersection of John King Boulevard and S. Goliad Street [SH-205], and take any action necessary.

Thank you,

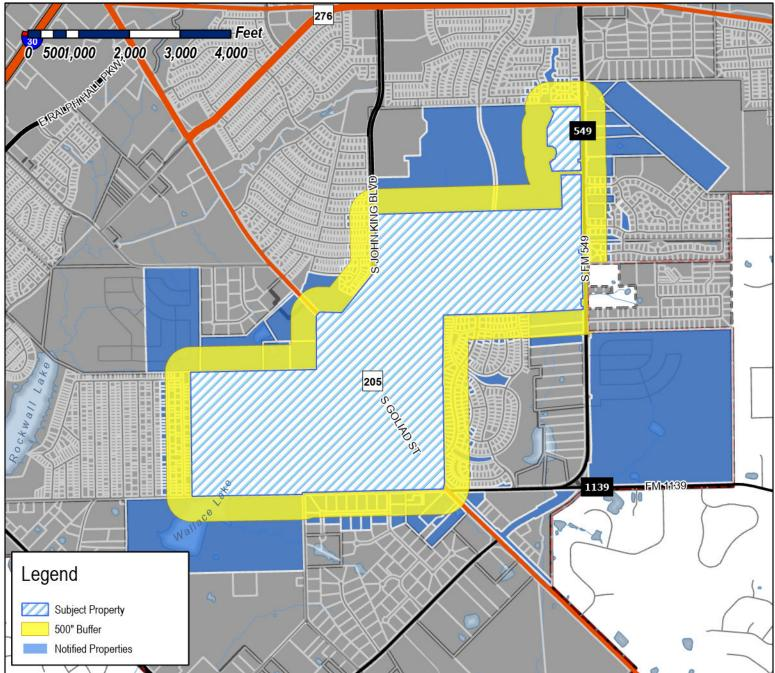
Melanie Zavala

Planning & Zoning Coordinator | Planning Dept. | City of Rockwall 385 S. Goliad Street | Rockwall, TX 75087 | Planning & Zoning Rockwall 972-771-7745 Ext. 6568



The City of Rockwall GIS maps are continually under development and therefore subject to change without notice. While we endeavor to provide timely and accurate information, we make no guarantees. The City of Rockwall makes no warranty, express or implied, including warranties of merchantability and fitness for a particular purpose. Use of the information is the sole responsibility of the user.





Case Number: Z2024-060

Case Name: Zoning Change from AG to PD

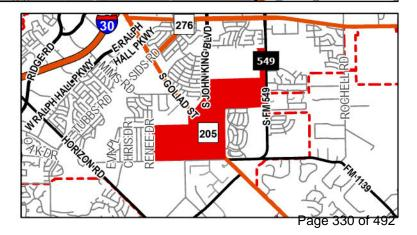
Case Type: Zoning

**Zoning:** Agricultural (AG) District

Case Address: FM 205

Date Saved: 11/15/2024

For Questions on this Case Call: (972) 771-7745



SANCHEZ ARNULFO & ORALIA OCCUPANT MARGARITA CASTILLO 398 NICOLE DR 400 RENEE RD 414 RENEE DR ROCKWALL, TX 75032 ROCKWALL, TX 75032 ROCKWALL, TX 75032 PANTZAY MARVIN A FLORES AND **GUTIERREZ EFREN** OCCUPANT SULEIMA Y MONTERROSO 1385 LOCHSPRING DR 395 RENEE DR 111 NICOLE DRIVE ROCKWALL, TX 75032 ROCKWALL, TX 75032 ROCKWALL, TX 75032 **CONTRERAS JOSE A** OCCUPANT THOMPSON WILLIAM R ETUX 142 RENEE DR 118 RENEE DR 20 CALLE DEL SOL ROCKWALL, TX 75032 ROCKWALL, TX 75032 SAN JUAN, PR 901 OCCUPANT **VASQUEZ FRANSISCO CONTRERAS JOSE A** 115 RENEE DR 125 NICOLE DR 142 RENEE DR ROCKWALL, TX 75032 ROCKWALL, TX 75032 ROCKWALL, TX 75032 THOMPSON WILLIAM R ETUX OCCUPANT OCCUPANT 130 RENEF DR 20 CALLE DEL SOL 127 RENEE DR ROCKWALL, TX 75032 SAN JUAN, PR 901 ROCKWALL, TX 75032 **IBARRA MATEO CASTRO** OCCUPANT JUNFA USA, LLC 140 NICOLE DR 910 MELISSA LN 137 NICOLE DR ROCKWALL, TX 75032 GARLAND, TX 75040 ROCKWALL, TX 75032 **CONTRERAS JOSE A** THOMPSON WILLIAM R ETUX OCCUPANT 142 RENEE DR 20 CALLE DEL SOL 139 RENEE DR ROCKWALL, TX 75032 SAN JUAN, PR 901 ROCKWALL, TX 75032 **RUIZ SONIA** OCCUPANT **DIAZ FRANCISCO & MANUELA** 2009 WORCESTER LN 149 NICOLE DR 352 WAYNE DR GARLAND, TX 75040 ROCKWALL, TX 75032 ROCKWALL, TX 75032 OCCUPANT FLORES LISANDRA CONTRERAS AYALA FRANCISCO & MARIA L 233 RENEE DR 288 NICOLE DRIVE 265 RENEE DR ROCKWALL, TX 75032 ROCKWALL, TX 75032 ROCKWALL, TX 75032 **GUERRERO ALVARO AND** OCCUPANT SANCHEZ ARNULFO MARGARITA CASTILLO 285 RENEE DR 398 NICOLE DR 400 RENEE DR ROCKWALL, TX 75032 ROCKWALL, TX 75032 ROCKWALL, TX 75032

**GUERRERO ALVARO AND** 

OCCUPANT LEDEZMA J SOCORRO AGUILAR SIERRA ZACARIAS RAMIREZ 208 NICOLE DR 201 RENEE DRIVE 1244 COUNTY ROAD 2278 ROCKWALL, TX 75032 ROCKWALL, TX 75032 QUINLAN, TX 75474 OCCUPANT **TORRES ALONSO G & MARIA** OCCUPANT 485 RENEE DR 441 LYNNE DR 498 EVANS RD ROCKWALL, TX 75032 ROCKWALL, TX 75032 ROCKWALL, TX 75032 UC JOSE LUIS GPE XOOL **GUEVARA CRUZ & LIZ GUEVARA CRUZ & LIZ GELLY DELROSARIO** 522 EVANS DR 522 EVANS DR 186 NICOLE DR ROCKWALL, TX 75032 ROCKWALL, TX 75032 ROCKWALL, TX 75032 **HERNANDEZ FELICITAS** MEDRANO CESAR AND ANDREA MARTINEZ **NGUYEN ANNA** 812 BLUFFCREEK LN APT 208 183 NICOLE DR 181 RENEE DR ROCKWALL, TX 75032 ROCKWALL, TX 75032 ARLINGTON, TX 76006 SANCHEZ ARNULFO AND ORALIA VARGAS OCCUPANT MCLOUD JOY ANN **421 NICOLE DR** 395 NICOLE DR 375 NICOLE DR ROCKWALL, TX 75032 ROCKWALL, TX 75087 ROCKWALL, TX 75032 **CONTRERAS JOSE LUIS AND** ESTRADA NOHEMA OCCUPANT JUANA DIAZ 353 NICOLE DR 705 LAKESIDE DR 1750 E FM 550 ROCKWALL, TX 75032 ROCKWALL, TX 75032 ROCKWALL, TX 75032 OCCUPANT **MEJIA JULIO & MARIA CARMONA JOSE** 283 NICOLE DR 176 RENEE DR 194 RENEE DRIVE ROCKWALL, TX 75032 ROCKWALL, TX 75032 ROCKWALL, TX 75032 **CERVANTES HECTOR AND MORENO IGNACIO & CRISPIN** OCCUPANT **ERIKA MOLINA** 241 TROUT ST 250 RENEE DR **548 NICOLE DRIVE** ROCKWALL, TX 75032 ROCKWALL, TX 75032 ROCKWALL, TX 75032 **GONZALES BALTAZAR & LUZ MARIA ZUNIGA** OCCUPANT **RUIZ SONIA** C/O LAKE POINTE CHURCH 2009 WORCESTER LN 496 NICOLE DR 701 I-30 ROCKWALL, TX 75032 GARLAND, TX 75040

OCCUPANT VASQUEZ JESUS AND ROSA UC JOSE LUIS & GELLY DEL R
159 NICOLE DR 162 RENEE DR 186 NICOLE DR
ROCKWALL, TX 75032 ROCKWALL, TX 75032 ROCKWALL, TX 75032

ROCKWALL, TX 75087

OCCUPANT 176 NICOLE DR ROCKWALL, TX 75032	VASQUEZ JESUS 167 RENEE DR ROCKWALL, TX 75032	GALLARDO RENE AND MARIBEL GALLARDO 547 NICOLE DR ROCKWALL, TX 75087
VALDEZ EUSEBIO 505 EVANS DR ROCKWALL, TX 75032	UC JOSE LUIS GPE XOOL GELLY DELROSARIO 186 NICOLE DR ROCKWALL, TX 75032	OCCUPANT 196 NICOLE DR ROCKWALL, TX 75032
VALDEZ JOSE G	OCCUPANT	GUTIERREZ EFREN
1311 PRATO AVE	508 RENEE DR	1385 LOCHSPRING DR
MCLENDON CHISHOLM, TX 75032	ROCKWALL, TX 75032	ROCKWALL, TX 75032
OCCUPANT	TORRES LUIS & TERESA HERNANDEZ	OCCUPANT
433 RENEE DR	344 COUNTY LINE RD	363 RENEE DR
ROCKWALL, TX 75032	ROCKWALL, TX 75032	ROCKWALL, TX 75032
OLIVARES JAIME	OCCUPANT	FLORES LISANDRA CONTRERAS
1209 QUAIL DR	191 RENEE DR	288 NICOLE DRIVE
GARLAND, TX 75040	ROCKWALL, TX 75032	ROCKWALL, TX 75032
OCCUPANT	CONTRERAS NORMA	CARMONA JOEL
302 NICOLE DR	360 NICOLE DR	221 NICOLE DR
ROCKWALL, TX 75032	ROCKWALL, TX 75032	ROCKWALL, TX 75032
VAZQUEZ JORGE A AND SYLVIA	LEDEZMA J SOCORRO AGUILAR	OCCUPANT
230 RENEE DR	201 RENEE DRIVE	211 RENEE DR
ROCKWALL, TX 75032	ROCKWALL, TX 75032	ROCKWALL, TX 75032
RIVERA DORIS MABEL	YANEZ ALONSO TORRES	OCCUPANT
288 RENEE DR	473 RENEE DR	358 RENEE DR
ROCKWALL, TX 75032	ROCKWALL, TX 75032	ROCKWALL, TX 75032
OLIVARES JAIME B & MARTINA G	OCCUPANT	VERA MIGUEL & GUADALUPE
1209 QUAIL DR	386 RENEE DR	452 RENEE DR
GARLAND, TX 75040	ROCKWALL, TX 75032	ROCKWALL, TX 75032
CASTILLO JOSE & LUZ DELGAEDO 383 LAKESIDE DR ROCKWALL, TX 75032	OCCUPANT 408 NICOLE DR ROCKWALL, TX 75032	VAZQUEZ JORGE A AND SYLVIA 230 RENEE DR ROCKWALL, TX 75032

TREJO CECILLIO SANCHEZ PABLO **OCCUPANT** 221 RENEE DR 248 NICOLE DR 250 NICOLE DR ROCKWALL, TX 75032 ROCKWALL, TX 75032 ROCKWALL, TX 75032 DIAZ FRANCISCO & MANUELA OCCUPANT FLORES LISANDRA CONTRERAS 352 WAYNE DR 245 RENEE DR 288 NICOLE DRIVE ROCKWALL, TX 75032 ROCKWALL, TX 75032 ROCKWALL, TX 75032 **DEBRA JEAN CRUZ TRUST** AYALA FRANCISCO & MARIA L OCCUPANT **DEBRA JEAN CRUZ - TRUSTEE** 274 NICOLE DR 265 RENEE DR 262 RENEE DR ROCKWALL, TX 75032 ROCKWALL, TX 75032 ROCKWALL, TX 75032 **COLUNGA BERNABE ESTATE CONTRERAS NORMA** OCCUPANT MARINA COLUNGA INDEPENDENT EXECUTOR 360 NICOLE DR 372 NICOLE DR **482 NICOLE DR** ROCKWALL, TX 75032 ROCKWALL, TX 75032 ROCKWALL, TX 75032 OCCUPANT FLORES ALEJANDRO MAYHALL DANNEL J 1070 N BEN PAYNE RD 466 RENEE DR **473 RENEE DR** ROCKWALL, TX 75087 ROCKWALL, TX 75032 ROCKWALL, TX 75032 **COLUNGA MARIA CRISTINA** OCCUPANT OCCUPANT C/O BERNABE COLUNGA 463 RENEE DR 452 EVANS RD 807 N JOSEPHINE ST ROCKWALL, TX 75032 ROCKWALL, TX 75032 ROYSE CITY, TX 75189 ROCKWALL HOUSING DEVELOPMENT OCCUPANT **TORRES ALONSO G & MARIA CORPORATION** 441 LYNNE DR 464 EVANS RD 787 HAIL DRIVE ROCKWALL, TX 75032 ROCKWALL, TX 75032 ROCKWALL, TX 75032 OCCUPANT LACAZE DARRYL AND ALLISON XU ZICAI 486 EVANS RD 4509 PORTRAIT LANE

503 NICOLE DR ROCKWALL, TX 75032 ROCKWALL, TX 75032

OCCUPANT UC JOSE LUIS & GELLY DEL R OCCUPANT **471 NICOLE DR** 186 NICOLE DR 164 NICOLE DR ROCKWALL, TX 75032 ROCKWALL, TX 75032 ROCKWALL, TX 75032

CERVANTES-OSORNIO HECTOR AND OCCUPANT DRCE TRUST ERIKA J MOLINA-OLVERA 526 NICOLE DR 4219 ASHMONT CT **548 NICOLE DRIVE** ROCKWALL, TX 75032 DALLAS, TX 75287 ROCKWALL, TX 75032

PLANO, TX 75024

OCCUPANT 441 NICOLE DR ROCKWALL, TX 75032 LOPEZ SILVIA 430 RENEE DR ROCKWALL, TX 75032 DRCE TRUST 4219 ASHMONT CT DALLAS, TX 75287

OCCUPANT 431 NICOLE DR ROCKWALL, TX 75032 COLUNGA BERNABE ESTATE
MARINA COLUNGA INDEPENDENT EXECUTOR
470 NICOLE DR
ROCKWALL, TX 75032

ROSAS LAURA PATRICIA 523 NICOLE DR ROCKWALL, TX 75032

SIERRA ZACARIAS RAMIREZ 1244 COUNTY ROAD 2278 QUINLAN, TX 75474 OCCUPANT 503 RENEE DR ROCKWALL, TX 75032 GALLARDO RENE AND MARIBEL GALLARDO 547 NICOLE DR ROCKWALL, TX 75087

OCCUPANT 535 NICOLE DR ROCKWALL, TX 75032

VALDEZ EUSEBIO 505 EVANS ROCKWALL, TX 75032 OCCUPANT 520 RENEE DR ROCKWALL, TX 75032

SHEPHERD PLACE HOMES INC 10527 CHURCH RD # 201 DALLAS, TX 75238 OCCUPANT 116 NICOLE DR ROCKWALL, TX 75032 MARTINEZ RONALD W GOMEZ AND PAOLA I
CASTILLO
424 NICOLE DR
ROCKWALL, TX 75032

COLUNGA BERNABE ESTATE
MARINA COLUNGA INDEPENDENT EXECUTOR
448 NICOLE DR
ROCKWALL, TX 75032

DIAZ-ALMARAZ CARLOS OMAR 514 NICOLE DR ROCKWALL, TX 75032 SRP SUB LLC 1717 MAIN ST SUITE 2000 DALLAS, TX 75201

OCCUPANT 3112 LIMESTONE HILL LN ROCKWALL, TX 75032 THOMPSON LISA 3078 DEER RIDGE DR ROCKWALL, TX 75032 MONTEZON CECILE & DENNIS 3081 COOLWOOD LANE ROCKWALL, TX 75032

BEDDER MANAGEMENT AUSTIN LLC 9901 BRODIE LANE SUITE 160-172 AUSTIN, TX 78748 OCCUPANT 3089 COOLWOOD LN ROCKWALL, TX 75032 MANKUS STEPHEN & SUSAN 7401 RODEO DR DENTON, TX 76208

OCCUPANT 3097 COOLWOOD LN ROCKWALL, TX 75032 OCHOA RENE 3107 COOLWOOD LANE ROCKWALL, TX 75032 ROJAS AMITAY HUERTA AND SORANGEL PEREZ
PARADA
3132 COOLWOOD LN
ROCKWALL, TX 75032

VARGAS JOSE A 3124 COOLWOOD LN ROCKWALL, TX 75032 AMH 2014-2 BORROWER LLC 23975 PARK SORRENTO SUITE 300 CALABASAS, CA 91302 OCCUPANT 3116 COOLWOOD LN ROCKWALL, TX 75032

SLATTER SARAH KIMBERLY 3100 COOLWOOD LN ROCKWALL, TX 75032 ROCK RANDALL L 1704 ASBURY DR WYLIE, TX 75098 **BASWELL KEVIN T & SUZANN J** 1715 S FM 549 ROCKWALL, TX 75032

SN DFW LLC 8390 E VIA DE VENTURA F-110 #303 SCOTTSDALE, AZ 85258

**OCCUPANT** 3092 COOLWOOD LN ROCKWALL, TX 75032

**OCCUPANT** 2741 MASSEY LN ROCKWALL, TX 75032 STANDIFER JEREMY B & KATHRYN 2771 MASSEY LN ROCKWALL, TX 75032

MAYHALL DANNEL J **473 RENEE DR** ROCKWALL, TX 75032 WANG EILEEN HONGLIAN & HAWKINS HAOHAI YAO 5887 KILLARNEY CIR SAN JOSE, CA 95138

OCCUPANT 2861 DEUTZ CT ROCKWALL, TX 75032

PAXTON CLAUDIA 2750 MASSEY LN ROCKWALL, TX 75032

AMH 2014-3 BORROWER LLC ATTN: PROPERTY TAX DEPARTMENT 23975 PARK SORRENTO SUITE 300 CALABASAS, CA 91302

OCCUPANT 3071 FALLBROOK DR ROCKWALL, TX 75032 **COVINGTON TEVIN TYLER** 3469 POST OAK DRIVE ROCKWALL, TX 75032

OROZCO ARMANDO 3465 POST OAK DR ROCKWALL, TX 75032

**RISTER JOHN & CHRISTINE 4815 BEAR CLAW LANE** ROCKWALL, TX 75032

SHAH MURTAZA M AND MARIA F **4755 BEAR CLAW LANE** ROCKWALL, TX 75032

CURTIS CHRISTOPHER LEE AND **BERT G CURTIS & PAMELA S CURTIS 4735 BEAR CLAW LANE** ROCKWALL, TX 75032

ZAZAKIS LAURA J AND JOHN **3014 WIMBERLEY LANE** ROCKWALL, TX 75032

FONTANNA RANCH HOMEOWNERS ASSOCIATION INC C/O ASSURED MANAGEMENT 2500 LEGACY DR SUITE 220 FRISCO, TX 75034

POUNDS PAMELA AND PAUL B 3010 FONTANNA BLVD ROCKWALL, TX 75032

LOESCH RICHARD C & LISA 3012 FONTANNA BOULEVARD ROCKWALL, TX 75032

RAYSON BRIAN CHRISTOPHER & MISTY MICHELE 3014 FONTANA BOULEVARD ROCKWALL, TX 75032

FONTANNA RANCH HOMEOWNERS ASSOCIATION INC C/O ASSURED MANAGEMENT 2500 LEGACY DR SUITE 220 FRISCO, TX 75034

ANDERSON ERICKA RENEE 3442 POST OAK DR ROCKWALL, TX 75032

CANO LORENZO E & BRENDA L 3055 FALLBROOK DR ROCKWALL, TX 75032

PROGRESS RESIDENTIAL BORROWER 4 LLC PO BOX 4090 SCOTTSDALE, AZ 85261

OCCUPANT 3129 COOLWOOD LN ROCKWALL, TX 75032 ROBINSON JEREMY A 10012 TISBURY DR FRISCO, TX 75035

OCCUPANT 3137 COOLWOOD LN ROCKWALL, TX 75032 HICKORY RIDGE EAST HOMEOWNERS ASSOC 1800 PRESTON PARK BLVD STE 101 PLANO, TX 75093 VILLA CORNELIO & ESTHER 3062 FALLBROOK DR ROCKWALL, TX 75032 MADRID AYDEE E 3070 FALLBROOK DR ROCKWALL, TX 75032

LAU VIVIAN SO FAN AND RUSSELL THETU LY 131 W SANTA ANITA TERRACE ARCADIA, CA 91007

OCCUPANT 3078 FALLBROOK DR ROCKWALL, TX 75032 REIDLINGER CALEB R & SARA D 3090 FALLBROOK DR ROCKWALL, TX 75032

HENSON RICHARD W & SHARON ES PO BOX 1091 ROCKWALL, TX 75087 OCCUPANT 2424 FM549 ROCKWALL, TX 75032 STRANG DANIEL EDWARD AND SUSANNE LEIGH 3158 LUCHENBACK TRL ROCKWALL, TX 75032

SIMMONS COLTON D AND DANIELLE 3016 FONTANNA DR ROCKWALL, TX 75032 SAGNIBENE JOE AND LISA 3162 LUCKENBACH TRAIL ROCKWALL, TX 75032 THOMPSON WILLIAM AND KATHY 3013 WIMBERLEY LN ROCKWALL, TX 75087

DUNN DAVID IRVIN II 2841 HAYMAKER DR ROCKWALL, TX 75032 WONG IU YAM IRENE 36-38 GLENWOOD AVE PITTSFIELD, MA 0 OCCUPANT 2851 HAYMAKER DR ROCKWALL, TX 75032

WARREN MICHAEL & RENEE 2861 HAYMAKER DR ROCKWALL, TX 75032 TURNER CALEB MAURICE 3015 FONTANNA BLVD ROCKWALL, TX 75032 THEKEN JAMES JR AND JACQUELINE 3013 FONTANA BLVD ROCKWALL, TX 75032

CHISHOLM JILL MARIE 3011 FONTANA BLVD ROCKWALL, TX 75032 VITAR RODOLFO AND IRMA 3009 FONTANA BOULEVARD ROCKWALL, TX 75032 ARCADIA LAKES OF SOMERSET HOLDINGS LLC 3500 MAPLE AVENUE #1165 DALLAS, TX 75219

OCCUPANT 3875 SELBORNE DR ROCKWALL, TX 75032 WOOLDRIDGE KATHERINE W 2150 GLEANER DR ROCKWALL, TX 75032 MEJIA SERGIO 2140 GLEANER DR ROCKWALL, TX 75032

DOWNUM CHRIS D & JULIE W 2130 GLEANER DR ROCKWALL, TX 75032 NICKERSON TERENCE & DOROTHIA 3061 DUSTY RIDGE DR ROCKWALL, TX 75032 GARCIA ROBERT & GLENDA 2760 MASSEY LN ROCKWALL, TX 75032

AMERICAN HOMES 4 RENT PROPERTIES TWO LLC 23975 PARK SORRENTO SUITE 300 CALABASAS, CA 91302

OCCUPANT 2751 MASSEY LN ROCKWALL, TX 75032 LAFLEUR SIEGEN 2761 MASSEY LANE ROCKWALL, TX 75032

MUENKS RUSSELL JOHN SULLIVAN BRANDI KATHERINE ML VENTURES, LLC 2771 MCCORMICK CT 2770 MASSEY LN 7908 BOULDER RIVER TRAIL ROCKWALL, TX 75032 ROCKWALL, TX 75032 MCKINNEY, TX 75070 SERCY WILLIAM CHARLES AND OCCUPANT **DUNAWAY LORI J** NORMAN WAYNE SERCY AND MARSHA MARIE 2850 DEUTZ CT 2860 DEUTZ COURT SERCY ROCKWALL, TX 75032 ROCKWALL, TX 75032 2851 DEUTZ CT ROCKWALL, TX 75032 **FOWLER KATELIN DUNK DAWNETTA M VAN CAVETT DEBRA** 2871 DEUTZ COURT 2140 NEW HOLLAND DR 2130 NEW HOLLAND DR ROCKWALL, TX 75032 ROCKWALL, TX 75032 ROCKWALL, TX 75032 **GAINOUS LESLIE III AND** WHITTERN STEVEN B & JERALYN LOUISE RETTMAN KRISTIE **ERICA ESCOBAR** 2841 DEUTZ CT 2830 DEUTZ COURT 2110 NEW HOLLAND DRIVE ROCKWALL, TX 75032 ROCKWALL, TX 75032 ROCKWALL, TX 75032 **CULBERTSON JACK NEAL COLE LAURA & OMODAMWEN GARNER AMY** 3046 DUSTY RIDGE DR 3090 DUSTY RIDGE DR 3105 MISTY RIDGE LN ROCKWALL, TX 75032 ROCKWALL, TX 75032 ROCKWALL, TX 75032 FKH SFR PROPCO B-HLD, LP OCCUPANT SFR JV-2 2023-1 BORROWER LLC C/O FIRST KEY HOMES LLC 3108 MISTY RIDGE LN 15771 RED HILL AVE STE 100 1850 PARKWAY PLACE SUITE 900 ROCKWALL, TX 75032 **TUSTIN, CA 92780** MARIETTA, GA 30067 OCCUPANT MAH JEFFERY OCCUPANT 3116 MISTY RIDGE LN 305 BLANCO CIR 3124 MISTY RIDGE LN ROCKWALL, TX 75032 SOUTHLAKE, TX 76092 ROCKWALL, TX 75032 JDS & BHK PROPERTY MANAGEMENT FIRM LP **OCCUPANT** CHOKHAWALA AMAR AND SIMABEN V SHAH 105 CLIPPER COURT 3092 MISTY RIDGE LN 3102 LIMESTONE HILL LN ROCKWALL, TX 75032 ROCKWALL, TX 75032 ROCKWALL, TX 75032

ROMERO ANA L AND MARIO ROMERO CEDANO 3067 DUSTY RIDGE DRIVE ROCKWALL, TX 75032 POWERS JUSTIN D PO BOX 850 ROCKWALL, TX 75087 OCCUPANT 3079 DUSTY RIDGE DR ROCKWALL, TX 75032

STEWARD RUDOLPH & BETTY 3073 DUSTY RIDGE DR ROCKWALL, TX 75032 SNYDER STACY & CHARLES 2840 DEUTZ CT ROCKWALL, TX 75032 INGRAM JAMES KENDELL 1957 S FM 549 ROCKWALL, TX 75032 RODRIGUEZ EVANGELINA PARRA & KRYSTAL MARIE RODRIGUEZ 2601 PATRICIA LN GARLAND, TX 75041

OCCUPANT 1791 FM549 ROCKWALL, TX 75032 WALKER JANICE L 1777 FM 549 ROCKWALL, TX 75032

INGRAM JAMES KENDELL 1957 S FM 549 ROCKWALL, TX 75032 OCCUPANT 1925 FM549 ROCKWALL, TX 75032 TERMINI EUGENE D & BONNIE 1851 S FM 549 ROCKWALL, TX 75032

DICHARD CHRIS E 1903 FM 549 ROCKWALL, TX 75032 SHOMETTE WILLIAM TODD AND KERRI PARSONS 3012 WIMBERLEY LN ROCKWALL, TX 75032

GODWIN JULIE AND BOBBY 3112 SAN MARCOS ROCKWALL, TX 75032

OCCUPANT 2120 NEW HOLLAND DR ROCKWALL, TX 75032 LOFLAND FARMS OWNERS ASSOC.
C/O SPECTRUM ASSOCIATION MANAGEMENT
17319 SAN PEDRO SUITE 318
SAN ANTONIO, TX 78232

GILMORE TODD AND TIFFANY 2831 DUETZ CT ROCKWALL, TX 75032

MENDOZA MIGUEL 3410 POST OAK DR ROCKWALL, TX 75032 SWAIT TIFFANY 3402 POST OAK DR ROCKWALL, TX 75032

CITY OF ROCKWALL , 0

FOX PATRICK AND MEGAN 3119 COOLWOOD LANE ROCKWALL, TX 75032 BURNS A STACEY 3070 DEER RUDGE DR ROCKWALL, TX 75032 ZENDEJAS JUAN & YOLANDA AYALA 3087 DUSTY RIDGE DR ROCKWALL, TX 75032

WARNELL DONALD L AND MARIA D 3009 WIMBERLEY LN ROCKWALL, TX 75032 PARKER LYNN TERRY 3015 WIMBERLEY LN ROCKWALL, TX 75032 PEARSON GREGORY AND VICKI 1920 BROKEN LANCE LANE ROCKWALL, TX 75032

DELK GREGORY S AND SANDRA G 2020 BROKEN LANCE LN ROCKWALL, TX 75032 CURTIS PAMELA 2040 BROKEN LANCE LN ROCKWALL, TX 75032 DAWA DAWA AND TENZIN LHAMO 3011 WIMBERLEY LANE ROCKWALL, TX 75032

BATSON NICHOLAS AND JESSIE 3010 WIMBERLEY LANE ROCKWALL, TX 75032 ROCKWALL I S D 3025 LIMESTONE HILL LN ROCKWALL, TX 75032

CITY OF ROCKWALL , 0

PALMA MAYRA A & YOVANI D 3087 FALLBROOK DR ROCKWALL, TX 75032 BAYOUD JENNIFER 940 COTTON DEPOT LN APT 440 FT WORTH, TX 76102 OCCUPANT 3079 FALLBROOK DR ROCKWALL, TX 75032

TAN JUDY AND LAM KHANG DUY 914 FALCON TRAIL MURPHY, TX 75094	OCCUPANT 3054 FALLBROOK DR ROCKWALL, TX 75032	CARRANZA LUCY 3087 DEER RIDGE DR ROCKWALL, TX 75032
WESSON LAURIE K	FORT PHILLIP D & TYRA W	CRESPIN DEBRA
3079 DEER RIDGE DR	3071 DEER RIDGE DR	3063 DEER RIDGE DR.
ROCKWALL, TX 75032	ROCKWALL, TX 75032	ROCKWALL, TX 75032
TOWNSEND NINA	CARRANZA GILBERTO E	SRP SUB, LLC
3084 MISTY RIDGE LN	3078 DUSTY RIDGE DR	1131 W WARNER RD STE 102
ROCKWALL, TX 75032	ROCKWALL, TX 75032	SCOTTSDALE, AZ 85284
OCCUPANT 3450 POST OAK DR ROCKWALL, TX 75032	USCMF SN TEXAS A LLC 8390 E VIA DE VENTURA F-110 #303 SCOTTSDALE, AZ 85258	OCCUPANT 3047 FALLBROOK DR
HP TEXAS I LLC	OCCUPANT	MCWHORTER RODNEY & VICKIE
120 SOUTH REIVERSIDE PLAZA SUITE 2000	3418 POST OAK DR	3062 DEER RIDGE DR
CHICAGO, IL 60606	ROCKWALL, TX 75032	ROCKWALL, TX 75032
RODRIGUEZ BRIAN	OCCUPANT	CEVALLOS JASON & MARY
8 BROOKWAY CT	3078 LIMESTONE HILL LN	3086 LIMESTONE HILL LN
MANSFIELD, TX 76063	ROCKWALL, TX 75032	ROCKWALL, TX 75032
DENNIS AMY L	BADER MARKUS AND KIMBERLY	PODLESKI GREGG T & MARIANNE
3094 LIMESTONE HILL LN	1940 BROKEN LANCE LN	1950 BROKEN LANCE LN
ROCKWALL, TX 75032	ROCKWALL, TX 75032	ROCKWALL, TX 75032
WILKINSON RICHARD S	TSIC ASSOCIATES HOLDINGS TRUST	OCCUPANT
1970 BROKEN LANCE LANE	350 MEADOW GATE RD	1990 BROKEN LANCE LN
ROCKWALL, TX 75032	MEADOW VISTA, CA 95722	ROCKWALL, TX 75032
TATE ERIN ELIZABETH	LEWIS REX STEPHEN	TERRELL JUSTIN C & DESIREE N
3063 FALLBROOK DR	3473 POST OAK DR	3476 POST OAK DRIVE
ROCKWALL, TX 75032	ROCKWALL, TX 75032	ROCKWALL, TX 75032
MILLAN TRESSO & LEODEGARIA 3472 POST OAK DR ROCKWALL, TX 75032	BAKER ALEXANDER AND ARTEMIS LI 2045 BROKEN LANCE LN ROCKWALL, TX 75032	HOOVER WILLIAM A AND TAMMY 2025 BROKEN LANCE LANE ROCKWALL, TX 75032

MOORE JAMES S AND KATRINA D 2005 BROKEN LANCE LANE ROCKWALL, TX 75032 HICKORY RIDGE EAST HOMEOWNERS ASSOC 1800 PRESTON PARK BLVD STE 101 PLANO, TX 75093 KILPATRICK KERRY LYNN & JENNY LYNN 3125 MISTY RIDGE LN ROCKWALL, TX 75032

CALDERON DAVID & MARIBEL 3117 MISTY RIDGE LANE ROCKWALL, TX 75032 KRANTZ BRIAN K & KATHERINE A 3434 POST OAK DRIVE ROCKWALL, TX 75032 WOODWARD CHERIE J 3426 POST OAK DR ROCKWALL, TX 75032

REGGIA DANIELLE R 3100 MISTY RIDGE LN ROCKWALL, TX 75032

TUGGLE JERRY R & KATHRYN M 3070 DUSTY RIDGE DRIVE ROCKWALL, TX 75032 W2 CATTLE INVESTMENTS LLC C/O RANDY PARDUE 508 TWLIGHT TRAIL SUITE 99 RICHARDSON, TX 75080

OCCUPANT 3062 DUSTY RIDGE DR ROCKWALL, TX 75032 KANAK INVESTMENTS LLC 2321 FIELDCREST DR ROCKWALL, TX 75032 OCCUPANT 3054 DUSTY RIDGE DR ROCKWALL, TX 75032

TOUOBOUN CHRISTOPHER 1648 TROW BRIDGE ROCKWALL, TX 75032 OCCUPANT 3055 DEER RIDGE DR ROCKWALL, TX 75032 HICKORY RIDGE EAST HOMEOWNERS ASSOC 1800 PRESTON PARK BLVD STE 101 PLANO, TX 75093

SCHUETTE JASON & BARBARA 1925 BROKEN LANCE LN ROCKWALL, TX 75032 BRUCE LIVING TRUST 757 AVALON DR HEATH, TX 75032 OCCUPANT 2065 BROKEN LANCE LN ROCKWALL, TX 75032

TIPPETT TERRANCE & EMILY 2060 BROKEN LANCE LANE ROCKWALL, TX 75032 DRENTH HOWARD D AND TERESSA 2080 BROKEN LANE ROCKWALL, TX 75032 ESPARZA ABEL AND MONICA CARMONA 336 NICOLE DR ROCKWALL, TX 75032

ESTATE OF WILLIAM K & BEATRICE BURNS 319 RENEE DR ROCKWALL, TX 75032 JIMENEZ RICARDO 2847 TANGLEGLEN DR ROCKWALL, TX 75032 OCCUPANT 337 RENEE DR ROCKWALL, TX 75032

IBARRA MATEO CASTRO 140 NICOLE DR ROCKWALL, TX 75032 OCCUPANT 152 NICOLE DR ROCKWALL, TX 75032 SOSA LORENA 293 NICOLE DR ROCKWALL, TX 75032

ESPARZA MARCO 312 RENEE ROCKWALL, TX 75032 CONTRERAS JOSE LUIS AND JUANA DIAZ 1750 E FM 550 ROCKWALL, TX 75032

OCCUPANT 330 RENEE DR ROCKWALL, TX 75032

SH DEV KLUTTS ROCKWALL LLC **BENITES ROSA OCCUPANT** 2400 DALLAS PARKWAY SUITE 460 322 NICOLE DR 312 NICOLE DR PLANO, TX 75093 ROCKWALL, TX 75032 ROCKWALL, TX 75032 **BENITES ROSA** CHINN DERRICK O OCCUPANT 322 NICOLE DR PO BOX 35011 3468 POST OAK DR ROCKWALL, TX 75032 LOS ANGELES, CA 90035 ROCKWALL, TX 75032 **RUSHING MASON & JACLYN A BEAVERS SHIRLEY** JARMAN EMMA 3460 POST OAK DR 3111 MISTY RIDGE LANE 3091 MISTY RIDGE LN ROCKWALL, TX 75032 ROCKWALL, TX 75032 ROCKWALL, TX 75032 FONTANNA RANCH HOMEOWNERS ARISTA ISAAC & WILMA KAY RICCELLI JEANINE MARIE ASSOCIATION INC C/O ASSURED MANAGEMENT 3083 MISTY RIDGE LN 3099 MISTY RIDGE LN ROCKWALL, TX 75032 ROCKWALL, TX 75032 2500 LEGACY DR SUITE 220 FRISCO, TX 75034 FONTANNA RANCH HOMEOWNERS IBARRA GABRIELA AND ASSOCIATION INC OCCUPANT **EDUARDO OSORNIO** C/O ASSURED MANAGEMENT 291 RENEE DR 171 CRAWFORD LN 2500 LEGACY DR SUITE 220 ROCKWALL, TX 75032 ROYSE CITY, TX 75189 FRISCO, TX 75034 FSPARZA MARCO A OCCUPANT WHEELER JANIS & KEVIN M 312 RENEE DR 383 RENEE DR 451 RENEE DR ROCKWALL, TX 75032 ROCKWALL, TX 75032 ROCKWALL, TX 75032 SIERRA ZACARIAS RAMIREZ OCCUPANT LOFLAND N L EST 1 CARMARTHEN CT **1244 COUNTY ROAD 2278** 515 RENEE DR QUINLAN, TX 75474 ROCKWALL, TX 75032 **DALLAS, TX 75225** LOFLAND N L EST ROCKWALL INDEPENDENT SCHOOL DISTRICT WALLACE LAND PARTNERS L P 1 CARMARTHEN CT 1050 WILLIAMS ST 6271 HORIZON RD DALLAS, TX 75225 ROCKWALL, TX 75087 ROCKWALL, TX 75032 FORREST FRANK & KELLI LAFON DEAN ANN W LOFLAND N L EST

FORREST FRANK & KELLI LAFON DEAN ANN W LOFLAND N L EST
3808 LOFLAND CIR 106 STANDING OAK DR 1 CARMARTHEN CT
ROCKWALL, TX 75032 GEORGETOWN, TX 78633 DALLAS, TX 75225

LOFLAND N L EST MILLER FAMILY INVESTMENT LP SMARTT LOFLAND & BOND 1 CARMARTHEN CT 17430 CAMPBELL RD STE 230 1 CARMARTHEN CT DALLAS, TX 75225 DALLAS, TX 75225

LOFLAND N L EST FORREST FRANK & KELLI LAFON LAYZA & LUNA REAL ESTATE LLC 1 CARMARTHEN CT 3808 LOFLAND CIR 2922 S GOLIAD ST DALLAS, TX 75225 ROCKWALL, TX 75032 ROCKWALL, TX 75032 SANCHEZ ARNULFO **OCCUPANT** MCINTIRE JUANITA 398 NICOLE DR 222 NICOLE DR 373 RENEE DR ROCKWALL, TX 75032 ROCKWALL, TX 75032 ROCKWALL, TX 75032 FONTANNA RANCH HOMEOWNERS MENDEZ ALAN ERNESTO ROJAS AND YAZMIN ASSOCIATION INC BLOOMFIELD HOMES LP ACOSTA MEJIA C/O ASSURED MANAGEMENT 1050 E. STATE HWY 114 EAST SUITE 210 303 RENEE DR 2500 LEGACY DR SUITE 220 SOUTHLAKE, TX 76092 ROCKWALL, TX 75032 FRISCO, TX 75034 JOSHI MAYURESH S AND ROSS SCOTT TRAVIS AND MEGAN DENSON PATRICIA ANN **BINITA SINHA** 2517 LOUDON ST WEST 2521 LOUDON ST WEST 2513 LOUDON ST WEST ROCKWALL, TX 75032 ROCKWALL, TX 75032 ROCKWALL, TX 75032 SIGNO FAMILY LIVING TRUST SOMERSET PARK COMMUNITY ASSOCIATION GATEWOOD PAULA AND WADE GENARO A SIGNO AND JULITA R SIGNO-INC C/O CMA 2509 LOUDON ST W TRUSTEES 1800 PRESTON PARK BLVD SUITE 240 ROCKWALL, TX 75032 2505 LOUDON STREET WEST PLANO, TX 75093 ROCKWALL, TX 75032 OCCUPANT DE LOS SANTOS CARLOS AND MARGOT HUGHES BRYAN 4509 SYLVAN PARK DR 2501 LOUDON ST WEST 2423 LOUDON ST WEST ROCKWALL, TX 75032 ROCKWALL, TX 75032 ROCKWALL, TX 75032 MARTINEZ ALEXANDRA ISABEL PRIETO AND JOHNSTON RODNEY DURRAL JR AND KIMBERLY **GARZA SIMONE M & HEATH** ANGEL JAVIER SANCHEZ ROJAS D 2518 LOUDON ST E 2419 LOUDON ST WEST 2504 LOUDON ST EAST ROCKWALL, TX 75032 ROCKWALL, TX 75032 ROCKWALL, TX 75032 **BOLDEN QUINTEN TIBERIUS AND** ACKERMAN DANYELL AND ALAN NAMIE NOMIE M III AND GINA MARIE ALEXANDER NICHOLAS KUJAK 2418 LOUDON STREET EAST 2413 LOUDON ST WEST 2417 LOUDON ST WEST ROCKWALL, TX 75032 ROCKWALL, TX 75032 ROCKWALL, TX 75032

BOCK FAMILY TRUST OF 2003 JOSEPH C AND SHIZUKO BOCK-TRUSTEES 2601 LONG COMMON SOUTH ROCKWALL, TX 75032

SOMERSET PARK COMMUNITY ASSOCIATION INC C/O CMA 1800 PRESTON PARK BLVD SUITE 240 PLANO, TX 75093 2406 LOUDON ST E ROCKWALL, TX 75032

**SWAIN STEPHEN & CAROL J** 

WILLIAMS DAVIS CRAIG AND JENNIFER IRENE 2405 LOUDON ST WEST ROCKWALL, TX 75032 DIGGS DAVID WILEY 2401 LOUDON ST WEST

ROCKWALL, TX 75032

GIL ANNA AND JULIAN

2409 LOUDON STREET WEST

ROCKWALL, TX 75032

SOMERSET PARK COMMUNITY ASSOCIATION
INC
C/O CMA
1800 PRESTON PARK BLVD SUITE 240
PLANO, TX 75093

FURLONG FAMILY TRUST
2502 LONG COMMON NORTH
ROCKWALL, TX 75032

TAYLOR SHELLY A 2518 LONG COMMON NORTH ROCKWALL, TX 75032 SOMERSET PARK COMMUNITY ASSOCIATION INC C/O CMA 1800 PRESTON PARK BLVD SUITE 240 PLANO, TX 75093

MURRAY BRADY & JENNIFER 4310 STABLE GLEN DRIVE ROCKWALL, TX 75032 ROBERTS KYLE & KATELIN 4314 SELBORNE DR ROCKWALL, TX 75032

MILLIGAN BYRON PEYTON AND MELANIE BAILEY
4317 STABLEGLEN DR
ROCKWALL, TX 75032

VIDICAN FLORIN 4306 STABLEGLEN DRIVE ROCKWALL, TX 75032 PETERSEN JOEL AND LEIGHANN MARIE 4309 STABLEGLEN DRIVE ROCKWALL, TX 75032

LIRA MARCELINO JOSE &
ROZENEIDE S SOUSA LINS
4318 SELBORNE DR
ROCKWALL, TX 75032

HERNANDEZ RAUL RALPH 4302 STABLEGLEN DRIVE ROCKWALL, TX 75032 TRAVIS MARK SUMMIT AND KAITLYN MAE 4301 STABLEGLEN DRIVE ROCKWALL, TX 75032

OCONNELL PETER JAMES AND MICHELLE ANN 4214 QUINCY ST ROCKWALL, TX 75032 BROWN KAREN D 4215 STABLEGLEN DRIVE ROCKWALL, TX 75032 MELI JILL MARIE 4210 QUINCY ST ROCKWALL, TX 75032

ROBINSON JOSEPH BROOKS 4210 STABLEGLEN DRIVE ROCKWALL, TX 75032 BURKHALTER JEFFREY MICHAEL AND LINDSEY
ANN
4209 STABLEGLEN DR
ROCKWALL, TX 75032

SHEPHERD JEFFREY W AND PAMELA A 4206 STABLE GLEN DRIVE ROCKWALL, TX 75032

PATTERSON KENNETH EARL AND CYNTHIA A 4205 STABLEGLEN DR ROCKWALL, TX 75032 SOMERSET PARK COMMUNITY ASSOCIATION INC C/O CMA 1800 PRESTON PARK BLVD SUITE 240 PLANO, TX 75093

IRWIN MATTHEW LEE AND MYLIN NICOLE 4202 STABLEGLEN DRIVE ROCKWALL, TX 75032

ROSOFF AMY LYNN 4111 QUINCY STREET ROCKWALL, TX 75032 HIGDON RICKIE LEE AND ASUNCION MARINA 4113 STABLEGLEN DR ROCKWALL, TX 75032 DIVITTORIO ZEB ROBERT AND KELSEY LYNN 4110 STABLEGLEN DR ROCKWALL, TX 75032

SIMS RUSSELL ROBERT AND CALLIE MICHELLE 4105 QUINCY STREET ROCKWALL, TX 75032 CAMP DARROL B AND TASHIA F 4109 STABLEGLEN DR ROCKWALL, TX 75032 PARSON JESSICA L AND CHRISTOPHER P 4106 STABLEGLEN DR ROCKWALL, TX 75032

COOK BROOKE AND MATTHEW 4105 STABLEGLEN DRIVE ROCKWALL, TX 75032 UNDERWOOD MARK AND MICHELLE 4101 QUINCY STREET ROCKWALL, TX 75032 HUNG MINH LAM AND BIHN TAN QUACH 4102 STABLEGLEN DR ROCKWALL, TX 75032

HENSON DAVID ROSS AND DEBORAH PROWSE TROST COOPER RANDALL & JENNIFER **BURNS TONYA KAY AND AUBREY LEE** 4101 STABLEGLEN DRIVE **4027 QUINCY ST** 4014 STABLEGLEN DR ROCKWALL, TX 75032 ROCKWALL, TX 75032 ROCKWALL, TX 75032 **GUARDIOLA SOCORRO AND** HALL HUNTER AND KELSEY TOPALOVIC NIKOLA AND KAYLEE NAN JESSICA GUAZZONE **4013 STABLEGLEN DRIVE 4010 STABLEGLEN DRIVE** 4023 QUINCY ST ROCKWALL, TX 75032 ROCKWALL, TX 75032 ROCKWALL, TX 75032 HUNTER BRIAN JEFFREY AND JENNIFER LYNN SEUMANUTAFA JOHN AND CHRISTINE WESLEY ERIC CHARLES & TERRI LASHON 4009 STABLEGLEN DRIVE **4019 QUINCY STREET** 4006 STABLEGLEN DR ROCKWALL, TX 75032 ROCKWALL, TX 75032 ROCKWALL, TX 75032 SOMERSET PARK COMMUNITY ASSOCIATION ARCHIBALD KAREN AND MATTHEW INC RAMSBOTTOM DAVID BRADLEY AND DAWN 4003 STABLEGLEN DRIVE C/O CMA **4018 QUINCY STREET** ROCKWALL, TX 75032 1800 PRESTON PARK BLVD SUITE 240 ROCKWALL, TX 75032 PLANO, TX 75093 **BECOMING ONE MINISTRY & COUNSELING** ARMSTRONG HOYT AND MIMI TU ANH JANDREW DUSTY R AND JUSTIN C CENTER 4001 STABLEGLEN DR **4014 QUINCY STREET** 4002 STABLEGLEN DRIVE ROCKWALL, TX 75032 ROCKWALL, TX 75032 ROCKWALL, TX 75032 MICHAEL BOBIE AND SUSAN L BOBIE LIVING TRUST **BETTEVY RYAN A & KIMBERLY** GII MORE CARA D MICHAEL BOBIE AND SUSAN L BOBIE-TRUSTEES **4010 QUINCY STREET** 3910 STABLEGLEN DR 3917 STABLEGLEN DRIVE ROCKWALL, TX 75032 ROCKWALL, TX 75032 ROCKWALL, TX 75032 **GALLOWAY BRENT JR & JACQUELINE** LONG PAIGE MICHELE AND RYAN KEATHLEY **CONFIDENTIAL OWNER 3913 STABLEGLEN DRIVE 4017 OLMSTED DRIVE** 3906 STABLEGLEN DR ROCKWALL, TX 75032 ROCKWALL, TX 75032 ROCKWALL, TX 75032 **DUKE ROCHELLE** MOORE STEPHANIE RAAN AND RODNEY WAYNE OSMUN DAVID CHARLES AND MARISHA **4013 OLMSTED DRIVE** 3909 STABLEGLEN DRIVE 3902 STABLEGLEN DR ROCKWALL, TX 75032 ROCKWALL, TX 75032 ROCKWALL, TX 75032 TORRES MARCUS ANTHONY AND AMANDA E ROLDAN EMILY ELIZABETH AND IVAN **ILKENHANS JAMES CURTIS** 3905 STABLEGLEN AVE 3813 OLMSTED DRIVE 3901 STABLEGLEN DR ROCKWALL, TX 75032 ROCKWALL, TX 75032 ROCKWALL, TX 75032

RCH WATER SUPPLY CORPORATION

PO BOX 2034

ROCKWALL, TX 75087

**HUMPHREY JAY AND KIMMIE** 

4768 S STATE HWY 205

ROCKWALL, TX 75032

**IMBURGIA JOHN & GRACE** 

211 ELVIS PRESLEY LN

ROCKWALL, TX 75032

IMBURGIA JOHN & GRACE 211 ELVIS PRESLEY LN ROCKWALL, TX 75032	CASSAR JEFFREY AND JENNIFER 193 ELVIS PRESLEY LN ROCKWALL, TX 75032	RCH WATER SUPPLY CORPORATION PO BOX 2034 ROCKWALL, TX 75087
RCH WATER SUPPLY CORP PO BOX 2034 ROCKWALL, TX 75087	CRENSHAW JANET AND GERALD S 3005 SAN MARCOS DR ROCKWALL, TX 75032	FONTANNA RANCH HOMEOWNERS' ASSOCIATION INC 6750 HILLCREST PLAZA DRIVE SUITE 326 DALLAS, TX 75230
JONES KRISTINE KAYE AND JOSE ENRIQUE FRESQUEZ 3010 SAN MARCOS DRIVE ROCKWALL, TX 75032	RILEY CHRISTINE 3014 SAN MARCOS DRIVE ROCKWALL, TX 75032	HERNANDEZ ARMANDO AND DARLA DEANETTE 3009 SAN MARCOS DRIVE ROCKWALL, TX 75032
COWARD ERICA AND RICHARD 3013 SAN MARCOS DRIVE ROCKWALL, TX 75032	FRANKLIN J BACHMAN TRUST CYNTHIA KAY BACHMAN TRUSTEE 3001 SAN MARCOS DR ROCKWALL, TX 75032	SCHOEN DAVID L AND MARY F 3006 SAN MARCOS DRIVE ROCKWALL, TX 75032
FONTANNA RANCH HOMEOWNERS' ASSOCIATION INC 6750 HILLCREST PLAZA DRIVE SUITE 326 DALLAS, TX 75230	HAYES, LAGWENDA 3108 COOLWOOD LN ROCKWALL, TX 75032	HAYES KRISTOPHER 3108 COOLWOOD LN ROCKWALL, TX 75032
LOFLAND FARMS OWNERS ASSOC. C/O SPECTRUM ASSOCIATION MANAGEMENT 17319 SAN PEDRO SUITE 318 SAN ANTONIO, TX 78232	WING-PAL LLC 1227 WOODLAWN AVE DALLAS, TX 75208	OCCUPANT 2390 S FM549 ROCKWALL, TX 75032
WING-PAL LLC 1227 WOODLAWN AVE DALLAS, TX 75208	OCCUPANT 2380 FM549 ROCKWALL, TX 75032	ARCADIA LAKES OF SOMERSET HOLDINGS LLC 3500 MAPLE AVENUE #1165 DALLAS, TX 75219
ARCADIA LAKES OF SOMERSET HOLDINGS LLC 3500 MAPLE AVENUE #1165 DALLAS, TX 75219	ARCADIA LAKES OF SOMERSET HOLDINGS LLC 3500 MAPLE AVENUE #1165 DALLAS, TX 75219	ARCADIA LAKES OF SOMERSET HOLDINGS LLC 3500 MAPLE AVENUE #1165 DALLAS, TX 75219
ARCADIA LAKES OF SOMERSET HOLDINGS LLC 3500 MAPLE AVENUE #1165 DALLAS, TX 75219	ARCADIA LAKES OF SOMERSET HOLDINGS LLC 3500 MAPLE AVENUE #1165 DALLAS, TX 75219	ARCADIA LAKES OF SOMERSET HOLDINGS LLC 3500 MAPLE AVENUE #1165 DALLAS, TX 75219
ARCADIA LAKES OF SOMERSET HOLDINGS LLC 3500 MAPLE AVENUE #1165 DALLAS, TX 75219	ARCADIA LAKES OF SOMERSET HOLDINGS LLC 3500 MAPLE AVENUE #1165 DALLAS, TX 75219	ARCADIA LAKES OF SOMERSET HOLDINGS LLC 3500 MAPLE AVENUE #1165 DALLAS, TX 75219

ARCADIA LAKES OF SOMERSET HOLDINGS LLC	ARCADIA LAKES OF SOMERSET HOLDINGS LLC	ARCADIA LAKES OF SOMERSET HOLDINGS LLC
3500 MAPLE AVENUE #1165	3500 MAPLE AVENUE #1165	3500 MAPLE AVENUE #1165
DALLAS, TX 75219	DALLAS, TX 75219	DALLAS, TX 75219
ARCADIA LAKES OF SOMERSET HOLDINGS LLC	ARCADIA LAKES OF SOMERSET HOLDINGS LLC	ARCADIA LAKES OF SOMERSET HOLDINGS LLC
3500 MAPLE AVENUE #1165	3500 MAPLE AVENUE #1165	3500 MAPLE AVENUE #1165
DALLAS, TX 75219	DALLAS, TX 75219	DALLAS, TX 75219
ARCADIA LAKES OF SOMERSET HOLDINGS LLC	ARCADIA LAKES OF SOMERSET HOLDINGS LLC	ARCADIA LAKES OF SOMERSET HOLDINGS LLC
3500 MAPLE AVENUE #1165	3500 MAPLE AVENUE #1165	3500 MAPLE AVENUE #1165
DALLAS, TX 75219	DALLAS, TX 75219	DALLAS, TX 75219
ARCADIA LAKES OF SOMERSET HOLDINGS LLC	ARCADIA LAKES OF SOMERSET HOLDINGS LLC	ARCADIA LAKES OF SOMERSET HOLDINGS LLC
3500 MAPLE AVENUE #1165	3500 MAPLE AVENUE #1165	3500 MAPLE AVENUE #1165
DALLAS, TX 75219	DALLAS, TX 75219	DALLAS, TX 75219
ARCADIA LAKES OF SOMERSET HOLDINGS LLC	ARCADIA LAKES OF SOMERSET HOLDINGS LLC	ARCADIA LAKES OF SOMERSET HOLDINGS LLC
3500 MAPLE AVENUE #1165	3500 MAPLE AVENUE #1165	3500 MAPLE AVENUE #1165
DALLAS, TX 75219	DALLAS, TX 75219	DALLAS, TX 75219
ARCADIA LAKES OF SOMERSET HOLDINGS LLC	ARCADIA LAKES OF SOMERSET HOLDINGS LLC	ARCADIA LAKES OF SOMERSET HOLDINGS LLC
3500 MAPLE AVENUE #1165	3500 MAPLE AVENUE #1165	3500 MAPLE AVENUE #1165
DALLAS, TX 75219	DALLAS, TX 75219	DALLAS, TX 75219
ARCADIA LAKES OF SOMERSET HOLDINGS LLC	ARCADIA LAKES OF SOMERSET HOLDINGS LLC	ARCADIA LAKES OF SOMERSET HOLDINGS LLC
3500 MAPLE AVENUE #1165	3500 MAPLE AVENUE #1165	3500 MAPLE AVENUE #1165
DALLAS, TX 75219	DALLAS, TX 75219	DALLAS, TX 75219
ARCADIA LAKES OF SOMERSET HOLDINGS LLC	ARCADIA LAKES OF SOMERSET HOLDINGS LLC	ARCADIA LAKES OF SOMERSET HOLDINGS LLC
3500 MAPLE AVENUE #1165	3500 MAPLE AVENUE #1165	3500 MAPLE AVENUE #1165
DALLAS, TX 75219	DALLAS, TX 75219	DALLAS, TX 75219
ARCADIA LAKES OF SOMERSET HOLDINGS LLC	ARCADIA LAKES OF SOMERSET HOLDINGS LLC	ARCADIA LAKES OF SOMERSET HOLDINGS LLC
3500 MAPLE AVENUE #1165	3500 MAPLE AVENUE #1165	3500 MAPLE AVENUE #1165
DALLAS, TX 75219	DALLAS, TX 75219	DALLAS, TX 75219
ARCADIA LAKES OF SOMERSET HOLDINGS LLC	ARCADIA LAKES OF SOMERSET HOLDINGS LLC	ARCADIA LAKES OF SOMERSET HOLDINGS LLC
3500 MAPLE AVENUE #1165	3500 MAPLE AVENUE #1165	3500 MAPLE AVENUE #1165
DALLAS, TX 75219	DALLAS, TX 75219	DALLAS, TX 75219

ARCADIA LAKES OF SOMERSET HOLDINGS LLC	ARCADIA LAKES OF SOMERSET HOLDINGS LLC	ARCADIA LAKES OF SOMERSET HOLDINGS LLC
3500 MAPLE AVENUE #1165	3500 MAPLE AVENUE #1165	3500 MAPLE AVENUE #1165
DALLAS, TX 75219	DALLAS, TX 75219	DALLAS, TX 75219
ARCADIA LAKES OF SOMERSET HOLDINGS LLC	ARCADIA LAKES OF SOMERSET HOLDINGS LLC	ARCADIA LAKES OF SOMERSET HOLDINGS LLC
3500 MAPLE AVENUE #1165	3500 MAPLE AVENUE #1165	3500 MAPLE AVENUE #1165
DALLAS, TX 75219	DALLAS, TX 75219	DALLAS, TX 75219
ARCADIA LAKES OF SOMERSET HOLDINGS LLC	ARCADIA LAKES OF SOMERSET HOLDINGS LLC	ARCADIA LAKES OF SOMERSET HOLDINGS LLC
3500 MAPLE AVENUE #1165	3500 MAPLE AVENUE #1165	3500 MAPLE AVENUE #1165
DALLAS, TX 75219	DALLAS, TX 75219	DALLAS, TX 75219
ARCADIA LAKES OF SOMERSET HOLDINGS LLC	ARCADIA LAKES OF SOMERSET HOLDINGS LLC	ARCADIA LAKES OF SOMERSET HOLDINGS LLC
3500 MAPLE AVENUE #1165	3500 MAPLE AVENUE #1165	3500 MAPLE AVENUE #1165
DALLAS, TX 75219	DALLAS, TX 75219	DALLAS, TX 75219
ARCADIA LAKES OF SOMERSET HOLDINGS LLC	ARCADIA LAKES OF SOMERSET HOLDINGS LLC	ARCADIA LAKES OF SOMERSET HOLDINGS LLC
3500 MAPLE AVENUE #1165	3500 MAPLE AVENUE #1165	3500 MAPLE AVENUE #1165
DALLAS, TX 75219	DALLAS, TX 75219	DALLAS, TX 75219
ARCADIA LAKES OF SOMERSET HOLDINGS LLC	ARCADIA LAKES OF SOMERSET HOLDINGS LLC	ARCADIA LAKES OF SOMERSET HOLDINGS LLC
3500 MAPLE AVENUE #1165	3500 MAPLE AVENUE #1165	3500 MAPLE AVENUE #1165
DALLAS, TX 75219	DALLAS, TX 75219	DALLAS, TX 75219
ARCADIA LAKES OF SOMERSET HOLDINGS LLC	ARCADIA LAKES OF SOMERSET HOLDINGS LLC	ARCADIA LAKES OF SOMERSET HOLDINGS LLC
3500 MAPLE AVENUE #1165	3500 MAPLE AVENUE #1165	3500 MAPLE AVENUE #1165
DALLAS, TX 75219	DALLAS, TX 75219	DALLAS, TX 75219
ARCADIA LAKES OF SOMERSET HOLDINGS LLC	ARCADIA LAKES OF SOMERSET HOLDINGS LLC	ARCADIA LAKES OF SOMERSET HOLDINGS LLC
3500 MAPLE AVENUE #1165	3500 MAPLE AVENUE #1165	3500 MAPLE AVENUE #1165
DALLAS, TX 75219	DALLAS, TX 75219	DALLAS, TX 75219
ARCADIA LAKES OF SOMERSET HOLDINGS LLC	ARCADIA LAKES OF SOMERSET HOLDINGS LLC	ARCADIA LAKES OF SOMERSET HOLDINGS LLC
3500 MAPLE AVENUE #1165	3500 MAPLE AVENUE #1165	3500 MAPLE AVENUE #1165
DALLAS, TX 75219	DALLAS, TX 75219	DALLAS, TX 75219
ARCADIA LAKES OF SOMERSET HOLDINGS LLC	ARCADIA LAKES OF SOMERSET HOLDINGS LLC	ARCADIA LAKES OF SOMERSET HOLDINGS LLC
3500 MAPLE AVENUE #1165	3500 MAPLE AVENUE #1165	3500 MAPLE AVENUE #1165
DALLAS, TX 75219	DALLAS, TX 75219	DALLAS, TX 75219

ARCADIA LAKES OF SOMERSET HOLDINGS LLC 3500 MAPLE AVENUE #1165 DALLAS, TX 75219 ARCADIA LAKES OF SOMERSET HOLDINGS LLC 3500 MAPLE AVENUE #1165 DALLAS, TX 75219 ARCADIA LAKES OF SOMERSET HOLDINGS LLC 3500 MAPLE AVENUE #1165 DALLAS, TX 75219

ARCADIA LAKES OF SOMERSET HOLDINGS LLC 3500 MAPLE AVENUE #1165 DALLAS, TX 75219 ARCADIA LAKES OF SOMERSET HOLDINGS LLC 3500 MAPLE AVENUE #1165 DALLAS, TX 75219 ARCADIA LAKES OF SOMERSET HOLDINGS LLC 3500 MAPLE AVENUE #1165 DALLAS, TX 75219

ARCADIA LAKES OF SOMERSET HOLDINGS LLC 3500 MAPLE AVENUE #1165 DALLAS, TX 75219 THE STATE OF TEXAS, BY AND THROUGH THE TEXAS TRANSPORTATION COMMISSION 125 E 11TH STREET AUSTIN, TX 78701 ROCKWALL INDEPENDENT SCHOOL DISTRICT

<Null>
1050 WILLIAMS ST <Null>
ROCKWALL, TX 75087

OCCUPANT 2301 S JOHN KING BLVD ROCKWALL, TX 75032 ROCKWALL 205 INVESTORS LLC (1075652) <Null>
1 CANDLELITE TRAIL <Null>
HEATH, TX 75032

TEXAS RE INVESTMENTS LLC 401K PLAN 6315 GRAND PROMINENCE CT < Null> KATY, TX 77494

OCCUPANT 207 NICOLE DR ROCKWALL, TX 75032 TEXAS RE INVESTMENTS LLC 401K PLAN 6315 GRAND PROMINENCE CT KATY, TX 77494 OCCUPANT 195 NICOLE DR ROCKWALL, TX 75032

FRENTRESS ABIGAIL LEIGH 327 NICOLE DR <Null> ROCKWALL, TX 75032 CASTANON RAMON & ESMERALDA ALMANZA 382 NICOLE DR <Null> ROCKWALL, TX 75032 Property Owner and/or Resident of the City of Rockwall:

You are hereby notified that the City of Rockwall Planning and Zoning Commission and City Council will consider the following application:

#### Z2024-060: Zoning Change from AG to PD

Hold a public hearing to discuss and consider a request by Ryan Joyce of Michael Joyce Properties on behalf of Bill Lofland for the approval of a Zoning Change from an Agricultural (AG) District to a Planned Development District for Single-Family 10 (SF-10) and General Retail (GR) District land uses on a 544.89-acre tract of land identified as Tracts 3 & 3-1 of the A. Johnson Survey, Abstract No. 123 [355.146-acres]; Tracts 7 & 7-2 of the W. H. Baird Survey, Abstract No. 25 [45.744-acres]; and Tracts 3 & 4 of the J. R. Johnson Survey, Abstract No. 128 [144.00-acres], City of Rockwall, Rockwall County, Texas, zoned Agricultural (AG) District, situated within the SH-205 Overlay (SH-205) and SH-205 By-Pass Overlay (SH-205 BY OV) District, generally located on the east and west side of S. Goliad Street [SH-205], and take any action necessary.

For the purpose of considering the effects of such a request, the Planning and Zoning Commission will hold a public hearing on <u>Tuesday, December 10, 2024 at 6:00 PM</u>, and the City Council will hold a public hearing on <u>Monday, December 16, 2024 at 6:00 PM</u>. These hearings will be held in the City Council Chambers at City Hall, 385 S. Goliad Street.

As an interested property owner, you are invited to attend these meetings. If you prefer to express your thoughts in writing please return the form to:

#### Ryan Miller

Rockwall Planning and Zoning Dept. 385 S. Goliad Street Rockwall, TX 75087

You may also email your comments to the Planning Department at planning@rockwall.com. If you choose to email the Planning Department please include your name and address for identification purposes.

Your comments must be received by Monday, December 16, 2024 at 4:00 PM to ensure they are included in the information provided to the City Council.

Sincerely,

Ryan Miller, AICP

Director of Planning & Zoning





	TO THE WEDSITE	
MORE INFORMATION ON THIS CASE CAN BE FOUND AT: https://sites.google.com/site/rockwall		
- · - PLEASE RETURN THE BELOW FORM - · - · - · - · - · - · - · - · - · -		
Case No. Z2024-060: Zoning Change from AG to PD		
Please place a check mark on the appropriate line below:		
☐ I am in favor of the request for the reasons listed below.		
☐ I am opposed to the request for the reasons listed below.		
Name:		
Address:		

Tex. Loc. Gov. Code, Sec. 211.006 (d) If a proposed change to a regulation or boundary is protested in accordance with this subsection, the proposed change must receive, in order to take effect, the affirmative vote of at least three-fourths of all members of the governing body. The protest must be written and signed by the owners of at least 20 percent of either: (1) the area of the lots or land covered by the proposed change; or (2) the area of the lots or land immediately adjoining the area covered by the proposed change and extending 200 feet from that area.

CASE NUME	BER Z2024-060	
PLEASE PLA	ACE A CHECK MARK ON THE APPROPRIATE LINE BELOW.	
☑ I am in	favor of the request	
□ I am in	opposition of the request	
NAME	Ryan Bettevy	
ADDRESS	4010 Quincy St, Rockwall, TX, 75032, USA	
PLEASE PRO	OVIDE ANY ADDITIONAL INFORMATION CONCERNING YOUR SUPPORT OR OPPOSITION TO THE REQUEST.	
benefit all of	rhood will be surrounded by this development and I am 100% in favor of it. The price point of the homes they are proposing will f the surrounding communities. I much prefer this to industrial development or multi family units that could come if this isn't passed. benefit of multiple city parks and trails is also exciting.	
PLEASE CH	ECK ALL THAT APPLY.	
☑ I live nearby the proposed Zoning or Specific Use Permit (SUP) request.		
☐ I work nearby the proposed Zoning or Specific Use Permit (SUP) request.		
☐ I own property nearby the proposed Zoning or Specific Use Permit (SUP) request.		
☐ I own a business nearby the proposed Zoning or Specific Use Permit (SUP) request.		
□ Other:		
HOW DID YO	DU HEAR ABOUT THIS ZONING OR SPECIFIC USE PERMIT (SUP) REQUEST?	
☑ I receiv	ved a property owner notification in the mail	
☐ I read a	about the request on the City's website	
□ I saw a	zoning sign on the property	
☐ I read a	about the request in the Rockwall Herald Banner	
☐ My neiǫ	ghbors told me about the request	
☐ Other:		

NOV 2 5 2024

BECEINED

Property Owner and/or Resident of the City of Rockwall:

You are hereby notified that the City of Rockwall Planning and Zoning Commission and City Council will consider the following application:

#### Z2024-060: Zoning Change from AG to PD

Hold a public hearing to discuss and consider a request by Ryan Joyce of Michael Joyce Properties on behalf of Bill Lofland for the approval of a Zoning Change from an Agricultural (AG) District to a Planned Development District for Single-Family 10 (SF-10) and General Retail (GR) District land uses on a 544.89-acre tract of land identified as Tracts 3 & 3-1 of the A. Johnson Survey, Abstract No. 123 [355.146-acres]; Tracts 7 & 7-2 of the W. H. Baird Survey, Abstract No. 25 [45.744acres]; and Tracts 3 & 4 of the J. R. Johnson Survey, Abstract No. 128 [144.00-acres], City of Rockwall, Rockwall County, Texas, zoned Agricultural (AG) District, situated within the SH-205 Overlay (SH-205) and SH-205 By-Pass Overlay (SH-205 BY OV) District, generally located on the east and west side of S. Goliad Street [SH-205] at the corner of the intersection of John King Boulevard and S. Goliad Street [SH-205], and take any action necessary.

For the purpose of considering the effects of such a request, the Planning and Zoning Commission will hold a public hearing on Tuesday, December 10, 2024 at 6:00 PM, and the City Council will hold a public hearing on Monday, December 16, 2024 at 6:00 PM. These hearings will be held in the City Council Chambers at City Hall, 385 S. Goliad Street.

As an interested property owner, you are invited to attend these meetings. If you prefer to express your thoughts in writing please return the form to:

#### Ryan Miller

Rockwall Planning and Zoning Dept. 385 S. Goliad Street Rockwall, TX 75087

You may also email your comments to the Planning Department at planning@rockwall.com. If you choose to email the Planning Department please include your name and address for identification purposes.

Your comments must be received by Monday, December 16, 2024 at 4:00 PM to ensure they are included in the information provided to the City Council.

Sincerely,

Ryan Miller, AICP Director of Planning & Zoning USE THIS OR CODE TO GO DIRECTLY TO THE WEBSITE



MORE INFORMATION ON THIS CASE CAN BE FOUND AT: https://sites.google.com/site/rockwallplanning/development/development-cases

PLEASE RETURN THE BELOW FORM

Case No. Z2024-060: Zoning Change from AG to PD

Please place a check mark on the appropriate line below:

am in favor of the request for the reasons listed below.

I am opposed to the request for the reasons listed below

SHEPHERD PLACE HOMES, INC. ROBBIE HALE HOMES

972-475-1100 10527 CHURCH RD #201

Name:

S. TX 75238-2224

Address:

Tex. Loc. Gov. Code, Sec. 211.006 (d) If a proposed change to a regulation or boundary is protested in accordance with this subsection, the proposed change must receive, in order to take effect, the affirmative vote of at least three-fourths of all members of the governing body. The protest must be written and signed by the owners of at least 20 percent of either: (1) the area of the lots or land covered by the proposed change; or (2) the area of the lots or land immediately adjoining the area covered by the proposed change and extending 200 feet from that area.

Property Owner and/or Resident of the City of Rockwall:

You are hereby notified that the City of Rockwall Planning and Zoning Commission and City Council will consider the following application:

#### Z2024-060: Zoning Change from AG to PD

Hold a public hearing to discuss and consider a request by Ryan Joyce of Michael Joyce Properties on behalf of Bill Lofland for the approval of a Zoning Change from an Agricultural (AG) District to a Planned Development District for Single-Family 10 (SF-10) and General Retail (GR) District land uses on a 544.89-acre tract of land identified as Tracts 3 & 3-1 of the A. Johnson Survey, Abstract No. 123 [355.146-acres]; Tracts 7 & 7-2 of the W. H. Baird Survey, Abstract No. 25 [45.744acres]; and Tracts 3 & 4 of the J. R. Johnson Survey, Abstract No. 128 [144.00-acres], City of Rockwall, Rockwall County, Texas, zoned Agricultural (AG) District, situated within the SH-205 Overlay (SH-205) and SH-205 By-Pass Overlay (SH-205 BY OV) District, generally located on the east and west side of S. Goliad Street [SH-205] at the corner of the intersection of John King Boulevard and S. Goliad Street [SH-205], and take any action necessary.

For the purpose of considering the effects of such a request, the Planning and Zoning Commission will hold a public hearing on Tuesday, December 10, 2024 at 6:00 PM, and the City Council will hold a public hearing on Monday, December 16, 2024 at 6:00 PM. These hearings will be held in the City Council Chambers at City Hall, 385 S. Goliad Street.

As an interested property owner, you are invited to attend these meetings. If you prefer to express your thoughts in writing please return the form to:

#### Ryan Miller

Rockwall Planning and Zoning Dept. 385 S. Goliad Street Rockwall, TX 75087

You may also email your comments to the Planning Department at planning@rockwall.com. If you choose to email the Planning Department please include your name and address for identification purposes.

Your comments must be received by Monday, December 16, 2024 at 4:00 PM to ensure they are included in the information provided to the City Council.

Sincerely,

Ryan Miller, AICP Director of Planning & Zoning USE THIS OR CODE TO GO DIRECTLY TO THE WEBSITE



MORE INFORMATION ON THIS CASE CAN BE FOUND AT: https://sites.google.com/site/rockwallplanning/development/development-cases

PLEASE RETURN THE BELOW FORM

Case No. Z2024-060: Zoning Change from AG to PD

Please place a check mark on the appropriate line below:

I am in favor of the request for the reasons listed below.

☐ I am opposed to the request for the reasons listed below

Dood City Amprosen into

Name:

Address:

Rockway Tx

Tex. Loc. Gov. Code, Sec. 211.006 (d) If a proposed change to a regulation or boundary is protested in accordance with this subsection, the proposed change must receive, in order to take effect, the affirmative vote of at least three-fourths of all members of the governing body. The protest must be written and signed by the owners of at least 20 percent of either: (1) the area of the lots or land covered by the proposed change; or (2) the area of the lots or land immediately adjoining the area covered by the proposed change and extending 200 feet from that area.

CASE NUM	MBER	Z2024-060	
DIFACED		CUECK MARK ON THE ADDRORDIATE LINE RELOW	
_		CHECK MARK ON THE APPROPRIATE LINE BELOW.  f the request	
		·	
☑ Iam	in oppositi	tion of the request	
NAME	Teress	sa Drenth	
ADDRESS	2080 E	Broken Lance Ln, Rockwall, TX 75032	
PLEASE P	ROVIDE	ANY ADDITIONAL INFORMATION CONCERNING YOUR SUPPORT OR OPPOSITION TO THE REQUEST.	
		property owner directly affected by the plan, I am in opposition to development of this scale. Infrastructure is weak for the place with horrible traffic and some already struggling with water supply, etc. I do not support this development.	
DIEASE	DECK VI	LL THAT APPLY.	
☐ I live nearby the proposed Zoning or Specific Use Permit (SUP) request.			
☐ I work nearby the proposed Zoning or Specific Use Permit (SUP) request.			
✓ I own property nearby the proposed Zoning or Specific Use Permit (SUP) request.			
☐ I own a business nearby the proposed Zoning or Specific Use Permit (SUP) request.			
□ Other:			
HOW DID	YOU HEA	AR ABOUT THIS ZONING OR SPECIFIC USE PERMIT (SUP) REQUEST?	
□ I rece	eived a pro	operty owner notification in the mail	
☐ I read about the request on the City's website			
☑ I saw a zoning sign on the property			
□ I read	☐ I read about the request in the Rockwall Herald Banner		
☐ My n	eighbors to	told me about the request	
☐ Othe	r:		

CASE NUME	BER 2	Z2024-060	
□ I am in	favor of th	HECK MARK ON THE APPROPRIATE LINE BELO the request n of the request	DW.
NAME	Gregory	/ Delk	
ADDRESS	2020 Br	roken Lance Ln, Rockwall, TX, 75032, USA	
PLEASE PR	OVIDE A	NY ADDITIONAL INFORMATION CONCERNING	YOUR SUPPORT OR OPPOSITION TO THE REQUEST.
This plan ha	as way too	many homes placed on too small of lots. Too high	n of density and traffic will be even more out of control than it already is.
☑ I live no □ I work i ☑ I own p	earby the nearby the property nearby a business	THAT APPLY.  proposed Zoning or Specific Use Permit (SUP) reques proposed Zoning or Specific Use Permit (SUP) requestry the proposed Zoning or Specific Use Permit (sometimes and supposed Zoning or Specific Use	quest. SUP) request.
		ABOUT THIS ZONING OR SPECIFIC USE PERM	IIT (SUP) REQUEST?
		perty owner notification in the mail	
		request on the City's website ign on the property	
	•	request in the Rockwall Herald Banner	
		d me about the request	
☐ Other:	•	a assat are request	

CASE NUMB	BER	Z2024-060	
		CHECK MARK ON THE APPROPRIATE LINE BELO	DW.
□ I am in	favor of	the request	
☑ I am in	oppositi	on of the request	
NAME	Jill Chi	sholm	
ADDRESS	3011 F	Fontanna Blvd, Rockwall, TX, 75032, USA	
PLEASE PRO	OVIDE A	ANY ADDITIONAL INFORMATION CONCERNING	YOUR SUPPORT OR OPPOSITION TO THE REQUEST.
We do not h	ave the	infrastructure. Building way too fast without taking ti	ne to examine consequences
PLEASE CH	ECK AL	L THAT APPLY.	
☑ I live nearby the proposed Zoning or Specific Use Permit (SUP) request.			
☐ I work nearby the proposed Zoning or Specific Use Permit (SUP) request.			
□ I own p	☐ I own property nearby the proposed Zoning or Specific Use Permit (SUP) request.		
☐ I own a business nearby the proposed Zoning or Specific Use Permit (SUP) request.			
□ Other:			
HOW DID YO	OU HEA	R ABOUT THIS ZONING OR SPECIFIC USE PERM	IIT (SUP) REQUEST?
☐ I receiv	☐ I received a property owner notification in the mail		
☐ I read a	I read about the request on the City's website		
□ I saw a	☐ I saw a zoning sign on the property		
☐ I read a	read about the request in the Rockwall Herald Banner		
☑ My neight	ghbors to	old me about the request	
☐ Other:	Other:		

CASE NUMBER		Z2024-060					
PLEASE PLACE A CHECK MARK ON THE APPROPRIATE LINE BELOW.  ☐ I am in favor of the request ☐ I am in opposition of the request							
NAME	Jose A. Vargas						
ADDRESS	3124 Coolwood Ln, Rockwall, TX, 75032, USA						
PLEASE PROVIDE ANY ADDITIONAL INFORMATION CONCERNING YOUR SUPPORT OR OPPOSITION TO THE REQUEST.							
Mire traffic and insecurity issues							
PLEASE CHECK ALL THAT APPLY.  ☑ I live nearby the proposed Zoning or Specific Use Permit (SUP) request.  ☐ I work nearby the proposed Zoning or Specific Use Permit (SUP) request.  ☑ I own property nearby the proposed Zoning or Specific Use Permit (SUP) request.  ☐ I own a business nearby the proposed Zoning or Specific Use Permit (SUP) request.  ☐ Other:							
HOW DID YOU HEAR ABOUT THIS ZONING OR SPECIFIC USE PERMIT (SUP) REQUEST?							
	☑ I received a property owner notification in the mail						
☐ I read about the request on the City's website							
☐ I saw a zoning sign on the property							
☐ I read about the request in the Rockwall Herald Banner							
☐ My neig	<ul><li>☐ My neighbors told me about the request</li><li>☐ Other:</li></ul>						

CASE NUMBER		Z2024-060					
PLEASE PLACE A CHECK MARK ON THE APPROPRIATE LINE BELOW.							
☐ I am in favor of the request							
☑ I am in opposition of the request							
NAME	Murtaza Shah						
ADDRESS	4755 Bear Claw Ln, Rockwall, TX, 75032, USA						
PLEASE PROVIDE ANY ADDITIONAL INFORMATION CONCERNING YOUR SUPPORT OR OPPOSITION TO THE REQUEST.							
I oppose this	I oppose this development because it'll cause further congestion on hw205. They need to expand it to accommodate for more traffic in this area.						
PLEASE CHECK ALL THAT APPLY.							
☐ I live ne	☐ I live nearby the proposed Zoning or Specific Use Permit (SUP) request.						
☐ I work nearby the proposed Zoning or Specific Use Permit (SUP) request.							
☑ I own p	roperty	nearby the proposed Zoning or Specific Use Permit (SUP) request.					
☐ I own a business nearby the proposed Zoning or Specific Use Permit (SUP) request.							
□ Other:							
HOW DID YOU HEAR ABOUT THIS ZONING OR SPECIFIC USE PERMIT (SUP) REQUEST?							
☐ I receiv	I received a property owner notification in the mail						
☐ I read a	☐ I read about the request on the City's website						
□ I saw a	I saw a zoning sign on the property						
☐ I read a	□ I read about the request in the Rockwall Herald Banner						
☑ My neight	☑ My neighbors told me about the request						
☐ Other:	□ Other:						

CASE NUMB	BER 2	Z2024-060				
PLEASE PLA	ACE A CH	HECK MARK ON THE APPROPRIATE LINE BELO	DW.			
☐ I am in favor of the request						
☑ I am in opposition of the request						
NAME	Christopher Curtis					
ADDRESS	4735 Be	ear Claw Lane Rockwall Texas 75032				
PLEASE PRO	OVIDE AN	NY ADDITIONAL INFORMATION CONCERNING Y	YOUR SUPPORT OR OPPOSITION TO THE REQUEST.			
this projected council meet odd to me. I touch base v	d develop ting. Does have atte with the re	oment and discuss. There has been ZERO effort to s that clearly mean he is not wanting to discuss this ended every meeting and the majority of comments	d residents to have this developer come back to the residents around talk to us. (As of November 21) No one has heard a peep since the last, but only try to rush this during the holiday season? This just seems from the community and some council members have been please isappointed in the developer. I really had high hopes for this project. I			
Please cons	ider movi	ing to Jan.				
Also, I would love to hear how the city plans to react to the 3 failed RISD school bonds this past November. Obviously, this development isn't on the districts radar (at the moment). I'd love some feedback on that!						
Thank you!						
PLEASE CHE	ECK ALL	. THAT APPLY.				
☑ I live ne	earby the p	proposed Zoning or Specific Use Permit (SUP) requ	uest.			
☐ I work n						
☐ I own pr	own property nearby the proposed Zoning or Specific Use Permit (SUP) request.					
□ I own a	n a business nearby the proposed Zoning or Specific Use Permit (SUP) request.					
□ Other:						
HOW DID YO	OU HEAR	ABOUT THIS ZONING OR SPECIFIC USE PERM	IT (SUP) REQUEST?			
☐ I receive	☐ I received a property owner notification in the mail					
☐ I read a	I read about the request on the City's website					
□ I saw a	☐ I saw a zoning sign on the property					
☐ I read about the request in the Rockwall Herald Banner						
☐ My neighbors told me about the request						
☑ Other: The developer sent me an email.						

CASE NUMBER		Z2024-060			
		CHECK MARK ON THE APPROPRIATE LINE BELOW.  f the request			
☑ I am in	oppositi	ion of the request			
NAME	Molli (	Curtis			
ADDRESS	4735 I	Bear Claw Ln, Rockwall, TX, 75032, USA			
PLEASE PRO	OVIDE A	ANY ADDITIONAL INFORMATION CONCERNING YOUR SUPPORT OR OPPOSITION TO THE REQUEST.			
Rockwall inf	rastruct	ure - including schools and roads - cannot afford to take on an additional 900 homes at this time.			
		L THAT APPLY.			
	•	e proposed Zoning or Specific Use Permit (SUP) request.			
	•	the proposed Zoning or Specific Use Permit (SUP) request.  nearby the proposed Zoning or Specific Use Permit (SUP) request.			
•					
<ul><li>☐ I own a business nearby the proposed Zoning or Specific Use Permit (SUP) request.</li><li>☐ Other:</li></ul>					
HOW DID YO	U HEA	R ABOUT THIS ZONING OR SPECIFIC USE PERMIT (SUP) REQUEST?			
☐ I receiv	☐ I received a property owner notification in the mail				
☐ I read a	☐ I read about the request on the City's website				
□ I saw a	☐ I saw a zoning sign on the property				
☐ I read a	☐ I read about the request in the Rockwall Herald Banner				
☑ My neight	hbors t	old me about the request			
☐ Other:	□ Other:				

CASE NUMBER		Z2024-060				
_	PLEASE PLACE A CHECK MARK ON THE APPROPRIATE LINE BELOW.  □ I am in favor of the request					
☑ I am in o	oppositi	on of the request				
NAME	HOWARD DRENTH					
ADDRESS	2080 E	Broken Lance Ln, Rockwall, TX, 75032, USA				
PLEASE PRO	VIDE A	ANY ADDITIONAL INFORMATION CONCERNING	YOUR SUPPORT OR OPPOSITION TO THE REQUEST.			
			pposition to development of this scale. Infrastructure is weak for the g with water supply, etc. I do not support this development.			
PLEASE CHE	CK AL	L THAT APPLY.				
☐ I live ne	arby the	e proposed Zoning or Specific Use Permit (SUP) req	uest.			
☐ I work n	☐ I work nearby the proposed Zoning or Specific Use Permit (SUP) request.					
☑ I own pr	☑ I own property nearby the proposed Zoning or Specific Use Permit (SUP) request.					
□ I own a	☐ I own a business nearby the proposed Zoning or Specific Use Permit (SUP) request.					
□ Other:						
HOW DID YO	U HEA	R ABOUT THIS ZONING OR SPECIFIC USE PERM	IIT (SUP) REQUEST?			
☐ I receive	ed a pro	perty owner notification in the mail				
☐ I read a	☐ I read about the request on the City's website					
☑ I saw a	☑ I saw a zoning sign on the property					
☐ I read a	☐ I read about the request in the Rockwall Herald Banner					
☐ My neig	hbors to	old me about the request				
☐ Other:	□ Other:					

CASE NUMB	BER Z2024-060					
□ I am in	PLEASE PLACE A CHECK MARK ON THE APPROPRIATE LINE BELOW.  ☐ I am in favor of the request ☐ I am in opposition of the request					
NAME	Pam Curtis					
ADDRESS	2040 Broken Lance Ln, Rockwall, TX, 75032, USA					
PLEASE PRO	OVIDE ANY ADDITIONAL INFORMATION CONCERNING YOUR SUPPORT OR OPPOSITION TO THE REQUEST.					
	oper has yet to do what was requested by both council and the citizens and talk to us! Please have them communicate!! Taking a few and springing this on us over the holidays is incredibly disappointing!					
PLEASE CHI	IECK ALL THAT APPLY.					
☑ I live ne	earby the proposed Zoning or Specific Use Permit (SUP) request.					
☐ I work r	nearby the proposed Zoning or Specific Use Permit (SUP) request.					
□ I own p	property nearby the proposed Zoning or Specific Use Permit (SUP) request.					
□ I own a	☐ I own a business nearby the proposed Zoning or Specific Use Permit (SUP) request.					
□ Other:						
HOW DID YO	OU HEAR ABOUT THIS ZONING OR SPECIFIC USE PERMIT (SUP) REQUEST?					
☑ I receiv	☑ I received a property owner notification in the mail					
☐ I read a	☐ I read about the request on the City's website					
□ I saw a	☐ I saw a zoning sign on the property					
☐ I read a	☐ I read about the request in the Rockwall Herald Banner					
☐ My neig	☐ My neighbors told me about the request					
☐ Other:	□ Other:					

CASE NUMBER		Z2024-060			
		CHECK MARK ON THE APPROPRIATE LINE BELOW.  the request			
		ion of the request			
NAME	Sandra Delk				
ADDRESS	2020 I	Broken Lance Ln, Rockwall, TX, 75032, USA			
PLEASE PRO	OVIDE /	ANY ADDITIONAL INFORMATION CONCERNING YOUR SUPPORT OR OPPOSITION TO THE REQUEST.			
This plan ha	s way to	oo many homes placed on too small of lots. Too high of density and traffic will be even more out of control than it already is.			
PLEASE CHECK ALL THAT APPLY.  ☑ I live nearby the proposed Zoning or Specific Use Permit (SUP) request.  ☐ I work nearby the proposed Zoning or Specific Use Permit (SUP) request.  ☑ I own property nearby the proposed Zoning or Specific Use Permit (SUP) request.  ☐ I own a business nearby the proposed Zoning or Specific Use Permit (SUP) request.  ☐ Other:					
HOW DID YO	U HEA	R ABOUT THIS ZONING OR SPECIFIC USE PERMIT (SUP) REQUEST?			
	☐ I received a property owner notification in the mail				
☐ I read about the request on the City's website					
□ I saw a	☐ I saw a zoning sign on the property				
☐ I read a	☐ I read about the request in the Rockwall Herald Banner				
☑ My neight	☑ My neighbors told me about the request				
☐ Other:	□ Other:				

CASE NUMBER		Z2024-060					
□ I am in	PLEASE PLACE A CHECK MARK ON THE APPROPRIATE LINE BELOW.  ☐ I am in favor of the request  ☐ I am in opposition of the request						
NAME	Gregg Podleski						
ADDRESS	1950 E	Broken Lance Ln, Rockwall, TX, 75032, USA					
PLEASE PRO	OVIDE /	ANY ADDITIONAL INFORMATION CONCERNING YO	OUR SUPPORT OR OPPOSITION TO THE REQUEST.				
They are no	t listenir	ng to us in our meetings this development not improving	g our city				
PLEASE CHECK ALL THAT APPLY.  ☑ I live nearby the proposed Zoning or Specific Use Permit (SUP) request.  ☐ I work nearby the proposed Zoning or Specific Use Permit (SUP) request.  ☑ I own property nearby the proposed Zoning or Specific Use Permit (SUP) request.  ☐ I own a business nearby the proposed Zoning or Specific Use Permit (SUP) request.  ☐ Other:							
		AR ABOUT THIS ZONING OR SPECIFIC USE PERMIT	(SUP) REQUEST?				
	☐ I received a property owner notification in the mail						
	<ul> <li>☐ I read about the request on the City's website</li> <li>☐ I saw a zoning sign on the property</li> </ul>						
	✓ My neighbors told me about the request						

From:
To:
Planning

**Subject:** Z2024-060 Zoning Change

**Date:** Sunday, December 1, 2024 7:54:36 PM

Dear Mr. Miller,

This is a response to Z2024-060-Zoning change notification we received again. As a resident who is in the buffer zone, our response has NOT changed. We still disagree with changing this zone to PD.

We oppose this change for multiple reasons. We <u>do not agree in adding Retail</u> on FM549 close to the neighborhoods which will bring noise and light pollutants along with additional traffic. There is already an increase in traffic due to the multiple neighborhoods being added. The noise and light pollution will decrease our livelihood and enjoyment of being in our homes. There are literally empty retail lots at Galaxy Ranch development and new retail being added with the IKEA approval. We don't need retail lots right there.

We oppose the change to PD and adding more SMALL lots of single family/residential homes due to increase of traffic in the area. This will be increased due to Klutz farm conversion. The lot sizes are too small and so many homes are being added. We are opposed to loss of more trees, and neighborhoods with small lots/crowding. (IF they are added they should be the same size as Fontanna Ranch to help keep more green, less concrete, less crowding). We oppose more concrete being added with retail and neighborhoods as planned in the proposed change. If more larger lots were added, we would potentially change our opinion.

Thank you, Pam and Paul Pounds 3010 Fontanna Blvd, Rockwall, 75032

CAUTION: This email originated from outside of the organization. Do not click links or open attachments unless you recognize the sender and know the content is safe.

CAUTION: This email originated from outside of the organization. Do not click links or open attachments unless you recognize the sender and know the content is safe.

CASE NUMBER		Z2024-060				
□ I am in	PLEASE PLACE A CHECK MARK ON THE APPROPRIATE LINE BELOW.  I am in favor of the request  I am in opposition to the request.					
NAME	Lynn F	Parker				
ADDRESS	3015 \	Nimberley Ln, Rockwall, TX, 75032, USA				
PLEASE PR	OVIDE A	ANY ADDITIONAL INFORMATION CONCERNING YOUR SUPPORT OR OPPOSITION TO THE REQUEST.				
devalue if the approximate homes will surrounding	Just more of the same from previous application. Building this many homes in the allotted space is way too dense. The surrounding homes will devalue if this goes through. Traffic backup is bad now, imagine what it will be like if these 900 extra homes are built. It would mean an approximate 1800 more vehicles flooding the area. The roads are not able to cope with current traffic. Noise levels will increase. Densely built homes will lead to an area where no one will want to live because the current standard of the communities already in place will depreciate. The surrounding areas will suffer greatly with noise, traffic fumes, population density and a decline in living standards. I am not opposed to new homes, but this many in a small area is not in keeping with the existing areas.					
PLEASE CH	IECK AL	L THAT APPLY.				
☑ I live n	☑ I live nearby the proposed Zoning or Specific Use Permit (SUP) request.					
☐ I work	☐ I work nearby the proposed Zoning or Specific Use Permit (SUP) request.					
□ Iown	☐ I own property nearby the proposed Zoning or Specific Use Permit (SUP) request.					
□ I own a	☐ I own a business nearby the proposed Zoning or Specific Use Permit (SUP) request.					
□ Other:						
HOW DID Y	OU HEA	R ABOUT THIS ZONING OR SPECIFIC USE PERMIT (SUP) REQUEST?				
☐ I recei	ved a pro	operty owner notification in the mail				
□ I read	☐ I read about the request on the City's website					
□ I saw a	☐ I saw a zoning sign on the property					
□ I read	☐ I read about the request in the Rockwall Herald Banner					
☐ My nei	ighbors to	old me about the request				
☑ Other:	Email fro	om neighbor				

Case No. Z2024-060: Zoning Change from AG to PD

Please place a check mark on the appropriate line below:

I am in favor of the request for the reasons listed below.

I am opposed to the request for the reasons listed below.

By developing this parcel of land there will be attremendous negative impact analready heavy Congested traffic at Johnsong/205 14549. The high clensity development will also tax our already stressed water supply and put a strain on property values in already eleveloped communities by increasing property tax assessment on those who have been regalizely Name: Christine Seumanutatic

Address: 4009 Stablesten Dr., Rockwall 75032

## TO: RYAN MILLER, ROCKWALL PLANNING AND ZONING DEPARTMENT

FROM: Christine and John Rister

PROPERTY OWNED: 4815 Bear Claw Ln, Rockwall, Texas 75032

DATE: December 1, 2024

RE: Case No. Z2024-060 - Requested Zoning Change from AG to PD

We are **OPPOSED** to this zoning change for the following reasons:

- 1. The proposed density of the proposed development seeks to add hundreds of new homes in the area that is bound by FM549 and SH205. This property is locked in between an unimproved road and state highways for which Rockwall has no control. The amount of traffic already in this area is out of control. Traffic during peak times already backs up from 205/549 to Mims and beyond on days and as far as can be seen on the southern portion of 549. While the roads are planned to be widened, the planned improvements will barely be sufficient for the current usage. And this does not account for the feeder roads, such as 549, John King and Lofland Circle. This would increase the horrific traffic that already exists into and out of the area which notably is at a capacity that far exceeds the amount for which the roads were constructed. Indeed, the addition of the homes located north of FM549 and east of SH205 has already rendered the roads impassible at certain times of day. Often SH205 is backed up for well over a mile trying to navigate the FM549 and SH205 intersection. In fact, at times, the traffic on FM549 in either direction is often backed up so much that it makes it impossible to get out of our neighborhood (Oaks of Buffalo Way) and often takes 15-20 minutes to get through the FM549 and SH205 intersection. The addition of 1000s of more cars is not sustainable in the current configuration.
- 2. The schools in the area are maxed out. The middle school (Cain) that would service the students is already well beyond capacity with all classes ranging from 600-700 students per grade. The high school that would serve the area is similarly over capacity. The current freshman class alone is over 770 students. I am sure the elementary schools have similar issues. The latest bond has failed and there is no current relief for the overcrowding of our classrooms. Adding hundreds of new households will only exasperate the problem especially without the developer agreeing to provide land for a new school.
- 3. There is already a sufficient number of small lot homes in the area (see SH205/FM549 DR Horton Development). Similar to the issues that arose when prior properties in the area (i.e the Wallace Property) sought to change zoning, the planned subdivision is not consistent with the surrounding area homes and frankly is not needed and cannot be accommodated until the infrastructure is first changed.
- 4. What about expanded services such as fire and police for the new residents and houses? I am not aware of adding any new city services as part of this project.

- 5. Every year for the last several years there have been water shortages. My understanding is that water allotments are not being increased. So where exactly is the water going to be for all of these houses?
- 6. The proposed development violates the spirt of the density requirements. Larges swaths of the property are not capable of being developed. Yet, the property owner/developer seeks to circumvent the density requirements by including that undevelopable property into the calculation in order to cram more houses in a smaller area instead of conforming to the density requirements for the developable areas of the land. This should not be permitted

While I understand that development is inevitable, cramming hundreds new homes and the accompanying traffic and persons into an already over-crowded area without the proper infrastructure to get those persons in and out of the new development, without the proper resources to provide to those homes based on current allotments, and without the proper room in schools to educate those persons is contrary to the best interest of Rockwall.

Christine and John Rister

Case No. Z2024-060: Zoning Change from AG to PD				
Please place a check mark on the appropriate line below:				
☐ I am in favor of the request for the reasons listed below.				
am opposed to the request for the reasons listed below.				
1. Impact ON Property Tax and home VALUE,				
2. Ronds will NOT Support Additional TRAFFIC				
2. Ronds will NOT support Add ITIONAL TRAFFIC 3. Commercial Strip proposed will be Across From my home				
Name: EUGENE Termini				
Address: 1851 (. Fm 549 Rock Wall TX. 75-087				
Tex. Loc. Gov. Code, Sec. 211.006 (d) If a proposed change to a regulation or boundary is protested in accordance with this subsection, the proposed change must receive in				

CITY OF ROCKWALL • PLANNING AND ZONING DEPARTMENT • 385 S. GOLIAD STREET • ROCKWALL, TEXAS 75087 • P: (972) 771-7745 • E: PLANNING@ROCKWALL.COM

CASE NUMBER		Z2024-060				
PLEASE PLACE A CHECK MARK ON THE APPROPRIATE LINE BELOW.						
☑ I am in	favor of	the request				
□ I am in	oppositi	on of the request				
NAME	Peggy	Brake				
ADDRESS	1323 (	Calistoga Dr, Rockwall, TX, 75087, USA				
PLEASE PRO	OVIDE A	ANY ADDITIONAL INFORMATION CONCERNING	YOUR SUPPORT OR OPPOSITION TO THE REQUEST.			
None						
PLEASE CHI	ECK AL	L THAT APPLY.				
☑ I live ne	earby the	e proposed Zoning or Specific Use Permit (SUP) req	uest.			
☐ I work r	☐ I work nearby the proposed Zoning or Specific Use Permit (SUP) request.					
□ I own p	roperty	nearby the proposed Zoning or Specific Use Permit (	SUP) request.			
□ I own a	☐ I own a business nearby the proposed Zoning or Specific Use Permit (SUP) request.					
□ Other:						
HOW DID YO	U HEA	R ABOUT THIS ZONING OR SPECIFIC USE PERM	IIT (SUP) REQUEST?			
☐ I receiv	☐ I received a property owner notification in the mail					
☐ I read a	☐ I read about the request on the City's website					
□ I saw a	☐ I saw a zoning sign on the property					
☐ I read a	☐ I read about the request in the Rockwall Herald Banner					
☐ My neig	hbors to	old me about the request				
☑ Other:	☑ Other:					

CASE NUMBER		Z2024-060				
PLEASE PLA	PLEASE PLACE A CHECK MARK ON THE APPROPRIATE LINE BELOW.					
_		f the request				
□ I am in	oppositi	ion of the request				
		·				
NAME	Charle	es Schreiber				
ADDRESS	1140 8	Shores Blvd, Rockwall, TX, 75087, USA				
PLEASE PRO	OVIDE A	ANY ADDITIONAL INFORMATION CONCERNING Y	OUR SUPPORT OR OPPOSITION TO THE REQUEST.			
Let landown	er fully l	benifit from his land				
DI 5405 011	-01/ 41	I THAT ARRIV				
		LL THAT APPLY.				
☐ I live nearby the proposed Zoning or Specific Use Permit (SUP) request.						
☐ I work r	☐ I work nearby the proposed Zoning or Specific Use Permit (SUP) request.					
☐ I own p	roperty	nearby the proposed Zoning or Specific Use Permit (	SUP) request.			
□ I own a	☐ I own a business nearby the proposed Zoning or Specific Use Permit (SUP) request.					
☐ Other: Interested resident						
HOW DID YO	U HEA	R ABOUT THIS ZONING OR SPECIFIC USE PERM	T (SUP) REQUEST?			
☐ I received a property owner notification in the mail						
☐ I read a	☐ I read about the request on the City's website					
□ I saw a	☐ I saw a zoning sign on the property					
☐ I read a	☐ I read about the request in the Rockwall Herald Banner					
☐ My neig	☐ My neighbors told me about the request					
☑ Other: (	☑ Other: Councilman text					

CASE NUMBER		Z2024-060			
☑ I am in favor o		A CHECK MARK ON THE APPROPRIATE LINE BELOW. or of the request osition of the request			
NAME	NAME Carin Brock				
ADDF	RESS 20	4 Chatfield Dr, Rockwall, TX, 75087, USA			
PLEA	SE PROVID	DE ANY ADDITIONAL INFORMATION CONCERNING YOUR SUPPORT OR OPPOSITION TO THE REQUEST.			
men fails	As a community member who cares about the value of my property and quality development in Rockwall, I'm confused by certain council members' objection to this request in the face of TX legislative priorities that will further limit a City Council's discretionary power. If our council fails to act now and approve a high quality development that meets the guidelines that our Council set out for residential development, we may be stuck with a much lower quality/higher density development in the future. I am in favor of this high quality development.				
PLEA	SE CHECK	ALL THAT APPLY.			
	I live nearby	y the proposed Zoning or Specific Use Permit (SUP) request.			
	I work nearl	by the proposed Zoning or Specific Use Permit (SUP) request.			
	☐ I own property nearby the proposed Zoning or Specific Use Permit (SUP) request.				
	☐ I own a business nearby the proposed Zoning or Specific Use Permit (SUP) request.				
□ Other:					
HOW	DID YOU H	IEAR ABOUT THIS ZONING OR SPECIFIC USE PERMIT (SUP) REQUEST?			
	☐ I received a property owner notification in the mail				
$\checkmark$	☑ I read about the request on the City's website				
	I saw a zon	ing sign on the property			
	☐ I read about the request in the Rockwall Herald Banner				
	My neighbo	ors told me about the request			
	□ Other:				

CASE NUMBER		Z2024-060				
□ I am in f	PLEASE PLACE A CHECK MARK ON THE APPROPRIATE LINE BELOW.  □ I am in favor of the request □ I am in opposition of the request					
NAME	ME Teressa Drenth					
ADDRESS	2080 E	Broken Lance Ln, Rockwall, TX 75032				
PLEASE PRO	VIDE A	ANY ADDITIONAL INFORMATION CONCERNING	YOUR SUPPORT OR OPPOSITION TO THE REQUEST.			
			pposition to development of this scale. Infrastructure is weak for the with water supply, etc. I do not support this development.			
PLEASE CHE	CK AL	L THAT APPLY.				
☐ I live ne	arby the	e proposed Zoning or Specific Use Permit (SUP) req	uest.			
☐ I work n	☐ I work nearby the proposed Zoning or Specific Use Permit (SUP) request.					
☑ I own pr	☑ I own property nearby the proposed Zoning or Specific Use Permit (SUP) request.					
☐ I own a business nearby the proposed Zoning or Specific Use Permit (SUP) request.						
□ Other:						
HOW DID YOU HEAR ABOUT THIS ZONING OR SPECIFIC USE PERMIT (SUP) REQUEST?						
☐ I receive	☐ I received a property owner notification in the mail					
☐ I read a	☐ I read about the request on the City's website					
☑ I saw a	☑ I saw a zoning sign on the property					
☐ I read a	☐ I read about the request in the Rockwall Herald Banner					
☐ My neig	hbors to	old me about the request				
☐ Other:						

CASE NUMBER		Z2024-060		
		CHECK MARK ON THE APPROPRIATE LINE BELOW.  f the request		
☑ I am in	opposit	ion of the request		
NAME	Grego	ory Delk		
ADDRESS	2020	Broken Lance Ln, Rockwall, TX, 75032, USA		
PLEASE PRO	OVIDE A	ANY ADDITIONAL INFORMATION CONCERNING YOUR SUPPORT OR OPPOSITION TO THE REQUEST.		
This plan ha	s way to	oo many homes placed on too small of lots. Too high of density and traffic will be even more out of control than it already is.		
PLEASE CH	ECK AL	L THAT APPLY.		
☑ I live ne	☑ I live nearby the proposed Zoning or Specific Use Permit (SUP) request.			
☐ I work r	earby t	he proposed Zoning or Specific Use Permit (SUP) request.		
☑ I own p	roperty	nearby the proposed Zoning or Specific Use Permit (SUP) request.		
□ I own a	busine	ss nearby the proposed Zoning or Specific Use Permit (SUP) request.		
☐ Other:				
HOW DID YO	U HEA	R ABOUT THIS ZONING OR SPECIFIC USE PERMIT (SUP) REQUEST?		
☐ I receive	ed a pro	operty owner notification in the mail		
☐ I read a	bout the	e request on the City's website		
□ I saw a	zoning	sign on the property		
☐ I read a	bout the	e request in the Rockwall Herald Banner		
☑ My neight	hbors t	old me about the request		
☐ Other:				

CASE NUMBER		Z2024-060
□ I am in	favor of	CHECK MARK ON THE APPROPRIATE LINE BELOW.  f the request
☑ I am in	oppositi	ion of the request
NAME	Jill Ch	isholm
ADDRESS	3011 F	Fontanna Blvd, Rockwall, TX, 75032, USA
PLEASE PRO	OVIDE A	ANY ADDITIONAL INFORMATION CONCERNING YOUR SUPPORT OR OPPOSITION TO THE REQUEST.
We do not h	ave the	infrastructure. Building way too fast without taking time to examine consequences
PLEASE CHI	ECK AL	L THAT APPLY.
☑ I live ne	earby the	e proposed Zoning or Specific Use Permit (SUP) request.
☐ I work r	nearby t	he proposed Zoning or Specific Use Permit (SUP) request.
□ I own p	roperty	nearby the proposed Zoning or Specific Use Permit (SUP) request.
□ I own a	busines	ss nearby the proposed Zoning or Specific Use Permit (SUP) request.
☐ Other:		
HOW DID YO	U HEA	R ABOUT THIS ZONING OR SPECIFIC USE PERMIT (SUP) REQUEST?
☐ I receiv	ed a pro	operty owner notification in the mail
☐ I read a	bout the	e request on the City's website
□ I saw a	zoning	sign on the property
☐ I read a	bout the	e request in the Rockwall Herald Banner
☑ My neight	hbors to	old me about the request
☐ Other:		

CASE NUMB	ER	Z2024-060	
PLEASE PLACE A CHECK MARK ON THE APPROPRIATE LINE BELOW.  □ I am in favor of the request			
☑ I am in	oppositi	on of the request	
NAME	Jose A	ı. Vargas	
ADDRESS	3124 (	Coolwood Ln, Rockwall, TX, 75032, USA	
PLEASE PRO	OVIDE A	ANY ADDITIONAL INFORMATION CONCERNING	YOUR SUPPORT OR OPPOSITION TO THE REQUEST.
Mire traffic a	nd inse	curity issues	
PLEASE CHE	ECK AL	L THAT APPLY.	
✓ I live ne	earby the	e proposed Zoning or Specific Use Permit (SUP) req	uest.
☐ I work r	nearby th	ne proposed Zoning or Specific Use Permit (SUP) re	quest.
☑ I own p	roperty i	nearby the proposed Zoning or Specific Use Permit (	SUP) request.
□ I own a	busines	s nearby the proposed Zoning or Specific Use Perm	it (SUP) request.
☐ Other:			
HOW DID YO	U HEA	R ABOUT THIS ZONING OR SPECIFIC USE PERM	IIT (SUP) REQUEST?
✓ I receive	ed a pro	perty owner notification in the mail	
☐ I read a	bout the	e request on the City's website	
□ I saw a	zoning	sign on the property	
☐ I read a	bout the	e request in the Rockwall Herald Banner	
☐ My neig	hbors to	old me about the request	
☐ Other:			

CASE NUMBER		Z2024-060		
PLEASE PLACE A CHECK MARK ON THE APPROPRIATE LINE BELOW.		DW.		
□ I am in	favor of	the request		
☑ I am in	oppositi	ion of the request		
NAME	Murtaz	za Shah		
ADDRESS	4755 E	Bear Claw Ln, Rockwall, TX, 75032, USA		
PLEASE PRO	OVIDE A	ANY ADDITIONAL INFORMATION CONCERNING	YOUR SUPPORT OR OPPOSITION TO THE REQUEST.	
I oppose this	s develo	opment because it'll cause further congestion on hw2	05. They need to expand it to accommodate for more traffic in this area.	
PLEASE CHI	ECK AL	L THAT APPLY.		
☐ I live ne	☐ I live nearby the proposed Zoning or Specific Use Permit (SUP) request.			
□ I work r	nearby t	he proposed Zoning or Specific Use Permit (SUP) rea	quest.	
☑ I own p	roperty	nearby the proposed Zoning or Specific Use Permit (	SUP) request.	
□ I own a	busines	ss nearby the proposed Zoning or Specific Use Perm	it (SUP) request.	
☐ Other:				
HOW DID YO	OU HEA	R ABOUT THIS ZONING OR SPECIFIC USE PERM	IIT (SUP) REQUEST?	
☐ I receiv	ed a pro	operty owner notification in the mail		
☐ I read a	bout the	e request on the City's website		
□ I saw a	zoning	sign on the property		
☐ I read a	bout the	e request in the Rockwall Herald Banner		
☑ My neight	ghbors to	old me about the request		
☐ Other:	□ Other:			

CASE NUMB	ER	Z2024-060	
DI EASE DI A	CE A C	CHECK MARK ON THE APPROPRIATE LINE BELOV	AI
		the request	v.
		·	
⊠ i am in o	oppositio	ion of the request	
NAME	Christo	opher Curtis	
ADDRESS	4735 E	Bear Claw Lane Rockwall Texas 75032	
PLEASE PRO	VIDE A	ANY ADDITIONAL INFORMATION CONCERNING Y	OUR SUPPORT OR OPPOSITION TO THE REQUEST.
this projected council meet odd to me. I touch base v	d develoring. Doe have at with the	opment and discuss. There has been ZERO effort to takes that clearly mean he is not wanting to discuss this, ttended every meeting and the majority of comments from the comme	residents to have this developer come back to the residents around alk to us. (As of November 21) No one has heard a peep since the last but only try to rush this during the holiday season? This just seems om the community and some council members have been please appointed in the developer. I really had high hopes for this project. I
Please consi	ider mov	ving to Jan.	
		b hear how the city plans to react to the 3 failed RISD s at the moment). I'd love some feedback on that!	chool bonds this past November. Obviously, this development isn't on
Thank you!			
PLEASE CHE	CK AL	L THAT APPLY.	
☑ I live ne	arby the	e proposed Zoning or Specific Use Permit (SUP) reque	est.
☐ I work n	earby th	he proposed Zoning or Specific Use Permit (SUP) requ	uest.
☐ I own pr	operty r	nearby the proposed Zoning or Specific Use Permit (S	UP) request.
□ I own a	busines	ss nearby the proposed Zoning or Specific Use Permit	(SUP) request.
☐ Other:			
HOW DID YO	U HEAI	R ABOUT THIS ZONING OR SPECIFIC USE PERMI	Γ (SUP) REQUEST?
		operty owner notification in the mail	
☐ I read a	bout the	e request on the City's website	
		sign on the property	
		e request in the Rockwall Herald Banner	
		old me about the request	
		veloper sent me an email.	

CASE NUMBER		Z2024-060
		CHECK MARK ON THE APPROPRIATE LINE BELOW.  f the request
☑ I am in	oppositi	ion of the request
NAME	Molli (	Curtis
ADDRESS	4735 I	Bear Claw Ln, Rockwall, TX, 75032, USA
PLEASE PRO	OVIDE A	ANY ADDITIONAL INFORMATION CONCERNING YOUR SUPPORT OR OPPOSITION TO THE REQUEST.
Rockwall inf	rastruct	ure - including schools and roads - cannot afford to take on an additional 900 homes at this time.
		L THAT APPLY.
	•	e proposed Zoning or Specific Use Permit (SUP) request.
	•	the proposed Zoning or Specific Use Permit (SUP) request.  nearby the proposed Zoning or Specific Use Permit (SUP) request.
•		ss nearby the proposed Zoning or Specific Use Permit (SUP) request.
☐ Other:	DUSITIES	as nearby the proposed Zonning of Specific Ose Fermit (SOF) request.
HOW DID YO	U HEA	R ABOUT THIS ZONING OR SPECIFIC USE PERMIT (SUP) REQUEST?
☐ I receiv	ed a pro	operty owner notification in the mail
☐ I read a	bout the	e request on the City's website
□ I saw a	zoning	sign on the property
☐ I read a	bout the	e request in the Rockwall Herald Banner
☑ My neight	hbors t	old me about the request
☐ Other:		

CASE NUMBER		Z2024-060	
_	PLEASE PLACE A CHECK MARK ON THE APPROPRIATE LINE BELOW.  □ I am in favor of the request		OW.
☑ I am in o	oppositi	on of the request	
NAME	HOWA	ARD DRENTH	
ADDRESS	2080 E	Broken Lance Ln, Rockwall, TX, 75032, USA	
PLEASE PRO	VIDE A	ANY ADDITIONAL INFORMATION CONCERNING	YOUR SUPPORT OR OPPOSITION TO THE REQUEST.
			pposition to development of this scale. Infrastructure is weak for the g with water supply, etc. I do not support this development.
PLEASE CHE	CK AL	L THAT APPLY.	
☐ I live ne	arby the	e proposed Zoning or Specific Use Permit (SUP) req	uest.
☐ I work n	☐ I work nearby the proposed Zoning or Specific Use Permit (SUP) request.		
☑ I own pr	☑ I own property nearby the proposed Zoning or Specific Use Permit (SUP) request.		
□ I own a	busines	ss nearby the proposed Zoning or Specific Use Perm	it (SUP) request.
☐ Other:			
HOW DID YO	U HEA	R ABOUT THIS ZONING OR SPECIFIC USE PERM	IIT (SUP) REQUEST?
☐ I receive	ed a pro	perty owner notification in the mail	
☐ I read a	bout the	e request on the City's website	
☑ I saw a	zoning	sign on the property	
☐ I read a	bout the	e request in the Rockwall Herald Banner	
☐ My neig	hbors to	old me about the request	
☐ Other:			

CASE NUMB	BER Z2024-060
□ I am in	ACE A CHECK MARK ON THE APPROPRIATE LINE BELOW.  I favor of the request  opposition of the request
NAME	Pam Curtis
ADDRESS	2040 Broken Lance Ln, Rockwall, TX, 75032, USA
PLEASE PRO	OVIDE ANY ADDITIONAL INFORMATION CONCERNING YOUR SUPPORT OR OPPOSITION TO THE REQUEST.
	oper has yet to do what was requested by both council and the citizens and talk to us! Please have them communicate!! Taking a few and springing this on us over the holidays is incredibly disappointing!
PLEASE CHI	IECK ALL THAT APPLY.
☑ I live ne	earby the proposed Zoning or Specific Use Permit (SUP) request.
☐ I work r	nearby the proposed Zoning or Specific Use Permit (SUP) request.
□ I own p	property nearby the proposed Zoning or Specific Use Permit (SUP) request.
□ I own a	a business nearby the proposed Zoning or Specific Use Permit (SUP) request.
☐ Other:	
HOW DID YO	OU HEAR ABOUT THIS ZONING OR SPECIFIC USE PERMIT (SUP) REQUEST?
☑ I receiv	ved a property owner notification in the mail
☐ I read a	about the request on the City's website
□ I saw a	a zoning sign on the property
☐ I read a	about the request in the Rockwall Herald Banner
☐ My neig	ighbors told me about the request
☐ Other:	

CASE NU	IMBER	Z2024-060
□lam	n in favor of	CHECK MARK ON THE APPROPRIATE LINE BELOW.  i the request  ion of the request
NAME	Sandra	a Delk
ADDRESS	<b>S</b> 2020 E	Broken Lance Ln, Rockwall, TX, 75032, USA
PLEASE I	PROVIDE A	ANY ADDITIONAL INFORMATION CONCERNING YOUR SUPPORT OR OPPOSITION TO THE REQUEST.
This plan	n has way to	oo many homes placed on too small of lots. Too high of density and traffic will be even more out of control than it already is.
☐ I live ☐ I wo ☐ I ow ☐ I ow ☐ Othe	e nearby the ork nearby the on property of on a busines er:	L THAT APPLY.  e proposed Zoning or Specific Use Permit (SUP) request.  he proposed Zoning or Specific Use Permit (SUP) request.  nearby the proposed Zoning or Specific Use Permit (SUP) request.  ss nearby the proposed Zoning or Specific Use Permit (SUP) request.
		R ABOUT THIS ZONING OR SPECIFIC USE PERMIT (SUP) REQUEST?
	•	operty owner notification in the mail
		e request on the City's website sign on the property
	•	e request in the Rockwall Herald Banner
		old me about the request
□ Othe	•	o.m

CASE NUMBER		Z2024-060	
□ I am in	favor of	CHECK MARK ON THE APPROPRIATE LINE BELOW  f the request  ion of the request	V.
NAME	Gregg	g Podleski	
ADDRESS	1950 E	Broken Lance Ln, Rockwall, TX, 75032, USA	
PLEASE PRO	OVIDE /	ANY ADDITIONAL INFORMATION CONCERNING YO	OUR SUPPORT OR OPPOSITION TO THE REQUEST.
They are no	t listenir	ng to us in our meetings this development not improving	g our city
☑ I live ne □ I work r ☑ I own p	earby the nearby the roperty	LL THAT APPLY.  The proposed Zoning or Specific Use Permit (SUP) reques the proposed Zoning or Specific Use Permit (SUP) reques the proposed Zoning or Specific Use Permit (SUP) reques the proposed Zoning or Specific Use Permit (SUP) requested the proposed Zoning Or Specific U	uest. UP) request.
		AR ABOUT THIS ZONING OR SPECIFIC USE PERMIT	(SUP) REQUEST?
		operty owner notification in the mail	
		e request on the City's website sign on the property	
	•	e request in the Rockwall Herald Banner	
		told me about the request	

From:
To: Planning

**Subject:** Z2024-060 Zoning Change

**Date:** Sunday, December 1, 2024 7:54:36 PM

Dear Mr. Miller,

This is a response to Z2024-060-Zoning change notification we received again. As a resident who is in the buffer zone, our response has NOT changed. We still disagree with changing this zone to PD.

We oppose this change for multiple reasons. We <u>do not agree in adding Retail</u> on FM549 close to the neighborhoods which will bring noise and light pollutants along with additional traffic. There is already an increase in traffic due to the multiple neighborhoods being added. The noise and light pollution will decrease our livelihood and enjoyment of being in our homes. There are literally empty retail lots at Galaxy Ranch development and new retail being added with the IKEA approval. We don't need retail lots right there.

We oppose the change to PD and adding more SMALL lots of single family/residential homes due to increase of traffic in the area. This will be increased due to Klutz farm conversion. The lot sizes are too small and so many homes are being added. We are opposed to loss of more trees, and neighborhoods with small lots/crowding. (IF they are added they should be the same size as Fontanna Ranch to help keep more green, less concrete, less crowding). We oppose more concrete being added with retail and neighborhoods as planned in the proposed change. If more larger lots were added, we would potentially change our opinion.

Thank you, Pam and Paul Pounds 3010 Fontanna Blvd, Rockwall, 75032

CAUTION: This email originated from outside of the organization. Do not click links or open attachments unless you recognize the sender and know the content is safe.

CAUTION: This email originated from outside of the organization. Do not click links or open attachments unless you recognize the sender and know the content is safe.

CASE NUMBER		Z2024-060
□ I am in	favor of	CHECK MARK ON THE APPROPRIATE LINE BELOW.  i the request ion to the request.
NAME	Lynn F	Parker
ADDRESS	3015 \	Wimberley Ln, Rockwall, TX, 75032, USA
PLEASE PR	OVIDE A	ANY ADDITIONAL INFORMATION CONCERNING YOUR SUPPORT OR OPPOSITION TO THE REQUEST.
devalue if the approximate homes will I surrounding	nis goes e 1800 m lead to a g areas w	me from previous application. Building this many homes in the allotted space is way too dense. The surrounding homes will through. Traffic backup is bad now, imagine what it will be like if these 900 extra homes are built. It would mean an nore vehicles flooding the area. The roads are not able to cope with current traffic. Noise levels will increase. Densely built in area where no one will want to live because the current standard of the communities already in place will depreciate. The will suffer greatly with noise, traffic fumes, population density and a decline in living standards. I am not opposed to new may in a small area is not in keeping with the existing areas.
PLEASE CH	IECK AL	L THAT APPLY.
☑ I live n	earby the	e proposed Zoning or Specific Use Permit (SUP) request.
□ I work	nearby tl	he proposed Zoning or Specific Use Permit (SUP) request.
□ I own p	oroperty	nearby the proposed Zoning or Specific Use Permit (SUP) request.
□ I own a	a busines	ss nearby the proposed Zoning or Specific Use Permit (SUP) request.
☐ Other:		
HOW DID YO	OU HEA	R ABOUT THIS ZONING OR SPECIFIC USE PERMIT (SUP) REQUEST?
☐ I receiv	ved a pro	pperty owner notification in the mail
☐ I read a	about the	e request on the City's website
□ I saw a	zoning	sign on the property
☐ I read a	about the	e request in the Rockwall Herald Banner
☐ My nei	ghbors to	old me about the request
☑ Other:	Email fro	om neighbor

Case No. Z2024-060: Zoning Change from AG to PD

Please place a check mark on the appropriate line below:

i am in favor of the request for the reasons listed below.

I am opposed to the request for the reasons listed below.

By developing this parcel of land there will be attremendous negative impact on already heavy Congested traffic at Johniany/2005 14549. The high clensity development will also tax our already stressed water supply and put a strain on property values in already eleveloped communities by increasing property tax assessment on those who have been regardly Name: Christine Sevenanutation.

Address: 4009 Stableton Dr., Rockwall 75032

## TO: RYAN MILLER, ROCKWALL PLANNING AND ZONING DEPARTMENT

FROM: Christine and John Rister

PROPERTY OWNED: 4815 Bear Claw Ln, Rockwall, Texas 75032

DATE: December 1, 2024

RE: Case No. Z2024-060 - Requested Zoning Change from AG to PD

We are **OPPOSED** to this zoning change for the following reasons:

- 1. The proposed density of the proposed development seeks to add hundreds of new homes in the area that is bound by FM549 and SH205. This property is locked in between an unimproved road and state highways for which Rockwall has no control. The amount of traffic already in this area is out of control. Traffic during peak times already backs up from 205/549 to Mims and beyond on days and as far as can be seen on the southern portion of 549. While the roads are planned to be widened, the planned improvements will barely be sufficient for the current usage. And this does not account for the feeder roads, such as 549, John King and Lofland Circle. This would increase the horrific traffic that already exists into and out of the area which notably is at a capacity that far exceeds the amount for which the roads were constructed. Indeed, the addition of the homes located north of FM549 and east of SH205 has already rendered the roads impassible at certain times of day. Often SH205 is backed up for well over a mile trying to navigate the FM549 and SH205 intersection. In fact, at times, the traffic on FM549 in either direction is often backed up so much that it makes it impossible to get out of our neighborhood (Oaks of Buffalo Way) and often takes 15-20 minutes to get through the FM549 and SH205 intersection. The addition of 1000s of more cars is not sustainable in the current configuration.
- 2. The schools in the area are maxed out. The middle school (Cain) that would service the students is already well beyond capacity with all classes ranging from 600-700 students per grade. The high school that would serve the area is similarly over capacity. The current freshman class alone is over 770 students. I am sure the elementary schools have similar issues. The latest bond has failed and there is no current relief for the overcrowding of our classrooms. Adding hundreds of new households will only exasperate the problem especially without the developer agreeing to provide land for a new school.
- 3. There is already a sufficient number of small lot homes in the area (see SH205/FM549 DR Horton Development). Similar to the issues that arose when prior properties in the area (i.e the Wallace Property) sought to change zoning, the planned subdivision is not consistent with the surrounding area homes and frankly is not needed and cannot be accommodated until the infrastructure is first changed.
- 4. What about expanded services such as fire and police for the new residents and houses? I am not aware of adding any new city services as part of this project.

- 5. Every year for the last several years there have been water shortages. My understanding is that water allotments are not being increased. So where exactly is the water going to be for all of these houses?
- 6. The proposed development violates the spirt of the density requirements. Larges swaths of the property are not capable of being developed. Yet, the property owner/developer seeks to circumvent the density requirements by including that undevelopable property into the calculation in order to cram more houses in a smaller area instead of conforming to the density requirements for the developable areas of the land. This should not be permitted

While I understand that development is inevitable, cramming hundreds new homes and the accompanying traffic and persons into an already over-crowded area without the proper infrastructure to get those persons in and out of the new development, without the proper resources to provide to those homes based on current allotments, and without the proper room in schools to educate those persons is contrary to the best interest of Rockwall.

Christine and John Rister

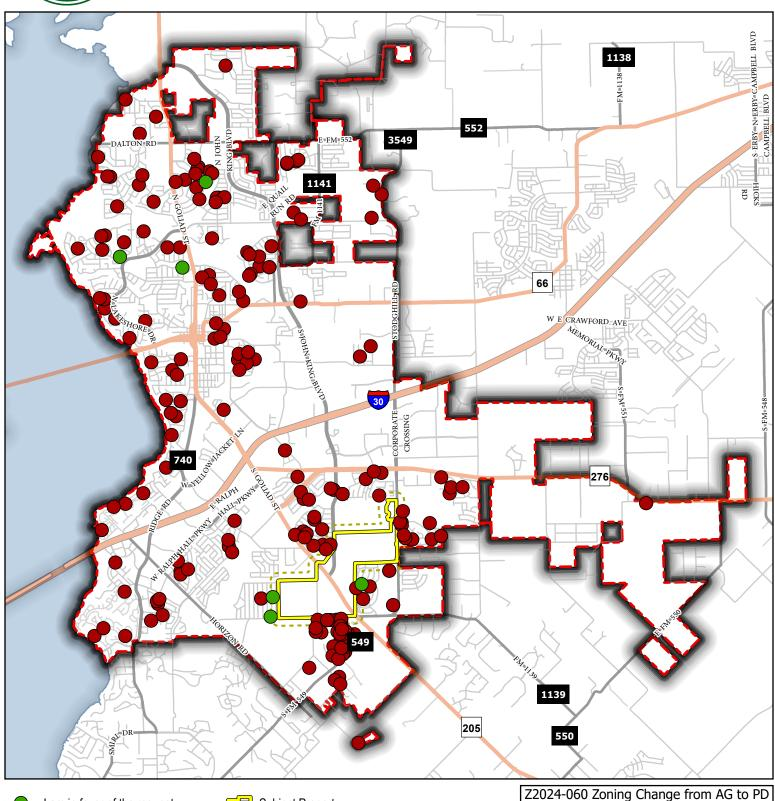
Case No. Z2024-060: Zoning Change from AG to PD
Please place a check mark on the appropriate line below:
☐ I am in favor of the request for the reasons listed below.
am opposed to the request for the reasons listed below.
1. Impact ON Property Tax and home VALUE,
2. Ronds will NOT Support Additional TRAFFIC
2. Ronds will NOT support Add ITIONAL TRAFFIC 3. Commercial Strip proposed will be Across From my home
Name: EUGENE Termini
Address: 1851 (. Fm 549 Rock Wall TX. 75-087
Tex. Loc. Gov. Code, Sec. 211.006 (d) If a proposed change to a regulation or boundary is protested in accordance with this subsection, the proposed change must receive in

CITY OF ROCKWALL • PLANNING AND ZONING DEPARTMENT • 385 S. GOLIAD STREET • ROCKWALL, TEXAS 75087 • P: (972) 771-7745 • E: PLANNING@ROCKWALL.COM



The City of Rockwall GIS maps are continually under development and therefore subject to change without notice. While we endeavor to provide timely and accurate information, we make no guarantees. The City of Rockwall makes no warranty, express or implied, including warranties of merchantability and fitness for a particular purpose. Use of the information is the sole responsibility of the user.





Date Saved: 12/13/2024

I am in favor of the request

I am in opposition of the request

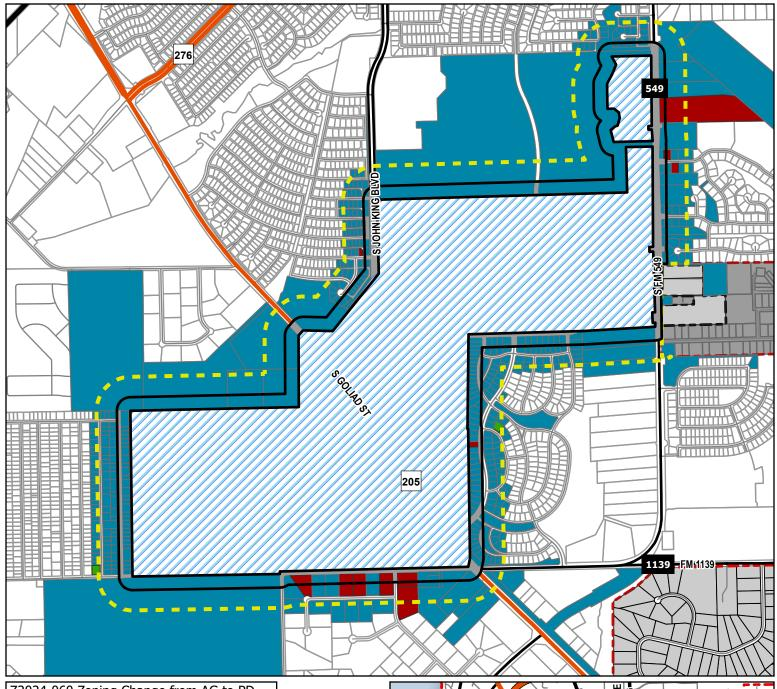
For Questions on this Case Call (972) 771-7745

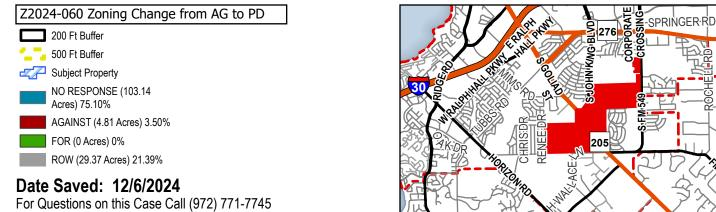
Subject Property
500 Ft Buffer



The City of Rockwall GIS maps are continually under development and therefore subject to change without notice. While we endeavor to provide timely and accurate information, we make no guarantees. The City of Rockwall makes no warranty, express or implied, including warranties of merchantability and fitness for a particular purpose. Use of the information is the sole responsibility of the user.









767 Justin Rd Rockwall, TX 75087

September 13, 2024

Mr. Ryan Miller Director of Planning and Zoning City of Rockwall 385 S Goliad Street Rockwall, TX 75087

RE: Zoning Application, Lofland Tract,

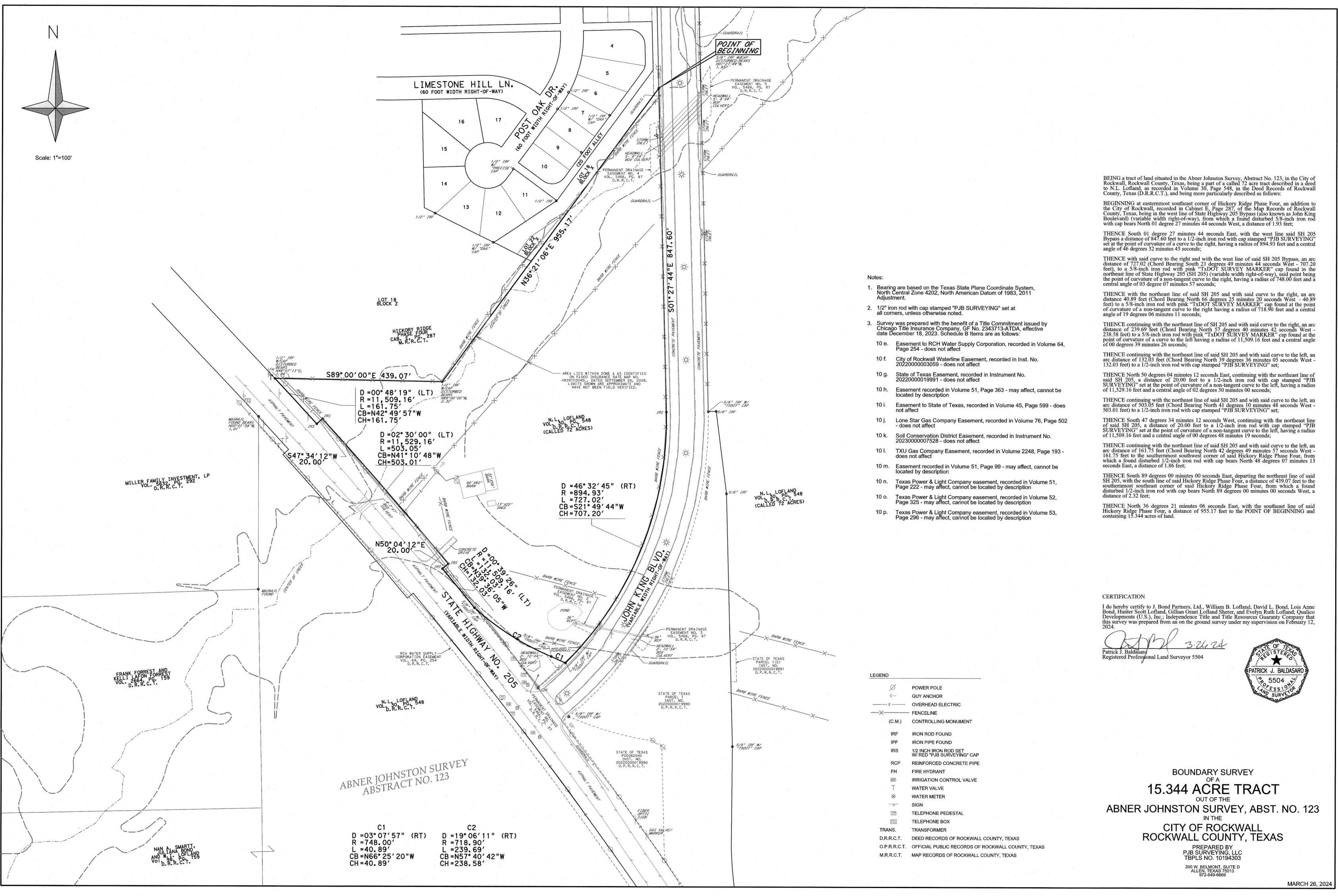
Dear Mr. Miller,

Michael Joyce Properties is submitting the attached Zoning Application, Concept Plan and Design Standards for consideration for a change in Zoning for the tracts as shown in the Concept Plan and Survey. We would like to request a change in Zoning from Agricultural District to a Planned Development District with the attached design standards.

We thank you for your consideration and look forward to working with the City of Rockwall, the Planning and Zoning Commission and the City Council on the approval of this request.

Sincerely,

Ryan Joyce President, Michael Joyce Properties



BEING a tract of land situated in the Abner Johnston Survey, Abstract No. 123, in the City of Rockwall, Rockwall County, Texas, being a part of a called 72 acre tract described in a deed to N.L. Lofland, as recorded in Volume 30, Page 548, in the Deed Records of Rockwall County, Texas (D.R.R.C.T.), and being more particularly described as follows:

BEGINNING at easternmost southeast corner of Hickory Ridge Phase Four, an addition to the City of Rockwall, recorded in Cabinet E, Page 287, of the Map Records of Rockwall County, Texas, being in the west line of State Highway 205 Bypass (also known as John King Boulevard) (variable width right-ofway), from which a found disturbed 5/8-inch iron rod with cap bears North 01 degree 27 minutes 44 seconds West, a distance of 1.93 feet;

THENCE South 01 degree 27 minutes 44 seconds East, with the west line said SH 205 Bypass a distance of 847.60 feet to a 1/2-inch iron rod with cap stamped "PJB SURVEYING" set at the point of curvature of a curve to the right, having a radius of 894.93 feet and a central angle of 46 degrees 32 minutes 45 seconds;

THENCE with said curve to the right and with the west line of said SH 205 Bypass, an arc distance of 727.02 (Chord Bearing South 21 degrees 49 minutes 44 seconds West - 707.20 feet), to a 5/8-inch iron rod with pink "TxDOT SURVEY MARKER" cap found in the northeast line of State Highway 205 (SH 205) (variable width right-of-way), said point being the point of curvature of a non-tangent curve to the right, having a radius of 748.00 feet and a central angle of 03 degree 07 minutes 57 seconds;

THENCE with the northeast line of said SH 205 and with said curve to the right, an arc distance 40.89 feet (Chord Bearing North 66 degrees 25 minutes 20 seconds West - 40.89 feet) to a 5/8-inch iron rod with pink "TxDOT SURVEY MARKER" cap found at the point of curvature of a non-tangent curve to the right having a radius of 718.90 feet and a central angle of 19 degrees 06 minutes 11 seconds;

THENCE continuing with the northeast line of SH 205 and with said curve to the right, an arc distance of 239.69 feet (Chord Bearing North 57 degrees 40 minutes 42 seconds West - 238.58 feet) to a 5/8-inch iron rod with pink "TxDOT SURVEY MARKER" cap found at the point of curvature of a curve to the left having a radius of 11,509.16 feet and a central angle of 00 degrees 39 minutes 26 seconds;

THENCE continuing with the northeast line of said SH 205 and with said curve to the left, an arc distance of 132.03 feet (Chord Bearing North 39 degrees 36 minutes 05 seconds West - 132.03 feet) to a 1/2-inch iron rod with cap stamped "PJB SURVEYING" set;

THENCE North 50 degrees 04 minutes 12 seconds East, continuing with the northeast line of said SH 205, a distance of 20.00 feet to a 1/2-inch iron rod with cap stamped "PJB SURVEYING" set at the point of curvature of a non-tangent curve to the left, having a radius of 11,529.16 feet and a central angle of 02 degrees 30 minutes 00 seconds;

THENCE continuing with the northeast line of said SH 205 and with said curve to the left, an arc distance of 503.05 feet (Chord Bearing North 41 degrees 10 minutes 48 seconds West - 503.01 feet) to a 1/2-inch iron rod with cap stamped "PJB SURVEYING" set;

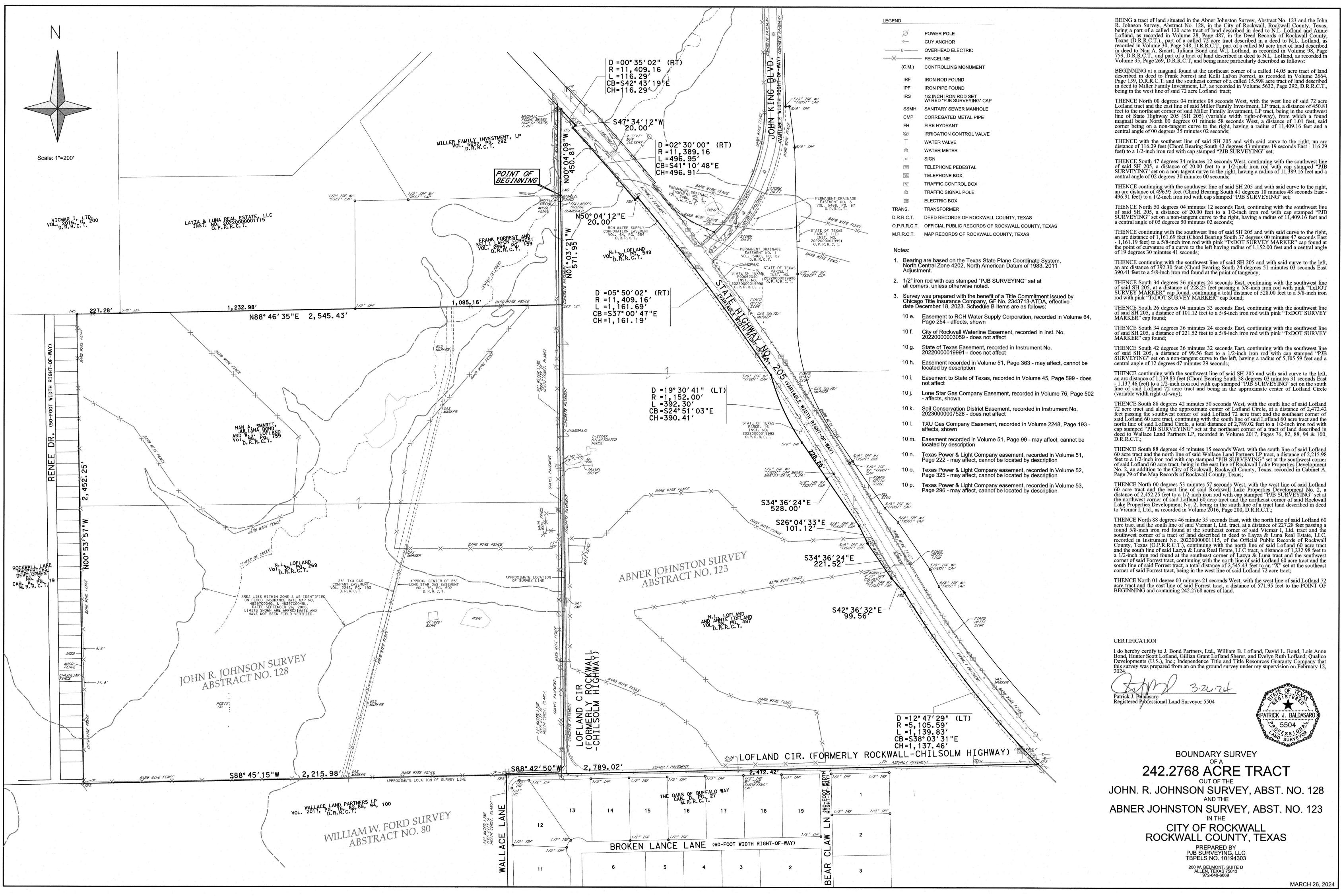
THENCE South 47 degrees 34 minutes 12 seconds West, continuing with the northeast line of said SH 205, a distance of 20.00 feet to a 1/2-inch iron rod with cap stamped "PJB SURVEYING" set at the point

of curvature of a non-tangent curve to the left, having a radius of 11,509.16 feet and a central angle of 00 degrees 48 minutes 19 seconds;

THENCE continuing with the northeast line of said SH 205 and with said curve to the left, an arc distance of 161.75 feet (Chord Bearing North 42 degrees 49 minutes 57 seconds West - 161.75 feet to the southernmost southwest corner of said Hickory Ridge Phase Four, from which a found disturbed 1/2-inch iron rod with cap bears North 48 degrees 07 minutes 13 seconds East, a distance of 1.86 feet;

THENCE South 89 degrees 00 minutes 00 seconds East, departing the northeast line of said SH 205, with the south line of said Hickory Ridge Phase Four, a distance of 439.07 feet to the southernmost southeast corner of said Hickory Ridge Phase Four, from which a found disturbed 1/2-inch iron rod with cap bears North 89 degrees 00 minutes 00 seconds West, a distance of 2.32 feet;

THENCE North 36 degrees 21 minutes 06 seconds East, with the southeast line of said Hickory Ridge Phase Four, a distance of 955.17 feet to the POINT OF BEGINNING and containing 15.344 acres of land.



BEING a tract of land situated in the Abner Johnston Survey, Abstract No. 123 and the John R. Johnson Survey, Abstract No. 128, in the City of Rockwall, Rockwall County, Texas, being a part of a called 120 acre tract of land described in deed to N.L. Lofland and Annie Lofland, as recorded in Volume 28, Page 487, in the Deed Records of Rockwall County, Texas (D.R.R.C.T.)., part of a called 72 acre tract described in a deed to N.L. Lofland, as recorded in Volume 30, Page 548, D.R.R.C.T., part of a called 60 acre tract of land described in deed to Nan A. Smartt, Juliana Bond and W.I. Lofland, as recorded in Volume 98, Page 759, D.R.R.C.T., and part of a tract of land described in deed to N.L. Lofland, as recorded in Volume 35, Page 269, D.R.R.C.T, and being more particularly described as follows:

BEGINNING at a magnail found at the northeast corner of a called 14.05 acre tract of land described in deed to Frank Forrest and Kelli LaFon Forrest, as recorded in Volume 2664, Page 159, D.R.R.C.T. and the southeast corner of a called 15.598 acre tract of land described in deed to Miller Family Investment, LP, as recorded in Volume 5632, Page 292, D.R.R.C.T., being in the west line of said 72 acre Lofland tract;

THENCE North 00 degrees 04 minutes 08 seconds West, with the west line of said 72 acre Lofland tract and the east line of said Miller Family Investment, LP tract, a distance of 450.81 feet to the northeast corner of said Miller Family Investment, LP tract, being in the southwest line of State Highway 205 (SH 205) (variable width right-of-way), from which a found magnail bears North 00 degrees 01 minute 58 seconds West, a distance of 1.01 feet, said corner being on a non-tangent curve to the right, having a radius of 11,409.16 feet and a central angle of 00 degrees 35 minutes 02 seconds;

THENCE with the southeast line of said SH 205 and with said curve to the right, an arc distance of 116.29 feet (Chord Bearing South 42 degrees 43 minutes 19 seconds East - 116.29 feet) to a 1/2-inch iron rod with cap stamped "PJB SURVEYING" set;

THENCE South 47 degrees 34 minutes 12 seconds West, continuing with the southwest line of said SH 205, a distance of 20.00 feet to a 1/2-inch iron rod with cap stamped "PJB SURVEYING" set on a non-tangent curve to the right, having a radius of 11,389.16 feet and a central angle of 02 degrees 30 minutes 00 seconds;

THENCE continuing with the southwest line of said SH 205 and with said curve to the right, an arc distance of 496.95 feet (Chord Bearing South 41 degrees 10 minutes 48 seconds East - 496.91 feet) to a 1/2-inch iron rod with cap stamped "PJB SURVEYING" set;

THENCE North 50 degrees 04 minutes 12 seconds East, continuing with the southwest line of said SH 205, a distance of 20.00 feet to a 1/2-inch iron rod with cap stamped "PJB SURVEYING" set on a nontangent curve to the right, having a radius of 11,409.16 feet and a central angle of 05 degrees 50 minutes 02 seconds;

THENCE continuing with the southwest line of said SH 205 and with said curve to the right, an arc distance of 1,161.69 feet (Chord Bearing South 37 degrees 00 minutes 47 seconds East - 1,161.19 feet) to a 5/8-inch iron rod with pink "TxDOT SURVEY MARKER" cap found at the point of curvature of a curve to the left having radius of 1,152.00 feet and a central angle of 19 degrees 30 minutes 41 seconds;

THENCE continuing with the southwest line of said SH 205 and with said curve to the left, an arc distance of 392.30 feet (Chord Bearing South 24 degrees 51 minutes 03 seconds East - 390.41 feet to a 5/8-inch iron rod found at the point of tangency;

THENCE South 34 degrees 36 minutes 24 seconds East, continuing with the southwest line of said SH 205, at a distance of 228.25 feet passing a 5/8-inch iron rod with pink "TxDOT SURVEY MARKER" cap found, continuing a total distance of 528.00 feet to a 5/8-inch iron rod with pink "TxDOT SURVEY MARKER" cap found;

THENCE South 26 degrees 04 minutes 33 seconds East, continuing with the southwest line of said SH 205, a distance of 101.12 feet to a 5/8-inch iron rod with pink "TxDOT SURVEY MARKER" cap found;

THENCE South 34 degrees 36 minutes 24 seconds East, continuing with the southwest line of said SH 205, a distance of 221.52 feet to a 5/8-inch iron rod with pink "TxDOT SURVEY MARKER" cap found;

THENCE South 42 degrees 36 minutes 32 seconds East, continuing with the southwest line of said SH 205, a distance of 99.56 feet to a 1/2-inch iron rod with cap stamped "PJB SURVEYING" set on a non-tangent curve to the left, having a radius of 5,105.59 feet and a central angle of 12 degrees 47 minutes 29 seconds;

THENCE continuing with the southwest line of said SH 205 and with said curve to the left, an arc distance of 1,139.83 feet (Chord Bearing South 38 degrees 03 minutes 31 seconds East - 1,137.46 feet) to a 1/2-inch iron rod with cap stamped "PJB SURVEYING" set on the south line of said Lofland 72 acre tract and being in the approximate center of Lofland Circle (variable width right-of-way);

THENCE South 88 degrees 42 minutes 50 seconds West, with the south line of said Lofland 72 acre tract and along the approximate center of Lofland Circle, at a distance of 2,472.42 feet passing the southwest corner of said Lofland 72 acre tract and the southeast corner of said Lofland 60 acre tract, continuing with the south line of said Lofland 60 acre tract and the north line of said Lofland Circle, a total distance of 2,789.02 feet to a 1/2-inch iron rod with cap stamped "PJB SURVEYING" set at the northeast corner of a tract of land described in deed to Wallace Land Partners LP, recorded in Volume 2017, Pages 76, 82, 88, 94 & 100, D.R.R.C.T.;

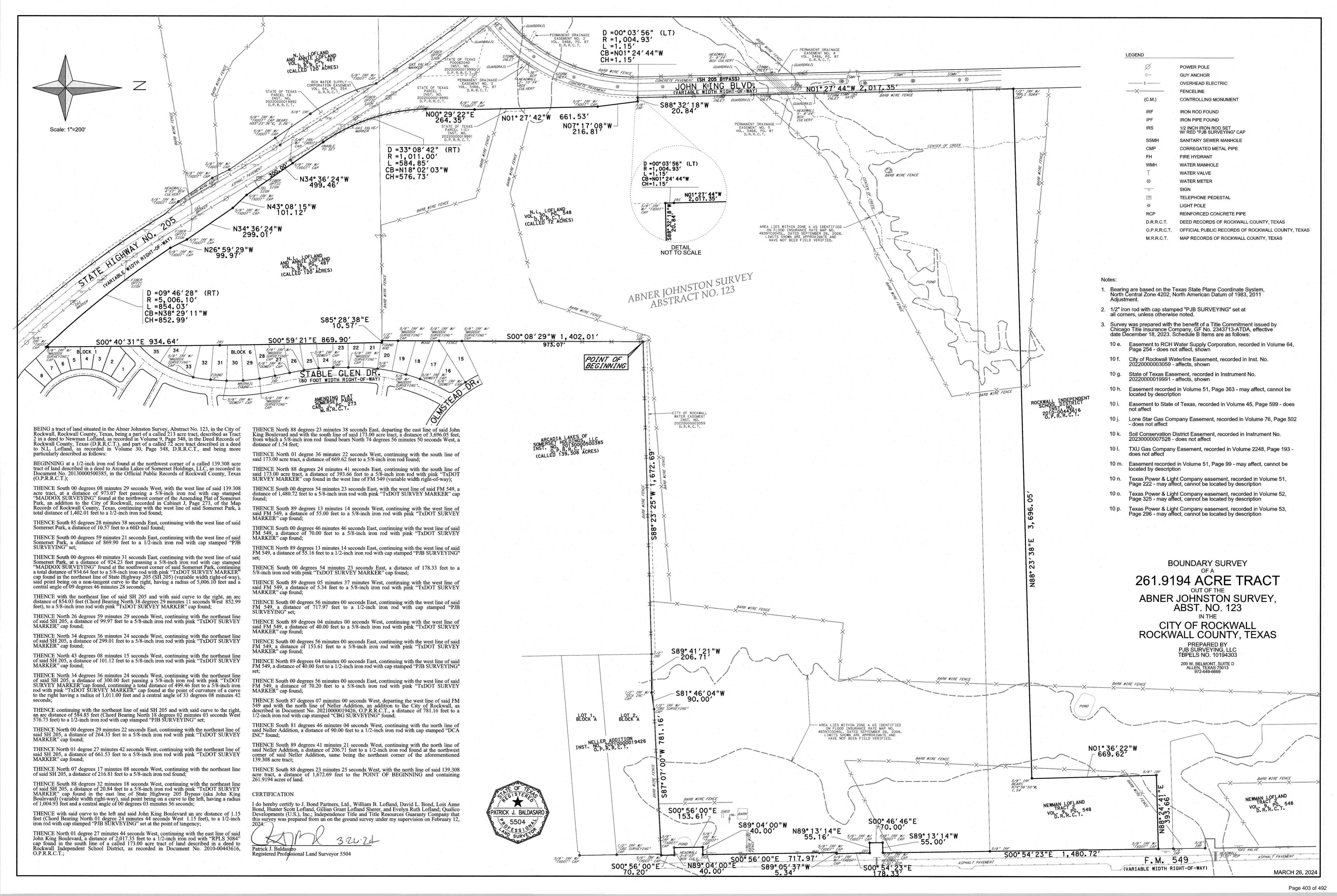
THENCE South 88 degrees 45 minutes 15 seconds West, with the south line of said Lofland 60 acre tract and the north line of said Wallace Land Partners LP tract, a distance of 2,215.98 feet to a 1/2-inch iron rod with cap stamped "PJB SURVEYING" set at the southwest corner of said Lofland 60 acre tract, being in the east line of Rockwall Lake Properties Development No. 2, an addition to the City of Rockwall, Rockwall County, Texas, recorded in Cabinet A, Page 79 of the Map Records of Rockwall County, Texas;

THENCE North 00 degrees 53 minutes 57 seconds West, with the west line of said Lofland 60 acre tract and the east line of said Rockwall Lake Properties Development No. 2, a distance of 2,452.25 feet to a 1/2-inch iron rod with cap stamped "PJB SURVEYING" set at the northwest corner of said Lofland 60 acre tract and the northeast corner of said Rockwall Lake Properties Development No. 2, being in the south line of a tract land described in deed to Vicmar I, Ltd., as recorded in Volume 2016, Page 200, D.R.R.C.T.;

THENCE North 88 degrees 46 minute 35 seconds East, with the north line of said Lofland 60 acre tract and the south line of said Vicmar I, Ltd. tract, at a distance of 227.28 feet passing a found 5/8-inch iron rod found at the southeast corner of said Vicmar I, Ltd. tract and the southwest corner of a tract of land described in deed to Layza & Luna Real Estate, LLC, recorded in Instrument No. 20220000001115, of the Official Public Records of Rockwall County, Texas (O.P.R.R.C.T.), continuing with the north line of said Lofland 60 acre tract and the south line of said Lazya & Luna Real Estate, LLC tract, a distance of 1,232.98 feet to a 1/2-inch iron rod found at the southeast corner of Lazya & Luna tract and the southwest corner

of said Forrest tract, continuing with the north line of said Lofland 60 acre tract and the south line of said Forrest tract, a total distance of 2,545.43 feet to an "X" set at the southeast corner of said Forrest tract, being in the west line of said Lofland 72 acre tract;

THENCE North 01 degree 03 minutes 21 seconds West, with the west line of said Lofland 72 acre tract and the east line of said Forrest tract, a distance of 571.95 feet to the POINT OF BEGINNING and containing 242.2768 acres of land.



BEING a tract of land situated in the Abner Johnston Survey, Abstract No. 123, in the City of Rockwall, Rockwall County, Texas, being a part of a called 213 acre tract, described as Tract 2 in a deed to Newman Lofland, as recorded in Volume 9, Page 548, in the Deed Records of Rockwall County, Texas (D.R.R.C.T.), part of a called 120 acre tract described in a deed to N.L. Lofland and Annie Lofland, as recorded in Volume 28, Page 487 D.R.R.C.T., and part of a called 72 acre tract described in a deed to N.L. Lofland, as recorded in Volume 30, Page 548, D.R.R.C.T., and being more particularly described as follows:

BEGINNING at a 1/2-inch iron rod found at the northwest corner of a called 139.308 acre tract of land described in a deed to Arcadia Lakes of Somerset Holdings, LLC, as recorded in Document No. 20130000500385, in the Official Public Records of Rockwall County, Texas (O.P.R.R.C.T.);

THENCE South 00 degrees 08 minutes 29 seconds West, with the west line of said 139.308 acre tract, at a distance of 973.07 feet passing a 5/8-inch iron rod with cap stamped "MADDOX SURVEYING" found at the northwest corner of the Amending Plat of Somerset Park, an addition to the City of Rockwall, recorded in Cabinet J, Page 273, of the Map Records of Rockwall County, Texas, continuing with the west line of said Somerset Park, a total distance of 1,402.01 feet to a 1/2-inch iron rod found;

THENCE South 85 degrees 28 minutes 38 seconds East, continuing with the west line of said Somerset Park, a distance of 10.57 feet to a 60D nail found;

THENCE South 00 degrees 59 minutes 21 seconds East, continuing with the west line of said Somerset Park, a distance of 869.90 feet to a 1/2-inch iron rod with cap stamped "PJB SURVEYING" set;

THENCE South 00 degrees 40 minutes 31 seconds East, continuing with the west line of said Somerset Park, at a distance of 924.23 feet passing a 5/8-inch iron rod with cap stamped "MADDOX SURVEYING" found at the southwest corner of said Somerset Park, continuing a total distance of 934.64 feet to a 5/8-inch iron rod with pink "TxDOT SURVEY MARKER" cap found in the northeast line of State Highway 205 (SH 205) (variable width right-of-way), said point being on a non-tangent curve to the right, having a radius of 5,006.10 feet and a central angle of 09 degrees 46 minutes 28 seconds;

THENCE with the northeast line of said SH 205 and with said curve to the right, an arc distance of 854.03 feet (Chord Bearing North 38 degrees 29 minutes 11 seconds West 852.99 feet), to a 5/8-inch iron rod with pink "TxDOT SURVEY MARKER" cap found;

THENCE North 26 degrees 59 minutes 29 seconds West, continuing with the northeast line of said SH 205, a distance of 99.97 feet to a 5/8-inch iron rod with pink "TxDOT SURVEY MARKER" cap found;

THENCE North 34 degrees 36 minutes 24 seconds West, continuing with the northeast line of said SH 205, a distance of 299.01 feet to a 5/8-inch iron rod with pink "TxDOT SURVEY MARKER" cap found;

THENCE North 43 degrees 08 minutes 15 seconds West, continuing with the northeast line of said SH 205, a distance of 101.12 feet to a 5/8-inch iron rod with pink "TxDOT SURVEY MARKER" cap found;

THENCE North 34 degrees 36 minutes 24 seconds West, continuing with the northeast line of said SH 205, a distance of 300.00 feet passing a 5/8-inch iron rod with pink "TxDOT SURVEY MARKER" cap found, continuing a total distance of 499.46 feet (unable to set) to the point of curvature of a curve to the right having a radius of 1,011.00 feet and a central angle of 33 degrees 08 minutes 42 seconds;

THENCE continuing with the northeast line of said SH 205 and with said curve to the right, an arc distance of 584.85 feet (Chord Bearing North 18 degrees 02 minutes 03 seconds West 576.73 feet) to a 1/2-inch iron rod with cap stamped "PJB SURVEYING" set;

THENCE North 00 degrees 29 minutes 22 seconds East, continuing with the northeast line of said SH 205, a distance of 264.35 feet to a 5/8-inch iron rod with pink "TxDOT SURVEY MARKER" cap found;

THENCE North 01 degree 27 minutes 42 seconds West, continuing with the northeast line of said SH 205, a distance of 661.53 feet to a 5/8-inch iron rod with pink "TxDOT SURVEY MARKER" cap found;

THENCE North 07 degrees 17 minutes 08 seconds West, continuing with the northeast line of said SH 205, a distance of 216.81 feet to a 5/8-inch iron rod found;

THENCE South 88 degrees 32 minutes 18 seconds West, continuing with the northeast line of said SH 205, a distance of 20.84 feet to a 5/8-inch iron rod with pink "TxDOT SURVEY MARKER" cap found in the east line of State Highway 205 Bypass (aka John King Boulevard) (variable width right-way), said point being on a curve to the left, having a radius of 1,004.93 feet and a central angle of 00 degrees 03 minutes 56 seconds;

THENCE with said curve to the left and said John King Boulevard an arc distance of 1.15 feet (Chord Bearing North 01 degree 24 minutes 44 seconds West 1.15 feet), to a 1/2-inch iron rod with cap stamped "PJB SURVEYING" set at the point of tangency;

THENCE North 01 degree 27 minutes 44 seconds West, continuing with the east line of said John King Boulevard, a distance of 2,017.35 feet to a 1/2-inch iron rod with "RPLS 5084" cap found in the south line of a called 173.00 acre tract of land described in a deed to Rockwall Independent School District, as recorded in Document No. 2010-00443616, O.P.R.R.C.T.;

THENCE North 88 degrees 23 minutes 38 seconds East, departing the east line of said John King Boulevard and with the south line of said 173.00 acre tract, a distance of 3,696.05 feet, from which a 5/8-inch iron rod found bears North 74 degrees 56 minutes 50 seconds West, a distance of 1.54 feet;

THENCE North 01 degree 36 minutes 22 seconds West, continuing with the south line of said 173.00 acre tract, a distance of 669.62 feet to a 5/8-inch iron rod found;

THENCE North 88 degrees 24 minutes 41 seconds East, continuing with the south line of said 173.00 acre tract, a distance of 393.66 feet to a 5/8-inch iron rod with pink "TxDOT SURVEY MARKER" cap found in the west line of FM 549 (variable width right-of-way);

THENCE South 00 degrees 54 minutes 23 seconds East, with the west line of said FM 549, a distance of 1,480.72 feet to a 5/8-inch iron rod with pink "TxDOT SURVEY MARKER" cap found;

THENCE South 89 degrees 13 minutes 14 seconds West, continuing with the west line of said FM 549, a distance of 55.00 feet to a 5/8-inch iron rod with pink "TxDOT SURVEY MARKER" cap found;

THENCE South 00 degrees 46 minutes 46 seconds East, continuing with the west line of said FM 549, a distance of 70.00 feet to a 5/8-inch iron rod with pink "TxDOT SURVEY MARKER" cap found;

THENCE North 89 degrees 13 minutes 14 seconds East, continuing with the west line of said FM 549, a distance of 55.16 feet to a 1/2-inch iron rod with cap stamped "PJB SURVEYING" set;

THENCE South 00 degrees 54 minutes 23 seconds East, a distance of 178.33 feet to a 5/8-inch iron rod with pink "TxDOT SURVEY MARKER" cap found;

THENCE South 89 degrees 05 minutes 37 minutes West, continuing with the west line of said FM 549, a distance of 5.34 feet to a 5/8-inch iron rod with pink "TxDOT SURVEY MARKER" cap found;

THENCE South 00 degrees 56 minutes 00 seconds East, continuing with the west line of said FM 549, a distance of 717.97 feet to a 1/2-inch iron rod with cap stamped "PJB SURVEYING" set;

THENCE South 89 degrees 04 minutes 00 seconds West, continuing with the west line of said FM 549, a distance of 40.00 feet to a 5/8-inch iron rod with pink "TxDOT SURVEY MARKER" cap found;

THENCE South 00 degrees 56 minutes 00 seconds East, continuing with the west line of said FM 549, a distance of 153.61 feet to a 5/8-inch iron rod with pink "TxDOT SURVEY MARKER" cap found;

THENCE North 89 degrees 04 minutes 00 seconds East, continuing with the west line of said FM 549, a distance of 40.00 feet to a 1/2-inch iron rod with cap stamped "PJB SURVEYING" set;

THENCE South 00 degrees 56 minutes 00 seconds East, continuing with the west line of said FM 549, a distance of 70.20 feet to a 5/8-inch iron rod with pink "TxDOT SURVEY MARKER" cap found;

THENCE South 87 degrees 07 minutes 00 seconds West, departing the west line of said FM 549 and with the north line of Neller Addition, an addition to the City of Rockwall, as described in Document No. 20210000019426, O.P.R.R.C.T., a distance of 781.16 feet to a 1/2-inch iron rod with cap stamped "CBG SURVEYING" found;

THENCE South 81 degrees 46 minutes 04 seconds West, continuing with the north line of said Neller Addition, a distance of 90.00 feet to a 1/2-inch iron rod with cap stamped "DCA INC" found;


THENCE South 89 degrees 41 minutes 21 seconds West, continuing with the north line of said Neller Addition, a distance of 206.71 feet to a 1/2-inch iron rod found at the northwest corner of said Neller Addition, same being the northeast corner of the aforementioned 139.308 acre tract;

THENCE South 88 degrees 23 minutes 25 seconds West, with the north line of said 139.308 acre tract, a distance of 1,672.69 feet to the POINT OF BEGINNING and containing 261.9194 acres of land.





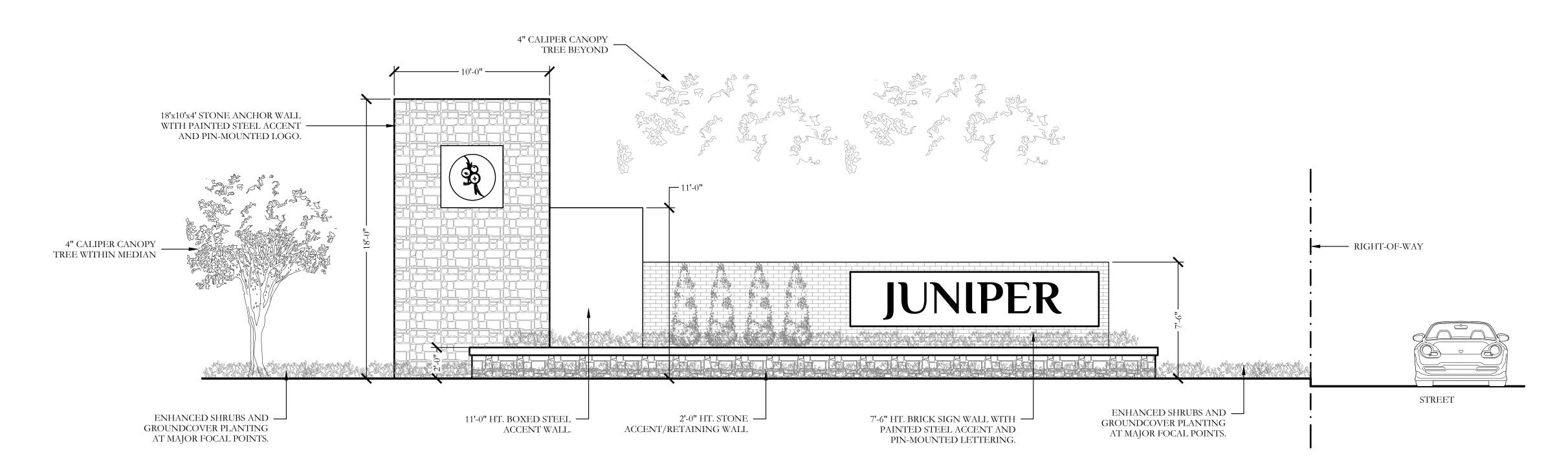




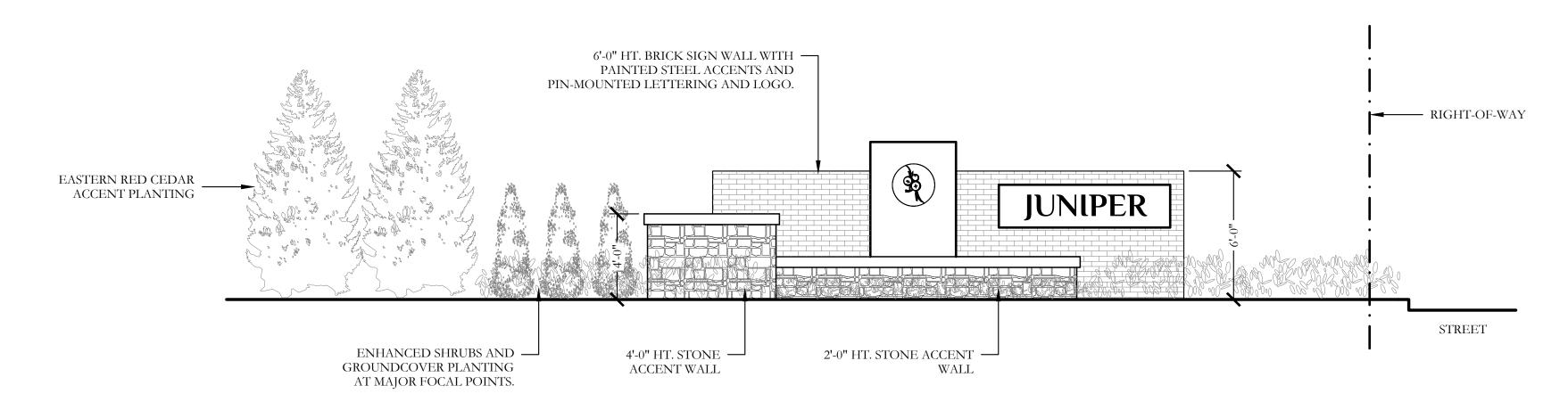


Page 409 of 492

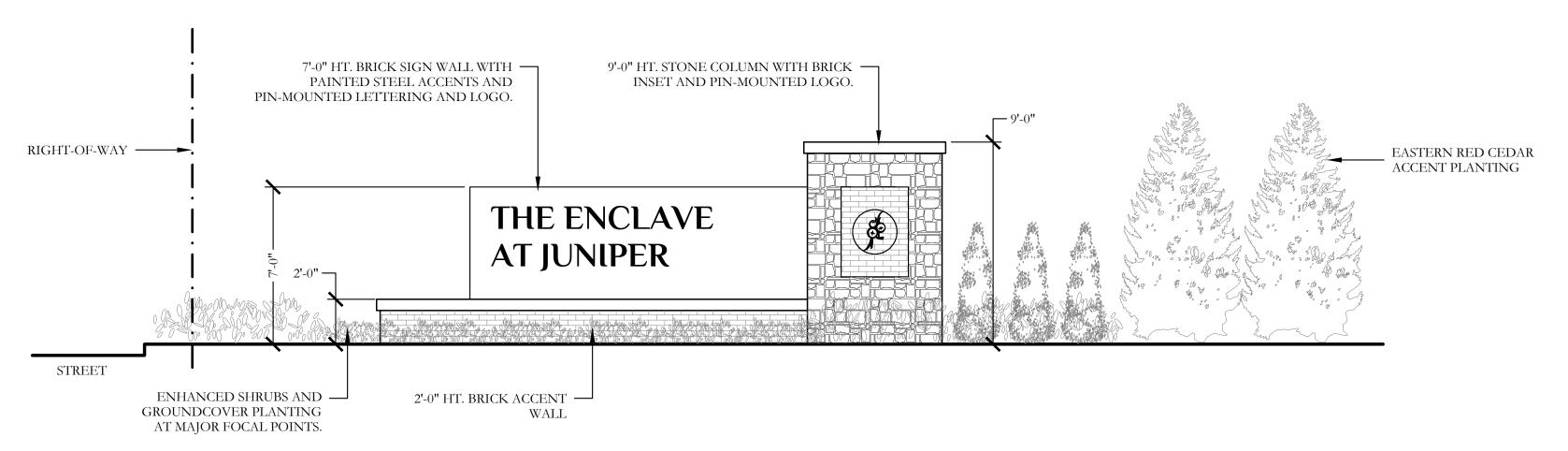
SHEET 1 OF 5 Owner Submittal 12-3-2024



MAIN ENTRY SIGNAGE WITHIN MEDIAN
ELEVATION

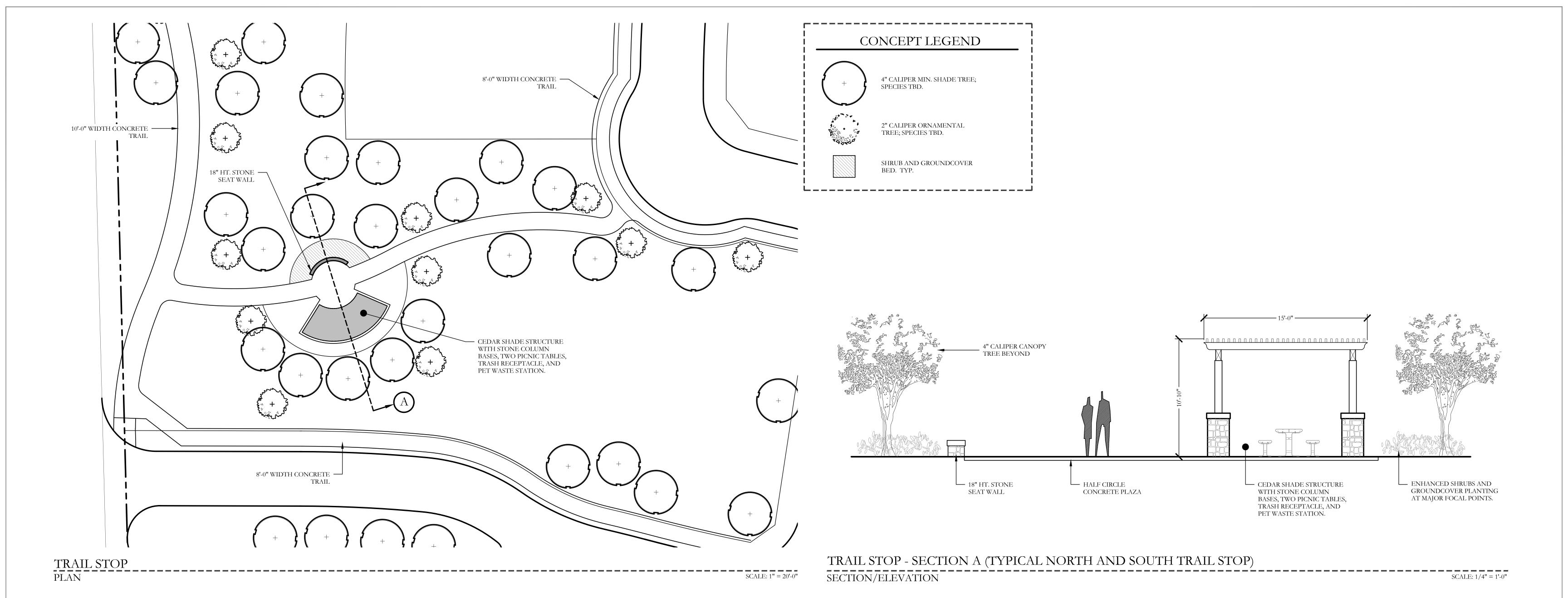


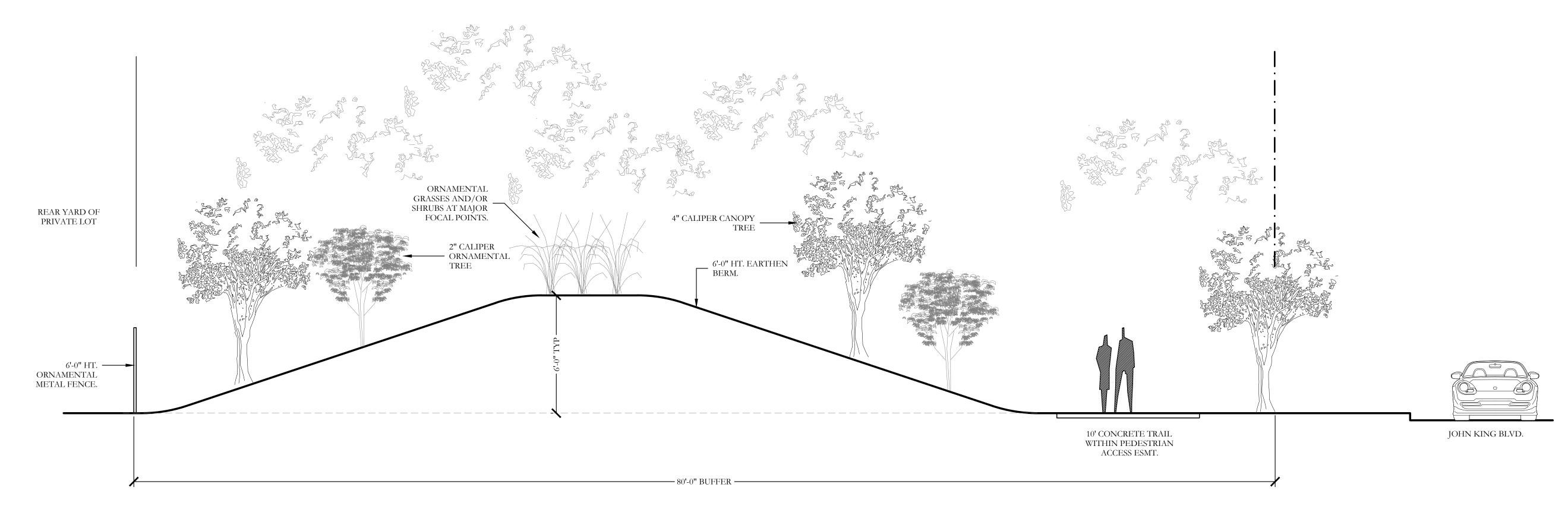
SECONDARY ENTRY SIGNAGE ELEVATION



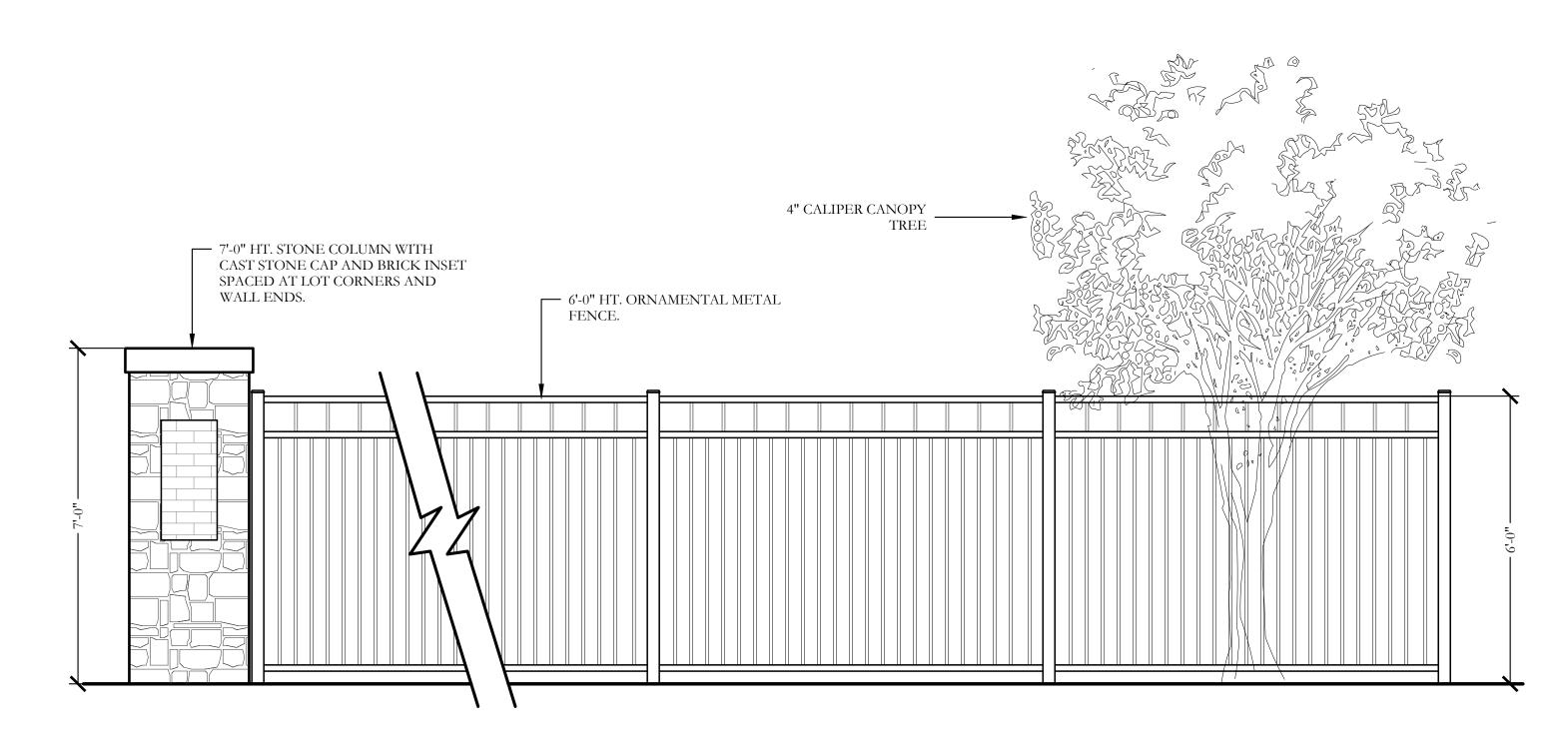
ENCLAVE ENTRY SIGNAGE ELEVATION SCALE: 1/4'' = 1'-0''

Page 410 of 492





TYPICAL CROSS SECTION OF JOHN KING BLVD. ELEVATION SCALE: 1/4" = 1'-0"



TYPICAL ORNAMENTAL METAL FENCE AND COLUMNS

ELEVATION

SCALE: 1/2" = 1'-0"





SHEET 6 OF 6 Owner Submittal 9-10-2024

Lot Type	Min Lot Size	Min Lot Size	Dwelling Units	% Dwel Un
1.35 acre	185 x 200	65340	12	1.38%
1 acre	185 x 200	43560	13	1.49%
3/4 acre	120 X 200	32670	18	2.07%
1/2 acre lots	100x200	21,780	8	0.92%
100'	100x150	12000	65	7.47%
82'	82x125	9600	247	28.39%
72'	72x125	8640	249	28.62%
62'	62x125	7440	258	29.66%
			870	100.00%

Total Acres 519.53
Gross Commercial 24.11
Total Res Lots 870
Residential Density

Residential Density = 1.675 = #res lots/total acres

Gross Res Density 1.756 = #res lots/(total acres-gross commercial)

Total Flood Plain Acres
Total Open Space Acres
79.85
135.97

Needs adjustment

9/13 submittal

Phase	1
Lot Size	Total
62'	43
72'	72
82'	59
100'	13
0.5 Acre	8
1 Acre	0
Total	195

9/13 submittal

Phase 2	
Lot Size	Total
62'	58
72'	56
82'	54
100'	3
1 Acre	0
Total	171

## 9/13 submittal

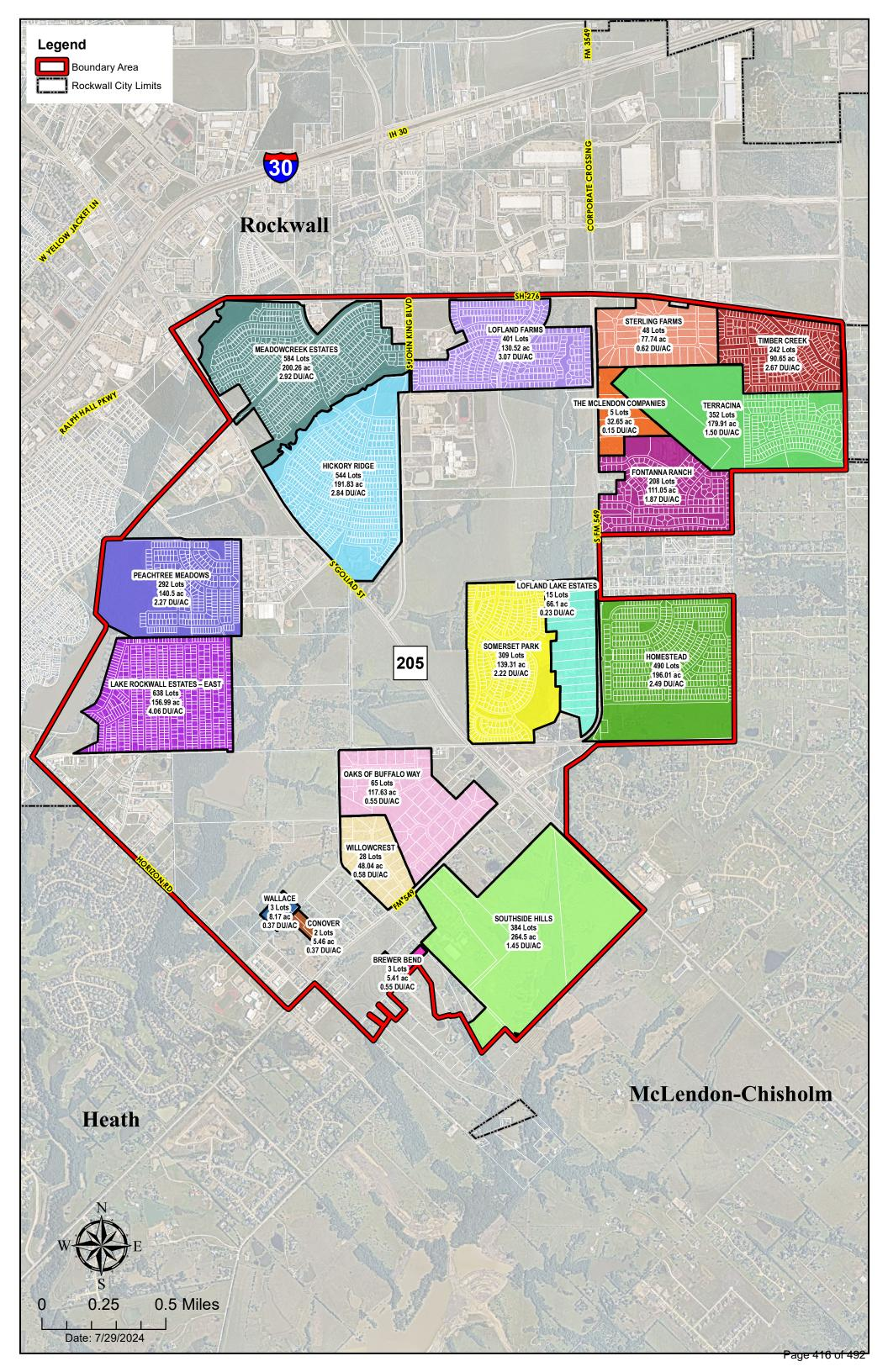
Phase	3
Lot Size	Total
62'	38
72'	55
82'	60
100'	21
1 Acre	0
Total	174

Phase	4
Lot Size	Total
62'	0
72'	34
82'	74
100'	28
1 Acre	0
Total	136

Phase 5	
Lot Size	Total
62'	120
72'	31
82'	0
100'	0
1 Acre	0
Total	151

Phase	6
Lot Size	Total
62'	0
72'	0
82'	0
100'	0
0.75 Acre	18
1.0 Acre	13
1.35 Acre	12
Total	43

All Ph	ases
Lot Size	Total
62'	259
72'	248
82'	247
100'	65
0.5 Acre	8
0.75 Ac	18
1.0 Ac	13
1.35 Acre	12
Total	870



## 16 SOUTH CENTRAL RESIDENTIAL DISTRICT

#### DISTRICT DESCRIPTION

The South Central Residential District contains a mixture of established medium and low density residential subdivisions along with several large vacant tracts of land designated for low density residential land uses. At the center of the district, the Rockwall Independent School District (RISD) acquired a large tract of land that is the home of the new Career Academy School, with potential plans to add a stadium, high school, and middle school to the property in the future. In addition, the realignment of SH-276 will create a major intersection at the corner of SH-205 and SH-276 that is anticipated to be a major commercial corner after the completion of the realignment. Having some of the largest tracts of undivided land, the South Central Residential District is an ideal place for low-density master planned communities that are highly amenitized.

#### POINTS OF REFERENCE

- A. Meadow Creek Estates Subdivision
- B. Hickory Ridge Subdivision
- C. Lofland Farms Subdivision
- D. RISD's Career Academy
- E. Somerset Park Subdivision
- F. Sterling Farms Subdivision
- G. Fontanna Ranch Subdivision
- H. Timber Creek Subdivision

#### LAND USE PALETTES

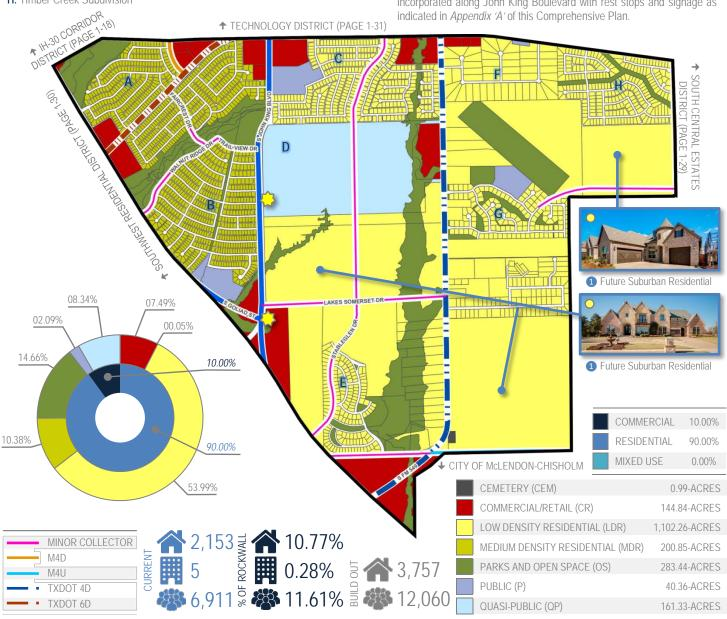
- Current Land Use
- Future Land Use

John King Boulevard Trail Plan Rest Stop/Trailblazer Pylon

#### **DISTRICT STRATEGIES**

The South Central Residential District is anticipated to add additional suburban developments in the western and southern areas of the district. Taking this into consideration the following are the strategies for this district:

- Suburban Residential. This district has several large tracts of land that can support highly amenitized master planned communities. These developments should look to incorporate Traditional Neighborhood Design (TND) design principles to create unique developments from the more traditional suburban design prevalent in the northern districts. These developments should include a mix of larger to mid-sized lots.
- Commercial Land Uses. Commercial in the northern areas of this district are intended to support the existing and proposed residential developments and should be compatible in scale with the adjacent residential structures. Commercial areas along SH-205 can include supportive and larger commercial developments. Larger commercial developments and cluster development is anticipated at the intersection of S. Goliad Street [SH-205] and SH-276 and S. Goliad Street [SH-205] and John King Boulevard. All commercial development should use berms, landscaping and large buffers to transition to residential land
- John King Boulevard Trail Plan. A ten (10) foot hike/bike trail should be incorporated along John King Boulevard with rest stops and signage as indicated in *Appendix 'A'* of this Comprehensive Plan.



## 18 SOUTHWEST RESIDENTIAL DISTRICT

#### DISTRICT DESCRIPTION Commercial/Industrial Land Uses. The areas around Sids Road, The Southwest Residential District contains a mixture of land uses that include National Drive, and Mims Road are some of the only areas in the City existing medium and low density residential, heavy commercial/retail land uses (i.e. that are designated for Commercial/Industrial land uses. As a result, National Drive, Sids Road, and Mims Road) and commercial land uses. In the future, these areas should be protected from the encroachment of incompatible this district is expected to continue to function as it does today with additional lowland uses (i.e. residential land uses -- higher density or otherwise). This density master planned communities filling in the vacant land remaining in the central should protect the businesses that currently exist in these areas. and southern areas of the district. In addition, the areas that are in transition are Transitional Areas. The areas designated as Transitional Areas are expected to continue to improve adding additional value to the City. currently transitioning from interim land uses and building types to more permanent structures with conforming land uses. These areas DISTRICT STRATEGIES should be given special consideration with regard to requests that \*Illian ORANOR The strategies for the Southwest Residential District are as follows: further the establishment of uses and structures that will improve the Suburban Residential. This district has several large property values of the adjacent properties; however, the City should DETRICT PAGE tracts of land that can support highly amenitized master look to continue to discourage uses and structures that are situated planned communities. Areas adjacent to the Oaks of within established floodplains. Buffalo Way Subdivision should utilize larger lots adjacent Intersection of SH-276 and S. Goliad Street (Sids to the subdivision to transition to a smaller lot sizes; Road and S. Goliad Street). The intersection at however, these areas should incorporate a mix of larger Sids Road and S. Goliad Street [SH-205] -- also to mid-sized lots. identified as the future intersection of SH-276 and S. Goliad Street -- is anticipated to be a major commercial intersection due to the high traffic volumes carried by both SH-276 and S. Goliad Street [SH-205]. This intersection will most likely have commercial at all four (4) corners and will create a major node along both highways. urrent Suburban Residential Current Suburban Residentia Current Suburban Residential Future Suburban Residential 04.85% 00.35% 11.17% 19.72% POINTS OF REFERENCE 4,251 A. Windmill Ridge Subdivision 20.04% B. Lynden Park Estates Subdivision 14,108 C. Lake Rockwall Estates Subdivision D. Oaks of Buffalo Way Subdivision 10.95% LAND USE PALETTES 19.38% ■ Current Land Use 10.34% 79.96% ■ Future Land Use 12.49% COMMERCIAL/INDUSTRIAL (CI) 120.50-ACRES 44.53% COMMERCIAL/RETAIL (CR) 277.44-ACRES LOW DENSITY RESIDENTIAL (LDR) 1,106.20-ACRES MINOR COLLECTOR COMMERCIAL 20.04% MEDIUM DENSITY RESIDENTIAL (MDR) 481.39-ACRES M4D

3,437

RESIDENTIAL

MIXED USE

79.96%

0.00%

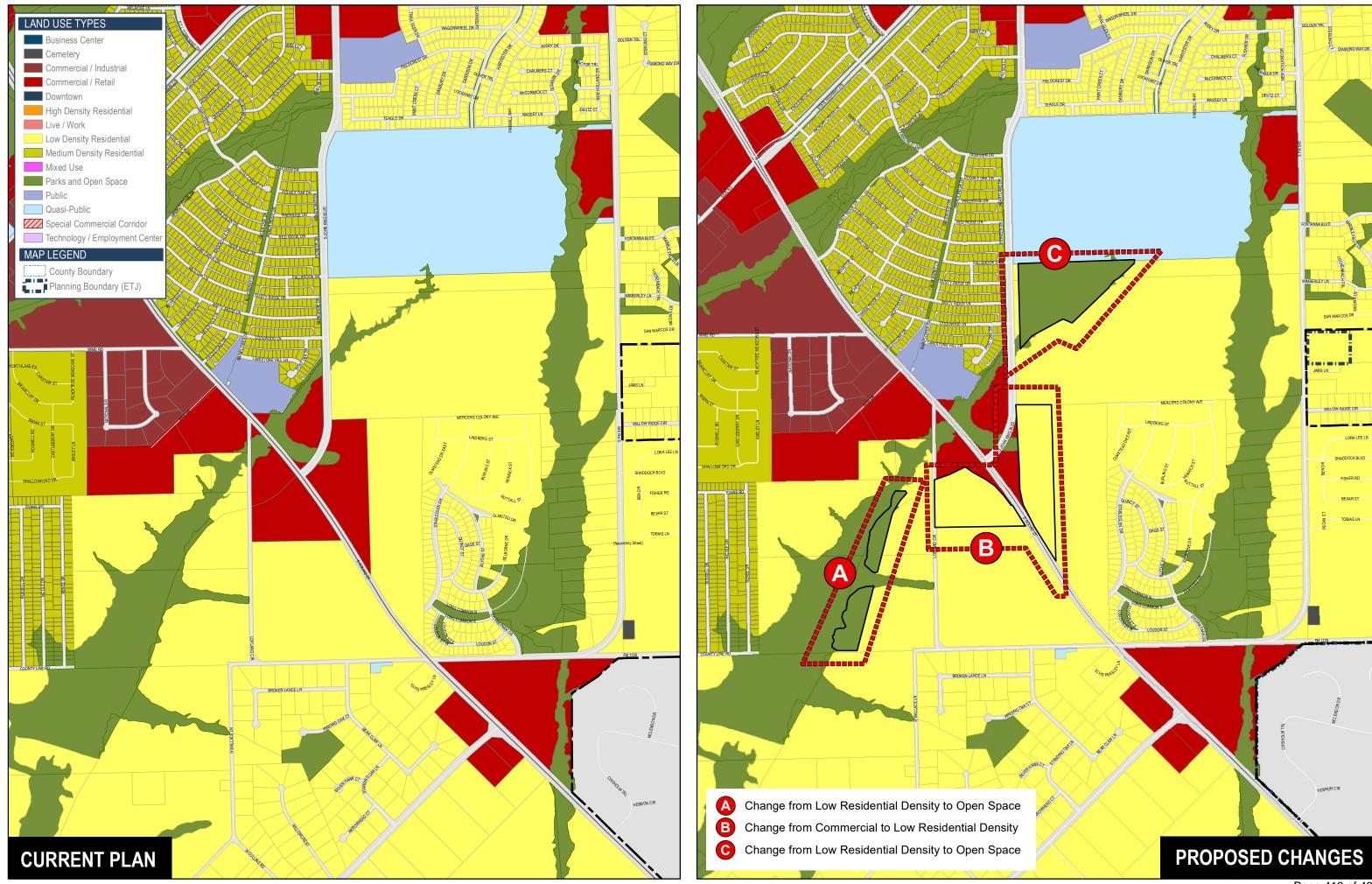
TXDOT 4D

PARKS AND OPEN SPACE (OS)

QUASI-PUBLIC (QP)

489.99-ACRES

8.67-ACRES



#### CITY OF ROCKWALL

### ORDINANCE NO. <u>25-XX</u>

AN ORDINANCE OF THE CITY COUNCIL OF THE CITY OF ROCKWALL, TEXAS, AMENDING THE UNIFIED DEVELOPMENT CODE [ORDINANCE NO. 20-02] OF THE CITY OF ROCKWALL. AS HERETOFORE AMENDED, SO AS TO CHANGE THE ZONING FROM AN AGRICULTURAL (AG) DISTRICT TO PLANNED DEVELOPMENT DISTRICT XX (PD-XX) FOR SINGLE FAMILY 10 (SF-10) DISTRICT AND GENERAL RETAIL (GR) DISTRICT LAND USES ON THE SUBJECT PROPERTY, BEING A 519.5402-ACRE TRACT OF LAND IDENTIFIED AS TRACTS 3 & 3-1 OF THE A. JOHNSON SURVEY, ABSTRACT NO. 123; TRACT 7 OF THE W. H. BAIRD SURVEY. ABSTRACT NO. 25; AND TRACTS 3 & 4 OF THE J. R. JOHNSON SURVEY, ABSTRACT NO. 128, CITY OF ROCKWALL, ROCKWALL COUNTY, TEXAS AND MORE FULLY DESCRIBED HEREIN BY EXHIBIT 'A' AND DEPICTED HEREIN BY EXHIBIT 'B'; PROVIDING FOR SPECIAL CONDITIONS: PROVIDING FOR A PENALTY OF FINE NOT TO EXCEED THE SUM OF TWO THOUSAND DOLLARS (\$2,000.00) FOR EACH OFFENSE: PROVIDING SEVERABILITY CLAUSE; PROVIDING FOR A REPEALER CLAUSE; PROVIDING FOR AN EFFECTIVE DATE.

WHEREAS, the City has received a request by Ryan Joyce of Michael Joyce Properties on behalf of Bill Lofland for the approval of a zoning change from an Agricultural (AG) District to a Planned Development District for Single Family 10 (SF-10) District and General Retail (GR) District land uses, on a 519.5402-acre tract of land identified Tracts 3 & 3-1 of the A. Johnson Survey, Abstract No. 123 [355.146-acres]; Tract 7 of the W. H. Baird Survey, Abstract No. 25 [20.3942-acres]; and Tracts 3 & 4 of the J. R. Johnson Survey, Abstract No. 128 [144.00-acres], City of Rockwall, Rockwall County, Texas and more fully described in Exhibit 'A' and depicted in Exhibit 'B' of this ordinance, which hereinafter shall be referred to as the Subject Property and incorporated by reference herein; and

WHEREAS, the Planning and Zoning Commission of the City of Rockwall and the governing body of the City of Rockwall in compliance with the laws of the State of Texas and the ordinances of the City of Rockwall have given the requisite notices by publication and otherwise, and have held public hearings and afforded a full and fair hearing to all property owners generally and to all persons interested in and situated in the affected area, and in the vicinity thereof, and the governing body in the exercise of its legislative discretion, has concluded that the Unified Development Code [Ordinance No. 20-02] should be amended as follows:

# NOW, THEREFORE, BE IT ORDAINED BY THE CITY COUNCIL OF THE CITY OF ROCKWALL, TEXAS:

**SECTION 1.** That the *Subject Property* shall be used only in the manner and for the purposes authorized by this Planned Development District Ordinance and the Unified Development Code [*Ordinance No. 20-02*] of the City of Rockwall as heretofore amended, as amended herein by granting this zoning change, and as maybe amended in the future;

**SECTION 2.** That development of the *Subject Property* shall generally be in accordance with the *Concept Plan*, depicted in *Exhibit 'C'* of this ordinance, attached hereto and incorporated herein by reference as *Exhibit 'C'*, which is deemed hereby to be a condition of approval of the

Z2024-060 Zoning Change from AG to PD Ordinance No. 25-XX; PD-XX

Page 1

amended zoning classification for the Subject Property;

- **SECTION 3.** That development of the trails and trail heads for the *Subject Property* shall generally be in accordance with the *Trail and Trail Head Plan*, depicted in *Exhibit 'D'* of this ordinance, attached hereto and incorporated herein by reference as *Exhibit 'D'*, which is deemed hereby to be a condition of approval of the amended zoning classification for the *Subject Property*;
- **SECTION 4.** That development of the amenities for the *Subject Property* shall generally be in accordance with the *Amenity Center Guidelines*, depicted in *Exhibit 'E'* of this ordinance, attached hereto and incorporated herein by reference as *Exhibit 'E'*, which is deemed hereby to be a condition of approval of the amended zoning classification for the *Subject Property*;
- **SECTION 5.** That development of the *Subject Property* shall generally be in accordance with the *Density and Development Standards*, outlined in *Exhibit 'F'* of this ordinance, attached hereto and incorporated herein by reference as *Exhibit 'F'*, which is deemed hereby to be a condition of approval of the amended zoning classification for the *Subject Property*;
- **SECTION 6.** That a *Master Parks* and *Open Space Plan* for the *Subject Property* -- prepared in accordance with this ordinance and consistent with the Planned Development Concept Plan depicted in Exhibit 'C' and Trail Layout Plan depicted in Exhibit 'D' of this ordinance -- shall be considered for approval by the City Council following recommendation of the Parks and Recreation Board.
- **SECTION 7.** That residential development on the *Subject Property* shall be in conformance with the schedule listed below (*except as set forth below with regard to simultaneous processing and approvals*).
  - (a) The procedures set forth in the City's subdivision regulations on the date this ordinance is approved by the City, as amended by this ordinance [including Subsections 7(b) through 7(g) below], shall be the exclusive procedures applicable to the subdivision and platting of the Subject Property.
  - (b) The following plans and plats shall be required in the order listed below (except as set forth below with regard to simultaneous processing and approvals). The City Council shall act on an application for a Master Parks and Open Space Plan in accordance with the time period specified in Section 212.009 of the Texas Local Government Code.
    - (1) Master Parks and Open Space Plan
    - (2) Master Plat
    - (3) Preliminary Plat
    - (4) PD Site Plan
    - (5) Final Plat
  - (c) Master Parks and Open Space Plan. A Master Parks and Open Space Plan for the Subject Property, as depicted in Exhibit 'C' of this ordinance, prepared in accordance with this ordinance, shall be considered for approval by the City Council following recommendation of the Parks and Recreation Board.
  - (d) Master Plat. A Master Plat for the Subject Property, as depicted in Exhibit 'C' of this ordinance, shall be submitted and shall identify the proposed timing of each phase of the proposed development. A Master Plat application may be processed by the City

Z2024-060 Zoning Change from AG to PD Ordinance No. 25-XX; PD-XX

- concurrently with a *Master Parks and Open Space Plan* application for the development.
- (e) Preliminary Plat. A Preliminary Plat for each phase of the Subject Property, as depicted in Exhibit 'C' of this ordinance, shall be submitted in accordance with the phasing plan established by the Master Plat and shall include a Treescape Plan for the phase being Preliminary Platted. A Preliminary Plat application may be processed by the City concurrently with a Master Plat and a Master Parks and Open Space Plan application for the development.
- (f) PD Site Plan. A PD Site Plan for each phase of the development of the Subject Property, as depicted in Exhibit 'C' of this ordinance, shall be submitted and shall identify all site/landscape/hardscape plan(s) for all open space, neighborhood parks, trail systems, street buffers and entry features. A PD Site Plan application may be processed by the City concurrently with a Final Plat application for the development.
- (g) Final Plat. Prior to the issuance of any building permits, a Final Plat, conforming to the Preliminary Plat, shall be submitted for approval.

**SECTION 8.** That commercial development on the *Subject Property* shall be in conformance with the process and procedures stipulated by this Planned Development District ordinance, the City's subdivision regulations, and the Unified Development Code (UDC);

**SECTION 9.** That any person, firm, or corporation violating any of the provisions of this ordinance shall be deemed guilty of a misdemeanor and upon conviction shall be punished by a penalty of fine not to exceed the sum of *Two Thousand Dollars* (\$2,000.00) for each offense and each and every day such offense shall continue shall be deemed to constitute a separate offense;

**SECTION 10.** That if any section, paragraph, or provision of this ordinance or the application of that section, paragraph, or provision to any person, firm, corporation or situation is for any reason judged invalid, the adjudication shall not affect any other section, paragraph, or provision of this ordinance or the application of any other section, paragraph or provision to any other person, firm, corporation or situation, nor shall adjudication affect any other section, paragraph, or provision of the Unified Development Code, and the City Council declares that it would have adopted the valid portions and applications of the ordinance without the invalid parts and to this end the provisions for this ordinance are declared to be severable:

**SECTION 11.** The standards in this ordinance shall control in the event of a conflict between this ordinance and any provision of the Unified Development Code or any provision of the City Code, ordinance, resolution, rule, regulation, or procedure that provides a specific standard that is different from and inconsistent with this ordinance. References to zoning district regulations or other standards in the Unified Development Code (including references to the *Unified Development Code*), and references to overlay districts, in this ordinance or any of the Exhibits hereto are those in effect on the date this ordinance was passed and approved by the City Council of the City of Rockwall, Texas;

**SECTION 12.** That this ordinance shall take effect immediately from and after its passage;

PASSED AND APPROVED BY THE CITY COUNCIL OF THE CITY OF ROCKWALL, TEXAS, THIS THE 6<sup>TH</sup> DAY OF JANUARY, 2024.

Trace Johannesen, <i>Mayor</i>

### ATTEST:

Kristy Teague, City Secretary

## APPROVED AS TO FORM:

Frank J. Garza, City Attorney

1<sup>st</sup> Reading: <u>December 16, 2024</u>

2<sup>nd</sup> Reading: *January 6, 2025* 

#### **BOUNDARY 1**

BEING a tract of land situated in the Abner Johnston Survey, Abstract No. 123, in the City of Rockwall, Rockwall County, Texas, being a part of a called 213-acre tract, described as Tract 2 in a deed to Newman Lofland, as recorded in Volume 9, Page 548, in the Deed Records of Rockwall County, Texas (D.R.R.C.T.), and part of a called 72-acre tract described in a deed to N.L. Lofland, as recorded in Volume 30, Page 548, D.R.R.C.T., and being more particularly described as follows:

BEGINNING at a ½-inch iron rod found at the northwest corner of a called 139.308-acre tract of land described in a deed to Arcadia Lakes of Somerset Holdings, LLC, as recorded in Document No. 20130000500385, in the Official Public Records of Rockwall County, Texas (O.P.R.R.C.T.);

THENCE South 00 degrees 08 minutes 29 seconds West, with the west line of said 139.308-acre tract, at a distance of 973.07-feet passing a 5/8-inch iron rod with cap stamped "MADDOX SURVEYING" found at the northwest corner of the Amending Plat of Somerset Park, an addition to the City of Rockwall, recorded in Cabinet J, Page 273, of the Map Records of Rockwall County, Texas, continuing with the west line of said Somerset Park, a total distance of 1,402.01-feet to a ½-inch iron rod found;

THENCE South 85 degrees 28 minutes 38 seconds East, continuing with the west line of said Somerset Park, a distance of 10.57-feet;

THENCE South 00 degrees 59 minutes 21 seconds East, continuing with the west line of said Somerset Park, a distance of 869.90-feet;

THENCE South 00 degrees 40 minutes 31 seconds East, continuing with the west line of said Somerset Park, at a distance of 924.23-feet passing a 5/8-inch iron rod with cap stamped "MADDOX SURVEYING" found at the southwest corner of said Somerset Park, continuing a total distance of 934.64-feet to a 5/8-inch iron rod with pink "TxDOT SURVEY MARKER" cap found in the northeast line of State Highway 205 (SH 205) (variable width right-of-way), said point being on a non-tangent curve to the right, having a radius of 5,006.10-feet and a central angle of 09 degrees 46 minutes 28 seconds;

THENCE with the northeast line of said SH 205 and with said curve to the right, an arc distance of 854.03-feet (Chord Bearing North 38 degrees 29 minutes 11 seconds West 852.99-feet), to a 5/8-inch iron rod with pink "TxDOT SURVEY MARKER" cap found;

THENCE North 26 degrees 59 minutes 29 seconds West, continuing with the northeast line of said SH 205, a distance of 99.97-feet to a 5/8-inch iron rod with pink "TxDOT SURVEY MARKER" cap found;

THENCE North 34 degrees 36 minutes 24 seconds West, continuing with the northeast line of said SH 205, a distance of 299.01-feet to a 5/8-inch iron rod with pink "TxDOT SURVEY MARKER" cap found;

THENCE North 43 degrees 08 minutes 15 seconds West, continuing with the northeast line of said SH 205, a distance of 101.12-feet to a 5/8-inch iron rod with pink "TxDOT SURVEY MARKER" cap found;

THENCE North 34 degrees 36 minutes 24 seconds West, continuing with the northeast line of said SH 205, a distance of 300.00-feet to a 5/8-inch iron rod with pink "TxDOT SURVEY MARKER" cap found;

THENCE South 55 degrees 23 minutes 36 seconds West, continuing with the northeast line of said SH 205, a distance of 19.60-feet to a 5/8-inch iron rod with pink "TxDOT SURVEY MARKER" cap found on a non-tangent curve to the left, having a radius of 11,509.16-feet and a central angle of 06 degrees 20 minutes 55 seconds;

THENCE continuing with the northeast line of said SH 205 and with said curve to the left, an arc distance of 1,275.25-feet (Chord Bearing North 34 degrees 13 minutes 17 seconds West - 1,274.59-feet), to the east line of State Highway 205 Bypass (aka John King Boulevard) (variable width right-way), said point being on a curve to the left, having a radius of 1,004.93-feet and a central angle of 52 degrees 52 minutes 54 seconds;

THENCE with said curve to the left and said John King Boulevard an arc distance of 927.51-feet (Chord Bearing North 24 degrees 59 minutes 44 seconds East - 894.94-feet), to the point of tangency;

THENCE North 01 degree 27 minutes 44 seconds West, continuing with the east line of said John King Boulevard, a distance of 2,017.35-feet to a ½-inch iron rod with "RPLS 5084" cap found in the south line of a called 173.00-acre tract of land described in a deed to Rockwall Independent School District, as recorded in Document No. 2010-00443616, O.P.R.R.C.T.;

THENCE North 88 degrees 23 minutes 38 seconds East, departing the east line of said John King Boulevard and with the south line of said 173.00-acre tract, a distance of 3,696.05-feet, from which a 5/8-inch iron rod found bears North 74 degrees 56 minutes 50 seconds West, a distance of 1.54-feet;

THENCE North 01 degree 36 minutes 22 seconds West, continuing with the south line of said 173.00-acre tract, a distance of 669.62-feet to a 5/8-inch iron rod found;

THENCE North 88 degrees 24 minutes 41 seconds East, continuing with the south line of said 173.00-acre tract, a distance of 393.66-feet to a 5/8-inch iron rod with pink "TxDOT SURVEY MARKER" cap found in the west line of FM 549 (variable width right-of-way);

THENCE South 00 degrees 54 minutes 23 seconds East, with the west line of said FM 549, a distance of 1,480.72-feet to a 5/8-inch iron rod with pink "TxDOT SURVEY MARKER" cap found;

THENCE South 89 degrees 13 minutes 14 seconds West, continuing with the west line of said FM 549, a distance of 55.00-feet to a 5/8-inch iron rod with pink "TxDOT SURVEY MARKER" cap found;

THENCE South 00 degrees 46 minutes 46 seconds East, continuing with the west line of said FM 549, a distance of 70.00-feet to a 5/8-inch iron rod with pink "TxDOT SURVEY MARKER" cap found;

THENCE North 89 degrees 13 minutes 14 seconds East, continuing with the west line of said FM 549, a distance of 55.16-feet;

THENCE South 00 degrees 54 minutes 23 seconds East, a distance of 178.33-feet to a 5/8-inch iron rod with pink "TxDOT SURVEY MARKER" cap found;

THENCE South 89 degrees 05 minutes 37 minutes West, continuing with the west line of said FM 549, a distance of 5.34-feet to a 5/8-inch iron rod with pink "TxDOT SURVEY MARKER" cap found;

THENCE South 00 degrees 56 minutes 00 seconds East, continuing with the west line of said FM 549, a distance of 717.97-feet;

THENCE South 89 degrees 04 minutes 00 seconds West, continuing with the west line of said FM 549, a distance of 40.00-feet to a 5/8-inch iron rod with pink "TxDOT SURVEY MARKER" cap found;

THENCE South 00 degrees 56 minutes 00 seconds East, continuing with the west line of said FM 549, a distance of 153.61-feet to a 5/8-inch iron rod with pink "TxDOT SURVEY MARKER" cap found;

THENCE North 89 degrees 04 minutes 00 seconds East, continuing with the west line of said FM 549, a distance of 40.00-feet;

THENCE South 00 degrees 56 minutes 00 seconds East, continuing with the west line of said FM 549, a distance of 70.20-feet to a 5/8-inch iron rod with pink "TxDOT SURVEY MARKER" cap found;

THENCE South 87 degrees 07 minutes 00 seconds West, departing the west line of said FM 549 and with the north line of Neller Addition, an addition to the City of Rockwall, as described in Document No. 20210000019426, O.P.R.R.C.T., a distance of 781.16-feet;

THENCE South 81 degrees 46 minutes 04 seconds West, continuing with the north line of said Neller Addition, a distance of 90.00-feet;

THENCE South 89 degrees 41 minutes 21 seconds West, continuing with the north line of said Neller Addition, a distance of 206.71-feet to a ½-inch iron rod found at the northwest corner of said Neller Addition, same being the northeast corner of the aforementioned 139.308-acre tract;

THENCE South 88 degrees 23 minutes 25 seconds West, with the north line of said 139.308-acre tract, a

distance of 1,672.69-feet to the POINT OF BEGINNING and containing 268.2965-acres of land.

### **BOUNDARY 2**

BEING a tract of land situated in the Abner Johnston Survey, Abstract No. 123 and the John R. Johnson Survey, Abstract No. 128, in the City of Rockwall, Rockwall County, Texas, being a part of a called 120-acre tract of land described in deed to N.L. Lofland and Annie Lofland, as recorded in Volume 28, Page 487, in the Deed Records of Rockwall County, Texas (D.R.R.C.T.)., part of a called 72-acre tract described in a deed to N.L. Lofland, as recorded in Volume 30, Page 548, D.R.R.C.T., part of a called 60-acre tract of land described in deed to Nan A. Smartt, Juliana Bond and W.I. Lofland, as recorded in Volume 98, Page 759, and part of a tract of land described in deed to N.L. Lofland, as recorded in Volume 35, Page 269, D.R.R.C.T, and being more particularly described as follows:

BEGINNING at a magnail found at the northeast corner of a called 14.05-acre tract of land described in deed to Frank Forrest and Kelli LaFon Forrest, as recorded in Volume 2664, Page 159, D.R.R.C.T. and the southeast corner of a called 15.598-acre tract of land described in deed to Miller Family Investment, LP, as recorded in Volume 5632, Page 292, D.R.R.C.T., being in the west line of said 72-acre Lofland tract;

THENCE North 00 degrees 04 minutes 08 seconds West, with the west line of said 72-acre Lofland tract and the east line of said Miller Family Investment, LP tract, a distance of 450.81-feet to the northeast corner of said Miller Family Investment, LP tract, being in the southwest line of State Highway 205 (SH 205) (variable width right-of-way), from which a found magnail bears North 00 degrees 01 minute 58 seconds West, a distance of 1.01-feet, said corner being on a non-tangent curve to the right, having a radius of 11,409.16-feet and a central angle of 00 degrees 35 minutes 02 seconds;

THENCE with the southeast line of said SH 205 and with said curve to the right, an arc distance of 116.29-feet (Chord Bearing South 42 degrees 43 minutes 19 seconds East 116.29-feet);

THENCE South 47 degrees 34 minutes 12 seconds West, continuing with the southwest line of said SH 205, a distance of 20.00-feet to a point on a non-tagent curve to the right, having a radius of 11,389.16-feet and a central angle of 02 degrees 30 minutes 00 seconds;

THENCE continuing with the southwest line of said SH 205 and with said curve to the right, an arc distance of 496.95-feet (Chord Bearing South 41 degrees 10 minutes 48 seconds East 496.91-feet);

THENCE North 50 degrees 04 minutes 12 seconds East, continuing with the southwest line of said SH 205, a distance of 20.00-feet to a point on a non-tangent curve to the right, having a radius of 11,409.16-feet and a central angle of 08 degrees 54 minutes 51 seconds;

THENCE continuing with the southwest line of said SH 205 and with said curve to the right, an arc distance of 1,775.05-feet (Chord Bearing South 35 degrees 28 minutes 22 seconds East 1,773.26-feet) to a point from which a found 5/8-inch iron rod with pink "TxDOT SURVEY MARKER" cap bears North 55 degrees 23 minutes 36 seconds East, a distance of 2.26-feet;

THENCE South 55 degrees 23 minutes 36 seconds West, continuing with the southwest line of said SH 205, a distance of 44.21-feet to a 5/8-inch iron rod with pink "TxDOT SURVEY MARKER" cap found;

THENCE South 34 degrees 36 minutes 24 seconds East, continuing with the southwest line of said SH 205, a distance of 299.87-feet to a 5/8-inch iron rod with pink "TxDOT SURVEY MARKER" cap found;

THENCE South 26 degrees 04 minutes 33 seconds East, continuing with the southwest line of said SH 205, a distance of 101.12-feet to a 5/8-inch iron rod with pink "TxDOT SURVEY MARKER" cap found;

THENCE South 34 degrees 36 minutes 24 seconds East, continuing with the southwest line of said SH 205, a distance of 221.52-feet to a 5/8-inch iron rod with pink "TxDOT SURVEY MARKER" cap found;

THENCE South 42 degrees 36 minutes 32 seconds East, continuing with the southwest line of said SH 205, a distance of 99.56-feet to a point on a non-tangent curve to the left, having a radius of 5,105.59-feet

and a central angle of 12 degrees 47 minutes 28 seconds;

THENCE continuing with the southwest line of said SH 205 and with said curve to the left, an arc distance of 1,139.82-feet (Chord Bearing South 38 degrees 03 minutes 30 seconds East 1,137.45-feet) to the south line of said Lofland 72-acre tract and being in the approximate center of Lofland Circle (variable width right-of-way);

THENCE South 88 degrees 42 minutes 50 seconds West, with the south line of said Lofland 72-acre tract and along the approximate center of Lofland Circle, at a distance of 2,472.42-feet passing the southwest corner of said Lofland 72-acre tract and the southeast corner of said Lofland 60-acre tract, continuing with the south line of said Lofland 60-acre tract and the north line of said Lofland Circle, a total distance of 2,789.02-feet to the northeast corner of a tract of land described in deed to Wallace Land Partners LP, recorded in Volume 2017, Pages 76, 82, 88, 94 & 100, D.R.R.C.T.;

THENCE South 88 degrees 45 minutes 15 seconds West, with the south line of said Lofland 60-acre tract and the north line of said Wallace Land Partners LP tract, a distance of 2,215.98-feet to the southwest corner of said Lofland 60-acre tract, being in the east line of Rockwall Lake Properties Development No. 2, an addition to the City of Rockwall, Rockwall County, Texas, recorded in Cabinet A, Page 79 of the Map Records of Rockwall County, Texas;

THENCE North 00 degrees 53 minutes 57 seconds West, with the west line of said Lofland 60-acre tract and the east line of said Rockwall Lake Properties Development No. 2, a distance of 2,452.25-feet to the northwest corner of said Lofland 60-acre tract and the northeast corner of said Rockwall Lake Properties Development No. 2, being in the south line of a tract land described in deed to Vicmar I, Ltd., as recorded in Volume 2016, Page 200, D.R.R.C.T.;

THENCE North 88 degrees 46 minute 35 seconds East, with the north line of said Lofland 60-acre tract and the south line of said Vicmar I, Ltd. tract, at a distance of 227.28-feet passing a found 5/8-inch iron rod found at the southeast corner of said Vicmar I, Ltd. tract and the southwest corner of a tract of land described in deed to Layza & Luna Real Estate, LLC, recorded in Instrument No. 20220000001115, of the Official Public Records of Rockwall County, Texas (O.P.R.R.C.T.), continuing with the north line of said Lofland 60-acre tract and the south line of said Lazya & Luna Real Estate, LLC tract, a distance of 1,232.98-feet to a ½-inch iron rod found at the southeast corner of Lazya & Luna tract and the southwest corner of said Forrest tract, continuing with the north line of said Lofland 60-acre tract and the south line of said Forrest tract, a total distance of 2,545.43-feet to the southeast corner of said Forrest tract, being in the west line of said Lofland 72-acre tract;

THENCE North 01 degree 05 minutes 11 seconds West, with the west line of said Lofland 72-acre tract and the east line of said Forrest tract, a distance of 571.91-feet to the POINT OF BEGINNING and containing 242.8992-acres of land.

#### **BOUNDARY 3**

BEING a tract of land situated in the Abner Johnston Survey, Abstract No. 123, in the City of Rockwall, Rockwall County, Texas, being a part of a called 72-acre tract described in a deed to N.L. Lofland, as recorded in Volume 30, Page 548, in the Deed Records of Rockwall County, Texas (D.R.R.C.T.), and being more particularly described as follows:

BEGINNING at easternmost southeast corner of Hickory Ridge Phase Four, an addition to the City of Rockwall, recorded in Cabinet E, Page 287, of the Map Records of Rockwall County, Texas, being in the west line of State Highway 205 Bypass (also known as John King Boulevard) (variable width right-of-way), from which a found disturbed 5/8-inch iron rod with cap bears North 01 degree 27 minutes 44 seconds West, a distance of 1.93-feet;

THENCE South 01 degree 27 minutes 44 seconds East, with the west line said SH 205 Bypass a distance of 847.60-feet to the point of curvature of a curve to the right, having a radius of 894.93-feet and a central angle of 52 degrees 46 minutes 14 seconds;

THENCE with said curve to the right and with the west line of said SH 205 Bypass, an arc distance of 824.25 (Chord Bearing South 24 degrees 56 minutes 28 seconds West 795.42-feet), to the northeast line of State Highway 205 (SH 205) (variable width right-of-way), said point being on a non-tangent curve to the left, having a radius of 11,509.16-feet and a central angle of 01 degree 59 minutes 12 seconds;

THENCE with the northeast line of said SH 205 and with said curve to the left, an arc distance of 399.07-feet (Chord Bearing North 38 degrees 56 minutes 12 seconds West 399.05-feet);

THENCE North 50 degrees 04 minutes 12 seconds East, continuing with the northeast line of said SH 205, a distance of 20.00-feet the point of curvature of a non-tangent curve to the left, having a radius of 11,529.16-feet and a central angle of 02 degrees 30 minutes 00 seconds;

THENCE continuing with the northeast line of said SH 205 and with said curve to the left, an arc distance of 503.05-feet (Chord Bearing North 41 degrees 10 minutes 48 seconds West 503.01-feet);


THENCE South 47 degrees 34 minutes 12 seconds West, continuing with the northeast line of said SH 205, a distance of 20.00-feet to the point of curvature of a non-tangent curve to the left, having a radius of 11,509.16-feet and a central angle of 00 degrees 48 minutes 19 seconds;

THENCE continuing with the northeast line of said SH 205 and with said curve to the left, an arc distance of 161.75-feet (Chord Bearing North 42 degrees 49 minutes 57 seconds West 161.75-feet to the southernmost southwest corner of said Hickory Ridge Phase Four, from which a found disturbed ½-inch iron rod with cap bears North 48 degrees 07 minutes 13 seconds East, a distance of 1.86-feet;

THENCE South 89 degrees 00 minutes 00 seconds East, departing the northeast line of said SH 205, with the south line of said Hickory Ridge Phase Four, a distance of 439.07-feet to the southernmost southeast corner of said Hickory Ridge Phase Four;

THENCE North 36 degrees 21 minutes 06 seconds East, with the southeast line of said Hickory Ridge Phase Four, a distance of 955.17-feet to the POINT OF BEGINNING and containing 15.5866-acres of land.

# Exhibit 'B': Survey




Z2024-060 Zoning Change from AG to PD Ordinance No. 25-XX; PD-XX

Page 10

City of Rockwall, Texas


## Exhibit 'B': Survey



Z2024-060 Zoning Change from AG to PD Ordinance No. 25-XX; PD-XX

Page 11

## Exhibit 'B': Survey



Z2024-060 Zoning Change from AG to PD Ordinance No. 25-XX; PD-XX

Page 12

City of Rockwall, Texas

Exhibit 'C':
Concept Plan

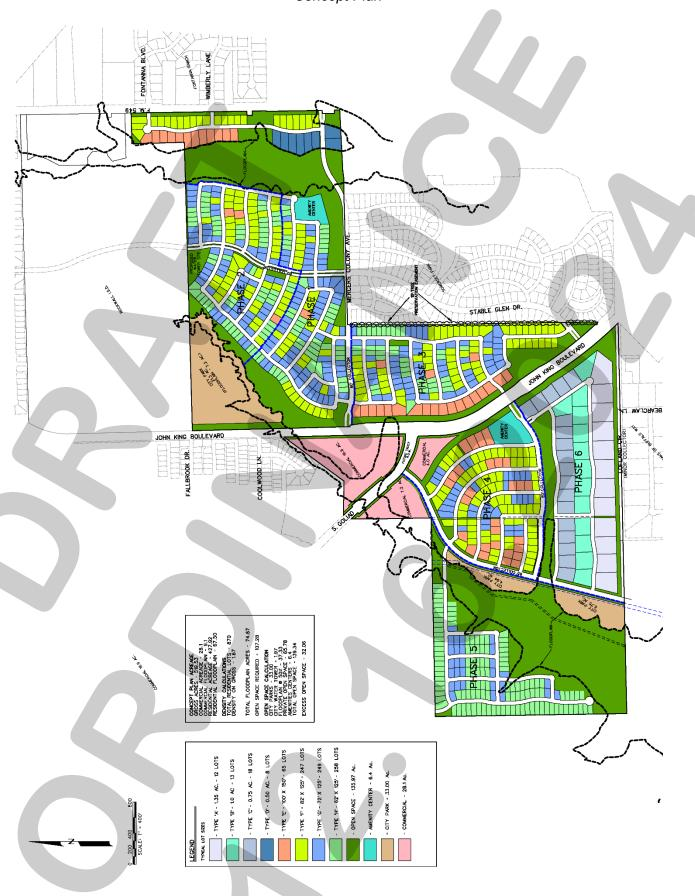


Exhibit 'D': Entry Signage and Trail Plan




Z2024-060 Zoning Change from AG to PD Ordinance No. 25-XX; PD-XX

Page 14

City of Rockwall, Texas

Exhibit 'E':
Amenity Centers



Z2024-060 Zoning Change from AG to PD Ordinance No. 25-XX; PD-XX

Page 15

## Density and Development Standards

- (1) <u>Permitted Uses</u>. Unless specifically provided by this Planned Development District ordinance, the following uses are permitted on the <u>Subject Property</u>:
  - (a) <u>Residential Land Uses</u>. Residential land uses shall be allowed only within the area designated for residential lots as depicted on the <u>Concept Plan</u> in <u>Exhibit</u> 'C' of this ordinance. These areas are limited to those uses permitted <u>by-right</u> or by Specific Use Permit (SUP) for the Single-Family 10 (SF-10) District, as stipulated by the <u>Permissible</u> <u>Use Charts</u> contained in Article 04, <u>Permissible Uses</u>, of the Unified Development Code (UDC).
  - (b) Non-Residential Land Uses. Non-residential land uses shall be allowed only within the area designated for Commercial land uses as depicted on the Concept Plan in Exhibit 'C' of this ordinance. These areas are limited to those uses permitted by-right or by Specific Use Permit (SUP) for the General Retail (GR) District as stipulated by the Permissible Use Charts contained in Article 04, Permissible Uses, of the Unified Development Code (UDC) and subject to the approval of a PD Development Plan and PD Site Plan in accordance with the Planned Development District regulations contained in Article 10, Planned Development District Regulations, of the Unified Development Code (UDC); however, the following uses are expressly prohibited:
    - ANIMAL BOARDING/KENNEL WITHOUT OUTSIDE PENS
    - ANIMAL HOSPITAL OR CLINIC
    - CONVENT, MONASTERY, OR TEMPLE
    - COMMERCIAL PARKING GARAGE
    - RESIDENCE HOTEL
    - MOTEL
    - CEMETERY/MAUSOLEUM
    - CONGREGATE CARE FACILITY/ELDERLY HOUSING
    - EMERGENCY GROUND AMBULANCE SERVICES
    - HOSPITAL
    - MORTUARY OR FUNERAL CHAPEL
    - TEMPORARY CARNIVAL, CIRCUS, OR AMUSEMENT
    - PORTABLE BEVERAGE SERVICE FACILITY
    - TEMPORARY CHRISTMAS TREE SALES LOT AND/OR SIMILAR USES
    - COPY CENTER
    - GARDEN SUPPLY/PLANT NURSERY
    - SELF SERVICE LAUNDROMAT
    - NIGHT CLUB, DISCOTHEQUE, OR DANCE HALL
    - RENTAL STORE WITHOUT OUTSIDE STORAGE AND/OR DISPLAY
    - RETAIL STORE WITH GASOLINE SALES THAT HAS MORE THAN TWO (2) DISPENSERS
    - TRADE SCHOOL
    - MINOR AUTO REPAIR GARAGE
    - SELF SERVICE CAR WASH
    - SERVICE STATION
    - MINING AND EXTRACTION OF SAND, GRAVEL, OIL AND/OR OTHER MATERIALS
    - ANTENNA DISH
    - COMMERCIAL FREESTANDING ANTENNA
    - HELIPAD
    - RAILROAD YARD OR SHOP
    - TRANSIT PASSENGER FACILITY

Z2024-060 Zoning Change from AG to PD Ordinance No. 25-XX; PD-XX

# **Exhibit 'F':**Density and Development Standards

(2) <u>Residential Lot Composition and Layout</u>. The lot layout and composition shall generally conform to the *Concept Plan* depicted in *Exhibit 'C'* and stated in *Table 1*, which is as follows:

**TABLE 1: LOT COMPOSITION** 

LOT TYPE	MINIMUM LOT SIZE	MINIMUM LOT SIZE	<b>DWELLING UNITS</b>	<b>DWELLING UNITS</b>
LOTTTE	(FT)	(SF)	(#)	(%)
Α	185' x 200'	65,340 SF	12	01.38%
В	185' x 200'	43,560 SF	13	01.49%
С	120' x 200'	32,670 SF	18	02.07%
D	100' x 200'	21,780 SF	8	00.92%
E	100' x 150'	12,000 SF	65	07.47%
F	82' x 125'	9,600 SF	247	28.39%
G	72' x 125'	8,640 SF	249	28.62%
Н	62' x 125'	7,440 SF	258	29.66%

Maximum Permitted Units:

870 100.00%

- (3) <u>Density and Dimensional Requirements</u>. Unless specifically provided by this Planned Development District ordinance, the development standards stipulated for the <u>Subject Property</u> shall be as follows:
  - (a) <u>Residential</u>. Except as modified by this Planned Development District ordinance, residential land uses on the <u>Subject Property</u> shall be required to meet the development standards for the Single-Family 10 (SF-10) District, as specified by Article 05, <u>District Development Standards</u>, of the Unified Development Code (UDC). The maximum permissible density for the <u>Subject Property</u> shall not exceed <u>1.675</u> dwelling units per gross acre of land; however, in no case should the proposed development exceed <u>870</u> units. All lots shall conform to the standards depicted in <u>Table 2</u>, which are as follows:

TABLE 2: LOT DIMENSIONAL REQUIREMENTS

Lot Type (see Concept Plan) ▶	A	В	С	D	E	F	G	Н
Minimum Lot Width (1)	185'	185'	120'	100'	100'	82'	72'	62'
Minimum Lot Depth	200'	200'	200'	200'	150'	125'	125'	125'
Minimum Lot Area (SF)	65,340	43,560	32,670	21,780	12,000	9,600	8,640	7,440
Minimum Front Yard Setback <sup>(2), (5)</sup> & (6)	30'	30'	30'	30'	30'	20'	20'	20'
Minimum Side Yard Setback <sup>(9)</sup>	15'	15'	15'	10'	10'	6'	6'	6'
Minimum Side Yard Setback (Adjacent to a Street) (2) & (	<sup>(5)</sup> 15'	15'	15'	15'	15'	15'	15'	15'
Minimum Length of Driveway Pavement (8)	20'	20'	20'	20'	20'	20'	20'	20'
Maximum Height <sup>(3)</sup>	35'	35'	35'	35'	35'	35'	35'	35'
Minimum Rear Yard Setback (4)	30'	30'	30'	10'	10'	10'	10'	10'
Minimum Area/Dwelling Unit (SF) (7)	3,500	3,500	3,200	3,200	3,200	2,800	2,800	2,750
Maximum Lot Coverage	40%	40%	50%	50%	50%	65%	65%	65%
Minimum Garage Parking Spaces	3	3	3	3	3	3	3	2

# General Notes:

- 1: Lots fronting onto curvilinear streets, cul-de-sacs and eyebrows may have the front lot width reduced by 20% as measured at the front property line provided that the lot width will be met at the Front Yard and Rear Yard Building Setback. Additionally, the lot depth on lots fronting onto curvilinear streets, cul-de-sacs and eyebrows may be reduced by up to ten (10) percent, but shall meet the minimum lot size for each lot type referenced in Table 1.
- <sup>2</sup>: The location of the *Front Yard Building Setback* as measured from the front property line.
- 3. The Maximum Height shall be measured to the eave or top plate (whichever is greater) of the single-family home.
- The location of the Rear Yard Building Setback as measured from the rear property line.
- 5: Sunrooms, porches, stoops, bay windows, balconies, masonry clad chimneys, eaves and similar architectural features may encroach beyond the *Front Yard Building Setback* by up to ten (10) feet for any property; however, the encroachment shall not exceed five (5) feet on *Side Yard Setbacks*. A sunroom is an enclosed room no more than 15-feet in width that has glass on at least 50% of each of the encroaching faces.

# Density and Development Standards

- 6: *J-Swing* or *Traditional Swing Garages* are permitted to encroach into the front yard building setback a maximum of five (5) feet.
- 7: Air-conditioned space.
- 8. No drive approach for a residential lot shall be situated to allow access on a collector or arterial roadway except as otherwise depicted on the concept plan for the two (2) lots fronting on to Mercer's Colony Avenue.
- 9: All Corner Lots that back to a lot that fronts onto the same street that the Corner Lot sides to (i.e. a Keystone Lot), shall have a side setback that is equal to the front setback of the fronting lot. In addition, no solid fence shall be situated within this setback.
  - (b) Non-Residential. Except as modified by this Planned Development District ordinance, the non-residential land uses on the Subject Property shall be required to meet the development standards stipulated by the General Overlay District Standards, General Commercial District Standards, and the standards required for the General Retail (GR) District as stipulated by Article 05, District Development Standards, of the Unified Development Code (UDC) for a property in a General Retail (GR) District. In addition, the Commercial area shall be designed to be pedestrian-oriented and easily accessible to the adjacent residential neighborhoods, and be constructed to be integrated with the adjacent uses, not be separated from them by screening walls or other physical barriers. This will be accomplished by creating paths from the adjacent development into the Commercial area and through the use of a 50-foot landscape buffer utilizing a berm and three (3) tiered screening (i.e. [1] a small to mid-sized shrub, [2] large shrubs or accent trees, and [3] canopy trees on 20-foot centers), and building design and other urban design elements to create compatibility with the surrounding residential neighborhood.
- (4) <u>Building Standards for Residential</u>. All residential development shall adhere to the following building standards:
  - (a) <u>Masonry Requirement</u>. The minimum masonry requirement for the exterior façade of all buildings shall be 100.00% (excluding dormers and walls over roof areas). For the purposes of this ordinance, the masonry requirement shall be limited to full width brick, natural stone, and cast stone. Cementitious fiberboard (e.g. HardiBoard or Hardy Plank) in a horizontal lap-siding, board-and-batten siding, or a decorative pattern (see examples below) may be used for up to 80.00% of the masonry requirement; however, administrative approval from the Director of Planning and Zoning may be requested for housing plans that utilize cementitous fiberboard in excess of 80.00% of the masonry requirement on a case-by-case basis.

FIGURE 1: EXAMPLES OF CEMENTITIOUS FIBERBOARD





# **Exhibit 'F':**Density and Development Standards

#### FIGURE 2: EXAMPLES OF BOARD AND BATTEN





FIGURE 3: EXAMPLES OF HORIZONTAL LAP





- (b) <u>Roof Pitch</u>. A minimum of an 8:12 roof pitch is required on all structures with the exception of dormers, sunrooms and porches, which shall have a minimum of a 4:12 roof pitch.
- (c) <u>Garage Orientation and Garage Doors</u>. This development shall adhere to the following garage design standards and orientation requirements:
  - (1) <u>Type 'A', 'B', 'C', 'D', 'E', 'F', & 'G' Lots</u>. The Type 'A', 'B', 'C', 'D', 'E', 'F', & 'G' Lots shall be oriented in a traditional swing (or j-swing) garage configuration -- where the two (2) car garage is stated facing the side property line and the driveway swings into the garage in a 'J' configuration. In a traditional swing (or j-swing) garage configuration, a second (single or double) garage door facing the street is permitted if it is behind the width of the double garage door in the traditional swing (or j-swing) configuration.
  - (2) <u>Type 'H' Lots</u>. A total of 67.44% or 174 of the *Type 'H' Lots* may have garage configurations that are oriented in a *Front Entry* garage configuration (*i.e. where the garage door faces the street*); however, the front façade of the garage shall be setback a minimum of five (5) feet behind the front façade of the primary structure and the font yard building setback shall increased to 25-feet. The remaining 32.56% or 84 of the *Type 'H' Lots* shall be oriented in a *traditional swing* (*or j-swing*) garage

# Density and Development Standards

configuration -- where the two (2) car garage is situated facing the side property line and the driveway swings into the garage in a 'J' configuration. In a traditional swing (or j-swing) garage configuration, a second (single or double) garage door facing the street is permitted if it is behind the width of the double garage door in the traditional swing (or j-swing) configuration.

All garage configurations not conforming to the aforementioned garage configurations shall meet the requirements stipulated by Article 09, *Parking and Loading*, of the Unified Development Code (UDC). In addition, the following architectural elements must be incorporated into all garage configurations: [1] carriage style hardware and lighting, [2] decorative wood doors or wood overlays on insulated metal doors, and [3] driveways must be constructed with ornamental stamped concrete brick pavers, broom finished, or salt finish. An example of a garage door meeting these standards is depicted in *Figure 4*.

FIGURE 4. EXAMPLES OF ENHANCED WOOD GARAGE DOOR



FIGURE 5: EXAMPLES OF UPGRADED FINISHES



DIVIDED BAYS



CARRIAGE HARDWARE



CEDAR CLADDING



ORNAMENTAL PAVING

... CONTINUED ON NEXT PAGE

# **Exhibit 'F':**Density and Development Standards

## FIGURE 6: EXAMPLES OF UPGRADED GARAGES









(5) <u>Anti-Monotony Restrictions</u>. The development shall adhere to the Anti-Monotony Matrix depicted in *Table 3* below (for spacing requirements see Figures 7 & 8 below).

# TABLE 3: ANTI-MONOTONY MATRIX

Lot Type	Minimum Lot Size	Elevation Features
Α	185' x 200'	(1), (2), (3), (4), (5)
В	185' x 200'	(1), (2), (3), (4), (5)
С	120' x 200'	(1), (2), (3), (4), (5)
D	100' x 200'	(1), (2), (3), (4), (5)
Е	100' x 150'	(1), (2), (3), (4), (5)
F	82' x 125'	(1), (2), (3), (4), (5)
G	72' x 125'	(1), (2), (3), (4), (5)
Н	62' x 125'	(1), (2), (3), (4), (5)

- (a) Identical brick blends or paint colors may not occur on adjacent (*side-by-side*) properties along any block face without at least five (5) intervening homes of differing materials on the same side of the street beginning with the adjacent property and six (6) intervening homes of differing materials on the opposite side of the street.
- (b) Front building elevations shall not repeat along any block face without at least five (5) intervening homes of differing appearance on the same side of the street and six (6) intervening homes of differing appearance on the opposite side of the street. The rear elevation of homes backing to open spaces, John King Boulevard, S. Goliad Street, FM-549, or Lofland Circle shall not repeat without at least five (5) intervening homes of differing appearance. Homes are considered to have a differing appearance if any of the following three (3) items deviate:

Z2024-060 Zoning Change from AG to PD Ordinance No. 25-XX; PD-XX

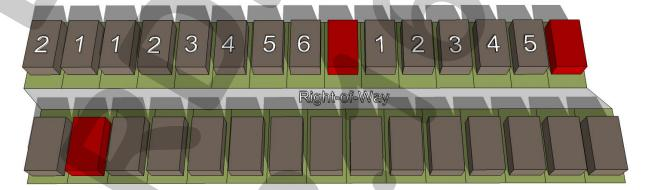
# Density and Development Standards

- (1) Number of Stories
- (2) Permitted Encroachment Type and Layout
- (3) Roof Type and Layout
- (4) Articulation of the Front Façade
- (5) Garage Orientation
- (c) Permitted encroachment (*i.e.* porches and sunroom) elevations shall not repeat or be the same along any block face without at least five (5) intervening homes of sufficient dissimilarity on the same side of the street beginning with the home adjacent to the subject property and six (6) intervening homes beginning with the home on the opposite side of the street.
- (d) Each phase of the subdivision will allow for a maximum of four (4) compatible roof colors, and all roof shingles shall be an architectural or dimensional shingle (3-Tab Roofing Shingles are prohibited).

<u>FIGURE 7.</u> PROPERTIES LINE UP ON THE OPPOSITE SIDE OF THE STREET. WHERE RED IS THE SUBJECT PROPERTY.



<u>FIGURE 8.</u> PROPERTIES DO NOT LINE UP ON OPPOSITE SIDE OF THE STREET. WHERE <u>RED</u> IS THE SUBJECT PROPERTY.




- (6) <u>Fencing Standards</u>. All individual residential fencing and walls shall be architecturally compatible with the design, materials and colors of the primary structure on the same lot, and meet the following standards:
  - (a) Front Yard Fences. Front yard fences shall be prohibited.

# Density and Development Standards

- (b) <u>Wood Fences</u>. All solid fencing shall be constructed utilizing standard cedar fencing materials (*spruce fencing is prohibited*) that are a minimum of ½-inch or greater in thickness. Fences shall be *board-on-board* panel fence that is constructed a minimum of six (6) feet in height and a maximum of eight (8) feet in height. Posts, fasteners, and bolts shall be formed from hot dipped galvanized or stainless steel. All cedar pickets shall be placed on the public side (*i.e. facing streets, alleys, open space, parks, and/or neighboring properties*). All posts and/or framing shall be placed on the private side (*i.e. facing towards the home*) of the fence. All wood fences shall be smooth finished, free of burs and splinters, and be stained and sealed on both sides of the fence. Painting a fence with oil or latex based paint shall be prohibited.
- (c) <u>Wrought Iron/Tubular Steel</u>. Lots located along the perimeter of roadways (i.e. John King Boulevard, S. Goliad Street, FM-549, or Lofland Circle), abutting open spaces, greenbelts and parks shall be required to install a wrought iron or tubular steel fence. Wrought iron/tubular steel fences can be a maximum of six (6) feet in height; however, all lots that back up to the proposed Water Tower Site -- as depicted in Exhibit 'C' of this ordinance -- shall be permitted to have wood fences in accordance with the requirements of Subsection (6)(b) above.
- (d) <u>Corner Lots</u>. Corner lot fences (*i.e.* adjacent to the street) shall provide masonry columns at 45-foot center spacing that beings at the rear property line corner and terminates ten (10) feet behind the front yard building setback line (see Figure 9). A maximum of six (6) foot board-on-board panel fence -- conforming to Subsection (6)(b) above -- shall be constructed between the masonry columns along the side and/or rear lot adjacent to a street. In addition, the fencing shall be setback from the side property line adjacent to a street a minimum of ten (10) feet. The property owner shall be required to maintain both sides of the fence.

FIGURE 9. TYPICAL ORNAMENTAL METAL FENCE WITH COLUMNS



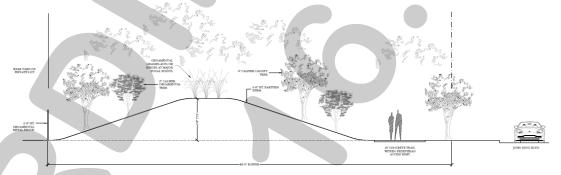
TYPICAL ORNAMENTAL METAL FENCE AND COLUMNS
ELEVATION

(e) <u>Solid Fences (including Wood Fences)</u>. All solid fences shall incorporate a decorative top rail or cap detailing into the design of the fence.

# Density and Development Standards

- (f) <u>Fence in Easements</u>. No fencing shall be constructed in or across the City of Rockwall's easements.
- (7) <u>Landscape and Hardscape Standards</u>.
  - (a) <u>Landscape</u>. Landscaping shall be reviewed and approved with the *PD Site Plan*. All *Canopy/Shade Trees* planted within this development shall be a minimum of four (4) caliper inches in size and all *Accent/Ornamental/Under-Story Trees* shall be a minimum of four (4) feet in total height. Any residential lot that sides or backs to a major roadway where wrought iron/tubular steel fencing is required, shall also be required to plant a row of shrubs adjacent to the wrought iron/tubular fence within the required 30-foot landscape buffer (*i.e. on the Homeowner's Associations' [HOAs'] property*). These shrubs shall be maintained by the Homeowner's Association (HOA).
  - (b) <u>Landscape Buffers</u>. All landscape buffers and plantings located within the buffers shall be maintained by the Homeowner's Association (HOA). Landscape buffers shall not be required to natural areas where staff determines that the existing landscaping achieves the desired aesthetic along the street frontage. This shall be determined at the time of site plan review. All trail locations shall generally be in accordance with *Exhibit 'D'* of this ordinance.
    - (1) <u>Landscape Buffer and Sidewalks (John King Boulevard)</u>. A minimum of an 80-foot landscape buffer shall be provided along John King Boulevard (*outside of and beyond any required right-of-way dedication*), and shall incorporate ground cover, an undulating *built-up* berm, and shrubbery along the entire length of the frontage. Berms shall have a minimum height of 48-inches each. In addition, three (3) canopy trees and four (4) accent trees shall be planted per 100-feet of linear frontage. A meandering ten (10) foot trail shall be constructed within the 80-foot landscape buffer.

FIGURE 10. TYPICAL CROSS SECTION OF LANDSCAPE BUFFER FOR JOHN KING BOULEVARD



(2) Landscape Buffer and Sidewalks (S. Goliad Street [SH-205]). A minimum of an 80-foot landscape buffer shall be provided along John King Boulevard and S. Goliad Street (outside of and beyond any required right-of-way dedication), and shall incorporate ground cover, an undulating built-up berm, and shrubbery along the entire length of the frontage. Berms shall have a minimum height of 48-inches each. In addition, three (3) canopy trees and four (4) accent trees shall be planted per 100-feet of linear frontage. A meandering eight (8) foot trail shall be constructed within the 80-foot landscape buffer.

## Density and Development Standards

- (3) <u>Landscape Buffer and Sidewalks (FM-549)</u>. A minimum of a 50-foot landscape buffer shall be provided along FM-549 for the residential property (*outside of and beyond any required right-of-way dedication*), and shall incorporate ground cover, an undulating *built-up* berm, and shrubbery along the entire length of the frontage. Berms shall have a minimum height of 48-inches each. In addition, three (3) canopy trees and four (4) accent trees shall be planted per 100-feet of linear frontage. A meandering eight (8) foot trail shall be constructed within the 50-foot landscape buffer. All residential lots backing to FM-549 shall also incorporate an additional row of evergreen shrubs adjacent to the wrought-iron fencing along the rear property lines.
- (4) <u>Landscape Buffer and Sidewalks (Perimeter Minor Collectors)</u>. A minimum of a 30-foot landscape buffer shall be provided along all *Perimeter Minor Collectors* where residential lots do not front the *Minor Collector*. This landscape buffer shall incorporate one (1) canopy tree and one (1) accent tree per 50-linear feet along the entire adjacency. A meandering eight (8) foot trail shall be constructed within the 30-foot landscape buffer.
- (5) <u>Landscape Buffer and Sidewalks (Minor Collectors with the Exception of Stable Glen Drive)</u>. A minimum of a ten (10) foot landscape buffer shall be provided along all *Minor Collectors* where residential lots do not front the *Minor Collector*. This landscape buffer shall incorporate one (1) canopy tree and one (1) accent tree per 50-linear feet along the entire adjacency. A meandering five (5) foot sidewalk shall be constructed within the ten (10) foot landscape buffer.
- (6) <u>Landscape Buffer and Sidewalks (Lofland Circle)</u>. A minimum of a 50-foot landscape buffer shall be provided along Lofland Circle across from the existing residential lots in the Oaks of Buffalo Way subdivision after which point the landscape buffer may be reduced to ten (10) feet. The segment of landscape buffer that is required to be 50-feet wide shall incorporate a minimum of a 48-inch berm and a five (5) foot meandering sidewalk along the entire landscape buffer. The entire landscape buffer along Lofland Circle shall incorporate a solid living screen utilizing evergreen trees either Eastern Red Cedar or Leland Cypress unless otherwise approved by the Planning and Zoning Commission at the time of PD Site Plan --, a minimum of four (4) caliper inches in size, that will be planted on ten (10) foot centers; however, the existing tree line may be used to meet the requirements of this section.
- (7) <u>Commercial Landscape Buffer (Adjacent to Residential Properties)</u>. A minimum of a 50-foot landscape buffer with a minimum of a 48-inch continuous *built-up* berm and three (3) tiered screening (i.e. [1] a small to mid-sized shrub, [2] large shrubs or accent trees, and [3] canopy trees on 20-foot centers) shall be provided on commercial properties that have direct adjacency to residential properties as generally depicted in *Exhibit* 'C' of this ordinance.
- (8) <u>Landscape Screening in the Western Triangle South of Stable Glen Drive (Adjacent to the Somerset Park Subdivision)</u>. In order to create a solid living screen adjacent to the homes in the Somerset Park Subdivision that will back to the proposed open space on the west side of SH-205 (i.e. south of Stable Glen Drive) a solid living screen utilizing evergreen trees -- either Eastern Red Cedar or Leland Cypress unless otherwise approved by the Planning and Zoning Commission at the time of

# Density and Development Standards

PD Site Plan --, a minimum of four (4) caliper inches in size, will be planted on ten (10) foot centers along the entire adjacency.

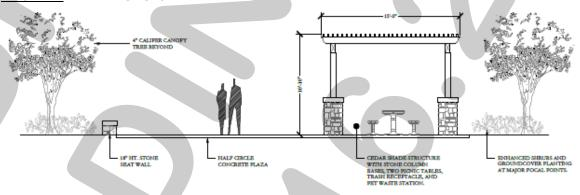
- (9) <u>Tree Preservation Easement (Adjacent to the Somerset Park Subdivision)</u>. A minimum of a 20-foot <u>Tree Preservation Easement</u> shall be provided along the western boundary of Phase 3 adjacent to the Somerset Park Subdivision in the location depicted on the <u>Concept Plan</u> contained in <u>Exhibit</u> 'C' of this ordinance. This <u>Tree Preservation Easement</u> shall be dedicated on the approved subdivision plat, and is intended to protect all existing trees that are a minimum of three (3) caliper inches or greater. Trees greater than three (3) caliper inches in size may be removed after the property owner requests the removal from the City of Rockwall, and the City of Rockwall determines that the tree is damaged, diseased, or poses a risk to persons or property. All trees removed without the approval of the City of Rockwall shall be in violation of Article 09, <u>Tree Preservation</u>, of the Unified Development Code (UDC) and subject to any penalties outline in this <u>Article</u>.
- (c) <u>Street Trees</u>. The Homeowner's Association (HOA) shall be responsible for the maintenance of all street trees and will be required to maintain a minimum of 14-feet vertical clearance height for any trees overhanging a public right-of-way. Street trees shall be planted a minimum of five (5) feet from public water, sanitary sewer and storm lines. All street trees shall be reviewed with the *PD Site Plan*.
- (d) <u>Residential Lot Landscaping</u>. Prior to the issuance of a Certificate of Occupancy (CO), any residential lots depicted on *Exhibit 'C'* shall be landscaped with a minimum of two (2), four (4) inch caliper canopy trees (as measured per Article 08, Landscape and Fence Standards, of the Unified Development Code [UDC]) within the front yard. In addition, corner lots shall be required to add a minimum of two (2), four (4) inch caliper canopy trees (as measured per Article 08, Landscape and Fence Standards, of the Unified Development Code [UDC]) within the side yard facing the street.
- (e) <u>Irrigation Requirements</u>. Irrigation shall be installed for all required landscaping located within detention areas, common areas, landscape buffers, and/or open space. Irrigation installed in these areas shall be designed by a Texas licensed irrigator or landscape architect and shall be maintained by the Homeowner's Association (HOA).
- (f) <u>Hardscape</u>. Hardscape plans indicating the location of all sidewalks and trails shall be reviewed and approved with the *PD Site Plan*.
- (8) <u>Street</u>. All streets (excluding drives, fire lanes and private parking areas) shall be built according to City street standards.
- (9) <u>Lighting</u>. Light poles shall not exceed 20-feet in total height (i.e. base and lighting standard). All fixtures shall be directed downward and be positioned to contain all light within the development area.
- (10) <u>Sidewalks</u>. All sidewalks adjacent to a street shall be a maximum of two (2) feet inside the right-of-way line and be a minimum of five (5) feet in overall width.
- (11) <u>Buried Utilities</u>. New distribution power-lines required to serve the <u>Subject Property</u> shall be placed underground, whether such lines are located internally or along the perimeter of the <u>Subject Property</u>, unless otherwise authorized by the City Council. Temporary power-lines

# Density and Development Standards

constructed across undeveloped portions of the *Subject Property* to facilitate development phasing and looping may be allowed above ground, but shall not be considered existing lines at the time the area is developed, and if they are to become permanent facilities, such lines shall be placed underground pursuant to this paragraph. Franchise utilities shall be placed within a ten (10) foot public utility easement behind the sidewalk, between the home and the property line.

- (12) <u>Open Space/Public Park</u>. The development shall consist of a minimum of 20.00% open space (or a minimum of 108.066-acres -- as calculated by the formula stipulated in the Comprehensive Plan), and generally conform to the Concept Plan contained in Exhibit 'C' of this ordinance.
- (13) <u>Amenity Center</u>. Amenity centers shall be constructed in generally the same areas as depicted in *Exhibit 'C'* of this ordinance and generally in accordance with the images depicted in *Exhibit 'E'* of this ordinance, and shall be maintained by the Homeowner's Association (HOA). The design and layout of the two (2) amenity centers shall be approved with the *PD Site Plan*.
- (14) <u>Trails</u>. A concrete trail system shall be constructed generally in the same location as the trail system depicted in *Exhibit 'D'* of this ordinance, and shall provide connectivity to the proposed parks.
- (15) <u>Trail Rest Stop</u>. A trail rest stop shall be constructed at the location as depicted in *Exhibit 'D'* of this ordinance and shall include a rest bench, shade structure, and bike repair station. The final design of the trail rest stop shall generally conform with *Figures 11 & 12*.

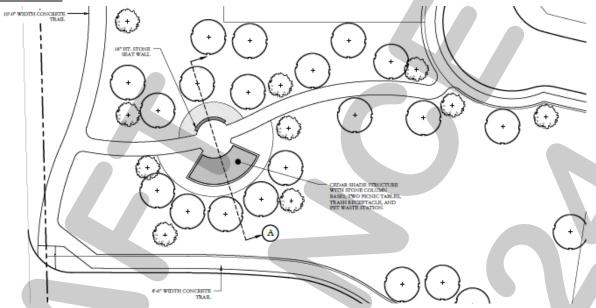
FIGURE 11. TRAIL REST STOP



... Continued on Next Page

**Exhibit 'F':**Density and Development Standards

FIGURE 12. TRAIL REST STOP PLAN



(16) <u>Neighborhood Signage and Enhancements</u>. Permanent subdivision identification signage shall be required at all major entry points for the proposed subdivision. Final design and location of any entry features shall be reviewed and approved with the *PD Site Plan*. The developer shall provide enhanced landscaping areas at all entry points to the *Subject Property*. The final design of these areas shall be provided on the *PD Site Plan*; however, they should generally conform with *Figures 13, 14 & 15*.

FIGURE 13. MAIN ENTRY SIGNAGE






FIGURE 14. SECONDARY ENTRY SIGNAGE



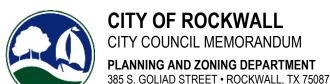
Z2024-060 Zoning Change from AG to PD Ordinance No. 25-XX; PD-XX

**Exhibit 'F':**Density and Development Standards

# FIGURE 15. ENCLAVE ENTRY SIGNAGE



- (17) <u>Homeowner's Association (HOA)</u>. A Homeowner's Association (HOA) shall be created to enforce the restrictions established in accordance with the requirements of Section 38-15 of the Subdivision Regulations contained within the Municipal Code of Ordinances of the City of Rockwall. The HOA shall also maintain all private neighborhood parks, trails, open space and common areas (including drainage facilities), detention and drainage easements, floodplain areas, irrigation, landscaping, screening fences and neighborhood signage associated with this development. These areas are required to be delineated on the PD Site Plan.
- (18) <u>Variances</u>. The variance procedures and standards for approval that are set forth in the Unified Development Code (UDC) shall apply to any application for variances to this ordinance.



PHONE: (972) 771-7745 • EMAIL: PLANNING@ROCKWALL.COM

TO: Mayor and City Council
CC: Mary Smith, City Manager

Joey Boyd, Assistant City Manager

FROM: Ryan Miller, Director of Planning and Zoning

**DATE:** December 16, 2024

**SUBJECT:** Amendment to Article III, *Impact Fee Regulations*, of Chapter 38, *Subdivisions*, of the Municipal

Code of Ordinances

In accordance with Chapter 395 of the Texas Local Government Code, the City Council recently adopted Ordinance No. 24-41, which codified the updated Land Use Assumptions, Capital Improvements Plans, and impact fee collection rates for water, wastewater, and roadway impact fees. As part of this update -- and in response to recently adopted changes to the Texas Local Government Code approved with the 88th Legislative Session --, staff has also been in the process of reviewing, restructuring, and rewriting Article III, Impact Fee Regulations, of Chapter 38, Subdivisions, of the Municipal Code of Ordinances. The current Article was originally adopted as part of the 1982 Municipal Code of Ordinances and was amended on July 16, 1990 by Ordinance No. 90-22 for the purpose of establishing water and wastewater impact fees. On April 21, 2008, this section of the code was again amended by Ordinance No. 08-21 for the purpose of establishing roadway impact fees. These sections were adopted at different times, and were incorporated into two (2) different divisions of the code. Due to the overlapping content, staff has merged these divisions together to stream line the Article. In addition, staff included process and procedural changes to better account for how the City's development process has changed over the past 30years, and how the City currently collects impact fees. Staff should note, that both the City's consultant -- Freese and Nichols, Inc. -- and the City Attorney have reviewed the proposed amendments, and have provided input and changes that have been incorporated into the attached draft ordinance. Staff is now bringing the proposed draft ordinance forward for the City Council's consideration. For comparison purposes staff has also included a copy of the current impact fee ordinance. Should the City Council have any questions or concerns, staff and the City Attorney will be available at the City Council meeting on December 16, 2024.

# ARTICLE III. IMPACT FEE REGULATIONS [PROPOSED]

# **SECTION 38-103. PURPOSE.**

The purpose of this *Article* is intended to assure the provision of adequate public facilities (*i.e.* water, wastewater, and roadway facilities) needed to serve a new development in the City of Rockwall by requiring that each development pay its fair share of the costs of such improvements necessitated by and attributable to such new development.

#### **SECTION 38-104. AUTHORITY.**

This Article is adopted pursuant to Chapter 395, Financing Capital Improvements Required by New Development in Municipalities, Counties, and Certain Other Local Governments, of the Texas Local Government Code (TLGC). The provisions of this Article shall not be construed to limit the power of the City of Rockwall to utilize other methods authorized under the laws of the State of Texas or pursuant to other municipal powers to accomplish the purposes set forth in this Article, whether in substitution or in conjunction with this Chapter. Guidelines may be developed by ordinance, resolution, or otherwise to implement and administer this Article.

#### SECTION 38-105. DEFINITIONS.

When the following words, terms, and phrases are used in this *Article* they shall have the following meanings ascribed to them (except where the context clearly indicates a different meaning):

- (1) <u>Assessment</u>. An Assessment is the determination of the amount of the maximum *Impact Fee* per service unit that can be imposed on new development pursuant to this *Article*.
- (2) <u>Capital Improvement</u>. A Capital Improvement is any of the following facilities with a life expectancy of three (3) or more years that are owned and operated by or on the behalf of the City of Rockwall:
  - (a) Water supply, treatment and distribution facilities.
  - (b) Wastewater collection and treatment facilities.
  - (c) Stormwater, drainage and flood control facilities (whether or not they are located within the service area).
  - (d) Roadway facilities.
- (3) <u>Capital Improvements Plan</u>. A Capital Improvements Plan is a plan contemplated by the ordinance that identifies capital improvements or facility expansions for which *Impact Fees* are paid.
- (4) City. City shall mean the City of Rockwall, Texas.
- (5) City Council. City Council shall mean the City Council of the City of Rockwall, Texas.
- (6) <u>Credit</u>. A Credit is a reduction in the amount of an *Impact Fee* for a new development, either by a decrease in the number of service units attributable to such development or a decrease in the amount of an *Impact Fee* otherwise due, that results from the contribution of land, improvements or funds to construct a system improvement in accordance with the City's subdivision and development regulations, policies, or requirements.
- (7) <u>Facility Expansion</u>. A <u>Facility Expansion</u> is the expansion of the capacity of an existing facility that serves the same function as an otherwise necessary new capital improvement, in order that the existing facility may serve new development. The term does <u>not</u> include the repair, maintenance, modernization or expansion of an existing facility to serve existing development.
- (8) <u>Final Plat Recordation</u>. Final Plat Recordation indicates the point at which the applicant has complied with all conditions of approval and the subdivision plat has been filed of record in Rockwall County.
- (9) <u>Impact Fee</u>. A charge or assessment imposed as set forth in this <u>Article</u> against a new development in order to recoup costs of capital improvements or facility expansions identified in the Capital Improvements Plan and necessitated by and attributable to the new development. The term does <u>not</u> include:
  - (a) Required dedications of land for public parks or payments in lieu thereof.

- (b) Dedication of rights-of-way or easements or construction or dedication of on-site or off-site water distribution, wastewater collection, drainage facilities, streets, sidewalks, or curbs if the dedication or construction is required by a valid ordinance and is necessitated by and attributable to the new development.
- (c) Lot or acreage fees or pro-rata fees to be placed in trust funds for the purpose of reimbursing developers for oversizing or constructing water or wastewater mains or lines.
- (d) Other pro-rata fees for reimbursement of water or wastewater mains or lines extended by the City of Rockwall.
- (10) <u>Land Use Assumptions</u>. Land Use Assumptions are the projections of population and employment growth and associated charges in land use, densities and intensities adopted by the City of Rockwall, as may be amended from time to time, upon which the Capital Improvements Plans are based.
- (11) <u>Land Use Equivalency Table</u>. The table that converts demand for capital improvements generated by various land uses to numbers of service units, as may be amended from time-to-time. The <u>Land Use Equivalency Table</u> may be incorporated in a schedule of <u>Impact Fee Rates</u>.
- (12) <u>New Development</u>. A New Development is a project involving the construction, reconstruction, redevelopment, conversion, structural alteration, relocation, or enlargement of any structure, or any use or extension of land, which has the effect of increasing the requirements for capital improvements or facility expansions, measured by the number of service units to be generated by such activity, and which requires either the approval and filing with the county in which the property is located on a subdivision plat pursuant to these subdivision regulations or the issuance of a building permit, and which has not been exempted from these regulations by the provisions provided in this *Chapter*.
- (13) Off-Site. A facility or expansion that is now a Site-Related Facility (see Site-Related Facility).
- (14) <u>Property Owner</u>. Any person, corporation, legal entity or agent there of having a legal or equitable interest in the land for which an *Impact Fee* becomes due. The term *Property Owner* includes the developer for the new development.
- (15) <u>Proportionality</u>. Proportionality means that the impact fees imposed on a new development shall be reasonably related to the demand for public facilities generated by that development and shall not exceed the cost of providing the necessary public facilities to serve the development, as identified in the Capital Improvements Plans, in compliance with Chapter 395, *Financing Capital Improvements Required by New Development in Municipalities*, Counties, and Certain Local Governments, of the Texas Local Government Code (TLGC) [see <u>Section 38-9(5)</u>].
- (16) <u>Recoupment</u>. The imposition of an <u>Impact Fee</u> to reimburse the City of Rockwall for capital improvements or facility expansions, which the City has previously oversized to serve new development.
- (17) <u>Roadway (or Roadway Facilities)</u>. A Roadway or Roadway Facilities shall be any principal, major or minor arterial or collector designated in the City of Rockwall's adopted *Master Thoroughfare Plan*, as may be amended from time-to-time. The term *Roadway* also includes any thoroughfare designated as a numbered highway on the official Federal and/or State Highway System, to the extent that the City incurs capital improvement costs for such facilities.
- (18) <u>Service Area</u>. The area within the City of Rockwall and/or the City's Extraterritorial Jurisdiction (ETJ), as identified in the *Land Use Assumptions*, to be served by the capital improvements or facilities expansions specified in the *Capital Improvements Plan*, except for *Roadway Facilities Service Area* means any one of the individual *Service Areas* with the City of Rockwall's corporate boundaries as identified in the *Land Use Assumptions* and *Capital Improvements Plan*.
- (19) <u>Service Unit</u>. The standardized measure of consumption, use, generation or discharge attributable to an individual unit of development, calculated in accordance with the generally accepted engineering and/or planning standards, as indicated in the *Land Use Equivalency Tables* located in the *Study* (see *Study*).
- (20) <u>Site-Related Facilities</u>. An improvement or facility which is for the primary use or benefit of a new development and/or which is for the primary purpose of safe and adequate provision of roadway, water, or wastewater facilities to serve the new development, and which is not included in the *Capital Improvements Plan* and for which the property owner is solely responsible under subdivision or other applicable regulations or which is located at least partially on the subdivision plat which is being considered for *Impact Fee Assessment*. Site-Related Facilities include that portion of an off-site water or wastewater main, equivalent to a standard size water or wastewater main, which is necessary to connect and serve any new development per the City's standards and of which has not been included in the City's *Impact Fee Capital Improvements Plan*.
- (21) <u>Study</u>. The Study shall mean the most recently adopted Roadway Impact Fee Update and the most recently adopted Water & Wastewater Impact Fee Update as referenced in this Article.
- (22) <u>Subdivision Plat</u>. Any type of Subdivision Plat required by law to be filed with Rockwall County, including but not limited to, a Final Plat, Replat, and/or Amending Plat, but excluding Preliminary Plat and/or Vacating Plat.

- (23) <u>System Facility</u>. A capital improvement or facility expansion, which is designated in the *Capital Improvements Plan* and which is not a *Site-Related Facility*. The term *System Facility* includes any improvement which is located off-site, or within or on the perimeter of the development site.
- (24) <u>Utility Connection</u>. The authorization to install a meter for connecting a new development to the City of Rockwall's water system or wastewater system.
- (25) <u>Wastewater Facility</u>. A wastewater interceptor or main, lift station or other facility or improvement for providing wastewater collection and treatment included within the City of Rockwall's collection system for wastewater. Wastewater facility includes -- but is not limited to -- land, easements or structures associated with such facilities. Wastewater Facility excludes a Site-Related Facility.
- (26) <u>Water Facility</u>. A water interceptor or main, pump station, storage tank or other facility or improvement used for providing water supply, treatment and distribution service included within the City's water storage and distribution system. Water Facility includes -- but is not limited to -- land, easements or structures associated with such facilities. Water facility excludes <u>Site-Related Facility</u>.
- (27) Water Meter. A device for measuring the flow of water to a development, whether for domestic or for irrigation purposes.

## **SECTION 38-106. APPLICABILITY.**

- (1) <u>Water and Wastewater Impact Fees</u>. The provisions of this *Article* regarding water and wastewater impact fees shall apply to all new development or redevelopment -- when increasing the impact of an existing development -- within the corporate boundaries of the City of Rockwall and its Extraterritorial Jurisdiction (ETJ). No new development shall be exempt from the assessment of impact fees pursuant to this ordinance.
- (2) <u>Roadway Impact Fees</u>. The provisions of this Article regarding roadway impact fees shall apply to all new development or redevelopment -- when increasing the impact of an existing development -- within the corporate boundaries of the City of Rockwall, not including the Extraterritorial Jurisdiction (ETJ).

#### SECTION 38-107. LAND USE ASSUMPTIONS REPORT.

The <u>2019 Land Use Assumptions for Impact Fees Report</u> has been reviewed, evaluated, updated, and revised, and the City Council finds that the land use assumptions contained in the <u>2024 Land Use Assumptions for Impact Fees Report</u> are hereby adopted and approved (see <u>Ordinance No. 24-41</u>). These assumptions may be revised by the City Council in accordance with procedures set forth in Chapter 395, *Financing Capital Improvements Required by New Development in Municipalities, Counties, and Certain Local Governments*, of the Texas Local Government Code (TLGC).

## **SECTION 38-108. CAPITAL IMPROVEMENTS PLAN.**

The official Capital Improvements Plans for roadway, water, and wastewater impact fees shall be those last reviewed, evaluated, updated and revised in accordance with the provisions of this Article and the requirements of Chapter 395, Financing Capital Improvements Required by New Development in Municipalities, Counties, and Certain Local Governments, of the Texas Local Government Code (TLGC). Furthermore, the City Council finds that the Capital Improvements Plans as set forth in Exhibits 'C' & 'D' of Ordinance No. 24-41 are hereby adopted and approved as the official Capital Improvements Plans for the City of Rockwall. The Capital Improvements Plans may be amended from time-to-time, pursuant to the procedures in Section 38-119.

#### SECTION 38-109. IMPACT FEE SERVICE AREAS.

- (1) <u>Water and Wastewater Impact Fee Service Area</u>. The water and wastewater service area shall be composed of the land within the corporate limits of the City of Rockwall and the City's Extraterritorial Jurisdiction (ETJ) as depicted in the Land Use Assumptions Report referenced in <u>Section 38-107</u>. The boundaries of the Water and Wastewater Service Area may be amended from time-to-time, pursuant to the procedures in <u>Section 38-119</u>.
- (2) <u>Roadway Impact Fee Service Areas</u>. There shall be four (4) roadway service areas composed of land within the corporate limits of the City of Rockwall as depicted in the <u>Land Use Assumptions Report</u> referenced in <u>Section 38-107</u>. The boundaries of the <u>Roadway Service Areas</u> may be amended from time-to-time, or new roadway service areas may be delineated, pursuant to the procedures in <u>Section 38-119</u>.

## SECTION 38-110. ASSESSMENT AND COLLECTION SCHEDULES.

The previously adopted impact fees for roadway, water, and wastewater have been reviewed, evaluated, updated and revised, and the City Council finds that:

- (1) Roadway Impact Fees. The adopted and approved impact fee assessment and collection rate for roadways shall be as follows:
  - (a) Schedule 1: Roadway Impact Fee Assessment. The following schedule is for roadway impact fee assessment.

SERVICE AREA	COST PER SERVICE UNIT
1	\$3,842.00
2	\$4,212.00
3	\$4,266.00
4	\$4,778.00

(b) Schedule 2: Roadway Impact Fee Collection. The following schedule is for roadway impact fee collection.

			COLLECTION RATES	3	
SERVICE AREA	RESIDENTIAL	COMMERCIAL	OFFICE	INDUSTRIAL	INSTITUIONAL
1	\$1,345.00	\$1,921.00	\$1,345.00	\$1,537.00	\$1,345.00
2	\$1,345.00	\$1,921.00	\$1,345.00	\$1,537.00	\$1,345.00
3	\$1,345.00	\$1,921.00	\$1,345.00	\$1,537.00	\$1,345.00
4	\$1,345.00	\$1,921.00	\$1,345.00	\$1,537.00	\$1,345.00

- (2) <u>Water and Wastewater Impact Fees</u>. The adopted and approved impact fee assessment and collection rate for water and wastewater shall be as follows:
  - (a) <u>Schedule 3: Maximum Water and Wastewater Impact Fees.</u> The following schedule is the maximum impact fees per Single-Family Living Unit Equivalent (SFLUE) for water and wastewater facilities. The below impact fees per service unit depicted in each column also apply to new developments that were unplatted and which did not require platting at the time of development within the period listed.

	L	LAND PLATTED			
	07/16/1990 & 06/02/2008 <sup>(1)</sup>	06/02/2008 & 10/20/2014	10/20/2014 & 11/04/2019	11/05/2019 & 10/07/2024	AFTER 10/07/2024
WATER (PER SFLUE)	\$848.00	\$4,229.03	\$3,111.05	\$3,139.04	\$3,960.37
WASTEWATER (PER SFLUE)	\$3,340.00	\$783.49	\$2,472.58	\$4,820.01	\$6,498.41

#### NOTES

(b) Schedule 4: Impact Fees to be Paid Per Service Unit for Water and Wastewater Facilities.

	PER LIVING UNIT EQUIVALENT (%" WATER METER)
WATER FACILITIES	\$1,980.19
WASTEWATER FACILITIES	\$3,249.21

# SECTION 38-111. IMPACT FEES AS A CONDITION OF APPROVAL OF NEW DEVELOPMENT AND ISSUANCE OF A PERMIT.

A Subdivision Plat for new development -- inside or outside the corporate boundaries of the City -- shall <u>not</u> be released for filing with Rockwall County without the assessment of the applicable *Impact Fees* pursuant to this *Article*. In cases where no *Subdivision Plat* is submitted to the City of Rockwall for new development -- inside or outside the corporate boundaries of the City --, no application for a utility connection shall be approved and/or building permit or Certificate of Occupancy (CO) issued without the assessment of the applicable *Impact Fees* pursuant to this *Article*. In addition, for all new development -- inside or outside the corporate boundaries of the City -- no utility connection shall be approved and/or building permit or Certificate of Occupancy (CO) issued until the property owner or owners has paid the applicable impact fees imposed by and calculated in accordance with the requirements of this *Article* or as remedied by contract for payment by other financing mechanisms as approved by the City of Rockwall and executed by all parties.

#### SECTION 38-112. ASSESSMENT OF IMPACT FEES.

<sup>(1)</sup> For non-residential uses, assessment was expressed as SFLUEs per acre: 2.11 SFLUE/acre for water impact fees and 2.17 SFLUE/acre for wastewater impact fees, within the period listed.

- (1) The assessment of *Impact Fees* for any new development shall be calculated at the time of *Final Plat* approval. In cases where no subdivision plat is necessary -- pursuant to the requirements of this Chapter --, assessment of *Impact Fees* shall occur at the time an application is made for a building permit or utility connection, whichever occurs first. For the purposes of phasing in the application of this *Article*, *Final Plats* that have been approved -- either through action by the City or failure to act by the City -- on or before the effective date of the ordinance from which this *Article* is derived, the assessment of *Impact Fees* for the new development to which the *Final Plat* applies shall be calculated and made in accordance with the *Impact Fee* requirements existing prior to the adoption of the ordinance from which this *Article* is derived.
- (2) Following the initial assessment of *Impact Fees* pursuant to Subsection (1) of this section, the amount of the impact fee assessment per service unit for the development cannot be increased, unless the owner proposes to change the approved development or building size through the submission of a new application for *Subdivision Plat* or other development application that results in approval of additional service units, in which case the *Impact Fee Rate* will be reassessed for increased meter size or additional meters or service units at the *Impact Fee Rate* that is then in effect.
- (3) Following the submittal of any Subdivision Plat that results in an increase in the number of service units, a new assessment shall be made in accordance with Subsections (1) & (2) of this section.
- (4) Approval of an Amending Plat pursuant to Subsection 38-7(8), Amending Plats, of this Chapter is not subject to reassessment for an Impact Fee.
- (5) Following the lapse or expiration of a Subdivision Plat that has been approved in accordance with Subsection 38-7(4), Final Plats or Subsection 38-7(7), Replats, of this Chapter, or a Subdivision Plat deemed to be approved due to the City of Rockwall's failure to act, pursuant to the Texas Local Government Code and this Chapter, a new assessment shall be performed at the time of new Subdivision Plat approval in accordance with this Article.

#### **SECTION 38-113. COMPUTATION OF IMPACT FEES.**

- (1) At the time of Subdivision Plat approval, or at the time a request for a utility connection for a property in the City's corporate limits or Extraterritorial Jurisdiction (ETJ) is made -- for which a Subdivision Plat was not submitted to the City -- for all new developments, the City shall compute the Impact Fees due for the new development in the following manner:
  - (a) The amount of each type of impact fee due (*i.e.* roadway, water, and wastewater) shall be determined by multiplying the number of each type of service units generated by the new development by the impact fee due for each type of service unit in the applicable service areas as set forth by <u>Section 38-110</u> and the ordinance from which this *Article* is derived.
  - (b) The amount of each *Impact Fee* due shall be reduced by any allowable credits for that category of capital improvements in the manner provided by Section 38-115.
- (2) Whenever a property owner proposes to increase the number of service units for a new development, the additional *Impact Fees* collected for such new service units shall be determined by using the amount of *Impact Fee* per service unit in <u>Section 38-10</u>, and such additional fee shall be collected at the time of issuance of a new building permit. For an area in the City's Extraterritorial Jurisdiction (ETJ) for which a *Subdivision Plat* was not required to be submitted to the City, the additional fee shall be collected prior to or at the time of enlargement of the connection to the City's existing system.

#### SECTION 38-114. COLLECTION METHOD FOR IMPACT FEES.

Impact fees shall be collected at the time the City of Rockwall issues a building permit for new development inside the City's corporate limits, or at the time of application for an individual meter connection to the utility system for property outside the City's corporate limits in the City's Extraterritorial Jurisdiction (ETJ), unless an agreement with the City has been executed providing for a different time of payment.

## SECTION 38-115. CREDITS AGAINST IMPACT FEES.

- (1) The City of Rockwall shall credit the contribution of land, improvements, or funding for the construction of any system facility that is required or agreed to by the City, pursuant to the rules established in this section or pursuant to the administrative guidelines promulgated by the City of Rockwall. The credit shall be associated with a subdivision plat or other detailed plan for development for the property that is to be served by the capital improvements and/or expansion facility.
- (2) All credits against *Impact Fees* shall be subject to the following limitations and shall be granted based on this *Article*, and any additional administrative guidelines that may be adopted by the City of Rockwall.

- (a) No credit shall be given for the dedication or construction of site-related facilities.
- (b) No credit shall exceed an amount equal to the assessed *Impact Fee*.
- (c) The unit costs used to calculate credits may be those assumed for the capital improvements or expansion facilities.
- (d) No credit shall be given for capital improvements or expansion facilities which are not identified on the *Capital Improvements Plans*, unless the capital improvement or expansion facility is included in the *Master Thoroughfare Plan*, and the City agrees that such improvement supplies capacity to new developments other than the development paying the *Impact Fee* and provisions for credits are incorporated into a *Credit Agreement* pursuant to Subsection (6) of this section.
- (e) In no event will the City of Rockwall grant a credit when no *Impact Fees* can be collected pursuant to this *Article* or for any amount exceeding the total *Impact Fees* due for the development, unless expressly agreed to in writing by the City of Rockwall.
- (f) Credits for system facilities dedicated to and accepted by the City of Rockwall for a development prior to the effective date of the ordinance from which this *Article* is derived shall be prorated among the total number of service units within such development, including existing service units, and shall be further reduced by the amount of any participation funds received from the City.
- (g) The City of Rockwall may participate in the costs of a system improvement to be dedicated to the City, including costs that exceed the amount of the *Impact Fees* due for the development, in accordance with the policies and rules established by the City. The amount of any credit for construction of a system facility shall be reduced by the amount of any participation funds received from the City.
- (3) <u>Process for Requesting Credits</u>. An applicant or developer of a new development must apply for a credit against *Impact Fees* due for the development either [1] at or before the time the *Impact Fee* is assessed in accordance with <u>Section 38-112</u>, or [2] at a different time agreed to by the City. To request a credit against *Impact Fees* due, the applicant or developer shall file a petition for credits with the City in writing. The contents of such petition shall be established by administrative guidelines.
- (4) Methods for Applying Credits. A credit associated with a new development shall be applied against an Impact Fee in the following manner:
  - (a) For single-family, townhome, or duplex lots in a new development consisting only of single-family, townhome, or duplex residential development where one (1) residential unit is proposed to be established on one (1) residential lot, such credit shall be prorated equally among such lots, to be applied at the time of application for a building permit for each lot, against *Impact Fees* to be collected at the time the building permit is issued.
  - (b) For all types of new development other than those listed in Subsection (4)(a) above -- including those involving mixed use developments -- the credit applicable to the new development shall be applied to the *Impact Fee* due at the time the building permit is issued.
  - (c) At its sole discretion, the City of Rockwall may authorize an alternative method for applying credits upon written agreement with the property owner through a *Credit Agreement*.
- (5) Expiration of Credits. If a credit applicable to a subdivision plat has not been exhausted within ten (10) years from: [1] the acquisition of the first building permit issued; or [2] in the cases for which no subdivision plat is submitted to the City of Rockwall, the acquisition of the first building permit issued or the acquisition of the first Certificate of Occupancy (CO) is issued or utility connection is made after the effective date of the adoption of the applicable Impact Fee -- whichever occurs first -- or within such period as may otherwise be designated by a Credit Agreement, such credit shall lapse.
- (6) <u>Credit Agreements</u>. An applicant or developer of new development who proposes to construct or finance a capital improvement or facility expansion designated in the <u>Capital Improvements Plans</u>, or other facility improvement that supplies excess capacity, as required or authorized by the City of Rockwall, shall enter into an agreement with the City to provide for credits against <u>Impact Fees</u> due for the development in accordance with the requirements of Subsection (1), (2), (3), (4), & (5) above. The agreement shall identify the basis for the method of computing the amount of the credit due and any reduction in credits attributable to the consumption of capacity by developed lots or tracts served by the improvements. For multi-phased projects, the City of Rockwall may require that total credits be proportionally allocated among phases. If authorized by the City, the agreement may also provide for the allocation of credits among new developments within the project, and provisions for the timing and collection of <u>Impact Fees</u>; however, in no case shall credits be transferable to other new developments not associated with the capital improvements or facility expansions.

SECTION 38-116. ESTABLISHMENT OF ACCOUNTS.

- (1) The City of Rockwall shall establish an account to which interest is allocated for each service area for each type of capital facility for which an *Impact Fee* is imposed pursuant to this *Article*. Each *Impact Fee* collected within the service area shall be deposited in such account.
- (2) Interest earned on the account into which the *Impact Fees* are deposited shall be considered funds of the account and shall be used solely for the purposes authorized in Section 38-117.
- (3) The City of Rockwall shall establish adequate financial and accounting controls to ensure that *Impact Fees* are disbursed from the account are utilized solely for the purposes authorized in <u>Section 38-117</u>.
- (4) The City of Rockwall shall maintain and keep financial records for *Impact Fees*, which shall show the source and disbursement of all fees collected in or expended from each service area. The records of the account into which *Impact Fees* are deposited shall be open for public inspection and copying during ordinary business hours. The City of Rockwall may establish a fee for copying services.

#### SECTION 38-117, USE OF PROCEEDS OF IMPACT FEES.

- (1) The Impact Fees collected for each service area pursuant to the requirements of this Article may be used to finance or recoup the costs of any capital improvements or facility expansions identified in the Capital Improvements Plan for the service area, including but not limited to, the construction contract price, surveying and engineering fees, and land acquisition costs (including land/easement purchases, court awards and costs, attorney's fees, and expert witness fees). Impact Fees may also be used to pay the principal sum and interest and other finance costs on bonds, notes or other obligations issued by or on behalf of the City of Rockwall to finance such capital improvements or facility expansions. Impact Fees may also be used to pay fees actually contracted to be paid to an independent qualified engineer or financial consultant for the preparation of or updating the Capital Improvements Plan.
- (2) Impact Fees collected pursuant to this Article shall not be used to pay any of the following expenses:
  - (a) Construction, acquisition or expansion of public facilities or assets other than capital improvements or facility expansions identified in the *Capital Improvements Plan*.
  - (b) Repair, operation, or maintenance of existing or new capital improvements of facility expansions.
  - (c) Upgrade, update, expansion, or replacement of existing capital improvements to provide better service to existing development (i.e. in order to meet stricter safety, efficiency, environmental or regulatory standards).
  - (d) Administrative and operating costs of the City of Rockwall.

#### **SECTION 38-118. REFUNDS OF IMPACT FEES.**

- (1) Upon application by a property owner, any *Impact Fee* or portion there of collected pursuant to the regulations of this *Article*, which has not been expended within the service area within ten (10) years from the date of payment, shall be refunded. Payments shall be refunded to the record owner of the property for which the *Impact Fee* was paid or -- *if the Impact Fee was paid by another government entity* -- to such governmental entity, together with interest calculated from the date of payment to the date of refund at the statutory rate as set forth in <a href="Section 302.002 of the Texas Finance Code">Section 302.002 of the Texas Finance Code</a> or its successor statute. The application for refund pursuant to this *Article* shall be submitted within 60-days after the expiration of the ten (10) year period for expenditure of the fee. An *Impact Fee* shall be considered expended on a *first-in*, *first out* basis.
- (2) An *Impact Fee* collected pursuant to this *Article* shall also be considered expended if the total expenditures for capital improvements or facility expansions within the service area within ten (10) years following the date of payment exceeds the total fees collected within the service area for such improvements or expansions during such period.
- (3) If a refund is due pursuant to Subsections (1) & (2), the City of Rockwall shall divide the difference between the amount of expenditures and the amount of the fees collected by the total number of service units assumed within the service area for the period to determine the refund due per service unit. The refund to the record owner shall be calculated by multiplying the refund due per service unit by the number of service units for the development for which the fee was paid, and interest due shall be calculated upon that amount.
- (4) Application for refunds shall be submitted to the City of Rockwall on a form approved by the City for such purposes. Within 90-days of the receipt of the application, the City shall provide the applicant -- in writing -- with a decision on the refund request.

#### SECTION 38-119. AMENDMENT TO PLAN AND REVISIONS OF IMPACT FEES.

- (1) The City of Rockwall shall update is Land Use Assumptions and Capital Improvements Plans at least every five (5) years, commencing from the date of adoption of such plans, and shall recalculate the Impact Fees based thereon in accordance with the procedures set forth in Chapter 395, Financing Capital Improvements Required by New Development in Municipalities, Counties, and Certain Other Local Governments, of the Texas Local Government Code (TLGC), or in any successor statute.
- (2) The City of Rockwall may review its Land Use Assumptions, Impact Fees, and Capital Improvements Plans and other factors such as market conditions more frequently than provided in Subsection (1) to determine whether the Land Use Assumptions and Capital Improvements Plans should be updated and the Impact Fee recalculated accordingly, utilizing the statutory update procedures.
- (3) If, at the time an update is required pursuant to Subsection (1), the City Council determines that no change to the Land Use Assumptions, Capital Improvements Plans, or Impact Fee is needed, it may dispense with such update by following the procedures of Section 395.0575 of the Texas Local Government Code (TLGC) or successor statue.
- (4) The City of Rockwall may amend any other provisions of this *Article* in accordance with the procedures for amendments as stipulated by this Municipal Code of Ordinances or the City's Charter.

## SECTION 38-120. USE OF OTHER FINANCING MECHANISMS.

- (1) The City of Rockwall may finance capital improvements or facility expansions designated in the Capital Improvements Plan through the issuance of bonds, through the formation of Public Utility Districts (PUDs)/Public Improvement Districts (PIDs) or other assessment districts, or through any other authorized mechanism, in such a manner and subject to such limitations as may be provided by law, in addition to the use of Impact Fees.
- (2) Except as otherwise provided in this *Chapter*, the assessment and collection of an *Impact Fee* shall be additional and supplemental to -- and not in substitution of any other tax, fee charge, or assessment which is lawfully imposed on and due against the property.
- (3) The City Council may decide that the City of Rockwall will pay all or a part of capital improvements or facility expansions due for a new development pursuant to duly adopted criteria.

# SECTION 38-121. IMPACT FEE AS AN ADDITIONAL AND SUPPLEMENTAL REGULATION.

- (1) Impact Fees established by this Article are additional and supplemental to -- and not in substitution of -- any other requirements imposed by the City of Rockwall on the development of land or the issuance of building permits or a Certificate of Occupancy (CO). Such fee is intended to be consistent with and to further the policies of the City of Rockwall's Comprehensive Plan, the Capital Improvements Plan, the Unified Development Code (UDC), the subdivision requirements contained in this Chapter, and other polices, ordinances, and/or resolutions by which the City of Rockwall seeks to ensure the provisions of adequate public facilities in conjunction with the development of land.
- (2) This Article shall not affect -- in any manner -- the permissible use of a property, the density of a development, the design, and improvement standards and requirements, or any other aspect of the development of land or provision of public improvements subject to the Unified Development Code (UDC) and the subdivision requirements contained in this Chapter, or other regulations of the City of Rockwall, which shall be operative and remain in full force and effect without limitation with respect to all such development.

## **SECTION 38-122. WAIVERS AND EXEMPTIONS.**

Pursuant to Section 395.022 of the Texas Local Government Code (TLGC), a school district is not required to pay *Impact Fees* under this *Article* unless the Board of Trustees of the school district consents to the payment of the fees by entering a contract with the City imposing the fees.

## SECTION 38-123. RELIEF PROCEDURES.

Any person who has paid an *Impact Fee* or an owner of land upon which an impact fee has been paid may petition the City Council to determine whether any duty required by this *Article* has not been performed within the time so prescribed. The petition shall be in writing and shall state the nature of the unperformed duty and request that the duty be performed within 60-days of the request. If the City Council determines that the duty is required pursuant to this *Article* and is late in being performed, it shall cause the duty to commence within 60-days of the date of the request and to continue until completion.

# ARTICLE III. IMPACT FEE REGULATIONS

# **DIVISION 1. WATER AND WASTEWATER IMPACT FEES**

# SUBDIVISION I. IN GENERAL

## **SECTION 38-103. DEFINITIONS.**

The terms defined in this section shall apply exclusively to the administration of water or wastewater impact fees. For terms not defined in this section, the definitions contained in section 38-227 shall apply:

- Capital improvement means a water or wastewater facility with a life expectancy of three or more years, to be owned and operated by or on behalf
  of the city.
- Credit means a reduction in the amount of a water or wastewater impact fee for a new development, either by a decrease in the number of service
  units attributable to such development or a decrease in the amount of water or wastewater impact fees otherwise due, that results from
  contributions of land, improvements or funds to construct system improvements in accordance with this chapter and the Unified Development
  Code, policies or requirements.
- Impact fee.
  - The term "impact fee" means a fee for water or wastewater facilities imposed on new development by the city pursuant to this division in order to generate revenue to fund or recoup all or part of the costs of capital improvements or facility expansion necessitated by and attributable to such new development.
  - The term "impact fees" does not include the dedication of rights-of-way or easements for such facilities, or the construction of such improvements, imposed pursuant to the Unified Development Code or this chapter.
- Land use assumptions means the projections of population and employment growth and associated changes in land uses, densities and intensities
  adopted by the city, as may be amended from time to time, upon which the water or wastewater impact fee capital improvements plans are based.
- Service area means a water or wastewater service area within the city or within the city's extraterritorial jurisdiction, within which impact fees for
  water or wastewater improvements or facility expansions may be collected for new development occurring within such area and within which fees
  so collected will be expended for those types of improvements or expansions identified in the water or wastewater improvements plan applicable
  to the service area.
- Service unit means a living unit equivalent, expressed as a multiple of a one-inch water meter that serves a single-family dwelling.
- Site-related facility means an improvement or facility which is for the primary use or benefit of a new development and/or which is for the primary
  purpose of safe and adequate provision of water or wastewater facilities to serve the new development, and which is not included in the water or
  wastewater improvements plan and for which the developer or property owner is solely responsible under subdivision or other applicable
  development regulations.
- System facility means a water or wastewater improvement or facility expansion which is designated in the water or wastewater improvements
  plan and which is not a site-related facility. The term "system facility" includes a water or wastewater improvement which is located off-site, or
  within or on the perimeter of the development site.
- Wastewater facility means a sanitary sewer interceptor or main, lift station, treatment facility or other facility included within and comprising an integral component of the city's collection and transmission system for sanitary sewers.
- The term "wastewater facility" includes land, easements or structures associated with such facilities.
- The term "wastewater facility" does not include a site-related facility.
- Wastewater facility expansion means the expansion of the capacity of an existing wastewater facility in the city, but does not include the repair, maintenance, modernization, or expansion of an existing wastewater facility to better serve existing development.
- Wastewater improvements plan means the adopted plan, as may be amended from time to time, which identifies the wastewater facilities or
  wastewater facility expansions and their costs for the wastewater service area, which are necessitated by and which are attributable to new

development, for a period not to exceed ten years, which are to be financed in whole or in part through the imposition of wastewater impact fees pursuant to this division.

- Water facility means a water transmission line or main, pump station, storage tank, water supply facility, treatment facility or other facility included within and comprising an integral component of the city's water storage or distribution system.
- The term "water facility" includes land, easements or structures associated with such facilities, and rights-to-serve.
- The term "water facility" does not include site-related facilities.
- Water facility expansion means the expansion of the capacity of any existing water facility for the purpose of serving new development, but does
  not include the repair, maintenance, modernization, or expansion of an existing water improvement to serve existing development.
- Water improvements plan means the adopted plan, as may be amended from time to time, which identifies the water facilities or water expansions
  and their associated costs which are necessitated by and which are attributable to new development, for a period not to exceed ten years, and
  which are to be financed in whole or in part through the imposition of water facilities impact fees pursuant to this division.
- Water meter means a device for measuring the flow of water to a development, whether for domestic or for irrigation purposes.

(Code 1982, § 24-53; Ord. No. 90-22, § 2, 7-16-1990; Ord. No. 08-26, § 7(exh. 5), 6-2-2008)

# SECTION 38-104. TITLE; PURPOSE; AUTHORITY; APPLICABILITY.

- (a) This division shall be known and cited as the Rockwall Water and Wastewater Impact Fee Regulations.
- (b) This division is intended to ensure the provision of adequate water and wastewater facilities to serve new development in the city by requiring each development to pay a share of the costs of such improvements necessitated by and attributable to such new development.
- (c) This division is adopted pursuant to V.T.C.A., Local Government Code ch. 395 and the city Charter. The provisions of this division shall not be construed to limit the power of the city to utilize other methods authorized under state law or pursuant to other city powers to accomplish the purposes set forth in this division, either in substitution or in conjunction with this chapter. Guidelines may be developed by ordinance, resolution, or otherwise to implement and administer this division.
- (d) The provisions of this division apply to all new, nonexempt development within the corporate boundaries or extraterritorial jurisdiction of the city located within a water or wastewater service area.

(Code 1982, § 24-52; Ord. No. 90-22, § 2, 7-16-1990; Ord. No. 08-26, § 7(exh. 5), 6-2-2008)

## SECTION 38-105. COMPUTATION OF MAXIMUM IMPACT FEES PER SERVICE UNIT.

- (a) Maximum water or wastewater impact fees per service unit shall be established for each service area. The maximum impact fee per service unit for each service area shall be computed in the following manner:
  - (1) Calculate the total projected costs of water or wastewater improvements necessitated by and attributable to new development in the service area identified in the respective water or wastewater improvements plan.
  - (2) From such amount, subtract a credit equal to the amount of that portion of ad valorem tax revenues, if any, to be generated by new service units during the period the water or wastewater improvements plan is in effect, including the payment of debt, associated with the water or wastewater improvements in the plan.
  - (3) Divide the resultant amount by the total number of service units anticipated within the service area, based upon the land use assumptions for that service area.
- (b) The water or wastewater impact fee per service unit which is to be paid by each new development within a service area shall be that established by ordinance by the city council, as such may be amended from time to time, and shall be an amount less than or equal to the maximum impact fee per service unit.

- (c) The city may vary the rates of collection or amount of water or wastewater impact fees to be collected within a service district in order to reasonably further goals and policies affecting the adequacy of water or wastewater facilities serving new development, or other regulatory purposes affecting the type, guality, intensity, economic development potential or development timing of land uses within such service district.
- (d) The maximum impact fee per service unit for water or wastewater facilities, as may be amended from time to time, is hereby declared to be an approximate and appropriate measure of the impacts generated by a new unit of development on the city's water or wastewater system. To the extent that the impact fee charged against a new development, as may be amended from time to time, is less than the maximum impact fee per service unit, such difference hereby is declared to be founded on policies unrelated to measurement of the impacts of the new development on the city's water or wastewater system. The maximum impact fee may be used in evaluating any claim by a property owner that the dedication or construction of a capital improvement imposed as a condition of development approval pursuant to the city's Unified Development Code or these subdivision regulations is disproportionate to the impacts created by the development on the city's water or wastewater system.

(Code 1982, § 24-54; Ord. No. 90-22, § 2, 7-16-1990; Ord. No. 08-26, § 7(exh. 5), 6-2-2008)

### SECTION 38-106. ESTABLISHMENT OF ACCOUNTS; USE OF PROCEEDS AND OTHER FINANCING MECHANISMS.

- (a) The city's finance department shall establish an account to which interest is allocated for each service area for which a water or wastewater impact fee is imposed pursuant to this division. Each impact fee collected within the service area shall be deposited in such account. Limitations on use of interest attributable to water and wastewater impact fee accounts, disbursement limitations, and recordkeeping for such accounts shall be the same as those for roadway impact fees, as set forth in section 38-234.
- (b) The use of water and wastewater impact fees and the limitations on the use of such fees shall be the same as those for roadway impact fees, as set forth in section 38-233.
- (c) The city may finance water and wastewater improvements designated in the water or wastewater improvements or facility expansions designated in the respective capital improvements plan through any authorized mechanism, in such manner and subject to such limitations as may be provided by law, in addition to the use of impact fees. Except as otherwise provided in this division, the assessment and collection of a water or wastewater impact fee shall be additional and supplemental to, and not in substitution of, any other tax, fee, charge or assessment which is lawfully imposed on and due against the property. The city council may decide that the city shall pay all or a part of water or wastewater impact fees due for a new development pursuant to duly adopted criteria.

(Code 1982, § 24-55; Ord. No. 90-22, § 2, 7-16-1990; Ord. No. 08-26, § 7(exh. 5), 6-2-2008)

## SECTION 38-107, FUNCTIONS OF CAPITAL IMPROVEMENTS ADVISORY COMMITTEE.

The capital improvements advisory committee for water and wastewater impact fees shall perform the same functions and exercise the same authority delegated to the capital improvements advisory committee for roadway impact fees pursuant to section 38-235.

(Code 1982, § 24-56)

SECTIONS 38-108—38-127. RESERVED.

# SUBDIVISION II. ASSESSMENT AND COLLECTION

#### SECTION 38-128. ASSESSMENT AND COLLECTION SCHEDULES INCORPORATED BY REFERENCE.

The amount of the impact fees to be assessed by service unit for water or wastewater facilities shall be as set forth in schedule 1 attached to the ordinance from which this article is derived and incorporated by reference as if fully set forth in this division, a copy of which is on file in the city secretary's office. The amount of the impact fees which are to be paid per service unit for water or wastewater facilities shall be as set forth in schedule 2 attached to the ordinance from which this article is derived and incorporated by reference as if fully set forth in this article, a copy of which is on file in the city secretary's office. The amount of the impact fees to be collected by service unit may be phased over a period of years, such amount to be set forth by year in schedule 2. Schedules 1 and 2 for water or wastewater facilities may be amended from time to time utilizing the amendment procedure for roadway impact fees set forth in section 38-309.

(Code 1982, § 24-57; Ord. No. 90-22, § 2, 7-16-1990; Ord. No. 08-26, § 7(exh. 5), 6-2-2008)

#### SECTION 38-129. ASSESSMENT PROCEDURE.

- (a) Assessment of the impact fee for any new development shall be made as follows:
  - (1) For land which is unplatted at the time of application for a building permit, and for which no platting is necessary pursuant to the city's subdivision regulations prior to development, assessment of water or wastewater impact fees shall occur at the time application is made for the building permit, or at the time application is made for utility connection, whichever first occurs, and shall be the amount of the maximum impact fee per service unit as set forth in schedule 1 then in effect.
  - (2) For land that was platted prior to July 16, 1990, and for which no replatting is required, assessment may occur at any time during the development process.
  - (3) For a new development which is submitted for approval or which is proposed for replatting on or after July 16, 1990, pursuant to this chapter, assessment of water and wastewater impact fees shall be at the time of final plat recordation, and shall be the amount of the maximum impact fee per service unit as set forth in schedule 1 then in effect.
- (b) Following assessment of the impact fee pursuant to subsection (a) of this section, the amount of the impact fee assessment per service unit for that development cannot be increased, unless the owner proposes to change the approved development by the submission of a new application for final plat approval or other development application that results in approval of additional service units, in which case a new assessment shall occur at the schedule 1 rate then in effect for such additional service units.
- (c) Approval of an amending plat pursuant to V.T.C.A., Local Government Code § 212.016 and the city's subdivision regulations is not subject to reassessment for an impact fee.

(Code 1982, § 24-58; Ord. No. 90-22, § 2, 7-16-1990; Ord. No. 08-26, § 7(exh. 5), 6-2-2008)

## SECTION 38-130. COLLECTION METHOD FOR PAYMENT.

- (a) Water and wastewater impact fees shall be collected at the time the city issues a building permit for a new development inside city limits, or at the time of application for an individual meter connection to the utility system for land outside city limits, unless a different time is provided for in an agreement for capital improvements pursuant to subsection (b) of this section.
- (b) The impact fees to be paid and collected per service unit for a new development shall be the amount listed in schedule 2 attached to the ordinance from which this article is derived and incorporated by reference as if fully set forth in this article, a copy of which is on file in the city secretary's office. The city may enter into an agreement with a developer for a different time and manner of payment of impact fees, in which case the agreement shall determine the time and manner of payment.
- (c) The director of public works or his delegate shall compute the water or wastewater impact fees for a new development in the following manner:
  - (1) The director shall first determine whether the new development is eligible for credits calculated in accordance with subdivision III of this division that reduce impact fees otherwise due in whole or in part;
  - (2) The total amount of the impact fees for the new development shall be calculated and attached to the development application as a condition of approval.
- (d) The amount of each impact fee for a new development shall not exceed an amount computed by multiplying the fee assessed per service unit pursuant to section 38-129 by the number of service units generated by the development.
- (e) If the building permit for which an impact fee has been paid has expired, and a new application is thereafter filed, the impact fees shall be computed using schedule 2 (attached to the ordinance from which this article is derived and incorporated by reference as if fully set forth in this article, a copy of which is on file in the city secretary's office) then in effect, with credits for previous payment of fees being applied against the new fees due.
- (f) Whenever the property owner proposes to increase the number of service units for a development, the additional impact fees collected for such new service units shall be determined by using schedule 2 (attached to the ordinance from which this article is derived and incorporated by reference as if fully set forth in this article, a copy of which is on file in the city secretary's office)then in effect, and such additional fee shall be collected at the times prescribed by this section.

(Code 1982, § 24-59; Ord. No. 90-22, § 2, 7-16-1990; Ord. No. 08-26, § 7(exh. 5), 6-2-2008)

## SUBDIVISION III. CREDITS

#### **SECTION 38-159. IMPACT FEE REDUCTION.**

- (a) The city shall credit the contribution of land, improvements or funding for construction of any water or wastewater facility that is required or agreed to by the city, pursuant to rules established in this section or pursuant to administrative guidelines promulgated by the city. The credit shall be associated with the plat or other detailed plan of development for the property that is to be served by the water or wastewater facility.
- (b) Master planned projects, including subdivisions containing multiple phases, and whether approved before or after the effective date of the ordinance from which this article is derived may apply for credits against water or wastewater impact fees for the entire project based upon contributions of land, improvements or funds toward construction of system facilities, or other water or wastewater improvements supplying excess capacity. The credit determination shall be incorporated within an agreement for credits, in accordance with section 38-160.
- (c) All credits against water or wastewater impact fees shall be based upon standards promulgated by the city, which may be adopted as administrative guidelines, including the following standards:
  - (1) No credit shall be given for the dedication or construction of site-related facilities.
  - (2) The unit costs used to calculate offsets and credits may be those assumed for the water or wastewater improvements included in the capital improvements plan, or other costs used by the city in the ordinary course of administering its capital facilities agreements for water or wastewater facilities.
  - (3) No credit shall be given for a water or wastewater facility which is not identified within the applicable capital improvements plan, unless the facility is on the master plan for that category of capital improvement and the city agrees that such facility supplies capacity to new developments other than the development paying the impact fee and provisions for credits are incorporated in an agreement for credits pursuant to section 38-160.
  - (4) In no event will the city grant a credit when no water or wastewater impact fees can be collected pursuant to this division or for any amount exceeding the total water or wastewater impact fees due for the development, unless expressly agreed to by the city in writing.
  - (5) Credits for system facilities dedicated to and accepted by the city for a development prior to the effective date of the ordinance from which this division is derived shall be prorated among the total number of service units within such development, including existing service units, and shall be further reduced by the amount of any participation funds received from the city.
  - (6) The city may participate in the costs of a system improvement to be dedicated to the city, including costs that exceed the amount of the impact fees due for the development, in accordance with policies and rules established by the city. The amount of any credit for construction of a system facility shall be reduced by the amount of any participation funds received from the city.
- (d) Credits for construction of improvements shall be deemed created when the improvements are completed and the city has accepted the facility. Credits created after July 16, 1990, shall expire ten years from the date the credit was created. Credits arising prior to such effective date shall expire ten years from such date. Upon application by the property owner, the city may agree to extend the expiration date for the credit on mutually agreeable terms.
- (a) Unless an agreement for credits under section 38-160 is executed providing for a different manner of applying credits against water or wastewater impact fees due, a credit associated with a plat shall be applied at the time of application for the first building permit and, at each building permit application thereafter, to reduce impact fees due until the credit is exhausted.

(Code 1982, § 24-60; Ord. No. 90-22, § 2, 7-16-1990; Ord. No. 08-26, § 7(exh. 5), 6-2-2008)

# **SECTION 38-160. AGREEMENT FOR CREDITS.**

An owner of a new development who has constructed or financed a water or wastewater improvement or facility expansion designated in the applicable capital improvements plan, or other water or wastewater improvement that supplies excess capacity, as required or authorized by the city, shall enter into an agreement with the city to provide for credits against impact fees due for the development in accordance with section 38-159. The agreement shall identify the basis for the method for computing and the amount of the credit due and any reduction in credits attributable to consumption of water or wastewater capacity by developed lots or tracts served by the improvements. For multi-phased projects, the city may require that total credits be

proportionally allocated among the phases. If authorized by the city, the agreement also may provide for allocation of credits among new developments within the project, and provisions for the timing and collection of impact fees.

(Code 1982, § 24-61; Ord. No. 90-22, § 2, 7-16-1990; Ord. No. 08-26, § 7(exh. 5), 6-2-2008)

SECTIONS 38-161—38-183, RESERVED.

# SUBDIVISION IV. UPDATE AND RELIEF PROCEDURES

#### SECTION 38-184. FOR WATER AND WASTEWATER IMPACT FEES.

The provisions for update and relief procedures for roadway impact fees set forth in sections 38-309 through 38-314, shall also constitute the update and relief procedures for water and wastewater impact fees, and shall be applied equally to matters pertaining to such impact fees.

(Code 1982, § 24-62; Ord. No. 90-22, § 2, 7-16-1990; Ord. No. 08-26, § 7(exh. 5), 6-2-2008)

SECTIONS 38-185—38-201. RESERVED.

# SUBDIVISION V. WATER AND WASTEWATER IMPACT FEE SERVICE AREA AND PLANS

## SECTION 38-202, LAND USE ASSUMPTIONS AND SERVICE AREAS.

- (a) The official land use assumptions for water and wastewater impact fees shall be those last updated in accordance with section 38-184. Land use assumptions may be amended from time to time, or new land use assumptions may be adopted, pursuant to procedures in subdivision IV of this division.
- (b) The official water and wastewater service areas shall be those last updated in accordance with section 38-184. The boundaries of the water or wastewater service areas may be amended from time to time, or new water service areas may be delineated, pursuant to the procedures in subdivision IV of this division.

(Code 1982, § 24-63; Ord. No. 90-22, § 2, 7-16-1990; Ord. No. 08-26, § 7(exh. 5), 6-2-2008)

## SECTION 38-203, CAPITAL IMPROVEMENTS PLANS.

The official capital improvements plans for water and wastewater impact fees shall be those last updated in accordance with section 38-184. The capital improvements plans may be amended from time to time, or new water service areas may be delineated, pursuant to the procedures in subdivision IV of this division.

(Code 1982, § 24-64; Ord. No. 90-22, § 2, 7-16-1990; Ord. No. 08-26, § 7(exh. 5), 6-2-2008)

# SECTION 38-204. WATER AND WASTEWATER FACILITIES, PER SERVICE UNIT.

- (a) The maximum impact fees per service unit for water or wastewater facilities, which are to be assessed against each new development, shall be incorporated in schedule 1 attached to the ordinance from which this article is derived and incorporated by reference as if fully set forth in this article, a copy of which is on file in the city secretary's office. The official schedule 1 for water or wastewater facilities shall be that last updated in accordance with section 38-184. Schedule 1 may be amended from time to time, or new water service areas may be delineated, pursuant to the procedures in subdivision IV of this division.
- (b) The impact fees per service unit to be collected for water or wastewater facilities for each new development shall be incorporated in schedule 2 attached to the ordinance from which this article is derived and incorporated by reference as if fully set forth in this article, a copy of which is on file in the city secretary's office. The official schedule 2 for water or wastewater facilities shall be that last updated in accordance with section 38-184. Schedule 2 may be amended from time to time, or new water service areas may be delineated, pursuant to the procedures in subdivision IV of this division.

(Code 1982, § 24-65; Ord. No. 90-22, § 2, 7-16-1990; Ord. No. 08-26, § 7(exh. 5), 6-2-2008)

SECTIONS 38-205—38-226. RESERVED.

# **DIVISION 2. ROADWAY IMPACT FEES**

## SUBDIVISION I. IN GENERAL

#### **SECTION 38-227. DEFINITIONS.**

The following words, terms and phrases, when used in this division, shall have the meanings ascribed to them in this section, except where the context clearly indicates a different meaning:

- Assessment means the determination of the amount of the maximum impact fee per service unit which can be imposed on new development pursuant to this division.
- Capital improvement means a roadway facility with a life expectancy of three or more years, to be owned and operated by or on behalf of the city.
- Capital improvements advisory committee means the city's planning and zoning commission, together with such ad hoc representatives as may
  be appointed from time to time, to fulfill the composition mandated by V.T.C.A., Local Government Code § 395.058.
- Credit means a reduction in the amount of a roadway impact fee for a new development, either by a decrease in the number of service units
  attributable to such development or a decrease in the amount of roadway impact fees otherwise due, that results from contributions of land,
  improvements or funds to construct system improvements in accordance with the city's subdivision and development regulations, policies or
  requirements.
- Facilities expansion means a roadway facility expansion.
- Final plat recordation means the point at which the applicant has complied with all conditions of approval and the plat has been filed of record in the county in which the property being platted is located.
- Impact fee means a fee for roadway facilities imposed on new development by the city pursuant to this division in order to generate revenue to
  fund or recoup all or part of the costs of capital improvements or facility expansion necessitated by and attributable to such new development.
   Impact fees do not include the dedication of rights-of-way or easements for such facilities, or the construction of such improvements, imposed
  pursuant to the city's zoning or subdivision regulations.
- Land use assumptions means the projections of population and employment growth and associated changes in land uses, densities and intensities adopted by the city, as may be amended from time to time, upon which the roadway impact fee capital improvements plans are based.
- Land use equivalency table means a table converting the demands for capital improvements generated by various land uses to numbers of service units, as may be amended from time to time. The land use equivalency table may be incorporated in a schedule of impact fee rates.
- New development means a project involving the construction, reconstruction, redevelopment, conversion, structural alteration, relocation, or enlargement of any structure, or any use or extension of land, which has the effect of increasing the requirements for capital improvements or facility expansions, measured by the number of service units to be generated by such activity, and which requires either the approval and filing with the county in which the property is located of a plat pursuant to these subdivision regulations or the issuance of a building permit, and which has not been exempted from these regulations by provisions provided in this chapter.
- Property owner means any person, corporation, legal entity or agent thereof having a legal or equitable interest in the land for which an impact fee becomes due. The term "property owner" includes the developer for the new development.
- Recoupment means the imposition of an impact fee to reimburse the city for capital improvements which the city has previously oversized to serve new development.
- Roadway means any principal, major or minor arterial or collector designated in the city's adopted master thoroughfare plan, as may be amended
  from time to time. The term "roadway" also includes any thoroughfare designated as a numbered highway on the official federal or state highway
  system, to the extent that the city incurs capital improvement costs for such facility.
- Roadway facility means an improvement or appurtenance to a roadway which includes, but is not limited to, rights-of-way, whether conveyed by
  deed or easement; intersection improvements; traffic signals; turn lanes; drainage facilities associated with the roadway facility; streetlighting or
  curbs; and water and wastewater improvements affected by the roadway facility.

- (1) The term "roadway facility" also includes any improvement or appurtenance to an intersection with a roadway officially enumerated in the federal or state highway system, and to any improvements or appurtenances to such federal or state highway, to the extent that the city has incurred capital costs for such facilities, including without limitation local matching funds and costs related to utility line relocation and the establishment of curbs, gutters, sidewalks, drainage appurtenances and rights-of-way.
- (2) The term "roadway facility" does not include those improvements or appurtenances to any roadway which is a site-related facility.
- Roadway facility expansion means the expansion of the capacity of an existing roadway in the city, but does not include the repair, maintenance, modernization, or expansion of an existing roadway to better serve existing development.
- Roadway improvements plan means the adopted plan, as may be amended from time to time, which identifies the roadway facilities or roadway
  facility expansions and their costs for each roadway service area, which are necessitated by and which are attributable to new development, for
  a period not to exceed ten years, which are to be financed in whole or in part through the imposition of roadway impact fees pursuant to this
  division.
- Service area means a roadway service area within the city, within which impact fees for roadway improvements or roadway facility expansions
  may be collected for new development occurring within such area and within which fees so collected will be expended for those types of
  improvements or expansions identified in the roadway improvements plan applicable to the service area.
- Service unit means a vehicle mile.
- Site-related facility means an improvement or facility which is for the primary use or benefit of a new development and/or which is for the primary
  purpose of safe and adequate provision of roadway facilities to serve the new development, and which is not included in the roadway
  improvements plan and for which the developer or property owner is solely responsible under these subdivision regulations or other applicable
  development regulations.
- System facility means a roadway improvement or facility expansion which is designated in the roadway improvements plan and which is not a
  site-related facility. The term "system facility" includes a roadway improvement which is located offsite, or within or on the perimeter of the
  development site.
- Vehicle mile means one vehicle traveling a distance of one mile during the afternoon peak hour.

(Code 1982, § 24-69; Ord. No. 08-21, § 1(24-69), 4-21-2008)

# SECTION 38-228. SHORT TITLE.

This division shall be known and cited as the Rockwall Roadway Impact Fee Regulations.

(Code 1982, § 24-66; Ord. No. 08-21, § 1(24-66), 4-21-2008)

## SECTION 38-229. PURPOSE.

This division is intended to assure the provision of adequate roadway facilities to serve new development in the city by requiring each development to pay a share of the costs of such improvements necessitated by and attributable to such new development.

(Code 1982, § 24-67; Ord. No. 08-21, § 1(24-67), 4-21-2008)

#### **SECTION 38-230. AUTHORITY.**

This division is adopted pursuant to V.T.C.A., Local Government Code ch. 395 and the city Charter. The provisions of this division shall not be construed to limit the power of the city to utilize other methods authorized under state law or pursuant to other city powers to accomplish the purposes set forth in section 38-229, either in substitution or in conjunction with this chapter. Guidelines may be developed by ordinance, resolution, or otherwise to implement and administer this division.

(Code 1982, § 24-68; Ord. No. 08-21, § 1(24-68), 4-21-2008)

#### **SECTION 38-231. APPLICABILITY.**

The provisions of this division apply to all new, nonexempt development within the corporate boundaries of the city located within a roadway service area.

(Code 1982, § 24-70; Ord. No. 08-21, § 1(24-70), 4-21-2008)

#### SECTION 38-232. COMPUTATION OF MAXIMUM IMPACT FEES PER SERVICE UNIT.

- (a) Maximum roadway impact fees per service unit shall be established for each service area. The maximum impact fee per service unit for each service area shall be computed in the following manner:
  - (1) Calculate the total projected costs of roadway improvements necessitated by and attributable to new development in the service area identified in the roadway improvements plan.
  - (2) From such amount, subtract a credit equal to the amount of that portion of ad valorem tax revenues, if any, to be generated by new service units during the period the roadway improvements plan is in effect, including the payment of debt, associated with the roadway improvements in the plan.
  - (3) Divide the resultant amount by the total number of service units anticipated within the service area, based upon the land use assumptions for that service area.
- (b) The impact fee per service unit which is to be paid by each new development within a service area shall be that established by ordinance by the city council, as such may be amended from time to time, and shall be an amount less than or equal to the maximum impact fee per service unit established in subsection (a) of this section.
- (c) The city may vary the rates of collection or amount of roadway impact fees per service unit among or within service districts in order to reasonably further goals and policies affecting the adequacy of roadway facilities serving new development, or other regulatory purposes affecting the type, quality, intensity, economic development potential or development timing of land uses within such service districts.
- (d) The maximum impact fee per service unit for roadway facilities, as may be amended from time to time, is hereby declared to be an approximate and appropriate measure of the impacts generated by a new unit of development on the city's roadway system. To the extent that the impact fee charged against a new development, as may be amended from time to time, is less than the maximum impact fee per service unit, such difference hereby is declared to be founded on policies unrelated to measurement of the impacts of the new development on the city's roadway system. The maximum impact fee may be used in evaluating any claim by a property owner that the dedication or construction of a capital improvement imposed as a condition of development approval pursuant to the city's subdivision or development regulations is disproportionate to the impacts created by the development on the city's roadway system.

(Code 1982, § 24-71; Ord. No. 08-21, § 1(24-71), 4-21-2008)

#### SECTION 38-233. USE OF PROCEEDS OF IMPACT FEE ACCOUNTS.

- (a) The roadway impact fees collected for each service area pursuant to this chapter may be used to finance or to recoup the costs of any roadway improvements or facility expansions identified in the roadway improvements plan for the service area including, but not limited to, the construction contract price, surveying and engineering fees, and land acquisition costs (including land purchases, court awards and costs, attorney's fees, and expert witness fees). Roadway impact fees may also be used to pay the principal sum and interest and other finance costs on bonds, notes or other obligations issued by or on behalf of the city to finance such roadway improvements or facility expansions. Roadway impact fees also may be used to pay fees actually contracted to be paid to an independent qualified engineer or financial consultant for preparation of or updating the roadway improvements plan.
- (b) Roadway impact fees collected pursuant to this article shall not be used to pay for any of the following expenses:
  - (1) Construction, acquisition or expansion of roadway improvements or assets other than those identified in the applicable roadway improvements plan;
  - (2) Repair, operation, or maintenance of existing or new roadway improvements or facility expansions;
  - (3) Upgrade, expansion or replacement of existing roadway improvements to serve existing development in order to meet stricter safety, efficiency, environmental or regulatory standards;

- (4) Upgrade, expansion, or replacement of existing roadway improvements to provide better service to existing development; provided, however, that impact fees may be used to pay the costs of upgrading, expanding or replacing existing roadway improvements in order to meet the need for new roadway improvements generated by new development; or
- (5) Administrative and operating costs of the city.

(Code 1982, § 24-72; Ord. No. 08-21, § 1(24-72), 4-21-2008)

#### SECTION 38-234. ESTABLISHMENT OF ACCOUNTS.

- (a) The city's finance department shall establish an account to which interest is allocated for each service area for which a roadway impact fee is imposed pursuant to this division. Each impact fee collected within the service area shall be deposited in such account.
- (b) Interest earned on the account into which the impact fees are deposited shall be considered funds of the account and shall be used solely for the purposes authorized in section 38-233.
- (c) The city's finance department shall establish adequate financial and accounting controls to ensure that roadway impact fees disbursed from the account are utilized solely for the purposes authorized in section 38-233. Disbursement of funds shall be authorized by the city at such times as are reasonably necessary to carry out the purposes and intent of this division; provided, however, that any road impact fee paid shall be expended within a reasonable period of time, but not to exceed ten years from the date the fee is deposited into the account.
- (d) The city's finance department shall maintain and keep financial records for roadway impact fees, which shall show the source and disbursement of all fees collected in or expended from each service area. The records of the account into which impact fees are deposited shall be open for public inspection and copying during ordinary business hours. The city may establish a fee for copying services.

(Code 1982, § 24-73; Ord. No. 08-21, § 1(24-73), 4-21-2008)

## SECTION 38-235. FUNCTIONS OF CAPITAL IMPROVEMENTS ADVISORY COMMITTEE.

- (a) The capital improvements advisory committee shall perform the following functions:
  - (1) Advise and assist the city in adopting land use assumptions;
  - (2) Review the roadway improvements plans and file written comments on impact fees;
  - (3) Monitor and evaluate implementation of the roadway improvements plans;
  - (4) Advise the city of the need to update or revise the land use assumptions, roadway improvements plans and roadway impact fees; and
  - (5) File a semiannual report, evaluating the progress of the roadway improvements plans and identifying perceived inequities in implementing the plans or administering the roadway impact fees.
- (b) The city shall make available to the capital improvements advisory committee any professional reports prepared in the development or implementation of the roadway improvements plans.
- (c) The city council shall adopt procedural rules for the capital improvements advisory committee to follow in carrying out its duties.

(Code 1982, § 24-74; Ord. No. 08-21, § 1(24-74), 4-21-2008)

# SECTION 38-236. USE OF OTHER FINANCING MECHANISMS.

- (a) The city may finance roadway improvements or facility expansions designated in the roadway improvements plan through the issuance of bonds, through the formation of public utility districts or other assessment districts, or through any other authorized mechanism, in such manner and subject to such limitations as may be provided by law, in addition to the use of impact fees.
- (b) Except as otherwise provided in this chapter, the assessment and collection of a roadway impact fee shall be additional and supplemental to, and not in substitution of, any other tax, fee, charge or assessment which is lawfully imposed on and due against the property.

(c) The city council may decide that the city shall pay all or a part of roadway impact fees due for a new development pursuant to duly adopted criteria.

(Code 1982, § 24-75; Ord. No. 08-21, § 1(24-75), 4-21-2008)

## SECTION 38-237. IMPACT FEE AS ADDITIONAL AND SUPPLEMENTAL REGULATION.

- (a) Roadway impact fees established by this division are additional and supplemental to, and not in substitution of, any other requirements imposed by the city on the development of land or the issuance of building permits or certificates of occupancy. Such fee is intended to be consistent with and to further the policies of the city's comprehensive land use plan, the capital improvements plan, the Unified Development Code, these subdivision regulations and other city policies, ordinances and resolutions by which the city seeks to ensure the provision of adequate public facilities in conjunction with the development of land.
- (b) This division shall not affect, in any manner, the permissible use of property, density of development, design, and improvement standards and requirements, or any other aspect of the development of land or provision of public improvements subject to the Unified Development Code and these subdivision regulations or other regulations of the city, which shall be operative and remain in full force and effect without limitation with respect to all such development.

(Code 1982, § 24-76; Ord. No. 08-21, § 1(24-76), 4-21-2008)

SECTIONS 38-238—38-252. RESERVED.

## SUBDIVISION II. ASSESSMENT AND COLLECTION

## SECTION 38-253. ASSESSMENT AND COLLECTION SCHEDULES INCORPORATED BY REFERENCE.

The amount of the impact fees to be assessed by vehicle mile shall be as set forth in schedule 1, attached to the ordinance from which this article is derived and made a part of this article by reference as if fully set forth in this article. The amount of the impact fees which are to be paid by vehicle mile shall be as set forth in schedule 2 attached to the ordinance from which this article is derived and made a part of this article by reference as if fully set forth in this article. The amount of the impact fees to be collected by vehicle mile may be phased over a period of years, such amount to be set forth by year in schedule 2 attached to the ordinance from which this article is derived. Schedules 1 and 2 attached to the ordinance from which this section is derived may be amended from time to time utilizing the amendment procedure set forth in section 38-309.

(Code 1982, § 24-77; Ord. No. 08-21, § 1(24-77), 4-21-2008)

## SECTION 38-254. ASSESSMENT PROCEDURE.

- (a) Assessment of the impact fee for any new development shall be made as follows:
  - (1) For a new development subject to a final plat that was recorded pursuant to these subdivision regulations before the effective date of the ordinance from which this subdivision is derived, assessment of impact fees shall occur on the effective date of the ordinance from which this subdivision is derived, and shall be the amount of the maximum impact fee per service unit set forth in schedule 1 attached to the ordinance from which this subdivision is derived.
  - (2) For land which is unplatted at the time of application for a building permit, and for which no platting is necessary pursuant to these subdivision regulations prior to development, assessment of roadway impact fees shall occur at the time application is made for the building permit, and shall be the amount of the maximum impact fee per service unit as set forth in schedule 1 (attached to the ordinance from which this article is derived) then in effect.
  - (3) For a new development which is submitted for approval pursuant to these subdivision regulations on or after the effective date of the ordinance from which this article is derived, or for which replatting results in an increase in the number of service units after such date, assessment of impact fees shall be at the time of final plat recordation, and shall be the amount of the maximum impact fee per service unit as set forth in schedule 1 (attached to the ordinance from which this article is derived) then in effect.
- (b) Following assessment of the impact fee pursuant to subsection (a) of this section, the amount of the impact fee assessment per service unit for that development cannot be increased, unless the owner proposes to change the approved development by the submission of a new application

for final plat approval or other development application that results in approval of additional service units, in which case a new assessment shall occur at the schedule 1 rate then in effect for such additional service units.

- (c) Following the submittal of any replat that results in an increase in the number of service units, a new assessment must be made in accordance with subsections (a) and (b) of this section.
- (d) Approval of an amending plat pursuant to V.T.C.A., Local Government Code § 212.016 and these subdivision regulations is not subject to reassessment for an impact fee.

(Code 1982, § 24-78; Ord. No. 08-21, § 1(24-78), 4-21-2008)

#### SECTION 38-255. COLLECTION METHOD FOR PAYMENT.

- (a) Roadway impact fees shall be collected at the time the city issues a building permit for a new development, unless a different time is provided for in an agreement for capital improvements pursuant to subsection (b) of this section.
- (b) The impact fees to be paid and collected per service unit for a new development shall be the amount listed in schedule 2 attached to the ordinance from which this article is derived. The city may enter into an agreement with a developer for a different time and manner of payment of impact fees, in which case the agreement shall determine the time and manner of payment.
- (c) The director of public works or his delegate shall compute the roadway impact fees for a new development in the following manner:
  - (1) The director of public works shall first determine whether the new development is eligible for credits calculated in accordance with subsection (c)(3) of this section and subdivision III of this division that reduce impact fees otherwise due in whole or in part;
  - (2) The total amount of the impact fees for the new development shall be calculated and attached to the development application as a condition of approval;
  - (3) An applicant may submit an alternative service unit computation based upon a trip generation study for the proposed development by petitioning for amendment of the land use equivalency table or including the study in an appeal taken pursuant to section 38-310.
- (d) The amount of each impact fee for a new development shall not exceed an amount computed by multiplying the fee assessed per service unit pursuant to section 38-254 by the number of service units generated by the development.
- (e) If the building permit for which an impact fee has been paid has expired, and a new application is thereafter filed, the impact fees shall be computed using schedule 2 then in effect, with credits for previous payment of fees being applied against the new fees due.
- (f) Whenever the property owner proposes to increase the number of service units for a development, the additional impact fees collected for such new service units shall be determined by using schedule 2 then in effect, and such additional fee shall be collected at the times prescribed by this section.
- (g) Notwithstanding any other provision of this chapter, no roadway impact fee may be collected with a building permit issued for any lot or tract which is subject to a final plat approved prior to the effective date of the ordinance from which this chapter is derived and for which the building permit was issued on or before the first anniversary of such effective date; provided that if the building permit subsequently expires or is withdrawn for such new development and a new building permit is not issued on or before the first anniversary of the effective date of the ordinance from which this chapter is derived, the development for which the permit was issued shall thereafter be subject to collection of roadway impact fees in accordance with this section.

(Code 1982, § 24-79; Ord. No. 08-21, § 1(24-79), 4-21-2008)

SECTIONS 38-256—38-278. RESERVED.

# **SUBDIVISION III. CREDITS**

SECTION 38-279. CALCULATION STANDARDS FOR IMPACT FEE REDUCTION.

- (a) The city shall credit the contribution of land, improvements or funding for construction of any system facility that is required or agreed to by the city, pursuant to rules established in this section or pursuant to administrative guidelines promulgated by the city. The credit shall be associated with the plat or other detailed plan of development for the property that is to be served by the roadway facility.
- (b) Master planned projects, including subdivisions containing multiple phases, and whether approved before or after the effective date of the ordinance from which this subdivision is derived may apply for credits against roadway impact fees for the entire project based upon contributions of land, improvements or funds toward construction of system facilities, or other roadway improvements supplying excess capacity. Credits shall be determined by comparing vehicle miles of capacity supplied by the project with vehicle miles of capacity to be consumed by development within the project, utilizing a methodology approved by the city. The credit determination shall be incorporated within an agreement for credits, in accordance with section 38-280.
- (c) All credits against roadway impact fees shall be based upon standards promulgated by the city, which may be adopted as administrative guidelines, including the following standards:
  - (1) No credit shall be given for the dedication or construction of site-related facilities.
  - (2) The unit costs used to calculate offsets and credits may be those assumed for the transportation improvements included in the transportation improvements plan, or other costs used by the city in the ordinary course of administering its capital facilities agreements for roadways.
  - (3) No credit shall be given for a roadway facility which is not identified within the roadway improvements plan, unless the facility is on the master thoroughfare plan and the city agrees that such improvement supplies capacity to new developments other than the development paying the roadway impact fee and provisions for credits are incorporated in an agreement for credits pursuant to section 38-280.
  - (4) In no event will the city grant a credit when no roadway impact fees can be collected pursuant to this division or for any amount exceeding the total roadway impact fees due for the development, unless expressly agreed to by the city in writing.
  - (5) Credits for system facilities dedicated to and accepted by the city for a development prior to the effective date of the ordinance from which this division is derived shall be prorated among the total number of service units within such development, including existing service units, and shall be further reduced by the amount of any participation funds received from the city.
  - (6) The city may participate in the costs of a system improvement to be dedicated to the city, including costs that exceed the amount of the impact fees due for the development, in accordance with policies and rules established by the city. The amount of any credit for construction of a system facility shall be reduced by the amount of any participation funds received from the city.
- (d) Credits for construction of improvements shall be deemed created when the improvements are completed and the city has accepted the facility, or in the case of improvements constructed and accepted prior to the effective date of the ordinance from which this division is derived, on such effective date. Credits created after the effective date of the ordinance from which this division is derived shall expire ten years from the date the credit was created. Credits arising prior to such effective date shall expire ten years from such effective date. Upon application by the property owner, the city may agree to extend the expiration date for the credit on mutually agreeable terms.
- (e) Unless an agreement for credits under section 38-280 is executed providing for a different manner of applying credits against roadway impact fees due, a credit associated with a plat shall be applied at the time of application for the first building permit and, at each building permit application thereafter, to reduce impact fees due until the credit is exhausted.

(Code 1982, § 24-80; Ord. No. 08-21, § 1(24-80), 4-21-2008)

## **SECTION 38-280. AGREEMENT FOR CREDITS.**

An owner of a new development who has constructed or financed a roadway improvement or facility expansion designated in the roadway improvements plan, or other roadway improvement that supplies excess capacity, as required or authorized by the city, shall enter into an agreement with the city to provide for credits against roadway impact fees due for the development in accordance with section 38-279. The agreement shall identify the basis for the method for computing and the amount of the credit due and any reduction in credits attributable to consumption of road capacity by developed lots or tracts served by the roadway improvements. For multi-phased projects, the city may require that total credits be proportionally allocated among the phases. If authorized by the city, the agreement also may provide for allocation of credits among new developments within the project, and provisions for the timing and collection of impact fees.

(Code 1982, § 24-81; Ord. No. 08-21, § 1(24-81), 4-21-2008)

SECTIONS 38-281—38-308. RESERVED.

### SUBDIVISION IV. UPDATE AND RELIEF PROCEDURES

#### SECTION 38-309. AMENDMENT TO PLANS AND REVISION OF FEES.

- (a) The city shall update its land use assumptions and roadway improvements plans at least every five years, commencing from the date of adoption of such plans, and shall recalculate the roadway impact fees based thereon in accordance with the procedures set forth in V.T.C.A., Local Government Code ch. 395, or in any successor statute.
- (b) The city may review its land use assumptions, roadway impact fees, roadway improvements plans and other factors such as market conditions more frequently than provided in subsection (a) of this section to determine whether the land use assumptions and roadway improvements plans should be updated and the roadway impact fees recalculated accordingly, utilizing statutory update procedures.
- (c) Schedule 2 (attached to the ordinance from which this division is derived, a copy of which is on file in the city secretary's office) may be amended without revising land use assumptions and roadway improvements plans at any time prior to the update provided for in subsection (a) of this section, provided that the roadway impact fees to be collected under schedule 2 do not exceed the roadway impact fees assessed under schedule 1. Public notice and hearing is required to amend schedule 2 in accordance with the procedure for amending impact fees set forth in V.T.C.A., Local Government Code ch. 395, or in any successor statute.
- (d) If, at the time an update is required pursuant to subsection (a) of this section, the city council determines that no change to the land use assumptions, roadway improvements plan or roadway impact fees are needed, it may dispense with such update by following the procedures in V.T.C.A., Local Government Code § 395.0575 or successor statute.
- (e) The city may amend any other provisions of this division in accordance with procedures for ordinance amendments contained in the city's Charter.

(Code 1982, § 24-82; Ord. No. 08-21, § 1(24-82), 4-21-2008)

## **SECTION 38-310. APPEALS.**

- (a) The property owner or applicant for new development may appeal the following administrative decisions to the city council:
  - (1) The applicability of a roadway impact fee to the development;
  - (2) The amount of the roadway impact fee due;
  - (3) The availability of, the amount of, or the expiration of a credit;
  - (4) The application of a credit against a roadway impact fee due;
  - (5) The amount of the roadway impact fee in proportion to the benefit received by the new development; or
  - (6) The amount of a refund due, if any.
- (b) The burden of proof shall be on the appellant to demonstrate that relief should be granted by the city.
- (c) The appellant must file a written notice of appeal with the city manager within 30 days following the decision appealed from. The city manager may resolve the appeal, if the appellant agrees with the manager's decision, or refer the matter to the city council for decision with his recommendation, if the appellant requests council review. If council review is requested, the city secretary shall schedule a public hearing at which the appellant may present testimony and evidence before the city council. The council shall act on the appeal within 90 days of receipt of the notice of appeal by the city.
- (d) If the notice of appeal is accompanied by a payment or other security satisfactory to the city attorney in an amount equal to the original determination of the roadway impact fee due, the city shall process and may issue a building permit if other requirements are met while the appeal is pending.

(Code 1982, § 24-83; Ord. No. 08-21, § 1(24-83), 4-21-2008)

# SECTION 38-311. REFUNDS.

- (a) Upon application, any roadway impact fee or portion thereof collected pursuant to these regulations, which has not been expended within the service area within ten years from the date of payment, shall be refunded to the record owner of the property for which the impact fee was paid or, if the impact fee was paid by another governmental entity, to such governmental entity, together with interest calculated from the date of collection to the date of refund at the statutory rate as set forth in Article 1.03, Title 79, Revised Statutes (Vernon's Ann. Civ. St. art. 5069-1.03), or its successor statute (V.T.C.A., Finance Code § 302.002). The application for refund pursuant to this section shall be submitted within 60 days after the expiration of the ten-year period for expenditure of the fee. An impact fee shall be considered expended on a first-in, first out basis.
- (b) An impact fee collected pursuant to these regulations shall also be considered expended if the total expenditures for roadway improvements or facility expansions authorized within the service area within ten years following the date of payment exceeds the total fees collected within the service area for such improvements or expansions during such period.
- (c) If a refund is due pursuant to subsection (a) or (b) of this section, the city shall divide the difference between the amount of expenditures and the amount of the fees collected by the total number of service units assumed within the service area for the period to determine the refund due per service unit. The refund to the record owner shall be calculated by multiplying the refund due per service unit by the number of service units for the development for which the fee was paid, and interest due shall be calculated upon that amount.

(Code 1982, § 24-84; Ord. No. 08-21, § 1(24-84), 4-21-2008)

#### SECTION 38-312. REBATES.

If the building permit for a new development for which a roadway impact fee has been paid has expired, and a modified or new application has not been filed within six months of such expiration, the city shall, upon written application, rebate the amount of the impact fee to the record owner of the property for which the impact fee was paid. If no application for rebate pursuant to this section has been filed within this period, no rebate shall become due.

(Code 1982, § 24-85; Ord. No. 08-21, § 1(24-85), 4-21-2008)

## **SECTION 38-313. WAIVERS AND EXEMPTIONS.**

Pursuant to V.T.C.A., Local Government Code § 395.022, a school district is not required to pay roadway impact fees imposed under this division unless the board of trustees of the district consents to the payment of the fees by entering a contract with the city imposing the fees.

(Code 1982, § 24-86; Ord. No. 08-21, § 1(24-86), 4-21-2008)

#### **SECTION 38-314. RELIEF PROCEDURES.**

Any person who has paid a roadway impact fee or an owner of land upon which a roadway impact fee has been paid may petition the city council to determine whether any duty required by this division has not been performed within the time so prescribed. The petition shall be in writing and shall state the nature of the unperformed duty and request that the duty be performed within 60 days of the request. If the city council determines that the duty is required pursuant to this division and is late in being performed, it shall cause the duty to commence within 60 days of the date of the request and to continue until completion. This section is not applicable to matters which may be appealed pursuant to section 38-310.

(Code 1982, § 24-87; Ord. No. 08-21, § 1(24-87), 4-21-2008)

SECTIONS 38-315—38-331, RESERVED.

## SUBDIVISION V. ROADWAY IMPACT FEE SERVICE AREA AND PLANS

## SECTION 38-332. LAND USE ASSUMPTIONS AND SERVICE AREAS.

(a) Land use assumptions for roadway impact fees are hereby adopted as exhibit 1, which is division 4 of this article, a copy of which is on file in the city secretary's office.

- (b) There are hereby established four roadway service areas, constituting land within city boundaries, as depicted on exhibit 2 attached to the ordinance from which this article is derived and incorporated by reference as if fully set forth in this article, a copy of which is on file in the city secretary's office.
- (c) The boundaries of the roadway service areas may be amended from time to time, or new roadway service areas may be delineated, pursuant to the procedures in section 38-309.

(Code 1982, § 24-88; Ord. No. 08-21, § 1(24-88), 4-21-2008)

## **SECTION 38-333. ROADWAY IMPROVEMENTS PLAN.**

- (a) The roadway improvements plan for the city is hereby adopted as exhibit 3, which is attached to the ordinance from which this article is derived and incorporated by reference as if fully set forth in this division, a copy of which is on file in the city secretary's office.
- (b) The roadway improvements plan may be amended from time to time, pursuant to the procedures in section 38-309.

(Code 1982, § 24-89; Ord. No. 08-21, § 1(24-89), 4-21-2008)

## SECTION 38-334. ROADWAY FACILITIES, PER SERVICE UNIT.

- (a) The maximum impact fees per service unit for roadway facilities are hereby adopted and incorporated in schedule 1 attached to the ordinance from which this article is derived and incorporated by reference as if fully set forth in this article, a copy of which is on file in the city secretary's office.
- (b) The impact fees per service unit for roadway facilities, which are to be paid by each new development, are hereby adopted and incorporated in schedule 2 attached to the ordinance from which this article is derived and incorporated by reference as if fully set forth in this article, a copy of which is on file in the city secretary's office.
- (c) The impact fees per service unit for roadway facilities may be amended from time to time, pursuant to the procedures in section 38-309(a) through (c).

(Code 1982, § 24-90; Ord. No. 08-21, § 1(24-90), 4-21-2008)

SECTIONS 38-335—38-359, RESERVED.

## **DIVISION 3. LAND USE ASSUMPTIONS FOR IMPACT FEES**

## SECTION 38-360. LAND USE ASSUMPTIONS REPORT.

See Ordinance No. 19-43 for the 2019 Land Use Assumptions Report.

(Ord. No. 14-47, § 1, 10-20-2014; Ord. No. 19-43, § 1, 11-4-2019)

Note(s)—For updated land use assumptions for water, wastewater, and roadway impact fees, see Exhibit 'B': Land Use Assumptions for Impact Fees of Ord. No. 19-43. For updated and amended service areas for roadway impact fees, see Figure 3: Roadway Service Area of Exhibit 'B' of Ord. No. 19-43. For updated and amended service areas for water and wastewater impact fees, see Figure 4: Water/Wastewater Service Area of Exhibit 'B' of Ord. No. 19-43. For the updated and amended capital improvements plan for roadway impact fees, see Exhibit 'C': 2019 Update of Roadway Impact Fees of Ord. No. 19-43. For the updated and amended capital improvements plan for water and wastewater impact fees, see Exhibit 'D': 2019-2029 Water & Wastewater Impact Fee Update of Ord. No. 19-43. For the updated and amended land use equivalency table that converts land uses into the total service units for roadway impact fees, see Table 3: Land-Use Vehicle Mile Equivalency Table of Exhibit 'C' of Ord. No. 19-43. For the updated and amended land use equivalency table that converts land uses into number of living unit equivalents (service units) for water and wastewater impact fees, see Table No. 22: Maximum Assessable Water & Wastewater Impact Fee of Exhibit 'D' of Ord. No. 19-43.

#### **SECTION 38-361. SCHEDULES FOR IMPACT FEES.**

## (a) ROADWAY IMPACT FEES.

(1) SCHEDULE 1: ROADWAY IMPACT FEE ASSESSMENT. The following schedule is for roadway impact fee assessment.

SERVICE AREA	COST PER SERVICE UNIT
1	\$2,272.00
2	\$4,398.00
3	\$784.00
4	\$2,612.00

(3) SCHEDULE 1: ROADWAY IMPACT FEE COLLECTION. The following schedule is for roadway impact fee collection.

SERVICE AREA	COST PER SERVICE UNIT
1	\$320.00
2	\$320.00
3	\$320.00
4	\$320.00

## (c) WATER AND WASTEWATER IMPACT FEES.

(1) <u>SCHEDULE 1: MAXIMUM WATER AND WASTEWATER IMPACT FEES</u>. The following schedule is the maximum impact fees per single-family/living unit equivalent for water and wastewater facilities. The below impact fees per service unit depicted in each column also apply to new developments that were unplatted and which did not require platting at the time of development within the period listed.

	LAND PLATTED OR	LAND PLATTED OR	LAND PLATTED OR	
	REPLATTED BETWEEN	REPLATTED BETWEEN	REPLATTED BETWEEN	
	07/16/1990 &	06/02/2008 &	10/20/2014 &	LAND PLATTED
	06/02/2008 (1)	10/20/2014	11/04/2019	AFTER 11/04/2019
WATER (PER SFLUE)	\$848.00	\$4,229.03	\$3,111.05	\$3,139.04
WASTEWATER (PER SFLUE)	\$3,340.00	\$783.49	\$2,472.58	\$4,820.01

#### NOTES.

(2) SCHEDULE 2: IMPACT FEES TO BE PAID PER SERVICE UNIT FOR WATER AND WASTEWATER FACILITIES.

PER LIVING UNIT EQUIVALENT (%" WATER METER)

<sup>(1)</sup> For nonresidential uses, assessment was expressed as SFLUEs per acre: 2.11 SFLUE/acre for water impact fees and 2.17 SFLUE/acre for wastewater impact fees, within the period listed.

WATER FACILITIES	\$1,569.52
WASTEWATER FACILITIES	\$2,410.00

(Ord. No. 14-47, § 1, 10-20-2014; Ord. No. 19-43, § 1, 11-4-2019)

SECTIONS 38-362—38-398. RESERVED.

## CITY OF ROCKWALL

# ORDINANCE NO. 24-XX

AN ORDINANCE OF THE CITY COUNCIL OF THE CITY OF ROCKWALL, TEXAS, REPEALING IN ITS ENTIRETY ARTICLE III, IMPACT FEE REGULATIONS, OF CHAPTER 38, SUBDIVISIONS, OF THE MUNICIPAL CODE OF ORDINANCES, ADOPTING ARTICLE III, IMPACT FEE REGULATIONS, OF CHAPTER 38, SUBDIVISIONS, AS DEPICTED IN EXHIBIT 'A' OF THIS ORDINANCE, AND AMENDING SECTION 38-9(5), PROPORTIONALITY, OF ARTICLE I, IN GENERAL, OF CHAPTER 38, SUBDIVISIONS, AS DEPICTED IN EXHIBIT 'B' OF THIS ORDINANCE; PROVIDING FOR A PENALTY OF FINE NOT TO EXCEED THE SUM OF TWO THOUSAND DOLLARS (\$2,000.00) FOR EACH OFFENSE; PROVIDING FOR A SEVERABILITY CLAUSE; PROVIDING FOR A REPEALER CLAUSE; PROVIDING FOR AN EFFECTIVE DATE.

**WHEREAS**, the City of Rockwall adopted its impact fee program for roadway impact fees by *Ordinance No. 08-21*, and its impact fee program for water and wastewater impact fees by *Ordinance No. 90-22*; and

**WHEREAS**, the City of Rockwall recently prepared and adopted studies updating its land use assumptions, capital improvements plans, and impact fees for water, wastewater, and roadway facilities and the associated service areas and equivalency tables through *Ordinance No. 24-41*; and

**WHEREAS**, the current *Impact Fee Regulations* were originally adopted on July 16, 1990 through *Ordinance No. 90-22*, which has been amended multiple times since its inception; and

**WHEREAS**, the City has prepared revised and updated *Impact Fee Regulations* designed to provide clear more concise process and procedures for the administration and collection of impact fees within the City of Rockwall and its Extraterritorial Jurisdiction (ETJ) in compliance with State law; and,

**WHEREAS**, the City staff recommends repealing in its entirety Article III, *Impact Fee Regulations*, of Chapter 38, *Subdivisions*, of the Municipal Code of Ordinances of the City of Rockwall and a revised Article III, *Impact Fee Regulations*, of Chapter 38, *Subdivisions*, of the Municipal Code of Ordinances be adopted.

# NOW, THEREFORE, BE IT ORDAINED BY THE CITY COUNCIL OF THE CITY OF ROCKWALL, TEXAS:

**SECTION 1.** That the current Article III, *Impact Fee Regulations*, of Chapter 38, *Subdivisions*, of the Municipal Code of Ordinances of the City of Rockwall be repealed in its entirety and a revised Article III, *Impact Fees*, of Chapter 38, *Subdivisions*, of the Municipal Code of Ordinances shall be adopted as specifically described in *Exhibit 'A'* of this ordinance;

**SECTION 2.** That the current Section 38-9(5), *Proportionality*, of Article I, *In General*, of Chapter 38, *Subdivisions*, of the Municipal Code of Ordinances of the City of Rockwall be amended as described in *Exhibit 'B'* of this ordinance:

**SECTION 3.** That any person, firm, or corporation violating any of the provisions of this ordinance shall be deemed guilty of a misdemeanor and upon conviction shall be punished by a penalty of fine

Ch. 38, Subdivisions, Municipal Code of Ordinances Page 1 Ordinance No. 24-XX:

not to exceed the sum of *Two Thousand Dollars* (\$2,000.00) for each offense and each and every day such offense shall continue shall be deemed to constitute a separate offense;

**SECTION 4. FINDINGS.** The City Council finds all of the above recitals to be true and correct and incorporates the same in this Ordinance as findings of fact;

**SECTION 5. SEVERABILITY.** That if any section, paragraph, or provision of this ordinance or the application of that section, paragraph, or provision to any person, firm, corporation or situation is for any reason judged invalid, the adjudication shall not affect any other section, paragraph, or provision of this ordinance or the application of any other section, paragraph or provision to any other person, firm, corporation or situation, nor shall adjudication affect any other section, paragraph, or provision of the Unified Development Code, and the City Council declares that it would have adopted the valid portions and applications of the ordinance without the invalid parts and to this end the provisions for this ordinance are declared to be severable;

**SECTION 6. REPEALING ORDINANCE IN CONFLICT.** All ordinances or parts of ordinances in conflict herewith are hereby repealed to the extent of such conflict;

**SECTION 7.** That this ordinance shall take effect immediately from and after its passage;

PASSED AND APPROVED BY THE CITY COUNCIL OF THE CITY OF ROCKWALL, TEXAS, THIS THE 6<sup>TH</sup> DAY OF JANUARY, 2024.

ATTEST:	Trace Johannesen, <i>Mayor</i>
Kristy Teague, City Secretary	
APPROVED AS TO FORM:	
Frank J. Garza, City Attorney	
1 <sup>st</sup> Reading: December 16, 2024	

Ch. 38, Subdivisions, Municipal Code of Ordinances Page 2
Ordinance No. 24-XX;

January 6, 2024

2<sup>nd</sup> Reading:

Article III, Impact Fees, of Chapter 38, Subdivisions, Municipal Code of Ordinances

# ARTICLE III. IMPACT FEES

# **DIVISION 1. IMPACT FEE REGULATIONS**

## **SECTION 38-103. PURPOSE.**

The purpose of this *Article* is intended to assure the provision of adequate public facilities (*i.e.* water, wastewater, and roadway facilities) needed to serve a new development in the City of Rockwall by requiring that each development pay its fair share of the costs of such improvements necessitated by and attributable to such new development.

#### SECTION 38-104. AUTHORITY.

This Article is adopted pursuant to Chapter 395, Financing Capital Improvements Required by New Development in Municipalities, Counties, and Certain Other Local Governments, of the Texas Local Government Code (TLGC). The provisions of this Article shall not be construed to limit the power of the City of Rockwall to utilize other methods authorized under the laws of the State of Texas or pursuant to other municipal powers to accomplish the purposes set forth in this Article, whether in substitution or in conjunction with this Chapter. Guidelines may be developed by ordinance, resolution, or otherwise to implement and administer this Article.

# **SECTION 38-105. DEFINITIONS.**

When the following words, terms, and phrases are used in this *Article* they shall have the following meanings ascribed to them (except where the context clearly indicates a different meaning):

- (1) <u>Assessment</u>. An Assessment is the determination of the amount of the maximum *Impact Fee* per service unit that can be imposed on new development pursuant to this *Article*.
- (2) <u>Capital Improvement</u>. A <u>Capital Improvement</u> is any of the following facilities with a life expectancy of three (3) or more years that are owned and operated by or on the behalf of the City of Rockwall:
  - (a) Water supply, treatment and distribution facilities.
  - (b) Wastewater collection and treatment facilities.
  - (c) Stormwater, drainage and flood control facilities (whether or not they are located within the service area).
  - (d) Roadway facilities.
- (3) <u>Capital Improvements Plan</u>. A <u>Capital Improvements Plan</u> is a plan contemplated by the ordinance that identifies capital improvements or facility expansions for which <u>Impact Fees</u> are paid.
- (4) City. City shall mean the City of Rockwall, Texas.
- (5) City Council. City Council shall mean the City Council of the City of Rockwall, Texas.
- (6) <u>Credit</u>. A Credit is a reduction in the amount of an Impact Fee for a new development, either by a decrease in the number of service units attributable to such development or a decrease in the amount of an Impact Fee otherwise due, that results from the contribution of land, improvements or funds to construct a system improvement in accordance with the City's subdivision and development regulations, policies, or requirements.
- (7) <u>Facility Expansion</u>. A Facility Expansion is the expansion of the capacity of an existing facility that serves the same function as an otherwise necessary new capital improvement, in order that the existing facility may serve new development. The term does <u>not</u> include the repair, maintenance, modernization or expansion of an existing facility to serve existing development.

Article III, Impact Fees, of Chapter 38, Subdivisions, Municipal Code of Ordinances

- (8) <u>Final Plat Recordation</u>. Final Plat Recordation indicates the point at which the applicant has complied with all conditions of approval and the subdivision plat has been filed of record in Rockwall County.
- (9) <u>Impact Fee</u>. A charge or assessment imposed as set forth in this *Article* against a new development in order to recoup costs of capital improvements or facility expansions identified in the Capital Improvements Plan and necessitated by and attributable to the new development. The term does <u>not</u> include:
  - (a) Required dedications of land for public parks or payments in lieu thereof.
  - (b) Dedication of rights-of-way or easements or construction or dedication of on-site or off-site water distribution, wastewater collection, drainage facilities, streets, sidewalks, or curbs if the dedication or construction is required by a valid ordinance and is necessitated by and attributable to the new development.
  - (c) Lot or acreage fees or pro-rata fees to be placed in trust funds for the purpose of reimbursing developers for oversizing or constructing water or wastewater mains or lines.
  - (d) Other pro-rata fees for reimbursement of water or wastewater mains or lines extended by the City of Rockwall.
- (10)<u>Land Use Assumptions</u>. Land Use Assumptions are the projections of population and employment growth and associated charges in land use, densities and intensities adopted by the City of Rockwall, as may be amended from time to time, upon which the Capital Improvements Plans are based.
- (11) <u>Land Use Equivalency Table</u>. The table that converts demand for capital improvements generated by various land uses to numbers of service units, as may be amended from time-to-time. The <u>Land Use Equivalency Table</u> may be incorporated in a schedule of <u>Impact Fee Rates</u>.
- (12) <u>New Development</u>. A <u>New Development</u> is a project involving the construction, reconstruction, redevelopment, conversion, structural alteration, relocation, or enlargement of any structure, or any use or extension of land, which has the effect of increasing the requirements for capital improvements or facility expansions, measured by the number of service units to be generated by such activity, and which requires either the approval and filing with the county in which the property is located on a subdivision plat pursuant to these subdivision regulations or the issuance of a building permit, and which has not been exempted from these regulations by the provisions provided in this *Chapter*.
- (13) Off-Site. A facility or expansion that is now a Site-Related Facility (see Site-Related Facility).
- (14) <u>Property Owner</u>. Any person, corporation, legal entity or agent there of having a legal or equitable interest in the land for which an <u>Impact Fee</u> becomes due. The term <u>Property Owner</u> includes the developer for the new development.
- (15) <u>Proportionality</u>. Proportionality means that the impact fees imposed on a new development shall be reasonably related to the demand for public facilities generated by that development and shall not exceed the cost of providing the necessary public facilities to serve the development, as identified in the Capital Improvements Plans, in compliance with Chapter 395, Financing Capital Improvements Required by New Development in Municipalities, Counties, and Certain Local Governments, of the Texas Local Government Code (TLGC) [see Section 38-9(5)].
- (16) <u>Recoupment</u>. The imposition of an *Impact Fee* to reimburse the City of Rockwall for capital improvements or facility expansions, which the City has previously oversized to serve new development.
- (17) Roadway (or Roadway Facilities). A Roadway or Roadway Facilities shall be any principal, major or minor arterial or collector designated in the City of Rockwall's adopted Master Thoroughfare Plan, as may be amended from time-to-time. The term Roadway also includes any thoroughfare designated as a numbered highway on the official Federal and/or State Highway System, to the extent that the City incurs capital improvement costs for such facilities.
- (18) <u>Service Area</u>. The area within the City of Rockwall and/or the City's Extraterritorial Jurisdiction (ETJ), as identified in the Land Use Assumptions, to be served by the capital improvements or facilities expansions specified in the Capital Improvements Plan, except for Roadway Facilities Service Area means any one of the individual Service Areas with the City of Rockwall's corporate boundaries as identified in the Land Use Assumptions and Capital Improvements Plan.

Article III, Impact Fees, of Chapter 38, Subdivisions, Municipal Code of Ordinances

- (19) <u>Service Unit</u>. The standardized measure of consumption, use, generation or discharge attributable to an individual unit of development, calculated in accordance with the generally accepted engineering and/or planning standards, as indicated in the *Land Use Equivalency Tables* located in the *Study* (see *Study*).
- (20) <u>Site-Related Facilities</u>. An improvement or facility which is for the primary use or benefit of a new development and/or which is for the primary purpose of safe and adequate provision of roadway, water, or wastewater facilities to serve the new development, and which is not included in the *Capital Improvements Plan* and for which the property owner is solely responsible under subdivision or other applicable regulations or which is located at least partially on the subdivision plat which is being considered for *Impact Fee Assessment*. Site-Related Facilities include that portion of an off-site water or wastewater main, equivalent to a standard size water or wastewater main, which is necessary to connect and serve any new development per the City's standards and of which has not been included in the City's *Impact Fee Capital Improvements Plan*.
- (21) <u>Study</u>. The Study shall mean the most recently adopted Roadway Impact Fee Update and the most recently adopted Water & Wastewater Impact Fee Update as referenced in this Article.
- (22) <u>Subdivision Plat</u>. Any type of <u>Subdivision Plat</u> required by law to be filed with Rockwall County, including but not limited to, a <u>Final Plat</u>, and/or <u>Amending Plat</u>, but excluding <u>Preliminary Plat</u> and/or <u>Vacating Plat</u>.
- (23) <u>System Facility</u>. A capital improvement or facility expansion, which is designated in the *Capital Improvements Plan* and which is not a *Site-Related Facility*. The term *System Facility* includes any improvement which is located off-site, or within or on the perimeter of the development site.
- (24) <u>Utility Connection</u>. The authorization to install a meter for connecting a new development to the City of Rockwall's water system or wastewater system.
- (25) <u>Wastewater Facility</u>. A wastewater interceptor or main, lift station or other facility or improvement for providing wastewater collection and treatment included within the City of Rockwall's collection system for wastewater. Wastewater facility includes -- but is not limited to -- land, easements or structures associated with such facilities. Wastewater Facility excludes a Site-Related Facility.
- (26) <u>Water Facility</u>. A water interceptor or main, pump station, storage tank or other facility or improvement used for providing water supply, treatment and distribution service included within the City's water storage and distribution system. Water Facility includes -- but is not limited to -- land, easements or structures associated with such facilities. Water facility excludes Site-Related Facility.
- (27) Water Meter. A device for measuring the flow of water to a development, whether for domestic or for irrigation purposes.

## **SECTION 38-106. APPLICABILITY.**

- (1) <u>Water and Wastewater Impact Fees</u>. The provisions of this *Article* regarding water and wastewater impact fees shall apply to all new development or redevelopment -- when increasing the impact of an existing development -- within the corporate boundaries of the City of Rockwall and its Extraterritorial Jurisdiction (ETJ). No new development shall be exempt from the assessment of impact fees pursuant to this ordinance.
- (2) <u>Roadway Impact Fees</u>. The provisions of this *Article* regarding roadway impact fees shall apply to all new development or redevelopment -- when increasing the impact of an existing development -- within the corporate boundaries of the City of Rockwall, not including the Extraterritorial Jurisdiction (ETJ).

#### SECTION 38-107, LAND USE ASSUMPTIONS REPORT.

The <u>2019 Land Use Assumptions for Impact Fees Report</u> has been reviewed, evaluated, updated, and revised, and the City Council finds that the land use assumptions contained in the <u>2024 Land Use Assumptions for Impact Fees Report</u> are hereby

Ch. 38, Subdivisions, Municipal Code of Ordinances Page 5 Ordinance No. 24-XX:

Article III, Impact Fees, of Chapter 38, Subdivisions, Municipal Code of Ordinances

adopted and approved (see <u>Ordinance No. 24-41</u>). These assumptions may be revised by the City Council in accordance with procedures set forth in Chapter 395, *Financing Capital Improvements Required by New Development in Municipalities, Counties, and Certain Local Governments*, of the Texas Local Government Code (TLGC).

#### SECTION 38-108, CAPITAL IMPROVEMENTS PLAN.

The official Capital Improvements Plans for roadway, water, and wastewater impact fees shall be those last reviewed, evaluated, updated and revised in accordance with the provisions of this Article and the requirements of Chapter 395, Financing Capital Improvements Required by New Development in Municipalities, Counties, and Certain Local Governments, of the Texas Local Government Code (TLGC). Furthermore, the City Council finds that the Capital Improvements Plans as set forth in Exhibits 'C' & 'D' of Ordinance No. 24-41 are hereby adopted and approved as the official Capital Improvements Plans for the City of Rockwall. The Capital Improvements Plans may be amended from time-to-time, pursuant to the procedures in Section 38-119.

#### SECTION 38-109. IMPACT FEE SERVICE AREAS.

- (1) <u>Water and Wastewater Impact Fee Service Area</u>. The water and wastewater service area shall be composed of the land within the corporate limits of the City of Rockwall and the City's Extraterritorial Jurisdiction (ETJ) as depicted in the Land Use Assumptions Report referenced in <u>Section 38-107</u>. The boundaries of the Water and Wastewater Service Area may be amended from time-to-time, pursuant to the procedures in <u>Section 38-119</u>.
- (2) Roadway Impact Fee Service Areas. There shall be four (4) roadway service areas composed of land within the corporate limits of the City of Rockwall as depicted in the Land Use Assumptions Report referenced in Section 38-107. The boundaries of the Roadway Service Areas may be amended from time-to-time, or new roadway service areas may be delineated, pursuant to the procedures in Section 38-119.

## SECTION 38-110. ASSESSMENT AND COLLECTION SCHEDULES.

The previously adopted impact fees for roadway, water, and wastewater have been reviewed, evaluated, updated and revised, and the City Council finds that:

- (1) <u>Roadway Impact Fees</u>. The adopted and approved impact fee assessment and collection rate for roadways shall be as follows:
  - (a) Schedule 1: Roadway Impact Fee Assessment. The following schedule is for roadway impact fee assessment.

SERVICE	COST PER SERVICE
AREA	UNIT
1	\$3,842.00
2	\$4,212.00
3	\$4,266.00
4	\$4,778.00

(b) Schedule 2: Roadway Impact Fee Collection. The following schedule is for roadway impact fee collection.

		CC			
SERVICE AREA	RESIDENTIAL	COMMERCIAL	OFFICE	INDUSTRIAL	INSTITUIONAL
1	\$1,345.00	\$1,921.00	\$1,345.00	\$1,537.00	\$1,345.00
2	\$1,345.00	\$1,921.00	\$1,345.00	\$1,537.00	\$1,345.00
3	\$1,345.00	\$1,921.00	\$1,345.00	\$1,537.00	\$1,345.00
4	\$1,345.00	\$1,921.00	\$1,345.00	\$1,537.00	\$1,345.00

Ch. 38, Subdivisions, Municipal Code of Ordinances Ordinance No. 24-XX:

Page 6

Article III, Impact Fees, of Chapter 38, Subdivisions, Municipal Code of Ordinances

- (2) <u>Water and Wastewater Impact Fees.</u> The adopted and approved impact fee assessment and collection rate for water and wastewater shall be as follows:
  - (a) <u>Schedule 3: Maximum Water and Wastewater Impact Fees</u>. The following schedule is the maximum impact fees per Single-Family Living Unit Equivalent (SFLUE) for water and wastewater facilities. The below impact fees per service unit depicted in each column also apply to new developments that were unplatted and which did not require platting at the time of development within the period listed.

	LANI	LAND PLATTED OR REPLATTED BETWEEN						
	07/16/1990				LAND			
	&				PLATTED			
	06/02/2008	06/02/2008 &	10/20/2014 &	11/05/2019 &	AFTER			
	(1)	10/20/2014	11/04/2019	10/07/2024	10/07/2024			
WATER (PER SFLUE)	\$848.00	\$4,229.03	\$3,111.05	\$3,139.04	\$3,960.37			
WASTEWATER (PER SFLUE)	\$3,340.00	\$783.49	\$2,472.58	\$4,820.01	\$6,498.41			

### NOTES:

(b) Schedule 4: Impact Fees to be Paid Per Service Unit for Water and Wastewater Facilities.

	PER LIVING UNIT EQUIVALEN	T (%" WATER
	METER)	•
WATER FACILITIES		\$1,980.19
WASTEWATER		\$3,249.21
FACILITIES		

# SECTION 38-111. IMPACT FEES AS A CONDITION OF APPROVAL OF NEW DEVELOPMENT AND ISSUANCE OF A PERMIT.

A Subdivision Plat for new development -- inside or outside the corporate boundaries of the City -- shall <u>not</u> be released for filing with Rockwall County without the assessment of the applicable *Impact Fees* pursuant to this *Article*. In cases where no Subdivision Plat is submitted to the City of Rockwall for new development -- inside or outside the corporate boundaries of the City --, no application for a utility connection shall be approved and/or building permit or Certificate of Occupancy (CO) issued without the assessment of the applicable *Impact Fees* pursuant to this Article. In addition, for all new development -- inside or outside the corporate boundaries of the City -- no utility connection shall be approved and/or building permit or Certificate of Occupancy (CO) issued until the property owner or owners has paid the applicable impact fees imposed by and calculated in accordance with the requirements of this Article or as remedied by contract for payment by other financing mechanisms as approved by the City of Rockwall and executed by all parties.

## **SECTION 38-112. ASSESSMENT OF IMPACT FEES.**

- (1) The assessment of *Impact Fees* for any new development shall be calculated at the time of *Final Plat* approval. In cases where no subdivision plat is necessary -- *pursuant to the requirements of this Chapter* --, assessment of *Impact Fees* shall occur at the time an application is made for a building permit or utility connection, whichever occurs first. For the purposes of phasing in the application of this *Article*, *Final Plats* that have been approved -- *either through action by the City or failure* to act by the City -- on or before the effective date of the ordinance from which this *Article* is derived, the assessment of *Impact Fees* for the new development to which the *Final Plat* applies shall be calculated and made in accordance with the *Impact Fee* requirements existing prior to the adoption of the ordinance from which this *Article* is derived.
- (2) Following the initial assessment of *Impact Fees* pursuant to Subsection (1) of this section, the amount of the impact fee assessment per service unit for the development cannot be increased, unless the owner proposes to change the approved

Page 7

Ch. 38, Subdivisions, Municipal Code of Ordinances Ordinance No. 24-XX:

<sup>(1)</sup> For non-residential uses, assessment was expressed as SFLUEs per acre: 2.11 SFLUE/acre for water impact fees and 2.17 SFLUE/acre for wastewater impact fees, within the period listed.

Article III, Impact Fees, of Chapter 38, Subdivisions, Municipal Code of Ordinances

development or building size through the submission of a new application for *Subdivision Plat* or other development application that results in approval of additional service units, in which case the *Impact Fee Rate* will be reassessed for increased meter size or additional meters or service units at the *Impact Fee Rate* that is then in effect.

- (3) Following the submittal of any *Subdivision Plat* that results in an increase in the number of service units, a new assessment shall be made in accordance with Subsections (1) & (2) of this section.
- (4) Approval of an Amending Plat pursuant to Subsection 38-7(8), Amending Plats, of this Chapter is not subject to reassessment for an Impact Fee.
- (5) Following the lapse or expiration of a Subdivision Plat that has been approved in accordance with Subsection 38-7(4), Final Plats or Subsection 38-7(7), Replats, of this Chapter, or a Subdivision Plat deemed to be approved due to the City of Rockwall's failure to act, pursuant to the Texas Local Government Code and this Chapter, a new assessment shall be performed at the time of new Subdivision Plat approval in accordance with this Article.

#### SECTION 38-113. COMPUTATION OF IMPACT FEES.

- (1) At the time of Subdivision Plat approval, or at the time a request for a utility connection for a property in the City's corporate limits or Extraterritorial Jurisdiction (ETJ) is made -- for which a Subdivision Plat was not submitted to the City -- for all new developments, the City shall compute the Impact Fees due for the new development in the following manner:
  - (a) The amount of each type of impact fee due (*i.e. roadway, water, and wastewater*) shall be determined by multiplying the number of each type of service units generated by the new development by the impact fee due for each type of service unit in the applicable service areas as set forth by <u>Section 38-110</u> and the ordinance from which this *Article* is derived.
  - (b) The amount of each *Impact Fee* due shall be reduced by any allowable credits for that category of capital improvements in the manner provided by <u>Section 38-115</u>.
- (2) Whenever a property owner proposes to increase the number of service units for a new development, the additional *Impact Fees* collected for such new service units shall be determined by using the amount of *Impact Fee* per service unit in <u>Section 38-10</u>, and such additional fee shall be collected at the time of issuance of a new building permit. For an area in the City's Extraterritorial Jurisdiction (ETJ) for which a *Subdivision Plat* was not required to be submitted to the City, the additional fee shall be collected prior to or at the time of enlargement of the connection to the City's existing system.

## SECTION 38-114. COLLECTION METHOD FOR IMPACT FEES.

Impact fees shall be collected at the time the City of Rockwall issues a building permit for new development inside the City's corporate limits, or at the time of application for an individual meter connection to the utility system for property outside the City's corporate limits in the City's Extraterritorial Jurisdiction (ETJ), unless an agreement with the City has been executed providing for a different time of payment.

## SECTION 38-115. CREDITS AGAINST IMPACT FEES.

- (1) The City of Rockwall shall credit the contribution of land, improvements, or funding for the construction of any system facility that is required or agreed to by the City, pursuant to the rules established in this section or pursuant to the administrative guidelines promulgated by the City of Rockwall. The credit shall be associated with a subdivision plat or other detailed plan for development for the property that is to be served by the capital improvements and/or expansion facility.
- (2) All credits against *Impact Fees* shall be subject to the following limitations and shall be granted based on this *Article*, and any additional administrative guidelines that may be adopted by the City of Rockwall.

Article III, Impact Fees, of Chapter 38, Subdivisions, Municipal Code of Ordinances

- (a) No credit shall be given for the dedication or construction of site-related facilities.
- (b) No credit shall exceed an amount equal to the assessed Impact Fee.
- (c) The unit costs used to calculate credits may be those assumed for the capital improvements or expansion facilities.
- (d) No credit shall be given for capital improvements or expansion facilities which are not identified on the *Capital Improvements Plans*, unless the capital improvement or expansion facility is included in the *Master Thoroughfare Plan*, and the City agrees that such improvement supplies capacity to new developments other than the development paying the *Impact Fee* and provisions for credits are incorporated into a *Credit Agreement* pursuant to Subsection (6) of this section.
- (e) In no event will the City of Rockwall grant a credit when no *Impact Fees* can be collected pursuant to this *Article* or for any amount exceeding the total *Impact Fees* due for the development, unless expressly agreed to in writing by the City of Rockwall.
- (f) Credits for system facilities dedicated to and accepted by the City of Rockwall for a development prior to the effective date of the ordinance from which this *Article* is derived shall be prorated among the total number of service units within such development, including existing service units, and shall be further reduced by the amount of any participation funds received from the City.
- (g) The City of Rockwall may participate in the costs of a system improvement to be dedicated to the City, including costs that exceed the amount of the *Impact Fees* due for the development, in accordance with the policies and rules established by the City. The amount of any credit for construction of a system facility shall be reduced by the amount of any participation funds received from the City.
- (3) <u>Process for Requesting Credits</u>. An applicant or developer of a new development must apply for a credit against *Impact Fees* due for the development either [1] at or before the time the *Impact Fee* is assessed in accordance with <u>Section 38-112</u>, or [2] at a different time agreed to by the City. To request a credit against *Impact Fees* due, the applicant or developer shall file a petition for credits with the City in writing. The contents of such petition shall be established by administrative guidelines.
- (4) <u>Methods for Applying Credits</u>. A credit associated with a new development shall be applied against an *Impact Fee* in the following manner:
  - (a) For single-family, townhome, or duplex lots in a new development consisting only of single-family, townhome, or duplex residential development where one (1) residential unit is proposed to be established on one (1) residential lot, such credit shall be prorated equally among such lots, to be applied at the time of application for a building permit for each lot, against *Impact Fees* to be collected at the time the building permit is issued.
  - (b) For all types of new development other than those listed in Subsection (4)(a) above -- including those involving mixed use developments -- the credit applicable to the new development shall be applied to the *Impact Fee* due at the time the building permit is issued.
  - (c) At its sole discretion, the City of Rockwall may authorize an alternative method for applying credits upon written agreement with the property owner through a *Credit Agreement*.
- (5) <u>Expiration of Credits</u>. If a credit applicable to a subdivision plat has not been exhausted within ten (10) years from: [1] the acquisition of the first building permit issued; or [2] in the cases for which no subdivision plat is submitted to the City of Rockwall, the acquisition of the first building permit issued <u>or</u> the acquisition of the first Certificate of Occupancy (CO) is issued <u>or</u> utility connection is made after the effective date of the adoption of the applicable <u>Impact Fee -- whichever occurs</u> first -- or within such period as may otherwise be designated by a <u>Credit Agreement</u>, such credit shall lapse.
- (6) <u>Credit Agreements</u>. An applicant or developer of new development who proposes to construct or finance a capital improvement or facility expansion designated in the <u>Capital Improvements Plans</u>, or other facility improvement that supplies excess capacity, as required or authorized by the City of Rockwall, shall enter into an agreement with the City to provide for <u>Ch. 38, Subdivisions, Municipal Code of Ordinances</u>

  Page 9

  City of Rockwall, Texas

Ordinance No. 24-XX;

Article III, Impact Fees, of Chapter 38, Subdivisions, Municipal Code of Ordinances

credits against *Impact Fees* due for the development in accordance with the requirements of Subsection (1), (2), (3), (4), & (5) above. The agreement shall identify the basis for the method of computing the amount of the credit due and any reduction in credits attributable to the consumption of capacity by developed lots or tracts served by the improvements. For multi-phased projects, the City of Rockwall may require that total credits be proportionally allocated among phases. If authorized by the City, the agreement may also provide for the allocation of credits among new developments within the project, and provisions for the timing and collection of *Impact Fees*; however, in no case shall credits be transferable to other new developments not associated with the capital improvements or facility expansions.

#### SECTION 38-116, ESTABLISHMENT OF ACCOUNTS.

- (1) The City of Rockwall shall establish an account to which interest is allocated for each service area for each type of capital facility for which an *Impact Fee* is imposed pursuant to this *Article*. Each *Impact Fee* collected within the service area shall be deposited in such account.
- (2) Interest earned on the account into which the *Impact Fees* are deposited shall be considered funds of the account and shall be used solely for the purposes authorized in <u>Section 38-117</u>.
- (3) The City of Rockwall shall establish adequate financial and accounting controls to ensure that *Impact Fees* are disbursed from the account are utilized solely for the purposes authorized in <u>Section 38-117</u>.
- (4) The City of Rockwall shall maintain and keep financial records for *Impact Fees*, which shall show the source and disbursement of all fees collected in or expended from each service area. The records of the account into which *Impact Fees* are deposited shall be open for public inspection and copying during ordinary business hours. The City of Rockwall may establish a fee for copying services.

## SECTION 38-117. USE OF PROCEEDS OF IMPACT FEES.

- (1) The Impact Fees collected for each service area pursuant to the requirements of this Article may be used to finance or recoup the costs of any capital improvements or facility expansions identified in the Capital Improvements Plan for the service area, including but not limited to, the construction contract price, surveying and engineering fees, and land acquisition costs (including land/easement purchases, court awards and costs, attorney's fees, and expert witness fees). Impact Fees may also be used to pay the principal sum and interest and other finance costs on bonds, notes or other obligations issued by or on behalf of the City of Rockwall to finance such capital improvements or facility expansions. Impact Fees may also be used to pay fees actually contracted to be paid to an independent qualified engineer or financial consultant for the preparation of or updating the Capital Improvements Plan.
- (2) Impact Fees collected pursuant to this Article shall not be used to pay any of the following expenses:
  - (a) Construction, acquisition or expansion of public facilities or assets other than capital improvements or facility expansions identified in the *Capital Improvements Plan*.
  - (b) Repair, operation, or maintenance of existing or new capital improvements of facility expansions.
  - (c) Upgrade, update, expansion, or replacement of existing capital improvements to provide better service to existing development (i.e. in order to meet stricter safety, efficiency, environmental or regulatory standards).
  - (d) Administrative and operating costs of the City of Rockwall.

## **SECTION 38-118. REFUNDS OF IMPACT FEES.**

(1) Upon application by a property owner, any *Impact Fee* or portion there of collected pursuant to the regulations of this *Article*, which has not been expended within the service area within ten (10) years from the date of payment, shall be

Ch. 38, Subdivisions, Municipal Code of Ordinances Page 10 Ordinance No. 24-XX;

Article III, Impact Fees, of Chapter 38, Subdivisions, Municipal Code of Ordinances

refunded. Payments shall be refunded to the record owner of the property for which the *Impact Fee* was paid or -- *if the Impact Fee was paid by another government entity* -- to such governmental entity, together with interest calculated from the date of payment to the date of refund at the statutory rate as set forth in <u>Section 302.002 of the Texas Finance Code</u> or its successor statute. The application for refund pursuant to this *Article* shall be submitted within 60-days after the expiration of the ten (10) year period for expenditure of the fee. An *Impact Fee* shall be considered expended on a *first-in*, *first out* basis.

- (2) An *Impact Fee* collected pursuant to this *Article* shall also be considered expended if the total expenditures for capital improvements or facility expansions within the service area within ten (10) years following the date of payment exceeds the total fees collected within the service area for such improvements or expansions during such period.
- (3) If a refund is due pursuant to Subsections (1) & (2), the City of Rockwall shall divide the difference between the amount of expenditures and the amount of the fees collected by the total number of service units assumed within the service area for the period to determine the refund due per service unit. The refund to the record owner shall be calculated by multiplying the refund due per service unit by the number of service units for the development for which the fee was paid, and interest due shall be calculated upon that amount.
- (4) Application for refunds shall be submitted to the City of Rockwall on a form approved by the City for such purposes. Within 90-days of the receipt of the application, the City shall provide the applicant -- in writing -- with a decision on the refund request.

## SECTION 38-119. AMENDMENT TO PLAN AND REVISIONS OF IMPACT FEES.

- (1) The City of Rockwall shall update is *Land Use Assumptions* and *Capital Improvements Plans* at least every five (5) years, commencing from the date of adoption of such plans, and shall recalculate the *Impact Fees* based thereon in accordance with the procedures set forth in <a href="Chapter 395">Chapter 395</a>, *Financing Capital Improvements Required by New Development in Municipalities, Counties, and Certain Other Local Governments*, of the Texas Local Government Code (TLGC), or in any successor statute.
- (2) The City of Rockwall may review its Land Use Assumptions, Impact Fees, and Capital Improvements Plans and other factors such as market conditions more frequently than provided in Subsection (1) to determine whether the Land Use Assumptions and Capital Improvements Plans should be updated and the Impact Fee recalculated accordingly, utilizing the statutory update procedures.
- (3) If, at the time an update is required pursuant to Subsection (1), the City Council determines that no change to the Land Use Assumptions, Capital Improvements Plans, or Impact Fee is needed, it may dispense with such update by following the procedures of Section 395.0575 of the Texas Local Government Code (TLGC) or successor statue.
- (4) The City of Rockwall may amend any other provisions of this *Article* in accordance with the procedures for amendments as stipulated by this Municipal Code of Ordinances or the City's Charter.

#### SECTION 38-120. USE OF OTHER FINANCING MECHANISMS.

- (1) The City of Rockwall may finance capital improvements or facility expansions designated in the *Capital Improvements Plan* through the issuance of bonds, through the formation of Public Utility Districts (PUDs)/Public Improvement Districts (PIDs) or other assessment districts, or through any other authorized mechanism, in such a manner and subject to such limitations as may be provided by law, in addition to the use of *Impact Fees*.
- (2) Except as otherwise provided in this *Chapter*, the assessment and collection of an *Impact Fee* shall be additional and supplemental to -- and not in substitution of any other tax, fee charge, or assessment which is lawfully imposed on and due against the property.
- (3) The City Council may decide that the City of Rockwall will pay all or a part of capital improvements or facility expansions due for a new development pursuant to duly adopted criteria.

Ch. 38, Subdivisions, Municipal Code of Ordinances Page 11
Ordinance No. 24-XX:

Article III, Impact Fees, of Chapter 38, Subdivisions, Municipal Code of Ordinances

## SECTION 38-121, IMPACT FEE AS AN ADDITIONAL AND SUPPLEMENTAL REGULATION.

- (1) Impact Fees established by this Article are additional and supplemental to -- and not in substitution of -- any other requirements imposed by the City of Rockwall on the development of land or the issuance of building permits or a Certificate of Occupancy (CO). Such fee is intended to be consistent with and to further the policies of the City of Rockwall's Comprehensive Plan, the Capital Improvements Plan, the Unified Development Code (UDC), the subdivision requirements contained in this Chapter, and other polices, ordinances, and/or resolutions by which the City of Rockwall seeks to ensure the provisions of adequate public facilities in conjunction with the development of land.
- (2) This Article shall not affect -- in any manner -- the permissible use of a property, the density of a development, the design, and improvement standards and requirements, or any other aspect of the development of land or provision of public improvements subject to the Unified Development Code (UDC) and the subdivision requirements contained in this Chapter, or other regulations of the City of Rockwall, which shall be operative and remain in full force and effect without limitation with respect to all such development.

## SECTION 38-122. WAIVERS AND EXEMPTIONS.

Pursuant to <u>Section 395.022 of the Texas Local Government Code (TLGC)</u>, a school district is not required to pay *Impact Fees* under this *Article* unless the Board of Trustees of the school district consents to the payment of the fees by entering a contract with the City imposing the fees.

# **SECTION 38-123. RELIEF PROCEDURES.**

Any person who has paid an *Impact Fee* or an owner of land upon which an impact fee has been paid may petition the City Council to determine whether any duty required by this *Article* has not been performed within the time so prescribed. The petition shall be in writing and shall state the nature of the unperformed duty and request that the duty be performed within 60-days of the request. If the City Council determines that the duty is required pursuant to this *Article* and is late in being performed, it shall cause the duty to commence within 60-days of the date of the request and to continue until completion.

**DIVISION 2. LAND USE ASSUMPTIONS FOR IMPACT FEES** 

Ch. 38, Subdivisions, Municipal Code of Ordinances Page 12 Ordinance No. 24-XX;

Section 38-9, Subdivision Requirements, of Article III, Impact Fee Regulations, of Chapter 38, Subdivisions, Municipal Code of Ordinances

## CHANGES = HIGHLIGHTED

- (5) <u>Proportionality</u>. The city recognizes that there is a direct correlation between the increased demand on public facilities and infrastructure created by a new development, the city's requirements for the dedication of rights-of-way and easements, and the construction of a fair and proportional share of the improvements necessary to offset the impacts of new development on the city's existing public facilities and infrastructure. Based on this it is the desire of the city that new development projects contribute a fair and proportional share of the costs necessary to offset the created impact.
  - (a) <u>Determination of Proportionality</u>. Prior to the submittal of a development application for a preliminary plat, final plat, or replat, a property owner or developer may request in writing a determination of proportionality from the city engineer affirming that each public infrastructure improvement to be imposed as a condition of approval for a subdivision plat is roughly proportionate to the demand created by the proposed development on the city's public facilities and infrastructure. This determination shall take into consideration the nature and extent of the development proposed.
  - (b) <u>Determination of Proportionality Submission Requirements</u>. In addition to the written request for a determination of proportionality, the city engineer may require supplementary information of the property owner or developer relating to the proposed development or public facilities and infrastructure.
  - (c) <u>Criteria for a Determination of Proportionality</u>. In making a decision on a determination of proportionality the city engineer may rely upon categorical findings pertaining to:
    - (1) The location of proposed or existing on-site improvements.
    - (2) The proposed or potential use of the land.
    - (3) The timing and sequence of development in relation to the availability of adequate levels of public facilities.
    - (4) Impact fee studies or other studies that measure the demand for services created by the development and the impact on the city's public facilities and infrastructure. The full cost to provide service shall be used in the assessment.
    - (5) The function of the public infrastructure improvements in serving the proposed development.
    - (6) The degree to which public infrastructure improvements that will serve the subdivision are supplied by other developments.
    - (7) The anticipated participation by the city in the costs of such improvements.
    - (8) Any reimbursements for the costs of public infrastructure improvements for which the proposed development is eligible.
    - (9) Any other information relating to the mitigating effects of the public infrastructure improvements on the impacts created by the development on the city's public facilities and infrastructure.
  - (d) <u>Final Determination of Proportionality</u>. Based upon the findings from the determination of proportionality, the city engineer shall affirm that the public infrastructure improvement requirements of this chapter do not impose costs on the developer for such improvements that exceed those roughly proportionate to the costs incurred by the city in providing public facilities and infrastructure to serve the development.
  - (e) <u>Petition for a Proportionality Appeal</u>. A petition for a proportionality appeal may be filed by a property owner or developer in accordance with the requirements of subsection 38-10(2) to contest any requirement to dedicate land or to construct public improvements as required by this chapter.



# **MEMORANDUM**

TO: Mayor and Council members

FROM: Mary Smith, City Manager

DATE: December 12, 2024

**SUBJECT:** Garbage Rate Increase

The solid waste contract with Republic Waste as extended January 2021 includes an annual CPI rate increase to our residents and commercial customers. The contract sets the increase at 3% per year, which has worked to our advantage in past years with much higher CPI rates. The accompanying resolution, if adopted by the City Council, will set the new rates to be effective 1/1/2025.

The new residential rate in the proposal reflects an increase of .62 cents per month including applicable sales tax and will continue the unlimited bulk pickup, twice per week garbage, and weekly recycling which have been the standard here for many years. The Council recently voted to allow staff to negotiate the renewal agreement with Republic which is in progress so 2025 will be the last under the current agreement.

In addition, we charge our residents a monthly fee of 1.12 cents for household hazardous waste collection.

Commercial rates will increase 3%.

Staff will be available to answer any questions regarding this matter.

# **CITY OF ROCKWALL, TEXAS**

# **RESOLUTION 24-13**

A RESOLUTION OF THE CITY COUNCIL OF THE CITY OF ROCKWALL, TEXAS FIXING THE COLLECTION RATE TO BE CHARGED FOR GARBAGE COLLECTION SERVICES FURNISHED BY THE CITY; PROVIDING FOR AN EFFECTIVE DATE.

**WHEREAS**, Chapter 34. Solid Waste, Article I. In General, Sec. 34-5 Collection Charges, of the City of Rockwall Code of Ordinances provides that the rates for garbage service within the city shall be established from time to time by city council resolution; and

**WHEREAS**, the City Council finds that, due to increasing costs, it is necessary to increase the rates charged for garbage collection services.

NOW, THEREFORE, BE IT RESOLVED BY THE CITY COUNCIL OF THE CITY OF ROCKWALL, TEXAS:

**SECTION 1.** That the following monthly rates are hereby established and adopted and shall be collected for garbage collection services billed by the City:

Resid	entia	al Rate	2.5								
Twice per week collection											
Twice p	er m	onth br	usl	h/bulky							
Once po	er we	ek recy	/cle	collection	n	\$21.					
Polycar	t Rer	ıtal				\$4.6	2 per montl	h			
Househ	old H	azardo	us	Waste col	lection	\$1.12	2 per montl	h			
Comm	erci	ial Rat	tes								
Twice per week hand collection \$28.14					\$28.14						
		1X		2X	3X		4X	5X	6X		Extra
2 yard	\$	97.13	\$	179.67	n/a		n/a	n/a	n/a		\$ 54.80
3 yard	\$1	18.24	\$	\$202.37	n/a		n/a	n/a	n/a		\$ 60.77
4 yard	\$1	36.78	\$	253.00	\$352.	21	n/a	n/a	n/a		\$ 67.52
6 yard	\$1	64.11	\$	303.63	\$422.	28	\$523.01	n/a	n/a		\$ 79.87
8 yard	\$2	205.15	\$	379.53	\$527.	86	\$653.72	\$760.93	\$851.8	31	\$ 94.52
Roll Off Compac					ctors		Commercia				
<b>20</b> y	yard	\$570.6	60	30 yar	d compa	actor	\$639.71	Extra Yards			\$50.00
30 y	yard	\$599.9	96	35 yard compa		actor	\$689.88	Delivery			\$168.83
40 y	yard	\$622.4		42 yard compa		actor	\$689.88	Removal			\$168.83
Del /	Exc	\$193.0						Relocates			\$168.83
Daily re	ntal	\$ 5.0	)5								

Rentals range from \$1.00 to \$600.00 per month (determined by age, type, size of compactor). Installation is not included.

Rates include street use fees as described in the contract.

**SECTION 2.** That these rates and charges shall become effective and be in full force and effect starting January 1, 2025.

PASSED AND APPROVED BY THE CITY COUNCIL OF THE CITY OF ROCKWALL, TEXAS THIS  $\underline{16^{th}}$  DAY OF  $\underline{\text{DECEMBER}}, \underline{2024}.$ 

	APPROVED:
ATTEST:	Trace Johannesen, Mayor
Kristy Teague, City Secretary	